ARCHIBALD CONSTABLE AND COMPANY'S PUBLICATIONS

CONSTABLE'S Oriental Miscellany, a series that . . . has the strongest claim on popularity.—Notes and Queries.

Already published

Vol. I.

BERNIER'S TRAVELS IN THE MOGUL EMPIRE. An entirely new edition, with illustrations, and reproductions of maps from early editions. By Archibald Constable, Mem. As. Soc. Bengal, F.S.A.Scot. Cr. 8vo, pp. liv + 500. Price 6s. nett.

The old translation has now been revised and edited in very scholarly fashion.—The Times.

This is a scholarly volume, and bodes well for the success of the Miscellany. — The Scattmen.

The New Miscellany . . . has been right worthily inaugurated by a reprint of Bernier's Travels in India, which must delight the scholar and lover of books.

—The Bombay Gazette.

An almost perfect instance of careful, painstaking, and judicious editing.—
The Pieneer.

The excellent editing, as well as outward get-up . . . are a guarantee that this new venture . . . will supply a long-felt want.—The Times of India.

The student will know how to prize the work, and the general reader will find it very interesting reading.—The Manchester Guardian,

Since their first appearance in Paris, in 1670, many have been the reprints and translations of Bernier's Translat.... With all this, however, the book itself is not easily accessible. In offering the English Public a new edition of its Messrs, Archibald Constable and Company have therefore no need to apologise, it is a fact that until this publication no really satisfactory edition has existed. It is now edited not only with great care, but also with a landable regard to the needs of the general reader.—The Auti-Jacobia.

The book abounds with curious scenes and anecdotes of native life in India, amusing in themselves and interesting for comparison with the ways, habits, and ideas of modern India. . . . The running glomary of Indian terms and words is very useful; so are the brief notices of distinguished persons and remarkable

2 ARCHIBALD CONSTABLE & CO.'S PUBLICATIONS

places mentioned in the text; there is also a chronicle of Bernier's life, a bibliography of his works, and an excellent index.—The Speaker.

The book is of almost indispensable necessity to the reader of history, being accurate and painstaking to a high degree. — The Academy.

The volume has been admirably edited and illustrated. The numerous allusions in the text to individuals, places, productions of art and industry, etc., are well explained in brief but sufficient notes, which contain the results of careful research in contemporary historians, and of an intimate personal acquaintance with Indian life and industry at the present day.—The Scottish Geographical Magasine.

Vol. II.

POPULAR READINGS IN SCIENCE. By JOHN GALL, M.A., LL.B., late Professor of Mathematics and Physics, Canning College, Lucknow, and DAVID ROBERTSON, M.A., LL.B., B.Sc. With many Diagrams, a Glossary of Technical Terms, and an Index. Cr. 8vo, pp. 468. Price 5s. nett.

The authors lay no claim to originality, but have exercised a judicious choice in the selection of subject-matter. . . . The narrative style which has been adopted by the authors will make the book acceptable to general readers who are anxious to make acquaintance with modern science.—Nature.

It is hardly to be expected that this second volume of Constable's Oriental Miscellany will meet with such universal acclamation as the first volume, which consisted of Bernier's Travels. But when rightly considered, it equally shows the thoroughness with which the publishers have thrown themselves into the enterprise,—The Academy.

While the essays are such as would attract and instruct a general reader, they appear to have been written specially with a view to the needs of Indian students approaching the study of science for the first time. . . . They are well adapted to this end, and cannot fail to create in their readers a desire to push their knowledge further.—The Scotsman.

The new volume of Constable's Oriental Missellany would have delighted Macaulay and the champions of "Occidentalism" in Indian education in Lord William Bentinck's day. . . . Messrs. Gall and Robertson . . . have prepared a collection of essays which will be at least as acceptable to the general reader as to the student, in which the results of the most modern researches in physical science are brought up to date. . . . In each case the subject is treated in a clear and interesting way . . . it is a most commendable undertaking.—The Bombay Gazette.

The title sufficiently indicates the lines on which the two collaborators have worked. Theirs is no dry-as-dust text-book; it is rather a collection of scientific facts forming chapters in what has aptly been called the romance of science, . . . Messrs. Archibald Constable and Company have a particular interest in this country, and their Oriental Miscellany is so well edited, printed, and published, that it is easy to predict for it a wide popularity.—The Madras Mail.

The second volume of Constable's Oriental Miscellany, just published under the above heading, has been designed to meet an undoubted want, and will hardly yield in usefulness to any in the projected series. . . . While elementary principles are explained with sufficient clearness to enable the work to be used independently of other text-books, the compilers have devoted much attention and space to many of the results of scientific researches which have mainly distinguished the present century. The Darwinian theory, for instance, is not only admirably summarised in itself, but we are furnished with a useful precis of the arguments pro et con, together with an account of the more recent discoveries of paleontologists which have strengthened the doctrine of the evolution of organic beings, and an outline of the views regarding it of the savants of all nations. The book is one which should secure a large number of general readers, who will find in it a vast store of useful information placed before them in a peculiarly readable and acceptable form.—The Pioneer.

This is a popular treatise covering a very wide range of subjects. . . . A well-written book like a modernised Lardner, or a fin-de-siècle edition of the Scientific Information for the People of the "Useful Knowledge Series."—The Educational Times.

The authors write about what they know, and they write with clearness and precision, and on the topics which they discuss they have spoken with that accuracy which comes from full knowledge. . . The value of the book is enhanced by a glossary of technical terms, which will be of the utmost possible use to the beginner, and also of use to those who are somewhat advanced in their studies.—The Aberdeen Daily Free Press.

Vol. III.

AURENG-ZEBE, a Tragedy, by John Dryden, and Book II. of The Chace, a Poem, by William Somervile. Edited, with Biographical Memoirs and Notes, by Kenneth Deighton, Editor of Select Plays of Shakespeare. With a Portrait of Dryden, and a coloured reproduction of an Indian painting representing the Emperor Akbar deer-stalking. Cr. 8vo, pp. xiii + 222. Price 5s. nett.

An interesting reprint of Dryden's tragedy. . . . If any one wishes to realise by an hour's easy reading the vast gulf which separates our knowledge of India and our conceptions about India, at the close of this roth century, from the views of our ancestors about India in the last quarter of the 17th century, we recommend this book to his notice. Mr. Deighton's copious and suggestive footnotes will render the perusal both profitable and pleasant.—The Times.

The volume, like its predecessors, is admirably got up, and is enriched by a fine portrait of Dryden, and a capital reproduction of a highly curious and interesting Indian picture exhibiting the youthful Akbar at the chase.—The Scotsman.

Mr. Kenneth Deighton supplies a short biography of Dryden, and a just estimate of his dramatic power, taking due notice of the improvement in the later tone of a poet who was largely made by his surroundings, and had to write to please. . . . Ample notes, suited to the capacity of the Indian student, are incorporated in the volume.—The Glasgow Herald.

Vol. IV.

LETTERS FROM A MAHRATTA CAMP. By Thomas Duer Broughton. A new edition, with an Introduction by the Right Hon. Sir M. E. Grant Duff, G.C.S.I., F.R.S., Notes, Coloured and other Illustrations, a very full Index, and a Map. Crown 8vo, pp. xxxii + 274. Price 6s. nett.

A ARCHIBALD CONSTABLE & CO.'S PUBLICATIONS

Forthcoming volumes, in active preparation

- LIFE IN ANCIENT INDIA. By Mrs. Speir. A new edition, revised and edited by Dr. Rost, C.I.E., Librarian, India Office.
- RAMBLES AND RECOLLECTIONS OF AN INDIAN OFFICIAL. By Major-General Sir W. H. SLEEMAN, K.C.B. A new edition, edited by VINCENT ARTHUR SMITH, Indian Civil Service.

Other publications

STUDIES IN MOHAMMEDANISM, Historical and Doctrinal, with a chapter on Islam in England. By JOHN J. POOL. With a Frontispiece and Index, pp. xvi + 420. Cr. 8vo, full cloth. Price 6s.

An interesting survey—all the more readable, perhaps, on account of its informal and even discursive arrangement—of Mussulman faith, practice, and history. . . . A conspicuous feature of Mr. Pool's work is the account of the Moslem propaganda, which Mr. Quilliam, a Liverpool solicitor, is now prosecuting in that city. . . . It is tinged by no rancour or contempt, and enchibits a conscientious endeavour to appreciate the Mohammedan standpoint. As a "popular text-book," dealing with some of the most picturesque aspects of Islam, it deserves more than ordinary attention.—The Times.

Mr. Pool . . . has done good service in publishing this popular exposition of the doctrines and real character of Islam. So far as he errs at all, he errs on the side of too much leniency to Mohammedanism. . . . Mr. Pool's too favourable account of the Moorish régime in Spain is the only part of his book that is open to serious question. The rest of the volume is both readable and instructive. He has evidently studied Islam with great care, and he states his own views with exemplary moderation. — The Spectator.

The chapter which gives information on this matter [Islam in Liverpool] is naturally the most interesting in the volume. . . . As to the other parts of Mr. Pool's book it is difficult to speak too highly. His account of Mohammed and his system is fair and full, abounding in all kinds of illustrative anecdote.—The Glasgow Herald.

In the forty-one chapters of this volume the promise of the title is well kept, and every aspect of Islam faith and practice is discussed in a clear, comprehensive, and interesting manner.—The Liverpool Mercury.


These Studies in Mohammedanism are conspicuously fair. The writer is devotedly attached to Christianity, but he frankly and gladly acknowledges that Mohammed was a man of extraordinary powers and gifts, and that the religion which bears his name has done incalculable service to humanity in keeping the sublime truth of the unity of God before the eyes of the non-Christian world steeped in polytheism.—The Bradford Observer.

This volume will be found both interesting and useful to the general reader, as supplying in a convenient form a very good outline of the rise and development, with an account of the more salient features, of the Mohammedan religion. There are short chapters also on the Turks, Afghans, Consairs, crusades, literature, architecture, slavery, etc., which convey much public information in a pleasant style.

—The Scottist Geographical Magazine.

ANCIENT INDIA

ITS INVASION BY ALEXANDER THE GREAT



Coment le Roy astradre psoura de pitie quis ont de son cheuak

Buciffak qui se mouroit

ALEXANDER THE GREAT

MOURNING THE DEATH OF BOUKEPHALOS

THE

INVASION OF INDIA

BY ALEXANDER THE GREAT

AS DESCRIBED BY

ARRIAN, Q. CURTIUS, DIODOROS PLUTARCH AND JUSTIN

Being Translations of such portions of the Works of these and other Classical Authors as describe Alexander's Campaigns in Afghanistan the Panjab, Sindh, Gedrosia and Karmania

WITH AN INTRODUCTION CONTAINING A LIFE OF ALEXANDER COPIOUS NOTES, ILLUSTRATIONS, MAPS AND INDICES

BY

J. W. M'CRINDLE, M.A., M.R.A.S., F.R.S.G.S.

LATE PRINCIPAL OF THE GOVERNMENT COLLEGE, PATNA, AND FELLOW OF THE CALCUTTA UNIVERSITY, MEMBER OF THE GENERAL COUNCIL OF THE UNIVERSITY OF EDINBURGH

NEW EDITION
Bringing the Work up to Date

Westminster
ARCHIBALD CONSTABLE AND COMPANY
MDCCCXCVI

All rights reserved

V2, A. C67 C6

4218.

TABLE OF CONTENTS

							PAGE
List of Ill	USTRAT	IONS	•	•	•	•	ix
Preface to	SECON	D EDITI	ON		•		xi
Preface to	First	EDITION	۹.				XXXV
Introduction	ON, CON	TAINING	a Lif	E OF A	LEXANDI	ER.	3
Arrian		•			•	•	57
Q. Curtius	Rurus		. •		•		183
Diodôros			•				269
Plutarch			•				305
Justin			•		•		321
Appendices	_						
Notes	A-L∤					•	331
Biogra	PHICAL	Append	IX .	•			375
GENERAL IN	DEX				•		417
INDEX OF A	UTHOR	TIES OU	OTED (OR REFE	RRED TO	.	430

LIST OF ILLUSTRATIONS

ALE	XANDER THE	JRBAT MO	URNI	NG FOR BOUKEPHALOS . Pronting) LECE
Ву				French MS, in the British Museum of it, written in the fifteenth century.	the
PIG.					PAGE
ı.	Lysimachos		•	Gold coin of Lysimachos (B.C. 306-281), struck at Lysimachia, in the British Museum	16
2.	Aristotle		•	From an intaglio gem, engraved on sard, in the British Museum .	16
3.	SEAL OF DAR	ius	•	From a cylinder of chalcedony, in- scribed "I am Darius the great king," in Persian, Median, and Babylonian, in the Brit. Museum	29
4.	ALEXANDER 1	the Great		On a silver coin struck in Thrace by Lysimachos, in the Brit. Museum.	48
5.	Diodotos .		•	On a gold stater struck in Baktria, in the British Museum	52
6.	Antiochos T	he Great	•	On a gold coin (B.C. 222-187), in the British Museum	52
7.	EUTHYDĖMOS		•	On a silver Baktrian coin, in the British Museum	53
8.	THE TYRIAN	Heraklês	s .	On a silver coin struck at Tyre (B.C. 125), in the British Museum	71
9.	Eumenês .		•	Silver coin of Eumenês I. (B.C. 263-241), struck at Pergamos, in the British Museum	120
10.	PTOLEMY Sốt	rêr .	•	On a silver coin (B.C. 306-284), in the British Museum	151
11,	Indian Bown	. NAM	•	From a coin of Chandragupta II. (A.D. 395-415), in the Brit. Mus.	210
12.	Sôrhytês .		•	From a silver coin, in the Brit. Mus.	280

_	1	7 C T	Δr	TT T	TICTO	ATIONS
			LIP		113 I K	AIIUNS

X	, ,	LI21	L U1	. 1	LLUSIKATIONS	
FIG						PAGE
13.	GREEK WARSHIE	•	•	•	From a silver coin of Sidon, in the British Museum	316
14.	SELEUCUS NICAT	OR	•	•	Obverse of a silver coin struck in Pergamos, in the British Museum	327
15.	EUKRATIDÊS	•	•	•	On a silver Baktrian coin, in the British Museum	344
16.	Antimachos	•	•	•	On a silver Baktrian coin, in the British Museum	370
17.	Agathoklės	•	•	•	Silver coin of Agathoklês, in the British Museum	371
18.	Helioklês		•		On a silver Baktrian coin, in the British Museum	371
19.	Apollodotos	•		•	On a silver Baktrian coin, in the British Museum	372
20.	As'ôka Inscript	ON	-	•	Reduced from an impression of the Kalsi Edict by Dr. James Burgess, C.I.E.	373
21.	Antigonos Gona	TAS	•	•	Silver coin of Antigonos Gonatas (B.C. 277-239), in the Brit. Mus	376
22.	Antigonos Dôsô	N	-	•	Silver coin of Antigonos Dôsôn (B.C. 229-220), in the British Museum.	377
23.	Antiochos II.		•	•	On a silver coin (B.C. 261-246), in the British Museum	377
24.	DEMETRIOS POLIC	DRKÊ	rės	•	Silver coin of Demetrios Poliorkétês (B.C. 294-288), in the Brit. Mus	383
25.	PTOLEMY III.	•	•	•	On a gold coin (B.C. 247-222), in the British Museum	403

MAPS

Map of Alexander's Route in the Panjâb Facing 57
Map of the Route taken by Alexander in his Asiatic Expedition 432

PREFACE TO SECOND EDITION

SINCE this volume was written, three works have appeared which not only make important additions to our knowledge of Alexander's campaigns in Turkestan, Lower Sindh, and Makran respectively, but which also serve to correct some current errors with regard to the identification of places which lay in the route of the great conqueror, as he passed through these obscure regions. As the works referred to have been written by scholarly men, who possess an intimate personal knowledge of the localities which they describe, the conclusions to which their investigations have conducted them may be accepted with confidence, and we propose to give here a brief summary of these conclusions so far as they concern our subject. The works are these: I. Alexander des Grossen Feldsüge in Turkestan, von Franz Schwarz, München; 2. The Indus Delta: a Memoir chiefly on its Ancient History and Geography, by Major-General M. R. Haig, M.R.A.S., London; 3. A Lecture on "The Retreat of Alexander the Great from India," by Colonel Holdich, R.E., as reported in the Calcutta Englishman.

We begin with Turkestan, by which is here meant the provinces called anciently Baktriana and Sogdiana. Their reduction, as will be seen from our Introduction (pp. 39-44), occupied the arms of Alexander for upwards of two years, from B.C. 329-327. The description of the

campaigns by which this conquest was effected has hitherto proved a task of unusual difficulty, due partly to imperfect knowledge of the geography of the seat of war, and partly also to discrepancies in the accounts of these campaigns as given by Arrian and Curtius, who neither drew their facts from the same original sources nor relate them in quite the same order of sequence. It is fortunate therefore that Herr Schwarz, who for fifteen years resided in Turkestan, and had occasion or opportunity during that time to visit all its places of importance, sedulously applied himself to study the antiquities of the country. and was thus able ultimately to identify with certainty, almost all the places in which Alexander is reported, by his historians, to have shown himself. His work is accompanied by an excellent map, in which he has traced the line of the marches and the counter-marches of the Macedonian troops, while operating in the regions of the Oxus and the Taxartes.

Alexander, in the early spring of 329 B.C., left Kabulistan, and having crossed the Indian Kaukasos, arrived at Drapsaka, and from thence continued his march to Aornos and Baktra. It has never been doubted that Baktra is now Balkh, but opinions have differed with regard to the other two places. Schwarz, on sufficient grounds, identifies Drapsaka with Kunduz, and Aomos with Tash-Kurgan, near which are situated the ruins of Khulm. Alexander, marching from Baktra through a frightful desert, gained the banks of the Oxus, which he crossed with his army in five days. The passage was effected, not from Kizil, as has been hitherto supposed, but from Kilif, higher up the stream—a place which Schwarz thinks was probably the city of the Branchidai, which, with its inhabitants, Alexander so remorselessly destroyed. From the Oxus the expedition advanced by way of Karshi and

Jam to Marakanda, the famous city of Samarcand. Near Karshi, at the hill Kungur-tau, occurred the skirmish in which Alexander, on this march, received a wound. Marakanda was situated on the banks of the Polytimêtos. now the Zerafshan or Kohik, which flows westward till its waters are lost in the sands of the Khorasmian Desert. Alexander marched thence to the river Tanais-the Jaxartes or Svr-darya—which formed the eastern boundary of the Persian empire, and separated it from the Skythians. On the Persian side of this river Alexander founded a city, which he called by his own name, Alex-It is agreed on all hands that the site of this Alexandria was at or near where Khojent now stands. In this neighbourhood Alexander captured seven towns, which had shown signs of a purpose to revolt. The names of two of these have been recorded, Gaza and Kyropolis. The former Schwarz identifies with Nau, and the latter with Ura-tübe, a considerable city occupying a commanding position, strongly fortified, and distant from Khojent about 40 miles. It had been founded by Cyrus to serve as a bulwark against incursions of the Skythians. Alexander having quelled the attempted revolt of the Sogdians, crossed the Jaxartes, and inflicted a defeat on the Skythians, who had mustered in great force on their own side of the river. He pursued them as far as what Curtius calls the boundary-stones of Father Bacchus, which Schwarz has identified as a pass over Mogul-Tau, near Mursa-rabat, a post-station, 17 miles distant from Khojent.

On the heels of this victory tidings reached Alexander of the terrible defeat and slaughter of his Macedonian troops by Spitamenes in one of the islands of the Polytimetos, and he immediately started for Marakanda, and reached it after a march of three days. As the distance from Khojent to Samarcand is 172 English miles, this march, made in broiling heat, and through a country without roads, must have tried to the very utmost the powers of endurance of the Macedonian soldiers, some of whom were hoplites, wearing their brazen helmets, carrying their shields, and clad in mail. Spitamenes made his escape into the desert, and Alexander could only sate his vengeance by ravaging with merciless severity the beautiful valley through which the river flowed. Schwarz tells us that he searched in vain to discover the island which was the scene of the disaster, and it probably no longer exists. It must, however, he thinks, have been situated in the neighbourhood of Ziadin and Kermineh. Alexander, pursuing his way down the river, passed Bokhara, the Sogdian capital, and advanced as far as Karakul, beyond which the river disappears in the sands. He then retired for the winter to Zariaspa. Zariaspa has been taken to be another name of Baktra, but Schwarz shows that such an opinion is altogether untenable, and identifies it, for reasons not to be gainsaid, with Charjui, a place some six or seven miles distant from where the Oxus is now spanned by the bridge of the Trans-Caspian Railway.

From Zariaspa Alexander returned to Marakanda, passing on his route by Karakul, Bokhara, Kermineh, and Kata-Kurgan. Koinos meanwhile had difficulty in holding his own against the indomitable Spitamenes, who had collected at Bagai a body of 3000 Skythian horsemen, with a view to invade Sogdiana. Bagai is now Ustuk, a Bokharan frontier fortress, 28 miles below Charjui, but on the opposite side of the Oxus. The hostile forces at length came to an engagement. Koinos was victorious, and Spitamenes, who fled into the desert with his Skythian horsemen, fell a victim to their treachery. They cut off his head, and sent it as a peace-offering to Alexander.

After the reduction of Sogdiana, Alexander withdrew to Nautaka, where he spent the winter of 328-327 B.C. This place has been generally identified with Karshi, but Schwarz takes it to be Schaar, which lies 40 miles to the south of Samarcand.

Alexander left Nautaka early in spring, and his next great exploit was the capture of the famous Sogdian Rock, in the fortress of which Oxyartes had placed for safety the members of his family, including his daughter, the beautiful Roxana, whose charms so fascinated her captor, that he made her his queen, in spite of all the remonstrances of his friends. Curtius calls this stronghold the Rock of Arimazes. Some have identified it with the steep crags which line one side of the narrow gorge near Derbent, called the Iron Gate, which forms the only direct approach from West-Bokhara to Hissar. Schwarz, however, says that the Iron Gate, through which he has himself often passed, answers neither to the description of Arrian nor of Curtius, and his own identification of the Rock is with a mountain which ascends precipitously from a gorge similar to that of the Iron Gate, from which it is some five miles distant in a north-east direction. From the Rock the expedition marched eastward into the country of the Paraitakai, the mountainous district now known as Hissar. Here Alexander's progress was arrested by another mountain fortress no less formidable than the Sogdian. It is called by Arrian the Rock of Chorienes, and by Curtius the Rock of Sysimithres. Its identification presents no difficulty, as in all Hissar there is but one place which answers the descriptions of it, namely, the narrow pass at the river Waksh, where the Suspension Bridge (Pul-i-Sangin) overspans it on the way from Hissar through Faizabad to Badshuan. This pass, Schwarz tells us, is the most remarkable place to which he came in the whole course of his travels. The fort having been surrendered through the persuasions of Oxyartes, the conqueror returned to Baktra, by way of Faizabad, Hissar, Karatag, and Yurchi, from which place he proceeded down the right bank of the Surkhan to Tormiz, and thence to the passage of the Oxus at Pata-gisar. On his return to Baktra, he there made his preparations for the invasion of India. We have here only further to notice that Alexander's visit to Margiana, the city now so well known as Merv, could not have been made, as Curtius informs us, from Bokhara, which is 215 miles distant and separated from it by a terrible intervening desert, all but entirely destitute of wells, but was probably made from Sarakhs in the earlier part of the march from the Caspian Gates.

We turn now to Major-General Haig's Memoir on the Indus-Delta country—a work of which about a fourth part directly concerns our subject. The sections which are of this nature discuss the following points:—I. The Geography and Hydrography of the Delta Country (chap. i.); 2. The Delta at the time of Alexander's Expedition (chap. ii.); 3. The Delta according to later Greek Accounts (chap. iii.); The Lonibare Mouth of the Indus (Append. Note A); 5. The general course of the Indus in Sindh in ancient times (Append. Note C); 6. Itineraries in the Las Bêlâ Country (Append. Note D); 7. The March to the Arabios (Append. Note E); 8. The voyage of Nearchos from Alexander's Haven to the Mouth of the Arabios (Append. Note F).

Our author could scarcely have chosen for his subject one that is more beset with problems of aggravating perplexity. The Indus is notable even among Indian rivers for the frequency, and sometimes also for the suddenness, with which it changes its courses. As Colonel Holdich well observes, "The difficulty of restoring to the map of India an outline of the ancient geography of Sindh and the Indus Delta is one which has baffled many generations of scholars. The vagaries of the Indus, even within the limits of historic record, render this river, even before the Delta is reached, a hopeless feature for reference with regard to the position of places said once to have been near its bank. Within the limits of the Delta the confusion of hydrography becomes even more confounded." In my note on Alexander in Sindh, which will be found at page 352, I have noticed that the channel in which the Indus now flows lies much farther to the west than the channel in which the Macedonians found it flowing. This westing, as it is called, is due to the operation of the law, first discovered by K. E. von Baer, that the difference of the velocity of the earth's rotation at the Equator and at the Poles causes eroding rivers in the Northern Hemisphere to attack their right bank more than the left, and to push their beds sideways—while in the Southern Hemisphere, this action is reversed. From the Memoir we learn how this law, and the other natural laws by which its action is modified, have affected the Indus. The river, we learn, pursues from the confluence of the Panjnad a very uniform S.W. direction for nearly 300 miles, till it reaches lat. 26° 56', long. 67° 53'. At this point the river changes its general direction to one due south, and maintains this for about 60 miles, till it strikes, in lat. 26° 20', long. 67° 55', the eastern base of the Laki Hills, just under the peak called Bhago Toro. Below this point the westing movement of centuries has now brought the stream to the extreme edge of the alluvial land, and into contact with the gravel slopes bordering the hill-country. As the gravel tracts project in a bow into the alluvial land of Lower Sindh, the river,

unable to erode them, is forced to conform to their contour, and to run in a great curve for nearly 180 miles to Thata. This curve continues through the Delta to the sea, so that from Bhago Toro to the river-mouth the course of the Indus forms an arc of some 260 miles, of which the chord is about 160 miles, and the maximum depth nearly 50 miles. The general result is to give the course of the river in Sindh the form of the letter S. And, as its abandoned channels attest, such has been the form in which the river has run in past ages as it approached the The lower curve of the S had a still bolder sweep eastward when the river ran far east of its present course, unchecked by rock or gravel bed, than it has now, when this part of the course has been shaped by a resistance which the current cannot overcome. This S-shaped course of the river in all ages should be remembered in considering questions of ancient local topography, such, for instance, as that of the site of Patala. It will then be seen to be impossible that the river can have run at the same period in its present course near Haidarabad, and, lower down through the Gharo, or ancient Sindh Sâgara: also that if Patala was at Haidarâbâd, the western river-mouth of Alexander's time must have lain, not at the western extremity of the sea-face of the Delta, but much to the east of that point. From these remarks (which I have abbreviated from the text), it will be seen that Haidarabad can no longer be taken to be the modern representative of Patala. Where then was the point at which, in Alexander's time, the Indus bifurcated, and Patala was situated? Major-General Haig says that any precise identification of this site is hardly within the limits of possibility; but, for reasons for which his work itself must be consulted, he is of opinion that "the ancient capital of the Delta was most likely not far from a spot

35 miles south-east of Haidarâbâd"—a spot which happens to be 160 miles distant from each extremity of the Delta coast, as supposed to have existed in Alexander's time. With regard to places which lie farther north than Patala, the views set forth in this volume do not differ from those of Major-General Haig. He is, however, of opinion that the kingdom of Mousikanos was of greater extent than is usually supposed, and must have embraced the district of Bahawulpur, which answers better to the description of that kingdom, as the most flourishing in all India, than the country around Alôr.

The Delta tract, as taken in the Memoir, extends from the sea northwards to the latitude of Haidarabad (25° 25' N.), and is bounded on the east by the desert, the Puran or old course of the Indus, now dry, and by the Korî mouth, which is the Lonibare mouth of Ptolemy; on the west by the outer border of the plains, where the boundary runs S. by W. for 50 miles to near Thata, from which point it turns almost due west, and runs for 60 miles more to the sea, near Karâchî. This alluvial tract is everywhere furrowed by ancient channels, some continuous, both above and throughout the Delta, and others all but totally obliterated. Our author has a notice of each of the more important of these channels. Regarding the Gharo, the western arm down which Alexander and his fleet sailed, he says that it runs nearly east and west along the southern border of the Kohistan (hill-country), that it is thus on the extreme edge of the Delta, and that it has a course of about 40 miles in length. Referring to the present channel of the Indus, he remarks :-

"This divides the lower Delta region into two unequal portions. Of these, the western, and much the smaller, portion is in the form of an equilateral triangle, having sides of about 64 miles in length, consisting of the river, the coast-line, and the

southern edge of the Kohistân plains, and including an area of about 1700 square miles. This it will be convenient to call the 'Western Delta,' a name the more suitable that all the westward-flowing branches of the river have, or have once had, their mouths within the limits of the tract to which it will apply."

A very interesting question is next discussed—that of the secular extension of the Delta seaward—and the conclusion arrived at, which is, however, conjectural, and below the estimate of Colonel Holdich, is that from Alexander's time to 1869 A.D. the advance of the Delta seaward has been eight miles, or at the rate of rather more than six yards in a year, this being less than a fourth of the growth of the Nile Delta in a not much greater period of time.

We now proceed to show what new light we gain from the *Memoir* respecting the voyage of Nearchos from the naval station in the Indus to Alexander's Haven, now Karâchî. We abridge the account which Arrian has given in his *Indika* of this part of the famous voyage:—

Weighing from the Naval Station, the fleet reached Stoura, about 100 stadia further down stream, and at the further distance of 30 stadia came to another channel where the sea was salt, at a place called Kaumana. A run of 20 stadia from Kaumana brought it to Koreatis, where it anchored. After weighing from this, a bar (ερμα) was encountered at the spot where the Indus discharges into the sea, and through this, where it was soft, a passage had to be cut at low water, for a space of five stadia. On this part of the coast, which was rugged, the waves dashed with great violence. The next place of anchorage was at Krokala, a sandy island, which was reached after a course of 150 stadia, that had followed the windings of the coast. Near this dwelt the Arabies, who had their name from the river Arabis, which separates their territory from that of the Oreitai. On weighing from Krokala, a hill called Eiros lay to the right, and to the left a low flat island, which stretched along the face of the coast, and made the intervening creek narrow. The ships

having cleared this creek, reached a commodious harbour to which Nearchos gave the name of "Alexander's Haven." At the harbour's mouth, two stadia off, lay an island named Bibakta, which, acting as a barrier against the sea, caused the existence of the harbour.

Our author thinks that some of the circumstances described in the above passage supply irresistible evidence that it was through the Gharo that Nearchos sailed into the sea. If the obstruction at the mouth of the river was caused in part by rock, it is certain, he says, that that mouth cannot have been situated to the east of the Gharo, for along the whole sea-border of the Delta, to a depth of several miles, no rock, not even a stone, is to be found. The description again of the coast adjoining the bar as rugged or rocky (τραχεία) can apply with great propriety to the plain west of the Ghâro, consisting, as it does, of a compact gravelly soil, frequently broken by outcropping rock, while the description would be utterly out of place if applied to the low mud-banks of the actual Delta coast. And further, the statement that the fleet, after leaving the river, ran a winding course, shows very pointedly that the Ghâro must have been the mouth by which the fleet reached the sea, since, if it had issued from any of the mouths east of the Ghâro, there would have been no windings to follow, the coast of the Delta being singularly straight and regular. The fleet probably entered the sea by the creek of the Ghâro known as the Kudro, not far from the present mouth of which there is a small port named the Waghūdar, accessible to riverboats of light draught. Sir A. Burnes, however, who visited the Delta in 1831, took the Pitî channel to have been that by which Nearchos gained the sea. He had seen in that channel what he took to be a rock, and concluded that it was the obstacle which Nearchos had encountered. It was not a rock, however, but probably an oyster-bank, for when search was made for it afterwards during a survey it was no longer to be found.

The island of Krokala, which General Cunningham erroneously identified with the island of Kiāmārī, which lies in front of Karāchī, no longer exists as an island, but forms part of the mainland. It lay at the mouth of the Gisri Creek, by which the Malîr river pours its waters into the sea. The headland which Arrian calls Eiros is to be identified with the eminence called "Clifton," the eastern headland of Karāchī Bay, the "narrow creek" which the fleet entered on leaving Krokala, is Chinī Creek, which leads into Karāchī Bay and harbour. Kīāmārī thus corresponds with the "low, flat island" of the Greek narrative, while Manora (mistaken by Cunningham for Eiros), exactly corresponds with Bibakta.

We must now briefly notice what is said regarding the eastern portion of the Delta. Here the most important of all the forsaken channels of the Indus is the Puran, which can still be clearly traced from two different startingpoints in Central Sindh, one 24, the other 36 miles northeast of Haidarabad. The two head channels run southeast for about 50 miles, and unite at a spot 45 miles east by south from Haidarabad. The single channel has then a course of over 140 miles to the head of the Korî Creek. the last 50 miles being through the Ran of Kuchchha. The eastern arm of the Indus, which Alexander in person explored, was probably some channel running into the Puran not far above the point where it enters the Ran. On reaching the sea by this eastern branch, Alexander, as Arrian informs us, landed, and with some cavalry proceeded three marches along the coast. This statement the Memoir declares to be a fabrication, since such a march would be an utter impossibility. At the same time, the

notion of wells being dug in the locality is scouted as an absurdity.

The Memoir further indicates the route by which Alexander, after starting from Patala to return homewards, reached the Arabis or Arabios-now the Purâli river. which flows through Lus Bela, and discharges into Sonmiyani Bay. The eastern frontier of the Arabios lay near Krokala, and was very probably formed by Alexander, according to the river called the Malîr. Curtius, reached this frontier in a nine-days' march from Patala, and the western frontier, which was about 65 miles distant from the other, in five days more. author, assuming that Alexander would not have marched his army across the comparatively waterless plain of the Kohistân, but would keep, if possible, within easy reach of the river or one of its branches, thinks it obvious that the earlier part of the route would follow the branch which ran westward-the branch, namely, of which the Kalrî and Gharo formed the lower portion. From the position which he assigns to Patala, the distance traversed in the nine-days' march would be 117 miles, while the point on the Malîr where Alexander encamped would be, he thinks, 7 or 8 miles east by north from Karachi cantonments. The distance between the Malir and the Purâli. it must be pointed out, is much greater now than it was in Alexander's time, for, like the Indus, the Purali has shifted its course far westward. The coast-line, moreover, at Sonmiyani has advanced 20 miles, if not more, since then. Our author, therefore, placing the mouth of the river rather to the north of the latitude of Liari, suggests that the point where the army reached the Arabios was about 10 miles east by north from Liari, and 20 miles north or north by east from Sonmivani.

The last Appendix in the Memoir is devoted to a review

of the narrative of the voyage by which Nearchos in six days reached the mouth of the Arabios or Purâli from Alexander's Haven. It states in the outset that the discovery of the great advance of the coast about the head of Sonmiyâni Bay serves to explain some difficulties in the account of the voyage which have hitherto defied solution. We here abridge that account:—

The fleet, on weighing from the haven, ran a course of 60 stadia, and anchored under shelter of a desert island called Domai. Next day, with a run of 300 stadia, it reached Saranga, and on the following day anchored at a desert place called Another run of 300 stadia brought it on the morrow to Morontobara or Women's Haven. This haven had a narrow entrance, but was deep, capacious, and well-sheltered. The fleet, before gaining the entrance, had passed through between two islets, which lay so close to each other that the oars grazed the rocks on each side. On leaving this harbour next day it had on the left a tree-covered island 70 stadia long which sheltered it from the violence of the sea. As the channel, however, which separated the island from the mainland was narrow, and shoal with ebb-tide, the passage through it was difficult and tedious, and it was not till near the dawn of the following day that the fleet succeeded in clearing it. A course of 120 stadia brought it to a good harbour at the mouth of the Arabios. Not far from this harbour lay an island described as being high and bare.

The island of Domai Colonel Holdich and others would identify with Manora. Manora, however, Haig points out, is even now 4 to 5 miles off from the nearest mainland, and must have been further in Alexander's time. He would, therefore, place Domai rather more than 4 miles due west of the town of Karachi, or perhaps further north. The fleet, in its course to Saranga, must have rounded Cape Monze or Ras Muari, but this projection is not mentioned by Arrian. The position of Saranga, to judge from the recorded length of the run, must have been near the mouth of the Hub river, which is 26 miles distant from

the position assigned to Domai. The Hub mouth has been silted up, and this led, last century, to its port being abandoned. Our author points out that if K were substituted for Σ in Saranga, we would then have in Karanga a very fair representation of Kharok, the name of the Hub port. However this may be, he adds, there can be no doubt that the Saranga of Nearchos was either at the Hub mouth or a few miles further north.

He then corrects a mistake into which Dr. Vincent and myself had both of us fallen in our respective translations of the record of the next part of the voyage—that from Saranga to Sakala, and thence to Morontobara. Our versions represented the two rocky islets, between which the fleet passed instead of taking a circuitous course out in the open sea, as being in the neighbourhood of Sakala instead of that of Morontobara. Sakala, Haig thinks, may be placed a little east of Bidok Lak—a place 24 miles distant from Saranga, if Saranga be taken to lie a few miles north of the Hub mouth. Between these two places the fleet must have passed the island of Gadâni, which is now a part of the mainland, and was probably the Kodanê of Ptolemy.

With regard to Morontobara, our author agrees with Colonel Holdich in thinking that it is now represented by the great depression known as "Sirondha," which, though usually a fresh-water lake, is occasionally quite dry. This, as the Colonel states, was at no very distant date a commodious harbour or arm of the sea, which has extended north in historic times at least as far as Liâri, and possibly further. He adds that south-west of Liâri some of the land formation is probably very ancient, and that westward along the Makran coast there are many indications of local changes. The distance from Bidok Lak to the depression is estimated at about 27 miles, which repre-

sents very fairly the 300 stadia of the narrative. Liâri is now about 20 miles distant from the sea.

On leaving the Arabios the fleet, coasting the shores of the Oreitai, arrived at Kôkala, a place near Râs Kachar. where Nearchos landed, and was joined by the division of the army under Leonnatus, from whom he received a supply of provisions for his ships. From Kôkala, a course of 500 stadia brought him to the estuary of the Tomêros, or, as it is now called, the river Hingol. All connection between the fleet and the army was thenceforth lost until the district of Harmozia, in Karmania, was reached. coast of the Oreitai extended westward from the Arabios to the great rocky headland of Malan, which still bears the name given to it in Arrian, Malana-a distance of fully 100 miles. The desolate shores of the Ichthyophagi succeeded, and inland lay the vast sandy wastes of Gedrosia. Between Cape Malan and the mouth of the Anamis river in Harmozia, from which Nearchos, with a small retinue, proceeded inland to meet Alexander, no fewer than twenty-one names of places at which the fleet touched are recorded in the narrative of the vovage. Most of these have been identified by Major Mockler, the political agent of Makran. We can refer to only one or two of the more notable. From Cape Malan the fleet proceeded to Bagisâra, which, Colonel Holdich tells us, is likely enough the Dimizaar or eastern bay of the Urmara headland. The Pasiris, who are mentioned as a people of this neighbourhood, have left frequent traces of their existence along the coast. At Kalama, now Khor Khalmat, which was reached on the second day from Urmara, there can be traced a very considerable extension of the land seawards, which would have completely altered the course of the fleet from the present coasting tract. The island of Karbine, which was distant 100 stadia from

Kalama, cannot, our author points out, be the island of Astola, but is probably a headland now connected with the mainland by a low sandy waste. Astola, however, he takes to be the island sacred to the sun, which Arrian calls Nosala, and places at a distance of 100 stadia from the mainland. The nearest land to it is Ras Jaddi or Koh Zarên, in the neighbourhood of which was Mosarna, where Nearchos took on board a pilot, by whom thenceforth the course of the fleet was directed. The next place of importance was Barna, called by others Bådara, and this Mockler identifies with Gwadar. The following identifications succeed: - Dendrobosa with the west point of Gwadar headland, Kôphas with Pishikan Bay, Bagia with Cape Brês, Tâlmena with a harbour in Chahbar Bay, Kanate with Karatee, Dagasira with Jakeisar, near the mouth of the Jageen river, Bâdis with Kôh Mubarak, and the mouth of the Anamis river with a point north by east from the island of Ormus. distances which Arrian records as run by the fleet from day to day are generally excessive, especially after it had left the mouth of the Arabios.

We must now resume consideration of the movements of Alexander himself. When we left him he had reached the banks of the Arabios, at a point distant some twenty miles from Sonmiyani, or perhaps even higher up the river. On crossing the stream he turned to his left towards the sea, and with a picked force made a sudden descent on the Oreitai. After a night's march he came to a well-inhabited district, defeated the Oreitai, and penetrated to their capital—a mere village called Rambakia, which Colonel Holdich places at or near Khairkot. The Oreitai themselves are, in his opinion, represented by the Lumri tribes of Las Bela, who are of Rajput descent. From Rambakia Alexander proceeded with a part of his

troops to force the narrow pass which the Gadrôsoi and the Oreitai had conjointly seized with the design of stopping his progress. This defile was most probably the turning pass at the northern end of the Hala range. The Gadrôsoi seem to owe their name to the Gadurs, one of the Lumri clans, from which, however, they hold themselves somewhat distinct. Alexander, after clearing the pass, pushed on through a desert country into the territory of the Gadrôsoi, and drew down to the coast. He must then, says our author, have followed the valley of the Phur to the coast, and pushed on along the track of the modern telegraph line till he reached the neighbourhood of the Hingol river, where he halted to collect supplies for the fleet. On this part of the route were the tamarisk trees which yielded myrrh, the mangrove swamps, the euphorbias with prickly shoots, and the roots of spikenard.

Beyond this he could no longer pursue his march along the coast in order to keep in touch with the fleet. The huge barrier of the Malan range, which abutted direct on the sea, stopped his way. There was no goat track in those days, such as, after infinite difficulty, helped the telegraph line over. He was consequently forced into the interior. Taking the only route that was possible, he followed up the Hingol till he could turn the Malan by the first available pass westward. Nothing here, we are told, has altered since his days. The magnificent peaks and mountains which surround the sacred shrine of Hinglaz are "everlasting hills," and it was through these that he proceeded to make his way. The windings of the Hingol river he followed for 40 miles up to its junction with the Parkan. The bed of this stream leads westward from the Hingol, and skirts the north of the Taloi range. Alexander had thus for the first time a chance of turning the Malan block, and directing his march westward to the

sea. He therefore pushed his way through this low valley, which was flanked by the Taloi hills, that rose on his left to a height of 2000 feet. All the region at their base was a wilderness of sandy hillocks and scanty grass-covered waste, which could afford his troops no supplies and no shelter from the fierce autumn heat. All the miseries of his retreat, which are so graphically depicted by his historians, were concentrated into the distance between the Hingol and the point where he regained the coast. The Parkan route should have led him to the river Basol, but having lost his way, he must have emerged near the harbour of Pasni, almost on the line of the present telegraph. The distance from the Hingol to Pasni our author estimates at about 200 miles; but in Curzon's well-known map of Persia it appears as if only 150.

From Pasnî Alexander marched for seven days along the coast till he reached the well-known highway to Karmania. He could only leave the coast near the Dasht river and strike into the valley of the Bahu, which would lead him to Bampur, the capital of Gadrosia. This part of the march probably occupied nearly a month. been doubted whether Bampur was, in Alexander's time, the capital of Gadrosia, rather than the place on the edge of the Kirman desert, called indifferently Fahraj, Purag, and Pura, where there are extensive ruins of a very ancient date. Colonel Holdich, however, adduces arguments which suffice to set aside the claims advanced in favour of Fahraj. Bampur is as old as Fahraj, and has in its neighbourhood the site of a city still older, and now called Pura and Purag. Besides, in order to reach Fahraj, Alexander must have passed Bampur, since there is no other way consistent with Arrian's account. With regard to the route pursued by Krateros with the heavy transport and invalids, our author points out that it was probably

by the Mulla (and not the Bolan) pass to Kelat and Quetta. Thence he must have taken the Kandahar route to the Helmund, and followed that river down to the fertile plains of lower Seistan, whence he crossed the Kirman desert by a well-known modern caravan route and joined Alexander at or near Kirman.

Since the publication of his lecture, of which we have thus summarised the contents, Colonel Holdich has contributed to the Journal of the Royal Geographical Society (January 1896), an article on "The Origin of the Kasir of the Hindu-Kush," which contains some very interesting notices regarding Alexander as he fought his way from the Hindu-Kush to the banks of the Indus. The route by which the conqueror himself advanced with one division of his army, while the other division, which was more heavily armed, advanced by the Khaibar Pass, is thus described by our author:—

"The recognised road to India from Central Asia was that which passed through the plains of Kabul, by the Kabul river, into Laghman or Lamghan, and thence by the open Dasht-i-Gumbaz into the lower Kunar. From the Kunar valley this road, even to the time of Baber's invasion of India (early in the sixteenth century), crossed the comparatively low intervening range into Bajour; thence to the valley of the Panj-Kora and Swat, and out into India by the same passes with which we have now (after nearly 400 years) found it convenient to enter the same district."

A reference to our notes, B. C. D. E., in the Appendix, will show that this view of the route is that which we ourselves had adopted. His views with regard to the position of Massaga, Aornos, and Embolima are also coincident with those at which we had arrived. Dyrta he takes to have been the place now known as Dir. That opinion was held by such great authorities as Court and Lassen, but we have pointed out an objection to it in

p. 76, n. 3. To Nysa, which, as will be seen by a reference to our long note pp. 338-340, we have identified with the Nagara or Dionysopolis of Ptolemy (B. vii., 43), thus placing it at a distance of four or five miles west of Jalalabad and near the Kabul river, Colonel Holdich assigns a different locality.

"The Nysaeans," he says, "whose city Alexander spared, were the descendants of those conquerors, who, coming from the west, were probably deterred by the heat of the plains of India from carrying their conquests south of the Punjab. They settled on the cool and well-watered slopes of those mountains which crown the uplands of Swat and Bajour, where they cultivated the vine for generations. . . . It seems possible that they may have extended their habitat as far eastward as the upper Swat valley and the mountain region of the Indus, and at one time may have occupied the site of the ancient capital of the Assakenoi, Massaga, which there is reason to suppose stood in about the position now occupied by the town of Manglaor."

The hill in the neighbourhood of Nysa called Mount Mêros, which was clad with ivy, laurel, and vine-trees, he identifies with the Koh-i-Mor or Mountain of Mor, and gives this account of it:—

"On the right bank of the Panj-Kora river (the ancient Ghoura), nearly opposite to its junction with the river of Swat (Suastos), is a very conspicuous mountain, whose three-headed outline can be distinctly seen from the Peshawar cantonment, known as the Koh-i-Mor or Mountain of Mor. On the southern slopes of this mountain, near the foot of it, is a large scattered village called Nuzar or Nasar. The sides of the mountain spurs are clothed with the same forest and jungle that is common to the mountains of Kafiristan, and to the hills intervening between Kafiristan and the Koh-i-Mor. Amid this jungle are to be found the wild vine and ivy."

In note B.—Nikaia—page 332, some remarks will be found regarding the Kasirs. Colonel Holdich describes them similarly, but upholds the view, rejected by Elphin-

stone, of their Greek origin. The best known of them, he points out, are the Kamdesh Kasirs from the lower valley of the Bashgol, a large affluent of the Kunar river, which it joins from the north-west, some forty miles below Chitral. He then continues:—

"In the case of the Kamdesh Kafir, at least, the tradition of Greek or Pelasgic origin seems likely to be verified in a very remarkable way. Scientific inquiry has been converging on him from several directions, and it seems possible that the ethnographical riddle connected with his existence will be solved ere long. In appearance he is of a distinct Aryan type, with low forehead, and prominent aquiline features, entirely free from Tartar or Mongolian traits; his eyes, though generally dark, are frequently of a light grey colour; his complexion is fair enough to pass for Southern European; his figure is always slight, but indicating marvellous activity and strength; and the modelling of his limbs would furnish study for a sculptor."

Colonel Holdich subsequently calls our attention to certain strange inscriptions found in the valley of the Indus east of Swat, and engraved, most of them, on stone slabs built into towers which are now in ruins. These inscriptions, on being subjected to a congress of Orientalists, were pronounced to be in an unknown tongue. They may possibly, he adds, be found to be vastly more ancient than the towers they adorned, it being, at any rate, a notable fact about them that some of them "recall a Greek alphabet of archaic type." He concludes his observations regarding the Kasirs in these terms: "I cannot but believe them to be the modern representatives of that very ancient western race, the Nysaeans—so ancient that the historians of Alexander refer to their origin as mythical."

I may, in conclusion, advert, in a word, to an article of great ability, contributed to the *Journal of the Royal Asiatic Society* for October 1894, in which the writer endeavours to show that Alexander reached the Indus by

a widely different route from that which is indicated in our pages, although it is also the route which, in its main outlines, has been determined by the best authorities men of high military rank, personally acquainted with the country, and scholars of the greatest eminence. As the selection of the route advocated was mainly based on the opinion which the writer had formed as to the point whereat Alexander had effected his passage of the Indus, it will suffice to refute his theory if we prove that his opinion is altogether untenable. In his view, the Indus was crossed, not at Attock, but much higher up stream, at a point between Amb and the mouth of the Barhind river, the Parenos of the Greeks. Now, while the passage at Attock is that which, from time immemorial, has been used as the easiest means of access into India from the west, the passage higher up is much more difficult and dangerous, for though the river is not there so wide, its current is much more impetuous, while the banks are, at the same time, much steeper. Had Alexander notwithstanding attempted to cross at that point, he would have had to encounter a desperate resistance on the part of his determined enemy Abisares, in whose dominions he would have found himself on reaching the eastern bank. He made, however, no such foolhardy attempt either here or afterwards at the Hydaspes. We find, as a matter of fact, that when he made the passage he met with no opposition, but was most hospitably received by his vassal, the King of Taxila, in whose dominions Attock was situated. The writer, it would appear, has been led to his erroneous assumption by applying to the Indus specially the remark in Strabo (quoted at page 64, note 4) regarding the rivers of Northern Afghanistan generally, that Alexander wished to cross them as near their sources as possible. The

xxxiv PREFACE TO SECOND EDITION

remark, we may be certain, had no reference to the Indus at all, for Alexander could not but have learned from Taxiles, who had joined him at Nikaia before the two divisions of his army separated, where the Indus could best be crossed. Taxiles, moreover, accompanied the division which advanced towards the Indus by the Khaibar Pass, with instructions to make all the necessary preparations for the passage of the whole army. Could such instructions have been given if the point where the passage was to be made had still to be discovered? A reference to Baber's *Memoirs* will show with what ease that other great conqueror transported his army into India by using the Attock passage,

A sixth volume, containing descriptions of India by Strabo and Pliny, together with incidental notices of India by other classical writers, is in course of preparation, and will complete the series.

PREFACE TO FIRST EDITION

En inventant l'histoire, la Grèce inventa le jugement du monde, et, dans ce jugement, l'arrêt de la Grèce sut sans appel. A celui dont la Grèce n'a pas parlé, l'oubli, c'est-à-dire le néant. A celui dont la Grèce se souvient, la gloire, c'est-à-dire la vie.—Discours de M. Ernest Renan du 5 Mai 1892.

THIS work is the fifth of a series which may be entitled Ancient India as described by the Classical Writers, since it was projected to supply annotated translations of all the accounts of India which have descended to us from classical antiquity. The volumes which have already appeared contain the fragments of the *Indika* of Ktêsias the Knidian, and of the Indika of Megasthenes, the Indika of Arrian, the Periplous of the Erythraian Sea by an unknown author, and Ptolemy's Geography of India and the other Countries of Eastern Asia. A sixth work, containing translations of the chapters in Strabo's Geography which describe India and Ariana, is in preparation, and will complete the series. I cannot at present say whether this work will appear as a separate publication, or will be included in a volume containing new and revised editions of the three Indikas mentioned above, which are now nearly out of print, as are also the other two works of the series.

exxvi PREFACE TO FIRST EDITION

In the present work I have translated and annotated all the earliest and most authentic records which have been preserved of the Macedonian invasion of India under Alexander the Great. The notes do not touch on points either of grammar or of textual criticism, but are mainly designed to illustrate the statements advanced in the narratives. When short, they accompany the text as footnotes, and when of such a length as would too much encumber the pages, they have been placed together in an appendix by themselves. Such notes again as refer to persons have been placed, whether short or long, in a second appendix, which I have designated a Biographical Appendix.

In preparing the translations and notes I have consulted a great many works, of which the following may be specified as those which I found most useful:—

Droysen's Geschichte Alexanders des Grossen.

Williams's Life of Alexander.

Sainte-Croix's Examen Critique des Anciens Historiens d'Alexandre le Grand.

C. Müller's collection of the remaining fragments of the Historians of Alexander the Great.

Thirlwall's History of Greece, vols. vi. and vii.

Grote's History of Greece, vol. xii.

Duncker's History of Antiquity, vol. iv., which treats of India exclusively.

Talboys Wheeler's History of India.

Le Clerc's Criticism upon Curtius, prefixed to Rooke's Translation of Arrian's Anabasis.

Lassen's Indische Alterthumskunde.

General Sir A. Cunningham's Geography of Ancient India.

V. de Saint-Martin's Étude sur la Géographie Grecque et Latine de l'Inde, and his Mémoire Analytique sur la carte de l'Asie Centrale et de l'Inde. Rennell's Memoir of a Map of Hindoostan.

Bunbury's History of Ancient Geography.

Abbott's Gradus ad Aornon.

Journal Asiatique. Serie VIII.

Journal of the Royal Asiatic Society. New Series.

Mahaffy's Alexander's Empire and his Greek Life and Thought from the Age of Alexander to the Roman Conquest.

Professor Freeman's Essay on Alexander the Great.

General Chesney's Lecture on the Indian Campaign of Alexander.

Wesseling's Latin Translation of Diodôros.

Translations of Curtius by Digby, Pratt, and Vaugelas respectively.

The Notes to the Elzevir edition of Curtius.

Chinnock's Translation of Arrian's Anabasis of Alexander, and Notes thereto.

Chaussard's Translation of Arrian into French.

Moberly's Alexander the Great in the Punjaub, from Arrian. Book V.

Burton's Sindh.

Weber's Die Griechen in Indien.

Dr. Bellew's Ethnography of Afghanistan.

Sir W. W. Hunter's and Professor Max Müller's Works on India.

The Translations are strictly literal, but though such, will, I trust, be found to give, without crudeness of diction, a faithful reflex not only of the sense, but also of the spirit, force, fluency, and perspicuity of the original compositions. I have at all events spared no pains to combine in the translations the two merits of being at once literal and idiomatic in expression.

In translating Arrian I adopted the text of Sintenis

(2nd edition, Berlin, 1863); and with regard to Curtius, I found the work entitled Alexander in India, edited by Heitland and Raven, very serviceable, containing, as it does, exactly that portion of Curtius which it was my purpose to translate. Both the works referred to contain valuable prolegomena and notes, to which I must here acknowledge my obligations.

The Introduction consists of two parts. In the first, I have pointed out the sources whence our knowledge of the history of Alexander has been derived, and discussed their title to credibility; while in the second, I have sketched Alexander's career, and added a very brief summary of the events that followed his death till the wars for the division of his empire were finally composed.

In the transcription of Greek proper names I have followed as hitherto the method introduced by Grote, which scholars have now generally adopted. A vindication of the method which, to my thinking, is unanswerable, has appeared in the preface to Professor Freeman's History of Sicily, a work which the author unfortunately has not lived to complete.

The most noticeable change resulting from this method is the substitution of K for C in the spelling of Greek names. This should be borne in mind by those who may have occasion to consult either the Biographical Appendix or the General Index. I may further note that in transcribing Sanskrit or other Indian names I have in all cases used the circumflex to distinguish the long d, which is sounded as a in fall, from the short a, which is sounded as a in dumb. In Sanskrit and its derivative dialects this short vowel (a) is never written unless it begin a word, for it is supposed to be inherent in every consonant. The letter a with the acute accent represents the palatal sibilant (a), which is sounded like a.


Two maps accompany the work, the larger of which shows the entire line of the route which Alexander followed in the course of his Asiatic expedition, while the smaller shows more distinctly that part of his route which lay through the northern parts of Afghânistân and the Country of the Five Rivers. For both I consulted the latest and most authoritative maps, both British and German, in which these routes have been laid down, and I found them in pretty close agreement, except with regard to that part of the route which is traced in the smaller map. Here I have generally followed the sketch map of the Panjab which is given in General Cunningham's Ancient Geography of India, but have ventured to differ from him with regard to the position of the Rock Aornos, of Alexander's bridge over the Indus, of Sangala, and of the Oxydrakai, whom I have placed, as in Sir E. H. Bunbury's map, to the south of the Malloi.

The frontispiece to the volume, reproduced from a fifteenth-century French MS. of the Life of Alexander, may, it is hoped, appeal to many as a quaint rendering of a widely "popular" incident.

I cannot conclude without expressing my great obligations to Mr. Archibald Constable, by whose firm this work is published, for all the trouble he has taken in connection with its passage through the press, and especially with the preparation of the illustrations. I have also to thank Dr. Burgess for supplying the photograph from which the As'ôka inscription on page 373 has been reproduced, and for sundry valuable suggestions besides.

J. W. M'C.

⁹ WESTHALL GARDENS, EDINBURGH, 1892.



NOTES A-L/

NOTE A .-- ALEXANDREIA UNDER KAUKASOS

Alexander had founded this city at the foot of Paropanisos in the spring of 320 B.C., before he crossed into Baktria. distinction's sake it was called Alexandreia "under Kaukasos," or "of the Paropamisadai." Its position has been a subject much discussed. Sir A. Burnes and Lassen fixed it at Bamian. but to this there is the objection that Bamian is situated in the midst of the mountains, and is reached from Kabul after the main ridge of the Hindu-Kush has been crossed. A position which would suit better for the foundation of a permanent settlement is to be found in the rich and beautiful valley of the Koh-Dâman. which, as its name implies, extends up to the very foot of the great mountain rampart. Towards the northern edge of this valley lies the village of Charikar, whence the three roads that lead into Baktria diverge. In the neighbourhood of this commanding position is a place called Opian or Houpian, where vast ruins, first discovered by Masson, indicate the former presence of an important town. A link to connect this place with Alexandreia is supplied by Stephanos of Byzantium, who describes Alexandreia as "a city in Opianê, near India." From this we may infer that Opian or Houpian was the capital of a country of the same name, and that it formed the site of the city which Alexander founded under Kaukasos. This view has been advocated by Dr. H. Wilson and V. de Saint-Martin, and also by General Cunningham, who supports it by a reference to the famous itinerary preserved in Pliny (N. H. VI. xvii. 21), from Diognêtos and Baitôn, who recorded the distances of Alexander's marches. Alexandreia, it is there stated, was 50 miles distant from Ortospanum, and 237 from Peukolatis. As Ortospanum has been on sufficient grounds identified with Kâbul, and Peukolatis with Hashtnagar on the river Landaï, the question arises

whether Houpian is at the required distance from each of these places, and General Cunningham shows that such is the case, allowance being made for the rough methods employed in calculating such distances in ancient times. Bunbury inclines to accept this identification, but thinks that as Opiane is in Stephanos the name of a country, the evidence of the modern appellation (Houpian) is of little weight in determining the position of the city. No mention of this Alexandreia occurs either in Ptolemy or the Periplus of the Erythraian Sea, but it is mentioned in the Mahavanso under the form Alasadda, or Alasanda, as Hardy writes it. About the 7th century again of our aera, the Chinese pilgrim Hiouen Thiang speaks of Houpian (Hou-pi-na in Chinese transcription) as a large city in which the chief of the Vardaks resided. Its ruin may be dated from the aera of the Mohammedan conquest, for Baber in his Memoirs speaks of Houpian as if it were merely the name of the Pass which opens on the valley of the Ghorbund. According to Hardy, Alasanda was the birthplace of Menander (the Milinda of Sanskrit), the Graeco-Baktrian king. See Wilson's Ar. Antiq. pp. 179-182; V. de Saint-Martin, Étude, 21-26; Cunningham's Anc. Geog. of India, DD. 10-26; Bunbury's Hist. of Anc. Geog. i. 490-492; Weber's Die Griechen in Indien; and Hardy's Manual of Buddhism, p. 516.

NOTE B.—NIKAIA

This is a Greek word meaning victorious, and may possibly be a translation of the indigenous name of the place. Wilson (Ar. Antiq. p. 183) takes this view, and fixes the site of Nikaia on the plain of Begrâm at a spot with ruins about some eighteen miles distant from Houpian. The original name of the place may have been Jayapura, which means the city of victory. According to others, Nikaia is a transliteration of Nichaia-gram, a place said to be in Kafiristan—that is, in the upper part of the valleys which slope away from the Hindu-Kush and carry their waters to the Kâbul river on its left. A belief was at one time current that the Kafirs of Bajour were descended from the Macedonians whom Alexander had left there when he passed through the country on his way to India. They had, it was said, many points of character in common with the Greeks. were celebrated for their beauty and their European complexions. They worshipped idols, drank wine in silver cups or vases, used chairs and tables, and spoke a language unknown to their neighbours. Elphinstone during his Kabul mission (in 1808) caused

inquiries to be made as to the truth of these reports, which had greatly excited his curiosity. It was found that though they were in the main correct, yet the fact that the people had no certain traditions of their own as to their origin, while the languages spoken by the different tribes were all of them closely allied to Sanskrit, showed the theory of their Greek origin to be In the list which was furnished to the envoy of the names of their tribes and villages, Nisa is the only one in which any similarity to Nikaia can be traced. In Lassen's opinion, Nikaia was not built on the site of any previously existing town, but was first founded by Alexander, who named it the victorious in anticipation of the triumphs which awaited him in India. General Abbott identified it with Nangnihar, a place about four or five miles west of Jalâlâbâd, which he thought Curtius took to be the point where Alexander first entered Indian territory. General Cunningham again, like Ritter and Droysen, thinks that Nikaia must have been Kâbul, otherwise that important town, through which Alexander must have marched, would be passed over by his historians without mention. He cites in proof a passage from the Dionysiake of Nonnus, in which Nikaia is described as a stone city situated near a lake. The lake, he says, is a remarkable feature which is peculiar in Northern India to Kâbul and Kâshmîr. The authority of Nonnus, however, on such a point is of no worth whatever. Wilson's view that Nikaia occupied the site of Bagram seems preferable to any other. is the view also which Bunbury favours. (See his History of Ancient Geography, p. 439 n.)

NOTE C.—ASPASIOI ASSAKÉNOI

The Aspasioi are the people called by Strabo, in his list of the tribes which occupied the country between the Kôphês and the Indus, the Hippasioi. They are easily to be recognised under either of these names as the As'vaka who are mentioned in the Mahâbhârata along with the Gândhâra as the barbarous inhabitants of far distant regions in the north. The name of the As'vaka, derived from as'va, "a horse," means cavaliers, and indicates that their country was renowned in primitive times, as it is at the present day, for its superior breed of horses. The fact that the Greeks translated their name into Hippasioi (from $i\pi\pi os$, a horse) shows that they must have been aware of its etymological signification. V. de Saint-Martin inclines to think that the name of the Hippasioi is partly preserved in that of the Pachaï, a considerable tribe located in the upper regions of the

Kôphês basin. It is more distinctly preserved in Asip or Isap. the Pukhto name of this tribe, called by Mohammedans the Yusufzai. The name of the Assakênoi, like that of the Aspasioi. represents the Sanskrit As'vaka, which in the popular dialect is changed into Assaka, and by the addition of the Persian plural termination into Assakan, a form which Arrian has all but exactly transcribed, and which appears without any change in the Assakanoi of Strabo and the Assacani of Curtius. They are now represented by the Aspin of Chitral and the Yashkun of Gilgit. Some writers think, however, that the name of the Assakans or Asvakans is still extant in that of the Afghans, for the change of the sibilant into the rough aspirate is quite normal, and also that of k into g, a mute of its own order. Dr. Bellew, however, in his Inquiry into the Ethnography of Afghanistan, finds the source of the name in the Armenian Aghván, and says it seems clear from what he has explained that the name Afghan merely means "mountaineer," and is neither an ethnic term of distinct race nationality nor of earlier origin than the period of the Roman dominion in Asia Minor. See the Inquiry, pp. 196-208.

NOTE D .- MAZAGA

The name of this place, which in Sanskrit would appear as Mās'aka, has various forms in the classics-Massaga as in our author here, Massaka in his Indika, Mazaga in Curtius. and Masoga in Strabo, who says it was the capital of King The exact position of this important place has not vet been ascertained, but its name as that of an ancient site still remains in the country. The Emperor Baber states in his Memoirs that at the distance of two rapid marches from the town of Bajore (the capital of the province of the same name), lying to the west of the river Panikoré, there was a town called Mashanagar on the river of Sévad (Swât). Rennell identified this name with the Massaga of Alexander's historians, and no doubt M. Court, who has given interesting information correctly. about the country of the Yuzafzaïs, which he collected among the inhabitants of the plains, learned from them that at twenty-four miles from Bajore there exists a ruined site known under the double name of Maskhine and Massangar (Massanagar). grammar again of Pânini, who was a native of Gândhâra, in which the Assakan territory was comprised, the word Mas'akavatl occurs, given as the name both of a river and a district. It may then fairly be presumed that Massaga was the capital of the Mâs'akâvatî district, and that the impetuous stream which, as we

learn from Curtius, ran between steep banks and made access to Massaga difficult on the east side, was the Mâs'akâvatî of Pânini (v. Lassen, Ind. Alt. II. pp. 136-138; V. de Saint-Martin, Étude, pp. 35, 36; and Abbott, Gradus ad Aornon). Curtius (viii. 37, 38) describes with more minuteness than Arrian the nature of the engineering operations designed to make the attack against the walls practicable. He states that Assacanus, the king of the place, died before Alexander's arrival, and not after the siege had begun, as Arrian relates. He adds that Assacanus was succeeded by his mother (wife?), whose name was Cleophis, and who, according to Justin, bore a son whose paternity was ascribed to Alexander. In reference to this statement Dr. Bellew remarks that at the present day several of the chiefs and ruling families in the neighbouring states of Chitral and Badakhshan boast a lineal descent from Alexander the Great.

NOTE E.—BAZIRA

Some writers have taken Bazira to be Bajore, which lies midway between the river of Kunar and the Landai, but there is nothing beyond the similarity of the two names to recommend this view. As the Bazirians fled for refuge to the rock Aornos. which overhung the Indus, it is evident they could not have inhabited a place so remote from the rock as Bajore. ningham finds a more likely position for Bazira at Bâzâr, "a large village situated on the Kalpan, or Kâli-pâni river, and quite close to the town of Rustam, which is built on a very extensive old mound. . . . According to tradition this was the site of the original town of Bâzâr. The position is an important one, as it stands just midway between the Swât and the Indus rivers, and has therefore been from time immemorial the entrepôt of trade between the rich valley of Swat and the large towns on the Indus and Kâbul rivers. . . . This identification is much strengthened by the proximity of Mount Dantalok, which is most probably the same range of hills as the Montes Daedali of the Greeks." See his Anc. Geog. of India, pp. 65, 66.

NOTE F .-- AORNOS

The identification of this celebrated rock has been one of the most perplexing problems of Indian archaeology. The descriptions given of it by the classical writers are more or less discrepant, and their indications as to its position very vague and obscure.

It has thus been identified with various positions, against each of which objections of more or less weight may be urged, but the view of General Abbott, who has identified it with Mount Mahaban, has the balance of argument in its favour, and is now generally adopted. The rock, to judge from Arrian's description of it, must have been in reality a mountain of very considerable height, with a summit of tableland crowned here and there with steep precipices. Curtius, on the other hand, says that the rock, which was on all sides steep and rugged, did not rise to its pinnacle in slopes of ordinary height and of easy ascent, but that in shape it resembled the conical pillar of the racecourse, called the meta, which springs from a broad basis and gradually tapers till it terminates in a sharp point. Here Arrian, who drew his facts from Ptolemy, a prominent actor in capturing Aornos, is, as usual, a safer guide than Curtius, who wrote for effect, and often dealt unscrupulously with the facts of history. Artian, again, is at variance with Diodôros in his estimate both of the circuit and of the height of the rock, for while with him it has a circuit of 200 stadia (about 23 miles) and a height of 11. Diodôros reduces the circuit by one-half and increases the height to 16 stadia. Curtius is silent on these points, but he mentions a circumstance of great importance which Arrian has failed to note, namely, that the roots of the rock were washed by the river That he is right here cannot be questioned, for the statement is corroborated both by Diodôros and by Strabo (xv. 687), while Arrian, who says nothing that can lead us to think that his view was different, supplies us with a proof that Aornos was close to the Indus, for he says of the city of Embolima, which we now know to have been on the Indus, that it was situated close The position thus indicated is about sixty miles above Attak, where the Indus escapes into the plains from a long and narrow mountain gorge which the ancients mistook for its Colonel Abbott in 1854 explored this neighbourhood, and came to the conclusion that Mount Mahában, a hill which abuts precipitously on the western bank of the Indus about eight miles west from the site of Embolima, was Aornos. His arguments in support of this identification are given in his Gradus ad Aornon. His description of Mount Mahaban agrees in the main with that which Arrian has given of Aornos, "The rock Aornos," he says, "was the most remarkable feature of the country, as is the Mahaban. It was the refuge of all the neighbouring tribes. It was covered with forests. It had good soil sufficient for a thousand ploughs, and pure springs of water everywhere abounded. It was 4125 feet above the plain, and 14 miles in circuit. It was precipitous on the side of Embolima, yet not so steep but that 220 horse and the war-engines were taken to the summit. The summit was a plain where cavalry could act. It would be difficult to offer a more faithful description of the mount." "Why the historians," he adds, "should all call it the rock Aornos, it would be difficult to say. The side on which Alexander scaled the main summit had certainly the character of a rock but the whole description of Arrian indicates a table Cunningham, in his Ancient Geography of India, mountain." advances some arguments against this identification, but they cannot be considered sufficiently cogent to warrant its rejection unless a better could be substituted. That which he proposes, however, is altogether untenable. What he suggests is that the hill-fortress of Râni-gat, situated immediately above the small village of Nogram, about sixteen miles north by west from Ohind, which he takes to be the site of Embolima, corresponds in all essential particulars, except in its elevation (under 1200 feet), with the description of Aornos as given by Arrian, Strabo, and Now if the elevation stated, which is some 6000 feet under what Arrian assigns to Aornos, was really the height of the rock, then the details of the operations by which it was captured are rendered partly unintelligible. Thus, why should Ptolemy, after ascending the rock to a certain distance, have kindled a fire to let Alexander, who remained at the base, know where he was? Can we not easily see with the naked eye from the foot to the top of a small hill only ten or eleven hundred feet high? over, we are informed that it took Alexander from daybreak till noon to reach the position occupied by Ptolemy. Can it be supposed that all that space of time was required for the ascent of a hill not much higher than Arthur's Seat, near Edinburgh? The highest mountain in Great Britain could be climbed in half the time. Another equally fatal objection to this theory is the distance of Rani-gat from the Indus. The roots of the rock were indubitably washed by that river, but Râni-gat is no less than sixteen miles distant from it. At the same time, if Rani-gat were Aornos, then Ohind cannot be Embolima, for Arrian says that Embolima was close to (Eúreyyus) Aornos. The identification of the rock with Raja Hodi's fort opposite Attak, first suggested by General Court and afterwards supported by the learned missionary Loewenthal, has in its favour the fact that the position is on the Indus, but it is otherwise untenable. It is uncertain whether the name Aornos is purely Greek or an attempt at the transliteration of the indigenous name. If purely Greek, then Dionysios Perieg. (l. 1150) is right in saving that men called the rock Aornis because even swift-winged birds had difficulty in flying over it. If indigenous, the name may be referred to Aranai, which, as Dr. Bellew states, is a common Hindi name for hill ridges in these parts. He identifies the rock as Shah Dum or Malka, on the heights of Mahaban, the stronghold of the Wahabi fanatics, at the destruction of which he was present in 1864. See his Inquiry, p. 68.

NOTE G.—NYSA

Arrian's narrative indicates neither in what part of the Kôphên and Indus Dôab Nysa was situated, nor at what time Alexander made his expedition to the place. But we learn from Curtius (viii. 10), Strabo (xv, 697), and Justin (xii. 7) that he was there before he had as yet crossed the Choaspes and taken Massaga, and Arrian says nothing from which it can be inferred that his opinion was different. Nysa was therefore most probably the city which Ptolemy calls Nagara or Dionysopolis, and which has been identified with Nanghenhar (the Nagarahara of Sanskrit), an ancient capital, the ruins of which have been traced at a distance of four or five miles west from Jalalabad. This place was called also Udyanapura, i.e. "the city of gardens," which the Greeks from some resemblance in the sound translated into Dionysopolis, a compound meaning "the city of Dionysos." At some distance eastward from this site, but on the opposite bank of the river, there is a mountain called Mar-Koh (i.e. snake-hill) which, if Nysa be Nagara, may be regarded as the Mount Meros which lay near it, and was ascended by Alexander. It has, however, been assumed that, in Arrian's opinion, the expedition to Nysa was not an early incident of the campaign in the Doab, but the last of any importance after the capture of Aornos. The only ground for this assumption is that his account of the expedition to Nysa follows that of all the other transactions recorded to have occurred west of the Indus. But the reason of this is not far to seek. Arrian, on examining the accounts given by different writers of the visit to Nysa and Meros, concluded that they were for the most part apocryphal, and as he did not wish to mix up romance with history, reserved the subject for separate treatment. Abbott, who took it for granted that Arrian wished it to be understood that Alexander visited Nysa after the capture of the rock looked for the site of that city nearer the Indus than the plain of Jalâlâbâd; and found one to suit the requirements in the neighbourhood of Mount Elum, called otherwise Râm Takht or "the throne of Râm." This remarkable mountain, he says, rises like some mighty pagoda to the height of nine or ten thousand

feet, and answers in many points to the descriptions given of Meros, being densely covered with forests, full of wild beasts and of a height at which, in that part of India, ivy, box, etc., flourish. At its roots are the following old towns with names all derivable from Bacchos: Lusa (Nysa), Lyocah (Lyaeus), Elye, Awan, Bimeeter (Bimêtêr), Bôkra (Bou-Kera), and Kerauna (Keraunos). Beneath the town of Lusa flows the river Burindu, which is occasionally unfordable during the spring. makes this remark about the river with reference to the statement in Plutarch that when Alexander sat down before Nysa, the Macedonians had some difficulty of advancing to the attack on account of the depth of the river that washed its walls. Saint-Martin and Dr. Bellew identify Nysa with Nysatta, a village near the northern bank of the Kâbul river about six miles below Hashtnagar, but except some correspondence between the names, there seems little to recommend this view. Strabo has one or two passages concerning Nysa. "In Sophoclês," he says, "a person is introduced speaking the praises of Nysa, as a mountain sacred to Bacchos: 'Whence I beheld the famed Nysa, the resort of the Bacchanalian bands, which the horned Iacchos makes his most pleasant and beloved retreat, where no bird's clang is heard.' From such stories they gave the name Nysaians to some imaginary nation, and called their city Nysa, founded by Bacchos; a mountain above the city they called Mêros, alleging as a reason for imposing these names that the ivy and vine grow there, although the latter does not perfect its fruit, for the bunches of grapes drop off before maturity in consequence of excessive rains" (xv. 687). In a subsequent passage (697) he says: "After the river Kôphês follows the Indus. The country lying between these two rivers is occupied by the Astakênoi, Masianoi, Nysaioi, Next is the territory of Assakanos, where is and the Hippasioi. the city Masoga." Pliny also has one or two notices of Nysa. "Most writers," he says (H. N. vi. 21), "assume that the city Nysa and also the mountain Merus, consecrated to the god This is the mountain whence arose Bacchus, belong to India. the fable that Bacchus issued from the thigh (μηρός) of Jupiter. They also assign to India the country of the Aspagani so plentiful in vines, laurel, and box, and all kinds of fruitful trees that grow In Book viii. 141, he says "that on Nysa, a mountain in India, there are lizards 24 feet in length, and in colour yellow or purple or blue."

The legend that Dionysos was bred in the thigh of Zeus owes its origin to a figurative mode of expression, common among the Phoenicians and Hebrews, which was taken by the Greeks in a

literal sense. See the Epistle to the Hebrews, vii. 10. Kafirs who now occupy the country through which Alexander first marched on his way from the Kaukasos to the Indus, are said by Elphinstone to drink wine to great excess, men and women alike. "They dance," he adds, "with great vehemence, using many gesticulations, and beating the ground with great force, to a music which is generally quick, but varied and wild. Such usages would certainly have struck the Macedonians as Bacchanalian." So certainly would such a spectacle as the following, described by Bishop Heber in his Indian Journal: "The two brothers Rama and Luchman, in a splendid palkee, were conducting the retreat of their army. The divine Huniman. as naked and almost as hairy as the animal he represented was gamboling before them, with a long tail tied round his waist, a mask to represent the head of a baboon, and two great pointed clubs in his hands. His army followed, a number of men with similar tails and masks, their bodies dyed with indigo, and also armed with clubs. I was never so forcibly struck with the identity of Rama and Bacchus. Here were before me Bacchus, his brother Ampelus, the Satyrs, smeared with wine-lees, and the great Pan commanding them." I may, in conclusion, subjoin a notice of Bacchos in India from Polyainos: "Dionysos marching against the Indians in order that the Indians might receive him did not equip his troops with armour that could be seen, but with soft raiment and fawn skins. The spears were wrapped round with ivy, and the thyrsus had a sharp point. In making signals he used cymbals and drums instead of the trumpet, and, by warming the enemy with wine, he turned them (from war) to dancing. These and all other Bacchic orgies were the stratagems of war by which Bacchos subjugated the Indians and all the rest of Asia. Dionysos, when in India, seeing that his army could not endure the burning heat, seized the three-peaked mountain of Of its peaks one is called Korasibiê, another Kondaskê, but the third he himself named Mêros in commemoration of his birth. Upon it were many fountains of water sweet of taste, abundance of game and fruit, and snows, which gave new vigour to the frame. The troops quartered there would take the barbarians of the plains by surprise, and put them to an easy rout by attacking them with missiles from their commanding position on the heights above. Dionysos having conquered the Indians, invaded Baktria, taking with him as auxiliaries the Indians themselves and the Amazons."

NOTE H .-- GOLD-DIGGING ANTS

Herodotos was the first writer who communicated to the Western nations the story of these ants. He relates it thus (iii, 102): "There are other Indians bordering on the city of Kaspatyros and the country of Paktyike (Afghânistân) settled northward of the other Indians, who resemble the Baktrians in the way they live. They are the most warlike of the Indians, and are the men whom they send to procure the gold (paid in tribute to the King of Persia), for their country adjoins the desert In this desert then and in the sand there are ants, in size not quite so big as dogs, but larger than foxes. were captured were taken thence, and are with the King of the These ants, forming their dwelling underground, heap up the sand as the ants in Greece do, and in the same manner; and are very like them in shape. The sand which they cast up is mixed with gold. The Indians therefore go to the desert to get this sand, each man having three camels . . . (c. 105). When the Indians arrive at the spot they fill their sacks with the sand, and return home with all possible speed. For the ants, as the Persians say, having readily discovered them by the smell, pursue them, and, as they are the swiftest of all animals, not one of the Indians could escape except by getting the start while the ants were assembling."

Nearchos (quoted by Strabo, xv. 705) says that he saw skins of the ants which dig up gold as large as the skins of leopards. Megasthenes also (as quoted in the same passage) says that among the Dardai, a populous nation of the Indians living towards the east and among the mountains, there was a mountain plain of about 3000 stadia in circumference, below which were mines containing gold, which ants not less in size than foxes dig In winter they dig holes and pile up the earth in heaps, like moles, at the pit-mouths. Pliny (xi. 31) repeats the story in these terms: "The horns of the Indian ant fixed up in the temple of Hercules at Erythrae were objects of great wonderment. These ants excavate gold from mines found in the country of those Northern Indians who are called the Dardae. They are of the colour of cats and of the size of Egyptian wolves. The Indians steal the gold which they dig up in winter during the hot season when the ants keep within their burrows to escape the stifling sultriness of the weather. The ants, however, aroused by the smell, sally out and frequently overtake and mangle the robbers, though they have the swiftest of camels to aid their flight." It is now understood that the gold-digging ants were neither, as the ancients supposed, an extraordinary kind of real ants, nor, as many learned men have since supposed, larger animals mistaken for ants, but Tibetan miners who, like their descendants of the present day, preferred working their mines in winter when the frozen soil stands well and is not likely to trouble them by falling in. The Sanskrit word pipilika denotes both an ant and a particular kind of gold.

The Dards consist now of several wild and predatory tribes which are settled on the north-west frontier of Kashmir and by the banks of the Indus. The gryphons who guarded the gold were Tibetan mastiffs, a breed of unmatched ferocity. Gold is still found in these regions.

NOTE I.—TAXILA

Pliny, in his Natural History (vi. 21), gives sixty miles as the distance from Peukolatis (Hashtnagar) to Taxila. This would fix its site somewhere on the Haro river to the west of Hasan Abdal. or just two days' march from the Indus. But according to the itineraries of the Chinese pilgrims, Fa-Hian and Hwen Thsiang, Taxila lay at three days' journey to the east of the Indus, and as they made that journey, their authority on the point cannot be questioned. Taxila, it may be therefore concluded, must have been situated in the immediate neighbourhood of Kâla-ka-Sarâi. Now at the distance of just one mile from this place, near the rock-seated village of Shah-Dheri, Cunningham discovered the ruins of a fortified city scattered over a wide space, extending about three miles from north to south, and two miles from east to west, and these ruins he took to be those of Taxila. lie about eight miles south-east of Hasan Abdal, thirty-four miles west from the famous tope of Manikyala, and twenty-four miles north-west from Rawal Pindi. The most ancient part of these ruins, according to the belief of the natives, is a great mound rising to a height of sixty-eight feet above the bed of the stream, called the Tabra Nala, which flows past its east Cunningham's identification has now been accepted by all archaeologists, and a Greek text hitherto neglected strikingly confirms its correctness. This text is to be found in the Pseudo-Kallisthenes, and I here translate the remarks made upon it by Sylvain Lévi in a paper which he submitted last year to the Société Asiatique, and which will be found printed at pp. 236, 237 in the 15th volume of the 8th series of the Journal of that society: "The Pseudo-Kallisthenes dwells complacently on the sojourn of Alexander at Taxila and his

conversations with the Brahmans. The Brahmans (III. xii. 9, 10) blame the conduct of Kalanos, who, in violation of the duties of his caste, went to live with the Macedonians. 'It has not pleased him,' say they, 'to drink the water of wisdom at the And further on (III. xiii. 12) they ask, river Tiberoboam.' 'How could Alexander be the master of all the world when he has not yet gone beyond the river Tiberoboam?' The Latin of Julius Valerius gives, in the first case, Tiberunco fluvio; in the second, Tyberoboam. The various readings of the Greek manuscripts, indicated by C. Müller in his edition (Didot, 1846), give Boroam, Baroam, Tiberio-potamos, and lastly (MS. A.) Tibernabon. The site fixed by Cunningham for the city of Taxila is distinctly traversed by a river called Tabra Nala, which divides into two the ancient city, and washes the foot of the citadel. The ease of confounding the C with λ in the manuscripts permits the correction of Tibernabon into Tibernalon. The essential part of the name is, moreover, Tabra, nala being a designation common to small affluents. The resemblance of the two words Tabrânala and Tibernalos is at once apparent; the persistence of geographical names has nothing surprising in it, especially in India. The city of Takshas'ila ought then to be placed definitely on the banks of the Tabranala (a small affluent of the Haro, which bends its course to the Indus, into which it falls twelve miles below Attock) in the position proposed by General Cunningham."

Taxila, as Alexander found it, was very populous, and possessed of almost incredible wealth. Pliny states that it was situated on a level where the hills sink down into the plain, while Strabo praises the soil as extremely fertile from the number of its springs and water-courses. The Chinese pilgrim, Hwen Thiang, by whom it was visited in 630 A.D., and afterwards in 643, confirms what Strabo has reported. Taxila, which in Ptolemy's Geography appears as Taxiala, represents either the Sanskrit Takshas'ilâ, i.e. "hewn stone," or, more probably, Takshakas'ilâ, i.e. "Rock of Takshaka." the great Naga King. Others, however, take it to represent the Pali Takkas'ila, i.e. the rock of the Takkas, a powerful tribe which anciently occupied the regions between the Indus and the Chenab (v. Journal of the Royal Asiatic Society, vol. xx. p. 343). The famous As'ôka, the grandson of Chandragupta (Sandrokottos), resided in Taxila during the lifetime of his father, Vindusara, as viceroy of the Paniab. About the beginning of the second century R.C. Taxila appears to have formed part of the dominions of the Graeco-Baktrian king, Eukratides,

126 B.C. it was wrested from the Greeks by the Sus or Abars, with whom it remained for about three-quarters of a century, when it was conquered by the Kushân tribe under the great Kanishka. In the year 42 A.D. it is said to have been visited by Apollonios of Tyana and his companion, the Assyrian Damis, who wrote a



FIG. 15.—EUKRATIDES.

narrative of the journey, which Philostratos professes to have followed in his life of Apollonios. In 400 A.D. it was visited by Fa-Hian, who calls it Chu-sha-shi-lo, i.e. "the severed head," the usual name by which Taxila was known to the Buddhists of India (v. Cunningham's Anc. Geog. of India, pp. 104-121).

NOTE J.—SITE OF ALEXANDER'S CAMP ON THE HYDASPÉS

It is a point of great importance to determine where the camp was situated which Alexander formed on reaching the Hydaspes, and which he made his headquarters till he effected the passage Without knowing this it cannot with certainty be decided at what point he made the passage or where he defeated Pôros, or where he founded the two cities, Nikaia and Boukephala, which he built after his victory. Such high authorities as Sir A. Burnes, General Court, and General Abbott have placed the camp at Jhilam, but Lord Elphinstone and General Cunningham prefer Jalalpûr, a place some thirty miles lower down the stream. These writers all drew their conclusions from personal knowledge of the localities concerned. Cunningham, who wrote later than the others, visited the Hydaspes in 1863, and in his Geography of Ancient India (pp. 157-179) gives an account of the scope and results of his investigations. He points out that Alexander in advancing from Taxila to the Hydaspês had two roads-one called the upper, which proceeded through a rich and fertile country, past Rawal Pindi, Manikyâla, and Rohtâs to Jhilam, and another called the lower, which proceeded, with an inclina-

tion to southward, to Dudhiâl, and thence by Asanot and Vang to Jalalpur. He then shows from Strabo and Pliny that Alexander must have advanced by the lower road. According to Strabo (XV. i. 32), "the direction of Alexander's march, as far as the Hydaspês, was, for the most part, towards the south; after that, to the Hypanis, it was more towards the east." if Alexander had taken the route by Jhilam he would have advanced in one continuous straight line, which is in direct opposition to the explicit statement of Strabo, which makes him deviate towards the south. Pliny again (vi. 21), quoting from Diognêtos and Baitôn, the mensores of Alexander, gives the distance from Taxila to the Hydaspês as 120 (Roman) miles. In comparing this distance with that from Shah-Dheri to Ihilam and Jalalpur respectively, we must reject Jhilam, which is no less than sixteen miles short of the recorded distance, while Jalalpur differs from it by less than two miles. The same author thinks that the camp probably extended for about six miles along the bank of the river from Shah Kabir, two miles to the north-east of Talâlpûr, down to Syadpûr, four miles to the west-south-west. this position the left flank of the camp would have been only six miles from the wooded promontory of Kotera, where he in-. tended to steal his passage across the river. The breadth of the Hydaspês at Jalâlpûr is about a mile and a quarter.

NOTE K .- BATTLE WITH POROS

To the accounts of this memorable battle given by Arrian and the four other writers translated in this volume, I here add the account of it given by Polyainos in his work On the Stratagems of War (II. ix. 22):

"Alexander, in his Indian expedition, advanced to the Hydaspes with intention to cross it, when Porus appeared with his army on the other side determined to dispute his passage. Alexander then marched towards the head of the river, and attempted to cross it there. Thither also Porus marched, and drew up his army on the opposite side. He then made the same effort lower down; there, too, Porus opposed him. Those frequent appearances of intention to cross it, without ever making one real attempt to effect it, the Indians ridiculed, and, concluding that he had no real design to pass the river, they became more negligent in attending his motions, when Alexander, by a rapid march gaining the banks, effected his purpose on barges, boats, and hides stuffed with straw, before the enemy had time to come up with him, who, deceived by so many feint

attempts, yielded him at last an uninterrupted passage. battle against Porus, Alexander posted part of his cavalry in the right wing, and part he left as a body of reserve at a small distance on the plain. His left wing consisted of the phalanx and his elephants. Porus ordered his elephants to be formed against him, himself taking his station on an elephant at the head of his left wing. The elephants were drawn up within fifty yards of each other, and in those interstices was posted his infantry, so that his front exhibited the appearance of a great wall; the elephants looked like so many towers, and the infantry like the parapet between them. Alexander directed his infantry to attack the enemy in front, while himself at the head of the horse advanced against the cavalry. Against those movements Porus ably guarded. But the beasts could not be kept in their ranks, and, wherever they deserted them, the Macedonians in a compact body pouring in closed with the enemy, and attacked them both in front and flank. The body of reserve, in the meantime wheeling round and attacking their rear, completed the defeat" (Shepherd's Translation).

Grote, referring to this battle, remarks that "the day on which it was fought was the greatest day of Alexander's life, if we take together the splendour and difficulty of the military achievement and the generous treatment of his conquered opponent." Military critics cannot point to a single strategical error in the whole series of operations conducted by Alexander himself, or his generals acting under his orders, from the time he encamped on the bank of the Hydaspes till the overthrow and surrender of Pôros. At the same time the courage and skill with which the Indian king contended against the greatest soldier of antiquity, if not of all time, are worthy of the highest admiration, and present a striking contrast to the incompetent generalship and pusillanimity of Darius. "The Greeks," says General Chesney, "were loud in praises of the Indians; never in all their eight years of constant warfare had they met with such skilled and gallant soldiers, who, moreover, surpassed in stature and bearing all the other races of Asia. . . . The Indian village community flourished even at that distant period, and in the brave and manly race which fought so stoutly under Porus twenty-two centuries ago we may recognise all the fine qualities of the Punjabi agrarian people of the present day, the gallant men who fought us in our turn so stubbornly, now the most valuable component of the Indian empire, and the best soldiers of its Oueen-Empress."

NOTE L.—THE KATHAIANS

The Kathaioi, it would appear from the text, inhabited the regions lying to the east of the Hydraôtês. Some writers. however, as Strabo informs us (XV. i. 30), placed their country in the tract between the Hydaspês and Akesinês, but this view is manifestly wrong. They are described by ancient authors as one of the most powerful nations of India. Their very name indicates their warlike propensities and predominance, for if it is not identical with that of the military caste, Kshatriya, it is at least a modified form of that word. Arrian subsequently (vi. 15) mentions a tribe of independent Indians whose name is a still closer transliteration of Kshatriva, the Xathroi, whose territories lay between the Indus and the lower course of the Akesinês. Strabo (XV. i. 30) notices some of the peculiar manners and customs of the Kathaians, such as infanticide, and Sati. Lassen has pointed out that their name is connected with that of the Kattia, a nomadic race scattered at intervals through the plains of the Panjab, but supposed to be the aborigines of the country and of Kolarian descent. Their name occurs in that of the province of Kâthiawâr, which now comprises the province of Gujerat.

NOTE M.—SANGALA

Sir E. H. Bunbury, referring to the uncertainty of the identifications of the tribes and cities of the Panjab mentioned by Alexander's historians, says: "While the general course of his march must have followed approximately the same line of route that has been frequented in all ages from the banks of the Indus to those of the Beas, his expeditions against the various warlike tribes that refused submission to his arms led him into frequent excursions to the right and left of his main direction. regard to these localities we have a general clue to guide us. The most important of these sites to determine would be that of Sangala, the capital of the Cathaeans, which, according to the narrative of Arrian, was situated between the Hydraotes and the Hyphasis. Hence it was placed by Burnes at Lahore, and by But on the other hand there are not wanting others at Umritsir. strong reasons for identifying Sangala with the Sakala of Indian writers, and this was certainly situated to the west of the Hydraotes, between that river and the Acesines" (Hist. of Anc. Geog. pp. 444, 445). This was the view of General Cunningham, who, taking Sakala or Sakala (the Sagala of Ptolemy's Geography) to be the name in Sanskrit of the place which the Greeks called Sangala, found

a site for it at Sånglawâla-Tiba, a small rocky hill with ruins upon it and with a large swamp at its base, and situated between the Râvi (Hydraôtês) and the Chenâb (Akesinês) at a distance of about sixty miles to the west of Lahore. This was no doubt the site of the S'akala of Sanskrit writers and of the She-kie-lo of the Chinese pilgrim Hwen Thiang, who visited the place in 630 A.D. it cannot have been the site of the Sangala of the Greeks, for, in the first place, according to the testimony of all the historians, that city lay between the Hydraôtês and the Hyphasis, and was attacked by Alexander after he had crossed the former river. meet this objection Cunningham assumes that Alexander must have recrossed the Hydraôtês on hearing that the Kathaians had risen in his rear. His thus turning aside from the direction of his march to make his rear secure is quite consistent with his usual practice, but the historians say nothing from which it can possibly be inferred that on this occasion he made any retrograde But again philology as well as history is adverse to this identification, for, as has lately been shown by M. Sylvain Lévi (Journal Asiatique, series viii. vol. xv. pp. 237-239), Sangala, in accordance with the rules of transcription, must be taken to represent not Sâkala, but Sâmkala. Now, just as in Diodôros and Curtius we find Sangala mentioned in connection with a king called Sôphytês, so in an Appendix to Pânini's Grammar, called the Gana-patha, Samkala is mentioned in connection with Saubhuta, which, in accordance with the rules of transcription and the Greek practice of designating Indian rulers after their territories, is evidently the name of the country over which Sôphytês ruled. This country, which was rich and prosperous, as its very name implies, lay between the Hydraôtês and the Hyphasis, probably in the district of Amritsar and towards the Arrian in his narrative of the campaign between these two rivers makes no mention of Sôphytês, or, as he calls him, Sôpeithes, but he afterwards refers to a king of this name whose dominions lay between the Hydaspês and Akesinês. was aware of the discrepancy of the accounts as to where the dominions of the Kathaians and King Sophytes were situated.

NOTE N .- ALEXANDER'S ALTARS ON THE HYPHASIS

These altars are mentioned by Pliny, who says (vi. 21): "The Hyphasis was the limit of the marches of Alexander, who, however, crossed it, and dedicated altars on the further bank." Pliny stands alone in placing these altars on the left bank of the river. The historians all place them on the right bank.

Philostratos states that Apollonios of Tvana on his journey into India in the second century of our aera, found the altars still subsisting and their inscriptions still legible. Plutarch affirms that in his days they were held in much veneration by the Praisians, whose kings, he says, were in the habit of crossing the Ganges every year to offer sacrifices in the Grecian manner upon them. It would however be unsafe to place much credit in either of these statements. The altars have been sought for in recent times, but not the slightest vestige of them has been discovered. Masson and some other modern writers place them on the Gharra (the united stream of the Vipas'â and the S'atadru (or Satlei), but this view, while otherwise exposed to serious objections, is upset by the fact alone that in ancient times the two rivers united at a point forty miles below their present junction. As Pliny (vi. 21) gives the distance from the Hyphasis to the Hesidrus (Satlei) along the Royal Road at 160 miles, it is evident that the altars must have been situated at a point high above the junction of these two rivers. V. de Saint-Martin is inclined to think that the altars may have been situated near a chain of heights met with in ascending the Beias, and known locally under the name of the Sekandar-giri, that is, "Alexander's mountain." These heights are at no great distance from Râjagiri, a small and obscure place, but supposed to represent Rajagriha mentioned in the Râmâyana as the capital of a line of princes called the As'vapati (or Assapati in Prakrit) who governed the Kekaya, or, as Arrian calls them in his Indika, the Kêkeoi, Lassen, followed by Saint-Martin, identified Sôpeithes as belonging to the line of The identification has been superseded by a princes indicated. better, but Saint-Martin's argument, as far as it concerns the position of the altars, is not thereby affected. Sir E. H. Bunbury considers that the point where Alexander erected the twelve altars cannot be regarded as determined within even approximate It appears probable, he thinks, that they were situated at some distance above the confluence of the two rivers, and not very far from the point where the Beas emerges from the We learn indeed, he adds, that throughout mountain ranges. his advance Alexander kept as near as he could to the mountains; partly from the idea that he would thus find the great rivers more easily passable, as being nearer their sources; partly from an exaggerated impression of the sterile and desert character of the plains farther south (Hist. of Anc. Geog. p. 444).

NOTE O.—VOYAGE DOWN THE HYDASPES AND AKESINES TO THE INDUS

From the point of embarkation at Nikaia (Mong) to the confluence of the united streams of the Panjab with the Indus, the distance in a straight line may be reckoned at about 300 Alexander in descending to this confluence had no sooner left the dominions of Pôros than he was engaged in a constant succession of hostilities with the riparian tribes. had no intention of leaving India as a fugitive. He must depart as a conqueror and master of all wherever he appeared. He had no wish, therefore, even had it been possible, to drop quietly down He must demand submission to his stream to the ocean. authority from all the tribes he might encounter on his way, and, if this were refused enforce it at the sword's point. These tribes were the bravest of the brave in India—the very ancestors of the Rajputras, or Rajputs, whose splendid military qualities have spread their fame throughout the world. Such of these tribes as inhabited the fertile regions adjacent to the rivers seemed to have settled in towns and villages and to have practised agriculture, while those that tenanted the deserts which extended far eastward into the interior led a half-wandering pastoral life, and subsisted as much on the produce of rapine as on the produce of their They were all proudly jealous of their flocks and herds. independence, and owned no authority but that of their proper chiefs. Though they were separated into distinct tribes, which were almost perpetually at feud, they were still able when confronted with a common danger to combine into formidable confederacies. In all times they have opposed to invasion a vigorous and sometimes a desperate resistance (v. Saint-Martin, Étude, p. 113).

NOTE P.—THE MALLOI AND OXYDRAKAI

The names of these two warlike tribes are very frequently conjoined in the narratives of the historians. In Sanskrit works they appear as the Mâlava and the Kshudraka, and a verse of the Mahâbhârata combines them in a single appellation, Kshudraka-mâlava. They are mentioned in combination by Pânini also as two Bahika people of the north-west. Arrian (Indika, c. iv.) places the Oxydrakai on the Hydaspês above its confluence with the Akesinês. It is doubtful, however, that this was their real position. Bunbury inclines to think that they lay on the east or left bank of the Satlej—the province of Bahawalpur—and that they may very well have extended as far as the junction

of the Satlei with the Indus and the neighbourhood of Uchh. General Cunningham, he adds, is alone in placing the Oxydracae to the north of the Malli. That author has, however, the Indika to support his view. Their name in the classics appears in various forms, Strabo and Stephanos Byz. calling them Hydrakai, Pliny Sydracae, and Diodôros Syrakousai. Strabo says they were reported to be the descendants of Bacchos because the vine grew in their country, and because their kings displayed great nomp in setting out on their warlike expeditions after the Bacchic manner (XV. i. 8). They are no doubt to be identified with the S'udras, whose name in early times did not denote a caste, as it did afterwards, but a tribe of aborigines, or, at all events, a tribe of non-Aryan origin. The final ka in the Greek form of their name is a common Sahskrit suffix to ethnic names given or withheld at random. The single combat between Dioxippos and a Macedonian bravo called Horratas took place after a great banquet at which Alexander entertained the envoys of the Oxydrakai.

The territory of the Malloi was of great extent, comprehending a part of the Doâb formed by the Akesines and the Hydraôtes, and extending, according to Arrian (Indika, c. iv.), to the confluence of the Akesines and the Indus. In the Mahabharata they figure as a great people, being there distinguished into the Eastern, Southern, and Western Mâlavas (Mahâbh. vi. 107). They are mentioned also in the inscription of Samudragupta (of the first half of the third century A.D.) among other peoples of the Panjab who were subject to the King of Madhya-desha (v. V. de Saint-Martin, Étude, pp. 116-120). "These two races," says Thirlwall (History of Greece, vii. 40), "were composed of widely different elements; for the name of one appears to have been derived from that of the Sudra caste; and it is certain that the Brahmins were predominant in the other. We can easily understand why they did not intermarry and were seldom at peace with each other." The feud, however, may have been one of race rather than of caste, though no doubt the distinctions of caste originated in difference of race.

NOTE Q.—THE CAPITAL OF THE MALLOI

Diodôros and Curtius assign this city to the Oxydrakai, but erroneously. General Cunningham identifies it with Multân and takes it to be also the capital of the Malloi "to which many men from other cities had fled for safety." Arrian seems, however, to indicate that the two places were distinct. V. de Saint-Martin inclines to identify the Mallian capital with Harrâpa (the Harapa

which Cunningham takes to be the city captured by Perdikkas). Multan is at present the capital of the province of the same name. which comprises pretty nearly the same territories as those occupied by the Malioi of the Greek historians. Multan is not situated on the Râvi now, but on the Chenâb, and at a distance of more than thirty miles below the junction of that river with the Ravi. This circumstance would be quite fatal to Cunningham's view if the junction had not shifted. But it has shifted, for in Alexander's time the rivers met about fifteen miles below Multân. channel (Cunningham says) still exists and is duly entered in the large maps of the Multan division. It leaves the present bed at Sarai Siddhû and follows a winding course for thirty miles to the south-south-west, when it suddenly turns to the west for eighteen miles as far as Multân, and, after completely encircling the fortress, continues its westerly course for five miles below Multan. It then suddenly turns to the south-south-west for ten miles, and is finally lost in the low-lying lands of the bed of the Chenâb. Even to this day the Râvi clings to its ancient channel, and at all high floods the waters of the river still find their way to Multan by the old bed, as I myself have witnessed on two occa-The date of the change is unknown, but was certainly subsequent to A.D. 713." From Arrian's narrative it would appear that Alexander occupied three days, one of which was spent in rest, in advancing from the city of the Brachmans to the city of the Malloi. The distance traversed would be thirty-four miles, if Cunningham's identification of the former city with Atâri and of the latter with Multan be correct, The city where Alexander was wounded appears from Arrian's account to have been at some distance from the Hydraôtês, and if so could not have been Multân.

NOTE R.—ALEXANDER IN SINDH

Arrian and the other historians of Alexander have treated very briefly and vaguely his campaign in the valley of the Indus. Hence it is difficult to trace the course of his operations as he descended from the great confluence at Uchh to Patala where the Indus bifurcates to form the Delta. The distance between these two points, if measured by the course of the river, may be estimated at nearly four hundred miles, yet we find, as Saint-Martin observes, that in the descent not a single distance is indicated, nor a single peculiar feature of the country described which might serve as a sign-post for the direction and guidance of our inquiries. It is at the same time difficult to reconcile the

discrepancies found to exist in the accounts transmitted to us. and altogether the search for identities must here mainly concern itself with the names of tribes. In determining how these tribes were collocated it is necessary to take cognisance of the changes which have taken place in the course of the Indus since Alexander's time. Captain M'Murdo was the first to call attention (in 1834) to these changes, which were not confined to the terminal course of the river, but extended more than two hundred miles above the Delta. He proved that up to the seventh century of our aera the main stream of the Indus, instead of following its present channel, pursued a more direct course to the sea some. sixty or seventy miles farther east than it now flows. channel, which leaves the present stream at some distance above Bhakar, passes the ruins of Alôr, and then proceeds directly towards the south nearly as far as Brahmanabad, above which it divides into two channels, one rejoining the present course above Haidarabad, while the other pursues a south-easterly course towards the Ran of Kachh. The voyage down the lower part of the course took place during the season of the inundation when the plains were laid far and wide under water, and the current was rapid and violent. As the march followed mainly the line of the river the country would appear to the Macedonians extremely rich, fertile, and populous, while the sterility of the regions that lay beyond the reach of the inundations would seldom be brought under their cognisance. In descending the river they could not fail to notice the contrast presented by the plains on its opposite banks, those on the east exhibiting a uniform expanse without any visible boundary, while those on the west were hemmed in by a great mountain rampart which in running southwards gradually approached the Indus till the roots of the hills were laved by its waters. The inhabitants would strike them as being more swarthy in their complexion than the men of the Paniab, from whom they differed also in their political predilections, as they preferred kingly government to republican independence, and allowed the Brahman to exercise a decisive influence over public life. The descent of the Indus by Alexander, as Bunbury remarks, may be considered as constituting a kind of aera in the geographical knowledge of the Greeks. It does not appear, he adds, that it was ever repeated; and while subsequent researches added materially to the knowledge possessed by the Greeks of the valley of the Ganges and the more easterly provinces of India, their information concerning the great river Indus and the regions through which it flows continued to be derived almost exclusively from the voyage of

Alexander and the accounts transmitted by the contemporary historians.

After leaving the great confluence the first tribe Alexander reached were the Sogdoi, who appear as the Sodrai in Diodôros, who states that Alexander founded among them on the banks of the river a city called Alexandreia in which he placed 10,000 inhabitants. The Sogdoi have been identified with the Sohda Raiputs who now occupy the south-east district of Sindh about Amarkot, but who in former times held large possessions on the banks of the Indus to the northward of Alôr. This place, though now only a scene of ruins, was formerly, before it was deserted by the river, one of the largest and most flourishing cities in all Saint-Martin takes it to have been the Sogdian capital, and thinks that the city which Alexander founded lay in its vicinity at Rôri, since right opposite to this place there rose in the middle of the river the rocky island of Bhakar, which presented every natural advantage for the site of a great fortress. Cunningham, however, would place the capital higher up stream, about midway between Alôr and Uchh, at a village which appears in old maps under the name of Sirwahi, and which may possibly represent the Seori of Sindh history and the Sodrai of Diodôros. In this neighbourhood lies the most frequented ghât for the crossing of the Indus towards the west vià Gandava and the Bolan Pass; and as the ghâts always determine the roads, it was probably at this point of passage Krateros recrossed the Indus when he was despatched with the main body of the army and the elephants to return home through the countries in which that Pass lay. The name Sodrai, some think, represents the Sanskrit S'údra which designates the servile or lowest of the four castes. If this be so, the Sodrai may be regarded as a remnant of the primitive stock which peopled the country before the advent of the Aryans (v. Lassen, Ind. Alt. ii. p. 174; Saint-Martin, Etude, pp. 150-161; Cunningham, Anc. Geog. of India, pp. 249-256).

NOTE S.—SINDIMANA

Sambus is called Sabus by Curtius, who, without giving the name of his capital, informs us that Alexander captured it by mining and then marched to rejoin his fleet on the Indus. The Greek name of this capital, Sindimana, has led to its identification with Sehwân, a site of very high antiquity. The great mound which was once its citadel has been formed chiefly of ruined buildings accumulated in the course of ages on a scarped rock at the end of the Lakki range of hills. Its water supply is at present

entirely derived from the Indus, which not only flows under the eastern front of the town, but also along the northern by a channel from the great Manchur Lake, which perhaps formerly extended up even to the city walls. The objection to this identification, that Sehwan's position on the Indus conflicts with the statement that Alexander had to march from Sindomana to reach that river, is removed by the fact that the Indus has changed its course since Alexander's time. Wilson derives the Greek Sindomana from what he calls a very allowable Sanskrit compound, Sindu-man, "the possessor of Sindh." Cunningham, however, would refer the name to Saindava-vanam or Sainduwan, "the abode of the Saindavas." v. his Anc. Geog. of India, pp. 263-266, and also Saint-Martin's Etude, p. 166, where it is stated that the name of Sambus is probably connected with that of the tribe called Sammah, whose chiefs have at different epochs played a distinguished part in the valley of the Indus. In Hindu mythology Samba is the son of Krishna. According to Plutarch, it was somewhere in the dominions of Sabbas that Alexander had his interview with the ten Indian gymnosophists. Sehwân is the Sewistan of the Arabs. According to Burton (writing in 1857), it is a hot, filthy, and most unwholesome place, with a rascally population (of 6000) which includes many beggars and devotees. v. his Sindh, p. 8. The population has since increased to upwards of 160,000.

NOTE T .- CITY OF THE BRACHMANS-HARMATELIA

This city of the Brachmans Cunningham takes to have been Brâhmana, or Brâhmanâbâd, which was ninety miles distant by water from Marija Dand, the point where he supposes Alexander rejoined his fleet after the capture of Sindimana. Brahmanabad was situated on the old channel of the Indus forty-seven miles to the north-east of Haidarabad or Nirankot, the Patala of ancient times. Shortly after the Mohammedan conquest it was supplanted by Mansûra, which either occupied its site or lay very near it, as, according to Ibn Haukal, the place was called in the Sindh language Bâmiwân. It was destroyed by an earthquake sometime before the beginning of the eleventh century. Its ruins were discovered at Bambhra-ka-thûl by Mr. Bellasis, whose excavations have shown conclusively the truth of the popular tradition which ascribed its downfall to an earthquake. Cunningham further thinks that Brahmanabad was the Harmatelia of Diodôros-the place where Ptolemy was wounded by the poisoned arrow. Harmatelia (he says) is only a softer pronunciation of Brâhma-thala or Brahmana-sthala, just as Hermes, the phallic god of the Greeks, is the same as Brahmâ, the original phallic god of the Indians. He thinks that the king whom Justin (xii. 10) calls Ambiger was no other than Mousikanos, whose dominions extended as far south as the Delta, Ambiger being his family name and Mousikanos his dynastic title (Geog. pp. 267-269). Saint-Martin, on the other hand, recognises Harmatelia in a place variously designated by Arab writers Armael, Armael, Armael, Armael, and Armatel, but of which the position is unknown (Étude, pp. 167, 168). In his ancient map of India Colonel Yule, who takes the same view as Saint-Martin, identifies Harmatelia with Bela.

NOTE U.—PATALA

The situation of Patala has been a fertile theme of controversy. Arrian seems, no doubt, to give here a clear indication of its position in saying that it stood near where the Indus bifurcates; but as this point has from time to time shifted, the controversy has turned mainly on the question where this point is to be fixed. The river bifurcates at present at Mottâri, which lies twelve miles above Haidarâbâd, and it has been known to bisurcate a little above, and also a little below Thatha, at Bauna also, and at As a matter of fact, these bifurcations no longer exist, except perhaps for a part of the year when the river is in flood and recurs to some of its old channels. It is not then surprising that various identifications have been proposed for Patala. was placed at Brâhmanâbâd by M'Murdo, Wilson, and Lassen; at Thatha by Rennell, Vincent, Ritter, and the two brothers, James and Sir Alexander Burnes; and at Haidarabad, the Nirankot of Arab writers, by Droysen, Benfey, Burton, Saint-Martin, Cunningham, and Bunbury. The arguments in favour of Haidarâbâd seem to be quite conclusive. They will be found stated at length in Saint-Martin's Étude (pp. 168-191), and Cunningham's Geography (pp. 279-287). One of the most cogent is that the dimensions of the Delta, as given by the Greek writers, are only justified if the apex of the Delta is taken to have been in Alexander's time at or near Haidarabad. If the apex had then been as high up as Bráhmanábád or as far down as Thatha, the size of the Delta would be as grossly exaggerated in the one case as it would be underrated in the other. The same conclusion is indicated in the information supplied to the late Dr. Wilson of Bombay by the Brahmans of Sehwan, that, according to their local legends, as recorded in their Sanskrit books,

Thatha was Déval, and Haidarabad Néran, and more anciently Patala was thought at one time to have been a transcription of the Sanskrit Pâtâla, the nether world, into which the sun descends at the end of his day's journey, and hence THE WEST; but a better etymology is the Sanskrit potala, "a station for ships," from pôta, "a vessel." The name of the Indian Delta was Patalênê. Haidarâbâd stands on a long flat-topped hill, and Patala, if this was its site, must have occupied a commanding position, the advantages of which, alike for strategy and commerce, Alexander would perceive at a glance. The main stream of the Indus now flows to the west of this position. In the second chapter of his Indika Arrian repeats the statement that the Indus enters the ocean by two mouths. Aristoboulos estimated the interval between them at 1000 stadia, but Nearchos at 1800. terval from the west to the east arm measures at present 125 The sea-front of the Egyptian Delta with which British miles. the Greeks compared that of the Indus Delta is not less than 160 miles. The Prince of Patala was called Moeris.

Note V.—Alexander's March through Gedrôsia-Pura

"No traveller," says Bunbury, referring to the interior of Mekran, "has as yet traversed its length from one end to the other in the direction followed by Alexander. So far as we can judge, he appears to have kept along a kind of plain or valley, which is found to run nearly parallel to the coast between the interior range of the Mushti (or Washati) hills and the lower ragged hills that bound the immediate neighbourhood of the sea-coast. line of route has been followed in very recent times by Major Ross from Kedj to Bela, and seems to form a natural line of communication, keeping throughout about the required distance (60 or 70 miles) from the coast [the distance required for maintaining communication with the fleet]. . . . This line of march so far as is yet known does not appear to traverse any such frightful deserts of sand as those described by the historians of Nor can the site of Pura . . . be determined with Alexander. It has been generally identified with Bunpoor (Banpûr), the most important place in Western Beloochistan, or with Pahra, a village in the same neighbourhood; but the resemblance of name is in this case of little value—poor signifying merely a town-while the remoteness of Bunpoor from the sea, and its position to the north of the central chain of mountains, which Alexander must therefore have traversed in order to reach it, present considerable difficulties in the way of this view " (Hist. of

Anc. Geog. pp. 519-520). Strabo, in his chapter on Ariana, narrates in graphic detail, like Arrian, the sufferings experienced by the Macedonians in passing through Gedrôsia. The summer, he says, was purposely chosen for leaving India, since rains then fall in Gedrôsia, filling the rivers and wells which fail in winter. Alexander kept at the utmost from the sea not more than 500 stadia in order to secure the coast for his fleet. The army was saved by eating dates and the marrow of the palm-tree, but many persons were suffocated by eating unripe dates.

To account for the surprising length of time (60 days) occupied on this march, which could not have exceeded 400 English miles, we must suppose that the troops were obliged to make frequent halts at places where water was procurable. Strabo says that it was found necessary on account of the watering-places to make marches of two, four, and even sometimes of six hundred stadia generally during the night. The land distances, like the sea distances of Nearchos, seem to have been grossly exaggerated. The march of Semiramis through this desert and that of Cyrus seem to be mythical. Alexander's loss in men during the march must have been exaggerated by the historians, as he brought the bulk of his army with him to Pura.

NOTE W .- INDIAN SAGES

According to Megasthenes the Indian sages were divided into two sects, Brahmans and Sarmans. There was besides a third sect, described as quarrelsome, fond of wrangling, foolish and boastful. The Brahmans, he says, were held in higher esteem than the Sarmans because there was more agreement in their doctrines. Among the Sarmans the Hylobioi (living in woods) were held in most honour, and next to them the physicians, who are mendicants and also ascetics, like the class above them and the class below them, which consisted of sorcerers and fortune-Megasthenes has related at some length the nature of the opinions and practices of all these sects, and Duncker considers that in all essential points his accounts agree with the native authorities, though the view taken may be here and there too favourable, in some points too advanced, in others not sufficiently discriminating. "It is true," he says, "that the Brahmans and the initiated of the Enlightened (Buddhists), the S'ramanas, are confounded in the order of the sages; this is shown by the statement that any one could enter into this order. . . . In the description of the life of the ascetics and wandering sages, the Brahmans and Bhikshus (mendicants) are again confounded, and

if the Greeks tell us that the severe sages of the forest were too proud to go to the court at the request of the king, the statement holds good according to the evidence of the Epos of the Brahmanic saints, and the Sutras of the great teachers among the Buddhists. In the examination of the doctrines of the Indian sages, Megasthenes distinguished the Brahmans and the Buddhists, inasmuch as he opposes the less-honoured sects to the first, and declares the Brahmans to be the most important. From his whole account it is clear that at his date, i.e. about the year 300 B.C., the Brahmans had distinctly the upper hand. But, according to him, the S'ramanas took the next place to the Brahmans among the less-honoured sects. Among the Buddhists S'ramana is the ordinary name for their clergy" (Hist. of Antiq. pp. 422-424).

NOTE X .- THE INDIAN MONTH

Curtius apparently means that the Indians mark time, not by taking a month to be the period from full moon to next full moon, but from new moon to full moon. "The year of the Indians (says Duncker) was divided into 12 months of 30 days; the month was divided into two halves of 15 days each, and the day into 30 hours (muhurta). In order to bring this year of 360 days into harmony with the natural time, the Brahmans established a quinquennial cycle of 1860 lunar days. Three years had 12 months of 30 lunar days; the third and fifth year of the cycle had 13 months of the same number of days. The Brahmans do not seem to have perceived that by this arrangement the cycle contained almost four days in excess of the astronomical time, and indeed they were not very skilful astronomers" (v. his History of Antiquity, iv. 283, 284). According to Weber this system of calculating time was borrowed from the Babylonians, but Max Müller and learned Hindus hold it to be indigenous. The Indian name for the half of a lunar month is paksha. The half from new moon to full moon was called at first pûrva (fore), and afterwards s'ukla (bright); the other half was called apara (posterior), and afterwards krishna (dark). Le Clerc concludes his criticism of this passage thus: "Matthaeus Raderus endeavours to explain Curtius as if he designed to demonstrate that one month began and was understood to commence a little after the change to the full moon, and the next, from the time when she began to decrease to the next change. This, indeed, ought to be his meaning; but it is strangely expressed, when he tells us that the moon begins to show herself horned on the sixteenth day, when 'tis evident she does not appear so till about seven days after full

moon. But before Raderus, Thomas Lydiat had tried to solve the matter otherways. However, Scaliger, in his *Prolegomena* to his *Canones Isagogicae*, p. 11, has plainly showed that Lydiat neither understood Curtius nor Curtius the author which he copied from. The ancient Persians counted 15 days to each of their months, and 24 of these months to the solar year, before the introduction of Mohammedism, as John Chardin evidently demonstrates in his *Itinerarium Persicum*, tome xi. p. 14, quarto" (v. Rooke's *Arrian*, p. 12).

NOTE Y .-- BATTLE WITH POROS

Mr. Heitland has the following note on this passage: "Arrian (v. 16, sec. 2) tells us that Alexander was making a flanking movement $(\pi a \rho \eta \lambda a \nu \nu \epsilon \nu)$ with the bulk of his cavalry to attack the enemy's left wing. He then goes on (sec. 3): Against the right wing he sent Koinos at the head of his own regiment of horse and that of Dêmêtrios, and ordered him, when the barbarians on seeing what a dense mass of cavalry was opposed to them, should be riding along to encounter it, to hang close upon their rear, a hard passage, it is true, but one which need not be unintelligible to any one who bears in mind that Alexander's movement was a flanking one, and reads with care the description of his attack in c. 16, sec. 4, and c. 17, sec. 1, 2. The situation is this: Alexander was not himself in position on the right wing, but put Coenus there with some of the cavalry, while he himself with the main body made the flanking movement. This he did with speed, so as to take the Indian horse in flank, before they had time to change their front and meet him. They tried to execute this movement, but had not time; and while they were in the confusion thus brought about, Coenus fell upon what had been their front, but was now their disordered flank. Whether the Indian horse from their right wing was brought over to succour that on their left or not, does not affect the probable position of The one difficulty in the way of this explanation is the presence, according to Arrian, 15, sec. 7, of the war-chariots in front of the Indian horse. But it seems easier to suppose that Coenus was able to elude these clumsy adversaries than that Alexander expected him to see from the Macedonian left the right moment for his own charge, and then wheel round the rear of the whole Indian army and execute his orders opportunely. Diodorus, xvii. 88, says: The Macedonian cavalry began the action, and destroyed nearly all the chariots of the Indians.² If this

¹ Quoted by Heitland in the original.

refers, as I think it does, to the beginning of the main battle, the chief objection is removed" (Alexander in India, pp. 122, 123). This explanation is different from that offered by Moberly, as the reader will see by referring to my note on Arrian, p. 104, n. 2.

NOTE Z .- INDIAN SERPENTS

Diodôros gives the length of the serpents at sixteen cubits, or about twenty-four feet. Ailianos also gives this as their length. He says (xvii. 2): "Kleitarchos states that about India a serpent sixteen cubits long is produced, but mentions there is another kind which differs in appearance from the rest. They are many sizes shorter, and display to the eve a variety of colours, as if they were painted with pigments. Stripes extend from the head to the tail, and are of various colours, some tinted like bronze, some like silver, some like gold, while others are crimson. same writer notices that their bite proves very quickly fatal." Arrian in his Indika (c. 15) states on the authority of Nearchos that there are serpents in India spotted and nimble in their movements, and that one was caught which measured about sixteen cubits, though the Indians alleged that the largest snakes were much larger. Nearchos adds that Alexander summoned to his camp all the Indians most expert in the healing art, and that these succeeded in curing snake-bites, to find a remedy for which quite baffled the skill of all the Greek physicians. relates (XV. i. 28), that Abisaros, as the ambassadors he sent to Alexander reported, kept two serpents, one of 80 cubits, and the other, according to Onesikritos, of 140 cubits in length: but Strabo no more believed in this land-serpent than we do in the sea-serpent, for he adds that Onesikritos might as well be called the master-fabulist as the master-pilot of Alexander. afterwards says that Aristoboulos saw a snake nine cubits and a span long, and that he himself while in Egypt had seen another of the same length which had been brought from India. thenes wrote that serpents in India grow to such a size that they swallow deer and oxen whole. He referred no doubt to the The python of the Sunderbuns about the mouths of the Ganges are known to swallow deer whole. The Elzevir editor of Curtius cites statements about the size of Indian serpents which leave the extravagant estimate of Oneskritos far Thus Maximus Tyrius (Dissert. 38) says: "Taxiles behind. showed Alexander various wonders, and among these was a very large animal sacred to Bacchus, to which the Indians every day

immolated victims. This animal was a serpent (*draco*), of such a size that it equalled five acres of land."

NOTE Aa.-Indian Peacocks

The peacock (mayura) abounds in India especially in the forests at the foot of the Himalayas. Ailianos has several notices of it in his work on animals. In Book v. 21, after he has described its habits, and the pride it takes in displaying its gorgeous plumage, he states that it was brought into Greece from the barbarians. Being for a long time rare, it was exhibited at the beginning of each month to the men and women of Athens who were lovers of the beautiful. The charge for admission to the spectacle was a considerable source of gain. The price of a pair (cock and hen) was a thousand drachmas (or about £40 of our money). Alexander the Macedonian, on seeing these birds in India, was so struck with admiration of their beauty that he denounced the severest penalties against any one who should kill them. In Book xvi, 2 he notes that the Indian peacocks are the largest to be anywhere found. xiii. 18 he says: "In the palace where the greatest of all the Indian kings resides, besides many things else which excite admiration, eclipsing the splendour alike of Memnonian Sousa and all the boasted magnificence of Ekbatana, there are reared in the Royal Park tame peacocks and tame pheasants. . . . Within that park are shady groves, grassy meads planted with trees, and bowers woven by the craft of skilful woodmen. genial withal is the climate, that the trees are ever green, and never show signs of age, nor even shed their leaves. Some are native to the soil, while others which are brought with great care from foreign parts, contribute to enhance the beauty of the landscape. Not the olive, however, which is neither indigenous to India, nor thrives if brought into it. The park is therefore frequented by wild birds as well as by the tame. They seek its groves from choice, and there build their nests and rear their young. Parrots too are bred there, which, flitting to and fro, keep hovering around the king. Notwithstanding they are so numerous, no Indian will eat them, for they regard them as sacred, while the Brahmans esteem them above all other birds, and with good reason, since the parrot alone with a clear utterance repeats the words of human speech." In xi. 33 he tells a story about a peacock of extraordinary size and beauty, which had been sent from India as a present to the King of Egypt, who thereupon dedicated the bird to Jupiter, the guardian god of his

capital city. His work has several other passages which refer to the peacock; but as these have no bearing upon India we do not cite them. The bird was introduced into Greece long before Alexander's time, for Dêmos, the friend of Perikles, reared peacocks at Athens, which many people came from Lacedaemon and Thessaly to see, as we learn from Athenaios, ix. 12. It is said that peacocks were first introduced into Greece from Samos.

NOTE BO .-- INDIAN DOGS

A breed of dogs, large, powerful, and of untamable ferocity, is still found in the parts of India here mentioned. Pliny, speaking of these Indian dogs, ascribes their savage disposition to the cause mentioned by Diodôros, the tiger blood that runs in their The Indians, he says (viii. 40), assert that these dogs are begotten from tigers, for which purpose the bitches when in heat are tied up amid the woods. They think that the whelps of the first and second brood are too ferocious, but they rear those of the third. Ailianos (viii. 1) varies this statement by saying that tigers are the offspring of the first and second connection, but dogs of the third. He then proceeds thus: "Dogs that boast a tiger paternity disdain to hunt deer or to enter into an encounter with a wild boar, but delight to assail the lion as if to show their high pedigree. So the Indians gave Alexander, the son of Philip, a proof of the strength and mettle of these dogs in the manner following: They let go a deer, but the dog never stirred; then a boar, but he still remained impassive. Then they tried a bear, but even this failed to rouse him to action. they let go a lion. Then the dog fired with rage, as if he now saw a worthy antagonist, did not hesitate for a moment, but flew to encounter him, gripped him fast, and tried to strangle him. Then the Indian who provided this spectacle for the king, and who knew well the dog's capacity of endurance, ordered his tail to be cut off. It was accordingly cut off, but the dog took not the least heed. The Indian ordered next one of his legs to be cut off. This was done, but the dog held to his grip as tenaciously as at first, just as if the dismembered limb were not his own, but belonged to some one else. The remaining legs were then cut off in succession, but even all this did not in the least make him relax the vigour of his bite. Last of all, his head was severed from the rest of his body, but even then his teeth were seen hanging on by

the strength of the tiger and of huge body" (Dunck. iv. p. 403).

¹ The Râmdyana (ii. 70. 21) mentions among the Kaikeyas, "the dogs bred in the palace, gifted with

the part he had first gripped, while the head dangled aloft still clinging to the lion, though the original biter no longer existed. Alexander was very painfully impressed by what he saw, being lost in admiration of the dog, since after giving proof of his mettle he perished in no cowardly fashion, but preferring to die rather The Indian, seeing the king's than to let his courage give way. vexation, gave him four dogs like the one that was killed. was much gratified with the gift, and gave in return a suitable Toy at the possession of the four dogs soon obliterated from the mind of Philip's son his sorrow for the other." The same author writes nearly to the same effect in the nineteenth chapter of his fourth book: "I reckon Indian dogs among wild beasts, for they are of surpassing strength and ferocity, and are the largest of all dogs. This dog despises other animals, but fights with the lion, withstands his attacks, returns his roaring with baying, and gives him bite for bite. In such an encounter the dog may be worsted, but not till he has often severely galled and wounded the lion. The lion is, however, at times worsted by the Indian dog and killed in the chase. If a dog once clutches a lion, he retains his hold so pertinaciously that if one should even cut off his leg with a knife he will not let go, however severe may be the pain he suffers, till death supervening compels him." Aristotle, in his History of Animals (viii. 28), refers to these Indian dogs and the story of their tigrine descent. Even an earlier mention of them is to be found in Xenophon (Kvn. c. 10). We may hence infer that their fame had spread to Greece long before Alexander's time. Marco Polo mentions a province in China where the people had a large breed of dogs so fierce and bold that two of them together would attack a lion-an animal with which that province abounded (Yule's ed. ii. pp. 108, 109).

NOTE CA-THE GANGARIDAL

This people occupied the country about the mouths of the Ganges, and may best be described as the inhabitants of Lower Bengal. The likeness of their name to that of the Gandaridai, the people of Gandhâra, whose seats were in the neighbourhood of the Indus and the Kôphên or Kâbul river, has been the source of much confusion and error. Fortunately the notice of them in the *Indika* of Megasthenes has been preserved both by Pliny and Solinus, from whom we learn that they were a branch of the great race of the Calingae, that their capital was Parthalis (Bardwan?), and that their king had an army of 60,000 foot, 1000 horse, and

700 elephants, which was always ready for action (Pliny, vi. 18; Solin. 52). They are mentioned in Ptolemy's Geography as a people who dwelt about the mouth of the Ganges and whose capital was Gangê. The name of the Gangaridai has nothing corresponding with it in Sanskrit, nor can it be, as Lassen supposed, a designation first invented by the Greeks, for Phegelas used it in describing to Alexander the races that occupied the regions beyond the Hyphasis. According to Saint-Martin, their name is preserved in that of the Gonghris of S. Bihâr, with whom were connected the Gangavis of North-Western and the Gangrar of Eastern Bengal. These designations he takes to be but variations of the name which was originally common to them all. Wilford, in his article on the chronology of the Hindus (Asiat. Res. v. p. 260), says that "the greatest part of Bengal was known in Sanskrit under the name of Gancaradesa, or 'country of Gancara,' from which the Greeks made Gangari-das." But this view The Gangaridai must be rejected on the same ground as Lassen's. are mentioned by Virgil, Georg. iii. 1. 27. As their king, at the time when Megasthenes recorded the strength of the army which he maintained, was subject to Magadha, we may infer that Sandrokottos treated the various potentates who submitted to his arms as Alexander treated Taxiles and Pôros, permitting them to retain as his vassals the power and dignity which they had previously enjoyed.

NOTE Dd.—THE PRASIOI

The Sanskrit word Prachyas (plur. of Prachya, "eastern") denoted the inhabitants of the east country, that is, the country which lay to the east of the river Sarasvati, now the Sursooty. which flows in a south-western direction from the mountains bounding the north-east part of the province of Delhi till it loses itself in the sands of the great desert. The Magadhas, it would seem, had, before Alexander's advent to India, extended their power as far as this river, and hence were called Prâchyâs by the people who lived to the west of it. They are called by Strabo, Arrian, and Pliny, Prasioi, Prasii; by Plutarch, Praisioi; by Nikolaös Damask., Praiisioi; by Diodôros, Brêsioi; by Curtius, Pharrasii; by Justin, Praesides. Ailianos in general writes Praisioi like Plutarch, but in one passage where he quotes Megasthenes, he transcribes the name with perfect accuracy in the adjective form as Praxiakê. General Cunningham does not agree in referring the name to Prachya, as all the other modern writers do, but takes Prasii to be only the Greek form of Palasiya or Parâsiya, a "man of Palâsa or Parâsa," a name of Magadha of which Palibothra was the capital. This derivation, he says, is supported by the spelling of the name given by Curtius, who calls the people Pharrasii, an almost exact transcript of Parâsiya (see his Ancient Geog. of India, p. 454). His view, we think, is hardly destined to supplant the other. Ptolemy describes in his Geography a small kingdom with seven cities which he locates in the regions of the upper Ganges, and calls Prasiakê. Kanoge is one of these cities, but Palibothra is not in the number, appearing elsewhere as the capital of the Mandalai. One is at a loss to understand what considerations could have led Ptolemy to push the Prasians so far from their proper seats and transfer their capital to another people.

NOTE Ec.—THE SIBI

The Sanskrit word S'ivi denotes a country, the inhabitants of which, Sivayas, may be the Sibi of Curtius and Diodôros. The Sibi inhabited a district between the Hydaspês and the Indus, and their capital stood at a distance of about thirty miles from the former river, and, as appears from Diodôros, above its confluence with the Akesines. As they were clad with the skins of wild beasts and were armed with clubs, they reminded the Greeks of Herakles, who was similarly dressed and armed, and thence arose the legend that the Sibi were the descendants of the followers of that wandering hero. The truth, however, is that the Sibi represent one of the chief aboriginal tribes of the regions The Sanskrit poems and the Pauranik traditions of the Indus. give this great tribe its real name S'ibi, and represent it as one of the important branches of the race which originally peopled all the north-western region. According to Moorcroft, the inhabitants of the district of Bimber are called Chibs, while Baber in his Memoirs had mentioned a people so named as belonging to the Arrian does not expressly mention Alexander's same parts. expedition against the Sibi in his History, but in his Indika (c. 5) he thus refers to them: "So also when the Greeks came among the Sibai, an Indian tribe, and observed that they wore skins, they declared that the Sibai were descended from those who belonged to the expedition of Herakles, and had been left behind; for besides being dressed in skins, the Sibai carry a cudgel and brand on their oxen the representation of a club." In the ordinary texts of Curtius the Sibi appears as the Sobii, and in Justin as the Silei. They are mentioned in the History of Orosius (iii. 19), along with a people called Gessonae, who are evidently the people called by Diodôros the Agalassi.

NOTE Ff.—THE AGALASSIANS

Curtius does not give the name of the people whom Alexander proceeded to attack after he had received the submission of the Sibi, but it is supplied by Diodôros, who calls them Agalasseis. Saint-Martin says (Etude, p. 115) that they adjoined the eastern side of the Sibi and occupied the country below the junction of the Hydaspês and Akesinês. Though Agalassi is the most commonly received reading of their name, yet there are many variant readings of it, especially in the manuscripts and editions of Justin, where we find Agesinae, Hiacensanae, Argesinae. Agini. Acensoni, and Gessonae. The last form occurs also in the History of Orosius (iii. 19), where the people it designates are mentioned along with the Sibi. The original name to which these may be referred is probably Arjunayana. This name occurs between that of the Malava (Malloi) and that of the Yaudheyas on the Pillar at Allahabad, whereon Samudragupta, who reigned towards the end of the 4th century A.D., inscribed the names of the countries and peoples included in his dominions. The Arjunavana are mentioned also by the Scholiast of Pânini, and in the geographical list which Wilford compiled from the Varaha Arrian in his Indika (c. 4) calls the people situated Sanhita. at the junction of the Hydaspês and Akesinês the Arispai (Ibid. p. 116, and footnotes).

NOTE Gg.-TIDES IN INDIAN RIVERS

Several Indian rivers present the tidal phenomenon called the bore, the most celebrated being those of the Brahmaputra, the Ganges, the Nerbada, and the Indus. The bore is sometimes many feet in height, and the noise it makes in contending against the descending stream frightful. The bore which rushes up the Hughli has a speed of about seventeen or eighteen miles per hour. A vivid description of the tide or bore of the Nerbada has been given by the author of the Periplus. he says (c. 45), "has everywhere an abundance of rivers, and her seas ebb and flow with tides of extraordinary strength, which increase both at new and full moon, and for three days after each, but fall off intermediately. About Barygaza (Bharoch) they are more violent than elsewhere; so that all of a sudden you see the depths laid bare and portions of the land turned into sea, and the sea where ships were sailing but just before turned without warning into dry land. The rivers, again, on the access of floodtide rushing into their channels with the whole body of the sea. are driven upwards against their natural course for a great many miles with a force that is irresistible." In c. 46, after explaining how dangerous these tides are to ships navigating the Nerbada, he thus proceeds: "But at new moons, especially when they occur in conjunction with a night tide, the flood sets in with such extraordinary violence that on its beginning to advance, even though the sea be calm, its roar is heard by those living near the river's mouth, sounding like the tumult of battle heard in the distance, and soon after the sea with its hissing waves bursts over the bare shoals."

NOTE HA .- INDIAN PHILOSOPHERS

Arrian has given the account here promised of the Indian sages, whom he calls Sophists, in the eleventh chapter of his They formed the highest and most honoured of the seven castes into which, he says, Indian society was divided. His account is, however, very meagre compared with that which Strabo, quoting from the same authority, Megasthenes, has given in the fifteenth book of his Geography. We may subjoin a notice of the more important points. The philosophers were of two kinds, the Brachmanes and the Garmanes (S'ramanas, i.e. Buddhist ascetics). The Brachmans were held in greater repute, as they agreed more exactly in their opinions. They lived in a grove outside the city, lay upon pallets of straw and on skins, abstained from animal food and sexual intercourse. After living thirtyseven years in this manner each individual retired to his own possessions, led a life of greater freedom, and married as many wives as he pleased. They discoursed much upon death, which they held to be for philosophers a birth into a real and happy They maintained that nothing which happens to a man is bad or good, opinions being merely dreams. On many points their notions coincided with those of the Greeks. They said, for instance, that the world was created and liable to destruction. that it was of a spheroidal figure, and that its Creator governed it and was diffused through all its parts. They invented fables also, after the manner of Plato, on the immortality of the soul, punishments in Hades, and similar topics. Of the S'ramanas the most honourable were the Hylobioi. These, as their name imports, lived in woods, where they subsisted on leaves and wild They were clothed with garments made of the bark of trees, and abstained from commerce with women and from wine. The kings held communication with them by messengers, and through them worshipped the divinity. Next in honour to the Hylobioi were the physicians, who cured diseases by diet rather

than by medicinal remedies, which were chiefly unguents and cataplasms. See XV. i. 58-60.

Arrian, in the opening chapters of the seventh book of his *Anabasis*, gives an account of Alexander's dealings with the Gymnosophists of Taxila which agrees in substance with that given by Strabo (XV. i. 61-65) based on the authority both of Aristoboulos and Onesikritos, the latter of whom was sent by Alexander to converse with the gymnosophists. For the details see Biog. Appendix, s.v. Kalanos.

NOTE Ii.—SUTTEE (Diod. Note 12).

But Diodôros, in a subsequent part of his history (xix. 33), relates that the law had been enacted because of the great prevalence of the practice of wives poisoning their husbands. In c. 34 he states that the two widows of Kêteus, an Indian general who fell in the great battle in Gabienê between Eumenes and Antigonos, contended for the honour of being burned on the funeral pile of their husband, and that the younger was selected for the distinction, because the elder, being at the time with child, was precluded by law from immolating herself. Strabo says (XV. i. 62) that Aristoboulos and other writers make mention of Indian wives burning themselves voluntarily with their husbands.

From this it would appear that this cruel practice, known as Suttee (Sansk. satt, "a devoted wife"), which was suppressed by the humanity of the Indian Government in the days of Lord Bentinck, was one of high antiquity, but Mr. R. C. Dutt, in his able and learned work on Civilisation in Ancient India, assigns a much later date to its origin. He says (vol. iii. 199) that the barbarous rite was introduced centuries after Manu, whose Institutes, he thinks, were compiled within a century or two before or after the Christian aera. In a subsequent passage (p. 332) he states that Suttee was originally a Scythian custom, and was probably introduced into India by the Scythian invaders who poured into India in the Buddhist age (from 242 B.C. to 500 A.D.), and formed ruling Hindu races later on. There can be no doubt that Suttee was a Scythian practice. Their kings were entombed with sacrifices both of beasts and of human beings of both sexes, as we see from what Herodôtos relates in the seventy-first chapter of his fourth book. Still the statement of Diodôros shows that several centuries before the Skythian invasions of India took place Suttee was an established institution among a race of the purest Aryan descent such as were the Kathaians—a people whose name shows they were Kshatriyas. The Hindus themselves believe that the custom was of the very highest antiquity, and that a text of the *Rig-veda* sanctioned its observance. It has been discovered, however, that the text in question has been falsified and mistranslated, and that in point of fact no mention is found of the custom in Sanskrit literature till the Pauranik period, the beginning of which Mr. Dutt assigns to the sixth century of our aera.

NOTE K. .- ANCIENT INDIAN COINS

The following remarks on the ancient coinage of India are extracted from two papers contributed by Mr. W. Theobald to the Journal of the Asiatic. Society of Bengal, Nos. III. and IV. of 1890, under the title Notes on some of the Symbols found on the Punch-marked Coins of Hindustan:—" The punch-marked coins," he says, "though presenting neither kings' names, dates, nor inscriptions of any sort, are nevertheless very interesting not only from their being the earliest money coined in India, and of a purely indigenous character, but from their being stamped with a number of symbols, some of which we can with the utmost confidence declare to have originated in distant lands and in the remotest antiquity. The punch used to produce these coins differed from the ordinary dies which subsequently came into use in that they



Fig. 16.—Antimachos.

covered only one of the many symbols usually seen on their pieces. Some of these coins were round and others of a rectangular form. The great bulk of these coins is silver (but some copper, and others gold). Some coins are formed of a copper blank thickly covered with silver before receiving the impression of the punches, and this contemporary sophistication of the currency is found to occur subsequently in various Indian coinages, in the Graeco-Bactrian of the Panjab, the Hindu kings of Cabul,

etc." Mr. Theobald thinks we may regard these pieces as a portion of those very coins (or identical in all respects) which the Brahman Chânakya, the adviser of Chandragupta, with the view of raising resources, converted, by recoining each *Kahapana* into eight, and amassed eighty kotis of *Kahapanas* (or Kârshâpanas). Mr. Theobald holds that the square coins, both silver and copper,



FIG. 17.—AGATHOKLES.

struck by the Greeks for their Indian possessions belong to no Greek national type whatever, but are obviously a novelty adopted in imitation of an indigenous currency already firmly established in the country. He adduces by way of proof the testimony of Curtius, where he states that Taxiles offered Alexander eighty talents of coined silver (signati argenti). What other, he asks, except these punch-marked coins could these pieces of coined silver have been? The name, he then adds, by which these coins are spoken of in the Buddhist Sutras about 200 B.C. was



Fig. 18,—Helioklês.

"purana" = old, whence General Cunningham argues that the word old, as applied to the indigenous Karsha, was used to distinguish it from the new and more recent issues of the Greeks. Mr. Vincent A. Smith writes to the same effect. He considers the artistic coins to be of Greek origin, but holds that the idea of coining money, and the simple mechanical processes for rude

coins, were not borrowed from the Greeks. It is, he thinks, impossible to prove that any given piece is older than Alexander, though some primitive coins may be older. The oldest Indian coins to which a date can be assigned are, in his opinion, those issued by Sôphytes, the contemporary of Alexander. The general adoption of Greek, or Graeko-Roman types of coinage, he assigns to the first century as a result of the Indo-Skythian



FIG. 19.-APOLLODOTOS.

invasions. Roman coins, it is well known, are found in all parts of India. In Indian writings the Roman dênârius appears in the form dînâra, and the Greek drachmê (which was about equivalent in value to the denarius) in the form dramma. The subject of the Indo-Greek coinage is discussed in A. v. Sallet's Die Nachfolger Alexanders.

NOTE LL.-AN AS OKA INSCRIPTION

Transliteration..... yu Ichha shavabhu shayama shamachaliyam madava ti. Iyam

Devânam Piyeshâ ye dhammavijaye she cha punâ ladhe Devânam Pi . . . cha


shaveshu cha ateshu a shashu pi yojanashateshu ata Atiyoge nama Yona laja palam cha tena

Amtiyogena chatali 4 lajane Tulamaye nama Amtekine nama Maka na ma Alikyashudale nama, nicham Choda-Pamdiya avam Tambapamniya hevameva hevameva

Hidâlâjâ. Vis'a-Vaji-Yona-Kambijeshu Nâbhake Nabhaparhtishu Boja-Pitinikyeshu

Adha-Puladeshu shavata Devanam Piyasha dhammamanushathi anuvatamti.

Translation.—The following is considered of the highest importance by the God-beloved, namely Conquest by law; this Conquest, however, is made by the God-beloved as well here



K. DO. -- AS OKA INSCRIPTION.

(in his own kingdom) as among all his neighbours, even as far as six hundred yojanas (leagues), where the King of the Yonas (Greeks), Antiyoka by name, dwells; and beyond this Antiyoka where the four kings, Turamaya by name, Antikina by name, Maka by name, Alikasudara by name (dwell farther away) in the south, where the Chodas and Paindas (Pandyas) (dwell), as far as Tambapanini (Ceylon) (where) the Hida king (dwells). Among the Vis'as, the Vajris (Vrijis), the Yonas (Greeks), the Kamboyas (Kâbulîs), in Nâbhaka of the Nâbhitis, among the Bhojas, the Pitinikas, the Andhras and the Puladas (Pulindas), the teaching of the law of the God-beloved is universally followed.

This remarkable edict is found inscribed at four different places: Shahbazgarhi in Yusufzai, Mânsahra in Hazâra of the Panjâb, Kâlsi above Dehra Dûn, and Girnâr in Kathiawâr. In the first two places the character employed is the Karoshtri, that is, the Baktrian Pali, and in the other two the Indian Pali. It is the Kâlsi inscription which is copied in the illustration. By the God-beloved (Piyeshâ or Piyadasi) is meant As'ôka himself. The Grecian kings named in the inscription have already been identified (p. 52), with the exception of Alikyashudale, who is taken to be Alexander, King of Epeiros. v. Senart's Les Inscriptions de Piyadasi and Epigraphia Indica, vol. ii.

BIOGRAPHICAL APPENDIX

ABISARES is called by Arrian the King of the Indian Mountaineers, and may perhaps be not improperly described as the King of Kâs'mîr. His name is derived from that of his kingdom, Abhisâra, which designated the mountainous country to the east of the Indus now known as Hazâra, a name in which some traces of the old seem to survive. After the fall of Mazaga, he sent troops across the Indus to aid the inhabitants in resisting Alexander. He sent embassies, however, to the conqueror both before and after the defeat of Pôros, whom he inclined to succour. Alexander allowed him to retain his kingdom, and when he died appointed his son to succeed him, as we learn from Curtius X. i.

AGGRAMMES.—-See Xandrames.

ALKETAS was the brother of Perdikkas, who, after Alexander's death, assumed the regency of the empire. He was the son of Orontes, a Macedonian of the province of Orestis. He is first mentioned by Arrian as commander of one of the brigades which Alexander, towards the close of his Baktrian campaigns, despatched under Krateros into the country of the Paratakenians, who still held out against him. He is next mentioned in connection with the siege of Mazaga and Ora. When Alexander crossed the Hydaspês to encounter Pôros. Alketas remained behind in the camp with Krateros. After Alexander's death Alketas supported the cause of his brother, and by his orders put to death Kynane, the halfsister of Alexander—a cruel act which his own troops resented. When Perdikkas was murdered in Egypt (321 B.C.) Alketas was at the time with Eumenes engaged against Krateros. He afterwards, however, joined his forces to those of Attalos; but being defeated in Pisidia, he slew himself to avoid falling into the hands of Antigonos.

AMBIGER, supposed to be a corrupt reading for Ambi-regis.

—See under Sambus.

AMYNTAS, the son of Nikolaös, was appointed satrap of

Baktria in succession to Artabazos, who resigned the office on the ground of his advanced age. When Alexander left Baktria to invade India he left Amyntas in the province with a force of 10,000 foot and 3500 horse.

ANDROKOTTOS.—See Sandrokottos.

Androsthenes, a native of Thasos, sailed with Nearchos, and was afterwards sent by Alexander to explore the Persian Gulf. He wrote an account of this voyage, and a work describing a coasting voyage to India.

Antigenes, an officer who served both under Philip and In 340 B.C. he lost an eye at the siege of Perinthos. He was present in the battle with Pôros, and the divisions of the phalanx which he led on this occasion formed afterwards part of the large body of troops which Krateros led through the country of the Arachotians and Zarangians into Karmania. After the army reached Sousa he was for some time deprived of his command for having advanced some fraudulent claim. After Alexander's death he obtained the satrapy of Sousiana. In the wars between the generals he sided with Eumenes, whom he aided with the Argyraspids under his command. When Eumenes was defeated in 316 B.C. Antigenes fell into the hands of his enemy, Antigonos, who ordered him to be burned to death.

ANTIGONOS, called the One-eyed, was a Macedonian of Elimiôtis, and one of the generals of Alexander, but did not accompany him into India, as he had been appointed satrap of Phrygia. In the partition of the empire he received Phrygia, Lykia, and Pamphylia, and eventually made himself master of the whole of Asia Minor. He was slain in the battle of Ipsos 301 B.C. He was the father of Dêmêtrios Poliorkêtês, who founded a line of Macedonian kings.

Antigonos Gonatas was one of the kings to whom As'oka



FIG. 21.—ANTIGONOS GONATAS,

sent Buddhist missionaries. He was the son of Dêmêtrios Poliorkêtês, whom he succeeded as king of Macedonia in the year 283 B.c. His reign extended to forty-four years. His brother Antigonos Dôsôn reigned afterwards over Macedonia for



Fig. 22.—Antigonos Dôsôn.

nine years, from 229 to 220 B.C., in succession to Dêmêtrios II. the son of Gonatas.

ANTIOCHOS II., surnamed Theos, succeeded to the throne of Syria on the death of his father Antiochos I., who was the son of the famous Seleukos Nikator. During many years of his reign he was engaged in intermittent hostilities with Ptolemy Philadelphos the king of Egypt, who wrested from him Phoenicia and Hollow Syria. His power was further weakened by the revolt of



Fig. 23.—Antiochos II.

Arsakês, who established the Parthian empire (in 250 B.C.), and by the subsequent revolt of Theodotos, who made Baktria an independent kingdom. He was one of the kings of the West to whom Buddhist missionaries were sent by the Indian king As'ôka. His wife Laodikê caused him to be murdered in B.C. 246.

ANTIPATER.—This officer, who had great experience in war and civil affairs under Philip, was left regent of Macedonia when Alexander set out on his Asiatic expedition. Olympias, jealous of his power, was constantly engaged in intrigues against him,

while she annoyed her son by filling her letters to him with complaints against his deputy. After the murder of Perdikkas in Egypt, Antipater succeeded him in the regency of the empire, and this he held till his death in 320 B.C.

APHRIKES, called Eryx by Curtius, was the same whom Arrian designates the brother of Assakênos, the king of Mazaga. He was put to death by his own followers.

APOLLONIOS, a native of Tyana in Kappadokia, was born in the year 4 B.C. He adopted the Pythagorean system of philosophy, and submitted himself to its ascetic discipline. He was credited with the possession of supernatural powers, and parallels have been drawn between his character and supposed miracles and those of Christ. He travelled in the East, and is said to have visited Taxila, the capital of Phraortes, an Indian prince, where he met Iarchas, the chief of the Brahmans, and disputed with Indian gymnosophists. About a hundred years after his death an account of his life was written by Philostratos, which, notwithstanding that much of it is untrustworthy, is of great value for the investigation of Indian antiquity.

APOLLOPHANES was appointed satrap of the Oritians, but was deposed not long afterwards by Alexander for misgovernment.

ARIOBARZANES was the satrap of Persis. After the defeat of the Persians near Arbêla, he fled to secure the pass called the Persian Gates, which lay on the route to Persepolis. Alexander having gained the heights above his camp, the Persians took to flight, and Ariobarzanes made his escape with a few horsemen.

ARISTOBOULOS was a native of Kassandreia, a town on the isthmus which connects the peninsula of Pallênê with the main-He accompanied Alexander in his Asiatic expedition, and wrote a history of his wars, which was one of the principal sources used by Arrian in the composition of his Anabasis, and by Plutarch in his Life of Alexander. Arrian, in the preface to his great work, thus characterises the two authors whom he mainly followed: "Different authors have differed in their accounts of Alexander's life. . . . But I consider the narratives of Ptolemy and Aristoboulos to be more worthy of credit than the rest; Aristoboulos, because he attended Alexander in his expedition; and Ptolemy. not only for that reason, but also because he was afterwards himself a king, and for one in his position to have falsified facts would have been more disgraceful than for a man of humbler Both of them, moreover, compiled their histories after Alexander was dead, when they were neither compelled, nor tempted by hope of reward, to misrepresent facts, and on this account they are the more worthy of credit." Lucian, nevertheless, accuses Aristoboulos of having invented marvellous stories of Alexander's prowess in battle; but it is thought that in the anecdote which he relates in this connection he has used by mistake the name of Aristoboulos for that of Onesikritos. Lucian's How History should be Written, c. 12. It is said that Aristoboulos began the composition of his history when he was 84 years old, and that he lived to be 90.

ARISTONOUS was, like Alexander, a native of Pella, and was one of the seven or eight chief officers who formed his bodyguard, and had at all times access to his presence. According to Curtius he was one of the men who helped to save Alexander's life when he was assailed and wounded by the Mallians in their chief stronghold. On the death of Alexander he advocated the claims of Perdikkas to the supremacy. After the fall of Olympias, to whose cause he had attached himself, he was put to death by order of her antagonist, Kassander, in the year 316 B.C.

Aristotle was born in 384 B.C. at Stageira, a seaport town near the isthmus which connects the peninsula terminating in Mount Athos with the mainland of Macedonia. When he was studying philosophy in Athens under Plato he received a letter from King Philip announcing the birth of his son Alexander. This letter has been preserved by Aulus Gellius in his Noctes Atticae (ix. 3):—"Philip to Aristotle greeting: know that a son has been born to me. I thank the gods, not so much for his birth, as that it has been his fortune to be born when you are in the prime of life; for I hope that being instructed and educated by you, he will prove himself worthy both of us and of the succession to so great a state." Thirteen years afterwards Philip summoned the great philosopher to his court, and entrusted him with the education of his son, which was conducted in quiet seclusion at Stageira, at a distance from Pella, the centre of political activity and court intrigue. Here Alexander remained for four years, at the end of which he was called to govern the kingdom during his father's temporary absence on an expedition against Byzantium. Along with him were educated other noble youths, Kassander, son of Antipater; Marsyas of Pella; Kallisthenes, who was related to Aristotle; Theophrastos, and probably also Nearchos, Ptolemy, and Harpalos. The course of instruction embraced poetry, eloquence, and philosophy, and, no doubt, also politics, though one of the leading aims of Alexander in after life, that of uniting all the nations under his sway into one kingdom without due regard to their individual peculiarities, was opposed to the views of his master. Alexander regarded Aristotle with sentiments of the deepest respect and affection, and rewarded him for his instructions with a munificence which has never been surpassed. Pliny mentions how liberally he supported the philosopher in his researches into natural science, especially in the department of zoology, ordering his vicegerents everywhere to supply him with specimens of all kinds of animals. Unhappily the cordiality between them was interrupted when Kallisthenes began to express disapproval of the change in Alexander's conduct and policy. Aristotle died at the age of 63, about a year after the death of his pupil.

ARSAKÉS was the ruler of a small mountain kingdom which adjoined that of his brother Abisares, King of Kâs'mir.

ARTABAZOS was a Persian satrap, who for some years maintained a war of rebellion against Artaxerxes III. In the reign of Darius he distinguished himself by his fidelity to his sovereign. He took part in the battle of Gaugamela, and afterwards accompanied Darius in his flight. Alexander, who approved of his fidelity to his master, rewarded him with the satrapy of Baktria. Ptolemy married one of his daughters and Eumenes another. He resigned his satrapy on account of his great age, and was succeeded by Kleitos.

ARTEMIDOROS was a Greek geographer who lived about 100 B.C. His work on geography was abridged by Markianos. Some fragments of the work, which was of high value, and of the abridgment, have been preserved by Strabo and other writers.

ASKLÉPIOS (AESCULAPIUS) was the god of the medical art. His descendants were called Asklepiadai, and had their principal seats at Kôs and Knidos. The Asklepiads were not only a fraternity of physicians, but an order of priests, who combined religion with the practice of their art.

As'OKA was the son of Vindusara and grandson of Chandragupta, called Sandrokottos by the Greeks. He ascended the throne of Magadha in 270 B.C. Having been converted to Buddhism, he established that faith as the state religion of his vast empire, which comprised the greater part of India. He was zealous in promoting the spread of his creed, and even sent missionaries to expound its doctrines to the sovereigns of the West, Antiochos of Syria, Ptolemy of Egypt, Antigonos of Macedonia, Magas of Kyrênê and Alexander of Epiros. His religious zeal, piety, and benevolence inspire all the many edicts he promulgated, which are still to be read cut on rocks, caves, and pillars. The date of his death is uncertain, but is referred to the year 222 B.C. His inscriptions are invaluable for the aid they contribute towards the solution of some of the most important and difficult problems with which the investigators of Indian antiquity have to deal. They throw light on many points of historical, chronological, and linguistic inquiry, as well as on others having reference to the social, political, and religious condition of the Indian people in the days when Buddhism first rose to the ascendant. An account of these inscriptions will be found in Lassen's Alt. Ind. ii. pp. 215-223.

Assagettes was, Lassen thinks, an Assakenian chief. His name probably transliterates Asvajit; according to the same authority the word would mean "conquered by the horse."

ASSAKANOS, the King of Mazaga, the capital of the Assakênians. According to Arrian he was slain during the siege of that stronghold by Alexander, but Curtius leads us to believe that he had died before the conqueror's advent.

ASTES, the chief of Peukelaôtis, submitted to Alexander when he entered India, but afterwards revolted and was slain by the troops under Hêphaistiôn.

ATHÉNAIOS was the author of the Deipnosophists, i.e. the Banquet of the Learned, or, perhaps, the Contrivers of Feasts. This work is described by a writer in Smith's Classical Dictionary as a vast collection of anecdotes, extracts from the writings of poets, historians, dramatists, philosophers, orators, and physicians, of facts in natural history, criticisms and discussions on almost every conceivable subject, especially on gastronomy. It contains numerous references to Alexander and the events of his time. Athénaios was a native of Naukratis, in Lower Egypt. He wrote in the earlier part of the third century of our aera.

ATHENODOROS was the leader of the sedition of the Greek colonists settled in Baktria who were anxious to return to their native country.

ATTALOS.—Three persons of this name are mentioned in this work:

- I. Attalos, one of the generals of King Philip, and uncle of Kleopatra, whom that king married in 337 B.C. At the nuptial festivities, Attalos requested the guests to pray to the gods that a legitimate heir to the throne might be the fruit of the marriage. This naturally gave great offence to Alexander and his mother, Olympias, who both in consequence withdrew from the kingdom. Attalos was in Asia at the time of Philip's death, and was instigated by Demosthenes to rebel against his successor. Alexander then caused him to be assassinated. It will be seen from what has been stated that the royal house of Macedonia practised polygamy.
- 2. Attalos, who commanded the Agrianians in the battles of Issos and Gaugamela.

3. Attalos, the son of Andromenes of Stymphalia, a district in Macedonia, or on its borders, was one of Alexander's chief officers. He was accused, along with his brothers, of complicity with Philôtas in his alleged conspiracy, but was honourably In 328 B.C. he was left with other officers to hold Baktria in subjection, while Alexander himself marched against the Sogdians. In the campaign of 327 B.C. against the Assakenians and other tribes north of the Kabul River. Attalos served in the division of the army which Alexander commanded in person. He took part in the great battle in which the Assakenians were defeated, and in the siege of Ora. He fought also in the battle against Pôros. His division formed part of the troops which Krateros led by the route of the Bolan Pass into Karmania. After Alexander's death he supported Perdikkas, whose sister he had married. After the murder of Perdikkas he joined Alketas, his brother-in-law, but their united forces were defeated by Antigonos in Pisidia. Alketas was seized and imprisoned. His ultimate fate is unknown.

Barton, one of the scientific men in Alexander's army, employed, like Diognêtos, in measuring the distances traversed in its marches, whence he was called Alexander's bêmatistês. He left a professional work, which, as we learn from Athênaios (x. p. 442) was entitled Stages of Alexander's Marches.

BALAKROS.—There were three officers of this name in Alexander's army. 1. The son of Nikanor, who was a Somatophylax, and was appointed satrap of Kilikia after the battle of Issos. He was slain in Pisidia in Alexander's lifetime. 2. The son of Amyntas was commander of the allies in succession to Antigonos, and commander, along with Peukestas, of the army which Alexander left in Egypt. 3. A commander of the javelin men who took part in the great battle with the Aspasians.

BARSINÊ, called also Stateira, was the elder daughter of Darius, and became the wife of Alexander at Sousa, 324 B.C. Within a year of Alexander's death she was treacherously murdered by Roxana.

BARZAËNTES, satrap of the Arachosians and Drangians, was one of the murderers of Darius. To escape Alexander he fled to India, but was given up by the inhabitants to Alexander, who ordered his death.

Bêssos, the satrap of Baktria, commanded the left wing of the Persian army at Arbéla, and was thus directly opposed to Alexander himself in that battle. After the battle he conspired against his unfortunate master, who was also his kinsman, and caused him to be assassinated lest he should fall into Alexander's hands—a result which would have frustrated his design of mounting the vacant throne. He fled across the Oxus, but was betrayed and delivered up to Alexander, who caused him to be tried before a council at Zariaspa, and after suffering mutilation to be executed.

CHANDRAGUPTA.—See Sandrokottos.

CHARÊS, or Cares, a native of Mytilênê in Lesbos, was an officer with Alexander who discharged the functions of court usher. He wrote a book (now lost) of anecdotes about Alexander's wars and private life, which is frequently quoted by Athênaios. Some fragments have also been preserved by Plutarch, Pliny, and Aulus Gellius.

CLEOPHIS, Queen of Mazaga, surrendered that city to Alexander, by whom she was kindly treated, and to whom she is said to have borne a son who became an Indian king. In Racine's tragedy, Alexandre le Grand, Cleophis, who figures as one of the dramatis personae, is made the sister of Taxilês.

DÉIMACHOS or DAIMACHOS was ambassador at the court of Allitrochades, the son and successor of Sandrokottos, and wrote a work on India in two books. He is pilloried by Strabo as the most mendacious of all writers about India.

DEMETRIOS was one of the officers who formed Alexander's bodyguard. He was accused by Philôtas as being one of his accomplices in the conspiracy against the king's life, and was in consequence deprived of his post, to which Ptolemy was then preferred.

DEMETRIOS, son of Pythonax, was one of the select band of cavalry called the *Companions*. He took part in the Indian campaigns.

DEMETRIOS POLIORRETES, the son of Antigonos, became king of Macedonia in 294 B.C.



Fig. 24.—Démétrios Poliorkétés.

DIOSKORIDES, the famous writer on *Materia Medica*, was a native of Kilikia, and flourished, so far as can be conjectured, about the beginning of the second century of our aera.

EMBISAROS.—See Abisares.

EPIKTÉTOS, the famous philosopher, was a native of Hieropolis in Phrygia, and a freedman of Epaphroditus, the favourite of Nero. Arrian, who was one of his disciples, composed a short manual of his philosophy as taken down from his lectures, and known as the *Enchiridion*.

ERATOSTHENES was appointed by Ptolemy Euergetes (grandson of Alexander's Ptolemy) president of the Alexandrian Library, an office which he held for upwards of forty years. He may be considered as the founder of scientific geography, and in some measure also of systematic chronology. He was born at Kyrênê in 276 B.C., and educated in Athens, where he devoted himself to the study of learning and philosophy. He died in Alexandria in the year 196 B.C. His works, which were numerous and treated of a great variety of subjects, scientific and literary, have perished, with the exception of some fragments cited by other writers.

ERIGYIOS was by birth a Mitylenaian, and was an officer in Alexander's army. He commanded the cavalry of the allies both in the battle of Arbêla and when Alexander set out from Ekbatana in pursuit of Darius. He was slain fighting with Baktrian fugitives.

EUDÉMOS.—When Alexander heard in Karmania that Philip, who had been left in India as satrap, had been treacherously murdered by the mercenaries, he sent orders to Taxilês and Eudêmos to administer affairs till a new satrap should be appointed. Sometime after Alexander's death Eudêmos decoyed Pôros into his power and cut him off. He then left India either because Eumenes requiring his services in contending against Antigonos recalled him, or because he was unable to hold out against the native revolt headed by Sandrokottos. The troops and elephants which he took with him from India were of great service to Eumenes. After the fall of his chief Eudêmos was put to death by Antigonos.

EUMENES was a native of Kardia, a Greek colony situated in the Thracian Chersonese. He was private secretary to King Philip, and then to Alexander, whom he attended throughout his Asiatic expedition. It was one of his duties as royal secretary to keep a diary (*Ephémerides*) in which the transactions of each day had to be recorded, and this work is quoted both by Arrian

and Plutarch. He showed himself a man of consummate ability in the arts both of war and of politics. His alien origin, however, exposed him to the jealousy of the Macedonian officers. Hêphaistiôn in particular, Alexander's chief favourite, sought by every means to compass his overthrow. Eumenes, however, by his prudence and tact frustrated all attempts made to undermine his influence with the king who had a just appreciation of his merits. Though his labours were chiefly those of the closet, he was sometimes employed in the field, more especially on occasions of unusual emergency. When Alexander, on returning to Sousa, celebrated his own nuptials and those of his companions with oriental brides, he gave, as Arrian tells us (vi. 4), to Ptolemy, and Eumenes, the royal secretary, the daughters of Artabazos; to the former Artikama, and to the latter Artonis. After the king's death Eumenes obtained Kappadokia, Paphlagonia, and Pontos, and after some delay was established in the government of these After the death of Perdikkas, to whom he owed this service, he was requested by Olympias and Polysperchon to undertake the supreme command throughout Asia on behalf of the king. He had in consequence to contend against the faction opposed to the royal family which was headed by Antigonos, and supported by Ptolemy, Peithôn, Seleukos, and Nearchos. coping successfully for a considerable time against this powerful confederacy, he was delivered up by his own troops to Antigonos, who, notwithstanding the remonstrances of Nearchos, ordered him to be put to death, 316 B.C.

GORGIAS, a commander of a division of the phalanx. He marched with Hêphaistiôn and Perdikkas by the Khaiber Pass to the Indus, and fought in the battle against Pôros.

HARPALOS was of princely birth, and nephew of King Philip. He was educated along with Alexander, whom he accompanied into Asia in the capacity of superintendent of his treasury. Having betrayed his trust he fled to Greece, but was recalled by Alexander, who overlooked his offence and reinstated him in his office. Alexander, on setting out from Ekbatana to pursue Darius, left Harpalos in that stronghold in charge of the vast treasures which had been transported thither from Sousa and other plundered capitals. Harpalos removed thence to Babylon, where he ruled as satrap while the king was in India. Here his licentiousness and extravagance exceeded all bounds. On hearing that Alexander had returned to Sousa, and was punishing with the utmost severity all officers who had misgoverned in his

absence, he set out for the coast, taking with him the vast sum of 5000 talents and a large escort of troops. He crossed over to Attica, but the Athenians would not permit him to land until he had disbanded his followers. When he was admitted into the city he employed his wealth in bribing the orators to gain over the people to his cause in opposition to Alexander. He was, however, obliged to take to flight, and having landed with his treasures in the island of Crete, was there assassinated.

HÉKATAIOS, one of the earliest and most distinguished Greek historians and geographers, was a native of Milêtos, and lived about 520 B.C. He is the first Greek writer who distinctly mentions India. Some fragments of his works have been preserved.

HÉPHAISTIÔN was a native of Pella, and in his childhood appears to have been brought up with Alexander, who was of the same age as he, and not only continued to be his friend through life, but lavished upon him when removed by death the most extravagant honours. In the Egyptian expedition he commanded the fleet, and he distinguished himself in the battle of Arbêla, where he was wounded in the arm. When Philôtas was put to death the command of the horse guards was divided between him and Kleitos. He conducted important operations in Sogdiana and Baktria, and throughout all the subsequent campaigns until the army returned to Sousa. He was not possessed of any striking share of ability, and would certainly not have risen to eminence through his own unaided exertions. At Sousa Alexander gave him to wife Drypatis, one of the daughters of Darius, and the sister of Stateira, whom he himself married. Hêphaistiôn was soon afterwards cut off by fever at Ekbatana.

HERAKON, one of Alexander's officers, was appointed with two others to command the army in Media on the death of Parmenion. During Alexander's absence in the far east he committed many excesses, for which he was put to death on Alexander's return from India.

Kalanos was a gymnosophist of Taxila, who left India with Alexander, and burned himself alive on a funeral pile at Sousa. His real name, Plutarch says, was *Sphinės*; but the Greeks called him Kalânos, because, in saluting those he met, he used the word kale / equivalent to hail / The Sanskrit adjective kalyāna means salutary, lucky, well, etc. If we except Sandrokottos, Taxilės, and Pôros, there is no other Indian with whose history, opinions, and personal characteristics the classical writers have made us so well acquainted as with those of Kalânos. For this reason, as well

as because it falls properly within the scope of my undertaking to do so, I shall here present translations of all the passages I can find which relate to him, and to another gymnosophist who was a man of a very different stamp called Mandanes, and sometimes, but improperly, Dandamis. Arrian (VII. i. 5-iii.) thus writes:—i. 5. I commend the Indian sages of whom it is related that certain of them who had been caught by Alexander walking about according to their wont in the open meadow, did nothing else in sight of himself and his army but stamp upon the ground on which they were stepping. When he asked them through interpreters what they meant by so doing, they replied thus: O King Alexander, each man possesses as much of the earth as what we have stepped on; but you, being a man like the rest of us, except that you wickedly disturb the peace of the world, have come so far from home to plague yourself and every one else, and yet ere long when you die you will possess just so much of the earth as will suffice to make a grave to cover your bones. ii. Alexander praised what they had said, but nevertheless continued to act in opposition to their advice. . . . When he arrived at Taxila and saw the Indian gymnosophists, he conceived a great desire that one of their number should live with him, because he admired their patience in enduring hardships. But the oldest of the philosophers, Dandamis by name, with whom the others lived as disciples, not only refused to go himself, but forbade the others to He is said to have replied that he was also a son of Zeus. if Alexander was such,1 and that he wanted nothing that was Alexander's; for he was content with what he had, while he saw that the men with Alexander wandered over sea and land for no advantage, and were never coming to an end of their wanderings. He desired, therefore, nothing it was in Alexander's power to give: nor did he fear being excluded from anything he possessed: for while he lived, India would suffice for him, yielding him her fruits in due season, and when he died he would be delivered from the body an unsuitable companion. Alexander accordingly did not attempt to compel him to go with him, considering him free to please himself. But Megasthenes has stated that Kalanos. one of the philosophers of this place, was persuaded to go since he had no power of self-control, as the philosophers themselves allowed, who upbraided him because he had deserted the happiness among them, and went to serve another master than the deity. iii. I have thus written, because in a History of Alexander it was necessary to speak of Kalanos; for when he was in the

¹ Referring to the terms in which he was summoned to go to Alexander. He was to go to "the son of Zeus."

country of Persis he fell into delicate health, though he had never before had an illness. Accordingly, as he had no wish to lead the life of an invalid, he informed Alexander that, broken as he was in health, he thought it best to put an end to himself before he had experience of any malady that would oblige him to change his former mode of life. Alexander long and earnestly opposed his request; but when he saw that he was quite inflexible, and that if one mode of death was denied him he would find another. he ordered a funeral pyre to be piled up in accordance with the man's own directions, and ordered Ptolemy, the son of Lagos, one of the bodyguards, to superintend all the arrangements. Some say that a solemn procession of horses and men advanced before him, some of the men being armed, while others carried all kinds of incense for the pyre. Others again say that they carried gold and silver bowls and royal apparel; also, that a horse was provided for him because he was unable to walk from illness. He was, however, unable to mount the horse, and he was therefore carried on a litter crowned with a garland, after the manner of the Indians, and singing in the Indian tongue. The Indians say that what he sang were hymns to the gods and the praises of his countrymen, and that the horse which he was to have mounted-a Nêsaian steed of the royal stud-he presented to Lysimachos who attended him for instruction in philosophy. On others who attended him he bestowed the bowls and rugs which Alexander, to honour him, had ordered to be cast into the pyre. Then mounting the pile, he lay down upon it in a becoming manner in full view of the whole army. Alexander deemed the spectacle one which he could not with propriety witness, because the man to suffer was his friend; but to those who were present Kalânos caused astonishment in that he did not move any part of his body in the fire. As soon as the men charged with the duty set fire to the pile, the trumpets. Nearchos says, sounded by Alexander's order, and the whole army raised the war-shout as if advancing to battle. The elephants also swelled the noise with their shrill and warlike cry to do honour to Kalanos.

In a subsequent chapter (xviii.) Arrian records the following story of Kalânos: When he was going to the funeral pyre to die, he embraced all his other companions, but did not wish to draw near to Alexander to give him a parting embrace, saying he would meet him at Babylon and would there embrace him. This remark attracted no notice at the time; but afterwards, when Alexander died in Babylon, it came back to the memory of those who heard it, who then naturally took it to have been a prophecy of his death. Plutarch, in his Life of Alexander, has another

notice of Kalanos besides that which the reader will find translated in chapter 65. In chapter 69 he thus writes: "It was here (in Persepolis) that Kalânos, on being for a short time afflicted with colic, desired to have his funeral pile erected. was conveyed to it on horseback, and after he had prayed and sprinkled himself with a libation, and cut off part of his hair to cast into the fire, he ascended the pile, after taking leave of the Macedonians, and recommending them to devote that day to pleasure and hard drinking with the king, whom, said he, I shall shortly see in Babylon. Upon this he lay down on the pyre and covered himself up with his robes. When the flames approached he did not move, but remained in the same posture as when he lay down until the sacrifice was auspiciously consummated, according to the custom of the sages of his country. Many years afterwards another Indian in the presence of Caesar (Augustus) at Athens did the same thing. His tomb is shown till this day, and is called the Indian's tomb.—Alexander, on returning from the pyre, invited many of his friends and his generals to supper, where he proposed a drinking-bout, with a crown for the prize. Promachos, who drank most, reached four measures (14 quarts), and won the crown, which was worth a talent, but survived only for three days. The rest of the guests, Chares says, drank to such excess that forty-one of them died, the weather having turned excessively cold immediately after the debauch." The Indian who burned himself at Athens was called Zarmanochegas, as we learn from Strabo (XV. i. 73), who states, on the authority of Nikolaös of Damascus, that he came to Syria in the train of the ambassadors who were sent to Augustus Caesar by a great Indian king called Pôros. "These ambassadors," he says, "were accompanied by the person who burnt himself to death at Athens. This is the practice with persons in distress, who seek escape from existing calamities, and with others in prosperous circumstances, as was the case with this man. For as everything hitherto had succeeded with him, he thought it necessary to depart, lest some unexpected calamity should happen to him by continuing to live; with a smile, therefore, naked, anointed, and with the girdle round his waist, he leaped upon the pyre. On his tomb was this inscription: Zarmanochegas, an Indian, a native of Bargosa (Barygasa, Baroch), having immortalised himself according to the custom of his country, here lies." Lassen takes the name Zarmanochegas to represent the Sanskrit S'ramanachârya, teacher of the S'ramanas, from which it would appear he was a Buddhist priest. Strabo writes at greater length than our historians about the gymnosophists. In Book XV. i. 61 we have

the following notices: "Aristoboulos says that he saw at Taxila two sophists, both Brachmans, of whom the elder had his head shaved, while the younger wore his hair; disciples attended both. They spent their time generally in the market-place. honoured as public counsellors, and are free to take away without charge any article exposed for sale which they may choose. who accosts them pours over them oil of jessamine in such quantities that it runs down from their eves. They make cakes of honey and sesamum, of which large quantities are always for sale, and their food thus costs them nothing. At Alexander's table they ate standing, and, to give a sample of their endurance, withdrew to a spot not far off, where the elder, lying down with his back to the ground, endured the sun and the rains which had set in as spring had just begun. The other stood on one leg, holding up with both his hands a bar of wood 3 cubits long; one leg being tired he rested his weight on the other, and did this throughout the day. The younger seemed to have far more self-command; for though he followed the king a short distance, he soon returned to his home. The king sent after him, but the king, he said, should come to him if he wanted anything from The other accompanied the king to the end of his life. During his stay he changed his dress and altered his mode of life, saying, when reproached for so doing, that he had completed the forty years of discipline which he had vowed to observe. Alexander gave presents to his children. (63) Onesikritos says that he himself was sent to converse with these sages. . . . He found at the distance of twenty stadia from the city fifteen men standing in different attitudes, sitting or lying down naked, and continuing in these positions till the evening, when they went back to the city. What was hardest to bear was the heat of the sun, which was so powerful that no one else could bear without pain to walk barefooted on the ground at mid-day. (64) He conversed with Kalânos, one of these sages, who accompanied the king to Persia, and burned himself after the custom of his country on a pile of wood. Onesikritos found him lying upon stones, and drawing near to address him, informed him that he had been sent by the king, who had heard the fame of his wisdom. As the king would require an account of the interview, he was prepared to listen to his discourse if he did not object to converse with him. When Kalanos saw the cloak, head-dress, and shoes of his visitor, he laughed and said: "Formerly there was abundance of corn and barley in the world, as there is now of dust; fountains then flowed with water, milk, honey, wine, and oil, but repletion and luxury made men turn proud and insolent. Zeus, indignant

at this, destroyed all, and assigned to man a life of toil. When temperance and other virtues in consequence again appeared, then good things again abounded. But at present the condition of mankind tends to satiety and wantonness, and there is cause to fear lest the existing state of things should disappear." When he had finished he proposed to Onesikritos, if he wished to hear his discourse, to strip off his clothes, to lie down naked beside him on the same stones, and in that manner to hear what he had to While he was uncertain what to do, Mandanes, the oldest and wisest of the sages, reproached Kalanos for his insolence the very vice which he had been condemning. Mandanes then called Onesikritos to him, and said, I commend the king, because, although he governs so vast an empire, he is yet desirous of acquiring wisdom, for he is the only philosopher in arms that I ever saw. . . . (65) "The tendency of his discourse," he said, "was this, that the best philosophy was that which liberated the mind from pleasure and grief; that grief differed from labour, in that the former was pernicious, the latter friendly, to men; for that men exercised their bodies with labour to strengthen the mental powers, whereby they would be able to end dissensions. and give every one good advice, both to the public and to private persons; that he should at present advise Taxiles to receive Alexander as a friend; for by entertaining a person better than himself he might be improved, while by entertaining a worse he might influence that person to be good. After this Mandanes inquired whether such doctrines were taught among the Greeks. Onesikritos answered that Pythagoras taught a like doctrine, and instructed his disciples to abstain from whatever had life; that Sôkrates and Diogenês, whose discourses he had heard, held the Mandanes replied, that in other respects he thought same views. them to be wise; but that they were mistaken in preferring custom to nature, else they would not be ashamed to go naked as he did, and to live on frugal fare, for, said he, that is the best house that requires least repairs. He states further that they employ themselves much on natural subjects, as forecasting the future, rain, drought, and diseases. On going into the city they disperse themselves in the market-places. . . . Every wealthy house, even to the women's apartments, is open to them. they enter they converse with the inmates and share their meal. Disease of the body they regard as very disgraceful, and he who fears that it will attack him, prepares a pyre and lets the flames consume him. He anoints himself beforehand, and when he has placed himself upon the pile orders it to be lighted, and remains motionless while he is burning. (66) Nearchos gives

the following account of the sages: The Brachmans engage in public affairs, and attend the kings as counsellors; the rest are occupied in the study of nature. Kalânos belonged to the latter class. Women study philosophy with them, and all lead an ascetic life.

Athênaios in his Gymnosophists (x. p. 437) quotes, like Plutarch, from Charês, the account of the drinking bout which followed the burning of Kalânos. He says that Alexander proposed the match on account of the bibulous propensities (philoinia) of the Indians. Other references to Kalânos are to be found in Ailianos, V. H. ii. 41 and v. 6; Lucian, De M. Pereg. 25; Cicero, Disp. Tusc. ii. 22, and De Divin. i. 23, 30. In the romance History of Alexander, by the Pseudo-Kallisthenes, six long chapters of Book iii. (11-17) are full of Kalânos, Mandanes, and the Brachmans.

· St. Ambrose wrote a work, De Bragmanibus, in which the two gymnosophists are frequently mentioned.

KALLISTHENES was a native of Olynthos. He was brought up and educated by Aristotle, to whom he was related, and at whose recommendation he was permitted to accompany Alexander on his Asiatic expedition. He was deficient in tact and prudence, and exasperated the king by the freedom with which he censured him for adopting oriental customs, and especially for requiring Macedonians to perform the ceremony of adoration. When the plot of the pages to assassinate Alexander was discovered, Kallisthenes was charged with being an accessary. According to Charês he was imprisoned for seven months, and died in India; while Ptolemy states that he was tortured and crucified. Besides other works, he wrote an account of Alexander's expedition, to which Strabo and Plutarch make a few references, but it was a work of little if any value.

KANISHRA, a great Turanian conqueror, whose empire extended from Kabul to Agra and Gujrut. He was an ardent Buddhist. The date of his coronation, 78 A.D., marks the beginning of the S'âkâbda aera.

KLEANDER, one of Alexander's officers. He was employed to kill Parmenion, to whom he was next in command at Ekbatana. He was himself put to death when he joined Alexander in Karmania, on account of his profligacy and oppression while in Media.

KLEITOS was a Macedonian, and brother to Alexander's nurse. He saved Alexander's life at the Granikos. When the companion cavalry was divided into two bodies, the command of one was given to Kleitos and of the other to Hêphaistiôn. In

328 B.C. he was appointed to succeed Artabazos in the satrapy of Baktria, but on the eve of his departure to take up this office he was killed by Alexander in a drunken brawl.

Koinos was the son of Polemokrates, and the son-in-law of Parmenion. He was one of Alexander's ablest generals, and greatly distinguished himself on various occasions, and especially in the battle with Pôros. When Alexander had reached the Hyphasis and wished to proceed farther and reach the Ganges, Koinos had the courage to remonstrate, and the king was obliged to act on his advice. He died soon after of an illness, and was honoured with a splendid burial.

KÔPHAIOS.—A chief whose dominions lay to the west of the Indus and along the river Kôphên.

Koragos.—A Macedonian bravo called also Horratas.

Kosmas Indikopleustes.—An Egyptian monk who flourished towards the middle of the sixth century of our aera. In early life he was a merchant, and visited for traffic various countries, Aethiopia, Syria, Arabia, Persia, India, and many other places of the East. After he had taken to monastic life he wrote a work called *Christian Topography*, which is valuable for the geographical and historical information it contains. It has some notices concerning India, especially concerning its Christian communities.

Krateros, a Macedonian of Orestis, was one of Alexander's most distinguished generals, and next to Hêphaistiôn his greatest He was in command of infantry on the left wing at Issos, and of cavalry on the same wing at Gaugamela. afterwards to be commander of one of the divisions of the phalanx. On the day of the battle with Pôros he was left with a part of the army in the camp, and did not cross the river till victory had declared for Alexander. He commanded the troops which were sent back from India by way of the Bolan Pass to Karmania. At Sousa he married Amastris, the niece of Darius, after which he led, along with Polysperchon, the discharged veterans back to Europe. In the division of the empire after Alexander's death Greece and Macedonia and other European provinces fell to the share of Antipater and Krateros, who divorced Amastris and married Phila, Antipater's daughter. 321 B.C. Krateros fell in battle against Eumenes, who honoured his old comrade in the Indian wars with a magnificent funeral.

Kyrsilos, a native of Pharsalos, who accompanied Alexander to Asia and wrote an account of his exploits. He is mentioned by Strabo (XI. xiv. 12).

LEONNATOS, a native of Pella, was one of Alexander's most capable and distinguished officers. At the time of Philip's death he occupied one of the highest positions at court, being one of the select bodyguard called sômatophylakes, but under Alexander he was at first only an officer of the companion cavalry. battle of Issos he was sent to inform the wife of Darius of her husband's safety, and when Arrhybas, one of the bodyguards, died in Egypt, he was promoted to the vacant post. After this his name continually occurs among the names of those who were constantly about the king's person and stood highest in his confidence. On several occasions he showed the greatest courage, and at the siege of the Mallian stronghold he saved, along with Peukestas, the king's life. When the army marched back from India he was left to overawe the Oreitai, and to wait in their country till Nearchos should reach it with the fleet. He inflicted a crushing defeat on that people, who had assembled a large army after Alexander had left their borders. For this and other services he was rewarded at Sousa with a golden crown. In the division of the empire he received only the satrapy of the Lesser Phrygia, a share which by no means satisfied his ambition. Kleopatra, Alexander's sister, then offered him her hand on condition that he should assist her against Antipater, the regent of Macedonia. He consented, but when he passed over into that country he was slain in battle against the Greeks, who had revolted from Antipater, whose dominions he wished to appropriate in their integrity.

Lysimachos was one of Alexander's great generals and one of his select bodyguards. He was born at Pella—the son of a Thessalian serf who by his flatteries had won the good graces of King Philip. Great personal strength and undaunted courage seem to have been the qualities by which Lysimachos gained his splendid position, for he was seldom entrusted by Alexander with any separate command of importance. He was present in the battle with Pôros, and was wounded at the siege of Sangala. the division of the empire he obtained Thrace for his share, but his dominions after the battle of Issos, in which along with Seleukos, Ptolemy, and Kassander, he defeated Antigonos and his son Dêmêtrios, embraced for a time all Alexander's European possessions, in addition to Asia Minor. His third wife was Arsinoe, the daughter of Ptolemy, King of Egypt. In 281 B.C. he was defeated and slain by his old comrade in arms, Seleukos. He was then eighty years of age.

MEGASTHENÊS, the ambassador sent by Seleukos Nikator to

the court of Sandrokottos, and author of a work on India of the highest value. Though this work is lost, numerous fragments have been preserved by Strabo, Arrian, Pliny, and many other writers.

MELA, POMPONIUS, the first Roman author known to have composed a formal work on geography. It is supposed that he flourished under the Emperor Claudius.

Meleager was by birth a Macedonian, and served with distinction in Alexander's Asiatic campaigns, where he commanded one of the divisions of the phalanx. He was present in the great battles of the Granîkos, Issos, Gaugamela, and the Hydaspês. He was never entrusted, however, with any special or important command. He was a man of an insolent and factious disposition, and showed himself to be such in the discussions which arose between the generals after Alexander's death concerning the arrangements which should be made for the government of the empire. He led for a time the opposition against Perdikkas, but was afterwards for a short time associated with him in the regency. Two such colleagues could not long act in har-Perdikkas, who was an adept in the arts of dissimulation, lulled Meleager into fancied security, devised a cunning scheme for his overthrow, and having succeeded in this ordered him to be put to death.

MEMNON, the Rhodian, was the brother of Mentor, who stood high in the favour of Darius, and brother-in-law of Artabazos, the satrap of Lower Phrygia. On the death of his brother, Memnon, who possessed great military skill and experience, succeeded to his authority, which extended over the coast of Asia Minor. He was the most formidable opponent Alexander encountered in Western Asia. Fortunately for him, Memnon died in 333 B.C., when preparing to sail for Greece, where the Spartans were ready to join him and rise against the Macedonians.

Môphis.---See Taxilês.

Mousikanos was the ruler of a rich and fertile kingdom which lay along the banks of the Indus, in Upper Sindh. He submitted to Alexander without resistance, and was allowed to retain his sovereignty. The Brahmans, however, prevailed on him to revolt during Alexander's absence. He was captured by Peithôn and crucified by Alexander's orders.

MULLINUS is called by Curtius the king's secretary. Eumenes is probably meant. The name is not met with except in one passage in Curtius.

NEARCHOS.—Among all the great men associated with Alex-

ander no one has left a reputation more noble and unsullied than that of Nearchos. The long and difficult voyage in unknown seas which he successfully accomplished ranks as one of the greatest achievements in the annals of navigation. He was free from the mad ambition to rule which gave rise to the deadly feuds between Alexander's other great generals, and stained the records of their lives with so many dark crimes. He was a native of Crete, but settled at Amphipolis, a Macedonian city near the Thracian He held a high position at the court of King Philip, where he attached himself to the party of the young prince, and was banished along with Ptolemy, Harpalos, and others, who had involved themselves in his intrigues. Alexander, on mounting the throne, recalled his former partisans, and did not neglect their Nearchos accompanied him into Asia, where he was appointed governor of Lykia and other provinces south of the This post he continued to hold for five years. rejoined Alexander before he left Baktria to invade India, and in India he was appointed commander of the fleet which was built on the Hydaspes. He conducted it down that river and the Akesinês and the Indus to Patala (now Haidarabad), a naval station at the apex of the Indus Delta. He arrived at that place about the time when the south-west monsoon usually sets in. Alexander, on returning to Patala from the excursions he made to the ocean, removed the fleet to Killouta, an island in the western branch of the Indus, which possessed a commodious He then set out on his return to Persia, leaving the fleet with Nearchos, who had relieved Alexander's mind of a load of anxiety by voluntarily proffering his services to conduct the expedition by sea to the head of the Persian Gulf. consider, as Bunbury remarks, the total ignorance of the Greeks at this time concerning the Indian seas, and the imperfect character of their navigation, it is impossible not to admire the noble confidence with which Nearchos ventured to promise that he would bring the ships in safety to the shores of Persia, "if the sea were navigable and the thing feasible for mortal man." Nearchos wished to defer his departure till the monsoon had quite subsided, but as he was in danger of being attacked by the natives, who were no longer overawed by Alexander's presence, he set sail on the 21st of September, 325 B.C. He was forced, however, by the violence of the weather, when he had reached the mouth of the Indus, to take refuge in a sheltered bay at a station which he called Alexander's Haven, and which is now known as Karachi, the great emporium of the trade of the Indus. After a detention here for twenty-four days, he resumed his voyage on the 23rd

of October. Coasting the shore of the Arabies for 80 miles, he reached the mouth of the river Arabis (now the Purali), which divides the Arabies from the Oreitai. The coast of the latter people, which was 100 miles in extent, was navigated in eighteen days. At one of the landing-places the ships were supplied by Leonnatos with stores of corn, which lasted ten days. The navigation of the Mekran coast which succeeded occupied twenty days. and the distance traversed was 480 miles English, though Nearchos in his journal has set it down at 10,000 stadia or 1250 miles. The expedition in this part of the voyage suffered great distress for want of provisions. The coast was barren, and its savage inhabitants, the Ichthyophagi, 1 had little else to subsist on than fish, which some of them ate raw.2 The Karmanian coast, which succeeded was not so distressingly barren, but was even, in certain favoured localities, extremely fertile and beautiful. Its length was 206 miles, and the time taken in its navigation was nineteen days, some of which, however, were spent at the mouth of the river Anamis (now the Mînâb), whence Nearchos made a journey into the interior to apprise Alexander of the safety of his fleet. The coasts of Persis and Sousis were navigated in thirty-one days. Nearchos had intended to sail up the Tigris, but having passed its mouth unawares, continued sailing westward till he reached Diridôtis (Terêdon), an emporium in Babylonia on the Pallocopas branch of the Euphrates. thence retraced his course to the Tigris, and ascended its stream till he reached a lake through which at that time it flowed and which received the river Pasitigris, the Ulai of Scripture, and now the Karun. The fleet proceeded up this river till it met the army near a bridge on the highway from Persis to Sousa. It anchored at the bridge on the 24th of February, 324 B.C., so that the whole voyage was performed in 146 days. Nearchos received appropriate rewards for the splendid service he had so successfully performed. Alexander was sending him away on another great maritime expedition when the illness which carried off the great

¹ According to Dr. Bellew this name is the Greek equivalent of the Persian Mähtkhorån, "fish-eaters," still surviving in the modern Mahran. [Since the above note was written the cause of Eastern learning and research has suffered a grievous loss by the death of this distinguished Orientalist, whose work on the Ethnology of Afghanistan will prove a lasting monument to his fame. The work discusses inter alia the ethnic affinities of the

various races with which Alexander came into contact during his Asiatic

expedition.]

* Major E. Mockler, the political agent of Makran, contributed some years ago to the Journal of the Royal Asiatic Society a valuable paper on the identification of places on this coast mentioned by Arrian, Ptolemy, and Marcian, in which he corrected some errors into which the commentators on these authors had fallen.

conqueror broke up the enterprise. In the discussions which followed regarding the succession to the throne, Nearchos unsuccessfully advocated the claims of Heraklês, the son of Alexander by Barsinê, who was the daughter of Artabazos and the widow of Memnôn the Rhodian. He acquiesced, however, in the arrangements made by the other generals, and was content with receiving his former government, even though he was to hold it subject to the authority of Antigonos. He accompanied his superior when he marched against Eumenes, and interceded for the life of the latter when he fell into the hands of his enemies. Nothing is known of his history after the year 314 B.C., when he was selected by Antigonos to assist his son Dêmêtrios with his counsels when left for the first time in command of an army.

NIKANOR, the son of Parmenion, was commander of the hypaspists or footguards in the Asiatic expedition. He was present in the three great battles against the troops of Darius, and died of disease before the charge of conspiracy was preferred against his brother Philôtas.

OLYMPIAS, the mother of Alexander, was a passionate, ambitious, and intriguing woman. She was put to death by order of Kassander, the son of the regent Antipater, in 316 B.C., thus surviving her son seven years.

OMPHIS.—See Taxilês.

Onesikritos was a Greek historical writer who accompanied Alexander on his Asiatic expedition. He professed the philosophy of Diogenes the Cynic, and on this account was sent by Alexander to converse with the gymnosophists of Taxila. He was the pilot of Alexander's ship and of the fleet in sailing down the Indus, and afterwards during the voyage to the head of the Persian Gulf. The history written by Onesikritos, which embraced the whole life of Alexander, fell into discredit owing to the manner in which he intermingled fact with fiction. His work was, however, too much undervalued. He was the first author who mentions the island of Taprobanê (Ceylon). In his later years he attached himself to the fortunes of Lysimachos of Thrace.

Orosius was a Spanish ecclesiastic of the fifth century, who wrote a history of the world from the creation down to the year A.D. 417.

OXYARTES, a Baktrian, the father of Alexander's queen Roxana, was one of the chiefs who accompanied Bessos on his retreat across the Oxus into Sogdiana. Alexander, after marrying his daughter, appointed him satrap of the land of the Paro-

pamisidai, and his successors allowed him to retain that government. It is not known how long he lived, but it is supposed that he was dead when Seleukos undertook his Indian expedition, as his dominions were among those which were surrendered to Sandrokottos.

OXYKANOS, called Portikanos by Strabo and Diodôros, ruled a territory which adjoined that of Mousikanos, but its exact position or boundaries cannot be ascertained.

Panini, the celebrated Indian grammarian, was a native of Salatura, in Gandhara. His date is generally referred to the fourth century B.C., but this is still a matter of controversy.

PARMÉNION was the most experienced and most trusted general who accompanied Alexander into Asia. He commanded the left wing of the Macedonian army in the three great battles against Darius. He was left in command in Media, and so did not accompany the expedition into India. His assassination has left an indelible stain on Alexander's character.

PATROKLES was a general who held under Seleukos and Antiochos an important government over some eastern provinces of the Syrian empire. He collected much valuable information regarding the little-known parts which adjoined his province. His work, embodying this information, is frequently quoted by Strabo.

PAUSANIAS was the author of an *Itinerary of Greece*, full of valuable topographical and antiquarian information. He wrote in the age of the Antonines.

PRITHON.—Three officers of this name accompanied Alexander into Asia—first, Peithôn, the son of Sôsiklês, who was wounded and taken prisoner by the Skythians under Spitamenes, and is not subsequently mentioned; second, Peithôn, the son of Krateuas, who, like Ptolemy, was a native of Eördaia, and a member of the select bodyguard; third, Peithôn, the son of Agênôr, who, like the preceding, rendered distinguished services in the Indian campaigns. The historians have recorded nothing of their previous achievements, and when they come to mention those performed in India, do not always make it clear to which of the two they mean to ascribe them.

PRITHON, the son of Krateuas, after Alexander's death proposed that Perdikkas and Leonnatos should be appointed joint regents of the empire, and for this service was rewarded with the satrapy of Media. After the assassination of Perdikkas he was himself, through the influence of Ptolemy, raised to the regency in conjunction with Arrhidaios, but was soon compelled to resign

and retire to his Median government. He assisted Antigonos to overthrow Eumenes; but Antigonos, having subsequently suspected him of entertaining treasonable designs, brought him to trial before a council, and ordered him to be put to death in 316 B.C.

Peithôn, the son of Agênôr, took an active part in the wars against the Malloi and Mousikanos while holding the command of one of the divisions of the footguards. He was appointed satrap of Sindh from the great confluence downward to the seacoast, and was left behind in his province when Alexander took his departure from India. After the death of Alexander he was confirmed in his government, but, it would appear, was ousted from it by Pôros. After the fall of Eumenes he received from Antigonos, whose side be had favoured, the satrapy of Babylon. While serving with Dêmêtrios, the son of Antigonos, he was slain in the battle of Gaza, in which the young prince rashly and against his advice engaged Ptolemy. This battle was fought in 312 B.C.

Perdikkas—one of Alexander's greatest generals—was a native of the Macedonian province of Orestis, and descended, according to Curtius, from a royal house. Under Philip he held one of the highest offices at court, being a sômatophylax, and under Alexander he held the same position along with the command of a division of the phalanx, but afterwards of a division of the companion cavalry. He distinguished himself at the siege. of Thebes, where he was severely wounded, and in the three great battles against the armies of Darius. In the Persian, Sogdian, and Indian campaigns he was frequently entrusted with separate commands of great importance, and at Sousa was rewarded for his services with a crown of gold and with the hand of the daughter of the Median satrap. He was present with Alexander during his fatal illness; and it is said that the king when expiring took off the royal signet-ring from his finger and gave it to him, as if to indicate him as his successor. In the deliberations which followed to settle the succession, Perdikkas took a prominent part, and, with the consent of most of the other generals, was appointed to act as regent of the empire on behalf of Roxana's yet unborn child, which, it was hoped, might prove to be a son. His selfish ambition, however, and acts of cruelty soon created violent discontent, and a combination was formed against; him by Antigonos, whom he attempted to bring to trial for misgovernment but who effected his escape to Macedonia, and persuaded Antipater, Krateros, and Ptolemy to take up arms on his behalf. He was slain by his own troops in Egypt, whither he had proceeded in the hope of being able to crush Ptolemy

before taking measures against the other confederates. Perdikkas was crafty, cruel, and arrogant, without magnanimity, and, indeed, without any virtue except personal courage and capacity as a general.

PEUKESTAS, a native of Mieza in Macedonia, was one of Alexander's great officers, and had the honour of carrying before him in battle the sacred shield taken down from the temple of He is first mentioned as one of the officers Athêna at Ilion. appointed to command a trireme on the Hydaspes. He had a chief share in saving Alexander's life in the citadel of the Mallian capital, and for this service was rewarded by being appointed a sômatophylax and afterwards satrap of Persia. After being presented at Sousa with a golden crown, he proceeded to take possession of his government, when he adopted the Persian dress and Persian customs, thus pleasing his subjects as well as Alexander himself. He was in attendance on the king during his last illness, but does not appear to have taken any leading part in the discussions held after his death regarding the succession. He was, however, permitted to retain his government. He took an active part in the war conducted by Eumenes against Antigonos. He was vain and fond of display, and his treachery towards Eumenes, whom he helped to betray into the hands of his enemies, has left a dark stain on his character.

Priegelas, or, as he is called by Diodôros, Phêgeus, was chief of a territory which lay between the Hydraôtes and the Hyphasis. With regard to the name, M. Sylvain Lévi gives preference to the form *Phegelas*, and states his reason thus: "The e answers to the a of Sanskrit, the g to the g or to the j. *Phegeus* does not border on a known form; Phegelas, on the contrary, answers directly to the Sanskrit *Bhagala*—the name of a royal race of Kshatriyas which the Gana-pâtha classes under the rubric Bâhu, etc., with the name even of Taxilês, Âmbhi." (Journal Asiatique for 1890, p. 239.)

PHILIPPOS, the son of Machatas, was one of Alexander's officers. In 327 B.C. he was appointed satrap of India. After Alexander left India he was assassinated in a conspiracy formed against him by the mercenaries under his command.

PHRATAPHERNES was, under Darius, governor of Parthia and Hyrkania. He accompanied that sovereign in his flight from Arbêla, but after his death submitted to Alexander, who reinstated him in his satrapy. He joined Alexander in India after Pôros had been defeated, but seems to have soon afterwards returned to his satrapy, whence he sent supplies to the Macedonian army when pursuing its distressing march through Gedrôsia. The successors of Alexander allowed him to retain his satrapy.

Polyainos, a Macedonian, who flourished about the middle of the second century of our aera, and was the author of a work on the stratagems of war, which is still extant.

POLYKLEITOS was a native of Larissa, who wrote a history of Alexander. Most of the extracts preserved from this work refer to the geography of the countries which Alexander conquered.

Polysperchon, or Polyperchon, was one of the oldest officers of a high rank in Alexander's service. After the battle of Issos he was promoted to the command of a division of the phalanx in succession to Ptolemy, the son of Seleukos, who fell in that battle. In Baktria he offended Alexander by casting ridicule on the ceremony of prostration, and was thus for a time in disgrace. He was present at the passage of the Hydaspês, and also in the descent of the Indus, and was then sent with Krateros to conduct the veterans from India to Karmania by way of the Bolan Pass. He was not in Babylon at the time of Alexander's death, and hence was passed over in the allotment of the provinces made after that event. When war, however, broke out between Antipater and Perdikkas, the former committed to his hands the chief command in Macedonia and Greece during his absence in Asia. The veteran general showed himself worthy of the trust reposed in him, and received the reward of his services at Antipater's death, who appointed him, in preference to his own son, Kassander, to be his successor in the regency. After many vicissitudes of fortune, and disgracing his name by his treachery towards Phôkiôn, and his causing Heraklês, the son of Alexander, whose cause he had espoused, to be murdered, he disappears from history after the year 303 B.C.

Pôros was the most powerful king in the Panjâb at the time of Alexander's invasion. He was then at enmity with Omphis, the king of Taxila, but in alliance with Abisarês, the king of Kâs'mîr. After his defeat and submission to the conqueror, he was confirmed in his kingdom, the limits of which were afterwards considerably extended. All that is known of his history will be found in the translations, if read along with the notice below, of Sandrokottos, except that after Alexander's death he made himself master of Sindh, from which he ousted Peithôn. The name of Pôros, which is formed from Paura or Paurava, with the Greek termination as added, shows that he belonged to a family of the Lunar race. Bohlen, however, takes the name to be a corruption of the Sanskrit Paurusha, which means "heroic."

PORTIKANOS.—See Oxykanos.

PTOLEMY, called the son of Lagos, is supposed to have been in reality the son of Philip, as his mother Arsinoe was the con-

cubine of that king, and was pregnant when married to Lagos. Of all Alexander's generals Ptolemy was the one who approached him nearest in a capacity both for war and government, while he did not fall short of him in magnanimity of disposition. He was banished from Macedonia by Philip, who discovered that he was promoting with others a marriage between Alexander and the daughter of Pixodaros, the king of Karia. He rendered important services in the war against Darius; and when Dêmêtrios, a member of the select bodyguard, was arrested on suspicion of being concerned in the conspiracy of Philôtas, Ptolemy was promoted to fill his place. It was he who obtained information of the plot of Hermolaos, and by revealing it was probably the means of saving the king's life. In the battle with the Aspasians, Ptolemy slew their leader with his own hand, and in the campaigns in India he was on several occasions entrusted with separate commands of great importance. The story of Alexander's dream, which led to the discovery of a plant by which Ptolemy was cured of a dangerous wound inflicted by a poisoned arrow, must be apocryphal, since Arrian, who had Ptolemy's own memoirs of the expedition constantly before him, is silent on the subject. At Sousa he received in marriage a daughter of Artabazos. Alexander's death he obtained Egypt as his share of the empire, and raised that country to a high pitch of prosperity. He reighed for no less than forty years. The dynasty which he founded, after subsisting for nearly two hundred years, ended with the death of Kleopatra.

PTOLEMY III. ascended the throne of Egypt in 247 R.C. in succession to his father Ptolemy Philadelphos. In the early part of his reign he overran Syria, and having thence turned his arms



FIG. 25.—PTOLEMY III.

eastward, advanced as far as Babylon and Sousa, and received the submission of all the upper provinces of Asia as far as the borders of Baktria and India. On returning to his kingdom he carried back with him the statues of the Egyptian deities which Kambyses had removed to the East, and restored them to their proper temples, an act which won for him the gratitude of the Egyptians and the title by which he is generally known, Euergetes, i.e. Benefactor. Like his father he distinguished himself by his munificent patronage of literature and science. He was one of the kings to whom Buddhist missionaries were sent by the Indian king As'ôka. He died in the year 222 B.C.

PTOLEMY PHYSKON, king of Egypt, succeeded his brother Ptolemy VI., surnamed Philomèter.

RÔXANA, the daughter of the Baktrian chief Oxyartes, was considered by the Macedonians the most beautiful woman in Asia, next to the wife of Darius. Alexander, who found her charms irresistible, made her his wife, and she bore him a post-humous son, called Alexander Aigos, who was admitted to a share of the sovereignty under the regency of Perdikkas. Before his birth she had enticed Alexander's other widow, Barsinê or Stateira, to Babylon, and caused her to be murdered. She subsequently fell, with her son, into the power of Kassander, who placed them both in Amphipolis, where in 311 B.C. they were both murdered by their keeper, Glaukias.

SAMBUS was the satrap of a mountainous country adjoining the kingdom of Mousikanos, with whom he was at feud. His capital, called Sindimana, has been identified with Sehwân, a city on the Indus, for which see Note S. Sambus fled on Alexander's approach, not to evade submission, but because he learned that his enemy, Mousikanos, had been received into the conqueror's favour.

SANDROKOTTOS (CHANDRAGUPTA).—Sandrokottos, with the exception perhaps of his grandson, As'ôka, was the greatest ruler ancient India produced. Though of humble origin, he overthrew the Macedonian power in the Panjâb, conquered the kingdom of Magadha, and founded a wide empire such as no Indian king had before possessed. He is also memorable on another account. Those learned men who about a century ago took up the study of Sanskrit, established his identity with the Chandragupta who is mentioned in the Buddhist Chronicle of Ceylon as the founder of the Mauryan dynasty of Magadha, and by fixing the date of his accession to the throne of that kingdom, supplied the chronology of ancient India with its first properly-ascertained aera, and thus brought it into line with the chronology of general history.

Besides the notices of this great sovereign in the writings we have translated, the following occur elsewhere in the classics:—Appian (Syriaké, c. 55), speaking of Seleukos, says: "And

having crossed the Indus, he warred with Androkottos, the king of the Indians, who dwelt about that river, until he entered into an alliance and a marriage affinity with him." Strabo (II. i. o) says: "Both of these men were sent to Palimbothra, Megasthenes to Sandrokottos, and Dêimachos to Allitrochades, his son," and in XV. i. 36 repeats the statement as concerns Megasthenes. XV. i. 53 we read: "Megasthenes, who was in the camp of Sandrokottos, which consisted of 400,000 men, did not witness on any day thefts reported which exceeded the sum of 200 drachmai, and this among a people who have no written laws. who are ignorant even of writing, and regulate everything by memory." Lastly, in XV. i. 57 we read: "Similar to this is the account of the Enotokoitai, of the wild men, and of other monsters. The wild men could not be brought to Sandrokottos. for they died by abstaining from food." Arrian in his Indika (c. 5) says: "But even Megasthenes, as far as appears, did not travel over much of India, though no doubt he saw more of it than those who came with Alexander, the son of Philip, for, as he says, he had interviews with Sandrokottos, the greatest king of the Indians, and with Pôros, who was still greater than he."1 Lastly, Athênaios mentions him in his Deipnosophists (c. 18 d): "Phylarchos says that among the presents which Sandrokoptos, the king of the Indians, sent to Seleukos were certain powerful aphrodisiacs." It will be observed that Athênaios transcribes the name of the Indian king more correctly than any of the other authors.

These detached notices, combined with those which appear in the translations, we may now gather together into a connected and consistent narrative. Sandrokottos was of obscure birth, and, from the remark of Plutarch that in his early years he had seen Alexander, we may infer that he was a native of the Panjâb. It was at one time thought that he had in some way offended the conqueror, and that to escape the effects of his displeasure, he had fled for protection to the court of Magadha. But this belief must now be given up, as it was based on a corrupt passage in Justin, which, by the restoration of the correct reading, shows that it was not Alexander whom he had offended, but Nandrus or Xandrames, the Magadha king. We do not know what induced Sandrokottos to leave his home and take service under the latter monarch, but we incline to attribute it to a sentiment of patriotism forbidding him to seek office or advance-

say that Sandrokottos was greater even than Pôros.

¹ A slight emendation of the reading (suggested by Schwanbeck) restores the passage to sense, making Arrian

ment under a power which had crushed the liberties of his country. What the nature of his offence against Nandrus was does not appear, but he so dreaded his resentment that he quitted his dominions and returned home to the Panjab. He found it. although Alexander had now been six years dead, still under Greek vassalage, and ruled as formerly in civil matters by Omphis of Taxila and the great Pôros, while the military administration had passed into the hands of Eudêmos. Soon after his arrival. however, the order of things was violently disturbed. Eudêmos having decoyed Pôros into his power, treacherously murdered him,1 but had no sooner done so than he was recalled to the west to succour Eumenes in his war against Antigonos. As he took with him 3000 foot, 500 horse, and 125 elephants, he denuded the province of the main strength of the force by which it was held in subjection, and his departure was fatal to Greek The Indians, who longed for freedom, and were no doubt greatly incensed by the murder of Pôros, rose in revolt. Sandrokottos, who headed this movement, having collected a band of insurgents, overthrew the existing government, expelled the remainder of the Greek garrison, and finally installed himself in the sovereignty of the Panjab and of all the lower valley of the The insurgents, whom he led to victory, are called by Justin robbers; but we must not thence infer that he was a bandit leader, who, by taking advantage of an opportune crisis, rose to power by the help of desperadoes whose crimes had banished them from society. His adherents were, in point of fact, chiefly the Aratta of the Paniab, who were always called robbers, and are denounced as such in the Mahabharata. The Kathaians, who so stoutly resisted Alexander at Sangala, were included under this designation, which means Kingless, and implies that they lived under republican institutions. The stories told by the same author of the lion which licked the sweat from Sandrokottos when asleep, and of the elephant which volunteered to carry him into battle, and thus gave presages of his future greatness, reflect the true spirit of oriental romance, and were no doubt derived from native traditions which somehow found their way to the west. They remind one of Joseph's dreams, in which he saw the sheaves and then the heavenly bodies falling down in obeisance before him.

Sandrokottos while in Magadha had seen that the king was held in such odium and contempt by his subjects that, as Plutarch

held till then by Peithôn son of Agênôr.

¹ It seems that Pôros, after Alexander's death, had possessed himself of the satrapy of the Lower Indus,

tells us, he used often afterwards to speak of the ease with which Alexander might have possessed himself of the whole country. He accordingly had no sooner settled the affairs of the Panjâb than he prepared to invade the dominions of his former master. The success which he anticipated followed his arms. He overthrew with ease the unpopular despot, and having received the submission of Magadha, extended his conquests far beyond its eastern limits. He was thus able to combine into one great empire the regions both of the Indus and the Ganges. He established the seat of government at Palibothra, the capital of Magadha, a great city advantageously situated at the confluence of the Erannoboas or Sôn with the Ganges, and on the site now occupied by Pâtnâ, beneath which, at a depth of from 12 to 15 feet, its ruins lie entombed.

While Sandrokottos was thus, with a genius like that of Akbar, welding the states of India into unity, the successors of Alexander were too much engrossed with their internecine wars to concern themselves with his doings; but when they had for a time composed their differences, Seleukos Nikator, the king of Syria, advanced eastward to recover the Indian conquests of Alexander. The date of this expedition cannot be fixed with precision, but it was probably made in the year 305 B.C., or about ten years after Sandrokottos had ascended the throne of Palibothra. records of it are unfortunately lost. It seems that he was allowed to cross the Indus without opposition, but it is not known how far he advanced into the country. We do not even know whether the hostile armies came into actual conflict, but we may conjecture that the sight of the vast and formidable host brought into the field by his antagonist, who was an experienced commander of the stamp of Pôros, led him to think discretion would be the better part of valour, and to prefer entering into negotiations rather than to risk the chance of defeat. At all events he concluded a treaty by which he not only resigned his claims to the Greek conquests beyond the Indus, but ceded to the Indian king considerable districts extending westward from that river to the southern slopes of the Hindu-Kush. pact was cemented by a matrimonial alliance, the Syrian king giving his daughter in marriage to Sandrokottos. relations seem to have subsisted ever afterwards between the two sovereigns.

Seleukos sent as his ambassador to the Indian court his friend and companion Megasthenes. This was a fortunate choice, for while there Megasthenes, who was an acute observer and of an inquisitive turn of mind, composed a work on India, in which he gave a faithful account of what fell under his own observation, as well as of what facts he could gather from trustworthy reports. That work, now lost, was the source whence Strabo and other classical authors derived most of their information regarding India. In such of the fragments thus preserved as relate to Sandrokottos, we find an admirable picture of his system of government, of his personal habits, and of the regulations of his court. He did not live to old age, but died in 291 B.C., before he had reached his fifty-fifth year,

When we turn to the Buddhist accounts of Chandragupta we find them tally so closely in all main points with the Greek accounts of Sandrokottos that no doubt can be left that the two names which are so nearly similar denote but one and the same person. As he was the founder of the dynasty to which the pious As'ôka, the Constantine of the Buddhist faith, belonged. the Buddhist writers assign to him an honourable pedigree which connected him even with the royal house whence Buddha himself sprang. His father, they tell us, reigned over a small kingdom situated in a valley among the Himalayas, and called Maurya, from the great number of its peacocks (Mayura). was killed in resisting an invasion of his enemies, but his queen escaped to Pataliputra, where she gave birth to a son whom she exposed in the neighbourhood of a cattle shed. The child, like Oedipûs, was found by a shepherd, who called him Chandragupta (Moon protected), and charged himself with his maintenance. There resided at that time in Pataliputra a Brahman who had come from the great city of Taxila in the Paniab, and whose name was Chânakya. To him King Dhanananda had given an insult which could be expiated by nothing short of his destruction. While the Brahman was casting about for means whereby he could clear his score with the offender, Chandragupta, now a boy, fell under his cognisance. Having discovered that he was of royal descent, and foreseen from his conduct among his companions that in after life he would be capable of great achievements, he bought him from the shepherd and gave him a training adapted to make him a fit instrument for the execution of his When Chandragupta had grown up, his master put under his command a body of troops kept secretly in his pay, and attempted a rebellion, which proved abortive. Chandragupta fled to the desert, but having ere long collected a fresh force he invaded Magadha from the border, that is, from the side of the Panjab. He captured city after city till the capital itself fell into The king was slain, and Chandragupta ascended the his hands. vacant throne.

Another form of the native tradition assigns his paternity to Dhanananda (the last of the eight Nanda kings, who ruled in succession over Magadha), though not by his queen, but by a woman of low caste—a sudra called Mura. The Brahmans made this base-born scion of the royal house the instrument of their rebellious designs, and with the help of a northern prince, to whom they offered an accession of territory, raised him to the throne while he was yet a youth, and put Nanda and his eight sons to death. They did not make good their promise to their ally, but rid themselves of him by assassination. His son Malayaketu marched with a large army, in which were Yavanas (Greeks), to revenge his death, but returned without success to his country. It has been supposed that this expedition may have been the same as that of Seleukos.

The Nanda dynasty which was supplanted by the Mauryan in 315 B.C. had succeeded to that of Sisunâga in 370 B.C. Its last member, whom the Greeks call Xandrames and Curtius Agrammes, is variously named in native writings Dhananâda, Nanda Mahâpadma, and Hiranyagupta. Xandramas (of which Agrammes seems to be a distorted form) transliterates the Sanskrit Chandramas, which means Moon-god. A Hindu play—the Mudrâ Râkshasa—produced early in the Mahommedan period refers to the revolution by which Chânakya raised Chandragupta to power, but is of no historical value. Chandragupta was succeeded by his son Vindusâra, who is called by Strabo Allitrochades, and by Athênaios (xiv. 67), Amitrochates, a form which transliterates the Sanskrit Amitraghâta, a title by which he was frequently designated, and which means enemy-slayer. He was succeeded by his son As'ôka in 270 B.C.

SELEUKOS NIKATOR, one of Alexander's great generals who made himself king of Syria, was the son of Antiochos, an officer of high rank in the service of King Philip. Seleukos was distinguished for his great personal strength and courage, and when he accompanied Alexander into Asia held a command in the companion cavalry. He crossed the Hydaspês with Alexander himself, and took an important part in the great battle which followed. At Sousa he was rewarded for his eminent services with the hand of Apama, an Asiatic princess, the daughter of Spitamenes. In the dissensions which broke out after Alexander's death among his generals, Seleukos sided with Perdikkas and

¹ The passage states that Amitrochates, the king of the Indians, wrote to Antiochos asking that king to buy and send him sweet wine, dried figs, and a sophist; and that Antiochos replied: We shall send you the figs and the wine, but in Greece the laws forbid a sophist to be sold. Athenaios quotes Hégésander as his authority.

the cavalry against Meleager and the infantry, and was in consequence made Chiliarch of the companions, one of the highest offices, and one which Perdikkas himself had previously held. He accompanied Perdikkas into Egypt, but he there put himself at the head of the mutineers by whom his patron was assassinated. At the second partition of the provinces made at Triparadeisos 321 B.C. he obtained the Babylonian satrapy, and established himself in Babylon. He assisted Antigonos in the war against Eumenes, but afterwards contended against him in alliance with Ptolemy. During an interval when hostilities were suspended between himself and his rivals, Seleukos undertook an expedition into India to regain the conquests of Alexander over which San-·drokottos had established his authority. We do not know how far he advanced into India, but he probably again crossed the Hydaspês, which he had crossed twenty years before along with the great conqueror himself. The result of the expedition was a treaty by which Seleukos ceded to Sandrokottos his Indian provinces and the regions west of the Indus as far as the range of Paropanisos, in exchange for 500 elephants, and a marriage alliance by which the daughter of Seleukos became the bride of the Indian king. Immediately either before or after this expedition, Seleukos in 306 B.C., following the examples of Antigonos and Ptolemy, formally assumed the regal title and diadem. the battle of Ipsos 301 B.C., where Seleukos, in league with Ptolemy, Lysimachos, and Kassander, fought against Antigonos, the cavalry and elephants which the Syrian king brought into the field were mainly instrumental in securing the victory. empire of Seleukos then became the most extensive of those which had been formed out of Alexander's conquests, extending from Phoenicia to Baktria and Sogdiana. After being engaged in other wars. Seleukos crossed the Hellespont with an army with a view to seize the crown of Macedonia, but was assassinated at Lysimachia by Ptolemy Keraunos in the beginning of the year 280 B.C. in the thirty-second year of his reign.

SISIKOTTOS was an Indian who had deserted his countrymen and taken service under Bessos. After the conquest of Baktria he took service under Alexander, who, no doubt, obtained from him much valuable information regarding India and its affairs. After the capture of the rock Aornos, Sisikottos was left in command of the garrison which Alexander established there. He afterwards sent messengers to inform Alexander that the Assakenians had revolted from him.

SITALKES was a leader of Thracian light-armed troops in Alexander's service. He was left under Parmenion in Media,

and on Alexander's return from India was put to death for misgovernment.

Solinus was the author of a compendium of geography extracted mostly from the *Natural History* of Pliny. He lived about the middle of the third century A.D.

SOPHEITES OF SOPEITHES was, according to Curtius and Diodôros, king of a territory situated to the west of the Hyphasis. According to Arrian his dominions (or those of a king of the same name) lay along the banks of the Hydaspês, and, as we learn from Strabo, embraced the salt range of mountains called Oromenus by Pliny. With regard to the name, Lassen took it to represent the Sanskrit As'vapati, "lord of horses." M. Sylvain Lévi, however, thinks this a fanciful identification of the two names, erring against Greek and against Sanskrit. He then says: "A drachma of Indian silver coined towards the end of the fourth century B.C. in imitation of Greek money bears the inscription ΣΩΦΥΤΟΥ. The form Sophytes is, then, the only one to be considered. The laws of transcription established by numerous examples give the equivalents: $\omega = \delta$ or aw, $\phi = bh$. Sophytes then leads back to Sobûtha or Saubh. The Gana-pâtha knows precisely a country of the name of Saubhûta. Pânini (IV. ii. 67 sqq.) shows by examples how local names are formed. . . . The name of Sâmkala, etc., is formed in this way. M. Bhandarkar has already recognised in the city of Sâmkala the famous fortress of Sangala, . . . but the Indian savant has not overcome the old prejudice which, regardless of the laws of transcription, identifies Sangala with S'âkala, capital of the Madras (Lassen, Ind. Alt. i. 801). . . . The identification firmly fixed of Sophytes and Saubhûta dissipates henceforward all doubts. Among the names classed in the Gana-patha under the rubric Samkala, etc., is found Subhûta, which gives, in virtue of the rule stated, Saubhûta as the name of a locality. Everything concurs in proving the correctness of our identification."

Sphines.—See Kalânos.

SPITAKES is supposed to be the same as the Pittakos mentioned by Polyainos. He was slain fighting on the side of Pôros in the battle of the Hydaspês. His territories lay near that river.

SPITAMENES, the most formidable and persistent of all the chiefs who opposed Alexander in the regions of the Oxus and Jaxartes.

STASANOR, a distinguished officer in Alexander's army, was a native of Soloi in Cyprus. For services rendered during the Baktrian campaign he was appointed satrap of Areia and afterwards of Drangiana. In the first partition of the provinces after Alexander's death he was confirmed in his satrapy; but in the partition made at Triparadeisos he received the more important government of Baktria and Sogdiana. He ruled his subjects with justice and moderation. He is not heard of in history after 316 B.C.

STATEIRA or BARSINE, the daughter of Darius and wife of Alexander, was murdered after his death by Roxana with the consent of the regent Perdikkas.

STEPHANOS of Byzantium was the author of a geographical lexicon, in which the names of some Indian towns occur. His date is uncertain, but may be referred to the sixth or seventh century of our aera.

STRABO, the great geographer, was a native of Amasea in Pontos. He lived in the reign of Augustus, and during the first five years at least of Tiberius.

SIBURTIOS was appointed by Alexander on returning from India satrap of Karmania, and afterwards of Arachosia and Gedrosia in succession to Thoas. He was confirmed in his government in accordance with the first and the second partition of the provinces. He incurred the displeasure of Eumenes, and thereby secured the patronage of Antigonos. Megasthenes was his friend, and at one time resided with him.

TAURÔN was an officer in Alexander's army, who distinguished himself in the battle with Pôros.

Taxilês, whose personal name was Omphis, ruled a fertile territory between the Indus and Hydaspes, which had for its capital the great and flourishing city of Taxila. He was at feud with his neighbour, King Pôros, and this probably determined him to send an embassy to Alexander while he was yet in Baktria in the hopes of forming an alliance with him which would enable him to crush his powerful rival. He waited on Alexander before he had crossed the Indus, and when he reached Taxila entertained him and his army with the most liberal hospitality. After the defeat and submission of Pôros, Alexander effected a reconciliation between the two princes. Taxilês gave all the assistance in his power to help forward the construction and equipment of the fleet by which Alexander intended to convey a portion of his troops down the Hydaspes and the Indus to the ocean. For this service he was rewarded with an accession of territory. After the death of Alexander he was allowed to retain his power, which had been increased after the murder of the satrap Philip. Subsequently to the year 321 B.C. Eudémos seems to have exercised supreme authority in his province. We

know nothing regarding Taxilês after that date. M. Sylvain Lévi shows that the personal name of Taxilês is incorrectly given by Diodôros as Mophis instead of Omphis, which is the form in Curtius. He gives the reason thus: "The study of the words transcribed from the Indian languages into Greek proves that the o corresponds to an & or to an o in Sanskrit, while the ϕ is the regular transcription of bh. Mophis gives therefore a Sanskrit Mobhi or Mâbhi; neither the one nor the other is met with in the texts; they are both strangers to the language as well as to the history of India. But Ambhi presents itself in the Ganapâtha, a genuine appendix to the Grammar of Pânini." He then shows that Ambhi has been obtained from Ambhas in accordance with an established rule, and thus proceeds: "A double conclusion unfolds itself-ist, The dynasty which was reigning at Taks'as'ilà at the time of the Greek invasion was a family of Kshatriya descended from Ambhas, and designated by the patronymic Âmbhi; 2nd, The dynasty Âmbhi has disappeared with the Greek rule soon after the death of Alexander. revolt of India has swept away without doubt these allies of the stranger. Before the end of the fourth century B.C., Chandragupta, founder of the Mauryan dynasty and king of the Prasyas, joined to his dominions the kingdoms of the basin of the Indus. s'as'ilà became the residence of a Mauryan governor. part played by the Ambhi does not appear to have been considerable enough to preserve their memory long; the mention of . them in the Gana-patha is the only known testimony to their existence. The Gana-patha, and, at the same time, the Grammar of Panini, which is inseparable from it, are then very probably contemporary with the Macedonian invasion." He adds as a footnote, "The mention of the Yavanas (Greeks) and of the Yavanâni (Greek writing) excludes the hypothesis of priority" (See Journal Asiatique for 1890, pp. 234-236).

Teriolites, called also Tyriaspes, was appointed satrap of the Paropamisadai, but was deposed, or, according to Curtius, put to death for misgovernment. His satrapy Alexander then gave to his father-in-law Oxyartes.

TLEPOLEMOS was appointed satrap of Karmania by Alexander on his return from India.

TYRIASPES.—See Terioltes.

VINDUSÂRA, the son of Sandrokottos.—See Sandrokottos.

XANDRAMES, king of Magadha.—See Sandrokottos.

INDICES

I. GENERAL INDEX

II. INDEX OF AUTHORITIES QUOTED OR REFERRED TO

I. GENERAL INDEX

N.B.—When a person or place is designated by two or more names more or less different, these names are generally given together. The modern names of ancient cities, rivers, etc., are bracketed in italics. Proper names which appear in one part of the text spelled after the Greek form, and in another after the Latin, will be found indexed under the Greek form; hence names which commonly begin with C should be looked for under K.

ABARS or Sous, 344 Abastanoi, 155, 252, 292-3 Abisara (Hasara), 375 Abisarês, 69, 76, 92, 112, 115, 129, 202, 203, 216, 274, 278, 380, 402 Abreas, 146-8, 150 Abyla, 123 Acacia, 171 Acadira, 64 Achaimenids, 31, 34 Achilles, Achilleus, 15, 246, 286 Adraīstai, Adrestae, 116, 279, 323 Adrapsa, 39 Agalasseis, 232, 285, 324, 366-7 Agathoklês, 371 Agêma, the Royal Escort, 20 Aghor, river, 168 Agrammes, Xandrames, 221-2, 281-2, 407, 409, 413 Agrianians, 20 passim Ahmedâbâd, 134 Ahwaz, 262 Aigina, Aegina, island of, 150 Aigyptos, river. See Nile Airavati, river. See Hydraôtes Aithiopians, 85, 132 Ajanta, Caves of, 186 Ajax, the elephant of Pôros, 215 Akbar, 407 Asikni, Chandrabhâga Akesinės, Sandabala, river (Chenáb). Its

source, and direction of its course. 87, 88; its Vedic name, 93; described by Ptolemy Sôtêr, 112-3; crossed by Alexander, 113, and recrossed, 129-30, 284, 324; its turbulent confluence with Hydaspês, 137-9; its confluence with the Indus, 155; the voyage down its stream, 350 Aleimachos, 249 Alexander Aigos, 50, 404 a young Macedonian hero, 198-9 King of Epeiros, 380 the Great, his birth, education, and accession to the throne, 15, 16; crosses into Asia, defeats the Persians in three great battles, and takes Babylon, Sousa, and Persepolis, 17-34; pursues and overtakes Darius, 34, 35; invades Hyrkania, quells revolt of the Areians, crosses the Indian Kaukasos, reduces Baktria and Sogdiana and defeats the Skythians, 35-44; recrosses the Kaukasos, subdues the tribes Northern Afghanistân, crosses the Indus, defeats Pôros, subdues the Paniab and valley of the Indus, and returns

Persis and Sousis to Babylon, 57-328; his death and character, 47, 48; his personal appearance and habits, 48, 49; his dress and arms, 147; general results of his eastern expedition, 3-5; list of his historians and estimate of their credibility, 6-15 Alexandreia in Egypt, 27, 49, 80 now Herat, 37 Eschatê, 41 under Kaukasos, 39, 44, 58, 80, 331-2 near Mithânkôt, 253 Alikasudara, Alexander, King Epeiros, 374 Alingar, river (Kow), 61 Alishang, river, 61 Alketas, 50, 57, 68, 69, 97, 374, 382 Allahâbâd, 184 Allitrochadês, Vindusâra, 383, 405, Alôr, 157, 165, 353-4 Altars of Alexander on the Hyphasis, 129, 215, 230, 234, 284, 311, 348-50 Amastris, 393 Amazons, 42, 340 Amb, 77 Ambashtha, Sambastai, Abastanoi, 155 Ambiger, 356, 375 Ambri, probably the Malloi, 324-5 Amisea, birthplace of Strabo, 412 Ammôn, an Egyptian deity identified by the Greeks with Zeus, 27, 49, 135, 164, 282 Amphipolis, 396, 404 Amritsar, supposed by some to occupy the site of Sangala; its name means "Pool of immortality," 348 Amtikina, Antigonos Gonatas, 374 Amyntas, 8, 58, 375-6 Anabasis of Xenophôn, 10 Anamis, river (Mináb), 397 Anaximenês, 8 Andaka, Andéla, 62, 194 Androsthenes, 8, 376 Ankyra (Angora), 24 Antigenês, 50, 104, 160, 209, 376

by way of Gedrosia, Karmania, | Antigonos, 50, 51, 369, 375-6, 382-4, 385, 394, 398, 399, 400-1, 406, 410, 412 Gonatas, King of Macedonia, 52, 376, 380 Dôsôn, 377 wars of his successors, 49-53; Antiochos, a commander of the Hypaspists, 76 father of Seleukos Nikator, 409 I. surnamed Sôtêr King of Syria, 6, 377 II. King of Syria, 52, 377, 380 III. King of Syria, 52, 53 Antipater, Regent of Macedonia, 19, 50, 377-8, 393, 394, 400, 402 Antiyoka, Antiochos II., 52, 374 Antoninus Pius, 9 of Antony, Mark, 253 Ants, gold-digging, 85, 341-2 Aornis. See Aornos, Rock of Aomos, a city of Baktria, 39 Aornos, Rock of, 70-3, 76, 124, 197, 271, 285, 322, 336-9, 410 Apama, wife of Seleukos Nikator and mother of Antiochos Sôter, 409 Apellês, 49 Apes, Indian, 277-8 Aphrikês. See Eryx Apollodotos, 372 Apollonios, 344, 349, 378 Apollophanês, 169, 177, 378 Arabios, Arabis, river (Purali), 167, 168, 262, 397 Arabitai, Arabites, 167, 262, 296 Arachosia, 38, 88 passim Arachôsians, 249, 262 Aral, Sea of, 17, 41 Aratrioi, 116 Aratta, 406 Araxes, river (Bund-Amtr, the Bendameer of Moore), 33 Arbêla. Sæ under Battle Areia, 36, 38, 298, 411 Archelaos, a geographer in Alexander's Expedition, 8 Argos, 124 Argyraspides, the silver-shielded, 20, 321, 376 Ariaspians, Euergetai, i.e. Benefactors, 38 Aribes. See Arabitai Arigaion, 64 Ariobarzanés, 33, 378 Arispai, 367

Aristoboulos, 7, 44, 378 Aristonous, 180, 240, 379 Aristophylai, 58 Aristotle, 15, 44, 379-80, 392 Arjunâyana, Agalassians, 367 Armaël, Armabil. See Harmatelia Armour, 20,000 suits of, received by Alexander, 231 Arrhidaios, Alexander's half-brother, 50 Arrhybas, 394 Arrian, life of, 9-10 Arrow, Indian, described as long and heavy, 210; Alexander wounded by one at Massaga, 195; and in the Mallian stronghold, 148, 239, 289, 312, 325; Ptolemy wounded by one tipped with poison, 255-6, 294-5, 326; the kind used by Indian king in hunting, 189 Arsakês, 129, 377, 380 Arsinoê, mother of Ptolemy Sôtêr, 402-3 Artabazos, 36, 39, 376, 380, 385, 393, 395, 398, 403 Artabios, river. See Arabios Artakoana, 36 Artaxerxes III., 380 Artemidôros, 380 Artemision, 150 Asiknî, river. See Akesinês Askiepiadai, 149 Asklėpios, Aesculapius, 380 As'ôka, king of Magadha, grandson of Chandragupta, 52, 187, 343, 374, 376, 377, 380, 381, 404, 407, 409 Inscription of, 372-3 Aspasioi, war with the, 60-5, 333-4, 339 Ass, wild, 186-7 Assacanus, 194 Assakênoi, Assacani, defeat of the, 65-6, 333-4 Astês, 381 Atâri, 143, 352 Athêna, Minerva, 146, 200, 400 Athenaios, 381 Athénodôros, 247, 381 Athens, 362, 363, 379, 384, 386, 389 Athôs, Mount, 379 Atlas, Mount, 123 Attak, Attock, 72, 78, 84, 131, 343 Attakênoi, 114

Attalos, uncle of Kleopatra the wife of King Philip, Alexander's father, 16, 17, 381 Attalos, Commander of the Agrian. ians, 381 Attalos, one of Alexander's great officers, 51, 57, 62, 64, 69, 98, 160, 206, 375, 382 Augustus, 11, 13, 15, 389, 412 Aurengzêb, 254 Austanês, 57 Ayek, river, 141 BABYLON, 29, 31, 32, 47, 122, 325, 327, 385, 388-9, 400, 402, 410 Bacchus, See Dionysos Bahâwalpûr, 350 Bahîka, 350 Baitian Mountains (Washati), 167, 298 Baitôn, one of Alexander's Mensores, 8, 331, 345, 382 Baktra (Balkh), 39, 41, 44, 58, 247 Baktria, 34, 37; conquered by Alexander, 41-4; included in the dominions of Seleukos Nikator, 410; made an independent kingdom by Theodotos, 477; coins of Graeco-Baktrian Kings, 370-1 Balakros, 64, 200, 382 Balarâma, Indian Heraklês, 70 Balistai, engines for hurling missiles, 21 Bambhra, 164 Banpûr, Bunpoor, 357 Banyan-tree, Ficus Indica, 217 Barber, Indian, 282 Barce, 326 Bargosa, Barygaza (Baroch), 389 Battle of Arbêla, 29, 150, 380, 393, with the Aspasians, 65 of Chaironeia, Chaeronea, 16 of Chilianwâla, 103 of Gaugamêla. See Arbêla of the Granikos, 21-3, 150, 225, 392, 395 of the Hydaspês, 4, 100-10, 203-14, 307-8, 345-6, 360-1,

> 393, 395 of Ipsos, 51, 376, 410

> > 8, 279, 323

of Issos, 25, 29, 30, 394, 395,

with the Kathaians, 116-9, 217-

Bulls, Indian, 202

Battle of Kounaxa, Cunaxa, 19 of Kynoskephalai, 21 with the Malloi, 145, 236 of Meani, 30-1 Barsinê, Stateira, daughter of Darius, and wife of Alexander, 46, 382, 398, 404 Barzaentes, 37, 203, 382 Bazâr, 194, 335 Bazaria (Bokhara?), 43 Bazira, 67, 70-1, 335 Beas, river. See Hyphasis Bean, the Egyptian, 131 Begrâm, plain of, 332 Beira, 194 Bela, 356-7 Beluchistan, 170 Bêlus, temple of, 31 Beryls, Indian, 220 Bêssos, Satrap of Baktria, 34, 35, 36, 39-40, 41, 76, 150, 382-3, 398, 410 Bhakar, 160, 353, 354 Bhêranah, 116 Bhimber, 366 Bhira, Bheda, 136 Bibasis, river. See Hyphasis Bidaspes, river. See Hydaspês Birds, Indian, which talk, 186 Bitôn, 247-8 Bokhara, 41 Bolan Pass, 160, 354, 382, 393, 403 Bôlitai (Kabulis), 158 Bosporos, 90 Boukephala, a city founded in honour of Alexander's favourite horse, 110, 130, 231, 277, 284, 309, 323 Boukephalos, Boukephalas, Alexander's favourite horse, 101, 110, 111, 309, 323, 212 Boumodos, river, 150 Boxos, 185, 247-8 Brahmanábád, 353, 355, 356 Brachmans, Brahmans, 143, 159, 160, 293, 306, 343, 358-9, 362, 368, 378, 392, 395 Brahmaputra, river, 184, 367 Branchidai, 282 Bridge made over the Indus, 72, 78, 83, 90, 272 Bridging of rivers, 90-1 Buddha, 408 Buddhism, 381 Buddhists, 359

Burindu, Parenos, river, 77, 339 Burma, 187 Byzantium (Constantinople), 379 CAESAR, 12, 13, 14, 214 Calingae, 364 Camp, Alexander's, on the Hydaspês, 344-5 Cedrôsia. See Gedrôsia Cerealis, a Roman General, 227 Ceylon, 374 Chachar. See Chuchpûr Chaironeia. See under Battle Chânakya, 370, 408, 409 Chandrabhâga, river. See Akesinês Chandragupta, King of Palibothra. See Sandrokottos Chares, Cares, 7, 44, 383 Charikar, 38, 331 Chariots, war, 207 Charus, a brave Macedonian youth, 198, 199 Chenáb, river. See Akesinês Chittral, 61 Choarênê, 160 Choaspes, river, 61, 62, 64, 194, 338 Chremês, an Athenian Archon, 110, 273-4 Chuchpûr, Chachar, 156, 293, 253 Cicero, 11 Claudius, 11, 395 Cleochares, 92, 203 Cleophis, Queen of Massaga, 194, 196-7, 269, 322, 335, 383 Clitarchos. See Kleitarchos Coins, Roman, 372; Indian, 201 Colonies founded by Alexander, 58 Colonists, Baktrian, 289 Comorin, Cape, 184 Companion, Cavalry, 57 passim Confluence of the Hydaspes and Akesinės, 137-9, 233-4, 286 of the Akesines and Hydractes, 155, 242, 352 of the united stream of the Panjáb rivers (called the Akesines, now the Panjnad) with the Indus, 155 of the Hyphasis with the Satlej, 120-1, 349 of the Hyphasis (Satlej?) with the Akesinês, 155

Constantine the Great, 408 Corinth, Isthmus of, 150 Cornelius, P., 274 Cotton, 186, 188 Crete, 386 Crocodiles, 139 Cuphetes, river, 323 Curtius, Q. Rufus, life of, 10-12 Cutch, a colouring matter, 171 Cyprus, 27 Cyropolis, 40 Cyrus the Great, 17, 34, 38, 40, 46, 86, 170, 173, 358 Cyrus the Younger, 19 DAEDALA, Daidala, 64, 194, 322, Daedali Mountains (Mt. Dantalok?), 64, 335 Dahae, Dahans, 208, 225 Daityas, 83 Damascus, 26 Damis, 344 Dandamis. See Mandanês Dardai, 341 Dardistan, 187 Darius Hystaspes, divides his empire into satrapies, 18; copy of his seal, 29; was paid tribute by the Arabitai and Oreitai, 167 Kodomannos, state of the Persian empire at his accession to the throne, 18, 19; defeat of his army at the Granikos, 21, 22; at Issos, 24-6; his treasures and family seized at Damascus, his offers to Alexander rejected, 28; his defeat at Gaugaméla, and flight to Arbêia, 29-31; his flight from Ekbatana and assassination, 34, 35; Arrian's estimate of his character, 35; his contrast to Pôros, 108, 346 Dataphernês, 39 Dêimachos, 8, 383, 405 Delta of the Indus, Patalênê, 84, 160, 352-3, 356 of the Nile, 357 Dêmêtrios, one of the Sômatophylakes, 38, 383, 403 Son of Pythônax, 69, 98, 104.

> 114, 144, 360, 383 Poliorkêtês, son of Antigonos,

and King of Macedonia, 51, 151, 376, 383, 400 Dêmophôn, 236, 287 Démosthenês, 16, 381 Derbend, 77 Desert east of the Indus, 221 Dhanananda, 408 Diamouna, river. See Iomanês (Jannå) Dêbal, 169 Dilâwar, 97 Dimachai, 21 Dimoirites, Duplicarius, 146, 147 Diodôros Sic., life of, 13-14 Diodotos of Erythrai, 8 Diogenês, 315, 391, 398 Diognêtos, 8, 331, 345 Dionysopolis. See Nysa Dionysos, Bacchus, 5, 79, 80, 82, 124, 136, 154, 179, 191, 192, 226, 252, 265, 299, 317, 321, 340, 351 Dioskorides, 384 Dioxippos, a famous Athenian athlete, 249, 250-1, 290-2, 351 Dir, 76 Diridotis (Teredon), 397 Doanas, river. See Dyardanês Dog and lion fight, 220-1, 280, 363-4 Dogs, Indian, 363-4 Dorsanes, Indian Heraklês, 70 Doxarês, 92 Drachma, Greek silver coin, 372 Drangiana (Seistan), 37, 298, 411 Dudhial, 345 Drypatis, daughter of Darius and wife of Hêphaistiôn, 386 Dyades, 196 Dyardanes, river (Brahmaputra?) 184 Dyrta, 76 EDOM, 186 Ekbatana, capital of Mêdia (Hamadan), 30, 34, 47, 126, 362, 384, 385, 386, 392 Elam, Mount, Râm Takht, 338-9 Elburz Mountains, 35 Elephants, presented to Alexander by Taxilês, 58; by Abisarês, 112; objects of terror to horses, 96; part played by them in the battle

of the Hydaspês, 103-6, 208-13,

274-5, 308; Sandrokottos gives | Gaza, 27, 400 five hundred to Seleukos Nikatôr in exchange for the Panjâb and territories west of the Indus, 410 Embolima, 72, 200, 336-7 Emodoi Mountains (Himalayas), 131 Enotokoitai, a fabulous race, 405 Eordaia, 399 Ephêmerides (Daily Gazette), 7, 384 Epiktêtos, 9, 384 Erannoboas, river (Sôn), 187, 407 Eratosthenês, 384 Erix, Eryx, Aphrikes, 77, 200, 272, 378 Erythrae, 341 Erythraian Sea, 13, 183, 185 Erythrus, 185 Etymander, river (Helmund), 38, 184 Euaspla, Choaspes, river, 62 Eudêmos, 45, 177, 384, 406, 412 Eudoxos, 188 Euergetai. See Ariaspians Eukratides, 343, 344 Eumenês, Alexander's secretary, 7, 8, 50, 51, 119, 218, 369, 375, 376, 380-5, 393, 398-401, 406, 410, 412 Euphrates, river, 24, 29, 47, 88, 91, 123, 262, 296, 301 Euryalus, 198 Euthydêmos, 53

FICUS INDICA. See Banyan-tree Firûzâbâd, 169

GADEIRA (Cadis), 123 Gadrôsoi. See Gêdrosioi Gândhâra, 59, 62, 333, 364, 399 Gandaridai, 279, 323 Gandaris, 112, 133, 134 Gangaridae (Gonghris), 221, 281, 283, 310, 364-5 Gangê, 365 Ganges, river, 12, 13, 84, 123, 183, 184, 221, 234-5, 310, 349, 353, 367, 393, 407 Gates, Amanian, 25 Kaspian, 34, 122 Kilikian, 223 Persian (Kalek Safed), 33, 378 Syrian, 24 Gaugaméla. See under Battle

Gedrosioi, 169, 171-2, 175, 179, 180, 262-4, 296, 298, 317, 401, 412 Gesteani. See Kathaians Ghâra, river, 162 Ghôri, tribes of, 66 Girnâr, 374 Glaukias, murderer of Rôxana, 404 Glausai, Glaukanikoi, 111 Gods, Indian, 191 Gold, 187, 341-2 Gordian knot, 24 Gordion, Gordium, 24 Gorgias, 59, 98, 385 Gorys or Gorydalê, 61, 62 Gouraios, river (Panjkora), 60, 66 Granikos, river. See under Battle Griffins, Gryphons, 85 Gundulbar, 134 Gymnosophists. See Philosophers Hadrian, 9 Hagês, 207 Haidarâbâd, Patala, 84, 165, 167, 353, 355-7, 396 Halikarnassos, 23

Hannibal, 23, 100, 237 Harapa, 141 Harmatelia, 256, 294-5, 355 Harpalos, cousin of Alexander, 230, 379, 385-6, 396 Hasan Abdal, 342 Hashtnagar, 59, 339, 342 Haur. See Ora Hêgelochos, admiral of Alexander's fleet in the Aegean Sea, 28 Hégemôn, an Athenian Archon, 95, 110, 214 Hêkataios, 386 Hekatompylos (Damaghan?), 35, 36 Helikôn, a Rhodian artificer, 147 Hélioklés, 371 Hellespont, 90, 122, 410 Helmand, river. See Etymander Henry IV. of France, 246 Hêphaistion, 38, 45, 47, 59, 60, 71, 78, 83, 98, 114, 121, 129, 133, 136, 137, 139, 161, 162, 167-9, 180, 191, 201, 202, 209, 262, 279, 281, 285, 381, 385, 386, 392-3 Héraklés, Hercules, 5, 15, 28, 70, 71, 82, 124, 135, 191, 197, 208,

226, 232, 271, 285, 290, 322, Indus, river, sources of, 84; its breadth, 341, 366 Hêraklês, son of Alexander by Barsinê, 398, 402 Hêrakôn, 178, 386 Herat, 37, 298 Hermês, 356 Hermolaos, 44, 246, 403 Hermos, river, 89 Hêrodotos, 18, 70 Hesidrus, river. See Satlej Hiacensanae. See Agalassi Hieronymos, 7 Hieropolis, 384 Hindu-Kush Mountains, 407 Himyar, 185 Hingul, river, 169 Hippasioi. See Aspasioi Hiranyagupta, 409 Hoplites, 60 Horratas, Horatus, Koragos, 249-51, 290-2, 390-3, 351 Houpiân, Opianê, 332 Hydaspês, river, Vitastâ, Bedasta (////lam, Jhelum), 84, 88, 92-5, 129-39, 202, 204, 229, 230, 345-6, 350, 396, 400, 409, 412 Hydraôtês, river (Ráví), 84, 88, 114, 115, 120, 129, 141, 144, 154, 155, 217, 232, 347, 352, 401 Hylobioi, Indian ascetics of the woods, 358, 368 Hypanis, river. See Hyphasis Hypaspists, 20, 60 passim Hyphasis, river, Hypanis Vipasâ (Beas Beias), 88, 112, 114, 120, 121, 126, 129, 155, 221, 281, 345, 347-8, 491, 411 Hyrkania, 35, 124, 401 Hyrkanian Sea (the Kaspian), 87, 122-3 Hwen Thisang, a Chinese pilgrim,

IARCHAS, 378 Ichthyophagoi, 169, 171, 172, 180, 262-3, 298, 316, 397 Ida, Mount, 21 Ilion, Troy, 23, 146, 148, 401 Illyrians, 20, 124, 245 India, general description of, 85-6, 183-191 Indika, Arrian's, 10, 86 of Megasthenês, 10, 407-8

168

85, 155; its length, 161, 231; its bifurcation, 162; changes of its course, 157, 158-9, 353; its mouths, 164-6, 191, 257-61; its tides, 163, 258-61, 367; its resemblance to the Nile, 132 Infanticide, practised in the Panjab, 219, 280, 347 Interment of the dead, curious mode of, among the Oreitai, 297 Iomanês, river, Yamunâ (Jamnd), 93, 184 Ionia, 23, 122 Istros, river (Danube), 90 Ivy, 80, 82, 193 ŢALÂLÂBÂD, 61, 62, 333, 338 Jalâlpûr, 94, 97, 110, 129, 344, 345, 349 Jaxartes, river, 40, 41, 86, 88, 122, 245, 411 Jhîlam, Jhelum, a town, 94, 97, 129, 344, 345 river. See Hydaspês Johiyas. See Ossadioi Juno, 135 Kabul, river, 3, 323 Kach Gandâva, 157, 354 Kachh, Gulf of, 221 Ran of, 165, 353 Kafîristân, 61, 332-3 Kafirs, 340 Kaikeyas, 349, 363 Kaîkos, river, 89 Kailasa, Mount, 84 Kalaka Serai, 342 Kalama, 316 Kalanos, 46, 301, 315, 343, 386-92 Kallisthenês, 8, 44, 58, 379, 380, Kalpê (Rock of Gibraltar), 123 Kálsi, 374 Kambistholi, 114 Kambysês, 403 Kandahar, 38, 112 Kanishka, 344, 392 Kanoje, Kanyakubja, 366 Kappadokia, 9, 24, 122 Karâchi, 164, 167, 262, 297, 396 Karchêdôn (Carthage), 127 Kardia, 7 Karians, 132

Karmania, 45, 160, 169, 179, 180, 397, 412, 413 Kartazôn, Unicorn, 186-7 Karun, river, 262, 397 Kashmîr, 69, 111, 112 Kaspatyros, 341 Kassander, 51, 379, 394, 398, 402, 404, 410 Kassandreia, 378 Katanês, 57 Katapeltai (Catapults), 21 Kathaia, 133, 347, 369 Kathaians, 115, 279, 323, 406 Kâthiawâr, 347 Kaukasos, Mount, 58, 83, 84, 87, 88, 95, 122, 131, 183 Kaystros, river, 89 Kedj, 357 Kekaya, Kêkeoi. See Kaikeyas Kelainai, Caelaenae, 23 Kerkiôn (Maina?), 186 Kêteus, 369 Khaiber Pass, 59, 60, 385 Khoês, river (Kow), 61 Khojent, 40 Khorasmians, King of the, 42 Khoriênês, 44, 59 Kijil, 39 Kilikia, Cilicia, 24-6, 223, 384 Killouta. See Skilloustis Kleander, 178, 392 Kleisobara, 184 Kleitarchos, Clitarchus, 8, 11 Kleitos, 22, 38, 43, 59, 98, 116, 140, 203, 380, 386, 392-3 Kleopatra, Alexander's half-sister, 394 Queen of Egypt, 253, 403 Knidos, 149, 380 Kôa, river (Kabul R.), 61 Koinos, Coenus, 98, 104, 105, 113, 114, 125, 127, 128, 133, 194, 200, 209, 227, 229, 230, 360, 393 Kôphês, Kôphên, river (Kabul), 43, 59, 61, 62, 66, 69, 70, 72, 73, 78, 79, 93, 323, 334, 338, 339, 364 Koragos. See Horratas Korî, river, 165 ' Kôs, island of, 149, 241, 380 Kôs Meropis, 112 Kot Kamalia, 141 Krateros, 35, 36, 42, 44, 45, 47, 50, 57, 62, 64, 66, 97, 98, 102, 107, 111, 114, 133, 136, 137, 139, 157, 158, 160, 177, 191, 192, 205, Manchur, Lake, 355

243, 252, 285, 354, 375-6, 382, 393, 400, 402 Krêtheus, 172 Krishna, 355 Kritoboulos, 241 Kritodêmos, 149, 241 Kshatri. See Xathroi Kshatriya caste, 347, 401 Kunar, river. See Choaspes Kydnos, Cydnus, river, 24 Kynanê, Alexander's half-sister, 375 Kyrênê, 28, 384 Kyrsilos, 8, 393 Kyzikos, Cyzicus, 21 LAGOS, reputed father of Ptolemy

Sôtêr, 403 passim Lahore, 114, 161, 348 Lampsakos, 8 Landai, river, 59, 66, 72 Laodikê, 377 Larissa, 8 Larkhána, 158 Leonidas, one of Alexander's tutors, 15 Leonnatos, 51, 61, 64, 65, 146, 147, 148, 150, 162, 166, 169, 179, 209, 240, 261-2, 264, 297, 299, 394, 397, 399 Libya, 122, 123 Limnaios, 312 Livy, 12 Lizards, 339 Lydia, 122 Lykia, 23, 122 Lysimachia, 410 Lysimachos, one of Alexander's tutors, afterwards King of Thrace, 15, 50, 51, 98, 119, 180, 388, 394, 410

MAEDI, 245 Magadha (*Bihdr*), 365-6, 380, 404-8 Magas, 52, 374, 380 Mahaban, Mount. See Aornos Mahorta, 158 Maiandros, Maeander, river, 23, 89 Maiôtic, Lake (Sea of Azof), 87 Málán, Cape, 168 Malayaketu, 409 Malloi (People of Mutten), 4, 115, 137, 139, 140, 144, 149, 154, 179, 234, 236-40, 311, 350, 400

Lysippos, 49

Mandanes, Dandamis, head of the Monsoon, 164, 166, 167, 396 Gymnosophists, 315, 386, 391 Manikyâla, 344 Mansura, 355 Marakanda (Samarcand), 40, 41, 43 Marcus Aurelius, 9 Mardians of Persis, 34 of Hyrkania, 36 Mardonios, 16 Mareôtis, Lake, 27 Marginia (Marginan), 42 Marius, Roman Consul, 241 Markianos, Marcian, 380 Mar-Koh. See Mêros Mars, God of War, 290 Marsyas, river, 23 Marsyas, a Pellaian educated with Alexander, 379 Masianoi (People of Massaga?), 339 Massaga, Massaka, Masoka, Mazaga, 66, 67, 71, 194, 269, 306, 334, 338-9, 375 Maurya, 408 Mêdos, river (*Polvar*), 33 Megasthenês, 394-5, 405, 407 Mekrân, 170, 357, 397 Mela, Pomponius, 395 Meleager, 51, 58, 59, 98, 160, 203, 395, 410 Memnôn the Rhodian, 21, 23, 28, 230, 264, 395, 398 Memphis, 27, 28, 31, 49, 282 Menander, a Graeko-Baktrian king, Menelaos, 89 brother of Memnon the Mentôr, Rhodian, 395 Mercenaries, Indian, 269-70, 306 Meroês, 108, 109 Mêros, Mount, 80, 81, 193, 338-9, Meshed, capital of Khorasan, 36, 298 Meta, 197 Methora (Muttra), 184 Midas, 24 Mieza, 400 Milêtos, 23, 89, 172, 386 Minerva. See Athêna Mithânkôt, 156, 253, 293 Mitylênê, 7, 384 Moeres, Moeris, 256, 357 Moghsis, 157

Mong. See Nikaia

Mounychion, an Athenian month, 95, Mousikanos, 157, 158, 160, 217, 253, 293, 356, 395, 399, 400, 404 Mudrâ Râkshasa, a Hindu drama, 409 Müller, Professor Max, 359 Mullinus, Eumenês (?), 197, 248-9, Multân, 114, 139, 143, 161, 353, 352 Mura, 409 Mushti Mountains (Washati), 357 Muttâri, 165 Mykalê, Mount, 87 Myrrh-trees, 170

Nanda, 409 Nandrus, 327, 405-6 Nangnihâr, Nanghenhar, 333, 338 Napoleon, 24, 32 Narâyanasaras, a lake at the mouth of the Indus, 166, 261 Nard, 170 Naukratis, 381 Nautaka (Kurshee or Kesh), 43 Nearchos, 7, 10, 45, 46, 50, 76, 86, 87, 123, 134, 139, 164, 165, 185, 186, 261-3, 296, 300, 316, 376, 379, 385, 394-8 Nekô, 123 Neoritae, 168 Nerbada, river, 367 Nero, 384 Neudros, river, 114 Nikaia (Mong), 110, 130, 134, 161, 231, 284, 323, 332, 344, 350, 398 Nikanôr, 58, 72 Nikomêdeia (Ismiknia), birthplace of Arrian, 9 Nile, river, 27, 89, 131, 123 Nora, 197 Numidia, 123 Nysa, 79, 81, 124, 133, 192, 194, 305, 321, 338-40 Nysatta, 339

OARAKTA, Island of (Kinkm), 185 Oasis, Libyan, 135 Ochos, a Persian King, 46 Ochos, river (Aksou), 42 Oidipous, Oedipus, 408 Ohind, 78, 337 Olympias, mother of Alexander, 15,

385, 398 Olynthos, 8, 392 Omphis, Môphis. See Taxilês Onêsikritos, 315-6, 134, 261, 379, 398 Opianê (Houpiân), 331 Ora (Haur?), 69, 71, 169, 173, 180, 375 Ordanês, 178 Oreitai, 167-9, 256, 262, 264, 296-7, 316, 394, 397 Orestis, 180, 393, 400 Orobatis (Arabutti), 72 Oromenus, Mount, the Salt range, 93, 94, 134, 156, 411 Orosius, 398 Ortospanum (Kabul), 58, 331, 338 Orxinês, 45, 46 Oryx, 187 Ossadioi, Yaudheya, Johiyas, 156, 252 Ouxians, Uxians, 110, 111 Ouxian Pass (near Bebehan), 33 Oxus, river (Amû darya), 39, 41, 411 Oxyartes, father of Rôxana, one of Alexander's wives, 42, 44, 156, 157, 253, 398, 404, 412 Oxydrakai, 137, 149, 154, 234, 236, 248-9, 287, 324-5 Oxykanos, Porticanus, 158, 253-4, 293 Ozinês, 264

PAGES, Royal, 198 conspiracy of the, 44, 58, 392 Paionians, Paeonians, 20 Paktyikê, 341 Palestine, 27
Palibothra, Palimbothra, Pataliputra (Pâtnâ), 8, 71, 187, 366, 405, 407, 408 Pallakopas, river, 397 Pamphylia, 122 Pandaia, daughter of Indian Herakles, Pânini, the great Indian grammarian, 399 Panjnad, river, 155 Panjshîr, river, 39, 61, 70 Paper, 186 Paphlagonia, 24, 122 Papyrus, 186 Paraitakai, 43, 44, 57, 375 Paraitonion, Paraetonium, 28 Parmeniôn, 24-6, 29, 30, 34, 178, 393, 399, 410

51, 132, 135, 247, 377-9, 381, Paropamisadai, 58, 59, 82, 83, 253, 399, 413 Paropamisos, Paropanisos, Mountains of, 38, 58, 82, 87, 410 Parrots, 186 Parsioi, 58 Parthalis, 364 Parthyaia, Parthia, 298, 401 Parysatis, said to have been wife of Alexander, 46 Pasargadai, 34, 45, 123 Pasitigris, Karun, river, 397 Patala (Haidarabad), 84, 161, 162, 165-7, 256, 261, 356-7, 396 Patalênê, Indus Delta, 161, 357 Pataliputra. See Palibothra See Palibothra Pâtnă. Patroklês, 8, 399 Paurava, 402 Pausanias, 399 Peacocks, Indian, 217, 362-3, 407 Pearls, 188 Peithôn, son of Agênôr, 157, 159, 160, 161, 165, 385, 399, 400, 402 Peithôn, son of Krateuas, 50, 140, 143, 144, 180, 399 Pella, birthplace of Alexander, 15, 379, 394 Pellaians, 180 Peloponnêsos, 124 Pelusium, 27 Perdikkas, 50, 57, 59, 71, 78, 98, 99, 116, 140, 141, 145-6, 149, 352, 375-9, 382-5, 395, 399, 400-402, 404, 409, 410, 412 Periklês, 363 Petronius, 11 Peukelaôtis (Hashtnagar), 59, 60, 72, 331, 342, 381 Peukestas, 46, 50, 51, 146-8, 150, 179, 180, 239, 312, 382, 394, 400 Perinthos, 375 Persepolis, 33, 45, 123, 378, 388 Perseus, 28, 135 Persian Gulf, 87, 123 Persians, defeat of, by the Skythians, 86 Persis, 122, 179, 386, 397 Pesháwar, 59, 72 Phalanx, how organised and equipped, 19-20 Pharasii. See Prasioi Pharnabazos, 28 Pharsalos, 8, 393

Phegelas, Phegeus, 121, 221, 281, | Prasianê, 159 365, 401 Philip, King of Macedonia and father of Alexander, 15, 212, 241, 246, 323, 379, 394, 396, 400, 402-3, 409 Philippos, Philip, one of Alexander's great generals, 45, 65, 72, 92, 112, 133, 136, 139, 154, 155, 177, 309, 384, 401, 412 Philosophers, Indian, 190, 306, 313-4, 358-9, 368-9 Philostratos, 378 Philôtas, 37, 65, 198, 382, 383, 386, 398, 403 Phôkiển, Phocion, 402 Phraortes, 378 Phrataphernes, 112, 178, 264, 401 Phrygia, 23 Phuleli, river, 165 Phylarchos, 405 Pillars of Hercules, 123 Pimprama, 116, 217 Pinaros, river, 25 Pipal tree, 191 Pîpilika, 341 Pisidia, 23 Pittakos, 411 Plato, 368, 379 Pliny, 411 Plutarch, life of, 12-3 Polyainos, 402 Polykleitos, 8, 402 Polysperchôn, Polyperchon, 50, 57, 97, 139, 325, 197, 385, 393, 402 Polytimêtos, river (Kohik), 40, 41 Pontos, 83 Pôros, Porus, 4, 13, 92, 110, 112-5, 120, 129, 133, 202-13, 216, 222, 231, 274-6, 282, 322, 365, 386, 393, 400, 401, 405, 406, 412 nephew of, 112, 114, 133, 279 son of, 101, 102, 107 an Indian king who sent an embassy to Augustus Caesar, 389 Portikanos. See Oxykanos Pôseidôn, 164 Postumius, A., 274 Potidaia, Kassandreia, 7 Poura, 123, 172, 177, 357-8 Praesti, 158, 253 Prasioi, Praisioi, 13, 221, 281, 310, 323, 365, 349

Precious stones, Indian, 188 Presidae. See Prasioi Promachos, 389 Promêtheus, 82, 83 Prophthasia (Furrah), 37, 38 Propontis (Sea of Marmora), 21 Psiltoukis. See Skilloustis Ptolemy, son of Lagos, surnamed Sôtêr, King of Egypt, 7, 11, 38, 40, 46, 50, 51, 61, 63-5, 73, 99, 112, 117, 139, 151, 168, 180, 194, 205-6, 209, 244, 255, 262, 295, 296-7, 355, 378-9, 380-5, 388, 394, 396, 399, 400, 402-3, 410 II. Philadelphos, 49, 377, 403 III. Euergetes, 52, 380, 384, 403 VI. Philomêtôr, 404 VII. Physkôn, 188, 404. Keraunos, son of Ptolemy Sôtêr, and King of Macedonia, 410 Purali, river, 167 Pyramids of Egypt, 27 Pythagoras, 315, 391 Pythia, 282

RÂJA HODI, fort of, 337 Râjapatha, Royal road, 93, 349 Rajputs, 350, 354 Râma, 168, 340 Râmâyana, 168 Râmbakia, 168 Rânigat, 337 Râvi, river. See Hydraôtês Rawal Pindi, 344 Red Sca, 183, 185-6 Rhagai, 34 Rhenos, river (Reno), 90 Rhine, river, 90 Rhinoceros, 186, 187 Rhodians, 147 Rhone, river, 100 Rhotas, 94, 344 Rôxana, wife of Alexander, 42, 50, 156, 382, 398, 400, 404, 412

SABAGRAB. See Sabarcae Sabarcae, 155, 252 See Sambus Sabbos. | Sainte-Croix, 10, 13 Sâkâbda, 392

Sakala, 411, 347 Salamis, 150 Sâlatura, 399 Salt Hills. See Oromenus Salmous, 300 Samaxus, 203 Sambastai. See Abastanoi Sâmkala (Sangala), 348, 411 Samudragupta, 351, 367 Sandabala (Sandabaga?), river. See Akesinês Sandrokottos, Androkottos, Sandrokoptos, Chandragupta, 4, 8, 15, 53, 88, 187, 310, 327-8, 365, 380, 384, 386, 395, 399, 404-9, 410 Sangala, 4, 115-20, 217-8, 347-8, 394, 406 Sanggaios, 60 Sanglawâla-Tiba, 348 Saranges, river, 114 Sarasvatî, river (Sursooty), 184, 365 Sardis, 23 Sarissa, the long pike of the Macedonians, 19, 250 Sarmans, S'ramanas, 358-9, 368, 389 Satibarzanes, 36, 38 Satlej, river, S'atadru, Zaradros, Hesydrus, 4, 120, 121, 155, 231, 349 Satrap, Kshatrapa, 18 Saubhuta, Realm of Sophytes, 348 Sehwan. See Sindimana Seistan, 160 Seleukos Nikator, King of Syria, 6, 8, 50-2, 99, 100, 104, 133, 310, 327, 377, 385, 394, 399, 404, 405, 407, 409-10 Semiramis, a mythical Queen of Assyria, 170, 173, 246, 358 Septagen, 186 Septimius Severus, 10 Serpents, Indian, 217, 361-2 Shiraz, 33 Shoes, what kind of, worn by Indians, 188 Shorekôt, 139, 141 Siboi, Sibi, 139, 232, 285, 286, 324, 366 Sibyrtios, Tibyrtios, 88, 177, 264, 412 Sigambri. See Oxydrakai Silei. See Sibi Silphium, 39 Silver, 187, 371

Simoeis, river, 286

Sindh, 352-4, 402 Sindimana (Sehwân), 254-5, 354-5, Sisikottos, Sisocostus, 76, 102, 200, 410 Sisunâga, 409 Sitalkês, 178, 410-11. S'iva, 70 Skamander, river, 286 Skilloustis, Killouta, 164, 316 Skylax, 132 Skythians, 122-4, 208, 226-7 Smyrna, 89 Sogdiana, 39 Sogdians, 225 Sogdoi, Sodrai, Seorai, 157, 293, 354 Sôkrates, 9, 315, 391 Solinus, 4, 11 Soloi, 411 Sôma, 190 Somatophylakes, Alexander's select body-guard, names of the, 179, 180 Sôn, river. See Erannoboas Sonmiyáni, Bay of, 167 Sopeithes, Sopithes, Sophytes, 133, 134, 187, 219, 220-1, 279, 280-1, 348, 349, 411 Sophagasenos, 53 Souastos, river, 59, 61, 334, 335 Sourasenoi, 184 Sousa, 32, 45, 178, 301, 385, 386, 393, 394, 400, 401, 403, 409 Sousia (Sous), 36 Sousis, Sousiana, 397 Sparta, 16, 296 Sphines. See Kalanos Spitakės, Pittacus, 107, 411 Spitamenes, 39, 40-3, 379, 409, 411 S'ramanas. See Sarmans Stadium, length of, 71 Stageira, 379 Stateira, daughter of Darius, and wife of Alexander, 301, 386, 412 Stathmos, 8 Stephanos of Byzantium, 412 Strabo, 412 Stymphalia, 382 Sudracae. See Oxydrakai Sudras, 351, 354, 409 Suicide, practice of, in India, 190, 306 Sunium, 150 Surát, 254 Suttee, Sati, custom of, 219, 279, 347, 369

Swat, river. See Souastos Sword-blades of Indian steel, 252 Syrakousai. See Oxydrakai Syria, 26 and passim Syria, Hollow, 122

TABRÂNÂLÂ. See Tiberoboam Tapeirians, people of Taburistan, 35 Taprobanê, Ceylon, 187, 372-4, 398 Tauala, Patala, 296 Taurôn, 100, 104, 209, 412 Tauros, Mount, 23, 24, 58, 87, 88, 398 Taxila, 44, 83, 92, 107, 126, 215, 285, 342-4 Taxilês, Omphis, Môphis, 45, 58, 59, 72, 83, 92, 93, 108, 112, 177, 201-3, 212, 231, 273, 305-6, 361, 365, 371, 378, 383, 384, 386, 390, 398, 401, 402, 406, 412 Telephos, 172 Terioltes. See Tyriaspês Têthys, ocean goddess, 216 Thapsakos, 29 Thasos, 8 Thatha, Dêval, 356-7 Thebes, in Boiôtia, 17, 124, 400 Theodotos, Diodotos, 52, 377 Theophilos, 147 Theophrastos, 379 Thessalians, 20, 126 Thôas, 171, 177, 412 Thracians, 20, 124, 156, 245 Thriamboi, Triumphi, 179 Tiberius, 412 Tiberoboam, river, 342-3 Tibyrtios. See Sibyrtios Tides, Indian rivers, how affected by, 163, 256-61 Tigris, river, 29, 45, 88, 91, 123, 180, 367-8, 397 Tilla, 94 Timaeus, 240 Timagenes, 11 Timour, 40, 43, 261 Tiryns, 124 Tlepolemos, 177, 413 Tmôlos, Mount, 79 Tomyris, Queen of the Skythians, 86 Towers, movable, 196 Trajan, 13 Triballians, 124 Triparadeisos, 50, 412

Trogus, 15 Tulamba, 141 Tyre, 26-9, 68 Tyriaspês, 58, 112, 157, 252

UCHH, 121, 156, 351, 352 Umritsar. See Amritsar Unicorn, 186, 187 Uras'a, 129 Utica, 127

VASATI. See Ossadioi Vaugelas, 12 Velleius, 11 Vespasian, 10 Vindusâra, Allitrochadês, 343, 349, 380, 409, 413 Vipas'â. See Hyphasis Vishnu, 70 Vitastâ. See Hydaspês

WAZÎRÂBÂD, 129
Weber, Professor, 129
Wells, dug by Alexander's orders, 261
Whales, 298, 300
Whip-snakes, 278
Wine, 190
Wives, how selected, in the kingdom
of Sophytês, 280
Writing, material used for, 186; art
of, known in India before Alex-

XANDRAMES. See Agrammes Xathroi, Kshatriya, 147, 156, 252 Xenippa, 43 Xenophôn, 9, 12 Xerxes, 16, 33, 90, 282 Xylenopolis, 316

ander's time, ibid,

YAMUNA, river. See Iomanês Yaudheyas. See Ossadioi Yavana, Greeks, 122, 374, 409, 413 Yemen, 185 Yusufzai, 61, 334

ZADRAKARTA (Sari?), 26 Zagros, Mount, 33 Zaradros, river. See Satlej Zariaspa, Baktra (?), 40, 41, 42, 264, 383 Zarmanochegas, Sarmanachârya, 389 Zarrah, Lake, 160, 184

II. INDEX OF AUTHORITIES QUOTED OR REFERRED TO

ABBOTT, General, 59, 77, 83, 194, Cunningham, General Sir A., 78, 97, 333, 335, 336, 338, 344 134, 136, 139, 140, 142, 143, 156, Agatharchidês, 185, 263 157, 158, 159, 163, 167, 168, 194, Ailianos, Aelian, 7, 186, 190, 217, 293, 326, 331, 333, 335, 337, 342, 224, 249, 263, 361, 362, 363, 365 347-8, 351, 352, 354, 356, 365, Aischylos, 87, 153 371 Appian, 404 Curtius, 183-266 passim Aristoboulos, 101, 111, 150, 161, D'Anville, 169 165, 179, 231, 357, 361, 390 Aristotle, 93, 187, 364 Dio Cassius, 186 Arrian, 57-180 passim Diodôros Sic., 269-301 passim Artemidôros, 184 Dionysios Periégétés, 167, 337 Athênaios, 7, 190, 196, 249, 363, Dioskoridês, 171 382-3, 392, 405, 409 Droysen, 48, 104, 107, 160, 333, 356 Dryden, 33 Baber, 332, 334, 366 Bellasis, 355 Duncker, 86, 358-9, 363 Bellew, Dr., 334, 335, 337, 339, 397 Dutt, R. C., 369-70 Benfey, 356 Bhandarkar, 411 Edinburgh Cabinet Library, 252, Bournouf, 166 278 Bunbury, Sir E. H., 131, 132, 134, Edrisi, 160 160, 332, 333, 347, 349, 350, 353, Elphinstone, Lord, 93, 132, 332, 340, 396 344 Burnes, Sir A., 131, 137-8, 142, 161, Elzivir Curtius, 246, 361 Epigraphia Indika, 347 344, 347, 356 Eratosthenes, 82-3, 88, 193 CAESAR, 91, 93, 117, 163, 196, 218, Freeman, Professor, 2, 13, 32, 250 227 Chardin, 360 Fresnel, 185 Charés, 212, 389, 392 Foss, 184 Chesney, General, 30, 78, 94, 231, 346 GELLIUS, Aulus, 212, 383 Chinnock, Dr., 110, 117, 170 Grote, 5, 48, 250, 346 Chronicle of Ceylon. See Mahavanso Gutschmid, 327 Сісего, 214, 237, 241, 392 Clinton, 274 HARDY, 332 Court, General, 76, 194, 337, 344 Heber, Bishop, 340

188,

Hedike, 184
Heitland, 360-1
Hêkataios, 89
Hematchandra, 156
Hêrodotos, 85, 86, 87, 88, 89, 90, 123, 132, 187, 341, 370
Homer, 89, 132, 237, 284
Humboldt, 6
Hunter, Sir W., 89
Hwen Thsiang, 332, 342, 343, 348

IBN Haukal, 355

JEROME, Saint, 15 Journal Asiatique, 201, 342, 348 Justin, 321-328 Juvenal, 245

KALLISTHENËS, 282, 392 Kleitarchos, Clitarchus, 151, 240 Kochly and Rustow, 104 Kosmas Indikopleustës, 187 Krüger, 134 Ktësias, 3, 84, 186, 252

LASSEN, 53, 76, 129, 143, 158, 160, 187, 252, 333, 335, 347, 349, 354, 356, 381

Le Clerc, 359

Lêvi, Sylvain, 342, 348, 401, 411, 413

Livy, 100, 197, 218

Loewenthal, 337

Lucan, 13, 214

Lucian, 378-9, 392

M'MURDO, Captain, 157, 166, 353, 356
Mahâbhârata, 111, 116, 155, 156, 333, 350, 351
Mahâvanso, Chronicle of Ceylon, 187, 332, 404
Mann, 156, 190
Marco Polo, 364
Markianos, Marcian, 167, 397
Masson, 61, 142, 156, 331, 349
Maximus Tyrius, 361
Megasthenês, 3, 7, 8, 14, 86, 88, 93, 155, 187, 190, 341, 358, 361, 364, 386, 412
Mela, Pomponius, 186, 190
Mitford, 48
Moberly, 104, 105

Mockler, Major, 397 Moorcroft, 366 Müller, C., 194, 343

Nearchos, 165, 186, 188, 244, 341, 361, 391-2 Nikolaos of Damascus, 365, 389 Nonnus, 333

Olshausen, 127 Onêsikritos, 7, 157, 187, 217, 307, 309, 361, 390-1 Orosius, 7, 116, 155, 190 Ovid, 186

Panini, 201, 334, 348, 350, 367, 411, 413 Patroklês, 6, 8 Pausanias, 49, 72, 151, 246 Periplous of the Erythraian sea, 59, 110, 116, 161, 186, 188, 252, 310, 367 Peutinger Tables, Geographer Ravenna, 110 Philo, 190 * Philostratos, 193, 215, 344, 349 Pliny, 7, 123, 134, 155, 159, 170, 172, 184, 185, 186, 187, 188, 190, 217, 220, 231, 241, 253, 262, 263, 331, 339, 341, 343, 345, 348, 351, 364, 365, 380 Plutarch, 305-317 passim Polyainos, 107, 340, 345, 411 Polybios, 21, 100, 184, 187 Porphyrios, 190 Pratt, 196 Pseudo-Kallisthenês, 342, 392 Ptolemy Sôtêr, 101, 102, 128, 134, 148, 150, 179, 392 the Geographer, 58, 59, 61, 114, 129, 155, 165, 167, 183, 184, 188, 194, 245, 293, 326, 338, 343, 347, 365-6

RACINE, 235, 383 Rajput Chronicle, 111 Râmâyana, 349, 363 Rashîd-ud-Dîn, 363 Raven, 218, 230, 237 Rennell, 334, 356 Rig-veda, 93, 186, 370 Ritter, 64, 72, 333, 356 Rooke, 360

Theobald, W., 370-2 Ross, Major, 357 Theophrastos, 217 Royal Asiatic Society, Journal of, 343 Thirlwall, Bishop, 19-20, 41, 48, SAINT AMBROSE, 392 104, 107, 121, 138, 227, 237, 249, Sainte-Croix, 48 266, 287, 351 Saint-Martin, V. de, 64, 111, 116, Timagenês, 151, 240 156, 157, 158, 159, 323, 333, 339, Turnour, 187 Tzetzes, 224 349, 350, 351, 352, 354, 355, 356, 365, 367 -Sallat, 372 Varâha Sanhita, 111, 367. Salt, 85 Vegetius, 218 Scaliger, 360 Vigne, 78 Schmieder, 110, 134 Vincent, 169, 261, 356 Senart, 374 Virgil, 199, 234, 365 Seneca, 195, 229 Voltaire, 313 Sintenis, 171 Smith, V. A., 371-2 Weber, Professor A., 332, 359 Solinus, 186, 220, 364 Wilford, 365, 367 Sophoklês, 339 Willdenow, 171 Sôtiôn, 309 Williams, Archdeacon, 48 Stephanos of Byzantium, 57, 129, Sir Monier, 156 139, 186, 194, 262, 331, 351 Wilson, Dr. John, 356 Stobaeus, 153 Dr. H. H., 59, 331-2, 335, Strabo, 6, 7, 39, 57, 95, 110, 112, 336 114, 131-2, 133, 134, 157, 160, 161, 168, 185, 186, 187, 188, 190, Wood, Lieut., 78, 157 217, 219, 282, 339, 341, 347, 351, XENOPHON, 86, 364 358, 361, 365, 369, 383, 389, 393, 399 YULE, Colonel Sir H., 252, 356 Suidas, 190 TACITUS, 193, 227 ZUMPT, 10, 11

THE END

MAP OF THE ROUTE TAKEN BY ALEXANDER IN HIS ASIATIC EXPEDITION 30 20 BLACK SEA BITHYNIA PPADOKIA MEDITERRANEAN Kaspian P A R T H I INDIA Wm of Oseykanos 22 四 SEA ARAB AN

40

The Edinburgh Geographical Institute

70