Dhananjayarao Gadgil Library



A

GAZETTEER

THE TERRITORIES UNDER THE GOVERNMENT

OF

OF

The EastyIndia Company,

AND OF THE

NATIVE STATES ON THE CONTINENT OF INDIA.

COMPILED IN THE AUTHORITY OF THE HON. COURT OF DIRECTORS,

BY

EDWARD THORNTON, ESQ.,

AUTHOR OF THE "HISTORY OF THE BRITISH EMPIRE IN INDIA "

ان سريمين بيريمين (يوريد يايد ما ان بر ايم

8----

IN FOUR VOLUMES

VOL. J.

LONDON:

WM. II. ALLEN & CO. 7, LEADENHALL STREET

1854.

17164

U.2k A.1

•____

PRINTED BY

COX (BROS.) AND WYMAN, GBEAT QUBEN STREET,

LINCOLN'S IN# PIELDS

PREFACE.

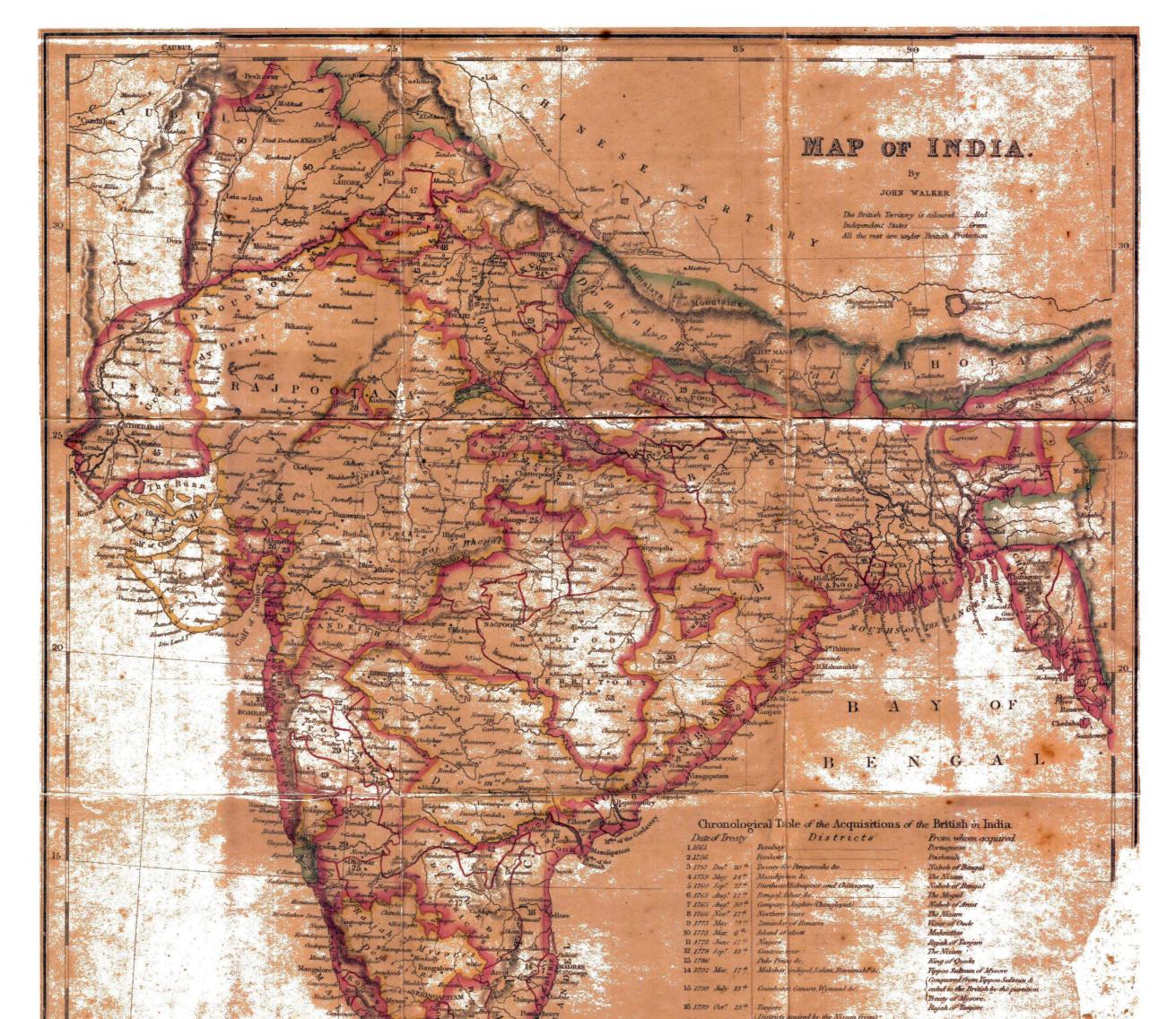
THE present work is the first that has ever aspired to the character of completeness as a "Gazetteer of the Territories under the Government of the East-India Company, and of the Native States on the Continent of India." The task could never have been executed but for the patronage which the Court of Directors were pleased to bestow upon the undertaking. How far the work produced is worthy of such patronage, is a question on which it would not become its Compiler to offer an opinion. The vast mass of exclusive information contained in the records of the East-India Company has been at his disposal, and the labour expended in extracting therefrom such matters as possessed importance or interest, has been proportioned to the extent of the field to be traversed. Of the amount of that labour it would be difficult to speak, without, on the one hand, appearing to indulge in exaggeration, or, on the other, actually underrating it. It will be preferable to leave the reader to form his own estimate from the results before him.

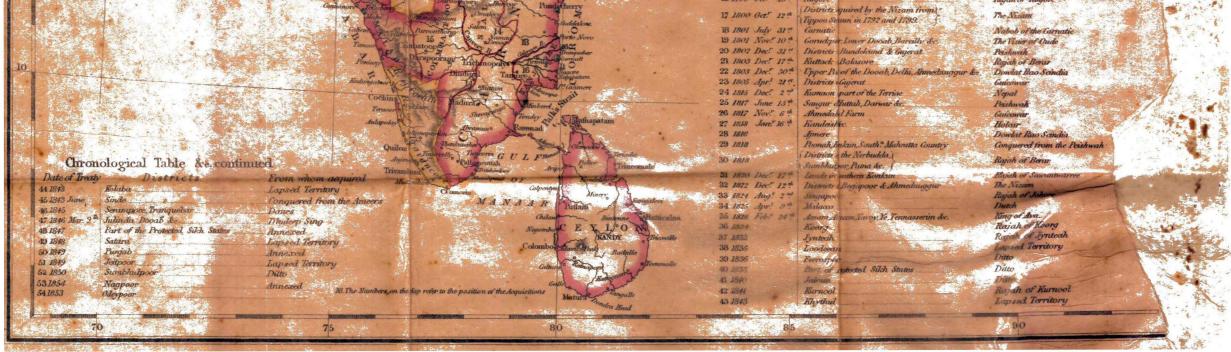
The extent of country to be treated of, and the number of places of which some account was to be given, have necessarily imposed brevity; in some instances, perhaps, to a degree which is to be regretted: but no student, it is

PREFACE.

trusted, will find himself disappointed, unless his views be directed to very minute points of inquiry. In regard to points more strictly geographical, this work has an advantage which no former one could possess; an edvantage resting on the corrections recently established by scientific observations. In this respect the delay of publication, rendered unavoidable by the vastness of the requisite researches, has been actually beneficial. The constant accumulation of statistical facts has had a similar effect. Upon other matters it is unnecessary to dwell. A word only need be added on a vexed subject-the best mode of spelling proper names. On this point opinions are almost endless; and neither theory nor practice will afford a standard demanding general obedience. The word "Beekaneer" is an instance. At page 298 of vol. i. not less than eleven modes of spelling it are pointed out,-Bikaner, Bhicaner, Bikaneer, Bickaneer, Bickanere, Bikkaneir, Bhikanere, Beekaneer, Beekaner, Beykaneer, Bicanere,-each resting on good authority. Amidst such conflict it would have been almost presumptuous to determine to which mode the preference should be awarded. After much reflection, it was considered to be the safer, as well as the more unobtrusive course, to follow the mode adopted in the official documents of the East-India Com-Those documents have yielded the greater part of Dany. the information contained in these volumes; and it is hoped that in adopting the spelling with the facts, the Compiler has not greatly erred.

iv





GAZETTEER, Å

&o.

ABOÒ.

ABOO.-A mountain in the territory of Serohee in Rajpoo- E.I.C. Ms. Doc. tana, connected with the Aravulli range, but rising far above any other summit. The top of the mountain is extremely irregular,¹ terminating in numerous peaks. The circuit of the ¹ Jour. As. Soc. base is estimated at from forty to fifty miles-according to Tod² at forty-five. The highest summit, called Guru Sikra, is of Jain Temples terminated by a small platform inclosed by a low rampart. The * Travels in geological formation of this upper part is stated by Burnes⁸ to be granite, in many places decomposed and falling into flakes. The elevation above the sea assigned to it by Tod,4 is 5,000 feet. 4 Trans. Royal Jacquemont⁵ states the elevation at 4,500 feet, and appears to Tod, Comments have done so in consequence of a conversation with the annalist on a Sanserit Inof Rajasthan. It is a celebrated place of pilgrimage, especially Voyages, vi. 407. for the Jams, who have a very magnificent place of worship at Diwara, situate about the middle of the mountain, and five miles south-west of Guru Sikra, the highest summit. The group consists of four temples, arranged in the form of a cross, the principal being that most westerly, dedicated to Rikabdeo.⁶ ⁶ Burnes, ut su-Tod' says, " Beyond controversy, this is the most superb of "Western India. all the temples of India, and there is not an edifice besides the ut supra, 101. Taj Mahl that can approach it." It has been erected on the site of temples dedicated to Siva and Vishnu, and according to tradition,⁸ the founder purchased the site from the ruler of * 14. 102. Serohee, by covering as much ground as was requisite with silver coin, and paying it as the price. The outer part of the building is an oblong rectangular court, about 180 feet long and 100 broad, having along the internal faces of the walls uni-

Beng, 1838, 161 -Burnes' Account on Mount Abu. Western India,

³ Ut supra, 166.

As. Soc. i. 139seruption.

form cells, opening on cloisters or colonnades highly embellishe ; with columns and pilasters, and having each within an image (; , one of the twenty-four Jineswars, or deified coryphai of the Jains. All are constructed of fine white marble, and are of vere elaborate and tasteful workmanship. In the centre of the court is the pagoda containing a colossal statue of the deifici f coryphæus. It is composed of an alloy of several metals, a i i stands amidst numerous images. Before the temple is t, equestrian statue of the founder, Bimul Sah, a Jain merchel of Anhulwars. "The⁹ whole of this temple is said to het o occupied a period of fourteen years in building, and to heir cost eighteen crores of rupees (18,000,000L) besides fifty : lacs (560,000L), spent in levelling the side of the hill on whi it is built." Another temple, dedicated to Nemninath, # twenty-second deified coryphæus, is even superior to that its described and according to native report cost an equal sit It appears, from an inscription on it,¹ that the foundation t * place in 1236; the two other temples are of later date, be not quite 400 years old, and are much inferior to the for à two in every respect. All have symptoms of decay, from a. effects of time and of earthquakes, and they have sustable considerable injury from the zeal of iconoclast Mussulm 1. One of the most singular circumstances concerning thesestraordinary buildings is, that the vast quantities of marb #14 which they are constructed, must have been brought fred a distance, there being none on the mountain. There re. however, no traces of yoads for the conveyance; the violen for the weather on such steep surfaces having probably destrict them. Near the group is a small but beautiful lake, cl d the Nuki Talao. A little to the south of the lake is a tel . dedicated to Vashishta, a deified sage; and farther easting fort of Achelgarh, massively constructed of blocks of grit but now deserted, and, from the ravages of time, ruisr Here, however, are twelve² huge bronze images of Vrishal iva the first defied coryphæus of the Jams. The sumra n situate forty miles⁸ north-east of the British cantonm pro-Deesa, to which it was thought it might afford a usefulne excellent sanatarium, from the moderate temperature rest from its great elevation, the beauty of the scenery, the $f_{ij}^{(1)} \phi$ of the valleys, and the fine sites for building. The sugging

⁹ Burnes, ut supra. 163.

¹ Burnes, ut supra, 164.

* Tod, 97.

⁹ Burnes, ut supre, 161. was favourably entertained, and a commencement made for carrying it into effect. In 1847, about sixty ladies and gentlemen, with a number of children, were assembled here, and a 4 Bombay Pot. hundred European invalids were also sent to partake of the 1844 presumed restorative powers of the climate. 4 Its value in this India Pol. do. so Oct respect must be tested by further experience. Lat, 24° 45', Bombay Military, long. 72° 49'.

ABOONUGUR,¹ in the British district of Futtehpore, heutenant-governorship of the North-West Provinces, a small 1 E.I C. Ms. Doc. town on the route from Calpee to the town of Futtehpore, and one² mile north-west of the latter. It is described by ⁹ Garden, Tablea Tieffenthaler⁸ as the shady little town of Abunagar, the street of Routes, S1. Beschreibung of which, nearly half a mile long, is planted with rows of trees. von Hindustan, i. 169. Lat. 25° 56', long. 80° 52'.

ABOOPOOR, 1 in the British district of Meerut, lieutenant- 1 E I.C. Ms. Doc. governorship of the North-West Provinces, a village on the route from Delhi to the town of Meerut,² and twenty-three ² Garden, Tables The road in this part of the of Routes, 144. miles north-east of the former. route is good. Lat. 28° 48', long. 77° 35'.

ABOR.-A mountain tribe, occupying a tract of country bordering the district of Upper Assam, and intersected by the river Sappoo or Dihong,1 the remotest feeder of the As. Res. xvil. Brahmapootra. The centre of the tract is in lat. 28° 10', 307. long. 95° 20'.

ABRAKONUNE .--- A town in the native state of Nepal, E.I.C. Ms. Doc. distant north-west from Khatmandoo 178 miles. Lat. 289 46', long 82° 41'.

ABRANG .-- A town in the native state of Kashmere, or the E.I C. Ms. Doc. dominions of Gholab Singh, distant north from Simla 180 miles. Lat. 33° 40', long. 76° 42'.

ACESINES RIVER. -See CHENAUB.

ACHALGANJ,1 in the district of Bainswara, territory of 1 E.I.G. Ms. Doc Oude, a town four miles north-east of the left bank of the Ganges. Butter² estimates the population at 5,000, of whom ^a Topography of 500 are Mussulmans, the rest Hindoos. Lat. 26° 25', Oudb, 114. long. 80° 35'. F.

ACHEEN.1-A native state in the north-western part of the ¹ B.I.C. Ms. Does island of Sumatra. Not being a British possession, nor situate on the continent of India, it has, in strictness, no claim to a place in this work; but having been visited by British

Disp 27 March, 15 March, 1848. Do do. 1 June, 1853.

ACH-ADA.

merchants at almost the earliest period of their intercours with the East, and the connection having, at the distance c more than 200 years from its commencement, been strengthene by a formal treaty, it would seem to require some brief notice The treaty above referred to was concluded on the occasion (the sovereign of Acheen recovering his throne after a temporar expulsion from it. It bears date 1819; but in 1824 all th British possessions on the island of Sumatra were surrendere to the king of the Netherlands, in consideration of certai cessions made on the part of that sovereign to the Britisl In the course of the negotiations² preliminary to the with drawal of the latter from Sumatra, a confident expectation w expressed that no hostile measures would be adopted by the successors towards the king of Acheen; and this was met t the plenipotentiaries of the king of the Netherlands in a spir of cordiality and tolerance.

The chief town, Acheen, is situate on a river about a leage from the sea. The port is but indifferent The number houses, which are of rude construction, is estimated at 8,00 ··· Lat. 5° 35′, long. 95° 45′.

ACHERA, or UCHRA,¹ in the British district of Furrue 1 abad, lieutenant-governorship of the North-West Provinces, 2 village on the route from the cantonment of Alligurh to that *x* Futtehgurh, and twenty-two² miles west of the latter. TiC road in this part of the route is heavy and bad; the count 1 level and cultivated in some parts, in others overrun with bush-jungle. Lat. 27° 26', long. 79° 22'.

ACHORA.—A town in the native state of Kashmere, dominions of Gholab Singh, distant north from Surinagi thirty-eight miles. Lat. 34° 36', long. 74° 56'.

ADAM'S BRIDGE.'--A narrow ridge of sand, nearl closing the Gulf² of Manaar, on the north and north-east. I western extremity joins the eastern point of the island Rameswaram, near the continent of India; its eastern e tremity joins the eastern point of the island of Manaar, lyi near the coast of Ceylon; and its length is about thirty⁸ miles. the direction being from south-east to north-west. It is part above and partly below water; but when covered, has n where, it is said, above three or four feet of water, even at his

Note to Netherl. Plenipo. Treaties with Native Powers, 841.

E.I.C. Ms. Doc.

¹ Garden, Tables of Routes, 46.

E.I C. Ms. Doc

² As Res.vi.429-McKenzie on Antigutices on West and South Coasts of Ceylon. Valentia, Travels, i. 944. ³ Jour. Royal Geog Soc. iv. 7. Horsburgh, East Ind. Dir. i. 544.

) E I.C. Ms. Doc.

4 Vol. 1. 544.

* Horsburgh says "six' or seven leagues."

It is by the Brahmins called the Bridge⁴ of Rama, as 4 As Res. v. 52, tides. along it, according to their mythology, Rama, the renowned and xvii. 608. deity and king of Oude, aided by Hanuman with his host of Dionysiacs of monkeys, marched when invading Ceylon to take vengeance on Ravana, the demon giant, who had carried off his wife Sita. Lat. 9º 5', long. 79° 30'.

ADAM'S ISLAND, off the coast of Arracan, situate be- ELC Ms. Doc. tween the islands of Amherst and Paget, and ten miles from the mainland. Lat. 18° 45', long. 94° 4'.

ADANADA,¹ in the British district of Malabar, presidency 'FI.C. Ms Doc. of Madras, the residence² of the Alvangheri Tamburacul, or ² Buchanan, Narchief of the Namburus, regarded as the most exalted Brahmins rat. of Journey from Madrus of Malabar, and who, even when the Tamuri rajah or Zamorin through Mysore, Canara, and Malawas in the height of his power and splendour, claimed to be bar, n. 423, 427. superior to him, as well as to all Brahmins whatever. The other Brahmins, however, retainste, and declare the Namburis accursed and degraded. The Namburis profess to abstain from animal food and spirituous drinks; but are a dissolute race, being the usually recognised paramours of the profligate Nair women. The Namburis were much persecuted by Tippoo Sultan, who caused all that could be seized to be forcibly circumcised. On the cession of Malabar to the British government, in 1792, the Namburis were restored to their possessions and privileges by the East-India Company, who caused their ruined temple and the demolished throne of their chief to be reconstructed, and made an annual allowance of 25,000 rupees for the maintenance of the establishment. Distance from Calicut, S.E., thirty-five miles. Lat. 10° 54', long. 76° 5'.

ADDALUE, in the British district of Coimbatoor, presi- E.I.C. M. Doc. deacy of Madras, a town on the route from Trichinopoly to Seringapatam, finety-two miles north-west of the former. Lat. 11º 25', long. 77º 34'.

ADDANKI, in the British district of Nellore, presidency E.I.C. M. Doc. of Madras, a town on the route from Ongole to Hyderabad, twenty-six miles north of the former. Lat. 15° 52', long. 80°.

ADDAR, in the British district of Chota Nagpoor, presi- B.I.C. Ma. Doc. dency of Bengal, a town on the route from Chaibassa to Palamow, forty-seven miles south-east of the latter. Lat. 23° 20', long 84° 30'.

ADDOOE .- A town in the native state of Cutch, under the E.I.C. Ms. Doc.

Nonnus.

ADD-ADEN.

political superintendence of the presidency of Bombay, distant r east from Bhooj fifty miles. Lat. 23° 23', long. 70° 29'.

ADDUMDIDGEE, in the British district of Bograh, presi- i dency of Bengal, a town on the route from Puhna to Dinajepoor. (fifty-nine miles north of the former. Lat. 24° 49', long. 89° 2' ;

ADEN.—A town and seaport of Arabia Felix, in the province of Yemen, and included among the possessions governet is by the East-India Company. The territory of Aden consists of a mountainous peninsula, connected with the mainland by a narrow isthmus of sand, which is nearly covered at high water, spring tides. The town¹ is situate on the eastern shore and surrounded by an amphitheatre of lofty mountains. Oppo site to, and commanding the town, is the island of Scerah 1,200 yards in length by 700 in breadth. The geologics is formation of Aden is of igneous origin, the whole peninsult being little more than a huge mass of volcanic rocks.

The seasons may be divided into two, the hot and the cold i The former prevails from the middle of April to the middle o October, and the latter during the remainder of the year i Rain falls occasionally in December, January, February, and i April. Upon the whole, the climate is considered both healthy! and agreeable.

Aden has been not inappropriately styled the "Eye or Yemen," and, from its position, it may be justly regarded as if the key to the Red Sea. Its harbour is represented as the s finest in Arabia.³ Since its possession by the British, the port o has been declared free,⁸ and no customs-duties are now levied at there. Its trade is steadily increasing, and under British management the settlement bids fair to regain its former a prosperity, and to surpass in the extent of its commerce any n of the ports of the Red Sea. As a military post of greats strength, an admirable harbour for steamars, a depôt for coals, if or as the entrepôt for an extensive commerce, it has no rival.

A brief sketch of the incidents which led to its occupation a by the British may not prove uninteresting. In January, 1837, β a Madras ship sailing under British colours was wrecked on mthe coast of Aden. The inhabitants of the town plundered κ the vessel, and refused to land the crew, or to supply them s with provisions; in consequence of which several perished. 1 Such as succeeded in reaching the shore were robbed, and some

¹ Minute, Gov. of Bombay in Parl. Pap. Correspondence relating to Aden, 18.

 Parl. Papers, ut supra, 28.
 Legislative Act of Govt. of India, No 10 of 1850.

E I.C. Ms. Doc.

ADJUMPOOR.

Mahomedan ladies, bound on a pilgrimage to Mecca, suffered The government of Bombay felt bound brutal indignities. not merely to demand redress for the outrage, but to take such further precautions as should preclude the recurrence of similar enormities. Captain Haines, of the Indian navy, was accordingly deputed to Aden, and obtained from the sultan an assurance of reparation for the plunder of the vessel, and, moreover, a formal consent to the transfer of the peninsula to the British in consideration of an annual stipend. But before the treaty could be signed, or the promise of compensation confirmed, a plot had been formed by the sultan's son for the seizure, at the parting interview, of the person and papers of the British agent. Intelligence of the meditated treachery being conveyed to the British, the interview was evaded. After the lapse of a few months Captain Haines reappeared before Aden, authorized by his government to enforce the completion of the stipulated arrangement. He forthwith addressed the sultan, demanding the fulfilment of the contract; but his requisition was met on the part of the sultan's son by language and conduct the most violent and insulting. "I am," so writes the young sultan, "abeve you and above my father. If you come to the gate, I will permit you to enter, and then be upon your head: this is the law of the Bedouins." It was abvious that further negotiation must prove futile. The place was attacked by a combined naval and military force, commanded by Capt Smith, R N., and Major Balle, of the Bombay army, and captured on the 17th January, 1839, with trifling loss on the part of the victors.

A kne of works4 has been thrown across the isthmus, for 4 Bombay Milldefence against any attack from the Arabs. The ramparts are 1851. about thirty feet high, with ample flanking defences, connecting together the spurs of the heights of Aden, which project forward on the isthmus, and are scarped to an equal height with the ramparts. These defences form a position which is considered to be unassailable by a native force. Lat. 12° 45', long. 115° 3'.

ADJUMPOOR .- A town in the native state of Mysore, B.I.C. Ms. Doc. under the administration and control of the government of India, distant north-west from Seringapatam 103 miles. Lat. 13° 46', long. 76° 2'.

ary Disp. 30 July,

ADJUNTA.

ADJUNTA,¹ in Hyderabad, or the territory of the Nizam, a E.I C. Ms. Doc. town on the southern declivity of a pass over the mountains forming the southern boundary of the valley of the Taptee, or province of Candeish. The pass was formerly strongly fortified, and the route at present lies through a massive gateway. formerly defended by two towers, now ruinous, as is the town which gives name to the pass. The area of this ruined town is polygonal, a mile in circuit, and marked out by an excellent stone wall of considerable height, with battlements and large bastions in the European style; and here and there are several towers constructed according to the Indian rules of fortification. The entrance to the town is by a bridge of stone, crossing a wide ditch, extending along the south-western side, but not continued round the remainder. Within the circuit of the wall there is a great number of deserted houses, and a few which, though runous, are still inhabited by a small number of families living in a state of great indigence. There is, like, wise, a ruinous citadel, now used as a serai, or lodge for travellers. Some small mosques are also standing, and near the gateway is a very deep tank, lined with stone, and filled with excellent water, --- an invaluable treasure, as there is a dearth of it in this vicinity. "On the notifiern elope of the pass² towards Candeish, in a deep glen penetrating the inmost recesses of the mountain, is an extensive group of cavern-temples, the most elaborately and skilfully executed of any yet explored in Twenty-seven of them have been surveyed, and ascer-India. tained to have been intended for Buddhist purposes, either of worship or ascetism.3. They are generally spacious, hewn with indefatigable toil in the solid rock of amygdaloid, and decorated on the mside with a vast profusion of Buddhistic sculptures or paintings. These generally represent, in brilliant colours in fresco,4 gay and festive scenes and subjects, apparently marriage processions, or joyous domestic incidents, in which beautiful female figures are depicted, with complexions as fair as those of Europeans. These specimens of art exhibit perfect decorum, and are unpolluted by the revolting grossness and obscenity so prominently obtruded in Brahminical works of similar description. Captain Gill, an officer on the Madras establishment, has been for some time employed by the government in taking copies of the paintings, several of which

* Trans. of Royal AL. Soc. 11, 868-Alexander on Cavera Temples of Adjunta.

³ Jour, Royal As. Soc. xv. part i. p. 55-Ferguson on the Rock-cut Temples of India.

4 Jour. As. Soc Beng. 1836, pp. 557-561 --- Ralph on Caves of Adjunta.

ADJYGURH.

have been transmitted to the Museum of the East-India Company in London". These cave-temples are excavated in the " Madras Public face of a cliff about 300 feet high, and the series of openings 1850. extends along the front of the precipice for the length of about 500 yards. Adjunta is distant from Aurungabad, N.E., 55 miles; Ahmednuggur, N.E., 122; Poona, N.E., 190; Bombay, NE, 222 Lat. 20º 32', long. 75º 49'.

*ADJYGURH,1 in Bundelcund, a hill fort on an isolated 1 B.I C. M. Doc. summit at the north-western edge of the Bindachal plateau, and separated from its brow by a narrow but very deep and impassable ravine. "The sides² of the elevation are covered ² Jour. As. Soc. with thick jungle, composed of beautiful low trees of every Adam on Geology shade of green in their leaves, and every size and shape, from of Bundelcund. the pinnated peaked leaflet of the tamarind to the broad expanded foliage of the teak."

" Granite,"† according to the writer above quoted, " forms the great body of Adjeeghurh, and sandstone lies over it at the upper part, presenting all round a perpendicular face of rock to the height of between thirty and fifty feet, and constituting a natural barrier of defence, that of itself seemed to render the place impregnable." - The sandstone is of reddish hue, and hes in perfectly horizontal strata. North-east of this, and separated from it by a deep ravine, is the hill of Bihonta, of nearly equal elevation, having on its summit a plateau, which, though of smaller area, affords space for the formation of batteries in position to act effectually against the fortress on the principal hill, the whole summit of which, about a mile³ in circuit ; is inclosed by a rampart running "Jacquemont, at round the bold brow of the rock. The parapet4 is divided supra, in. 413. into merions, resembling mitres, and generally the stones are vels, 1 258. pointed on the outside with mortar; but the rampart is com-

* Ajegarh of Tassin; perhaps Ajagarh,' or Goatsfort; from Aja, "a Duct. 12. goat," and Garh, a "fence." According to Buchanan, Ajayagarh, which # Id. 277. means unconquerable fort, as does also Ajeygarh. In the instance, how. ³ Survey of East-ever of A many Third and the state of the st ever, of Ajmere, Tod' styles it "Ajamer, or the hill of Aja, which, inter- 4 Trans. Royal preted, is a goat, not the hill of Ajaya (Victory), as its general acceptance As. Soc. Great would induce to believe "

+ This, however, is controvarted by Jacquemont, who asserts it to be 1 Yoyages, iii 417. a Symutic formation.

Three miles, according to FitzClarence, who, however, did not visit 'Overland Route, the plateau.

Letter, 6 Nov.

Britaia and Ire-

ADJYGURII.

posed of immense stones without cement of any kind, and has neither the same dimensions in height, breadth, or depth, for ten yards running. In some places the walls are seemingly composed of stones from Jain temples, being parts of shafts, pedestals, friezes, cornices, and capitals, many of them carved with the utmost freedom and elegance; while there are thousands of idol-groups, both in them and lying under the peepultrees, and on the ground. Some of these groups were of an infamously obscene description." There are two great masses⁵ of ruins of temples, resembling in architectural character those of Southern India, and covered with most intricate and elaborate sculptures.

The^{*} whole surface of the plateau is overspread with shat tered images and fragments of fine carvings in stone, the sound and durable character of which material defies the pro longed action of the mountain air; and the carving, thougl overspread by a minute black lichen, being as sharp as whe first chiselled. The temples " are built⁶ of the same material viz. greywaske, and of similar proportions.

"The entrance and hall stand on massy stone pillars, about seven and a half feet high, most exquisitely adorned with ric foliage, the capitals resembling thick-lipped women of endo mous fatness, bending down, and looking at the spectate. The idol was placed under the beebive-formed cupola, whiis never found in any but Jain temples, on huge masses of d jointed stones, having been originally built without cemer. The roofs are sustained by immense carved slabs reachifrom pillar to pillar, gradually diminishing to the crest of the domes. When recently finished, these temples must b

* As Adjygurh is not mentioned in Ferishta, nor in the Ayeen Akb nor probably in any medizval record of India, Jacquemont asks who c have raised those immense structures i whence the labour and reace requasts for their construction I Perhaps the following extract from ' may throw light on the subject. "The name of Ajpal is one of the . conspicuous that tradition has preserved, and is always followed by epithet of Chukwa, or universal potentate. His era must ever re doubtful, unless, as already observed, we should master the character to belong to this race, and which are still extent, both on stone ar copper." Ajipal was probably identical with Ajigopal, represente local traditions as the founder of the fort, at an era previous to any o written record.

Jacquemont, ut supra, ili. 414.

⁶ Davidson, uš supra, i. 271.

¹ Annals of Rajasthan, ii, 449.

⁵ As. Ann. Reg. 31. 4, and of Chron. 35. Pogson, Hist. of Boondelas, 135.

ADJYGURH.

been most magnificent objects; and none but Hindoo princes, with enormous revenues, could have borne the expense of building them." At present they are tenanted by large monkeys, who find refuge among the intricacies of the architecture, and by serpents of great size and malignity, who glide and harbour among the fragments which strew the ground. There are some long inscriptions, supposed to be in the Palee language; but they have not been deciphered. Within the ramparts are three large deep tanks cut in the solid rock; but the contents being derived from rain, and no care being taken to clear out the deposits of vegetable matter and mud, the water is of bad quality." On the northern declivity of the 7 Davidson, Trahill, and within the defences of the gate of the fort, is a natural well, or chasm,⁸ in the rock, filled with water; the ⁸ Jacquemont, ut depth is unascertained, but it is said to be several hundred supra, 10. 422. fcet.

There are two ways⁹ from the plain to the summit. One is 9 14. III. 414. a footpath ascending obliquely up the eastern declivity; the other, a difficult road up the northern side. From the spot where the extreme steepness bars farther progress without artificial assistance, the ascent is continued by vast flights of stairs formed in the rock. The way on the north side is flanked by five gateways, situate in succession one above the other; that on the east side by four.

Adjygurh seems to find no place in the history of India till 'Trans. of Royal towards the close of the eighteenth century, when it was Franklin, Mem. wrested from a Bundela' chief, named Bukt Sing, by Ali on Bundelcund. Bahadar, a descendant from an illegitimate branch of the Boondeles, 136. house of the Peishwa. Shumsheer Bahadur, his son and suc- rit 4. cessor, appears to have acceded in 1803 to the cession made by the Peishwa, of parts of Bundelcund to the East-India Company, and to have sent an order² to the Mahratta com- * Pogeon, ut sumandant of Adjyghur for the evacuation of that place; a pra, 185, 186. British force being at the same time despatched to take possession. This force, after repelling a fierce attack from the troops of Luchmun Singh Dowa, a neighbouring zemindar, arrived before Adjyghur; but the killadar refused to relinquish possession except on the receipt of 13,000 rupees, to discharge arrears of pay. It was agreed to advance this sum, but Luchmun Singh Dowa privately making an offer of 18,000

vels, 1. 271.

As. Soc i. 271---As. Ann. Reg.

ADJYGURH.

⁸ As. Ann. Reg. 1869, p. 3, and Chron. p. 30. rupees, the killadar permitted him to enter, and the British detachment was obliged to retire from the place. Luchmun Singh Dowa retained possession of his purchase till the beginning of 1809, when Adjyghur was invested by a strong British force under Lieutenant-Colonel Martindell. Previously,8 on the 22nd of January, the steep and high hill of Regowli, situate eight miles north-west of Adjygurh, strongly fortified and garrisoned by 500 chosen men, was stormed by the British, who, however, met with an obstinate resistance, having twenty-eight of their number killed, and 115 wounded. Of the defenders about sixty were killed, many wounded, and the remainder fled. On the 7th of February, the hill of Bihontah, situate immediately north of Adjyghur, was stormed by the British; and strong batteries being formed on commanding points, such impression was made on the defences of the fort. that Luchmun Singh Dowa surrendered the place on condition of receiving an equivalent in lands in the plain. In the following June, Luchmun Singh Dows secretly, and without, notice, repaired to Calcutta; and the authorities at Adjygurh, alarmed at the measure, determined to remove into the fort his : family, whom he had left residing at Tirowni, in the immediate vicinity of Adjygurh. An old man, the father-in-law of the fugitive chief, being directed to make arrangements for removing the females of the family, entered their residence, fastening the door after him. After a considerable time, no sound o life being heard, an entrance was effected by the roof, when al the inmates, women, children, and the old man himself, wer found with their throats cut. "As those who watched withou had not heard any noise, it is plain that the wafferery be made no resistance.

⁴ De Cruz, Polltical Relations, 17. E.I C. Statistics of Native States. On⁴ the subjection of this territory by the arms of the British, the legitimate rajah, Bukht Singh, attached himself is the victors, and received, in the first instance, a money allow ance for his support, which was subsequently superseded by grant of Adjygurh. On the recovery of the portion of count possessed by Luchmun Singh Dowa, that also was granted Bukht Singh, subject to the payment (for the whole) of annual tribute of 7,750 rupees. Bukht Singh was succeed in 1837, by his son Madho Singh, on the occurrence of who death without issue, some years afterwards, an attempt v

ADO-ADR.

made by the widow of the deceased prince to resist the succession of his brother ; but without effect.⁵ The family are ⁶ India Pol. Dis-Hindoo (Bondela Rajpoots). The territory, which is esti- 1850. mated to have an area of 340 square miles, is bounded on the north by the native state of Churkaree and the British district of Banda; south and east by the native state of Punnah, and west by Chutterpore. It extends from lat. 24° 47' to 25° 5', . and from long. 80° 8' to 80° 31'. In 1832 it was stated to contain 608 villages, and a population of 45,000. The latest accounts give the revenue at 325,000 rupees, or 32,500%. The military force in 1847 consisted of 200 cavalry, 1,200 infantry, and eighteen artillerymen.⁶ Politically, Adjyghur is one of the ⁶ Foreign Letter states connected with the administration of the agent of the 1840. lieutenant-governor of the North-West Provinces.

The residence of the rajah is at Nakshah, a town at the northern base? of the hill of Adygurh.' The population of 7 Jacquemont, this town is estimated at 5,000; and it is a neat, regularly-built Davidson, i 275. place, but subject to virulent malaria. This great evil is not, however, found on the plateau on the summit, which has been * Buchanan, Surfound to be a remarkably healthy station.⁹

According to the barometrical observations⁹ of Jacquemont, 9 m 422, the mean elevation of the plateau on the summit is 1,340 feet above the sea, 860 above the town at its base, or the general level of the surrounding country. Distance of the town of Adjyghur S. from Banda, 1 forty-seven miles; S W. from Alla- 1 Garden, Tables habad, 130; N.W. from Calcutta, by Allahabad, 625. Lat. of Roules, 71. 24° 52', long 80° 20'.

ADONI. ADWANNY, in the British district of Bellary, I B.I.C. NS. Doe. under the presidency of Madras, a town near the north-western fronther, towards the terratory of the Nizam. It is described by the Mahomedan historian as "situated? on the summit of a ? Ferishts, in 184. high hill, and containing many ponds and fountains of clear and sweet water, with numerous princely structures." It was considered impregnable, being fortified with eleven ramparts, one within another, and continued to be of great importance until 1786, when it was surrendered, either through treachery or cowardice, to Tippoo Sultan, of Mysore, who lost no time in completely dismanthing it. Distance from Bellary, N.E., fortyone miles; Madras, N.W., 270. Lat. 15° 38', long. 77° 20'.

ADRAMPATAM, in the British district of Tanjore, presi- RIC. Ma Doc.

vey of East India, ii. 324

ADU-AEN.

dency of Madras, a town on the coast of Palk Straits, thirty-four miles west of Point Calimere. Lat. 10° 22', long. 79° 27'.

E.I.C. Ms. Doc.

B.I.C Ms. Doc.

ADUMPOOR, in the British district of Azimgurh, lieutenant-governorship of the North-West Provinces, a town on the route from Ghazeepoor to Goruckpoor, forty-three miles north of the former. Lat. 26° 10', long. 83° 41'.

ADUSUMALLI, in the British district of Guntoor, presidency of Madras, a town on the route from Ongole to Guntoor, twenty-three miles south-west of the latter. Lat. 16° 2', long. 80° 21'.

ADWANNY .--- See ADONI.

AENG.1-A village of Arracan, situate on the left bank of the river bearing the same name, and forty-five miles from its mouth. It was formerly a place of some importance on account of the trade between Ava and Arracan, and is represented to have been of considerable size; at the period of Pemberton's visit, however, it contained only 150 houses, built of bamboo, and constructed in the manner usually adopted by the Mugha, -that of raising them on piles two or three feet from the ground. The population, taking on an average five persons to each house, would amount only to 750 souls. The inhabitants consist of Mughs and Burmese. The neighbouring country is fertile, and the plains in its vicinity afford good crops of grain. During the spring tides the river is navigable as far as the village, and at other tides within a few miles of it, and then the cargoes are transferred from the larger boats to the smaller craft, which convey the goods to the town. This place is celebrated as being the commencement of the great route over the Yoomadoung mountains to Ava,⁸ and which derives its appellation from this circumstance. At first the route lies through a very level and fertile country, but the scenery is soon changed, and it proceeds over a succession of low hills till i reaches the village of Sarowah, situate fifteen miles from Aeng During this part of the route it crosses the Aeng rive several times : when not fordable, the river is passed by woode bridges. From Sarowah, which place is 147 feet above th sea, commences the ascent of the pass. For the first few mile it is gradual, but the last mile or two is excessively steep, an the path is conducted in a zigzag manner to the summit. Th part of the road passes through much forest and thick jungle

I EIC Me. Dog. Pemberton, Report on the Eastern Frontier, 102. Trant, Journey from Ava to Aeng, in Journ. As. Soc. Beng. 1842, p.1155. Government Gazette, May 22, 1826. Asiatic Journal, RIII. S.

² Pemberton, Report on the Eastern Frontier, 104-107.

AENG

about half-way there is a stream very conveniently situated, but the deficiency of water in most places is very great. The stockade of Nariengain is situate on the summit of the pass. It had been strengthened by the Burmese during the war of The removal of the 1852, and was deemed impregnable. British battahon from the vicinity had, however, induced its occupants to relax from their accustomed vigilance, and on the 7th January, 1853, a small force, under the command of Captains Nuttall and Sunderland, succeeded in capturing the forthfication by surprise. The distance of the summit from Sarowah is eighteen miles, and the ascent being 4,517 feet, the average rise is 250 feet in the mile. The altitude of Nariengain is 4,664 feet above the sea, and is stated by all travellers of this route to command a most beautiful and extraordinary view. It is thus described by one -- "Here a most splendid penorima presented atself; for on one side, at a distance perhaps of sixty miles, like a reflector, interspersed by numerous blemakes, lay the Bay of Combernere. With all its comporected estuaries, resembling streaks of silver on an emerald ground; above and about us rolled vast volumes of murky clouds, obedient to the sightless couriers of the air, ever and anon unveiling the mountainous region below to our wondering gaze."3 The most difficult portion of the pass is the descent ' Calcuta Joan on the eastern side of the mountain, which is much steeper than the other. The distance to Kheng Khyong, the next halting-place, is eight miles, and the descent being 3,777 feet, the average declination is 472 feet in the mile. The second division of the route extends to Maphe Myoo, following generally the course of the Man river, which it crosses many tames. This stream, even in the season of inundation, is generally fordable at the place where crossed. Obstacles in the shape of boulders of rock at times present themselves, but do not create much difficulty. After passing the village of Dho, which is situate at the foot of the pass, the remainder of the road to Maphe Myoo runs through an open and wellcultivated country. This village Pemberton justly designates as the "key to the whole position."4 From Maphe Myoo the "Pemberton, at route proceeds over a thickly-wooded country, and passes through several small villages to Tsedo, a distance of sixteen miles, where it separates, one branch running in a south-easterly

1838, p. 137.

supra, 105.

direction to the village of Memboo, on the Irawaddy river, a distance of twenty-two miles; and the other forty-six miles, over a fertile and highly-cultivated country, to Shembegwen Ghaut.

This route is by far the best of those between Ava and Arracan, and a considerable trade was carried on by means of it. It was not traversed by foreigners, at least till the end of the first Burmese war; and the first persons who crossed it were the officers and men of a detachment from Sir Archibald Campbell's army, under Captain Ross, in March, 1820, who effected the journey from Shembegwen Ghaut to Aeng, s distance of 125 miles, in eleven days. Since that, several others have accomplished it; among whom was Mr. Pemberton, whose account of it has generally been followed in the above narration. The village of Aeng is stuate in lat. 19° 49', long. 94° 9'.

Pemberton, Report on Eastern Frontier, 7. AENG RIVER.—A river of Arracan, which rises in the central ridge of the Yoomadoung mountains, in about lat 20⁸ 2, long. 94° 15′, and after flowing principally in a southerl direction a distance of about sixty miles, discharges itself int Combermere Bay, fifteen miles east of Khyouk Physo.

AFGHANISTAN, the name given to the northern portic of the region lying between India and Persia. This counts being situate beyond the continent of India, and no politic relations subsisting between its rulers and those of the Britiempire in the East, no notice of it in this work can be proper required. It may, however, be desirable to give a brief sket of its history, brought down to the period of its invasion a subsequent abandonment by the British.

The dominant power in Afghanistan in later times has be exercised by the tribe of Dooranees. Ahmed Shah, t founder of their government, after experiencing many vicitudes in contests with the Persians and his own countrym procured himself to be crowned at Kandahar in the year 17at his death, the dominions which acknowledged his sovereig extended from the west of Khorassan to Sirbind, and from Oxus to the sea. His son and successor, Timur Shah, se to have had no desire as to empire beyond that of preserthe dominions which he inherited. He did not succeed (in this limited object of ambition, having suffered from encroachments of the king of Bokhara, against whom he

ultimately induced to march with an immense army. This movement, however, produced only a peace, by which that prince was allowed to retain all the fruits of his aggressions. By Timur the chief seat of government was removed to Kabool. He was succeeded by Zemaun Shah, a younger son, who repeatedly threatened India with invasion, the last time in the year 1800, when his design was arrested by apprehensions for the safety of his own dominions on the west. He was finally compelled to yield to his elder brother Mahmood, by whom, in accordance with Asiatic precedent, he was imprisoned and deprived of sight. Zemaun Shah had inflicted the like penalties on his elder brother Hoomayon. Mahmood did not enjoy his success undisturbed. His possession of the throne was contested by another brother, named Shoojah-ool-Moolk, and after a severe struggle the latter became master of the prize in dispute, and of the person of his rival. On this occasion Shoojah-ool-Moolk exercised unusual elemency. He imprisoned his brother, but he spared his sight. This humanity was but ill rewarded. In the course of the intrigues and convulsions which marked the reign of Shoojah, in common with all eastern princes, Mahmood obtained his freedom, and reappeared in arms against his competitor. The result was disastrous to Shoojah, who fied to Lahore, where he was confined and plundered by Runjeet Singh. He ultimately escaped and found a retreat in the British territory.

Mahmood owed his success to the talents of his vizier, Futteh Khan; but Kamram, the son of Mahmood, having taken an aversion to the minister, presnile on his father to imprison hum and put out his eyes. Eventually Fatteh Khan was murdered with great cruelty. This treatment of the vizier laid the foundation of another revolution, in which the brothers of that personage were the chief actors. Mahmood fled to Heret, where he died, and was succeeded in the portion of authority which he had been able to retain by his son Kamram. The rest of the country passed into the bands of the brothers of Futteh Singh, the most able and active of them being Dost Mohammed Khan. Shoojah made two attempts to recover his lost throne, but failed, and was compelled again to seek refuge beyond the limits of the dominions which he claimed.

About the year 1837, the conduct of certain agents of

17

Russia in the countries lying to the westward of India, excited the apprehensions of the British government. It was consen quently desired to establish an alliance with the ruling powers of Afghanistan, and overtures were made to Dost Mahomed They failed : the attention of the British authorities Khan. was then turned to the exiled prince Shah Shoojah, and an expedition from British India on a large scale was prepared for the purpose of restoring him to the throne from which he had been expelled. At this time Dost Mahomed held Kabool and ? a considerable portion of the Huzareh country. The three's brothers of Dost Mahomed, Kohen Dil Khap, Behem Dil Khan, and Mehir Dil Khan, beld Kandahar with the surround-Herat, the fourth subdivision of Afghanistan, ing country. continued to be held by Kamram.

The British force destined to act in Scinde and Afghanistar; was furnished partly from Bengal, partly from Bombay, and consisted of 28,350 men. These were to be aided by a Sikl. force amounting to 6,000, and by a force nominally assigned t the Shazada (Shoojah's eldest son), of 4,000; while a Sik; army of observation, amounting to 15,000, was to assemble if The chief command was held by Sir John Keans Peshawur. commander-in-chief of the army under the presidency of Bong The march of the invading force was attended by mar, bav. difficulties and privations, but it was successfully pursued a Kandahar, where, on the 8th of May, 1839, Shah Shoojah w; solemnly enthroned. On the 21st of the same month, to British army was before Ghuznee; on the 23rd, the gates [that place were blown in and the fortress successfully storms On the 7th of August, the victors entered the city of Kabil (Dost Mahomed having previously quitted it), and the war ve regarded as at an end. A few months dispelled this illusi . The British troops, though engaged in maintaining the three of the prince, who from the chief city of eastern Afghanis in claimed to exercise the power of a sovereign, found that the were virtually in an enemy's country. The wild tribes man fested the most inveterate hostility; and the 2nd of Novem r. 1841, was signalized by a fearful outbreak at Kabool, in white several distinguished British officers were massacred. An m them was Colonel Sir Alexander Burnes. From that time ha situation of the British force at Kabool was one of contined 38

danger and suffering. Akbar Khan, son of Dost Mahomed' Khan, arrived to co-operate with the desperate bands previously engaged against them; and late in the month of December, Sir William Macnaghten, envoy in Afghanistan, unfortunately agreed to hold a conference with him. At this meeting the British representative and several officers were treacherously murdered. A convention, under which the British were to evacuate Afghanistan, was subsequently concluded : in the belief that its terms would be observed, the remnant of the army began to move. They were attacked on the road, exposed to miserable hardships from cold, hunger, and fatigue, as well as from the annovances of the enemy, into whose hands many fell, some as ordinary prisoners, others (including the high-minded Lady Sale and several of her countrywomen) by arrangement with Akbar Khan. The remainder pushed on for Jelalabad, which was held by Sir Robert Sale; but only one European (Dr. Bryden, of the Bengal army), and four or five natives succeeded in reaching it. Such was the fate of a force which, about two months before, numbered 5,000 fighting men, with an array of camp-followers more than three times as many. Other disasters followed, and Ghuznee, so recently and so bulhantly won, returned by surrender into the hands of the , enemy. The course of events thus direful to the British army was not less so to the prince in whose behalf it was engaged. Shah Shoojah met the fate which had overtaken so many of his English supporters, and died by the hands of assassins.

Gloomy as were now the fortune and prospects of the British in Afghanistan, the darkness was relieved by many displays of brilliant and successful valour. General Nott at Kandahar, and Sir Robert Sale at Jelalabad, must be especially named as having nobly maintained the honour and interests of their country. Preparations were also in progress for vindicating them on a larger scale, before finally abandoning a spot where so much of treachery had been encountered, and so much of disaster incurred. A force of 12,000 men was assembled under General Pollock, and this army, having successfully advanced through the Khyber Pass, joined the force under Sir Robert Sale at Jelalabad. General Pollock subsequently advanced towards Kabool; he was joined by the army under General Nott from Kandahar, and on the 15th of

Russia in the countries lying to the westward of India, excite / the apprehensions of the British government. It was const) quently desired to establish an alliance with the ruling powerof Afghanistan, and overtures were made to Dost Mahome: They failed : the attention of the British authority (Khan. was then turned to the excled prince Shah Shoojah, and sl expedition from British India on a large scale was prepared for the purpose of restoring him to the throne from which he big At this time Dost Mahomed held Kabool ar been expelled. a considerable portion of the Huzareh country. The three brothers of Dost Mahomed, Kohen Dil Khan, Behem I. Khan, and Mehir Dil Khan, held Kandahar with the surroun (ing country. Herat, the fourth subdivision of Afghanista continued to be held by Kamram.

The British force destined to act in Scinde and Afghanistic was furnished partly from Bengal, partly from Bombay, and consisted of 28,350 men. These were to be aided by a Silt force amounting to 6,000, and by a force nominally assigned a the Shazada (Shoojah's eldest son), of 4,000; while a Sil! army of observation, amounting to 15,000, was to assemble a Peshawur. The chief command was held by Sir John Keans commander-in-chief of the army under the presidency of Box) The march of the invading force was attended by mar: 1 bay. difficulties and privations, but it was successfully pursued if a Kandahar, where, on the 8th of May, 1839, Shah Shoojah with solemnly enthroned. On the 21st of the same month, th). British army was before Ghuznee; on the 23rd, the gates (20 that place were blown in and the fortress successfully stormerne On the 7th of August, the victors entered the city of Kabor d . (Dost Mahomed having previously quitted it), and the war was regarded as at an end. A few months dispelled this illusion 2 a The British troops, though engaged in maintaining the thron a of the prince, who from the chief city of eastern Afghanistant claimed to exercise the power of a sovereign, found that they were virtually in an enemy's country. The wild tribes mani 1.4 fested the most inveterate hostility; and the 2nd of November 2 1841, was signalized by a fearful outbreak at Kabool, in which a several distinguished British officers were massacred. Among them was Colonel Sir Alexander Burnes. From that time thid: situation of the British force at Kabool was one of continuers

.

danger and suffering. Akbar Khan, son of Dost Mahomed Khan, arrived to co-operate with the desperate bands previously engaged against them; and late in the month of December, Sır William Macnaghten, envoy in Afghanistan, unfortunately agreed to hold a conference with him. At this meeting the British representative and several officers were treacherously murdered. A convention, under which the British were to evacuate Afghanistan, was subsequently concluded: in the belief that its terms would be observed, the remnant of the army began to move. They were attacked on the road, exposed to miserable hardships from cold, hunger, and fatigue, as well as from the annoyances of the enemy, into whose hands many fell, some as ordinary prisoners, others (including the high-minded Lady Sale and several of her countrywomen) by arrangement with Akbar Khan. The remainder pushed on for Jelalabad, which was held by Sir Robert Sale; but only one European (Dr. Bryden, of the Bengal army), and four or five natives succeeded in reaching it. Such was the fate of a force which, about two months before, numbered 5,000 fighting men, with an array of camp-followers more than three times as many. Other disasters followed, and Ghuznee, so recently and so brilliantly won, returned by surrender into the hands of the enemy. The course of events thus direful to the British army was not less so to the prince in whose behalf it was engaged. Shah Shoojah met the fate which had overtaken so many of his English supporters, and died by the hands of assassins.

Gloomy as were now the fortune and prospects of the British in Afghanistan, the darkness was relieved by many displays of brilliant and successful valour. General Nott at Kandahar, and Sir Robert Sale at Jelalabad, must be especially named as having nobly maintained the honour and interests of their country. Preparations were also in progress for vindicating them on a larger scale, before finally abandoning a spot where so much of treachery had been encountered, and so much of disaster incurred. A force of 12,000 men was assembled under General Pollock, and this army, having successfully advanced through the Khyber Pass, joined the force under Sir Robert Sale at Jelalabad. General Pollock subsequently advanced towards Kabool; he was joined by the army under General Nott from Kandahar, and on the 15th of

AFZ-AGL,

September, 1842, the British national anthem, pealed forth by I the band of her Majesty's 9th foot, with three vociferous, cheers from the soldiery, marked the elevation of the Britisl ; colours upon the spot from which they had not long before been driven under circumstances of treachery and murderous : cruelty. One of the most gratifying results of this succes, was the rescue of the European prisoners from the hands of Akbar Khan. It was not intended to retain possession e Kabool, and after destroying the fort, the magnificent bazaar i the principal mosque, and some other buildings, the Britis i army withdrew, leaving Afghanistan to the anarchy which it seems destined long to endure. Dost Mahomed Khan has surrendered in the course of the war, and it was apparently intended to keep him permanently under surveillance withis the British dominions ; but on the abandonment of Afghanista ; he was set at liberty.

E.I.C. Ms. Doc.

AFZULPOOR A town in one of the sequestrated district: of the native state of Hyderabad, or dominions of the Nizau: distant west from Hyderabad 141 miles. Lat. 17° 11. long. 76° 26'.

AGAL¹ in the district of Sultanpoor, territory of Oude, ()

village eleven miles north-west of Sultanpoor cantonment, and ,

1 B.I C. Ms Dos.

⁹ Topography of "highty south-east of Lucknow. Butter² estimates the population of the population

Garden, Tables of Routes, 86. lation at 400, all Hindoos. Lat. 26° 20', long. 81° 57'. AGAPOOR, in the jaghire of Rampoor, in Rohilcund, 4, 40 village on the route from Bareilly to Moradabad, and sixteet) it miles south-east of the latter. It is situate close to the left bank of the Kosula, in a fertile, open, highly-cultivated country '13 The road in this part of the route is good. Lat. 28° 47', ¹³ long. 79° 3'.

R.I C. Ms. Doc.

¹ E.I.C. Ms. Doc

² Topography of Oudb, 114.

¹ E I C. Ms. Doe E.I.C. Trigon. Surv. ² Jacquerront, iv. 48. AGAWALLEE.—A town in the native state of Dewas, in i Malwa, distant north from Oogein thirty-one miles. Lat. 23° 35', long. 75° 36'.

AGHAGANJ,¹ in the district of Aldeman, territory of Oude, at a village close to the eastern frontier, towards the British disutrict of Goruckpoor. Butter² estimates its population at 200. 0 Lat. 26° 24', long. 82° 50'.

AGLAR.¹—A small river of Gurwhal, rises on the northern r declivity of the Surkanda Peak, and about lat. 30° 32', long. 2 78° 23', at an elevation of 7,130² feet above the sea. It flows r

86

rapidly to the westward through a deep and narrow valley, and after a course of about twenty-three miles, falls into the Jumna on the left side, in lat. 30° 35', long. 78° 3'.

AGNEAPULLEE .- A town in the native state of Hydera- E.C. M. Inc bad, or dominions of the Nizam, distant north-east from Hyderabad 155 miles. Lat. 18° 5', long. 80° 46'.

AGOADA .-- A town in the Portuguese territory of Goa. It is sutuated on the seacoast, at the entrance of the river leading to the town of Goa, in lat. 15° 30', long. 73° 50'.

AGOREE --- The principal place of the pergunnah of the same ' BI C. M. Doc. name, in the British district of Mirzapore, a town on the right or south bank of the river Sone. It is situate in a wild country, among the mountains of Gondwana. Notwithstanding the poverty, scanty population, and seclusion of the surrounding country, the town contains some remarkable Hindu temples, fine views of which are given by Daniell.² Distance, forty- 2 Oriental Sceeight miles south-east of Mirzapore. Lat. 24° 32", long. 83° 1'.

AGOUTUH, in the British district of Boolundshuhur, lieu- E.I.C. Ms. Doc. tonant-governorship of the North-West Provinces, a town on the route from Boolundshuhur to Muzufurnugur, situate nine miles north of the former. Lat. 28° 31', long. 77° 57'.

AGRA.1-A British district, within the limits of the lieute- ' E.I.C. Ms. Doc. nant-governorship of the North-Western Provinces, and denominated from the city of the same name. It is bounded on the north by the British district of Muttra; on the east, by the British districts of Mynpooree and Etawa; on the south, by the territories of Dholpore and Gwalior; and on the west, by the territory of Bhurtpore. It lies, between lat. 26° 46'---27° 24', long. 77° 29'-78° 55'; is eighty-five miles in length from east to west, and thirty-eight in breadth. Its area comprises 1,860 square miles.

The elevation above the sea of the average water-line of the Jumna at Agra might be estimated at about 650 feet,* and it is probable that, with the exception of the summits of the sandstone hills at Futtehpore-Sikri, no spot in the district

nery, vol. 1. view TIT.

^{*} The elevation of the mean level of the Shekohabad and Etawa canal, about thirty miles south-east of Agra, is 671 feet,' and as the country ' Cantley on declines very gently towards the Jumna, a subtraction of about twenty Ganges Canai, feet may perhaps be safely taken to express the comparative depression Append. No via of Agra

has an elevation much exceeding 700 feet. The Jumna, the principal river, touches on the district about five miles north a east of Farah, in lat. 27° 24', long. 77° 49', and proceeding in 11 south-easterly direction, flows along the north-eastern frontier in a very circuitous course of about thirty-seven miles. 11 then enters the district, and continuing in the same direction, traverses it for about seventy-five miles, in a like tortuous line : dividing the two pergunnahe of Khundowlee and Ferozabacı which are situate in the Doab, from the other seven on thi right bank of the river. From about lat. 27°, long 78° 83', i ceases to intersect the district; but for fifty-five miles more forms its north-eastern frontier, dividing it first from the British district of Mynpooree, and subsequently from that ϵ^{\dagger} Etawa. The extreme tortuosity of its course greatly detract : from its utility for navigation, even during the rains, when th : volume of water is very considerable, sometimes rising as muc : as eighteen² feet in one night. At that season, however, fleet) of ordnance-boats make their way up to Kurnal.⁸ In the dr l season large boats can with difficulty be navigated⁸ higher that. the confluence of the Chumbul, fifty-five miles below that southern frontier. For boats of small burthen, the riverbelow Agra is always navigable, though in the dry season not so above the city. "The whole⁴ apparent supply of the Jumns 1 is diverted from its channel to feed the two canals, the easi . (the Doab canal), the west (that of Feroz Shah), yet then under-current which percolates the gravelly bed, together with . the drainage of the intermediate country, furnishes a navigable | stream at Agra, a distance of 260 miles by the river's course." The Chumbul, a river runhing nearly 500 miles, and draming a great part of Malwa and of Rajpootana, flows along the southern boundary of Agra, in a direction from west to east. for fifty miles, having in the rainy season such a body of water as sometimes, in twelve hours, to raise to the extent of six feet the level⁵ of the stream, in the wide bed of the Jumna, into which it discharges itself some miles beyond the frontier of Agra. The Khari, a torrent commencing its course near Kanua, a town of Bhurtpore, and proceeding in a direction first north-easterly and then south-easterly, through the western part of the district, unites with the Bangunga, another torrent of prolonged course, commencing in Rappostana; and the

² Journ. Roval Aa, Soc. Oct. 1895, iii. 399 — Bart, Regist. of Temp. at Kurrim Khan. ³ Cautley on Prolongation of Ganges Canal, sec. II, 18.

* Report of Special Committee appointed to examine the project of the Ganges Canal, 8.

⁸ Jacquemont, Voy iii, 480,

combined stream, scanty⁶ in the dry season, but considerable ⁶ Garden, Tables during the rains, is discharged into the Jumna, on the right of Routes, 22. side, in lat. 26° 59', long. 78° 31'. On the whole, the district suffers from the want of water.7 Neither the Chumbul, flow- 7 Mansel, Settleing along the frontier in a depressed channel, beset with deep with 15 and difficult ravines, nor the scanty and uncertain torrents of Rappootana, are much available for irrigation, while the channel of the Jumna is much too deep to allow water to be profitably raised and distributed over the surface of the adjacent country.

The elevated banks⁸ of the Jumna are generally thinly.'s Jacquemont, peopled, and barren, or scantily cultivated. The soil is sandy: "402 and its arid character, as well as that of the climate, indicated by the natural produce, consisting of a species of tamarisk, a 1d. 460, 463, 480. mimosa, capparis, and tamarind. The water of the wells is frequently brackish; in some the contamination is but 'Tieffenthaler, slight, in others so considerable as to render the water delete- Hindustan, i. 115. rious. The country on the right bank of the Jumna, in the Mausel, ut supre, vicinity of the city of Agra, is particularly ill supplied with Von Orlich. Trawater. Hodges² found it very bad, being impregnated with vels in India, it. nitre, and the surface of the ground covered with the same ² Travels in India, nitre and the surface of the ground covered with the same 126. salt. The monsoons, or periodical rains, very imperfectly supply the deficiency in a tract remote as well from the snowy range as from the ocean, and under the lee of the table-land of Malwa, or Central India. In some seasons the rains have nearly failed, and in 1837-38 so completely as to produce famine⁸ to an appalling extent. Much of the aridity no ³ Cautley, Preface doubt results from the neglect or wilful destruction of those to Report on Cennoble works constructed by the early princes of the Timurian p. ii. dynasty, for the purposes of irrigation. The existence of the vast tank, above twenty⁴ miles in circumference, which Akbar ⁴ Ayeen Akbery, constructed at Futtehpore Sikri, can now be traced only in the scattered ruins⁵ of the embankment.

Kankar, or calcareous ferruginous conglomerate,* is met with in many places; but the most important object presented to the geologist in this district, is the well-marked early sand-

Beschreibung von

ii. 46.

⁵ Heber, i. 598. Hodges, 129.

^{*}According to Von Orlich,1 "low calcareous hills form a semicircle round 1 ii, 42. the town" (of Agra); but Jacquemont states that those petty eminences (mamelons), about forty feet high, are found on excavation to be huge deserted brick kilns (ummenses fours & broques), the ill-baked contents of which have nearly returned to their primitive state of raw clay.

⁶ As, Res. xv 480, on the Buildingof Agra.

7 p. 491.

⁸ i. 600.

9 Hodges, ut supra, 114 Proceedings of Agricultural and Horticultural Soc. of India, Jan. 1842, p 24. i ji 857.

² Ut supra, 130

stone of the hills of Futtehpoor Sikri, on the western frontier: Voysey⁶ thus describes them :-- " This low range runs in a . stones and Mosaic nearly north-east and south-west direction, and the dip of the l strata, which are very distinct, varies from an angle of 25° tet .50°; nearly at right angles to the direction of the hill, in si south-south-westerly direction. It is remarkable that a range [of hills, south of Futtehpoor, of the same rock, dips in a con a trary direction, the precipitous face being to the southward , and the dip to the northward." 49 mm (

> Voysey supposes that this sandstone overlies granite, that it " forms 7 part of the great sandstone formation of India, or) the north-eastern boundary of which are found Futtehpoor. Sikri, Machkund, Dholpore, Gwalior, Kallinjer, Chunar, and Rotasgher, and that it is connected to the south-west with! that of Gondwana," The opinion of Voysey, that this sand a stone overlies granite, may seem favoured by the statement of Heber,⁸ that at Kanwah, in this vicinity, is "a remarkable . ridge of grey granite, which protrudes itself like the spine of a' huge skeleton, half-buried, from the red soil and red rock of) the neighbourhood."

> The fort of Agra, the mausoleum of Akbar, the great: mosque, and a considerable proportion of the Tajmahall, are a built of this red stone, though it is of a disagreeable brick-colour. 1 and but of indifferent quality for the purposes of masonry, q decomposing very readily, especially some slaty varieties which i contain much mics and iron. The red colour frequently passes + into a variety of a grey hue, sometimes abruptly, sometimes : gradually; and a considerable quantity of the latter variety has been used in erecting the edifices of Agra.

The climate has a wide range of temperature. In midwinter the night frosts and hallstorms sometimes cut off orcheck the cotton crop, and cover⁹ the tanks with ice.

Bacon¹ reports, that in the beginning of January, " it was intensely cold, and small icicles were banging from the canvas eaves of our tents, the frost upon the roof having thawed, and run down in moisture, in consequence of the fires which we found it necessary to keep up all night." Yet the midday at the same season has the warmth of an Italian summer. The heat rapidly increases after the sun has passed the vernal equinox. Hodges² found the thermometer reach 106° in the

shade in midday in the middle of April. This last-named month, with May and June, constitute the season⁸ of the hot ³ Theffenthaler, winds, which blow from the west often with great violence, sear all vegetation, fill the air with a dense haze, and raise such clouds of dust and fine sand⁴ as totally hide the sun. The 'Thorn, Memole temperature so increases, that in some years strangers in the ais country have suddenly dropped⁵ dead from its effects in con- * Baber's Mesiderable numbers. At this season the "fort" and city of Agra (von Orlich, become scarcely habitable by Europeans. Towards the close 11 44. of June, the commencement of the monsoon in the regions to the south and south-west is indicated by the daily setting in of a comparatively cool refreshing breeze about noon; and at the end of the month, in ordinary favourable seasons, the monsoon commences," continues through July and August, " Mansel, 15. grows lighter in September, and ceases in the beginning of i, 118. October: There are two successive crops in the year. The rubbee, or crop reaped in spring, depends on the light rains of the cold season,⁸ It consists of grain and pulse, usually culti- " Royle, Bot of vated in the temperate zone, such as wheat, barley, oats, and millet; of leguminous plants, comprising peas, beans, vetches; of various plants cultivated for oil-seeds; besides carrot, corrander, cummin, tobacco, safflower, and flax. But, observes the official authority,⁹ "The seasons at Agra, since the drought " Mausel, ibid. in 1837, have been so variable, that any attempt to obtain correct returns of the lbs. avoirdupois per acre of the autumn and spring crop has not succeeded; but there can be no doubt that the produce per acre of the spring crop, in respect to wheat and barley; is from fifteen to twenty per cent, below the upper zillahs (districts) of the Dooab."

Of the kurreef, or autumnal crop dependent on the monsoon or periodical rains, the principal alimentary products are maize; several species of phaseolea, such as mung, moth, and mash; cucurbitacea, as melons ; 1 and some others, which grow in variety 1 Tleffeothales. and luxuriance. The culture of rice1 is not unknown, but from 1. 118. the scanty supply of water it is of very limited extent. The same deficiency nearly precludes the cultivation of sugar and indigo. The only commercial crop of importance is cotton,

Beachreib. 1. 118

of War in India,

Humalaya, 10.

.....

^{*} Jacquemont states that he found but one European in the fort ; and adds that the palace of Shahjehan becomes in summer an unmhabitable oven,

² Mansel, ut supra, 6.

⁸ Mem. on Statist. of North-Western

Provinces, 101.

which, on an average, occupies a tenth² of the cultivable are; The amount of the demand for land revenue in the yer; 1846-47 was 1607981 rupees, or 160,7987. The populator; according to census 1848, consisted of 466,313 Hindoos ag; cultural; 276,350 Hindoos not agricultural; 17,686 Mah; medans and others not Hindoo, belonging to the agricultur; class; and 67,871 non-agricultural: making a total of 828,223; and giving an average of 445 persons to each square mile.

The principal³ towns, Agra, • Ferozabad, Chawnee-No; muhla, Chuk-Awul, with Suwad Shuhur, Bussye, Pinnahi Futtehpore, and Kootba, are described in their respective places in the alphabetical arrangement.

The chief, routes through the district are:--1. That fre(south-east to north-west, from Cawnpore, through Etawa, rus ning in some measure parallel to the left bank of the Jump which it crosses at Agra by ferry during the rains, and for to rest of the year by a bridge of boats; and then proceeds . nearly the same direction to Muttra, and subsequently . Delhi. 2. From east to west, from Futtehgurh, by Mynpoores crossing the Jumna at Agra, and thence by Bhurtpore an Jevpoor to Aimere. 3. From north-east to south-west, from Barelly, by Khasganj, to Agra, crossing the Jumna there, at a thence carried on to Kotah and Neemuch. 4. From south 1 north, from Mhow (the Bombay and Agra road) to Agra, as a thence, continued across the Jumna to the grand trunk road from Calcutta at Allyghur, Several lines proceed from Agril. to various places west and south-west of the Jumna. Th? Jumna is also used as a channel of transport, communication is and travelling, but is ill suited for the purpose, in consequence at of its serpentine course, strength of current, and obstacle in from rocks and shoals.

4 i. 57.

Td. 58.

6 Perishta, t 178. Bird, Preface to the History of Guzerat, 81. Elphinstone, Hist. of India, 1, 612. It is intimated by Ferishts,⁴ that the arms of Persia haus been felt in this part of India previously to the time of Alex s ander, and that subsequently no foreign power penetrated set far until Mahmood of Ghuznee, in 1017, marched against Kunnoj, and sacked Muhabun,⁵ within a few miles of the place where Agra now stands. In 1193 Shahabaddin Mohammad Ghori⁶ defeated the army of Jaya Chandra, the rajah of Kunno and Benares, the action taking place near Agra, and close to Chandwar, now called Ferozabad. Sikandar Lodi, Afghar

sovereign of Delhi, who reigned from 1488 to 1517, regarding this part of his dominions as of great importance.7 took measures for strengthening his power in it, and making Agra his residence. This prince ended his days there.8 In-1526 the city fell into the hands of Baber, but his bravery, military talents, and resources were put to the test in overpowering the obstinate resistance of the Afghan population of the country, who subsequently, under Shere Shah, succeeded in dethroning his son and successor Humayon.⁹ After the restoration of Humayon, his son Akbar recovered the country about Agra in 1559, fortified the city,¹ and in a great measure made it the seat of government, until that distinction was transferred to Delbi by Aurungzebe in 1658.² On the dismemberment of the empire, consequent on the battle of Paniput in 1761, Agra, with its territory, fell under the dominion of the Jat chief of Bhurtpore,⁸ from which power it passed, in 1774,⁴ to Nujeef Khan, the powerful minister of Shah Allum. Subsequently to the death of Nujeef Khan, Madajee Scindia, the Mahratta chief, seized the territory under colour of a grant from Shah Allum.⁶ Dowlut Rao Scindia, the nephew and successor of Madhajee, assigned this tract to the French adventurer Perron, for the purpose of supplying resources to maintain the large force under his command. In 1803, during the war between # smith, sketch . the East-India Company and Scindia, Agra was held for Perron by Hessing,⁶ an adventurer of Dutch descent, who, after a brief show of resistance," surrendered it to General Lake in service of the October of that year, and it was formally ceded to the British by the second article of the treats of Serjee Anjenjaum.

k

AGRA,¹ * a celebrated city, the principal place of the British district of the same name, and of the pergunnah or subdivision p. 251. of Huzoor Tuhseel, is situate on the right bank of the Jumna. 1 E.I.C. Ms. Doc. That river during the season of low water is dry in the channel next the town; the deeper channel, through which the entire stream then passes, stretching under the opposite bank, distant nearly half a mile. The portion of the river's bed then left bare was formerly cultivated "to the extent of 150 acres annually,2 2 Mansel, Report and yielded superior market-garden crops. But the vegetation Agra, 26. caused impurity to the water and air on the river's banks, while the gardens blocked up the passage to and from the city and

7 Tieffenthaler, 1 114 Baber, Mem 3094 ⁸ Elphinstone, ut supra, ii 85

9 Price, Mahomedan Hist. 11i. 754. 784

¹ Elphinstone, 1. 304.

² Id ij. 393.

³ Ser Mutagherin, 111 202. Scott, Hist. of Aurungzebe's Successors, il 246 4 Scott, Hust, of Aurungzebe's Successors, in 258 **Quarterly** Oriental Mag (Calcutta), March, 1836, p. 93-Rise of the Jate 5 Scott, is 279.

of the Rise and Progress of Coups commanded by Europeans in the Native Princes of India, 55 7 Bengal Papers relative to Mahratta War in 1808,

on Settlement of ;

* Agrah of Tassin ; Agra of the Ayeen Akhery ;1 Agra of Brigg's index. 1 11. 44.

³ Survey of Fordyce and Maxwell, in Bengal and Agra Guide, 1841, vol i pt. ili 112.

⁴ Beschreibung von Hindustan, 1, 114.

⁵ Bengal and Agra Guide, ut supra.

⁶ tyeen Akbery, I. 45.

7 Fordyce and Maxwell, Surv. Map in Bengal and Agra Guide, us supra.

the waterside. Inconvenience was thus frequently caused to loading and unloading the river-craft; and when the place was wanted for the encampment of a native chief, it could not be used." In consequence, the cultivation has been abandoned. The river spreads most widely opposite the fort, and in that part its extreme breadth during the rains is about half a mile.³ A fine strand-road, eighty feet wide, was constructed by the labour of the destitute poor during the dreadful famine of 1838, and extends about two miles from the custom-house nearly to the Taj Mahal. Public-spirited natives have adorned it with ghauts, or passages of stone giving access to the river, which is much frequented for the purposes of bathing and ritual ablution. The material for the roads is kunkur, or calcarcous conglomerate, which readily settles into a hard and durable surface. The old walls of the city remain, and mark out a space extending along the river about four miles in length. with a breadth of three; and as the outline does not much deviate from the rectangular, the area is about eleven square miles; but of this not one-balf is at present occupied. Tieffenthaler⁴ mentions that in his time there were two walls, the outer of which comprised a space extending from Secundra to Taigani, a length of seven miles, with a breadth of three; thus making the area of the ancient city about twenty square miles. Perhaps, however, the accuracy of this statement cannot be implicitly relied on. There is one find wide street, running from the fort in a north-westerly direction, and nearly bisecting the city. The houses are built chiefly of red sandstone from the hills of Futtehpore Sikree, and many are three or four stories high. Most of the other streets are narrow and irregular, but kept clean. "The shops contain very few articles;" many of them are small cabins of about eight feet square, and contain goods in proportion" with their insignificant dimensions.

The city boasts of numerous large structures, memorials of the resources and magnificence of the sovereigns of the Timurian dynasty of Hindostan. The fort,⁶ built by Akbar in the latter part of the sixteenth century, is of an irregular form, but having for its general outline the sides of a scalene triangle,⁷ the base of which, about five furlongs in length, extends along the river. The south-western side is slightly

concave towards the interior, and, is about three furlongs in length; the north-western side is in like manner concave towards the interior, and is about two furlongs in length. The total circuit exceeds a mile.8* The extreme rampart in the "Tieffenthales, tune of Thorn was double :9 the inner one is described as of , war in India, enormous height, † with bastions at regular intervals. "There 193. are two entrances, 1 of which that on the north side is magnifi- 1 Jacquemont, cent. The gateway lies under a fanciful structure, flanked by two enormous towers, the entire forming an immense mass, pierced with a great number of small windows, indented with, a crowd of niches, and covered with carving and mosaic. These last are inscriptions in huge characters of black marble, inlaid in slabs of white marble set in the red sandstone, of which the bulk of the structure consists. The long vaulted passage through this huge mass is decorated with a profusion of most delicate embellishments." Hodges 2 mentions that the fort * Travels in India, "originally had a double wet ditch of great width and depth, and well supplied from the river;" that is, "was an island formed by three ditches, one face of it,-that to the eastward, being washed to the foot of the walls by the river; the onter ditch," he adds, "is now totally ruined, the high road going through it." The inner ditch he describes as very bad in many places, and in several as quite dry.. In 1803 this place was invested by the army of Lord Lake, and after some abortive attempts to negotiate, a battery of eight eighteen-pounders being completed, and together with two enfilading batteries, one of four twelve-pounders, the other of two and four howitsers, brought to bear on the south-past bastion,8 produced such " Thorn, War in . terrible effects, that in the course of a day the Mahratta force, amounting to between five and six thousand men, were compelled to capitulate. On that occasion 164 pieces of ordnance 1 were taken, and treasure to the amount of 264,000L.

* Tieffenthaler states that he more than once made the circuit with care, and found it 2,500 ells; but as the measure termed an ell varies in length in different places, the curoumference, as found by this author, is left uncertain. He adds, however, that it cannot be a mile and a half in circuit.,

‡ Among the captured ordnance was a huge cannon, the dimensions of which are given by Thorn,' as communicated by a distinguished officer of 189. artillery, who surveyed it on the spot. "The gun is of one cylinder,

1 115.

ili, 469.

115,

India, 188.

li 52.

⁺ Von Orlich¹ states the exterior rampart, towards the river, to be eighty ¹ Travels in India, feet high.

- The buildings most worthy of note within the fortress, are the palace of Shahjehan, his hall of audience, and the Motee : Masjid, or Pearl Mosque. The palace is small, and contains t only two chambers of tolerable size. Their interior surface is entirely overlaid with white marble, ornamented with arabesques , and carvings of flowers. The even surfaces are decorated with i mosaics, and the columns with fillets of yellow or black marble. The parts more in relief were enriched with gilding, of which > some vestiges remain. Adjoining is the harem, a suite of small s chambers, directly accessible only through the imperial apartments. One more highly ornamented than the rest is said to ! have lodged the favourite consort of the sovereign. It com-t mands a view of the river, through a screen-work of marble, i pierced in one place by a cannon-ball, discharged during the siege by the British army. Many of the chambers were re-r freshed by fountains which played through ornfices in the mosaic pavements. Every practicable contrivance was requisite # for mitigating the heat, which during the sultry months is so + great that the palace is then uninhabitable⁴ for Europeans. Here Shahjehan ended his days in a splendid but vigilantly- v

without ornaments; having four rings, two at the muzzle, and the same at f the breech. Calibre of the gun, twenty-three inches; metal at the muzzle, i eleven inches and a half ; diameter of the trunsions, eleven inches ; length, fourteen feet two inches, length of the bore, eight feet eight inches; ditto of the chamber, four feet four inches; diameter of ditto, ten inches; length of the cascabel, one foot two inches; weight of the gun, 96,600 lbs. The ball of this gup, when made of cast-ivon, weighs 1,500 lbs." General Lake, . wishing to send the gun to England, had it placed on a raft, which, not being sufficiently buoyant, sank with the burthen Spry^{*} mentions, that by order of the British authorities, this extraordinary curronty in military handicraft was, in 1832, broken up, for the sake of the metal. Bacon,⁸ however, gives a different account, which is in itself much more likely, and in all probability is true. His statement is, that the gun, after having been **.*** sunk into the bed of the river, "remained there, unnoticed and forgotten, until the practice-season of 1833, when it was most cruelly experimentalized upon by the artillery officers, who reduced it to fragments by blasting. Are equally grievous offence was committed in the destruction of the Jhoud Bhae, a fine old run, about two miles from the city. Without regard to the prejudices of the natives, or the revered antiquity of the building, it was, for the gratification of childish curiosity, mined, and blown into the One half of it withstood the shock of twenty-five barrels of powder, and remains a monument of shame to its spokators. The rest is a heap of rubbish."

Iacquemont,
 III, 470.

² Modern India, II 269.

S First Impresslons, il 349.

guarded 5 captivity, to which he was consigned by his son' 5 Bernier, 1. 220." Aurungzebe.* In the court before this building Tavernier 6 Elphinstone, Hist. saw a bath forty feet in diameter; hollowed out of one mass of "Voyages, iii 92. grev stone. Contiguous is Shah Jehan's audience-chambers. equal in size to his whole palace. Originally it was inclosed merely by arcades, occasionally hung with tapestry. The British authorities have walled up the arches, leaving a few openings to serve as windows, and thus formed a large room, used as an arsenal. Although the excessive heat during the sultry season prevents Europeans from permanently inhabiting it, an officer⁷ with a company of sepoys is daily on duty in ⁷ Bingal and Agra the fort, for the protection of the armory, the medical depôt, 118. and the treasure belonging to the collectorate of the district. Adjacent is the Motee Masud, + or Pearl Mosque, styled so on account of its architectural beauty. The exterior is of the red sandstone of which the buildings of the fort are generally constructed, but within nothing is seen but white marble. **A** quadrangular court, having in the midst a large basin for ritual ablution, is inclosed on three sides by arcades. On the fourth, facing the entrance, and raised some steps above the level of the court, is a large vestibule, the roof of which is supported by a great number of pillars. Above is a terrace, surmounted by a noble dome, and on each side of this is one similar in shape, but of less size. A large and elegant kiesk rises at each extremity of this front, and in the interval between

* His captivity was shared by Jehanara, the princess royal, to whom Heber thus adverts : '--- "One of the few amiable characters which the 1 Journal, i. 554. family of Timour can show. In the prime of youth and beauty, when her father was dethroned, imprisoned, and I believe blinded, by his wicked son Aurungzebe, she applied for leave to share his captivity, and continued to wait on him as a nurse and servant until the day of his death." Heber was mistaken in believing Shah Jehan to have been blinded; and his own amiable feelings, impressed, without doubt, by the apparently heroic devotion of the princess, in becoming a participant in her father's imprisonment, have misled him as to the character of the lady, whe, according to cotemporary writers, hore far less resemblance to Ismene than to Cleopatra, Messalina, or Lucrezia Borgia. Bernier² mentions that the household of ²L 16. the fallen padshah was often scandalized and thrown into confusion by her gross profligacy, which was carried to a degree too revolting to be dwelt apon. Tavernier³ also mentions plainly, "la liaison crominelle quelle 3 il. 323. (Jahanara) avoit avec bui (Shahjahan), étant tout ensemble sa fille et sa femme."

+ From Moti, " pearl," and Masyid, "mosque,"

Guide, ut supra,

⁸ Roberts, Scenes in India, ii 81. Bacon, First Impressions, fi 351.

 Bengal and Agra Guide, ut supra, 114.
 Von Orlich, ii. 45.
 Rambles and Recollections, ii. 33.

⁹ hit. 466.

⁸ Siceman, µt supra, engraved illustrations.

¹ Hist. of India, ii. 398.

s i. 10.

² Beschreibung von Hindustau, L 116.

4 ii. 44.

these are seven others, equidistant. The view of the spectator, completely secluded within the precincts of this building, rests undisturbed on a scene of trangul solemnity. The interior of the mosque is of an oblong⁸ shape, well proportioned, and a highly embellished. The celebrated Tajmahal,* or mausoleum of Shabjehan and his consort Arjimand Banoo, surnamed, Mumtazi Mahall, is situate on the right bank of the Jumna. outside the city, and about a mile east of the fort, with which it communicates by a recently-constructed road. As the intervening ground was covered with runs of great size and excellent workmanship, much labour and cost were required to level the way, it being frequently necessary to cut it through walls of solid masonry eight or ten feet thick, and so well cemented that it was found requisite to blast⁹ them with ganpowder. The extreme outline of the Tajmahal is a vast rectangle formed by a great wall of red sandstone. According to Sleeman,¹ "the quadrangle is from east to west 964 feet, and from north to south 329." One of the longer faces has a northern aspect, and rises directly from the river; its red hue, in the opinion of Jacquemont,² forms a disagreeable contrast to the dazzling whiteness of the rest of the building. At each extremity of this face, but within the quadrangle, and filling up its north-eastern and north-western angles respectively, is a mosque, or at least a building in the usual style of such edifices. They are constructed principally of red sandstone, but have interspersed embellishments of white marble, and are each surmounted by three domes³ of the same material. Only that on the western side, however, is used as a mosque, the other having been built merely for the sake of uniformity. This

* Probably Tajmahall, "imperial building," or "finest of buildings;" from Taj, "imperial diadem or crown," and Mahall, "building." Elphinstone⁴ considers that the name "Taj Mahal is a corruption of Mumtaz Mahal, the name of Shah Jehan's queen, whose sepulchre it forms;" but Bernier,² who was in the country while the building was in progress, denominates it Tagie Mahal, or "crown of the harem." So little did the memory of the Begum appear to have been associated in the popular mind with the fame of the building, that Tieffenthaler,³ though a man of learning, and personally well acquainted with Agra, denominates the Tajmahal merely the monument of Shahjehan, making no mention of his consort, whose remains it also contains. Von Orlich⁴ styles it the "Tauje Mahal, or the diamond of seraglios,"

sandstone was brought from the rocky hills about twenty-five miles to the west; but it is in all respects ill suited for such distinguished works, as, in addition to its undignified and unprepossessing appearance, resembling brickwork, it decom- As. Res. IT. poses readily The Tajmahal, or actual measoleum of the the Buildingimperial couple, is situate on the north side of the quadrangle, stones of Agra. looking down upon the river. The whole area before it " is laid 5 out in square parterres, planted with flowers and shrubs 5 Sleeman, ut in the centre, and with fine trees, chiefly the cypress, all round the borders, forming an avenue to every road. These roads are all paved with slabs of freestone, and have running along the centre a basin, with a row of jets deau in the middle, from one extremity to the other.* These are made to play almost every evening" Above the level of this extensive inclosure, and ascended by a noble flight of marble steps, rises⁶ the ter- ⁶ Thorn, Mem. of race of white marble, on which is situate the sepulchral edifice. This terrace, about 400 feet square, and 60 high, has for its upper surface a platform paved with large slabs of the same material with the steps by which it is reached, highly polished, and formed into regular squares, having the seams marked by narrow streaks of black marble neatly inlaid. At each angle of the terraced platform is a minaret about 100 feet high, surmounted by a light kiosk or cupola, supported on eight pillars, and commanding a grand view of the Jumna, the surrounding country, the fort, the city, and a striking expanse of ruins. The ground-p'ra of the mausoleum, rising in the midst of the platform, bears in size such a proportion to the area of the latter as to admit of an open space of about forty feet around the base. The length and breadth are equal, being each about 1907 feet, 7 1d. 109. and the ground-plan is an irregular octagon. The four sides, facing the cardinal points, are equal, each being 140 feet in length, and much larger than the remaining four, which, however, resemble the larger sides in being equal to each other. Each angle is surmounted by a slender minaret. A dome rises equidistant from the angles and sides, and is flanked east and west by a light kiosk or cupola, supported on isolated columns. The great dome is represented to be 708 feet in diameter, * 14.14.

1

supra, 33.

War in India, 198 .

^{*} The sources from which is obtained the water thus expended are not. speafied, although, from the circumstances of Agra, some explanation was necessary.

"Thorn, 199.

¹ Jacquemont, ill. 486. Thorn, 203. ³ As. Rea. vi. 76. Hunter, Journey from Agrs to Ouyein. ⁹ Jacquemont, ill. 486.

4 Heber, L 589.

⁵ Thorn, 201.

⁶ As. Res xv. 434 ----Voysey on the Building-stones . and Mosaic of Agra.

1 1, 589. Ritter, Erdkunde, v. 1139. Bacon, ii. 380. Harnikon, Descript. of Hindostan, i. 386. ³ Autobiographical Memoirs of the Emperor Jahangir, 27 - Price's Translation. Elphinstone, Hist. of India, ii 315, 320. ³ Elphinatone, Mist.

and 260 in height, from the foundation of the lower terrace. It is crowned by two gilt globes, one above the other, a gilt crescent surmounting the whole. The sepulchral apartment in the interior is a regular octagon, each side of which is twenty-four? feet in length. Here repose the remains of the Padshah Shahjehan, and by their side those of his consort Arjimand* Banoo, 1 surnamed Mumtazmahal and Mumtaz Zemani.² The actual tomb or sarcophagus of the empress i covered with arabesques,⁸ fanciful mouldings, flowers, and othe decorations, displaying the exercise of an invention fertile bu capricious. Interlaced with the flowers and arabesques ar numerous inscriptions taken from the Koran. The tomb (Shahjehan is a little higher than that of his consort, and le: profusely decorated. These tombs are within a common i closure of marble railing, or lattice-work, of extraordina lightness. The ceiling is dome-shaped ; over it is the spacio apartment 'under the principal dome, and around are sever corridors 4 and smaller apartments." On the floor of the upp one are two cenotaphs, corresponding to those below, and su rounded by a screen-work of marble six feet high, loaded wi elaborate wrought mosaics. Above riscs the great dou which "is so profusely⁵ clustered with fruits, flowers, a foliage of the same splendid description, as to have the appe ance of a blooming bower; + and there can be little do that it was intended to convey an idea of the blissful seate Paradise." So curious is the workmanship of the mosaics a to be, that " a single flower in the screen around the tor or sarcophagi contains a hundred stones,⁶ each cut to the er shape necessary, and highly polished; and in the interior the building there are several hundred flowers, each contain a like number of stones." The stones are enumerated as

* Noble princess; from Arjimand, "noble," and Banco, "prince Muntazmahall, "choice one of the palace," or "First of the harem," ' Muntaz, "select," and Mahall, "palace or harem." Heber,¹ and a nur of other writers, erroneously state that the name of the princess w memory Shahjehan honoured with this monument was Noor-jehan. Noor-jehan was the queen-consort? of Jehangir, the father of Shahje and hes burned at Lahore. Arjimand Banco, or Muntazmahall, we daughter of Asaf Khan, the brother of Noor-jehan.

+ The reader must make allowance for the enthusiasm of the observ bower of mosaics can hardly be very "blooming."

twelve different kinds :-- 1. lapis lazuli ; 2. jasper ; 3. heliotrope; 4. calcedonic agate; 5. calcedony; 6. cornelian; 7. sarde; 8. plasma, or quartz, and chlorite ; 9. yellow and striped marble; 10. clay-slate; 11. nephrite, or jade; 12. shelly limestone, vellow and variegated. Jacquemont observes lapis lazuli is the only stone of any value in this monument, in which the Persian historians see nothing but diamonds, rubies, and emeralds. It is used in great profusion in the arabesques and designs of flowers, but only in the interior. Exclusively of the materials of the mosaics, the terrace, the minarets, and the principal buildings, are altogether externally and internally constructed of white marble, or at least overlaid with it, so that no other is seen. It is represented to have been brought from Jeypoor, 130 miles to the west, and as well as the other materials, except the sandstone, to have been presented as tribute. Tavernier,7 who had an opportunity of observing the ? voyages, iii. 94. progress of the work, states that 20,000 men were incessantly employed on it for twenty-two years.*

Shahjehan⁸ commenced another mausoleum for himself on * Tavernier, Voythe left or north-east bank of the Jumns; but the civil wars agos, u. 94. which led to his deposal, cut short the undertaking-To the north-east of the city, higher up the river, and on the left or opposite side of it, is the Rambagh, + a sort of pleasure-ground, laid out in a style similar to that in front of the Tajmabal. It is chiefly remarkable for an antique mausoleum of great dimensions and elaborate workmanship, known by the name of the tomb of Itimad-ud-daulat.1 It is, however, now much

? As might be expected, where there are no certain grounds upon which to form an estimate, the expense of the building is variously stated. Tavermer merely mentions that the cost, it may be well supposed, was excessive; and adds that the means used to supply the deficiency of scaffolding cost as much as the permanent building, as, in consequence of the scarcity of timber, its place was supplied by temporary brick contrivances, even for the centering of the arches. Dow, as quoted in Jacquemont, 1 states the amount at 750,0002.; Thorn² at 960,0002., Sloeman at 1 iii. 407. 8,174,802. The first-named sum is equal to the cost of erecting the noble cathedral of St Paul's, London, where labour 18 so much better paid than in Hindostan ; and where stone must be brought from a very considerable distance. The last is four times as much.

+ Probably the garden of Ram, or the desty; from Ram, "the desty," and Bagh, "garden."

I Stay of the empire, or prime minister ; from Itimad, "support," and D 2

* 203.

⁹ Jacquemont, 11 476.

¹ Heber, i. 588. ² Bengal and Agra Guide, vol i. pt.

iii. 120.

decayed; and its coating of stone having in many places fallen off, the internal structure of crude brick and mud appears. Adjoining the fort on the north-west, is the Jama Masjid, or Great Mosque, an immense⁹ pile of building, in general in the same style as that of the interior of the fort. It has a spacious rectangular court, surrounded in the interior on three sides by a gallery elevated a few steps above the level of the inclosure, which has in the middle a basin for ritual ablutions. The body of the building fronts the entrance, and has a great terraced roof, surmounted in the middle by an enormous dome; but the whole is going fast to ruin.¹ Of modern buildings the most worthy of note is the college,² situate on the west of the city, and consisting of a fine quadrangle, having a turret at each corner, and two principal entrances. The Metcalfe Testimonial is considered to possess some architectural beauty. The character of the "testimoniak" however, seems remarkable; the building consisting of a dancing-room and refectory, with some subordinate offices. Adjacent to the city, on the west, is the Government-house, the official residence of the heutenantgovernor of the North-West Provinces.

The will kness are on the north-west of the city, and inclose various offices of government. The magistrate's cutchery is to the south of the town, between the civil lines and the cantonments; and opposite to it is a printing-office, called the Agra Press. There is also a banking establishment, carrying on business under the name of the Agra Bank. The church is a handsome building, capable of containing about a thousand persons. There are two places of worship for Romanists, and

Daulat, "empire." There is some uncertainty as to what prime minister hes buried here. Jacquement says that there is no inscription on the sarcophagus; but adds, that it was built by Arjumand Banco, the favourite consort of Shahjehan, to receive the remains of her father Asaf Jah, or Asaf Khan. "Stegman's states the manuscleum to be that of Khwaja Acceas (correctly Ghenas"), the father of Asaf Jah, and grandfather of Arjumand Banco. Of these conflicting authorities, that of Jacquement is probably to be preferred, as his guide was a gentleman (Doctor Duncan) reputed to be well versed in Persian literature, and in the history of India. On the character of the building, opinions differ widely. Sleeman's states that it is "an exceedingly beautiful building," and Heber, ⁴ that "it is said to be very beautiful;" Jacquement, that it is in the most execrable taste; and the latter impression is that also of another author.⁶

¹ ii. 41. ² Elphinstone, Hist. of India, ii. 315.

^s ii. 41.

⁴ 1, 590,

⁵ Bacon, i1, 383, 883.

one for Baptists. Among the benevolent establishments of the place may be noticed the Orphan Institution, which originally supported 2,000 children, but now not above a tenth of that number. The Church Missionary Society has a branch here, but on a small scale. The Relief Society affords alms and medical aid to the indigent. The Kotwah, or office of the principal police establishment, is in the centre of the town.

Agra being the seat of the subordinate government of the Upper or North-West Provinces, has revenue and judicial establishments, corresponding with those at Calcutta, which control those branches of administration throughout the Lower Provinces. The local civil establishment for the district consists of the usual functionaries, European and native. The multary lines are outside the city wall, a mile and a half south of the fort, and about the same distance from the right bank of the Jumna. The lines, barracks, and officers' quarters are dry and well ventilated. This station is within the Meerut military division, and is usually occupied by a considerable body of European and native infantry and artillery.

The climate of Agra is considered healthy from November till the end of March; the air being dry, from the sandy nature. of the soil and cool and bracing during the night, though rather hot at midday. During the hot winds which prevail in April, May, and the early part of June, the chinate is distressing and prejudicial to the European constitution; producing apoplexy, dysentery, dyspepsia, fevers, acute and intermittent, and severe ophthalmia The rainy season, from the latter part of June to the middle of September, is still more unhealthy; yet even then the average amount of disease is rather below than in excess of that of the generality of stations in the North-West Provinces. The only decidedly unhealthy locality in Agra or its neighbourhood is the fort; and this, in consequence of its position on the bank of the Jumna, where a slimy deposit takes place at the end of the rains, which, aided by the high walls, dense mass of buildings, and deep stagnant ditch, becomes a fertile source of disease during the hot and rainy months. The markets are supplied with poultry, butchers' meat, or such vegetables as are in request by Europeans. Peas, greens, asparagus, cauhflower, French-beans, and artichokes, succeed well in the cold season.

AGR-AGU.

Much cotton is sent in boats down the Jumna to the lower provinces from Agra, the produce either of the district, or of the neighbouring one of Muttra, or of the adjacent territories of Bhurtpore or Dholpore, and Gwalior. Salt is a still more important article of commerce, as none is prepared in the Doab; and being principally brought from Rajpootana, it passes in large quantities through Agra.

In 1889 the population was officially estimated at 65,250,³ exclusive of those within the military cantonments, who were conjectured to amount to 10,000 more. The results of a census taken in 1846⁴ are not greatly dissimilar; 66,003 being the number of inhabitants assigned to the city, and 10,567 to the tantonments. Two years afterwards the accuracy of this census was tested in a few instances, and an increase of about six per cent. was observable. Such an increase was believed to be rendered probable by change of circumstances and the operation of natural causes.

Agra⁵ is N.W. from Calcutta 783 miles, N.W. from Allahabad 288, N.W. from Cawnpore 179, S.E. from Delhi, by Allyghur, 139. Elevation above the sea probably about 650 feet. Let. 27° 10', long.' 78° 5'.

AGRAHAUT, in the British district of Cuttack, presidency of Bengal, a town on the route from Cuttack to Ballasore, nine miles north of the former. Lat. 20° 34', long. 85° 59'.

AGROHA, in the British district of Hurriana, lieutenantgovernorship of the North-West Provinces, a town on the route from Hissar to Sirsuh, twelve miles north of the former. Lat. 29° 18′, long. 75° 44′.

AGUR,¹ in the territory of Gwalior, or possessions of Scindia's family, a large town on the route from Oojein to Kota, forty-one³ miles north-east of former, 101 south of latter. It is situate in an open plain on the north-east of an extensive and fine tank. It has a rampart³ of stone, and within it a well-built fort, and is the principal place of a pergunnah of the same name. In 1820 it had a population⁴ of about 30,000, and an armed force consisting of 1,200 swordsmen and spearsmen, 250 matchlockmen, and 200 cavalry. Elevation above the sea 1,598⁵ feet. Lat. 23° 41', long. 76° 2'.

AGUSTMOONDI, in the British district of Kumaon, lieutenant-governorship of the North-West Provinces, a village

⁸ Bengal and Agra Guide, 1841, vol. 1. pt. ill, 127.

⁴ Memoir of Statistics of North-Western Provinces, 100, 101,

⁵ Garden, Tables of Routes.

E.I.C. Ms. Doc.

B.I.C. Ms. Doc.

E.I.C. Ma. Doe.

 As. Res. vi. 65---Hunter, Nar. of Journey from Agra to Oojein.
 Malcolm, Index to Map of Malwa, 17.
 Malcolm, Central India, il. 476.

5 Id. il. 848.

E.I.C. Ms. Doc. E.I.C. Trigon. Surv. with Hindoo temple, on the route from Sireenuggur to the temple of Kedarnath, and twenty-five miles south of the latter. It is situate on the left bank of the Mundagnee, at an elevation of 2,561 feet above the sea. Lat. 80° 23', long. 79° 5'.

AHAR, in the British district of Boolundshuhur, lieute- EI.C. Ms. Doc. nant-governorship of the North-West Provinces, a town on the route from Boolundshuhur to Moradabad, twenty-two miles east of the former. Lat. 28° 27', long. 78° 18'.

AHEERWARREE, in the British district of Sholapoor, + 1 C. Me Doc. presidency of Bombay, a town on the route from Sholapoor to Beejapoor, eleven miles south of the former. Lat, 17° 30', long. 76º 1'.

AHEERWAS .--- See AIRWAS.

AHEREE.-A town in the native state of Berar, or territory B.I.C. Ms. Doc. of the rajah of Nagpore, distant south-east from Nagpore 130 miles. Lat. 19° 27', long. 80° 3'.

AHERWA,1 in the British district of Cawnpore, heutenant- 1 B.I.C. Ms. Doc. governorship of the North-West Provinces, a village on the route from the cantonment of Cawnpore to, Futtehpoor, and seven " miles south-east of the former. The road in this part " Garden, Tables of the Foute is good, the country level, and partially culti- of Houtes, 129. vated. Lat. 26° 23', long. 80° 28',

AHIRO .- See UHBOW!

AHLADGANJ, in the territory of Oude, a province | EIC. Ms. Doc. named from one of its towns. It is bounded on the northwest by the district Bainswars; on the north by Salon; on the east by Partabgah; on the south-east and south-west by the British district Allahabad. It lies between lat. 25° 36'-25° 58', long. 81° 8'-81° 47', is about twenty-five miles in length from south-east to north-west, and eighteen in breadth. It contains the following subdivisions ;---1, Ahladganj." Butter, Topo-2. Bihar.) 3. Manikpur. 4. Rampur. Ahladganj, the town graphy of Oudb, from which it is named, is situate two miles south-west of the route from Bands to Partabgarh, twenty-two miles south-West of the latter, 114³ east of the former. Lat. 25° 56', ³ Garden, Tables, of Routes, 79. kr g 81° 88'.

AHMADGANJ,' in the British district of Futtehpoor, 'ELC. Ms. Doc. ...utenant-governorship of the North-West Provinces, a village " the route from Allahabad to the town of Futtehpoor, and thurty-six2 miles south-east of the latter. The road in this "Garden, Tables, 29.

, **-**

part of the route is rather good, the country level, fertile, and cultivated. Lat. 25° 47', long. 81° 12'.

AHMEDABAD, a British collectorate within the jurisdiction of the presidency of Bombay: it is bounded on the north by the Guicowar's dominions; on the east by the British district of Kaira, and the territory and gulf of Cambay ; and on the south and west by Kattywar. It extends from lat. 21° 22' to lat. 23*80', and from long. 71° 26' to long. 72° 50'; and is 148 miles in length from north to south, and sixty-two miles in breadth. It contains seven talooks or subdivisions, with an area of 4,356 square miles, and a population of 650,223.1 The district is traversed from north to south by the river Sabur Muttee. The general appearance² of the country is almost that of a perfect level, the land appearing as if it had been abandoned by the sea at no very remote period, according to the reekoning of geologists. A tract running from the head of the sulf of Cambay to the Runn of Cutch is still subject to be covered with water. In the Gogo pergunnah, lat. 21° 40', there are some rocky hills; but from these, as far north as the town of Ahmednuggur, in Guserat, lat. 23° 31'. there is no hill larger than a sandhill, and no rock or stone to be met with, except on the verge of the two points taken. Beyond Ahmednuggur commences the hill country, whence was brought most of the stone employed in .M shomedan architecture, the fine remains of which still adorn the city and : neighbourhood of Ahmedabad. The surface of the country being thus level, there are no ghauts or passes. The roads even in the fine weather are heavy, as the soil is such as to fall into deep sand when much trodden over. The want of material is the great drawback to the construction of roads in this collectorate. In the rains they are impassable for wheeled carriages; in many places they form the drains of the country. and in wet weather, should an inquiry be made as to the locality of the cart-road, a small river or lake would probably be pointed out. The climate during the hot season is dreadfully sultry.8

* Trans. Med and Phys. Soc Calcutta, I. 38 — Gibson, Sketch of Province of Guzerst. * Nev Consultations, ut supra.

The state of the collectorate,⁴ as regards the circumstances of the people, is represented to be very superior to the general condition of the inhabitants of the Deccan. The villages for the most part consist of substantial houses of brick and tiles.

¹ Census of 1861.

² Bombay Revenue Cons. 8 April, 1846. AHMEDABAD.

with only a small proportion of huts. In some of the larger villages there are houses with upper stories, and the appearance of the inhabitants indicates them to be in possession of every ordinary comfort. They are generally well clothed, not excepting even the lower classes. Their food is grain of various qualities, from rice to bairee, according to their means. A disposition to apply native energy and capital to the development of the resources of this district has recently manifested itself among the population of one of its towns. It being suggested that greater facility of communication between the town of Dhollera and the port of the same name would conduce to the prosperity of those places, a company of native speculators underwook to effect the object by means of a framway 5 The distance to be traversed is four miles. Sanguine 5 Bombay Public expectations are entertained that the scheme will prove highly 1850. profitable to its projectors; and if this be the result, the investment of native capital in works of public utility may be looked for in other quarters of the presidency.

The revision⁶ of the government land assessment is in pro- 6 Bombay Rev. gress, but this collectorate is not yet in a condition for the strict Disp. 2 Aug 1948. enforcement of a revenue system adapted to more settled districts. The country is inhabited by a race only recently reclaimed from lawless habit, who are yet to be confirmed in a course of peaceful industry, to which, however, it is stated, they are gradually becoming more devoted. At present the chief object sought is to induce permanency and regularity of cultivation by light rates of assessment, the utmost simplicity of system, and a total abstinence from all vexatious interference with existing immunities.

In 1846 an English school was established in this collectorate, which. in 1851, contained ninety-nine pupils. The number of government vernacular schools, with the number of pupils attached to them, stood as follows, at the close of the two years 1850 and 1851 ?- 1850-Schools, 8; pupils, 644. 7 Educational 1851-Schools, 9; pupils, 655.

AHMEDABAD,¹ in the presidency of Bombay, the principal Tod, Travels in place in the British collectorate of the same name, is situate on Western India, the east or left bank of the river Saburmuttee. An English "Forbes, Oriental observer says :2 " From being formerly one of the largest capitals in the East, it is now only five miles and three-quarters in Beebreibung von

Disp 11 Sept.

Report.

1 BIC Ms 'Doc. 237. Mem. is 192. Tieffenthaler. Hindustan, i. 269.

AIIMEDABAD.

circumference, surrounded by s high wall, with irregular towers every fifty yards, in the usual style of Indian fortifications: there are twelve principal gates, and several smaller sallyports." At the commencement of the seventeenth century, a ³ Ferishia, Iv. 14. very florid description of its glories was given by a native⁸ writer. "The houses of Ahmedabad are in general built of brick and mortar, and the roofs tiled. There are 300 different mohullas (wards), each mohulla having a wall surrounding it. The principal streets are sufficiently wide to admit of ten carriages abreast. It is hardly necessary to add that this is, on the whole, the handsomest city in Hindoostan. and perhaps in the world." . Its condition in 1780 is thus de-4 Duff. il. 405. scribed by a judicious military historian⁴ of our own country : "The walls of Ahmedabad are of immense extent, and, for so vast a city, were remarkably strong. Though this ancient capital was considered in a comparatively deserted condition, even at this period, it was supposed to contain upwards of 100,000 inhabitants." Its present decayed state, however, affords indications of its former grandeur, when the mosques and palaces were numerous and magnificent, the streets regular and spacious, and many squeducts, fountains, and seraes, or public lodging-houses, conduced to the convenience and comfort of the inhabitants and visitors. The noblest architectural relie is the Jumma Musjed, or great mosque, built by Ahmed Shah ⁶ Forbes, ut supra, of Guzerat, the founder of the city. The mosque "stands" in H. 196. the middle of the city, adorned by two lofty minarets, elegantly proportioned and richly decorated; each minaret contains a circular flight of steps, leading to a gallery near the summit." "The domes" of the Jumma Musica are supported by lofty • 10 TH columns, regularly disposed, but too much crowded : the concave of these cupolas is richly ornamented with mosaic and fretwork. The portal corresponds with the rest of this stupendous fabric, and the pavement is of the finest marble. This mosque occupies the western side of a large square, in the centre of which is a marble basin and fountain for ablutions called the Wazzoo, preparatory to the namauz or prayer. Such reservoirs and fountains are made near most of the mosques, for the convenience of the congregation. The other sides of this spacious area are rendered useful and ornamented by a surrounding corridore of elegant columns, supporting a

AHMEDÁBAD.

roof of light domes, forming a cloister round three parts of the square. Its interior walls and cornices are ornamented with sentences from the Koran, emblazoned in a beautiful manner. An uncommon degree of solemnity characterizes Grandeur and simplicity unite, and fill this Jumma Musjed. the mind with reverential awe" Near this superb structure is the mausoleum of the founder and his sons, and adjoining is the cemetery of the less eminent members of his family. Another noble structure is the mosque of Sujaat Khaun, which, " though less magnificent," is more elegant than Sultan " Forber, ut supra, Ahmed's. The columns and arches are finely proportioned, and the vuole structure of the purest white marble." Next worth notice "is the ivory mosque," which, though built of "14.16. white maible, has obtained that distinction from being curiously lined with ivory, and inlaid with a profusion of gems, to imitate natural flowers, bordered by a silver foliage on mother-of-pearl." Near the city wall is a beautiful tank, or small lake, called Kokarea, a mile in circumference, lined with hewn stone, and a fight of steps all round. There are four entrances, through . gateways, adorned with cupolas supported on pillars. In the middle of the lake is an island, in which are a summer palace and small pleasure-ground: Access to this retreat was gained by a bridge of forty-eight arches, now dulapidated. Two miles fromthe city, on the banks of the Saburnuttee, is the Shahbagh, or royal garden, a summer palace, built by Shahjehan, when he governed Guzerat as viceroy of his father Jehangir. It is an extensive structure, of complicated plan; and though now little more than a collection of ruins, plainly appears to have been constructed with great cost, and in an elegant taste. The gardens everywhere had abundance of the finest water, from fountains and aqueducts supplied by the Saburmuttee; and though they are much defaced, they still contain a great number of fine shrubs and trees, of great age and size.

Ahmedabad was formerly relebrated for its commerce and manufactures in cloths of silver, fine silk and cotton fabrics, articles of gold, silver, steel, enamel, mother-of-pearl, lacquered ware, and fine wood-work. Excellent paper was also made here, and there were many artists in portrait-painting and miniatures. The trade in indigo, cotton, and opium was very great. But all this prosperity was swept away by the rapacity

ı**i. 198.**

AHMEDABAD.

of the Mahrattas; and the competition of British goods, so much lower in price than those of India, must effectually prevent the revival of the manufacturing industry of this place.

⁹ Ferishta, 1v. 14.

¹ Elphinstone, Hist of India, B. 237, 238.

⁹ Duff, Hist of Mahrattas, ii. 66.

The city was founded⁹ in the year 1412, by Ahmed Shab, of Guzerat, on the site of the more ancient city of Yessavul. In 1572 it was, with the rest of Guzerat,¹ subjugated by Akbar. The decay of the realm of Delhi, and the rise of the Mahrattas, led to further changes. As early as 1737 the authority of the court of Delhi in Guzerat was no more than nominal,² and various leaders, Mussulman and Mahrattas, contended for the possession of Ahmedabad. In the year last named, it fell into the hands of two of these combatants, who, though of different creeds, had united their army for the promotion of their personal interests, and now exercised an equal share of authority, and divided the revenues between them. The Mahratta chief (Dammajee Guicowar) having subsequently been imprisoned by the Peishwa, the agent of his Mogul partner took advantage of his absence, to usurp the whole power of the city, permitting Dammajee's collector to realize his master's pecuniary claims Dammajee, on obtaining his liberty, united his forces with those of Ragonath Rao (a name well known in the history of that period), who was engaged in an expedition for establishing the Peishwa's claims in Guzerat; and the combined armies gained possession of Ahmedabad in 1755. In 1780 it was stormed and captured by a British force under General Goddard. The British, however, did not then retain it. The place returned to the Mahrattas, with whom it remained until 1818, when, on the overthrow of the Peishwa, it reverted to the British government.

On its present condition there is little to remark. ... The city walls,³ which have been already noticed, were thoroughly repaired in 1834, at a cost of 250,000 rupees. An ample supply of water is raised from the river, and distributed throughout the city by means of pipes.⁴ The population is said to amount to 130,000 inhabitants.⁵

One of the government English schools has been established in this town, which was opened on the 1st January, 1846, under a native instructor, who obtained high distinction at the examination of the Elphinstone Institution in 1845. The inhabitants of Ahmedabad had particularly distinguished themselves by

³ Rombay Rev. Disp 30 April, 18-4.

 ⁴ Public Disp.
 ⁵ Nov. 1852
 ⁵ Friend of India Journal, Sept.
 1852, p 615. their exertions to erect a schoolhouse; and having raised a sum of 4,397 rupees, which, with the addition of a small grant from the Board of Education, was sufficient for the purpose, the building was completed, under the superintendence of the government engineer. There are also two of the government vernacular schools in this town; and a school for the sons of the native officers and men of the Guzerat irregular horse. In 1848 a new church⁶ was constructed, at an expense of about ⁶ Bombay Eccles. 12,000 rupees. Ahmedabad is distant from Bombay, N., 290 1848. miles; from Poona, N.W., 320; from Delfi, S.W., 490; from Calcutta, W., 1,020 Lat. 23°, long. 72° 36

AHMED KHAN, in the British district of Kurrachee, in E.I.C Ms. Doc. the province of Sinde, presidency of Bombay, a town on the route from Kurrachee to Schwan, seventy miles north-east of the former. Lat. 25° 26', long. 67° 54'.

AHMEDNUGGUR - A British collectorate within the jurisdiction of the presidency of Bombay. Including the subcollectorate of Nassick, it is bounded on the north by Candeish, on the east by the Nizam's dominions, on the south-east by Sholapoor, on the south and south-west by Poona, and on the west by Tannah and by some of the petty states tributary to the Guicowar. It extends from lat. 18° 16' to 20° 30', and from long 73° 29' to 75° 37', and is 179 miles in length from north-west to south-east, and 100 miles in breadth ; it contains "Parliamentar Return, April, an area of 9,931 square miles,1 and has a population of 995,585.2 1851 The principal geographical feature of this tract is the chain of Feb 1851. ghauts which runs along a considerable portion of its western of boundary, throwing out numerous spure or ridges from its e.stern side. Between the ridges are table-lands of greater or less extent, descending in vast terraces³ of, various degrees of ³ Sykes, Geology elevation above the sea. Those terraces have a general and gradual inclination towards the south-east, indicated by the courses of the rivers, which take that direction The Godavery. which, after a course extending nearly across the peninsula, · discharges a vast volume of water into the Bay of Bengal, rises on the eastern declivity of the Western Ghauts, about lat. 19° 58', long. 73° 30', and flows in a south-easterly direction for about 100 miles, near to the town of Phooltamba, from whence, still continuing in the same direction, it forms the boundary for about ninety miles between the British and the Nızam's

¢

¹ Parliamentary ⁹ Bombay Census,

of Deccan.

AHMEDNUGGUR.

dominions. Numerous feeders of the river Krishna traverse the south-eastern part of the collectorate.

The revenue survey,⁴ undertaken with a view to the more correct assessment of the land, is advancing in this collectorate. The whole of the sub-collectorate has been assessed, and the survey introduced in some portions of the principal division.

The collectorate is intersected by the Bombay and Agrs road, which enters the Ahmednuggur district at the Tull Ghaut, and quits it at the Chandore Ghaut. There is also a road connecting Poona, vid Sereor, with the town of Ahmednuggur, and continued thence for some distance towards Malligaum; another between Poona and Marrayengaum, which is to be carried on to Nassick. There are, besides various cross-roads, connecting different towns throughout the collectorate.

With a view to the production of wool of superior character sheep-farms were established by the government in 1835, in the neighbourhood of Ahmednuggur; but after the lapse o eleven years, during which period the experiment had been in progress, it became obvious that it was attended with little Bombey Revenue advantage, and the farms were ordered to be abolished.⁵

> Except in the town of Yeols, celebrated for its silk fabrics of which it exports annually to the value of about 50,000, rupees,⁶ the only manufacture consists of the coarse cloths is the country. The government schools throughout the collectorate consist of one English school, established at Ahmeer nuggur in 1845, which in 1851 contained fifty-two pupils; an "thirty" vernacular schools, viz., twenty-eight Mahratta and tw Hindostanee schools, containing 7,727 pupils.

AHMEDNUGGUR.—The principal town of the Briticollectorate of the same name, presidency of Bombay. T town, or petta, is surrounded by a wall of no great height,¹ a within it by an immense prickly-pear hedge, about twenty fi high. "No human being can pass it without cutting it dow and this is a matter of the utmost difficulty, as it presents every side the strongest and most pointed thorns imaginal Being full of sap, fire will not act upon it, and the assailar while employed in clearing it, would be exposed to the ener matchlocks from behind, so that it is stronger than any abb or other barrier that can be conceived."² The fort is ab

Disp. 18 Feb. 1846, 1 July.

4 Bombay Rev.

Bombay Revenue Disp 30 May, 1849.

⁶ Bombay Revenue Cons. 18 Aug. 1847.

 7 Educational Report, 1851-52,
 p. 77.

¹ Fitzclarence, Journal of a Route, 241.

* Id. 1b.

18

1,000 yards from the town, and is built entirely of stone it is of an oval ground-plan, about a mile in circumference, with a vast number of large round towers. Scindia, the Mahratta chief, during his occupation of the place, added, several works constructed of brick and mortar; but they are not considered to add to the strength of the defences. The whole area of the fort is vaulted underneath, so as to give ample room for stores. The entrance is through an arched gateway, very strong, and so provided with internal defences, that assailants, after having forced the gate, would find themselves in a narrow inclosure, completely commanded by the fire from the surrounding walls. The ditch is very deep and broad, and when filled with water, gave rise to malaria very fatal to the garrison; but having been drained, the place has become much more salubrious. The town contains an English church. In 1849 a commodious dhurmsalah,8 or place for the Bombay Jud. accommodation of travellers of all persuasions, capable of containing 250 persons, was erected by funds raised from the subscriptions of the native and European inhabitants. A good supply of water is obtained by means of aqueducts.4 . An * Public Disp. English school and three vernacular seminaries have been established in the town by the government.

Ahmednuggur was founded in 1494 by Ahmud Nizam Shah, originally an officer of the Bahmani state, who on the breaking up of that government, assumed the title and authority of a sovereign, and fixed his capital at this place, named after its founder. It was built on the site of a more ancient town, called Bingar. Ahmud Nizam Shah deed in 1508, and was succeeded by his son Boorhan Nizam Shah. In his reign the state attained high prosperity, until he met with a great defeat^{6 6} 1d. in 281 in 1546, from Ibrahim Adul Shah, king of Beejapoor. Boorhan Nizam Shah died in 1553, and was succeeded by his son Husam Nizam Shah. This prince in 1562 also suffered a very severe defeat from the king of Beejapoer,' and lost several 7 id ni 248. hundred elephants and 660 pieces of campan; amongst them Mahamas, 119. was the great gun now at Beejapoor, and considered to be one of the largest pieces of brass ordnance in the world. This king of Ahmednuggur was subsequently confederated with the kings of Beejapoor, Guikouda, and Beedur, against Rajah Ram of Bijayanagar, who, in 1564, was defeated,⁸ made prisoner, ⁶ Periatus, M. 246,

Disp. 16 Oct. 1850.

27 Nov. 1844.

Ferishta, iil. 201.

AHMEDNUGGUR.

and put to death in cold blood at Talikot, in the present British district of Belgaum. The total number of men engaged on both sides in this battle must, according to Ferishta, have exceeded a million; but though that historian may not generally have been addicted to exaggeration, it is impossible to receive such statements as conformable to fact. Husain Nizam Shah died in 1565, and was succeeded by his son Murtaza Nizam Shah, nicknined Divana, or the Insane, from the extravagance of his conduct. He was in 1588 cruelly murdered by his son Miran Husain Nizam Shah, who having reigned ten months was deposed and put to death. He was succeeded by his nephew Ismail Nizam Shah, who, after a reign of two years, was deposed by his own father, who succeeded by the title of Burhan Nizam Shah II. To this prince, who died in 1594, succeeded his son Ibrahim Nizam Shah, who, after a reign of four months, was killed in battle against the king of Beejapoor,⁹ and Ahmud, a reputed relative, was raised to the throne, but as it was soon after ascertained that he was not a lineal descendant, he was expelled the city,¹ and Bahadur Shah, the infant son of Ibrahim Nizam Shah, was placed on the throne under the influence of his great-aunt Chand Bibi2 (widow of Ally Adil Shah, king of Beejapoor, and sister of Murtaza Nizam Shah, of Ahmednuggur), a woman of heroic spirit, who, when the city was besieged by Murad, the son of Akhar, in person defended the breach which had been made in the rampart, and giving the assailants a sanguinary repulse, compelled them to raise the siege. These events took place in 1595. In 1599, Prince Daniel Mirza, son of Akbar, at the head of that monarch's forces, besieged the city of Ahmednuggur, and after Chand Bibi had been murdered in a sedition, stormed the place,³ massacred most within it, and made prisoner the infant king, who was confined in the fort of Though the capital was thus taken, nominal kings Gwahor. of Ahmednaggur continued to hold feeble and precarious sway until 1636, when Shabjehan totally and finally uprooted the monarchy.⁴ In 1759⁵ the city was, for a sum of money, betraved to the Peishwa by the commandant holding it for the government of Delhi. In 1797 it was ceded by the Peishwa to the Mahratta chief Dowlut Row Scindia.4 In 1803 it was invested by a British force under General Wellesley,7 and surrendered after a feeble resistance of two days. It was,

9 Ferishta, hi. 291.

¹ Elphinstone, Hist. of India, il. 263. Ferishta, ili, 804. ² Id. ili. 809.

² Id. iii. 812.

Elphinstone,
 Hist. of India, ik
 364
 Duff, Hist. of
 Mahrattas, ii. 122.

⁶ Id fil. 147. ⁷ Thornton, Hist. of British Empire in India, ili 305, 306.

.

AHMEDNUGGUR.

however, shortly after given up to the Peishwa, but the fort was again occupied by the British in 1817, by virtue of the treaty of Poona⁸ On the fall of the Peishwa, Ahmednuggur ⁸ Treaties with became the seat of the local government of the collectorate of Ixvilia the same name: The city of Ahmednuggur in 1819 was reputed to have a population of above 20,000 persons.⁹ and its ⁹ Elphinstone, prosperity has been rapidly progressive since it has been under Countries con-British rule. Distant from Bombay, E, 122 miles; from Poona, quered from Peishwa, 149. N.E., 71; Mhow, S.W., 250; Hyderabad, NW., 280; Nagpore, SW., 325; Calcutta, by Nagpore, S.W., 930; Delhi, by Lat. 19° 6', long. 74° 46'. Mhow, 680

AHMEDNUGGUR, 1 in the British district of Allyghur, 1 E.I.C. M. Doc. lieutenant-governorship of the North-West Provinces, a town on the route from Coel to Furruckabad, thirty-three miles south-east of the former; it has a population amounting to statistics 6,740² Lat. 27° 44', long. 78° 38'.

AHMEDNUGGUR,-A Bajpoot district of the Myhee Caunta, in the province of Guzerat, politically connected with the presidency of Bombay. In the year 1790,1 the then ruler Political Disp to of Edur severed this tract of territory from the remainder of 1846. his dominions, and bestowed it as a separate principality upon his second son Sugram Sing. The revenue of the petty state, including that of the feudal chieftains, was estimated in 1847? ² Foreign Disp. at 7,000% per annum, of which the rajah's share amounted to 1848. 5.0007.

The British connection with this state commenced in the arrangement made with the Baroda government in 1820, under which the Guicowar stipulated to withdraw his troops from the Myhee Caunta, and the British government engaged to collect³ ³ Political Disp to the Guicowar's dues free, of expense to that prince. The 15 June, 1836. amount of tribute from Ahmeduuggur is 8951. per annun.

In 1835, the death of the raish gave rise to a case of suttee, performed at midnight, in defiance of the representations of the political commission; the British troops were fired upon, and their European officer, Lieutenant Lewis, wounded. The rite⁴ of suttee has been since formally abolished in the Myhee ⁴Political Disp. to Caunta.

The rajah of Joudpore dying in the year 1841 without male issue, led to numerous intrigues in regard to the succession, which finally terminated in the election of Takht Sing, the R

Report on

North-West Provinces, p. 64.

Bombay, 21 Jan,

from India, 6 Sept.

Bombay, dated

Bombay, dated 18 Oct. 1887,

rajah of Ahmednuggur, to the throne of Marwar or Joudpore. His possessions in the Myhee Caunta were thereupon claimed by the ruler of Edur, the representative of the senior branch of the family, both as the feudal superior, and as the nearest collateral heir. The validity of the claim was recognised by the British government, and the possessions of Ahmednuggur are now merged in the state of Edur.⁵

⁵ Political Disp. to Bombav, dated 16 August, 1848.

¹ Trans Med. and Phys. Society of Bombay, i 51— Gibson, Sketch of Province of Guzerat.

AHMEDNUGGUR.—The principal town of the district of the same name, in the Myhee Caunta division of Guzerat, presidency of Bombay.¹ It is situated on the banks of the stream named the Haut Muttee, in an extensive plain, and surrounded by the remains of a fine old stone wall. There is a fort within the area, but it has been allowed to fall to ruin. Population 9,000°, Distant north from Baroya ninety-one miles. Lat. 23° 34', long. 73° 1'.

AHMEDPOOR - A town in the Sinde Sagur Dooab division of the Punjab, situated on the right bank of the Chenaub, thirty-seven miles north-east of Moolan! Lat. 30° 34', long. 71° 48'.

1 E.I.C. Ms. Doc.

AHMEDPOOR. 1-A town in the native state of Bhawulpoor. It is sometimes called Barra, or "the great," to dutinguish it from Ahmedpoor Chuta, or "the little," in the same country. There is a large and lofty notique, with four tall minarets; but the private houses are in general meanly built of mud.

Ahmedpoor has manufactures of matchlocks, gunpowder, cotton, and silk. The population is estimated by Hough² at 30,000. Lat. 29^o 10', long. 71^o 21'.

AHMEDPOOR CHUTA, or "THE LITTLE."—A town in the native state of Bhawulpoor. Before the annexation of Subzulcote to the Bhawulpoor territory in 1843, Ahmedpoor was the frontier town toward Sinde. Distant south-west from Bhawulpoor 129 miles. Lat. 25° 16′, long. 70° 13′.

AHMOOD, in the British district of Broach, presidency of Bombay, a town twenty-one miles north of Broach, and thirty miles south-west of Baroda. Lat. 21° 59', long. 72° 53'.

AHMUDGURH.—A town with a fort in the British district of Blooundshuhur, heutenant-governorship of the North West Provinces, sixty miles south-cast of Delhi. Lat. 25° 14' long. 78° 11'.

^S Narr. of Exp.

12.

Into Affghanistan,

E I.C. Ms. Doc.

E.I.C. Ms. Doc.

E.I.C. Ms. Doc.

AHOO, or AHU. A small river of Malwa, rising about 1 E.L.C. Ma. Doe. lat. 24° 5', long. 76° 1'. It holds a sinuous course, but generally in a northerly direction; and forming a junction with the small river Amjar, at a short distance below the confluence, falls² Tod, Annals of into the Kali Sindh, on the left side, at Gagroun, in lat. 24° 36', Rajasthan, 11 756. long. 76° 19'. The Ahoo is crossed³ by means of a ford, on the ³ Garden, Tables route from Neemuch to Saugor, at Bulwara.

AHBORAH .-- The principal place of the pergunnah of the B.I.C. Ma. Doc. same name, in the British district of Mirzapore, a town twelve miles south-east of Chunar, twenty south of Benares. Lat. 25° 2', long. 83°.

AHTOOR, in the British district of Salem, presidency of E.I.C. Ms. Doc. Madras, a town on the route from Salem to Cudialore, thirty miles east of the former. Lat. 11° 36', long. 78° 89'.

AIKOTA,1# in the territory of the native state of Cochin, 1 B.I.C. M.S. Doc. a town at the northern extremity of the island of Vaipu, or Vipeen, bounded for the most part by the Backwater, as the British denominate the extensive shallow lake or estuary formed by numerous streams flowing from the Western Ghauts. It is described by Bartolomeo² as "a fortified town, with a "voyage to the very ancient harbour, where, according to tradition, St. East Indies (translation), 187. Thomas ouce landed." In the latter part of the eighteenth century it was held by the Dutch.³ On occasion of the war, ³ withe, it. 33, 43. in 1790, between Tippoo Sultan and the British, this place was garrisoned by the forces of the East-India Company. Distance from Cochin, north, fifteen miles ; from Bangalore, south-west, 220. Lat. 10° 10', long. 76° 15'.

AIRWAS,¹ or AHEEBWAS, in the territory of Indore, or 'B.I.C. Ms. Dec. possessions of Holkar's family, a decayed town with runnous fort in Malwa, on the southern frontier, towards the Dhar territory, held³ by a petty Guond rajah. It is situate in a Malcolm, Central rugged tract, amidst deep and warcely penetrable jungle and India, 1.445. forest; and from this circumstance, as well as from the expectation of succour from the fellow-feeling of the rajab, it Was sought as the last lurking-places of Cheetoo, the noto- " Prinsep, Trens. rious Pindaree chief, after he had been-hunted from his Malcolm, Central other places of concealment by the indefatigable pursuit of Indua, 1, 444, 447. the British in 1816; and here "he met" a most appropriate of British Empire

E 2

of Routes, 290. ,

Bast Indies

in India, jv. 579,

¹ Gazetteer, H. 18.

^{*} Tiacotay of Trigonometrical Survey ; Jacotta of Hamilton."

end, being slain in the jungles by a tiger." Airwas is distant north of Bombay 350 miles. Lat. 22° 31', long. 76° 31'.

AJEE, a river in Kattywar, rising in lat. 22° 10', long. 70° 52', and flowing in a north-westerly direction, falls into the Gulf of Cutch: the total length of its course is about sixty miles.

I E I.C. Ms Doc.

² Garden, Tables of Routes, 32. AJEETMALL,¹ in the British district of Etawa, lieutenantgovernorship of the North-West Provinces, a town on the route from Calpee to the cantonment of Etawa, and twentyfive miles² south-east of the latter. Supplies and water are abundant. The road in this part of the route is heavy and bad; the country level, and rather well cultivated. Lat. 26° 33', long. 79° 23'.

¹ E.I.C. Ms. Dos.

Jour. As. Sos. *
 Beng. 1843, p. 740
 — Humfrey on
 Coal field of
 Damoodah Valley.
 Id. 755.
 As. Res. xiv.

402 - Wilford, on Ancient Geogr. of India. ¹ E.I C. Ms. Doc.

² Jacquemont, Voyages, vi 380. Irvino, General and Medical Topography of Ajmero, 45. ³ Heber, Narr. of Journey, ii. 31. AJL^{1*} or HADJEE — A river rising in the British district Ramgurh, about lat. 24° 32′, long. 86° 10′. It takes a course south-east for twenty-five miles through that district, and for six miles through Mongheer, and subsequently passes into the British district Beerbhoom, through which it continues in a southerly direction for sixty miles, when it takes a course east, which it continues to hold along the southern boundary for minety miles, until it falls into the Bhagruttee, on the right side, at Cutwa, in lat 23° 39′, long. 88° 9′. The upper part of its course hes through a tract rich in coal and iron.² It is mavigable⁸ for about ten weeks during the periodical rains of autumn; and advantage is taken of that favourable time to send down coal and iron to Calcutta. According to popular notion, " whatever⁴ man bathes in its waters thereby becomes unconquerable."

AJMERE.¹⁷—The principal place of the British district of the same name, a city of great subiquity and celebrity. It is situate in a valley, or rather boom, which, though rocky, is very picturesque² and beautiful, and surrounded by hills. On the base and lower³ slope of one of the hills the town is built. It is surrounded by a wall of stone. There are five lofty and strong gateways in a beautiful style of architecture, all on the north and west sides. The town contains several mosques and temples, built in a massive style of architecture.

· Aji of Tassin ; Adji of the generality of British writers.

+ Spelt variously by European writers - Ajmer, Ajmere, Ajamer, Ajimer, Ajimere, Ajimir, and Azemere.

The houses of the wealthy are very spacious and well built, and some of the streets are wide and handsome;⁴ but the ⁴ Irvine, Topogenerality are narrow and greatly deficient in cleanliness, 96, 97. though in this respect the place has the advantage over the towns of native states; and on the whole the habitations of the poorer classes are more commodious than ordinary. The mountain, rising over the town on the north-east, to the height of about 1,000³ feet above the bottom of the valley, s Jacquemont, vi. and in most parts inaccessible, is surmounted by the fort of 391. Irvine, 59. Taragurh; the lofty thick battlement of which runs along Heber, Narrat. the brow of the rock, and encircles the table-land on the sum- of Journ ii 31. mit. The inclosed space is of irregular outline, * much longer 7 7 Irvine, 59. than broad, and having a long very narrow salient angle to the south. The circumference, of the walls is two miles. The fort is approached by inclined planes of great length, at a considerable angle, roughly paved and parapetted, by which, when formerly in repair, guns and horses could be taken up. This ascent is well covered by the fort itself, and also by outworks and the hill to the west. The fort contains one large and one smaller tank, and commands another outside. During the time when the fort was held as a military post, the tank-water was preserved for emergencies, and all the usual supply for the garrison was brought by 'bhesties' (water-carriers) from below, up the long and foilsome ascent." For some years after Taragurh came into the possession of the East-India Company, it was held by a small body of their troops, but those have been withdrawn.

The fort was dismantled⁸* by order of Lord William Ben- . Jacquemont, tinck, but it is still a place of some strength, and capable of I sol. repair. Within the inclosure of the fort is a shrine of Kwa- 60 jah Moyen-ud-deen, a reputed Mussulman saint,9 the view 9 Irvine, 60. from which is very extensive. Another shrine of Kwaiah is situate at the foot of the hill, and within the limits of the town of Ajmere. It, is formed of an assemblage of plain white marble buildings and paved courts, but there is nothing imposing in its appearance. Crowds of votaries of the Kwajah occupy the avenues and environs of the buildings, and are

graphy of Aimere.

151.

^{*} The dismanthug of the fort and withdrawal of the guard appear to be distasteful to the natives, who, according to Boileau, proverbially say, personal Narr. with reference to these acts, "the nose of India is cut off."

1 Jacquemont, vi. 890.

Irvine, 62. ⁸ Garden, Tables of Routes, 3. 4 Irvine, 61.

maintained by some small grants of land, and by the alms of The body of the Kwajah lies in an unadorned1 pilgrims. tomb of white marble. No visitors are admitted unless they have previously laid aside their shoes or boots; and as Europeans generally decline that mark of deference, few of them have of late years entered the precinct. Among the pilgrims to the shrine are not a few Hindoos; Mussulmans, of course, are numerous; and among these, one of the most remarkable ² Feriahia, ii. 208. was the emperor² Akbar, who journeyed on foot from Agra,* a distance of upwards of 200 miles." " The worship," says a recent observer.4 " seems a melee of Hindoo and Islamite rites ; a great annual fair is held in October in the saint's honour, and a smaller one later in the season. Some attempt .at show is kept up; and people flock to the fair from all quarters. Miracles are openly pretended; the most absurd impositions are practised, especially in the great tent erected for the occasion, in which a little rolling about and foaming at the mouth pass for the inspiration of the saint's spirit. Offerings are also tied in turbans or kummerbunds, and suspended to the trees by parties chiefly Hindoos, the other ends of the cloths being retained by the votaries who sleep under the trees; and it is a general belief, that on whatever account the offering is made, the wish will be granted. In many

History of Higdostan during the Reignsof Jehangir, Shah Jehan, and Aurungzebe, pp. i. ii,

* According to Gladwin,1 "When the Emperor Akber entered the twenty-minth year of his age, being very subappy at not having a son, he went to the village of Sikry, about Sen cose distance from Agra, to pay a visit to Sheikh Sileem, a celebrated derveish, and in his presence made a vow that if Heaven granted him that blessing, he would perform a pilgrimage on foot from Agra to the shrine of Khoyeh Moyeneddeen Chemity, in the city of Ajmeer. The derveish assured him that Heaven had hetched to his prayers, and would bestow on him three sons. Ackber rejoiced exceedingly at these tidings, and promined that his first-bors should be committed to the care of Sheikh Sileem ; and accordingly, when one of his begums was far advanced in her preguancy, he sent her to the house of the Sheikh, at Sikry, where, on Wednesday, the 17 of Reby ul Awwel, A H. 977, or 29th August, 1569, she was delivered of a prince, whom Akber named Sultan Sileem, and who was afterwards the emperor Jehangir. On this happy occasion public rejoicings were made throughout the empire. Akber bestowed magnificent presents upon his courtiers ; distributed considerable sums in charity, and ordered all prisoners to be set at liberty. About five months after the birth of the prince, Akper prepared for fulfilling his vow." The Padshah took seventeen days to perform the journey.

instances these wishes are very trifling, and the khadims easily manage to ascertain the object desired from some of the parties, and then contrive to slip, unseen, the article wished for into the cloth suspended to the tree, during the sleep of the party, who, on awaking, in foolish astonishment, soon spreads abroad the new miracle. All the numerous offerings of other parties are removed, their wishes not being obtained on account of their sins." The history of the saint, whose devotion has consecrated this spot, as given by the khadims, is somewhat remarkable, and it will account for the union of Hindoos with Mussulmans in venerating his memory. He was a faquir, who took up his abode under some trees situate where the durgah now is, and near to the site of an ancient shrine, sacred to Mahadeva, the "lingum" of which was hidden by leaves and rubbish. It was the practice of the saint daily to hang up his small, "mussuq" of water on the branch of a tree overhanging the languar, dud on which water constantly dropped. These refreshing, droppings, combined with the sanctity of the holy man, were so pleasing to the owner of the shrine, that at length Mahadeva spoke out of the stone in approbation of the virtue of the saint.

• On a principal spur of Taragurh is another durgah, over the body of a claimant, for sanctity of less importance, but to whom, as to the greater saut, Hindoos and Mahometans unite in rendering honour. · · . .

Taragurh has been considered a suitable site for a sanatarium; but the temperature is subject to considerable variation; moreover, the surface is unequal, and retains much moisture, producing abundant vegetation during the periodical rains; and hence result noxious missinatic exhalations.

The drainage-water from the lead-mines" worked here is Bolleau, Narr. discharged into a large tank "through a block of white 150. marble, fashioned into the shape of a Nagor bull's head, which ⁵ is accepted by the Hindoo citizens as a veritable cow's mouth. On the west side of this digee (tank), and extending along its whole length, a range of buildings' has been erected, the lower story of which is laid open to the public as a dhurmsala for the accommodatio 1 of 1 oor travellers, while the upper portion is reserved for the accommodation of private individuals. The east side of the tank is inclosed in a similar manner by a 55

AJMERE,

handsome structure, the lower part of which is occupied by shops forming one side of the new street leading to the city gate, and the upper story contains a separate set of rooms overhanging the gateway that gives access to the tank. Opposite to the line of shops is a similar row on the other side of the street, forming a handsome bazaar; a little beyond which is a mundee or open square, for the unloading and temporary deposit of bulky articles of merchandise. The north and south ends of the digee are yet uninclosed, but a row of buildings is designed to cover the south side; and the north end being nearest the city, is purposely left open, and is provided with means of access for the townspeople who crowd its banks, particularly in the neighbourhood of the Gao-mookh, or cow's mouth, and seem fully to appreciate the boon conferred on them, as they were formerly very ill supplied with water. A considerable addition has been made to the town wall, for the purpose of including all these new buildings within the ramparts."

This appears to have been a very necessary precaution. The house of the superintendent, outside this defence, has been plundered in a night attack; and the residence of the political agent is only saved from similar attacks by the presence of a military guard.

Beyond the city walls are the remains of an antique Jain temple, on the lower part of Taragurh.

South of the town is an extensive piece of artificial water, called the Ana-Sagar, formed by damming up some torrents by means of a bund 600 yards long by 100 yards broad. In the rainy season the circumference of the Ana-Sagar is upwards of six miles. Until within the last few years, unless the periodical rains were heavy, the lake was not invariably filled. In 1846, measures for increasing the supply were completed, by turning into the lake the stream from the Ajerpall hills; and no inconvenience has been subsequently experienced from the scarcity of water.⁶ The river Looni,⁷ the name implying " salt," has its origin in thus lake; its stream is not, however, salt at its egress. The bund, or dyke, was constructed by Ana Deva, sovereign of Ajmere, probably about⁸ the close of the eleventh century. Visola Deva, who reigned about a century earlier, excavated the Beesila Talao, another artificial lake,⁹

⁶ Dixon, Mhairwarra, 202. ⁷ Irvine, 47.

* Prinsep, india Tabies, 1, 104.

⁹ Irvine, 47,

situate a mile north-east of the former, and half a mile east of the city of Ajmere. The form is a regular oval, the bank of which, originally faced all round with stone, is two miles and a half in circumference. Beyond the city wall is the ruinous palace of Shah Jehan. Another, of Akbar, has been converted into an arsenal, the powder-magazine of which, amply stored,1 1 Jacquemont, must, in the event of explosion, produce the most awful conse- Irvine, 97. quences to the town.

In 1836,² a school was established, having an English and an ³ Bengal and Agra Oriental department. The results as to the progress of the pt. in. 82. pupils were not satisfactory, and on the 1st January, 1843, it was abolished.³ In 1847, the home authorities sanctioned the "Parl. Return, establishment of a new one, in the hope of better success. A. medical school was also established at this place, with a view not only of providing-for the wants of Ajmere, but also of educating pupils to be placed in charge of hospitals and dispensaries in each of the states of Rajpootana, or in such of them as should be willing to hear the expense of, the contemplated institutions. 2 74

Ajmere is the seat of a British political agency. The offy, on account of the inclination of its site, has peculiar facilities for drainage, but the habits of the population defy the efforts for enforcing cleanliness made by the police, though active and vigilant. The jail, an old Mahomedan building, some hundred yards outside the town-wall, but in an airy and healthy situation, contains, it is said, on an average, 1504 prisoners, generally 4 Irvine, 112. of the predatory tribes : they are employed on the public works, but the result of their labour is tuffing. The climate · of the town and its environs, though in the end of spring and the beginning of summer very hot, is in general healthy. Small-pox sometimes prevails to a wide and fatal extent, its desolating effects being increased by the inattention of the people to cleanliness, and their neglect of vaccination. The hospital is a small building near the magazine, and has a central ward thirty feet by twenty. In addition to the charge of this establishment, the duties of the medical officer are stated to be sometimes rather severe, "owing⁵ to the great distance ⁵ Irvine, 121. apart of the officers' houses, and the number of European writers and warrant-officers with their families." The writer adds: "The total number under the medical charge is up-

71 390

Guide, 1842, vol i.

:ft

this town: in 1837 it was stated to be upwards of 23.000.8 and it is believed that the place has been progressively improving since it came under British rule, a course still in

great antiquity, and, according to tradition, was founded by the Purihar Rajpoots, from whom it was wrested by Aja Pal. Passing from legend to history, we find it recorded that the rajah of Aimere confederated, in the year 1008, with those of Lahore, Oojein, Gwalior, Kalínjer, Kanowj, and Delhi, to repel the invasion of Mahmood of Ghuzui, by whom the allied army was utterly routed.7 At the time of the Mussulman invasion

in 1191, under Muhammad Shahabuddin, monarch of Ghoor,

Prithwi Rao, who held the combined rule of Aimere and of

Delhi, was the most powerful sovereign of India. He, at the

head of a vast army," met the invader near Thanesur, and over-

threw him with great slaughter, Muhammed himself escaping

from the field with much difficulty, and severely wounded.

The Mussulman, however, subsequently renewing the invasion,

with the advantages of greater experience, and an army better

disciplined, was met by Prithwi Rao at Tirour, near Thanesur. where a departs battle⁹ took place, in which the Hindoor

were found with great loss, and their rajah being made pri-

soner, was, it is said, put to death. † The conqueror, following up his success, took, the City of Ajmere, put numbers of the inhabitants to the sword, and enslaved the rest, as going the devastated country to a relative of the overthrown reach, under stipulation of a heavy tribute. Athar acquired Amere, in 1559, without a battle," or any Ternstance, and under has terri-

There is no recent return of the population of

Taragurh Fort. already mentioned, is a place of

⁶ Irvine, 41.

wards of 800."

overation.

7 Perishta, 1, 47. Bird. Preface to. Translation to Hist of Govierst. by Ali Mohamed Khan, 24, 25 Elphinstone, Hist. of India, 1. 547. õ48. ⁶ Feristha, I. 172, 178. Bird, 71, 72. Elphinstone, 1. 609.

⁹ Ferishta, i. 177. Bird, 76. Elphinstone. L. Ø10, 611.

¹ Elphinstone, ii. 225,

Annals of Rajasthan, il. 443.

1 1 177. ² Preface to Hist.

of Guzerat, 80.

master the characters said to belong to this race, and which are still extant, both on stone and on copper. "I obtained," he observes in a note. "at Ajmere and at Poshkier, several very valuable medals-Bactrian, Indo-Scythic, and Hindoo-having the ancient Pall on one side, and the effigy of a horse on the other."

torial, fiscal, and military arrangements, the city became the principal place of a very extensive province of the same name.

† This has been made subject for doubt. It is stated without reservation by Ferishta.¹ Bird speaks of the event as doubtful,² although he admits the fact, as stated by Ferishta, to be agreeable to the usual course of Mohomedans,

* According to Tod, his era must ever remain doubtful, unless we should

56

which, according to the Ayeen Akbery,2 included Mewar, or the 2 11 or. present state of Oodeypore; Marwar, or the present state of Joudpore, and Haraoti, including the present states of Boondee and Kota. On the dismemberment of the empire of Delhi, subsequent to the invasion of Ahmed Shah Durani, Aimere shared in the confusion of the general struggle, and ultimately fell into the hands of the Mahrattas. In 1809, Doulut Rao Broughton, Sindia conferred 8 its government on the brother of Bappoo Mahratta Camp, Sindia, and it became the head-quarters of plusdering 4 opera- 812 4 Prinsep, Transtions in Jeypore and Joudpore. In 1817, at the commencement act. in India, 1.50. of the war, a British force was ordered⁵ to Ajmere, and the s Id. II. S4. town and territory were afterwards formally coded to the East-India Company.

Ajmere is distant from Nusserabad, N.W., 12 miles; from & Garden, Tables Neemuch, N., 140; from Mhow, N W., 318; from Bombay, of Routes. N., by Mhow and Neemuch, 677; from Oojein, 283; from Saugor, N.W. 365; from Agra, W., 229; from Delhi, S.W., by Nusserabad, 258; from Allahabad, N.W., by Calpee, and Gwaltor, 534; from Calcutta, N.W., by Allahabad, 1,039.? 7 Id ib. passim. Lat. 26° 29', long. 74° 43'.

AJMERE, A British district under the lieutenant-gover. " E I.C. Ms. Doc. norship of the North-West Provinces. It is bounded on the east by the Rajpoot states of Kishenguih and Jeypore; on the south by the territory of Mewar; on the west and north-west by British Mairwara and Joudpore. It has between lat. 25° 43'-26° 42', long. 74° 22'-75° 33'; is 80 miles in length from south-cust to north-west, and 50 in breadth. The area is 2,029 square miles. The south-east part is in general sandy and rather level, yet not without inequalities in some places, forming irregular ranges of no great height or length. In the north, the north-west, and the west, are many hills and mountains, either connected with the great Aravulli range, or forming part of it. They are considered of primitive² . Irvine, Topoformation, and are schistose in the greatest proportion, the sa strata lying obliquely, dipping from east to west. The summit, rising above the city of Ajmere, and having an estimated elevation of more than 1,000 feets above the valley at its base, or "Transactions of upwards of 3,000 feet above the sea,4 is probably the loftiest in Geological So-ciety, 2nd sortes, that part of the range. The mountain of Taragurh contains 1. 147-Fraser, lodes of carbonate of lead, worked from time immemorial by Delhi to Bombay.

المكأ

graphy of Aymere,

Journey from

⁵ India Revenue Disp. 2 May, 1838.

Journ As. Soc. ...
Beng. 1834, p. 53.
Id. 1835, p. 583.
Irvine ut supra, 169.
Id. ib.
Id. 189.

¹ Irvine, 42.

² Id. 43. Tod, Annals of Rajasthan, i. 783.

⁹ Irvine, 59,

⁴ Id 65, 68 Heber, Narrat. of Journ. ii, 29.

⁵ Irvine, 65,

the natives. The demand for the article⁸ is, however, so small, that little if any profit is derived from the working. There are also ores of manganese⁶ in the same mountain, and indications' of copper, besides some lodes of ore of that metal in situ. Iron ore is abundant, and yields a metal of good quality. The soil in many places is much impregnated with mineral salts, especially, carbonate⁹ of soda. From this cause, the water of the Koree, the only river, cannot be used for drinking, or any alimentary purposes, except during the periodical rains, at which time only it becomes a wide stream. Rising in the territory of Mewar or Oodeypore, about lat. 25° 32', long. 73° 58', it takes a course generally east, flows along the southern boundary of the district for about thirty miles, and subsequently through it for the same distance, and joins the Banas on the eastern fightier. The other streams are mere rain-torrents,1 very full and impetuous in wet weather, but soon subsiding The 'Looni,' which falls into the Gulf of Cutch, may be said to have its origin in an artificial lake or tank called the Ana-Sagur. The stream, under the name of the Sagar-Mutti, flows first to the Besila Talio, another artificial piece of water. Thence it flows on, till at Govindghur it is joined by the Sarasvati from Poshkur, a third artificial lake. and at this confluence takes the name of Looni² There are no natural lakes in Amere, but tanks or artificial bodies of water abound. The principal are those just named; the Ana-Sagar and the Bestla Talao, at the city of Ajmere, and the lake of Poshkur, three or four miles to the north-west of it.

The general elevation of the plan of Ajmere has been estimated at 2,000³ feet above the sea; and hence, notwithstanding its low latitude, frosts occur in the nights of December, Jaguary, and February, and are sometimes very⁴ severe, injuring the crops, and even nipping the trees The climate is arid, and the soil being sandy, and the rocks shivery and porous, any rain which falls speedily passes away. During the hot winds, which prevail towards the close of spring and in the beginning of summer, the thermometer sometimes rises in the shade to $110^{0.5}$. The periodical rains, which commence in the middle of June, and terminate about the close of September, 'are much lighter than in places farther to the east and south ; and sometimes they almost entirely fail, giving rise often to great distress, occasionally amounting to famine. "The atmosphere⁶ during all the seasons is much agitated by strong ⁶ Irvine, 67. breezes, rendering the hot weather bearable; the rams often very pleasant, and the cold season delightfully bracing." Hence the climate, in comparison, with that of many parts of India, 7 Id. 64, 119. is decidedly healthy and agreeable.

Among the diseases of this district, small-pox is one of the most fatal, and the attempts to counteract its ravages by vaccination have not been very successful; the failure being, it is stated, owing in a great degree to the untrustworthiness of * 14 116, 117. Scurvy sometimes appears as a severe the native agents. epidemic. Guinea-worm is very common ; both acute and chronic rheumatisms are frequent, as are catarrhs and pulmonary complaints. Ophthalmia is both severe and common ; dysentery and diarrhea occur during the rains; common bilious cholera is not unfrequent, and spasmodic cholera occasionally appears.

The hilly parts of the country, well suited for the growth of timber, and once in 'a great degree covered with it, have been generally laid bare by the devastations of the Mahrattas.9 • 14 68. As in most other parts of India, there are annually two crops. The rubbee, or spring crop, which is sown about October, consists of wheat, barley, a httle rice, and sugar-cane. The khurreef, or autumnal crops, are moth (Phaseolus aconti folius); the staple crop, bajra" (Holcus spicatus); mung (Phaseolus mungo), maize, til (Sesamum orientale); tobacco, and cotton. Sheep are numerous, and hence wool is abundant and chesp. it is manufactured into blankets and felts,--the clothing of the lower order; but all who can afford them wear calicoes and chintzes of British manufacture.

The indigenous races-Mhairs, Bheels, and Neenas-nolonger form a large portion of the population. They have been succeeded by their conquerors the Rajpoots, of whom the principal are Chouhans, Bhatores, and Kachwahas. - Next in importance are the Brahmins, many and influential. Jains are not numerous, but are generally capitalists. Jats are principally cultivators. Mussulmans are few in number. The entire population, as returned by a recent census (1848), amounts to 224,891; something more than 110 to the square mile. Of the above number, 118,533 are returned as Hundoo agricultural; 79,070 as Hindoo non-agricultural; 7,172 Maho-

AJMFRE.

medans and others not being Hindoos, agricultural; and 20,116 non-agricultural. The superintendent reports that the population was taken by native officers, and that it "may¹ be considered as an approximation to the truth."

The villages are stated² to be partly khalsa, in which the revenue is collected by government officers without intermediate agency; partly istumwarra, or talookdarree, where the revenue is collected by parties standing between government and the cultivators; and the remainder are held in jaghire. The istumraree portions, in addition to the revenue with which they are chargeable, were formerly subjected to the payment of an additional sum, levied under the denomination of fouj khurch. Under the Mahomedan .empire, the istumrardars of Ajmere held their lands on the tenure of military service ; but on the Mahrattas gaining possession of the province in 1754, the obligation to maintain troops was commuted for a fixed money payment, at which the lands were assessed until 1810, when the Mahrattas first introduced the levy of fouj khurch. The fixed tribute had always been willingly paid, while the four khurch had always been regarded as an unauthorized, exaction; and this, together with other Mahratta impositions, have been abolished.

³ Revenue Disp. to India, ut supra.

⁴ Sketch of ______ Mairwara, 204.

⁶ Revenue Disp. to India, dated 5 March, 1846.

In the khalsa³ villages, from the time that Ajmere came into the possession of the British government in 1818, repeated attempts were made to introduce fixed village settlements for stipulated terms of years; but these attempts were followed by constant failure to realize the amount of assessment. Under these circumstances existing leases were, in 1844, ordered to be cancelled, and the assessment made by an annual division of the crop in certain specified proportions. The advantages anticipated from these arrangements were in every respect realized. The financial effects of these measures were, however, justly regarded as less important than the change which had taken place in the habits and character of The interest for their welfare the agricultural population. which the government had shown by changing the mode of collecting the revenue, and the reduction of the government share, together with the example set them by the construction and repair of public works, induced them to devote themselves industriously to the means of improving their lands. Between

Shakspear, Mem.
 Stat. N.W. Prov.
 194.
 Revenue Diap.

* Revenue Disp. to India, dated 23 Oct. 1844, No. 7. 1841 and 1847, government had expended nearly 40,0001. in works of irrigation,⁶ an example of judicious liberality well ⁶ Mairwara, us calculated to stimulate private exertion. The plan of a division of the crop in certain proportions between the cultivator and the government was, however, notwithstanding its success, regarded as only temporary; and a return to the former mode of a fixed assessment is still contemplated.

The principal places of this district, Ajmere, Nusserabad cantonment, Poshkur, Kekri, Pesangun, Shahpora, and Sawur, are noticed under their respective names in the alphabetical arrangement. A sketch of the history of Amere will be found in the account of the city of that name.

AJEA .- A town in the native state of Kolapore, under the BIC. Ms Doc. administration and control of the presidency of Bombay; distant south from Kolapore forty miles. Lat. 16° 8', long. 74° 17'.

AKAR -A town in the native state of Berar, or dominions ELC. Ms. Doc. of the rajah of Nagpore, distant north from Konkeir forty miles. Lat. 20° 50', long. 81° 32'. 41-

AKAYA.-A village situate on the left bank of the Kuladyne river, twenty miles west of the town of Arracan. Lat. 20° 49', long 93° 7'.

AKBARPOOR, in the British district of Mundlaisir, within BLC. Ma. Doc. the territory of Indore, presidency of Bengal, a town on the route from Bombay to Indore, farty-three miles south-west of the latter. Lat. 22° 8', long. 75° 33'.

AKBARPOOR, 1 # in the British district of Cawnpore, the 1 E.I.C. Ma. Doc. principal place of the pergunnab of the same name, a town on the route from Cawapore_to Etawa, and twenty-eight2 miles 2 Garden, Tables west of the former, population 6,330.3 The road in this part of Routes, 120. of the route is rather good. Lat. 26° 22', long. 80°. .

AKBARPOOR, in the British district of Shabjahanpoor, Garden, Tables of heutenant-governorship of the North-Western' Provinces, a village on the soute from Bareilly to the cantonment of Futtengurh, and forty-two miles south-east of the former. The . road in this part of the route is rather good, the country open, level, and cultivated. Let. 27º 48', long. 79º 43'.

AKBERPOOR, in the district of Aldemau, territory of 'BIC. Ms. Doc. Oude, a village situate on the river Tons (eastern), thirty-five

* Town of Akbar,

supra, 205.

Prov. 120

Routes, 34.

63

AKB-AKK.

miles south-east of Faizabad, 105 south-east of Lucknow. Butter² estimates the population at 1,000, of whom two-thirds are Mussulmans, most of them weavers. Lat. 26° 25', long. 82° 35'. AKBURABAD, in the native state of Rampoor, heutenant-

governorship of the North-Western Provinces, a town on the north-eastern route from the town of Rampoor to Nugina, and twenty miles north of the former. Lat. 29° 5', long. 79° 4'.

AKBURABAD, in the British district of Allygurh, lieutenant-governorship of the North-Western Provinces, a town on the route from Allahabad to Coel, twelve miles south-east of

E.I.C. Ms Doc.

² Topography of

Oudh, 114.

É 1.C. Ms. Doc.

1 EIC. Ms. Doc.

 Jacquemont, vi. 337
 Transact. Geol.
 Soc. second series, 144—Fraser, Journey from
 Delhi to Bombay.
 E.I.C. Ms. Doc.

² Garden, Tables of Routes, 148.

B.I.C. Ms. Doc.

² Garden, Tables of Routes, 296.

Boileau, Rajwara, 118, 217. AKBUBPOOR,¹ in the British district of Goorgaon, lieutenant-governorship of the North-Western Provinces, a village at the eastern base of a rocky range of hills of sandstone formation,² largely intermixed with quartz. Distance south from Delhi 56 miles. Lat. 27° 52', Jong. 77° 10'.

the latter. Lat. 27° 48', long. 78° 21'.

AKBURPOOR,¹ in the British district of Muttra, lieutenantgovernorship of the North-Western Provinces, a village on the route from Muttra cantonment to Delhi, and sixteen miles north-west of the former.² The road in this part of the route is rather heavy. Lat. 279 39', long. 77° 87'.

AKDIRAH, in the Rajpoot state of Joudpore, on the route from Nusseerabad to Deesa, and 141 nules south-west of the former.² The surrounding country is gravelly, and though occasionally diversified with a few small hills, is in general level % The road in this part of the route is firm and good. Lat. 25° 23', long. 73° 17'.

ARITA tribe inhabiting the mountainous country shuffed on the northern boundary of Assam, and the eastern boundary of Bhotan. The centre of the truct is about lat. 27° 10', long. 92° 40'.

AKHUNDI, in the Rajpoot state of Joudpore, a village on the route from Balmer to the city of Joudpore, and fifty-two miles east of the former. It is situate six miles north of the right bank of the river Loni, in a low swampy country, hable to be laid under water, by the inundation of that river during the rainy season, when the road becomes deep and difficult. Lat. 25° 59', long. 72° 14'.

B.I.C. Ms. Doc. AKK

AKKAWARBUM.-A town in the native state of Hyder-

abad, or dominions of the Nizam. Distant east from Hyderabad 59 miles. Lat. 17° 15', long. 79° 26'.

AKHERI -See EEKAIREE.

AKLI, in the Rajpoot state of Joudpore, a village on the Boileau, Rajwara, route from Pokhurn to Balmer, and twenty-six miles north of 105, 216. the latter place. The road in this part of the route is good, being over a plain, though barren country. Lat. 26° 4', long. 71° 24'.

AKLONEE.—A town in the native state of Gwalior, or pos- B.I.C. Ms. Doc. sessions of Scindia, distant south-east from Agra fifty miles. Lat 26° 35', long. 78° 37'.

AKLOOJ, in the British territory of Sattara, presidency of B.I.C. Ms. Doc. Bombay, a town on the right bank of the Neera river, 70 miles east of Sattara. Lat. 17° 52', long. 75° 5'. a. 244

AKNUR,¹ in the Northern Punjab (territory of Gholab ¹ Journ As. Soc. Singh), is situate on the banks of the Chenaub, here a very 113, large river. At the beginning of August, when largest, it was Von Hugel, i. 154. found by Broome and Cunningham to have seven channels, the broadest* 920 yards wile, some of the others breast-deep, and all having very rapid streams. The Chenaub is navigable downwards from a point a short distance above Aknur to the sea.² ³ Viene, Kashmir, The town, though mostly in runs, has a very fine and picturesque appearance when viewed from without, the remains of the old palace being strikingly contrasted with the buildings of the new fort. Here is a ferry over the river. Aknur is situated at the base of the lowest or most southern range of the Himalaya, where it first rises above the plain of the Punjaub. Lat. 82° 50', long. 74° 50'.

AKOAT.-A town in the native state of Hyderabad, or B.I.C. Ms. Doc. dominions of the Nizam, situate in one of the recently-sequestrated provinces of the kingdom. Distant west from Ellich-• poor thurty-two miles. Lat. 21°, 8', long. 77°, 9'.

AKOLAH .- A town in the native state of Hydersbad, or E.I.C. Ms. Doc. dominions of the Nizam, distant north from Jaulnah twenty miles. Lat 20° 6', long. 76° 2'. 1

AKORAH, in the British district of Peshawur, one of the E.I.C. Ms. Doc. divisions of the Punjab, a town situated on the right bank of the Kabool river, a tributary to the Indus, and on the route

1. 217.

^{*} Vigne states the breadth of the river at Aknur, in the beginning of July, at 100 yards (i, 221).

AKO-AKR.

from Attock to Peshawur, twelve miles north-west of the former. Lat. 34°, long. 72° 10'.

i E I.C Ms. Doc

² Garden, Tables of Routes, 112.

E.I C. Ms Doc.

¹ E.I.C. Ms. Doc.

³ Fitzclarence, Journ. of Route, 159.

E I.C. Ms. Doc. General Letter from Bombay, 17 Oct. 1840. Rigby on Akranee District.

¹ Memoir of Operations of BritisbArmy in India, 137. AKOREE,¹ in Bundelcund, in the Butish territory of Jaloun, a small town on the route from Calpee to Jhansu, thurty-five mules² south-west of the former. It has water and supplies in abundance. Lat. 25° 57', long. 79° 20'.

AKOUNAH.—A town in the native state of Oude, distant north from Oude fifty miles Lat. 27° 29', long. 82°.

AKOWLAH,¹ in Hyderabad, or the territory of the Nizam, a town in one of the recently ceded districts, on the route from Nagpore to Aurung abad, 142 miles pouth-west of former, 122 north-east of latter. It is a considerable² place,^{*} with high and handsome walls, and the numerous ruins contiguous to it indicate that it must have formerly been much more considerable. Distance from Hyderabad, north-west, 250 miles; from Bombay, north-cast, 800. Lat. 20° 40', long 77° 2'

AKRA, -- A town in the Daman division of the Punjab: it is situated on the left bank of the small river Gombela, a tributary of the Indus, fifty-seven miles north from Dera Ismael Khan. Lat. 32° 36', long. 70° 83'.

AKRAUNEE PERGUNNAIL -A tract of British territory under the presidency of Bombay, situate between the two branches of the Satpenra mountains, bounded on the north by the Merhudda, on the east by the Burwani state and Torun Mal; on the south, by the Southampore and Kookurmoonda pergunnahs; and on the west by the state of Raj Peepla If extends from lat. 21° 39' to lat. 22° 4', and from long. 73° 48' to long. 74° 30'. It is about fifty notes in length from east to west, and about twenty at its greatest breadth. The general elevation of the surface ranges from 1,600 to 2,500 feet above the level of the sea, and consists of a succession of inferior ridges running east and west, parallel to the two superior and inclosing branches of the Vindhys and Sautpoors ranges, which are clothed to their summits with thick jungle. The climate during the hot season is accordingly temperate, but severe in winter, when ice is found in the nullahs and wells. During the monsoon the fall of rain is excessive, the sun is seldom visible, and the earth is enveloped in mist.

The "scenery is picturesque, and the face of the country " Blacker, however, styles' it "a small place."

AKRAUNEE.

much diversified; the valleys and open country being partitioned into regular fields, while plantations of mango and mawa-trees surround the numerous villages, and date and brabpalms thickly dot the landscape, bounded by the irregular line of mountain-land.

The district is copiously supplied with streams. The principal of these is the Oodey, a considerable stream, which, after a north-easterly course of about sixty miles, falls into the Nerbudda near Bhoosa. The Jhurkun rises near Torun Mal, and, pursuing a winding course through the hills, falls into the same river at Bhadul; as does also the Hutnee, which separates Candeish from the Burwani state. The streams which, running in the opposite direction, discharge themselves into the Taptee, are the Ulkhurree, the Ghogala, and some others of less importance.

The soil consists of a rich decomposed ironstone, and produces abundant crops of gram. Cultivation appears to be well understood and judiciously practised. The land is kept clean and well manured, and a due rotation of crops is observed. The surplus agricultural produce is purchased by Brinjarries from Candeish and Rajpeepla, who supply the inhabitants in return with alt, groceries, and other articles. The district contains large herds of cattle and a few buffaloes. There are neither sheep nor pigs, but goats are abundant.

The population, which is exclusively agricultural, is stated to amount to 4,467 persons; and the number of villages is about 120. The general condition of the people is thriving and prosperous They consist of various aboriginal tribes of the Tamuluan race. Their religion and manners are obviously. derived from a period autecedent to the introduction of the Brahminical faith, and both are of the most simple and primitive nature; they have neither priests nor temples, nor do they worship idols. They acknowledge no distuction of caste, and their worship is directed exclusively to the propitiation of the superior powers by sacrifices and offerings. The objects of their worship, however, appear to be not very well defined, and the people are extremely superstitious . They are devoted behevers in witchcraft, the practitioners of which black art they formerly sought to dispossess of their power by cutting off their noses,-a remedy believed to be effectual.

The total amount of revenue paid to government by the inhabitants of the Akranee pergunnah amounts to 2,611 rupees per annum.

There are five passes leading from Candeish and the Nerbudda into the Akraunee pergunnah. The most frequented is a the Norwagaum pass, leading from Strada, which is an easy track for bullocks. The Chandreli Ghaut, leading from Kookurmoonda and Tulloda, is steep and difficult. The Dodebawa Ghaut, situate between the former two, is passable only on foot. The Soorpan pass, leading from the Katee state, is difficult, but, notwithstanding, is much frequented by Brinjarries. The Oodepore road, leading to the Nerbudda by the Kurrai-pani Ghaut, is said also to be difficult, and to be httle used.

⁴ Duff, Hist. of Mahrattas, Iil. 494, 495. AKULKOTE,¹ within the political jurisdiction of the government of Bombay, a town, with annexed territory, in the couthern Mahratta country, held in jaghire from the East-Indus Company by a petty chief styled ramh, who was formerly tributary to the ramh of Sattara This prince is bound to furnish a contingent of cavalry to the British government. A proposal made by the latter to commute the obligation for a pecuniary payment has been met by a refusal of the part of the rajah² Distant from Bombay, S.E., 250 miles. Lat. 17° 30', long. 76° 16'.

AKYAB, or ARBACAN PPOPER .-- A district of Arra- 1 can, bounded on the north by Chittagong, on the west by the Bay of Bengal, on the east by the Yoomadoung mountains, and on the south by the island of Ramree and numerous creeks It lies between lat. 20° - 21° 33', long. and -estuaries. 92° 12′--94°. Its area is about 6,000 miles, and it is the largest of the three provinces of Arracan. It is in general flat, but along the sea-shore some low ridges of hills run parallel with the sea, and to the north and east its boundary is formed by high ranges, over which are several passes to Chittagong and Ava. The valley, which constitutes the principal part of the province, is intersected by numerous streams and tide nullahs, besides the larger rivers Myoo, Coladyne, and Lemyoo, which run through it, and in the rainy season com pletely inundate the neighbouring country, and insulate the villages in their vicinity. These rivers take their rise in th

Bombay Pol. Disp. 18 Feb. 1852.

Journal As. Sos. Bengal, 1841, p. 680, &c.---Account of Arracan by Lieut. Phayre, Sen Asst. Commissioner. AKYAB.

mountains north of Arracan, and, running in a southerly direction, have a course of about 200 miles, emptying themselves into the sea about lat. 20° 5'. In the latter part of their course they are connected by various streams, by means of which the principal communication in the province is carried The district is divided into circles, each of which is said on. to contain from five to twenty villages. This disparity in number is occasioned by the superiority of one circle over another, either in its situation, taken in a commercial or physical sense, or in the fertility of the soil. Over each of these divisions an officer is placed, whose official duties consist in collecting the revenue, in preserving order throughout his circle, and in settling disputes. The interior of the province is very low, and from this cause, as well as from its clayey soil, and its being during the wet season constantly under water, it is always excessively damp and marshy the climate in consequence is very unhealthy. The soil is, however, peculiarly adapted for the cultivation of rice, which is carried to a greater extent here than in any other district in Arracan. The numerous streams and nullahs which intersect the valley are by artificial means turned to the purposes of irrigation. The population of the district amounts, it is stated, to about 177,585.

AKYAB .- The chief kown of the district of the same name, as well as the whole province of Arracan. It was formerly called Tset-twe, and is sull known by that name among the Mugh inhabitants. The designation of Akyab was derived, Lieutenant Phayre supposes, from a pagoda situate near this spot, which was called Akbyab-dau-kun (royal jawbone hillock), from a jawbone of Gautama's being buried there.¹ It Journ As. Soc. is situate on the eastern side of the island of Akyab, which is Beng 1841, p. 698 at the south-western extremity of the district, and at the Account of Arramouth of the Coladyne or Kuladyne river. The island is separated from the mainland by the Roozeekeea creek, which connects the nver Kuladyne with Tekmyoo. It is of late years only that this town has been at all flourishing, for previously to the Burmese war it was a paltry village, consisting only of a few ill-constructed bamboo huts.² It is now the ² Journ. As. Soc. most important town in the province, certainly in a commercial point of view, though, as a military station, it is superseded

Beng. 1841, p. 692.

stantial than the generality of Mugh residences, and the streets, which are broad and regular, are built at right angles

There is a plentiful supply of all kinds of grain in the shops;

and articles for clothing, cutlery, glass, are imported from

Bengal, and exposed for sale. Its situation is extremely well

suited for a commercial town, and it is to this circumstance,

probably, that its present prosperity is owing. Being placed at the entrance of the chief river of the province, which has an uninterrupted inland navigation, and near a fertile country, where much grain is produced, and having a good harbour, it possesses every facility for carrying on an export and import trade, which it in consequence possesses to a considerable extent. Lighthouses and other works, projected for the benefit of navigation and commerce, have been erected in the vicinity of the town.⁶ The climate of this town is considered as

Further improvements are in progress.4

* Pemberton, Report on the Eastern Prontier, 87. Journ. As. Soc. Beng. 698. E I.C. Ms. Doc. ⁴ Beng. Public Disp 8 Jan. 1850. to one another.8

⁸ Bengal Marine Disp. 26 June, 1844. ⁶ Journ, As. Soc.

amounts to about 5,000 souls. Lat 20° 10', long 92° 54'. ALADIN ISLANDS .- A cluster of islands to the southwest of the Tenasserim provinces, about thirty-four miles distant from the mainland of Siam. Lat. 9° 40', long. 98° 8'.

healthy as Khyouk Phyoo or Sandoway. The population

ALAKANANDA -See ALI INUNDA.

ALAMBARALI ALLEMBADDY, or ALLUMKADDY. in the British district Coimbitore, presidency of Madras, a town on the right bank of the river Caultry. In the history of Mysore it is mentioned² as a place of importance in 1624; and in the ill-planned British campaign of 1768 it was occupied by a small Britzh garrison," which was dispossessed by the troops of Hyder Ali. Distance from Seringapatam, east sixty-five miles; from Madras, south-west, 185. Lat. 12° 9' long. 77° 49'.

1 E.I.C. Ms. Doc. ² Garden, Tables of Routes, 9,

ALAMPOOR,¹ in the Rajpoot state of Jeypore, a decayed town on the old route from Agra to Mow,² 141 miles south west of former, 274 north-east of latter. In consequence o the distractions and devastations in this part of India durin the latter part of the last and the early part of the presen century, most of the inhabitants deserted this town, and too refuge in the neighbouring stronghold of Naushahur or Mar hupur. Water is obtainable here from numerous wells; bi 79

Beng. 1841, p. 693.

1 E.I C. Ms. Doc.

* Wilkes, Historlcal Sketches, 1. 46.

⁵ Id. il. 108,

supplies must be collected from the neighbourhood. Lat. 25° 57', long. 76° 25'.

ALAPOOR, in the British district of Goorgaon, lieutenantgovernorship of the North-West Provinces, a village on the route from Delln to Muttra, and thirty-eight miles 1 south of 'Garden, Tables of Lat. the former. The road in this part of the route is good. 28° 16', long. 77° 7'.

ALATPOOR, in the British district of Mynpooree, lieu- EIC Ms Doc tenant-governorship of the North-West Provinces, a village on Garden, Tables of Routes, 15, the route from the city of Agra to the cantonment of Mynpooree, and e zhteen miles west of the latter. The road in this part of the route is laid under water to the depth of from one to three feet during the periodical rains in the latter part of summer; at other tunes it is tolerably good : the country is level, and partially sultivated. Lat 27° 10', long. 78° 50'.

ALAYGYAN PASS - A past over the Youmadoung mountains, leading from Saudoway, in the British district of Arracan, to the town of Prome, in the Fritish territory of Pegu. The crown of the pass is about eleven miles north-east from Sandoway. Lat. 18° 31', long 91° 39.

ALBAK.-A town in the na. ve state of Hyderabad, or BIC Ms Doc. dominions of the Nizam, distant north-west from Rajahmundry 110 miles Lat. 18° 10', long 80° 47' +

ALDEMAU, in the man estate of Oude, a district de- 1 BIC. Me Doc. nominated from the village of that name. It is bounded on graphy of Oudh, 97. the north-west by the district Pa hannat; on the north-east by the river a logia, separatings a from the British district Goruckpoor, on the south-east by the British district Azimgurh; and on the west by Sultanpoor. It has between lat. 26°-26° 40', long 82° 15'-53° 5'.

"ALDEMAU," in the territory of Oude, an ancient village ' B.I.C. Ms. Doc. whence is denominated the district of the same name. It is situate four miles from the right bank of the river Ghogra. Close to it is a small mud fort, 2 mounted with two cannon, the 2 Butter, Topostation of the local officer of police. There are many shops graphy of Oudh, for cloth and other morchandise-kept by Hindoo traders. Butter estimates the population at 400, of whom 300 are Mussulmans. Distant fifty miles S.E. from Faizabad; 120 E. from Lucknow; thirty-five N.W. from Azimgurh. Lat. 26° 27', long. 82° 55'.

Routes, 148.

² Butter, Topa

Garden, Tables of Routes, 148. Barr. Câbul and Punjåb, 5.

ALEEPOOR, in the British district of Delhi, heutenantgovernorship of the North-West Provinces, a village on the route from the city of Delhi to Kurnal. It is situate on the Delhi Canal, from which it is supplied with water. There is a police-station here. The road in this part of the soute is good in dry weather, and supplies for troops may be obtained in abundance on due notice. Lat. 28° 48', long. 77° 12',

ALEPPI --- See AULAPOLAY.

ALI BAUG, in the British district of Tannah, presidency of Bombay, a town on the sea-coast, nineteen miles south of Bombay. Lat, 18° 40', long. 72° 58'.

ALI BUNDER, in Sinde, a small town on the Gonnee, one of the offsets of the Indus to the east Here is a dam made in 1799 by Futteh Ali, one of the ameers of Sinde. This, according to Pottinger,1 was " the only work of public utility ever made by one of the reigning family," being intended to retain the water of the river for the purposes of irrigation, and to exclude the salt water, which, sent upwards by the tide, rendered sterile the surrounding country. This barrier had the natural consequence of causing in the channel of the Gonnee a deposit of alluvial matter, which is gradually filling it: so that, though formerly navigable throughout the year, this branch of the Indus had in 1809 become so shallow, that ' boats could ply only during four months of the mundation between Ali Bunder and Hyderabad. The channel below Ali Bunder has also become nearly obliterated,² though formerly by far the greatest estuary of the Lidus. The contiguous part of Cutch also suffered the u. t disastrous consequences from the water being cut off; the district of Sayra, formerly remarkable for fertility, ceasing to yield a blade of vegetation, and becoming part of the Runn, or Great Salt Desert, on which it bordered. Ali Bunder is in lat. 24° 22', long. 69° 11'.

1 E.I.C. Ms. Doc.

Guide, 1841, vol. 11. art i. p. 253. BIC. Ms. Dos.

ALIGANJ,1 in the district of Sultanpore, territory of Oude,

Beloochis, 358.

E.I.C. Ms. Doc.

Burnes' Bokh. 111. 289, 811, 812.

ALIGANJ,¹ or SEWAN ALIGANJ, in the British district of Sarun, presidency of Bengal, a town on the route from Dinapore to Goruckpore, fifty-four miles N.W. of former, seventyfour S.E. of latter. It has a good bazaar, and water and * Bengal and Agra supplies are abundant. It is stated² that the population are principally Mussulmans. , Lat. 26° 8', long. 84° 24'.

a village twelve miles north-west of the cantonment of Sultanpore, seventy south-east of Lucknow. Butter² estimates its ² Topography of population at only 100, all Hundoos; yet adds, "there is a bazaar of sixty shops, and a market, attended by between 300 and 400 shopkeepers." Lat. 26° 24', long. 82°.

ALIGUNJ.-A town in the native state of Oude, under EIC. Ms Doc. the political superintendence of the government of India, distant north from Lucknow ninety-one miles. Lat. 28° 9', long. 80° 40'.

ALIPOORA,1 in the British district of Allahabad, lieute- I E.I.C. M. Doc. nant-governorship of the North-West Provinces, a village on the right bank of the Ganges, 7662 miles north-west of Cal- 2 Garden, Tebles cutta by the river route, forty-two miles south-east of Allahabad by the same. Lat. 25° 12', long. 82° 14',

ALIPORA .--- See ALLYPOORA.

ALIPORE 1-A town in British district of the Twenty-. 1 E.I.C. Ms Doc. four Pergunnahe, presidency of Bengal, on the route from Fort William to Fulta, by Tolly's Nallah, four miles south-east of Fort William, twenty-one² north-west of Fulta. Heber³ ² Garden, Tables describes it as a large village, in the vicinity of which are s Narrat of several houses belonging to Europeans, and considered remark- Journ. i. 26. ably healthy and dry. In this town is nituate the great jail of Alipore, built in 1810, at a cost of 10,0007,4 exclusive of the * Report on labour of the prisoners employed .upon the work. Convicts Prison Discipline sentenced to long periods of imprisonment in Bengal are usually confined in this jail. The number of prisoners⁵ in ⁵ Bengal Judicial 1848 amounted to 991. Lat. 22° 30', long. 85° 27'.

ALIWAL .- A village near the left bank or the Sutley, and E.I.C. M. Doc. within a short distance of the town of Loodianah. It is within the tract of country subject to the commissioner and superintendent of the Cis-Sutlej territories. Here, on the 28th January, 1846, Sir Harry Smith attacked, defeated, and drove back a large body of Sikhs, which had crossed the Sutlej from Philour, on its right bank, and threatened Loodianah. The movements of the officer commanding in this action were marked by the most consummate tact and judgment, and the object of them was, completely accomplished. Lat. 30° 57', long 75° 36'.

ALLAHABAD.1-A British district under the heutenant- 'E.I.C. Ms Doc. governorship of the North-West Provinces, named from its principal place. It is bounded on the north by the territory of Oude;

Oudh, 115

of Routes, 162.

Letter, 5 Feb, 1851.

on the east by the British districts Jounpore and Mirzapore; on the south-west by the territory of Rewah and the British distriet of Banda; and on the west by the British district of Futtehpore. It lies between lat. 24° 49'-25° 44', long. 81° 14' -82° 26'; is eighty-five miles in length from south-east to north-west, and fifty in breadth. The area is 2,801 square Four of the sub-husions called pergunnahe, amounting miles. to about a third of the district, are comprised within the Doab, extending upwards from its south-eastern angle, marked by the confluence of the Jumna and Ganges. The general slope of the surface is to the south-east, as evidenced by the descent of the Ganges and of the smaller streams in the same direction. There is, besides, # declyity from the south-west to the northeast, indicated by the descent in that direction of the Jumna and Tons, discharging themselves into the Ganges, the bed of which is the channel of drainage for the whole district. The Ganges first touches on the district at its north-eastern angle, near Maukpoor, in lat. 25° 45', long 81° 21'; and flowing in a south-easterly direction, forms for twenty-seven miles the boundary towards the territory of Onde. In lat 25° 35', long. 81° 42', it enters the district, through which it continues to flow in a south-easterly direction thirty miles further, to the confluence with the Jubina, or celebrated Triveni,* at the town of Allahabad." In this part of its course is represented² to have "a low bed, four miles in average width, within the limite : of which it changes its course annually, in the lapse of four on five years shifting from the one to the other limit." The con i tinual shifting of the channel and frequent appearance of sand i banks much interfere with the navigation of the river in this part of its course, during the acason of low water. "Above's its confluence with the Jumna," says Captain Smith, an office : directed to report on the subject, * the Ganges is a stream c shoals and rapids, which in a measure disappear when it hay received an additional supply of water from the Jumni: Of the difficulty of passing up the Ganges in the first su miles above the fort of Allahabad, the causes, I fear, are such as will not warrant my holding out strong expectation of the removal. The principal obstruction is felt at the junction

• For an explanation of the origin of this term, see article on the town Allahabad.

⁹ Butter, Topography of Oudb, 11.

³ Prinsep, Steam Navigation in Brit. India, 94.

the two rivers, where the large body of sand had earthy matter brought down by the current, particularly of the Ganges, is deposited near the eddies and slack water-is again suspended by the stream, as the rivers, rising and falling as they are constantly doing in different levels, alternately disturb each other, and are again deposited in new situations; thus forming at the entrance of the Ganges, from the united rivers, a shallow and continually shifting bar." The channel of the river expands above the confluence, and in the dry season the shrunken stream, then probably not amounting to a sutieth4 part of its + Prinsep, Append. volume during the period of the monsoons, cuts a channel in K. xxxvi. what was the bed of the river in its swollen state; but so vast, is the increase at that time, that, notwithstanding the width of the channel at Allahabad, the water-mark, has been known to 1 Id. 98. rise twenty feet in a week, and forty-five feet six inchese in the 6 14 90.4 course of the monsoon. Yet, we little uniform is the depth even then, that Lord Valentia,' who dropped down the river by 7 Travels, 1. 209 boat in the beginning of September, and in the heights of the ³ Prinsep. 92. monsoon, found the river so shallow above Allahabad, that it was necessary in many places to have the boat pushed by main strength across the shoals; and, notwithstanding the accession of the water of the Jumsia, the united stream so shoals in the dry season, that a few miles below Allahabad ut has not more than two9 feet of water: Continuing for thirty two miles its cir- 9 1d 94. curtous course, in a direction generally south-easterly, the river then forms for ten miles the boundary between this district and that of Murzapore, into which it passes in lat 25° 10', long. 82° 21'. The Jumna, touching on the district close to its western point, in lat 25° 28', long. 51° 16', and holding a very circuitous route of sixty-five miles in a direction generally easterly, falls into the Ganges at the right side, close below the fort of Allahabad, as already intitusted, in lat. 25° 26', long 81° 58". Its banks1 are lofty and precipitous, and ridges of 1 Id 96. rock in many places advance into the thream, combining with its general shallowness and strong current to render navigation tedious, difficult, and dangerous; though of late years, by damming the stream in some places, and blasting or hewing away the rock in others, some progress has been made in diminishing those evils. Those rocks are common, as well on the left side, or that of the Doab, as the right, or that of 75

 Roberts, Scenes of Hindostan, i.
 256
 Bacon, First Impressions, il.
 418, 419.

⁴ Ceptain Smith, quoted in Prinsep, ut supra, 94.

⁵ Proceedings of Agricultural and Horticultural Society of India, May, 1841, p 18.

⁶ Roberts, Scenes in Hindostan, i. 265.

7 Tennant, Indian Recreations, ii. • 275.

¹ As. Res. xv. Append isi. p. x. ² Ut supra, 98.

⁸ Garden, Tables of Routes, 161, 168.

Bundelcund;² and, consisting of sandstone,³ are quarried for building purposes. In one^a place, in the middle of the river, is a towering rock, of striking appearance, crowned with a singular stone-built cupola, in good repair. About twenty miles below the confluence of the Jumna, and on the same side, the Tons falls into the Ganges, in lat. 25° 15', long. 82° 8', after a circuitous course of about forty miles in a generally north-easterly direction, through a part of the district resembling in ruggedness of character the adjoining territory of Rewah, from which this stream flows. The elevation above the sea of the average water-mark at the confluence of the Jumna and Ganges, is about 340* feet. The plain of the Doab is estimated to be in this part about sixty feet higher,⁴ or 400 feet above the sea; and probably no part of the district within the givers has an elevation of 500 feet. The part stretching along the left bank of the Ganges has doubtless a less elevation, in consequence of the general slope of the surface to the south-east. The country to the right of the same river, and extending towards the ruged region of Rewah, must have some more revated spots, though it does not appear that their height has been deterious d. The district is well furnished with the means of printate p, as seaded tion to those offered by watercourses and tanks there are \$1 \$375 wells, of which 9,205 are pukks, or lined with ! *** &

The climate of this district is concared more moist that that of the adjacent tracts's rains are more frequent, and the hot winds thereby mitigated. The 'ventation's likewise is more, luxuriant. The country is overspread with a vigorous growth of timber, and yields an abundant return to the cultivator o even the choicest products of the European garden.

Native husbandry at the end of the last century was found is a very rude state; the plough being *> ill constructed that th ground was turned up by it fifteen⁷ times before the seed we deposited.

⁴ According to James Prinsep,¹ the elevation of Benares above Calcut is 246 feet, or about 270 above the sea. According to G A. Prinsep,² ti average slope of the obside of the Ganges, from Allahabad to Benares, six inches per tails; and as the distance³ is 139 miles by the inver-courits elevation at Allahabad is in round numbers seventy feet above Benar and 340 above the sea.

In place of harrowing, a large log was drawn by oxen over the ground. In the course of ploughing, the roots of weeds were carefully removed by hand; but after the crop made its appearance, no farther attention was given to weeding. The irrigation of the land was more laborious than even the ploughing and harrowing; four oxen and three men could scarcely water an acre in three days. In many instances the water was conveyed from the tanks or wells in leather bags, each carried by four men. The wages of the labourer were at this time two and a half rupees, or five shillings a month; blacksmiths and carpenters were paid in kind and by contract, receiving annually a certain weight of grain. Oxen trod out the grain; and it is said that the native codes, in imitation of the Mosaic law, expressly prehibited their being muzzled whilst at this work. In general the farms did not exceed ten acres in extent, and often were not more than half that The rot or tenant was usu i'v almost without amount capital, and is represented as hving with his family in apathetic indigence ... The habits of the cultivator are thus described by the writer referred to "A small⁸ piece of cloth ^a Tennant, ii. 280. around his middle, generally with one coarse blanket and a . sort of turban consisting of a cotton clout, make the whole of his wardrobe. His food is the cheapest grain and vegetables, a bttle ghee (butter), with a pinch of salt between his finger and thumb" Such appears to have been the state of the province at the latter, end of the last century. The conclusion of the present, it may confidently be expected, will present a striking contrast. The British residents in the district are now making sealous and successful efforts for the improvement of spriculture. The best kinds of mana, cotton, and flex, have been introduced 9 Some dye-stuffs, besides Proceedings of indigo, are cultivated to considerable extent, especially kussum, Agricultural and Horticultural Soor kusumtha (carthamus til. ctarius), or safflower, for yielding ciety of India, ' a bright orange or deep red colours. The most important articles of traffic probably are salt and cotton.

^{*} Hamilton' states that "the breed of sheep is small, even for India; 1 Descrip of and the fleece consists of a coarse black hair, altogether unsuitable for Hindostan, i 296. cloth, but which answers very well for the manufacture of shepherds' rugs." He also meutions² that considerable manufactures in cotton were carried ² Ib. 297.

1 Spry, Modern India, i. 189 ² Royle, Bot. of Himal 89 Report from Sel. Committee of House of Commons, fol. 1840, Append p. 509-Lord Auckland on Cultivation of Cotton in East Indies 3 Roberts, I. 284. 4 Statistics of the N.W. Prov 1848, Shakespear, 169.

The Jumna is the principal channel¹ of the brisk transic business in cotton, which is largely produced² on both its sides in Bundelcund and the Doab- Indigo³ and sugar also furnish considerable demands for the means of transport.

The population⁴, amounts to 710,263; a total returned as made up of Hindoo agricultural, 436,839; Hindoo non-agricultural, 177,684; Mahouedans and others not being Hindoos, agricultural, 48,723; non-agricultural, 47,017. It thus appears that the Hindoo population outnumbers that of all other persuasions in the proportion of more than six to one, and that the number engaged in agricultural pursuits more than doubles the remainder. A comparison with the area shows that the average number of persons to each square mile rather exceeds 253. The towns and villages, classified " statistics of the "according to population, are as follow ."---÷.

N.W. Prov. 166.

Number containing less than 1,000 inhabitants3,302	
Ditto more than 1,000, and less than 5,000	92
Ditto more than 5.000	4 *

⁶ Garden, Routes, 170.

The principal routes are-1. The great trunk road from , Calcutta to the North-Western Provinces, proceeding through (Benarce, and thence north-westerly slong the left bank of the Ganges to Allahabad, having previously crossed the river close to it. From Allahabad it proceeds still in a north-westerly direction nearly parallel to the Ganges, and at a short distance from its right bank prosess the north-western frontier of the district of Allahabad to Futuel pore 2 A route from Mirzapore, passing along the right bank of the Ganges nearly parallel to that last described, and joining it by crossing the Jumna at Allahabad, " 8. A route from east to west, leading from Allahabad contoument to that of Bauda by the Rajapoo ferry over the Jumna. '4. A route from Allahabad to Rewah by a line through the Kutra Pass." 5. 'A route from south to north, from Allahabad Wantonment to Lucknow. 6. A rout -from south to north, from Aliahabad cantonment to Pertak

on in this district; but, probably, the overpowering cheapness of Britis · fabrics has put an end to the production of any but the rudest kinds.

^{*} The four towns mentioned as containing more than 5,000 inhabitant are-Allahabad, Shahzadpore, Bhugessur, Adampore.

gurh. 7. A route from south-west to north-east, from Allahabad cantonment to Jounpore.

The earlier history of this province is involved in the obscurity which hangs over the history of India generally until a comparatively recent period. In 11947 is was subjugated by 7 refishta, 1 178. the Patans under Mohamed Shahab-ud-deen, of Ghor, and Bird, ut supra, 82. wrested from that race by Baber about 1529. On the dismemberment of the empire of Delhi it bucame a field of contention, on which the emperor, the vizier of Oude, the English, and the Mahrattas, acted to picuous parts. In the arrangements of the English wit, the emperor, a portion of this province was assigned for the support of the latter; but on that prince throwing himself into the hands of the Mahrattas, the territory was regarded at having escheated, and was thereupon transferred to the vizier, from whom, under the treaty of 1801, it passed with other districts to the East-India Company.

The principal places, Allahabad, Bhugeisur, Shahzadapore, Adampore, are mentioned in their order in the alphabetical arrangement.

ALLAHABAD,1* the principal place of the district of the 'EIC. Ms Doc. same name, is situate at the south-castern extremity of the Doab, on the tongue2 of land formed by the confluence of the 2 Hodges, Travels Jumna and the Gauges. The fort.er flows in a direction from 1d Select Views south-west to north-east along the wouth face of the place, and in India, vol 1. 18 crossed at the ferry,3 three-quarters, of a mile broad; the 3 Garden, Tables stream even in the season of low water occupying nearly the of Routes, 39. whole of that space. The bed of the latter is a milet and a

* In Richardson's Dictionary, 'edited by Willins, we read, "Ilahabad, 'p 181. the city of Allahabad." In Gladwin's transition of the Ayeen³ Akbery, ² ii App. 27. "Illahabases, vul Allahabad." The name was given by Akbar." Ifhabas ² Voyages, iii. 98. appears to have been a corruption, yet one of early date, as Tavernier, Beschreibung who travelled in that quarter in 1675, calls he town Halabas.³ It is the yon Hindustan, who unavelled in that quarter in 10/3, this is not were now fixed as Allahabad, i 159. Elahabad of Tieffenthaler.⁴ Its name is however now fixed as Allahabad, i 159. being thus denominated in official documents and by Prinsep" and Wilson. Journ. As, Soc In the weaty of 1785, with the mwaub of Oude, it is however styled Beng. 1832, p. 84. Illiabad, in the Seir Mutagherin," Ilah-abad, and it is the Ilahabad of 6 As. Res. 1711 Tassin. Heber observes, "I find all the people here, particularly the 7 min 194. Mussulmans, pronounce Allahabad 'Illahabas.'" Bacon' observes that \$ 1 822 it "is called but it "is called by the natives Illahabads"

+ But according to Lord Valentia," "the Junna is here nearly 1,400 | Travels, i. 210. yards wide, and the Ganges a mile."

sions, i. 316

4 Garden, Tables of Routes, 87. ⁶ Forster, Journal from Bengai to England, 1 79. Skuner, Excurstons in India, 11 250. Roberts, Scenes in India, 1 968. ⁶ Heber, 1. 333. 7 Valeniia, 1. 212. ⁶ Bengal Military

11. 118.

³ Von Orlich, li. 119.

• Treffenthaler, L 162. ⁶ Elphinstone, Hist. of India, il. 332

half wide,4 and the stream in the dry meason occupies about a sixth of that space. The waters of the Jumna are pellucid, and of a blue⁵ colour, for the greater part of the year, but in the height of the rainy season become furbid, as those of the Garges are at all times. The latter is much the more considere he river, but derives no visible' increase from the addition which it here receives. The fort on the east and south rises⁸ directly from the banks of the confluent rivers, which Disp. s Nov. 1852. render it nearly impregnable in that direction. It is about 2,500 yords in circuit, is built of red stone, and, according ⁹ Trevels in India, to Von Orlich.⁹ is now "a bastioned quinquangle ; the ancient . walls with semicircular bastions face the two streams; the land side is quite regular, and consists of two bastions, and " valentia, i, 210. a half-basi wu with three ravefics," and stands higher than " Ut supre, 1. 292. any ground in face of it Hebr' observes, "It has been a very noble castle, but has soffered in its external appearance as much as it has probably gained in strength by the modernization which it has undergone from its present masters, its lofty towers being pruned down into bastions and cavaliers, and its high stone ramparts topped with turf parapets, and obscured by si green sloping glacis It is still, however, a striking place and its principal gate, airmounted by a dome with a wide hall beneath, surrounded by arcades and galleries and ornamented with rude but glowing paintings, is the noblest entrance I ever saw to a place of arms." The exterior has been modernized in the Italian style, but the interio retains its antique and striking character. An ancient and spacious palace overlacking the Jumna, has been fitted up fo the residence of the superior officers, and the rest of th Europeans of the garison are lodged in well-constructe barracks. The arsonal atuate in the fort, is one of the larger in India; it contains arus⁴ for 30,000 men, and thirty piece of cannon. Altogether it is a place of great strength, pr bably impregnable to native powers, and requiring for i reduction a regular siege according to European tactics. It said to have cost 1,750,0001.4 Among the finest structur of Allahabad, is that called the Serai of Khusru, the ill-fate son of Jehangir. It is a fine quadrangle surrounded by embattled wall, along the inside of which are a series of lody for the gratuitous reception of travellers. Adjoining is

garden or pleasure-ground, containing some fine old mangotrees, and three mausoleums," in a rick, magnificent, yet solemn 8 Roberts, 1 268. Heber states that they were raised Heber, 1 333. style of architecture. over two princes and a princess of the imperial family, but does not specify their names. In the middle of the fort stands an antique stone column,7 popularly styled Gada, or Club of 7 As Res. vii 176 Bhim Sen, a hero who figures in the romantic legends of Him- Coleprone on dostan. It is mentioned by Tieffenthalor⁸ as standing in his Pillar at Delhi time ; was pulled down⁹ during some alterations made in the fort 9 Journ As. Soc. in 1798, and has lately been replaced. The length is forty-two Beng 1884, p 106 feet seven inches, the shape nearly cylindrical, yet slightly taper. of Pillar at Allaing, the lower diameter being three feet two and aquarter inches; ' von Orlich, the upper, two feet two inches. It bears two Sanskrit inscrip- v. 118. tions of considerable length, and obviously of remote antiquity ;... but notwithstanding the endeavours of Prinsep,² Troyer, and ² Journ As Soc. Mill, no certain conclusion can be drawn as to their date.

The present town of Allahabad is situate principally west of the fort, and extending along the Jumna. Its position is advantageous, but it is, nevertheless, an ill-built, povertystricken place.8 Heber observes,4 "The city of Allahabad 18 Roberts, i 265. small, with very poor houses and narrow irregular streets, and confined to the banks of the Jamma."* The Jamma Masjit, or great mosque," is a solid, stately building, but without much , Id. 1 353. ornament. It is advantageously situate on the banks of the Jumna, and on one side adjoins the city, on the other an

* No tolerable description, however, has been given by any traveller of Allahabad, which contains numerous neble monuments, though it would require well informed and laberious autiquarian researches to point out with certainty the objects for which they were designed. Damel gives views of the following structures, probably nowhere surpassed for costly, elaborate, and tasteful workmanship. - Hur natices, however, of the objects for which they were intended, are probably drawn from popular report, and cannot be implicitly depended on :- I. Mausoleum of the Rance, wife of the emperor Jehangtre, near Allahabad. II. The Chalces Satoon, in the fort of Allahabad, on the river Junna. III. Part of the palace in the fort of Allahabad., IV. Mausoleum of Sultan Chusero, near Allahabad. V. Mausoleum of Sultan Purvaz, near Allahabad. Heber, ' generally ' 1, 334. allowed to be a good judge on such subjects, observes, in speaking of the tombs in the garden adjoining the serai of Sultan Khusroo,." All these are very solemn and striking, rich but not florid or gaudy, and completely giving the lie to the notion common in England, which regards all Eastern architecture as in bad taste and barbarous."

 Colebrooke on ⁸ 1 160.

Beng 1994, pp. 114, 118, 257.

†i 854.

1

ALLAHABAD. esplanade before the glacis of the fort. After the conquest of

the province by the East-India Company, it was fitted up as a residence of the general of the station; subsequently, to the purposes of an assembly-room; and ultimately restored to its former destination. The Mussulmans, however, regarding it as polluted, displayed a contemptuous indifference⁶ on the

a long passage sloping downwards. Its shape is square, and

the roof supported by pillars; in the middle is a linga or phallic emblem, and at one end a dead forked tree, continually watered with great care by the attendant priests, who maintain

that it still retains its say and vitality; " but Tieffenthaler "

describes it as leafless in his tune, a century ago. . The place is

a close, loathsome den, rendered more hideous by obscene and monstrous figures of Mahadeva, Gunesh, and other objects of worship; and is damp from water trickling from its rocky walls. This insignificant moisture is alleged by the superstitious to

be the outlet of the river Sarasvat',1 which is lost in the sands

near Thannesur, in Sirhind, upwards of 400 miles to the

Ganga and Yamuna [Ganges and Jumna] at Prayaga is called Triveni by the Pauranues, because three rivers are supposed to meet there; but the third is by no means obvious to the sight. It is the famous Sarasvati, which comes out of the hills to the west of the Yamuna, passes close to Thaneser, loses itself in the great sandy desert, and reappears at Prayag, humbly ooking from one of the towers of the fort, as if ashamed of herself. Indeed she may blush at her own imprudence, for she is the goldees of learning and knowledge, and was then coming down the country with a book in her hand when she entered the sandy desert, and was unexpected], assailed by numerous demons with flightful countenances, making a dreadful noise. Ashamed of her own want of fore-

Wilford whereves: " The confluence of the

Below the fort is a subterraneous temple, entered by

⁶ Hober, I. 333. Roberts, I. 269.

7 Valentia, i. 211.

subject.

north-west.

⁶ Skinner, Excursions in India, ii 255. ⁹ J. 161.

¹ Ward, Hindoo Mythology, Il 132. ² As. Res. xiv. 395, 396.

⁸ Forster, Journ. from Bengal to England, 1, 79,

thought, she sank into the ground, and reappeared at Prayaga or Allahabad." Close to the wall of the fort, outside this revered cavern, is the actual confluence of the Jumna and Ganges, visited by great numbers of pilgrims of both sexes, anxious to bathe³ in the purifying waters.* Formerly it was *Hamilton' thus describes what takes place on such occasions:--"When a pilgrim arrives here, he first sute down on the brank of the river and has

¹ Descript. of Hindustan, 1, 800.

not uncommon for devotees of either sex to cause earthen vessels to be fastened round their waists or to their feet, and having proceeded in a boat to the middle of the stream, then precipitate themselves, to rise no more, supposing that by this self-immolation they secured eternal bliss.⁴ At present the 4 Tennant, Indian meetings here appear to have abated somewhat of their more 250. gloomy and murderous character. According to the description of Skinner,5 who visited the place on the 14th of Decem- 5 Excursions, ber, 1826, "it was a religious fair, and took place on the very spot of the confluence of the two streams. There did not seem to me to be anything sold; bathing and praying were the great occupations. A great number of platforms, about eight or ten feet square, with long legs to them, stood in the water; they had canopies above them, and were as booths in English fairs, for in them people frequently sat as if to rest themselves after having waded through the river to reach them. The Brahmins, however, seemed to be the peculiar master's of each, for they never moved from their seats; but occupying the centre, with their resarted in their hands, remained at their posts to administer to the spiritual wants of those who visited them. It was a very pretty scene; the women had their holiday clothes on; and cheric in rosy scarfs among the crowd." The military cantonment is on the north-west side of the fort, in a delightful situation, having some picturesque⁶ variety ⁶ Roberts, i. 257. of surface, and being finely wooded.

This town is the near of the civil establishment for the district of Allahabad, which consists of the usual functionaries, European and native. If the returns respecting the population are to be depended on, this town, though much fallen from its former splendour, is of late years in some measure recovering its prosperity. , Mamilton' states, that in 1803 it ' Descript of was computed to have a population of 20,000, exclusive of Hindostan, 1. 300. the garrison. In 1832," a return which was considered, " in " Journ As Soc. the absence of a more minute census, worthy of being placed pp. 85, 36, on record among the statements of a similar nature," gives the total population, exclusive of Europeans, at 38,231; the

Recreations, u.

ii 253

Bengal, Jan, 1892,

g 2

- 88

his head and body shaved, so as that each hair may fall into the water ; the sacred writings promising him one million of years' residence in heaven for every hair thus deposited. After shaving he bathes, and the same day or the next performs the obseques of his deceased ancestors."

Hindoos being 25,096, the Mussulmans 13,135; and the number of houses at 6,165. In 1834,9 a census from the same authority, and considered more accurate than that last given, states the total population, exclusive of Europeans, at 64.785; of whom 44.116 were Hindoos, and 20,669 Mussulmans. The number of houses was 13,966. This last, however, besides the quarters returned in the census of 1832, bears on Daragani, a sub- b on the left side of the Ganges, and containing 9,103 persons, of whom 7,395 were Hindoos, and 1,708 Mussulmans ; and Kaidganj,* having 10,661 persons, of whom 8,288 Hindoos, and 2,373 Mussulmans; and 2,663 houses: but after deducting the population of those two quarters, that of the proper town remains 45,021; showing an increase of 6,780 between the periods of the two returns. The census of 1548 affords no definite information on the subject, inasmuch as no town within the district is returned as having more than 10,000 inhabitants. In regard, however, to Allahabad, this is explained by a note, stating that the place comprises1 portions of nine villages which were separately counted. There is reason to conclude that t', prosperity of the place is on the advance, in part, probably, in the growing importance of the North-West Provinces, and per by from the introduction of steam-navigation? on the Upper Gauges. "The numerous villas and bungalows of the vivil and mulitary officers, surrounded by beautiful gardens, give a grand appearance to the place; for there are probably few other spots m India which have such handsome and richly fitted-up buildings of this kind. Roads planted with avenues wind between them, and lead to the fort, the city, and several places of the principal circumjacent localities." In 1839 a grant from government of 5,000 rupees was eanctaoned to aid in the erection of a church, the remaining funds to be supplied by private subscription. The direct communication with Calcutte by the river during the rainy season is through the Bhagruttee channel, and the dis tance 805⁸ miles; in the season of low water, from the latte end of October to the beginning of June, it is by the eastern or Sunderbund passage, 985 miles.4

⁹ Journ As Soc. Bengal, May, 1834, p. 244.

¹ Shakespear, Mem. Stat. N W. Prov. 186.

Von Orlich, H 119

² Garden, Tables of Routes, 162.

4 Id. 168.

¹ Von Orlich, il. 124. The average time allowed for the upward passage, in th

* Jail-market; from Kaid, "jail," and Ganj, "market;" the great dis trict jail¹ being in this quarter.

conveyance of troops and stores and other government purposes, without the aid of steam, was three months;5 the allow- 5 Primep on ance of time by steam for this passage is twenty-five days; ⁶ in Brutish India, for the downward, fifteen days in the dry season, oid the Sun- 45 6 Bengal and Agra derbund, and six days during the rains.

Some have on very slender grounds maintained this place part 11. 27, 49. to be the Pahbothra* of Greek and Roman geographers, but the best authorities consider that city + identical with Patna. Probably the first authentic mention of it is by Baber, who styles it Ping.⁷ The fort was built by Akber,⁴⁶ who changed ⁷Memours, 406, the name of the city to Allahabad. On the dismemberment 8 Ayeen Akbery, of the empire of Delhi, it was seized in 1753 by Safder Jang,⁹ ^{ii. 34.} the viner of Oude. It had three years previously (1750) been at supra, in 698. sacked by the Patans of Furruckabad. In 1765 it was taken² 'Ser Mataghena, by the British, and assigned as the residence of Shah Alum, ² Thornton, Hist. the titular emperor of Delhi, who was, however, so infatuated of Brush Indus, 1 475. as to leaves this place of refuge in 1771. In consequence it Franklin, Late of was resumed by the donors, and transferred to the nawaub of scott's Hist, of Oude by the treaty of 1773.* In 1801 it was caded by the Successors of nawaub to the East-India Company. So completely was it 1 947 runed, either by viclance or gradual decay, that Hodges, who the Country visited it in 1782,6 describes it as consisting merely of thatched Powers, 73. huta, with scarcely a vestige of any considerable house remain- supra, 102. ing Its desolation, as well as the great number of fakirs, or mendicants under religious garb, who resort to it; caused it to be called Fakirabad F Elevation above the sca about 340 " Heber, Journ. feet. Distance N.W. from Calcutta by land 4368 miles ; in s Garden, Tables the same direction from Benares, 75; SE, from Lucknow, of Routes, 170. 128, in similar direction from Cawnpore, 124; from Calpee, 153; from Agra and Etawa, 288, or by grand trunk road, 802; from Delhi, 391. Lat. 25°, 26, long. 81° 55'.

Steam Navigation

Guide, 1842, vol. i.

Shah-Aulum, 28. Aurungzebe, Treaties with

⁶ Travels, 99,

1 AL. Res. v. 285. on the Chronology Mis & Hindoos, of Umdustan, 49, iv. 10, 11. 4 As. Res. v. 269, 270, 271, 272, 273, 274, 276, 279, 280, 281, 288, 284; iz. 35, 36, 37, 46,

* According to Wilford, 1 "the true name of this famous place [Palibothra] is Patalipura, which means the town of Patali, a form of 3 Mera of a Map Devi worshipped there."

+ The learning on this subject will be found in Rennell," Jones, 2 and 3 As. Res. M. 320: Wilford. * Schlegels has discussed it, and Ritters may be consulted.

2 Who reigned? from 1556-1605. Lumsden, without specifying his authority, states" that it was founded in 1581,

§ From Fakir, "pauper or religious mendicant," and Abad, "dwelling."

Indusche Bibliothek, 1827, 394-308. Erdkunde, v. 463, 481, 489, 493, 508. 48, 61, 81; x 129 ; * Elphinstone, Hat, of India, is, 216, 276. * Joars, from India to Britan, 19. xiv. 378, 380. 85

governorship of the North-West Provinces, a town on the route from Shahabad to Budaon, ten miles south-east of the

ALLATORI, in the British district of Trichinopoly, presi-

latter. Lat. 27° 55', long. 79° 20'.

E.I.C. Ms. Doc.

E I.C Ms. Doc.

EIC. Ms. Doc.

Seringapatam, eight miles west of the former. Lat. 10° 49', long. 78° 89'. ALLEEGUNJE, in the British district of Purneah, presidency of Bengal, a town on the right bank of the river Ronkee,

dency of Madras, a town on the route from Trichinopoly to

forty miles north of Purneah. Lat. 26° 19', long. 87° 48'. ALLEE MOHUN, ALLEERAJPOOR, or RAJPOOR ALI.—A small district in Malwa, under the political superintendence of the governor-general's resident at Indore. It hes between lat. 22° 2' and 22' 30', long. 74° 16' and 71° 44', and extends¹ from north to south about thirty-four miles; its extreme breadth from east to west, being about thirty-two. Its area is 708 square miles². The number of villages amount to 157. The principal crops consist of bayra (Holcus spicatus), jowar (Holcus sorgham), Indian condition, oil-plants, dal of all kinds, a little wheat and barley, but yey little gram. There is an export of teak-timber, and the imports are chiefly from the port of Surat.

The political connection between the British government and Allees Mohun commenced by the interpretion of the former, for the jurpose of rendering less humiliating the nature of the rajsh's dependence on the neighbouring state of Dhar. Allee Mohun was an ancient tributary of the rulers of Dhar, and the tribute had been commuted by a cession of certain custom-dutics which were collected by the officers of the Dhar state. The anthority thus exercised in Allee Mohun by the servants of a foreign government was not only attended with considerable inconvenience, but was calculated to lessen the dignity of the rajah in the estimation of his own subjects and, at his request, an arrangement³ was made in 1821, under which the Dhar state transferred to the British government it right to the Allee Mohun tribute, in consideration of an equi valent, and the rajah of Allee Mohun agreed to collect th duties, and to pay to the British government an annual sun

⁹ Pol. Disp. to Judia, dated 4 Aug 1841. ² Parl. Return, April, 1851.

⁸ Treaties with Native Powers, Calcuits, 1845, 1 623. which amounts to 12,000 rupees. The rajah is a Hindoo. The population was estimated by Malcolm at 69,3844 The revenue 4 Parl. Return, appears to have fluctuated within thirty years, according to the management. The latest account gives it at 35,000 rupees,⁵ or ⁵ Foreign Letter 3,500%. The military establishment consists but of thirty form ladia, 6 Sept. 1848. horsemen and 100 sebundies.⁶ The ordnance is of very mode- • mad. rate extent, comprising only a single swivel.

ALLEE MOHUN -A town in Malwa, the chief place of " Malcolm, Mem. the petty district of the same name, but not the place of resi- of Central India, dence of the present rajah, who has fixed his abode at Rajpoor.2 2 Pol. Disp to Lat. 22° 12', long. 74° 24'.

ALLEH, in the British district of Poonsh, presidency of E.IC Ms. Doc. Bombav, a town on the left bank of the Kokree river, fifty mules north of Poonsh. Lat. 19 11', long. 74° 5'.

ALLEHGUNJ,1 in the British district of Furruckabad, 1 B.I.C. Ms. Doc. heutenant-governorship of the North-West Provinces, a town on the left bank of the Ramgunga river, eleven miles N.E. of Furruckabad. Allehgunj contains 5,383 2 inhabitants. Lat. 2 Summer N w. Prov. 105. 27° 33', long. 79° 45'

ALLEMBADY .- See ALAMBARAL

ALLIGAUM .- A town situate on the left bank of the river Bheema, in the British district of Anmednuggur, presidency of Bombay. Soon after the acquisition of the Deccard by the British, it was observed that the boreas of the south of India were rapidly declining in respect to the qualities constituting the perfection of the animal. In the hope of restoring the former character of the Deccan based, a government stud was established in this place in 1827; but though some good specimens were occasionally turned out, the impority proved greatly inferior to the horses imported from the Persian Gulf and the Cape. The establishment was now rfheless maintained for a series of years. Additional experience, however, resulted only in continued disappointment, and at length, in 1842, all hope of ultimate' success being then abandoned, the stud was ordered to be abolished. 1 ? Distant E. from Poonah thirty-two Bombey Military. miles." Lat. 18° 35', long. 74° 23'.

ALLIGAUM, in Hyderabad, or servitory of the Nizam, & R.I.C. M. Doc. town near the northern frontier, towards the British district Saugor and Nerbudda, on the northern declivity of the range of

April, 1851.

Indm, 4 Aug 1841.

Disp. 28 Sept. 1848.

mountains bounding the valley of the Taptee on the south. Distance from Ellichpoor, south-west, 71 miles; Aurungabad, north-east, 100. Lat. 20° 24', long 76° 53'.

E.I C. Ms. Doc.

ALLIPOOR.---A town in the native state of Borar, or territory of the rajah of Nagpore, distant south-west from Nagpore 50 miles. Lat. 20° 33', long. 78° 44'.

E.I C. Ms. Doc.

ALLIYARKA TANDA, in the British district of Hyderabad, province of Seinde, a town on the route from Hyderabad to Oomerkote. It is situate at the intersection of the two great routes from Hyderabad eastward, and from Cutch to Upper Scinde and the Punjaub. It has some manufactures, principally in cotton and dycing. Population 5,000. Lat. 25° 27', long. 68° 48'.

E I.C. Ms Doc.

E.I.C. Ms. Doc.

E.I.C. Ms. Dur.

ALLOOR. - A town in the native state of Berar, or territory, of the rajah of Nagpore, distant south-east from Nagpore 170 miles. Lat 19°.49', long. 81° 20'

ALLOOB --- A town in the native state of Hyderabad, or dominians of the Nizam, distant west from Hyderabad 29 miles. Lat. 17° 20', long' 78° 8',

ALLOWALLEEA.—A title belonging to certain Seik chiefs, whose possessions on the left bank of the Sutlej were confiscated by the British government in 1848, in consequence of the non-performance of their fendatory obligations during the Labore war.

ALLUMPOOR, in the British district of Midnapoor, presidency of Bengal, a town 30 miles north-west of Midnapoor. Lat. 22° 30', long. 86° 57'.

1 E.I.C. Ms. Dog

K.I C. Ms. Doc.

ALLYGUNJ.-Sco-ULLEEGUNJE. ALLYGURH.-A' British, district under the lieutenant-

governorship of the North-West Provinces. It is bounded on the north by the British district Bolundshuhur; on the east by the British districts of Budaon and Mynpooree; on the south by the British districts of Mynpooree and Muttra; and on the west by the British districts Muttra and Goorgaon. It lies between lat. $27^{\circ} 27' - 28^{\circ} 11'$, long. $77^{\circ} 32' - 78^{\circ} 47'$, and embraces an area of 2,149 square miles. Like the rest of the Doab between the Jumna and the Ganges, this district is gene rally level; but there is a prolonged elevation of surface in th centre, between the two great rivers. The crest of this elevation slopes to the south-east, as indicated by the respectiv

⁸⁸

ALLYGURH.

amounts of altitude on the course of the Ganges Canal, which is laid down along the ridge with a view to diffusing more effectually the benefits of urrigation on each side of it. Thus, at Chandaos, in lat. 28° 5', on the northern frontier, the elevation is 779 feet ;2 at Hurdooaguni, twenty-one miles farther to the * Cautley on south-east, in lat. 27° 56', it is decreased to 735; at Kooraoli, Append 1. 4. still farther in that direction, it falls to 648. The chief rivers are the Ganges, which touches on the north-eastern frontier, and the Jumna, on the north-western, both being navigable.3 The Coutley, ut Kalee Nuddy (east), which holds a very tortuous course, generally in a south-easterly direction, through the district, is not navigable higher than Khasgung, in the adjacent district of Budaon. It has been suggested, however, that this river might be rendered more extensively available for navigation⁴ by con- ⁴ Cautley, 19. necting it with the Ganges Canal.

The elimate of Allyghur is liable to much variation in the course of twenty-four hours; the thermometer being in winter, during the night, as low as the freezing-point, and in the course of the succeeding day rising to above 100° of Fahrenheit.*

The soil must be fertile, and in general well cultivated, as the land-assessment is proportionably greater⁵ than in most of ⁵ Statistics of the North-Western J royn ca. The country about Hatrass⁶ is " W. Prov 109 of Thorn, Mem. of a fine tract, and the immediate vicinity of the fort of Allyghur War in India, 18 especially fertile, in consequence of being saturated 6 with water † The staple alimentary crops are wheat, barley, millet, and pulse : rice is little cultivated. The chief commercial crops are indigo, cotton, tobacco, ind sugar.

The population, according to the ceasus of 1848, amounts to 739,356, of which number 815,619 are returned as Hindgos, and engaged in agriculture ; 336,150 Hindoos following other

* According to Tennant, " "from the beat 130" down to 30" is here the I Indian Rerange of the thermometer in the same day, which is probably greater than searches, il. S77. in any other part of the world Shout thus, perhaps, is an exaggerated statement, the loose expression of distressed feelings.

† Hamilton,' in one work, states that "the soil of Alyghur is fertile 1 Descript. of and very productive under proper cultivation," in another,² that, " the Bindostan, i. 402, northern and northern portion of this district, extend ag from Allyghur to the vicinity of Delhi, is one of the most desolate tracts in the Doab. Scarcely a tree is to be seen, but low dark jungle abounds " Thorn, " however, describes 3 110. that part of the country as fine ; and Garden, 4 in his remarks on the routes 4 232. there, generally mentions it to be partially cultivated.

supra, sec. li 18.

102, 401,

ALLYGURIL.

employments; 21,880 Mahomedans and others, agriculturists; and 65,684 non-agricultural. From this statement it will appear that the Hindoos vastly outnumber all other classes; but it is a noticeable fact, as being contrary to ordinary experience, that the majority of the Hindoos are non-agricultural. The following classification of the towns and villages of the district is obtained from the official statement prepared in 1848 ---Number containing less than 1,000 inhabitants; 1,782; ditto more than 1,000 and less than 5,000, 106; ditto more than 5,000 and less than 10,000, 4;* ditty more than 10,000 and less than 50,000, 3;† total, 1,895.

. The principal places will be found described under their respective names in the alphabetical arrangement.

At the commencement of the present century this territory was the principal scat of the short-lived power of the French adventurer Perron. Perron's force being either dispersed or destroyed in the campaign of 1803 (principally by the events of the siege of Allyghur and the battle of Delhi), its leader surrendered to the British. In 1804 the district suffered from the devastating incursion of Holkar, the Mahratta chief, who was, however, severely chastised, suffering the loss of his host of cavalry, which was surprised and cut to pieces by the Britishe under General Lake, at Turruskabad. An incursion, made in the next year by Ameer Khan the latan, had nearly a similar result; that freebooter losin; nearly all his followers, and himself escaping with difficulty across the Jamna. The widelyspread dangers which threatened the British power in India at the commencement of the Findarree and Mahratta war, in 1817, encouraged, among others, the chief of Hatrass, in this district, to revolt , but a vigorous bombardment of a few hours so shattered the place, that after a great number of its defenders were destroyed, a part of the survivors took to flight, and the rest surrendered the fortress,⁸ which was immediately dismantled. A complete pacification of the dustrict speeduly ensued.

⁷ Mem of Ameer Khan, 268. Thorn, Mem. in India, 447.

⁶ Prinsep, Fransact in India during Administration of Marquis of Hastings, I. 419. ¹ B I C. Ms. Doc.

² Garden, fables , of Routes, 4. ALLYGURH.¹—A fort in the British district of the same name, situate near the route from Agra to Delhi, and fifty-five miles² north of the former place. The vicinity is interspersed

+ Atrowiee, 12,722; Coel, 36,181; Hatrass, 22,903.-

^{*} Hurdoosganj, 5,942; Sasnee, 5,524; Puttee Oomdah Begam, 7,195 Abmednuggur, 6,740.

ALLYGURH.

with marshes and shallow pieces of water, which become so much swollen during the rains as to have rendered the place inaccessible,⁸ and consequently secure from attack, at that season. The outline of the works at the time of the capture by the British was a polygon, of probably ten sides, having at each* angle a bastion, with a renny or fausse-braie, well provided with cannon. Outside this line of defence was a ditch, above 100 feet wide, thirty feet deep from the top of the excavation, and having ten feet of water. Across this ditch was no passage but by a narrow causeway, defended by a traverse, mounted with three six-pounders. Perron, the French adventurer, who held the fort with a Mahratta force, made demonstrations, at the head of about 20,000 men, of an intention to give battle under its walls; but after a brief and weak resistance, fled to Agra. At day! ght on the 4th September, 1803, the British storming party took the traverse before its-guns could be discharged, and hurrying forward a twelve-pounder, blew in the first gate, being exposed during this operation to a destructive fire; and here the assailants suffered their chief. loss. The inner gates were subsequently blown in; and entrance having been finally made by forcing the wicket of another, the ramparts were mounted; and the place taken positi session of after a vig rous defence of an hour, furing which fifty-nine of the assail ints were killed (including six officers), and 206 wounded. Above 2,000 of the garrison fell, and many more, who had swum the ditch, were destroyed by the British cavalry, in attempting to fly across the country. As medal,4 India Military commemorative of the storming of the fort, was struck in 1851, London in the year 1851, and presented, under the sanction of the Queen, to the surviving officers and soldiers who took part in its capture. It was the principal depot of the French party in the Doab, and the captors obtained possession of large supphes of powder and shot, as well as of a quantity of small arms, accoutrements, regimentals made after the French fashion, some tumbrils loaded with Spanish dollars, 182 iron wall-pieces, and ninety-nine cannon, howitzers, and mortars. After the capture, the fort was insulated, by cutting away the

³ Thorn, Mem. of War in India, 10.3,

* Hamilton' states, "the fort is of a square form, with round bastions;" Gazetteer, 1 30, but in the plan annexed to the official document," describing the storm, relative to the the outline is as stated in the text.

91

² Bengal Papers Mahratta Wars in 1803, p 889.

⁵ Prinsep, Transacts. in India, 1, 418,

causeway and replacing it by a drawbridge; the entrance was strengthened by a ravelin, the ramparts lowered,⁵ a glacis and covered way added, and the interior cleared of numerous buildings which it, was thought might, interfere with the ŝ ٩, defence. 1 đ ... 3

The civil and fiscal establishments, as well as the military cantonment and bazaar,⁶ are located towards Coel, a short distance south of the fort.

In 18447 a proposal for converting the fort of Allyghur into a jail for 1,400 prisoners was sanctioned; but in 1847,⁶ in consequence of the alleged unhealthiness of the fort, arising as well from its construction as its position, it was determined to abandon the undertaking.

Elevation above the sea 740 feet.* Distance S.E. from Delhi, eighty-four miles; N.W. from Calcutta, 803. Lat. 27° 50', long. 78° 8'.

ALLYPOOR,¹ in the British district of Futtehpoor, lieutenant-governorship of the North-West Provinces, a village on the route from Cawapore to the town of Futtehpoor, and six miles north-west of the latter.2 The road in this part of the route is good ; the country level, an i partially cultivated. Lat. ς.e 25° 57', long. 80° 50'.

ALLYPOORA,¹ or ALIPORA, in Bundelcund, a jaghire or feudal possession, named after its principal place. It lies between lat. 25° 8'-25° 21', long. 79° 14'-79' :4'. It is bounded on the north by the British district Humerpoor; on the east and south by the lapsed state of Justpore; and on the * D'Cruz, Political west by the native state of Jhansee ; and is estimated 2 " to comprise an area of eighty-five square miles, and to contain twentyeight villages, with a population of 9,000 souls" The revenue of the jaghire is estimated at 45,000 rupees (4,5001.), and the jaghiredar, or dewan as he is called, is stated to maintain t small force of seventy-five infantry. The grant was made in 1808 to the chief found by the British authorities in posses sion, and whose descendant now holds the jaghire.

> ALLYPOORA, or ALIPORA, in Bundelcund, the pris cipal place of the jaghire or feudal possession of that name situate on the route from Qwalior to Chutterpore, 100 mile

Gardon, Tables of Routes, 4.

India Judicial Disp 81 July, 1844 8 Id. 19 Jan. 1848.

1 EIC. Ms. Doc.

² Garden, Tables of Routes, 81.

LIO Me Due

Relations, 54.

E.I.C. Ms. Doc.

* Cautley, Prolongation of Gang's Caual, App. ii. 4.

^{*} The elevation of Coel, about two miles lower down the slope of th country, is 734.1

S.E. of the former, 24 N.W. of the latter. Lat. 25° 10', long. 79° 24'.

ALLYPOOR PUTTEE, in the British district of Myn- El.C. Ms. Doc. pooree, lieutenant-governorship of the North-West Provinces, a town on the route from Cawnpoor to Coel, 76 miles southeast of the latter. Lat. 27° 20', long. 79° 13'.

ALMACOOR, in the British district of Kurnool, presi- E.I.C. Ms Doc. dency of Madras, a town on the route from Kurnool to Guntoor, 38 miles east of the former. Lat. 15° 52', long. 78° 40'.

ALMELEH, in the British district of Sholapoor, presidency EIC. Ms Doc. of Bombay, a town situate five miles from the right bank of the river Beemah, forty-four inites, south-east of Sholapoor. Lat. 17° 5', long. 76° 16'.

ALMORA,1* the principal place of the British district of 1 EIC Ms Doc. Kumaon, within the territories subject to the " neutenantgovernorship of the North-West Provinces, is situate on the Heber, Narrative crest of a ridge which runs from east to west, and consists 494 principally of one street, three quarters of a mile Long, form- Austic Res. ing two bazaars, divided from each other by Fort Almora, and Statistical Sketch by the site of the ancient palace of the rajshs of Kumaon, now occupied by a jail. Detached houses, chiefly inhabited by Europeans and Brahmins, are scattered along each face of the mountain below the town. The houses have each a ground story of stone, and that part in the trading quarter of the town is occupied by a shop. The upper stories, of which there are sometimes two, are constructed of timber, and are covered with a sloping roof of heavy grey slate, on which small stacks of hay are sometimes piled for winter consumption. The stone-built story is generally whitewashed, and tricked out with grotesque paintings. ; The main street, secured by a gate at each end, has a natural pavement of slate-rock, and is kept in very neat order. At the western extremity, and immediately adjoining the town, are the lines of the regular troops, and in the rear of them the fortification called Fort Moira. The defence on the north-eastern side is a small martello tower, called St. Mark's. There are several Hindoo temples, but none menting particular notice. The Cutcherry, or public office of the district, is at Almora, but the houses of the civil

E I C. Trigon.

Survey.

Assatic Res. ,of Kumaon.

^{*} According to Traill, " "Almora is said to have been so named from the "As. Res. Ivi. 208. abundance of wild sorrel (Almori) which grows in its vicinity."

officers are at Hawelbagh, five miles north of it, and there the provincial battalion is stationed. This town, which had been fase decaying under the Goorka sway, has much improved since it has become a British station.

At Sittolee, close to Almora, was fought the battle which decided the fate of the war between the British and the Goorkhas. In advancing to the attack, the British had to cross by ford the river Kosila, flowing at the bottom of a deep ravine. Having accomplished the passage, the heights and town of Almora were successively carried in the most rapid and brilliant manner, and the result was the conclusion of a convention,² by which the whole of the district of Kumaon was ceded to the British. Elevation above the sea, of Fort Moira, 5,520 feet;³ of the town, 5,337. Distance N.W. from Calcutta, by Lucknow and Bareilly, 910 miles. Lat. 29° 35', long. 79° 42'.

ALOT.—A town of Malwa, in the native state of Dewas, distant north from Oojein thirty-two miles. Lat. 23° 44', long. 75° 34'.

ALSIR, m>the in poot state of Biksneer, a' small town situate about two miles north of the route from Ruttungurh to the town of Bikaneer, and sixty-five miles east of the latter. Lat 27° 56', long. 74° 22.

ALUKNUNDA.1-A river in the territory of British Gurhwal, formed by the junction of two considerable streams ; the Doulee, flowing from the north-east; the Vishnoo or Bishenganga, from the north-west. The confluences of those rivers is at Vishnooprag, in lat. 30° 33', long. 79° 88', where at the end of May, when the mountain-streams are fullest, Raper found the Doulee to have a breadth of about thirty-five or forty yards, with a rapid current, and the Vishnoo a breadth of twenty-five or thirty yards, also with a rapid current. The elevation of the confluence above the sea is 4,743 feet. The Aluknunda, or united stream, flows south-westward for thirty. four miles to Kurnprag, where it on the left side receives the Pindur, a considerable river flowing from the east. From that confluence it flows westward sixteen miles to Roodurprag where on the right side it receives the Mundagnee, anothe considerable river, having a direction from north to south, an coming from the celebrated fane of Kedarnath. It thenc 94

² Prinsep, Trans. in India, i. 156.

⁸ As. Res. xiii. 306.

E.I C. Ms. Doc.

E I C. Ms. Doc. Boileau, Rajwara, 187.

EIC. Ms. Doc.

⁹ As. Res. ai 518 - Raper, Survey of the Ganges.

.

takes a direction south-westward for thirty miles, passing by Streenuggur, the capital of Gurhwal, to Deoprag, where on the right side it is joined by the Bhageerettee; the stream from this confluence downwards being called the Ganges.⁸ Bhageerettee rushes with great force and rapidity down a Survey of the steep declivity, roaring and foaming over large rocks scat- Ganges. tered over its bed. Its breadth is 112 feet, and it rises forty feet during the melting of the snow. The Aluknunda, flowing with a smooth unruffled surface, gently winds round the point of confluence. It is 142 feet in breadth,* and rises forty-six feet at the same period. The breadth of the . united stream is 240 fect. The Aluknunda abounds4 with fine 4 Roper, ut supra, fish, some of which, of the rohu (Cyprinus denticulatus) 401, 494 species, are four or five feet in length; another kind, called soher, a beautiful and finely-flavoured fish, attains the length of six or seven feet. Gold⁵ in small quantities has been obtained ⁵ Moordroft, by searching the sands of this river; but the remuneration Travels in Himalavan Proresulting has been so scanty that the search is nearly vinces, i. 7. discontinued.

ALUMKHAN, in the Daman division of the Punjab, a town situated on the right bank of the Indus, distant north-west from Mooltan, forty-eight miles. Lat. 30° 25', long 70° 49'.

ALUMPARVA, in the British district of Chingleput, pre- EI.C. Ma Doc. sidency of Madras, a town on the coast of Coromandel, thirty miles south of the town of Chupgleput. Lat. 12° 17; long 80 '6'.

ALUMPOOR .- A town in the native state of Hyderabad, or ELC Ms. Doc. dominions of the Nizam, situated on the last bank, of the Toongabudra, distant east from Kurnool seven miles. Lat: . 15° 52', long. 78° 11' *

ALUNG .- A town in the Guicowar's possessions, in the ELC. Ms. Doc. peninsula of Kattywar, under the political management of the presidency of Bombay, distant south from Gogo twenty miles. Lat 21° 23', long. 72° 9'.

ALUNIAWAS, in the Rajpoot state of Joudpore, a village Boileau, Rajwara, on the route from the town of Joudpore to that of Ajmeer,

The ³ As. Res xi. 489—Raper

149, 219.

^{*} Hardwacke' represents the width of the Aluknunda at Sireenuggur, ' As. Res. vi. 335 fifteen miles higher up the stream, to be about eighty yards, and its depth -Journey to Sirenagur. from ten to twenty feet.

ALV-ALW.

and twenty-two miles west of the latter. It has 600 houses, the inhabitants of which are of notoriously bad character. Lat. $26^{\circ} 32'$, long. $74^{\circ} 24'$.

E.I.C. Ms. Doc.

ALVAR TINNEVELLY, in the British district of Tinnevelly, presidency of Madras, a town on the right bank of the river Chindinthoora, nineteen miles south-east of Tinnevelly. Lat. 8° 36', long. 78°.

ALWUR, or MACHERY.¹-A Rajpoot state under the control of the governor-general's agent for the states of

I EIC. Ms. Doc.

² Trig Survey Report.

³ Journ As Soc Beng 1838, pp. 109, 110----Colvin on the Ancient Canals in the Delhi serritory.

¹ Description of Hindostan, 1. 395.

Rajpootana. Tijarra included, it may be described as bounded on, the north by the British district of Goorgaon and the native district of Kot Quasin; on the east by Goorgaon and the territory of Bhurtpore; on the south by the territory of Jeypore; on the west by the same territory and that of Jhu;hur; and lies between lat. 27° 4'-28° 13', long. 76° 7'-77° 14'. It is about eighty miles in length from north to south, and sixty-five in breadth. Its area is stated to be 3,573 square miles.² The valley into which falls the principal drainage of this tract may, on the following grounds, be taken to have an elevation, of at least 900° feet above the sea. Å۵ the Saubie Nullah, which discharges the redundant water during the rains, flows across the northern frontier, and there joins the Hansuti Nullah, its contents are ultimately conveyed to the Jumna³ at Delhi. The length of course, from the northern fronties to the point of discharge into the Jumns at Delhi, is about a hundred miles; and if the fall of the channel be assumed at a foot per mile, which is a fair average estimate, the total decrease of elevation in that distance will be about 100 feet; and, consequently; at the northern frontier it; will be higher to this extent than the Jumna at Delhi, where that river has been accertained to be about 820 feet above the sea. More 'southerly is a torrent," the Dadur Nuddee, which,

* In "Bengal Papers relative to the Mahratta War in 1803," p. 40, in the plan of the battle of Laswaree, it is called the "Mahnus Ny." Hamilton calls it Laswari river, from its flowing by the village of that name, the scene of the complete defeat of the Mahrattas by General Lake. The last-named authority thus describes it: '--- "The Laswaree rives has its source in the Macherry country, about four miles west of Nirae poor; from whence it proceeds through Acberpoor ghaut, by Mahoor and Bambolee, to Laswaree. Near Malpoor an embankment has been con commencing near the western frontier, holds a course east: wards, crossing the eastern frontier into the territory of Bhurtpore. The surface of the country is generally rugged, rocky, and hilly, with summits attaining a greater or less degree of elevation.

Alwur fort is 1,2004 feet above the more depressed tracts, "Jacquemont, vi. or more than 2,000* above the level of the sea. The hills for Trans of the Geol. the most part form continuous ranges, inclosing valleys, or Soc. 2nd series, I. rather plains, of small extent, from which in many places Preser's Journey insulated peaks and clusters of peaks rise abruptly, each sug- from Delhi to Bombay. gesting by its sharp outline the notion of a tooth. These peaks are ranged an lines stretching from north-east to southwest, and appear to be fragments of the vertical strata, which, in places less broken, form the continuous ridges inclosing the valleys. In some places, instead of the precipitous peak,

\$

structed across the bed of the river, and the current is conducted by numerous watercourses to; the interior of the raja's country. The former direction of the Laswaree stream was by Neano and Ketwaree, through the Ploundah Pass, to Koh, where it was lost; but it now seldom passes Deeg, and could never, except during uncommonly heavy raise, that reached Bhurtpore. In November, 1806, the stream of Laswaree was only one foot deep, and the raja being desiress of monopolizing the, whole, without allowing any to proceed to the Murtpoor country, a dispute ensued, which could only be settled by the interference of the British government.", This dispute, it may be added, was long protracted, having been finally adjusted only in 1838.2 The stream is now called the Rooparail. 2 Pol. Diep. to In the map accompanying Tod's Annals of Rejasthan, and engraved by Walker, it is represented as terminating in & this or small lake, near Deeg. Deeg is described by Thoras as nearly surrounded by marshes and lakes, a Mem. of War in and almost inaccessible to an enemy most part of the year, and in the India, 418 official account' of the battle of Deeg a jhil and a swamp are mentioned, I Part fill of Apin which numbers of the routed Mahrattas perished. Jacquemont, who pend. to the Notes crossed the stream near Dadur, also describes it as a lutile river which William, 15 Dec. descends gently to the Lake of Deeg (une petite rivière qui descend lente- 1808) relative to ment an lao du Digue).

* Fraser' says, " The fort of Alwur is situated on the loftlest of these. Mahratta empire, hills, and may be 1,200 feet above the plane; the highest of the rest do s vi. 346. not rise above 1,000 feet; but in general they are lower." Jacquemont," 1 Ut supra, 146. without actual measurement; assigns them an elevation scarcely exceeding " vi 344, 345, 413. 300 feet. "Je no les ai pas mesurés, mais cèpendant j'estime qu'ils s'elévent d'une centaine de mètres au dessus de la plaine," But as this traveller was near-sighted, estimates made by him, on such grounds, can be little depended on.

845.

India, dated 6 Feb. 1839.

the late transactions in the

416.

7 vi. 846.

B Description of + Hindostan, 1 894; Memoir of a Map of Hindopstan, exix.

Tables of Routes, 149, 146, 269.

9 Praset, ut supra, 145.

⁸ Ferishta, i. 256,

s Jacquemont, vi. rounded hills, nearly segments of spheres, rise isolated⁵ from the plain, or from the surface of the valley. Each of these eminences is usually surmounted by a small fort. The forma-" Id. vi. 418, 416. tion of these hills" is generally quartz, mica and other slate, arranged in nearly vertical strata, and in some places overlaid with argulaceous rock or sandstone.

> The formation at the fort of Alwur is represented by Jacque- . mont as granitoid, . The plains and valleys are much cut up by watercourses; and water is generally obtained near the surface by digging. The soil, though sandy, is capable of high cultivation. The vicinity of Rajpoor, near the southern frontier in particular, 18 described by Jacquemont as remarkable for fertility and high culture. " The plain is richly culti- " vated, and well shaded with several varieties of frees, that * mark the situation of the walls around which they, for the most part, graw. The barrenness of the mountain-slopes makes the verdure of the plan appear the more delightful, and prevents any feeling of satiety or monotony, which might result from the view of an immense plain admirably cultivated to the verge of the horizon." Hamilton,⁸ following Renuell,⁹ describes the territary of Alway'as woody; but, with the exception of the culdvated trees observed by Jacquemont as flourishing about the wells and villages, neither that writer nor Fraser mentious woods in their accounts of this territory ; nor are they noticed in the remarks made by Garden¹ on the state of the country lying along the routes which he describes. Indeed, as the plains and galleys are represented to be cultivated, and the hills? " little covered with her bage of any sort," if woods exist in this tract, they ought probably to be looked for in the parts hitherto unexplored.

From native record," indeed, it appears that the country was wooded previously to 1265, in which year Gheias-ood-deen Bulbun, the Turk sovereign of Dellii, overran it, and having put 100,000 Mewattia to the sword, caused his army to cut down the woods for a circumference of 100 miles. It is stated that the tract thus cleared proved excellent arable land, and became well cultivated.

Our knowledge respecting the zoology of the country ap pears to be confined to the scanty information afforded by th Rao Raja4 to Von Orlich, that, should Je visit it, he would "Travels in India, meet with tigers, wild swine, and antelo 🚓 🥗

The inhabitants, under the name of M. aatti, are described by Rennell⁵ as "most savage and brutal," and he adds, "Mewat is so famous a nursery for thieves and robbers, that cxx. parties of Mewatti are taken into puy by the chiefs of Upper Hindoostan for the purpose of distressing the countries which are made the seat of warfare." As lite as 1807, the Mewattis gave much trouble to the neighbouring British distructs, and so infested⁶ the vicinity of the military cantonment i.ear Rewari, ⁶ Hamilton, Desthat none could venture from the lines without an escort. They even attacked the town of Reward, though only three miles from the cantonments held by three battalions. Of late, however, probably from the increased influctce of British supremacy, their character appears to be consulgrably improved, and to be far less turbulent and sanguinary than that of the greater part of the population of Ireland. Fraser, who about the year 1820 traversed the country through almost its whole length, and Jacquemont, who took uearly the same route in 1832, received, no molestation, though the latter appears to have been rather decountenanced by the rajah, in accordance with his then usual conduct towards Europeans.7 The marked 7 Jacquemont, vi. displeasure which the Governor-General and other British authorities have shown to the Reo Raja, in consequence of this ostentatiously-displayed aversion to the natives of Europe, appears to have produced an amendment in his conduct, as, in 1-13 1. acted with great politeness to Von Orlich,⁸ and cor- ⁸ Travels in India. " ... J monted him to visit Alwar. - .

The population of the Alwur state is computed at 2-9,000 9 Statistical The annual revenue of the Rao Raja is estimated by Colonel States. Sutherland at 180,0007.; but he has been constrained by the Butish government, with reference to a engagement concluded in 1826, to grant an annual allogance,1 and certain 1 Treaties with districts in Tijarra, to an illegitimate son of his uncle and pre- 708 The grant, however, is understood to have lapsed, Bengal and Agra Guide, 1841, vol. il. decessor on the failure of direct heirs on the part of the chief of Tijarra. part in 2008. Jacquemont,² who" saw a muster of the troops or followers of ² vi. 848. the Rao Raja, computed their number at 80,000: of these not more than a fourth had arms, such as they were, the best

⁶ Memoir of Map of Hindoostan,

cription of Hindostan, 1. 896.

\$55.

ii. 12,

Papers, Native

Native Powers, I.

of them being muskets rejected from the British service as a damaged. The men, generally natives of Oude, were ill paid, and in all respects badly treated. Never had he seen more wretched troops; and he adds, that a few hundred horsemen of Runjeet Singh would find no difficulty in putting them all to the sword. It is ascertained, however, from official documents that the entire force of the rajah amounts to about 4,000 cavalry and 3,000 infantry, irrespective of Sebundies employed for the purposes of police and the collection of the revenue. Of these there are about 5,000. The rajah is also stated to possess about 360 cannop (50 of them, however, unserviceable), and 500 camel-swides. He is bound to assist the East-India Company with his entire force in the event of war.

The principal places, Alwur, the capital and the residence o the Rao Raja; Macherry, the former capital; Tijarra, an others, are noticed in their respective places in the alphabetical arrangement.

The principal military routes and Iroin Dilhi, by Rewari, through Alwur and Rajgurh to Nusseerabad, another route in the same direction, but passing farther east⁴ through Ferozpore and Ramgurh; another, from north-east to south-west, from Muttra to Nusseerabad, by Rajgarh; another, from east to west, from Muttra to Alwur,⁴ and subsequently taking a south-westerly direction into the territary of Jeypore. There are several cross-routes of less importance

The Mewattis played a prominent and important part in the time of the early Mahomedian kings of Holm, making pre datory inroads even to the gates of them, making pre datory inroads even to the gates of them capital, until th fearful chastisement inflicted, as already mentioned, by Gheias ood-deen Bulbun in 1965. Early in the fifteenth century the ventured again to brave the power of the sovereigns of Delh but, in 1429, they here subdued by Mobarik Shah. Abou 1720, the rajah of Amber, or Jeypore, taking advantage of the distracted state of the empire of Delhi, wrested from it several possessions,⁶ including Mewat, or the country of the Mewattis, of which the present state of Alwur, or Macherry, is part. Pertaub Singh, who held Macherry as a jaghure from the ruler of Jeypore, samsted Nujuf Khan, the ostensible commander-inchief of the emperor of Delhi, to expel the Jauts from Agra7 in 1774, and on that event received an imperial sunnud, or

⁸ Garden, Tables of Routes, 142. ⁴ Id. ib.

⁶ Id. 265,

⁶ Tod, Annals of Rejasthan, i, 409,

⁷ Rennell, Mem. of a Map of Hindoostan, Cuiz.

ALWUR.

grant, constituting him Rao Raja of Macherry, to be held directly from the crown, and independently of Jeypore. The " Tod, Annals of Rao Raja soon after wrested⁹ the fort of Alwur, and some Rajasthan, il 374. other places, from the rajab of Bhurtpore. Towards the close to the House of of the last century, nearly the whole territory was overrun by ing to East, Indian the Mahrattas, who conferred some parts of it on the well- affairs (financial and political state known adventurer George Thomas,¹ and employed him in of India, 1798-1805), ordered to enforcing their power over the rest. On the 1st November, be printed, 30 1803, this territory was the scene of a signal triamph of the June, 1806, p. 16. British arms. General Lake, in purpose of a division of Scint. of Thomas, 26, 27, dia's army, came up with it near the village of Laswarree. consisted of seventeen regular battalions of infantry, mustering nine thousand strong, and between four and five thousand cavalry, with seventy-two pieces of anullery. This was attacked by the British general under great disadvantages; but after one of the most obstinately-contes ed and sangunary actions on record, he succeeded in gaining a complete and brilliant victory.2 Two thousand of the enemy were taken *Papers presented prisoners, and by far the greater part of the remainder de Commons from stroyed on the field of battle, the victors capturing the guns of the East-India Gompany, relative the Mahrattas, and forty-four stand of colours, together with to the Mahratta all the enemy's baggage, ammunition, and treasure. On the War, 223. conclusion of peace, in 1803; Tijarra³ and some other districts War in Indue, 212. were made over by the British government to the Rao Raja Relation between of Macherry, in consideration of services performed during the the British Gowar, and a treaty concluded between him and the East-India Native States, 97. Company, providing-1st. Permanent friendship between the "contracting parties 2nd. That the friends or enemies of one party should be considered also those of the other. Srd. That the East-India Company should not interfere in the government of the Rao Raja. 4th. That in case of invasion of the country lately acquired by the East-India Company, the Rao Raja should assust to repel it with his whole power, and all his forces. 5th. In case disputes should arise between the Rao Raja and any other power, that they, in the first instance, should be referred to the East-India Company, which, in case redress should be denied to the Rao Raja by the party offending, was bound to enforce it, the expense of such a measure being borne by the Rao Raja. 6th. That the army of the Rao

Raja, auxiliary to the forces of the East-India Company, should

Commons, relat-It ^{\$0, \$5.}

ALWUR.

be bound to act according to the advice of the English commander. 7. That the Rao Raja should not admit or entertain in his service any Europeans without the consent of the Company's government. In the war with the Mahratta leader Holkar, the predatory attacks of the Mewattis caused some inconvenience and loss to the army of Lord Lake. In spite of every precaution, they constantly succeeded in making booty⁴ , of numbers of camels and horses, and murdering such men as ventured from the camps singly or in small parties. Still, notwithstanding the lastlessness of their people, the conduct of their rath was considered so satisfactory to the British governis ment, that, m 1805, it granted to him an additional territory out of that resumed⁵ from the migh of Bhurtpore, in consequence of his treachery during the war with Holkar. In many instances, however, the Rao Reias, though deeply indebted to the generosity of the Entish authorities, have shown little cordiality towards their benefactors, and occasionally energetic incasures have been necessary to coerce or chastise them. The Rao Raja having in 1803, made an embankment across the Mahnas Ny, or steam running by Laswarree, and thus prevented the water from flowing into the Bhurtpoor territory where it served extensive purposes of irrigation, the Britisl government interfered," but the dispute, as already mentioned was, not finally settled till after the lapse of many years. I. 1812, the Rao Raja commenced hostilities against the state of Jeypors, and seized two forts, with the territory belonging to them, though such aggression was in direct contravention of his treaty with the East-Indua Company; nor did he, when required, make restitution, until a British force advanced within a day's march of the capital, when he reluctantly yielded.7 In 1826, Lord Combermere marched against Alwur, in consequence of the refusal of that state to give up certain persons charged with an attempt to assussinate Ahmed Buksh Khan, the newaub of Ferozpore, but the Rao Raja, by ultimate, though somewhat, tardy compliance," averted the danger with which he was threatened. In 1531, discovery was made of a negotiation by which the Rao Raja preposterously sought to become anew the wassal of the weak state of Jeypore, and soon after his refusal to redress some wrongs done to the

⁴ Thorn, Mem. 328, 329.

⁵ Papers presented to the House of Commong, relating to Eest-India affairs, ordered to be printed, 19 June, 1806, p. 105.

⁶ Hamilton, Description of Hufdostan, 1, 397.

 ⁷ Sutherland, ut supra, 98.
 Prinsep, Trans.
 in India under the Marqués of Hastinga, i 18.
 ⁸ Sutherland, Pol. Relations, 99.

nawaub of Ferozpore, was punished by the infliction of a fine by the British government.

The improved conduct of the Rev Raja towards Europeans has been adverted to, and other instances of similar character are not wanting. An experiment of great interest, not only to Alwur itself, but to the states of Rajpootana generally, and even to the British government, was commenced in this principality a few cars since, and is still in progress. The Rad Raja becoming dissatisfied with the administration of the old and hereditary servants of the state, and the condition of his finances, and from his proximity to the Della territories, seeing and hearing much which led him to conclude that affairs were there managed in a manner much more conducive to the interests both of the government and the people, called to hit assistance some of the revenue and judicial officers from the Butish service, the principal of whom had filled the office of sheristadar under different commissioners at Delhi, and subsequently became the head fative officer under the sessions judge. This person was appointed dowan of Alwur, and others brought up in the same departments with himself were selected to perform, under his control, the duties of most, if not all, the civil offices of the government? By the exertions of this " Pot. Disp. to minister many important reforms are stated to have been March, 1848, p 4. effected. The farming system has been abolished; the practice has been introduced of supporting the military establishments by cash payments instead of assignment of lands. A vigilant examination of accounts, and superintendence of the collecting officers, has been adopted ; and by these means the revenue, which previously fell more of the expenditure to the exent of two lacs per annum, has been increased to three and a half beyond former collections. Revenue and police duties have been separated, and the administration of justice has been divided into civil and criminal departments.

Sircar Alowr, or Alwur, is mentioned in the Ayeen Akbery 1 ii. 46, Appendix. as furnishing 6,511 cavalry, 42,000 infantry, and a revenue of 995,805 rupees

ALWUR.1-The capital of the Rajpoot state of that name, of Thomas, 29, 2 Transacts of situate at the base of a rocky range of quartz and slate, and Geo Soc and ser. estimated by Fraser⁹ to rise 1,200 feet above the adjacent 1885, p. 146-

India, dated 1

I E I C. Ms. Doc. Franklin, Mem. Delhi to Sombay.

ALY-AMA.

country. It is an ill-built town, of no great size, and is sur-³ Jacquemont, vi. rounded by a wretched mud wall,³ with gates defended by bastions. Within the inclosure are temples, erected by the Hindoo inhabit ints, but in a style unitated from Mahomedan structures. The palace of Rao Raja, which is surrounded by a small garden, is of cubical shape, having its wall pierced with a great number of small windows, and covered with rude and guaring paintings, representing the fights of elephants, processions of the chief and his court, and scenes drawn from Hundes mythology. On the summat of the mountain is a fort, huit in a very ornamental style, and serving as a retreat for the Rao Raja in the sultry season, and as a place of refuge in time of danger. The wall of ver town extending up the storp to is of the mountain, incloses also the fort. At the foot of the mountain a very · deep tank was excavated by the late Rao Raja, and meat it he built a pavision of white marble, of great size, and in a very elegant and highly funshed style Troops may obtain supplies and water in abundance here. Distance S W from Delhi, by ⁴ Garden, Tables Ferozpore 110 miles,⁴ by Bewari 108; N.W. from Calcutta, rid Muttra, Agra, Etawah, and Allahabad, 600 miles. Lat. 27°, 34, long. 76° 40'.

of Routes, 142.

844.

E I C. Ms. Doc.

E.I.C. Ms. Doc.

EIC Ms. Doc. Garden, Tables of Routes, 284.

E.I C. Ms. Doc.

BIC, Ms. Doc.

² Garden, Tables of Routes, 233.

dency of Mairas, a town on the left bank of the river Geondar, twenty-two tailes west of Rangiad. Lat. 9° 17, long. 78° 32'. AMAIN, or AMYNE, is the territory of Gualior, or possessions of Scindia's family, a town near the wit bank of

ALTUNNOOR, in the British district of Madura, presi-

the river Sudh; forty miles It of Gwahor fort, sixty-five W. of Galpee. Lat. 26° 20', long 78° 52'. AMAIT, in the Rajpoot state of Oodeypore or Mewar, a

town on the route from Neemuch to Joudpore, 90 miles N.W. of former, 102 S.E. of latter. It is situate in a fine " valley, nearly surrounded by fails; is walled, and has a good bazaar. Lat. 25° 15', kong. 73 58'.

AMALLAPOORUM, in the British district of Rajahmundry, presidency of Madras, a town in the delta of the Godavery river, twenty-four pice S.W. of Coringa. Lat. 16° 84', long. 82° 4'.

AMANIGANJ,¹ in the district of Sultanpoor, territory of Oude, a village on the route from Lucknow cantonment to Partabgarh, seventy miles² south-east of the former, forty 104

north-west of the latter. About 500 people frequent the market held here, and much cotton is purchased from traders, who bring it on bullocks or carts. Water is abundant, and supplies may be had. The road in this part of the route is good Butter³ states the population at 300, all Hinduos, Lat. ³ Topography of 26° 21', long. 81° 36'.

AMARAH,1 in the territory of Oude, district of Bains- 1 EIC. Ms. Doc. warra, a village near the left bank of the Ganges, on the route from Cawnpore to Pertabgurh, thirty-nine wiles² south-east of ² Garden, Tables the former. Lat. 26° 4', long 80° 56'.

AMARAKANTAK,1* in the Bistish district of Ramgurh, 1 E 1 C. Ms. Doc. territory of Saugor and Nerbudda, under the lieutenant-governorship of the North-West Provinces, a famous Hindoo shrine on a jungly table-land, crowning a mountain of considerable elevation. According to the account received by Blunt from some intelligent Brahmins who had visited the temple, at is situate in the midst of the table-land,² and is a building about 2.As Res. vii 101 forty feet high, containing a great number of images, mostly Journey from representing Bhavani or Parbati, considered by the Brahinins 'Chunargurh to as the consort of Siva, and worshipped 'here with unusual fervour. Close to the temple is a basin, inclosed with masonry, and about eight yards long and six wide, whence flows water, considered by the natives the head of the Nerbudda; and according to an improbable statement, the head-water of the Son issues from the same basin, in an opposite direction # According to the more probable account of Fieffenthaler, the Sou rises half a mile from the basin." This place is one of considerable resort for Hindeo pilgraps though the surrounding country is in general a wild and nearly pathless jungle, regarded 3 * As. Res. vi. 96by the natives as the "abode only of wild beasts, demons, and a Route from savage Goonds." The spot, formerly the subject of conflicting Chunargurh to Yernagoodum. claims, was adjudged within the British territory, in 1826, by

Oudh, 115,

of Routes, 129

Yernagoodum.

858. ² Tieffenthaler, Hindustan, i. 298, ⁸ Central India, ⁴ Gazetteer, fL ü. 146.

^{*} Amerakantak of W.lson, ' from Amara, "immortal," and Kantaka, I Sancrit Dict. "thorn," or, perhaps, "point" The shrine and river head are situate on a bosky³ hill top. Omerkantak of Malcoln,³ Omerkuntue of Beschreibung von Hamilton 4

⁺ Spry' says, "a small cistern, presided over by a fakeer, on the top of 1.5. this mountain, is common to both these rivers [Nerbudda and Son]. Bamboo pipes, pointing east and west, give direction to the primitive Modern India, waters of these two great streams."

AMA-AMB.

the treaty of Nagpore. Though only 120 miles south-east of b the British station of Jubbulpore, it has been so unperfectly ! explored, that no tolerable approximation has been made to a ascertain its elevation above the sea. According to one estiinste,⁴ it is 5,000; according to another, more probable, 3,500 i feet.5 The height, however, is sufficient to render the climate ! much cooler than in the country about Jubbulpore, which has a an average elevation of 1,500 feet above the sea. At Amara- : kantak the temperature seldom exceeds 95" at the hottest time a of the year. Lat. 22° 40', long. 81° 50'.

4 Bengal and Agra Guide, 184% vol ii part i 323. ⁵ Spry, ut aupra, 1i. 145.

⁶ Bengal and Agra Guide, 1849, vol. ii. part i. 338.

R.I C. Ms. Doc.

AMARAPOORA.-See UMMERAPOORA.

AMARPATANI A town in the native state of Rewah or Bagheleund, distant south-west from Rewah twenty-four miles. Lat 24 18', long. 11° 3'.

E I.C. Ms. Doc.

E.I.O. Ms Doc.

AMARPOOR. A town in the native state of Nepal, distant south-east from Khatmandoo 113' miles. Lat. 26° 47', long. 86° 47'.

AMBA,-A town in the native state of Indore, or possessions of Holkar, distant S.W. from Indore ninety-six miles. Lat 21° 25', long (75° 16'.

AMBA .-- A river rising on the western declivity of the Western Ghauts, shout lat. 15° 40', long. 73° 23', and flowing first south-westerly for twenty miles, and then north-westerly thirty, falls into she Indian Ocean about lat. 18° 50', loug 78°. *•

AMBA BHOWANNEE - A town in the Rajpoot state of Gedeypoor or Mewar, distant south-west from Oodeypoor sixty-one miles. Lat. 24° 22', long. 72° 51'.

AMBAGUR -A town in the native state of Berar, or territory of the rejuh of Nagpore, distant north-east from Nagpore thirty-nine miles. Lat. 21° 29', long. 79° 40'.

AMBAH.-A town in the native state of Hyderabad, or dominions of the Nizam, distant N.W. from Hyderabad 167 miles. - Lat. '18' 44', long. 76° 80'.

AMBAITA, or UMBUHTUII, in the British district of Subarunpoor, heutenant-governorship of the North-West Provinces, a village on the route from Kumial to Suharunpoor, and fifteen miles south-west of the last-mentioned place. It is situate in a level and cultivated country, well supplied with water. The road in this part of the route is in general very 106 .

E.I.C. Ms, Doc.

B.I.C. Ms. Doc.

E.I.C. Ms Doc.

EIC. Ms Doc. E I.C. Trigon. Surv. Garden, Tables of Routes, 221.

good, but much under water during the rainy season. Distance N. from Calcutta 995 miles. Lat. 29° 51', long. 77° 24'.

AMBALA .--- See UMBALLA.

AMBEANHULLY, in Abb district. of North Canara, pre- Indua Public sidency of Madras, a village near the Darmany Ghaut, on the 1847. road from Dharwar to the port of Coompta, where a toll has been established for the purpose of keeping the road over the ghaut in good repair. Lat. 14° \$1', long. 74° 37'.

AMBER, 1* in the Rajpoot state of Jeypoor, a decayed city. 1 EIC. Ms Doc. four miles north-east of the city of Jeypoor. It is situate on the margin of a small lake,² in a valley or rather basin, on all * Heber, 11, 12. sides surrounded by hills; and its temples, houses, and streets are scattered among numerous ravints, furrowing the slopes of the surrounding hills and opening on the lake." Those streets, intricate and gloomy by site and the shade of numerous trees, are now nearly uninhabited, except by ghastly Hindoo ascence, with their hair in elf-knots, and their faces covered with chalk, sitting, naked and hideous, amidst tombs and runed houses.3 . On the slope of the hill, rising west from their 3 Heber, II. 13. margin of the lake, is situate the vast and gorgeous palace of Amber. Its style is massive; and solid, resembling those primeval runs to be seen in Kashmin 4 Three great gateways 4 Jacquemont, of elaborate architecture, arranged in succession on above another, give access to a spacious quadraugle, surrounded by buildings once the stables of the rourt of lodgings of soldiery; and theuce is an ascent through a richly-ornamented gateway into the interior contra of the palace, "which contain one very noble hall of autience, a pretty little garden with "Heber, H. 18. fountains, and a long succession of passages, cloisters, alcoves, and small and intricate apartments, many of them extremely beautiful, and enjoying from their windows, balconies, and terraces, one of the most striking prospects which can be conceived." There is a profusion of columns, each a single piece, generally of white marble, and the inlaid carvings' and

÷ , * 12 Y = 2 1 * Amber of Tassin; Ambur of Briggs's Index ; Amber of Tod,1 and 1 Annals of erroneously Umeer of Heber.² Tod² observes, reapporting the etymology Rajasthan, 11 345. of the name, "Amber or Amb-Keswur, a title of Siva, whose symbol is "Narrat. of in the centre of a coond or tank in the middle of the old town. The water "M 438. covers half the lingam, and a prophecy prevails, fat when it is entirely submerged, the state of Amber will perish."

Disp 15 Dec.

Voyages, vi. 876.

² Narrat. of

AMB.

ornaments are wonderfully numerous, varied, and beautifully executed; the splendid and romantic effect being much height : ened by the endless recurrence of tasteful gilding and stained glass windows. Both Jacquemont and Heber observe that they had never viewed a scene so striking, picturesque, and beautiful. Higher up on the slope of the hill, and in genera gloomy in the exterior, but crowned with four elegant kiosks is the zenana; and higher up still, and communicating with the palace by a succession of towers and gateways, is a huge gloomy castle, with high towers, machicollated battlements and many loopholes, and rendered more striking by one tal minaret rising above the whole cluster. Besides the pur poses of defence, it serves as a treasury and a state prison Here is a small temple where a goat is daily offered up t Kali, being substituted for the human being sacrificed ber every morning (according to local tradition) during the darke and more unmitigated sway of paganism. Amber was th capital of the state of Amber previously to the foundatio of the city of Jeypoor by Jai Singh. Lat. 26° 59', long. 75° 58'.

E.I.C. Me. Doc.
 AMBERWARRA.—A town in the native state of Berar, or territory of the rajah of Nagpore, distant north from Nagpore eighty miles. Lat. 22°. 20′, long. 79° 10′.
 E.I.C. Me. Doc.
 AMBGAON—A town in the native state of Berar, or ter-

AMBGAON.—A town in the native state of Berar, or territory of the rajah of Nagpore, distant S.E. from Nagpore 100 miles. Lat 19° 56', long 80⁴.

E.I.C. Ms. Doc. AMBGAON. -- A town in the native state of Berar, distant E. from Nagpore eighty-five miles. Lat. 21° 24', long. 80° 28'.

- BI.C. Ms. Doc. 4 AMBOH.--A town in Keunjur, a native state on the south-west frontier of Bengal, distant south-west from Balasore fifty-six miles. Lat. 21° 7, long 86° 14'.
- E.I.C. Ms. Doc. AMBOOR, in the British district of North Arcot, presidency of Madras, a town on the route from Bangalore to Madras, seventy-nine miles E. of the former. Lat. 12° 47' long 78° 47'.
- EIC. M. Doc. AMBOOB DROOG, in the British district of North Arcot presidency of Madras, a town on the route from Bangalor to Madras, seconty-five miles E. of the former. Lat. 12° 50' long. 78° 44'.

AMBORA .--- A town in the native state of Berar, or terri- EIC M. Doc. tory of the rajah of Nagpore, distant E. from Nagpore thirtyone miles. Lat 21° 3', long. 79° 39'.

AMBOYNA .- An island in the Eastern Archipelago, lying to the south-west of the large island of Ceram. It was captured by the British in 1796, and again in 1810, under the vigorous administration of Lord Minto," but finally restored to 1 Thornton, Hist. the Dutch after the peace of Paris, in 1814. The town is in South lat. 3° 35', long 128°.

AMEE 1 -A river rising in the British district of Goruck- 4 ELC Ms. Doc. pore heutenent-governorship of the North-West Provinces, in lat 27° 8', long 82° 38', and taking a south-easterly course, for the first thirty-six miles of which it fs "a small " marshy " Bachanan, Surchannel, which in the rainy season overflows. its banks to a India, if \$12, \$13, considerable extent." At that point, and about lat. 26° 55', long. 83°, on the right side, it is joined by the Burar or Budh, of nearly equal size, and Buchanan' states, "below the s sis. junction the channel is about sixty vard, wide, while in the . beginning of January the water extended from side to side, and was so deep as to require my explant to swim The water was, however, nearly stagnant " Above the junction he describes it as a small river, fed entirely from springs in the plans of this district, but containing a copious supply of water for agricultural purposes. Continuing a south-easterly course, it expands, about seventy miles from its source, into a small lake, and sends off a lateral stream, which, rejoining the lake, forms a triangular island, containing the town of Maguhar, In lat. 26° 41', long. 83° 10'. Close to thus it is crossed by the route from the cantonment of Goruckpoor to Lucknow, and is there so considerable, that the passage must be made⁴ by ferry 4 Garden, Tables or by temporary bridge. It continues its south-easterly course; Buchausan, 813. and at Onaula, twenty-five miles below this place, " the channel⁵ of the Ami may be thirty or forty jauds wide, and in Buchanan, Sia. March is filled with water from eide to side It is deep, but nearly stagnant.". At that place it is crossed by the route from Azimgurh to the cantonment of Goruckpoor, the passage being made by bridge. A few miles, below this place, it falls . Garden, 57. into the Rapti, on the right side, in lat 26° 30', long. 83° 29'. Throughout its course it receives numerous small streams, right and left; and by lateral channels communicates with 109

of India, 1v 175.

AME-AVIL

several of the watercourses and sn il likes which abound in i this level alluvial tract.

E.I.C. Ms. Doc.

AMEENGURH, in the British district of Belgaum, presi- r dency of Bombay, a town on the route from Kuladgee to ! Moodgul, thirty-two miles south-east of the former. Lat. 16° 2' long. 76° 1'.

E.I.C. Ms. Doc.

AMEERGONG, in the British district of Bulloah, presidency of Bengal, a town twenty-eight miles east from Bulloah, I Lat. 22° 55', long. 91° 21'.

AMEER KHANS POSSESSIONS .- See TONK. AMERCOTE .- See Oomerkork

1 BIC. Ms. Doc.

² Butter, Topography of Oudb, 115.

AMETHI,¹ in the district of Partabgarb, territory of Oude, 1 a town with a small fort, the residence? of the local magistrate (of police, and usually the station of a commandant of a com-· pany, with an artillery train, consisting of ten heavy guns and four thirteen-inch mortars, with a good supply of shells. Butter estimates the population at 10,000, all cultivators, and one-fourth Mussuluane * Lat. 26° 8', long. 82° 2'.

E I.C Ms. Doc. Pemberton's Map.

pendix, 50.

AMHERST, or JUGGOO ISLAND, situate off the southern extremity's the island of Ramree. Its greatest length is about six miles; its width about half as much At the eastern part of the island there is a barbour, and to the north-west cantonmests bearing the name of Haye's Cantonments.

1 E I C. Ms. Doc. AMHERST 1-A town situate at the entrance of the Saluen or Martaban river, in a district of the same name, within the province of Tenasserim, and so called in honour to the governor-general during whose administration it was founded. The site was fixed upon by commissioners employed to choose the most eligible spot in the province for a commercial town. The ceremony of hoisting the British flag and naming the future * Wilson, Burtown took place on the 6th April, 1826.* On the following mess war, Apday the ground was measured, plans draws out, and operations commenced; these movements being accompanied by a proclamation to the native inhabitants, which, after declaring that those who chose to take up their abode in the new town should receive the protection and support of the British government, concluded in these terms. "Whoever desires to come to the new town, or the vullages beyond the Saluen river, under the

* It appears to be the Ameatic of the surveyor-general's map.

English government, may come from all parts and live happy, ind those who do not wish to remain may go where they please without hindrance." The town is protected by a battery built on a promontory commanding the entrance of the harbour. Its situation for a commercial town is eligible, being accessible by ships of any burden, and means of inland communication being afforded by rivers in its vicinity. The harbour, however, though large, is somewhat difficult of access," and during the " Crawfurd. south-west monsoon dangerous 4 The surrounding country is Embassy to Ave, dry and elevated, and exposed to the influence of the north- "Horsburgh, E I. Directory, u 29. west and south-west monscons, which renders it remarkably healthy, and suited to European constitutions. There are large forests of good teak in the upper course of the rivers, and this place is the emporium of the trade for, timber from these purts. The next principal trade carried on consists in gram produced in the highly forthe island of Belui Shortly after its settlement the number of houses amounted to 230, and the population 1,200 souls,5 It is about 100 miles S E, of 5 Crawfurd, 357. Rangoon, and 30 south of Moulmein. Lat. 16° 4', long. 97° 40'.

AMILEA, in the British district of Shahjeh inpur, lieute- 1 B.I.C. Me. Doc. nant-governorship of the North-West Provinces, a village on the route from Barelly to Sectabore, fifty-two miles, south-east of the former.2 . The road in this part of the route is good, the : Garden, Tables country open and highly cultivated. Lat. 25° 3', long. 80° 10'., of Routes, 88

AMILEA,1 in the British district of Etawa, lieutenant. * BIC. Ms. Doc. governorship of the North-West Provinces, a village on the route from the cantonment of Etawa to Calpee, and twentyeight miles south-east of the fermer. The road in this part of "Garden, Tables the route u heavy and bad, the country level and cultivated. Lat. 26° 33', long 79° 24', ኛ

AMIL GOT .- A village in Sinds, near a ferry over the BIC. Ms Doc. Indus, on the route from Subzulcote to Shikarpoor, and about Afg i 116. twenty miles east of the latter place. It is situate about a Hough, Narr. of mile from the right bank of the Indus, in a fine plain. Water for any considerable number of persons must be brought from the river, as the village has only a small well. - At this ferry the army of Shah Shoojah, amounting to 6,000 men, passed in January, 1839. The passage occupied seven days. Lat. 27° 53', long 68° 56'.

of Routes, 32.

Havelock, War m Exp in Afg. 15.

AMI-AMJ.

E I.C Ms Doc.

B.I.O. Ms. Doc.

AMINAGUR, in the British district of Poornlia, presidency of Bengal, a town on the right bank of the river Coosy, fifty miles north-west of Midnapoor. , Lat, 22° 54', long. 86° 51'.

AMJAR.¹—A small river of Malwa⁷, rises in the Mokundara range, about twelve miles west of the Mokundara pass, and in lat 24° 37', long. 75° 44'. It holds a course first north-east for twenty-five miles, and then south-easterly for about fifteen miles, and flowing by the south-western entrance of the Mokundara pass, falls into the Aou³ about ten miles above its confluence with the Kali Sindh, at Gagroun. It is crossed by the route from Neemich to Kotah,³ close to the south-western entrance to the Mokundara pass

AMJHERRA.—A petiy Rajpoot state in Malwa, under the superintendence of the political resident at Indore¹ It is bounded on the north-cast, the east, and south-east, by Dhar; on the south by Dhar and the d street of Baug; on the southwest by Alice Rajpoor; and on the north-west by Jabooah. It lies between lat. 22° 16'— 22° 47', long. 74° 40'—75° 15', and extends from north-east to north-west about forty-two miles, and from south-east to north-west about thirty-three.³ The area is 584 square miles.⁴ In addition to opium, which is extensively cultivated, the staple crops are Indian corn, cotton, gram, sugar-case, jower (Holens sorghum), and bajra (Holeus spicatus). The territory is divided into five talookas of small districts, which contain, inclusive of those of the feudatory chiefs, 115, villages, inhabited by the various classes of cultivators common in Malwä.

When British supressacy was first established in Malwa,⁴ this petty state was labouring beneath a twofold oppression. The pay of the Arab soldiers and other foreign mercenaries had been suffered to fall in arreat, and the rajah consequently found it impossible either to control or to discharge them; while Sendia, under pretence of satisfying his demand for tribute, held multary occupation of the country, and inflicted severe exactions upon the inhabitants. From this state of thraldom the state was rescaled through the intervention of the British government. : By its aid the bands of mercenaries were paid off and dismissed, and the guarantee of the paramount power for the punctual payment of Scindia's tribute (35,000 rupees

* The chief is of a high Rhattore family.

* Tod, Annals of Rajasthan, 11 736.
* Garden, Tables of Routes, 286.

¹ Poreign Letter from Gov of India, dated 6 Sept 1848.

² Pol Dispatch to India, dated 4 Aug. 1841. ³ Parliamentary Return, April, 1851.

4 Indfa Pol Disp. 4 Aug. 1841. per annum) was made conditional on the removal of the troops of that chief. Under these auspices the revenues of the state increased from 40,000 rupees in 1819, to 100,000 rupees in 1829, and have subsequently, continued at that amount. The military force maintained by the rajah consists of 1,000 anfantry; and the fund for the maintenance of the Malwa Bheel corps is aided by a contribution from this state to the extent of 4,000 rupees per annum. The population was estimated many years since at 57,232,⁵ and is paphaps now larger; but ⁵Malcoin, Central India, if 229 the administration of the country is not reported in favourable India Pol. Disp. terms 6

AMJHERRA, in Malwa, the principal place of the native state of the same name, is situate in an extensive valley inclosed by low hills on all sides except the north, towards which the valley stretches out in open expanse. The small river which rans by the town becomes dry in the hot seasur, -but a fine tank lies to the eastward, where also there is an encamping-ground. According to Malcolus,1 the town contained / Central India, * in 1820, 500 houses, with good bazaars well supplied. Eleva- in 478. tion above the sea 1,890 feet.² Distant S.W. from Oojein ² Malcoim, Central sixty miles, W. from Dhar twelve miles. Lat. 22° 32', long. 75° 10'.

AMLA .- A town of Malwa, in the native state of Dhar, BIC Ms. Doc. distant north from Dhar thurty miles. Lat. 23°, long. 75° 20'.

AMLEE.-A town in the Rajpoot state of Oodeypoor or E.I.C. Ms. Doc. Mewar, distant N E. from Oodeypoor sixty miles. Lat. 25° 20', long 71,20'.

* AMMANAIKOOR, in the British district of Madura, E.I.C. Ms. Doc. presidency of Madras, a town on the route from Uindigul to Madura, fifteen miles south of the former. Lat. 10° 22', long. 77° 59'.

AMMANIMA CHUT, in the British district of Counda- Bic. Ms. Doc. tore, presidency of Madras, a town on the route from Seringapatam to Dindigul, fifty-one miles south of the former. Lat. 11° 44', long. 77° 3'.

AMNEIR .- A town in the native state of Berar, or terri- E.I.C. Ms. Doc. tory of the rajah of Nagpore, distant' N.W.' from Nagpore forty-seven miles Lat. 21°, 23', long. 78° 29'.

AMOOD, 1 in the British district of Humerpore, lieutenant- 1 BI.C Ms Doc. governorship of the North-West Provinces, a yillage on the

18 Sept. 1850.

India, ij. 848.

I

AMO-AMR.

Garden, Tables of Routes, 115.

¹ E I.C. Ms. Doc.

² Garden, Tables of Routes, 187. ⁸ Buchanan, Sur of Eastern India, il. 804.

1 EI C. Ms. Doc. Bengal and Agra Guide, 1841, vol. ii. part 1. p. 319.

13 P

⁹ Journ As. Soc. Beng 1842, p 785 -Homfray on " Coal-field of the Damoodah Valley.

ELC Ms. Doc.

E.I C. Ms. Doc.

Ý

E.I.C Ms. Doc.

route by Keitah from Jubbulpore to Calpee, thirty-five miles⁹ south-east of the latter. Water is abundant; but supplies must be collected from the surrounding country. Lat. 25° 43', long. 79° 45'.

AMORHA,¹ in the British district of Goruckpore, licutenant-governorship of the North-West Provinces, a town, the principal place of the pergunnah of the same name. It is situate on the route from Goruckpore cantonment to the city of Lucknow, sixty-eight miles' west, of the former, ninetyeight miles east of the latter. The Kamrekha,8 a small feeder of the Koyane, flows close to the town, and though of small width, has depth and volume of water, requiring to be crossed Gardon, utsupra. by ferry.⁴ Buchanan states the number of dwellings at 100; and consequently, six persons being allowed to each, the population may be estimated at 600. Provisions and wood are

plentiful. The read, in this part of the route is sandy, heavy, and bad. Distant N.W. from Berges 108 miles ; N.E. from' Allahabad minety-five miles. Lat. 26-43', long. 82° 27'.

AMPATA,^r or OMPTA, in the British district Hooghly, under the presidency of Bengal, a town on the river Damooda. As the river is navigable at all times for considerable craft, from the great channel of the Hooghly, as far up as this place, it is a town of some importance, being the great depôt for the coal² brought down by boats in the many season from the fields of Burdwan and Bancoora. Distance from Calcutta, W., twenty-two miles ; from Burdwan, 8., forty-five. Lat. 22° 35', long 88° 4'.

AMRABAD. - A town in the native state of Hyderabad, or dominions'of the Nizam, distant S. from Hyderabad eighty-one miles. Lat. 16° 23', long. 78° 55'.

AMRAPOOR, in the British district of Bellary, presidency of Madras, s town on the route from Chittel Droog to Chittoor, forty miles east of the former. Lat. 14° 8', long. 77°, 2'.

AMREE-A village in Sindè, on the route from Kotree, near Hyderahad, to Schwan, and twenty-four miles south-east of this Little place. Amree is situate on the right bank of the Indus; it is a small and apparently a poor village, but there is much cultivation near it. There is a small bill, about fifty feet high, on its north side, from which a great extent of cultivation is discernible in the dry bed of an offset of the Indus, running

a considerable distance to the north-west. The road here is in general good, though occasionally rendered rather difficult by deep sands and sand-hills. Lat 26° 7', long 68° 2'.

AMREELL, or UMREYLEE. - A town in the territory of 'EIC Ms Doc the Guncowar, within the peninsula of Kattywar, situ. o. on Trans of Lit Soc of Bombay, i 267 the river Thobee, a tributary of the Setroonjee, which, we make machine on "The 'Nh² 2 Tod, Travels in miles lower down, falls into the Gulf of Cambay of Umreylee has rather a striking appearance on appr. ing Western India, 805. it, presenting a solid circumvallation, with round towers of good dimensions, enclosing about 2,000 houses, with a small stream (the Thobee) winding round the northern face Here the provincial governor resides, it being the chief town of five districts, styled khas or personal demesne, and consequently in a rather flourishing condition, which has been greatly improved since the general profection extended by the Brithin gov-mment to the tributary vassals of the peninsula." The t wn, with the tallock or subdivision annexed to it, contains a , pulation of 32,000,3 residing in "ninety-nine villages" and to ns; " Jacob, Report on and pays an annual tribute of 1,760 rupees to the Guawar, and a vortulubce of 4,906 rupees to the nawaub of Joonagurh. Twenty-one other tallooks have become constituted with Amreeli, and the tribute of all the villages in them is carried ultimately to the account of Amreeli. Distance from Abmedabad, S.W., 132 m.les; Baroda, S.W., 139 miles Lat. 21° 36', long. 74° 15'.

, AMRITSIR, 1 a walled city of the Punjab, in situate nearly 'Burnes' Bokhare, half-way between the revers Beas and Ravee. It owes its im-, Malcolm on the portance to a Tulao or reservoir, which Ram Dar, the fourth Sikhs, 29 Wolff, Jour. in Guru, or spiritual guide of the Sikhs, consed to be made here Arg and Punjaub, in 1581, and named Amirita Saras, or " fount of immort dity." 351-363. It thenceforward became a piace of pilgrimage, and bore the names Amritsir and Ramdaspoor. Nearly two centuries after, Ahmed Shah, the founder of the Durani empire, alarmed and enraged at the progress of the Sikhs, blew up the shripe with gunpowder, filled up the holy Tulao, and causing kine to be slaughtered upon the site, thus desecrated the spot, which was drenched with their gore. On his resurn to Kabool, the Sikhs repaired the shrine and reservoir, and commenced the struggle which terminated in the overthrow of Mahomedan sway in Hindostan. The Tulgo is a square of 150 paces, con-115

Katteewar, 48, 49.

iii 176

AMRITSIR.

taining a great body of water, pure as crystal, notwithstanding the multitudes that bathe in it, and supplied apparently by natural springs. In the middle, on a small island, is a temple of Hari or Vishnu; and on the bank a diminutive structure, where the founder, Ram Das, is said to have spent his life in a 'sitting posture. The temple on the island is richly adorned with gold and other costly embellishments, and in it sits the sovereign Guru of the Sikhs, to receive the presents and homage of his followers.² There are five or six hundred Akalees or priests, attached to the temple, who have erected for themselves good houses from the contributions of the visitors.

Amritair is a very populous and extensive place. The streets . see quarter, but the houses in general are tolerably lofty and built of burnt brick. The apartments, however, are small; but on the whole Amritoir may claim some little architectural superiority over the towns of Hindostan. It has considerable manufactures of coarse cloths, inferior silks, and shawls,³ made in initiation of the Kashmir fabric, in which great quantitues of goats' wool from Bokhara are consumed. There is besides a very extensive transit-trade, as well as considerable monetary transactions with Hindostan and Central Asis, the prosperity of the place having, in these respects, resulted from the decay of Shikarpoor and Mooltan. Rock salt is brought on the backs of camels from a mine near, Mundi, sbout 120 miles to the eastward of Lahore, a large and solid lump, resembling a block of unwrought marble, being slung on each side of the animal.

Runjeet Singh constructed a canal from the Ravee, a distauce of thirty-four miles; but it is a mean and inexpensive work. Provision is made for an ample supply of water to the town from the Bares Dosh, Canal, now in course of con-India Rev Disp. struction.⁶ The most striking object at Amritsir is the huge fortres Govindghur, built by Runjeet Singh in 1809, ostensibly. to protect the pilgrims, but in reality to overawe their vast and dangerous assemblage. Its great height and heavy batteries, rising one-above the other, give it a very imposing appearance. It contained, at the time of Hügel's visit," the treasure of Ranjest Singh. Measures' have been taken by the British for adding to its security. This city was selected for

² Asiatic Ann. Reg. H, 430. Leech on Multan, 29.

* Moorer, Punj Bokhara, L 110.

4 Id. ib 159. Vigne, Kashmir, 1, 101.

25 April, 1851

⁶ III. 899.

7 Beng Mil. Disp. 15 Aug. 1849, and 25 April, 1851,

the establishment of the first mission of the Church of England to the Punjab; and in 1852 subscriptions for a new " Priend of India church had been collected to the amount of 6,000 rupees ⁸ July, 1862, p. 422. ⁹ Calentia Rev. Ropulation 80,000 or 90,000 9 Lat. 31° 40', long. 74° 45'.

AMROWLI, or UMROWLER,¹ in the British district of 'ELC. Me. Doe Furruckabad, lieutenant-governorship of the North-West Provinces, a village on the route from the cantonment of Allyghur to that of Futtehghur, and twenty-six pules? north- "Garden, Tables west of the latter. The road in this part of the route is bad of Routes, 46. for wheeled carriages the country is level, and culturated in some parts, in others overrun with bush-jungle. La: 27° 23', long. 79° 18'. ۰. . ٠,

AMULNAIR, in the British district of Ahmednuggur, pre- BLC. Ms. Doc. sidency of Bombay, a town on the route from Ahmednuggur to Darroor, forty-one miles south-east of the former Lat. 18° 56', long. 73° 21'.

AMULNEIR, in the British district of Khandeiss, pre- RIC. Ma Don. sulency of Bombay, a town on the left bank, of the river Boral, twenty-one miles north-east of Dhoolis. | Lat 21° 3', long 75° 1'.

AMURGURH .- A forteess in the north of the Punjst, situate in the dominions of GhoLb Singh, two or three miles to the right of the route from Lahore to Kashmir. It formerly belonged to Dyhan Singh, a powerful vassal of the Maharata of the Sikha. The jealous aversion of its proprietor prevered any European from closely surveying it, but Vigne,1 who at a dis- 1 Kashmur, i. 245. tance examined it by means of a felescope; states it to be built on the precipitous bank of a ravine to the westward of it. The outline is rectangular, and though built of store and of very solid masonry, it must fall before a regular attack, being commanded from other eminences at no great distand Lat. 32° 57', long. 74° 18'.

AMURNATH .- A cave amidst the mountains bounding Kashmir on the north-east. It is a natural opening in a rock of gypsum, and is, "seconding to Vigne," about thirty yards 'Kashmir, ii. 10. high and twenty deep; but Moorcroft? states it to be 100 " Puny. Bokh. il. yards wide, thirty high, and 500 deep." It is believed by the Hindoos to be the residence of the deity Siva, and is hence visited by great crowds of both sexes and all ages. A great number of doves inhabit the cave, and these, being frightened

1i 50L.

AMW-ANC.

by the shouts and tumultuous supplications of the pilgrims, fly out, and are considered thus to be evidence of a favourable answer to the prayers offered; the deity being supposed to come forth in the shape of one of these birds Amongst other fables, it is assorted that those who enter the cave can hear the barking of the flogs in Thibet. It is mentioned by Hugel³ under the name of Oumrath. Lat 34° 15', long. 75° 49'.

S F Von Hugel, Kashmir, li 190.

E I.C. Ms. Doc.

E.I.C. Ms. Doc.

E.I.C. Ma. Doc.

E I.C. Ms. Doc.

24° "3', long 81°.6'. ANAGAON -A town in the native state of Hyderabad, or Tom none of the Nizam, distant N.W. from Hyderabad ninetyeight miles. 4 Lat 18° 21', long. 77° 30'.

Puriah, distant N.W. from Rewah thirty-one miles. Lat.

AMWA .- A town of Bundelcund, in the native state of

ANAJEE,* in the territory of Mysore, a town, the principal place of a pergunnah or subdivision of the same name, situate on the north bank of a large artificial lake on the route from Chittel Drocg for Savanoor, twenty-eight miles N.W. of the former, sixty-three S.E. of the latter Lat. 14° 28', long 76° 7'.

ANAKA PILLI, in the British district of Yizagapatam, prosiden of Madras, a town on the route from Rajahmundry to Vizis agrum, forty miles South-west of the latter. Lat. 17° 4), long 83° 5'.

AVANDPOOR, in the hill state of Kuhloor, a small town situate in the narrow pennsula or tongue of land formed by a ruma cable flexure of the Sutley, and about five miles from either side. It is built at the base of the park of Nina Devi,

Kashmir, to -st ... i be Vigne to attain at brating of alout 1,000 feet above the town, or more than 4,000 feet above the sea. That tras lier describes it as containing " ceveral large brick buildings with flat roofs and windowless walls, that gave it a sombre but rather imposing aspect." Distant N.W. from Calcutta 1,107 miles. Lat. 31° 17', long 76° 36'.

AN INTAWARAM .- I town in the native state of Hyderabad, or dominions of the Nizam, distant N.W. from Rajahmundry forty-seven miles. Lat. 17º 21', long. 81º 16'.

ANCHITTY, in the British district of Salem, presidency of Madras, a town seven miles E. from Seringapatam, and fiftynine miles N.W. of Salem. Lat. 12° 22', long. 77° 47'.

* * Buchauan's Map.

* Garden, Tables of Routes, 179, 220, B.I.C. Ms. Doc.

E.I.C. Ms. Doc.

Annexed to vol.]. of Journey from Madras, through Mysore, Canara, and Malabar,

ANDAMANS.—See Nicobars.

ANDARY, in the British territory of Saugor and Nerbudda, BI.C. Mo. Doc. presidency of Bengal, a town thirty-nine miles S.W ! from Jubbulpoor, 116 miles N. of Nagpoor. Lat. 22°49', long. 79° 34'.

ANDOOREE .-- A town in the native state of Berar, or the BIC. Ms Doc. territory of the rajah of Nagpore, distant S.W. from Nagpore fifty-nine miles. Lat. 20° 33', long. 78° 32'.

ANDREW BAY, on the coast of Arracan, fourteen miles south of the entrance of the Sandoway river. The centre of the bay is about lat. 18° 16', long. 94° 16'.

ANDRYTEE,¹ in Bussabir, a feeder of the river Pabur, has Liorand Gerard, its rise on the southern declivity of the Sh. wil pass, in lat, laya, in 11. 31° 24', long. 78° 1', It is a powerful and rapid mountain Journ. As See torrent, which holds'a southerly course for 'about fifteen miles Hutton, Journ. of to its junction with the Paluir at Chorgaon, in Li., 31° 13', long." a Trip to the Burenda Pass 77° 56'. It appears to be mentioned by Hod, son, under the "As Res air 130name of Indravati.⁹

ANDUR, in the British district of Sarun, presidency of Jumna, also same Beng d, a town on the route from Dinapoor to Goruckpoor, fifty-eight miles N.W. of the former. Lat 26° 1'; long. 84° 22'. . 1 ٤.

ANEAMSAGUR .- A town in the native state of Hyder BIC Ms. Doc. abad, or dominions of the Nizam, distant NET from Hyderabad sixty-five miles & Lat 18° 9', long 79° 4'.

ANEE, or URNEE, in the British district of Allygurh, IE.I.C Ms Doc. heutenant-governorship of the North-West Provinces, a village. on the route from Meerut to Muttra, and thirty miles northeast of the latter 2 The road in this part of the route is good, 3 Garden, Tables the country open and well cultivated: Lat. 27? 52', long. 77° 54'.

ANGADDYPOORAM, in the British district of Malabar, BIC. Me Doc. presidency of Madras, a town fifty miles W. from Combatoor, and thurty-eight miles S.E. of Calicut. Lat 10° 58', long. 76° 17'.

ANGEY KYOUNG, off the coast of Arracan, a long and narrow island running parallel with Penekeong island, in Hunter's Bay. It is about twenty miles in length, and three in breadth, 1 and is described as "mountainous, woody, rugged, 1 Ms. Map. without any appearance of inhabitants or cultivation."² Lat. ⁹ Horsburgh's 19° 47'-20° 4', long. 93° 10'.

I EIC Ms. Doc. E.I C.Trigon Sur. Beng. 1897, p 913. Hodgson, Survey of Ganges and vol. 328*.

E I.C. Ms. Doc.

of Routes, 237.

Directory, ii. 8.

ANG-ANJ

IC Ms. Doc.

ANGHARAH.-A town in the native state of Nepal, distant N.E. from Almora 121 miles. Lat. 29° 58', long. 81° 40'.

ANGOOL -One of the petty native states on the southwest frontier of Bengal, known as the Cuttack Mehals, which became tributaty to the British government upon the conquest of the province of Cuttack in 1804 Angool, the principal place, is situate in lat. 20° 48', long. 84° 53'.

ANG-TONG, in the territory of Siam, a town situated on the left bank of the river Me-nam, fifty-three miles N. of the town of Siam, 248 miles S.E. from Amherst. Lat. 15° 35', long. 101° 20'

E.I.C. Ms. Doc.

ANGTSOO -A town in the native state of Nepal, distant N.E from Almora 129 miles. Lat. 29° 52', long. 81° 50'.

ANHUT -Ste Amherst Island. **

ANIAH, in the British district of Bolundshuhur, lieutenantgovernorship of the North-West Provinces, a village on the route from Allyguih cantonment to that of Delhi, and twentyone miles' north-east of the former. The road in this part of the route is good; the country open, with a sandy soil, scantily cultivated. Lat. 28' 6', long 77° 58'.

ANIGLEREE, in the British-district of Dharwar, presidency of Bombay, a town on the route from Dharwar to Bellary, twenty-nine nides east of the former. Lat. 15° 25', long 75°30′.,

ANIKUL, in territory of Mysore, stown on the SE. frontier, " situate² on the eastern verge of the tract of woody hills extending from Savendy Droog to the Cavery." It was formerly a place of strength and importance, where Hyder Ali found refuge when driven from Seringapatam by insurrection. Distance from Seringapatam, N.E., seventy-five miles; Bangalore, SE, twenty; Madras, W. 178. Lat. 12° 44', long. 77° 41'.

E I.C. Ms. Doc.

ANJAR, in the native state of Cutch, under the political superintendence of the Bombay government, a town, the chief place of a district of the same name. As a friendly return for the assistance rendered to the raiah of Cutch in recovering certain alienated possessions, the town and district of Anjar were ceded by him, in 1816, to the East-India Company. In 1822 the arrangement was modified by a new treaty, under

Garden, Tables of Routes, 44.

E I.C Ms. Doc.

BIC. Me Doe. * Wilks, Historical Sketchon, i. 412,

which the cession was restored, on condition of an annual money payment. The condition, however, not being satisfactorily fulfilled, the subject was reconsidered, and in 1832 the claim both as to arrears and prospective payments was relinquished. Lat. 23° 6', long. 70° 3'.

ANJE-DIVA, or ANJADEEPA .--- An island distant about two miles from the coast of North Canara. "It is about a mile in length, 1 and possessed by the Portuguese. It appears .' Horsburgh's Dion the outside barren and rocky, but of a pleasant aspect on . the opposite side, next the main, where it is fortified by a wall and some towers. In case of necessity, a ship may find shelter under this island from the S.W. monsoon." Distant S E. from Goa fifty-one miles. Lat. 14° 45', long. 24° 10'.

ANJENGAUM, or UNJENGAUM, in Hyderabad, or ELC Ms. Doc. the territory of the Nigam, a town hear the north-western Native Princes of frontier, towards the British districts of Saugor and Nerbudda. India, avi. It is situate at the southern base of the range of mountains bounding the valley of the Taptee on the south Distance from Nagpore, S W., ninety miles; Ellichners, S E, forty-two; Hyderabad, N., 231; Bombay, N E., 350. Lat 21° 40', long. 77° 51'.

ANJENGO, 1 in the territory of Travan ore, a town on the 'E.I.C. Ms. Doc. seccess, situate on a narrow strippf land? running from morth- ? Forbes, Oriental west to south-cast, having on the south-west the Indian Ocean, Bartholomeo, and on the north-east an extens. To shallow estuary or back- Voyage to the Bast India, 189. water. It consists of two rows of houses, arranged parallel toeach other; the Portuguese church and Luglish burying ground . being at the north-western extremity; the fort at the couths eastern. There is no shelter for shipping, which must anchor at sea, " in eleven or twelve fathoms mud," off shore a mile and "Horsburgh, Easta half or two miles ;" and the intercourse with the shore is, in Ladia Diretory, consequence of the extreme violence of the surf, very difficult and dangerous, even in the fine season, when it is practicable, only in country boats, and is totally impracticable during the monsoon, which is here excessively beistgrous, and dangerous to shipping; so that the coast is not frequented during the south-west monsoon. ' Most of the inhabitants of Anjengo profess to be Christians:4 they are of the Romish Church, either 4 Porbes, 1 214. descended from the Portuguese, or converted natives of Malabar. With few exceptions, they are poor, subsisting by fishing

sectory, 1 507.

Memoirs, i 218

'ANK-ANO.

	or manufacturing cordage from coir or cocca-nut fibre. The East-India Company had here formerly a factory of some importance, but latterly discontinued. The district of Anjengo,
Act of the Go- vernment of India, No lii. of 1838.	in which the town is situate, is now, however, under the British government. ⁵ Distance from Cannanore, S.E., 240 miles; from Madras, S.W., 399. Lat. 8° 40', long. 76° 49'. ANKOLA.—See UNKOLA.
EIC. Ms Doc.	ANKREE.—A town in the native state of Hyderabad, or dominions of the N.1.am, distant N. from Hyderabad 129 miles. Lat. 19° 14', long. 78° 27'.
E.I.Q Ms. Dos. •	* ANNAD (RAB()OPAD, in the British district of Rajah- mundry, publication of Madras, a town thirtseen miles N.W. from Rajahmundry, forty-five miles N.E. of Ellore. Lat. 17° 7', hong 81° 40'.
EIC Ms Doc	ANNANTAGHEN: RY A town in the native state of Hyderabad, or dominious of the Nizam, Mistant N.W. from Guntoor surty miles: Lat. 17° 3', long 50° 3'.
E I C. Ms Doc.	ANNANTAPOOR -A town in the native state of Mysore, under the administration and control of the government of India, distant N.W, from Seringquistam 150 miles. Lat. 14° 3', long. 75° 15'.
E.I C. Ms. Doc,	ANNAYABAM, in the Britie's district of Vizagapatam, presidency of Madmas a town twenty-five miles N.W. from Vizagapatam, and therey-nine miles S.W. for Nizianagrum.
E.I.C. Ms Doe,	Lat. 17° 50', long. 83°. ANNAWUTTY- A town in the sative state of Mysore, under the administration and control of the government of India, distant - N.W. from Seringapatam 180 miles. Lat.
EIC.Ms. Doc.	and the printing of the second
² Garden, Tables of Routes, 32.	governorship of the North-West Provinces, a village on the route from the cantonment of Elawa to Calpue, and 20 miles ² south-east of the figures. The road in this part of the route is indifferent, the country level and cultivated. Lat. 26° 36',
Bolleau, Rajwara, 187.	long. 79° 18'. ANOPGURH, in the Rajpost state of Bikaner, a town near the north-west frontier, towards Bahawulpoor. It is situate in a country of great sterility, in lat. 29° 14', long. 73° 26'.
¹ Gazetleer, L 54.	* Established, according to Hamilton, ¹ in 1684, and stated by the same authority to have been withdrawn in 1813.

ANO-ANT.

ANOOPSHUHUR, 1# in the British district of Bolund- 1 E I.C. Ms. Doc. shuhur, lieutenant-governorship of the North-West Provinces, a town on the route from Bareilly to Delhi, and 73 miles² south- ⁹ Garden, Tables east of the latter. It is situate on the right bank of the Ganges, the channel of which is here about a mile wide, only one-fifth of that space being occupied by the stream in the dry season, when it is limpid, and still so deep as to be unfordable, and crossed either by ferry or bridge of boats . The right, bank,3 on which the town is situate, is about thirty feet above 3 Tennant, Indian the channel, the left bank low, and, in consequence, the country Recreations, ii. on that side is extensively flooded in high inundations. At the time of Tennant's visit, in 1798, it was surrounded by a mid wall between twenty and thirty feet thick, and at the northern extremity was a large antique resultance of the zemindar or proprietor of that part of the country; on the south a large fort built of brick and so strong as to be impregnable tora native force. The town has a bazaar; and though of no great extent, is populous, but ill-built, the houses being either of. mud or ill-cemented brick. Population 8,947,4 J.st. 28° 20', * Statistics of NW. Provinces, long. 78° 21'.

ANTOWRAH, 1 in the kingdom of Qude town on the 'BIC. Ms. Dor. route from the cantonment of Futteburh to that of Seetapoor, 38 miles north-cast of the farmer, 44 west of the latter 2 2 Garden, Tables It has a bazaar; water is plentiful, and supplies may be collected from the surrounding country, which is level, and partially cultivated, though in many places overran with jungle. The road in this part of the route is bads Lat. 27° 40', long. 80° 6'.

ANTREE, in the territory of Gavalior, a small town on the BLC. Ms. Dor. route from the fort of Gwaltor to Saugor, 18 miles² S E. of ² Garden, Tables former, 184 N.W. of latter: . It is subate at the southern Mundy, Sketches, entrance of a rocky ravine, so parrow that only one wheeled st. 101. carriage can pass at once along the road, which is very narrow, rocky, and bad *Salt is manufactured here⁴ by washing the * sideman, saline earth in the vicinity, and by the heat of the suil evapo- Rambles and Recollections, rating the brine thus obtained. 'Tieffenthaler' describes it, 388. Beschreibung about eighty years ago, as a town once tolerably handsome, but von Hindustan. much decayed, and having at its west ade a fort with four very strong towers. Here, at the close of December, 1843, the

* " Matchless town."

of Routes, 83.

ŝ

of Routes, 177.

ANU-AOU.

⁵ Further papers respecting Gwalior, presented to Parliament, April, 1844, p. 165.

E I.C Ms. Doc.

Mahratta force was posted⁵ to oppose the British advancing from Bundelcund under the command of General Grey. . The British commander marched westward to turn their position, and the Mahrattas marching by a parallel route, gave battle at . Punniar, and were totally defeated. Lat. 26° 3', long. 78° 16'.

. ANUNDPOOR -A town in the native state of Jutt, one of .. the Sattara jaghires, distant S.E. from Sattara 89 miles. Lat. 16° 54, long 75° 9'.

E.I.C Ms. Doc.

of Routes, 4

ANUNDPORE, in the British district of Midnapoor, presidency of Bengal, a town 15 miles N.E. from Midnapoor. Lat. 22° 35', long. 87° 80'.

ANWULKHELA, or UMURRHERA, in the British 1 B.L.C. Mg. Doc. district of Agra, he st. cant-governorship of the North-West Provinces, a town on the route from the city of Agra to Ba-⁹ Garden, Tables reilly by Khasgunge, and 15 miles? north-east of the former. It has a small barear, undifferent water may be had from wells, and supplies may be obtained from the neighbourhood. The road in this part of the route is bad, the country cut up with ravines, and very partially cultivated. Lat 27-19' long. 78° 12'. · AONGTELA, in the Burman cuspire, a town situate on the left bank of the river Khyendwen, and 90 miles N.W. of Ava. Lat. 22° 39', long 91° 58'.

BIC Ms. Dos.

² Garden, Tables of Routes, 48. ² Statistics of N.W. Prov. 90,

E I C. Ms. Doc.

B.I.C. Ms. Doc.

² Garden, Tables of Routes, 168.

AONLAGANJ,¹ or AOUNLAII, in the British district of Bareilly, a town on the route from Allygurh to Bareilly, 80 miles" N.E. of former, 21 S.W. of latter. It has a large bazaar, and water is abundant. Population² 7,649. Lat. 28° 16', long. 79° 13'.

AOUGASEE .- The principal place of the pergunnah of the same name, he the British district of Banda, heutenantgovernorship of the North-West Provinces, a town on the right bank of the Jumns, 30 miles north-east of the town of Banda. Lat. 25° 40', long. 80° 50'.

AOUNG,¹ or AOON, in the Britush district of Futtehpore, lieutenant-governorship of Agra, a village on the route from Cawnpore to the town of Futtehpore, and 22 miles² north-west of the latter. Water is obtained from wells, but supplies are scarce. The road in this part of the route is bad. Lat. 26° 9' long. 80° 38'.

AOUNLAIL-See AONLAGANJ.

API .- A town in the native state of Nepal, distant N.E. BIC. Ms. Doc. from Almora eighty-two miles. Lat. 30°, long. 81°.

APPAROWPETT.-A town in the native state of Hyder- BI.C. Ms. Doc. abad, or dominions of the Nizam, distant N. from Hyderabad 132 miles: Lat. 19° 16', long. 78° 14'.

APPOOWA .- A village in Arracan, situate on the right E.I.C. Ms. Doc. bank of the Coladyne river. Lat. 20° 50°, long. 93° 1'.

APTA, in the British district of Tannah, presidency of EIC. Ms Doc. Bombay, a town on the route from Callianee to Nagotna, twenty-two miles north of the latter. Lat. 18° 51', long. 73° 12'.

ARABUL, in Kashnur, a beautiful cataract? on the Veshau, TEIC Ms Doc. Vigne, Kashmir, one of the principal tributaries of the Behut or Jhelum. Lat. 1, 297, 33° 37', long. 74°, 52'.

ARACHI, in the British district of Salem, presidency of R.I.C. Me. Doc. Madras, a town twenty-eight miles N.W. from Trichinopoly, and forty-one miles S.E. of Salem'. Lat. 11° 7', long. 78° 30'.

ARAIL, in the British district of Allahabad, inentenant. R.I.C. Me. Doc. governorship of the North-West Provinces, the principal place. of the pergunnah of the same name, a small town on the right bank of the Ganges, at the confluence of the Jumna, and opposite the city of Allahabad, from which it is distant about a mile. , Lat: 25° 25', long. 81° 56'.

ARAUN.-A river of Hyderabad, rising in lat 20? 10', long 77° 12', near the town of Bassim," and flowing easterly, for fifty miles, and south-east for surty miles, falls into the Payne Gunga review on the left or north, side, in lat. 19° 54', long 78° 20'.

ARAVACOORCHY, in the British district of Coimbatore, E.i.C. MS. Doc. presidency of Madras, a town on the route rom Dindigul to Salem, thirty miles No of the former. Lat. 10° 47'. long. 77° 58'. 🔹

ARAVULLI, in Western India, a range of mountains ! EIC. Me. Doc. extending in a direction N.E. from the vicuity of Champanere, Tod, Annals of Rajasthan, 10-15. about lat. 22° 40', long. 74°, where, though low and not strongly marked, it joins the W. extremity? of the Vindhya. It extends * Riphinstone, along the S.W. frontier of the territory of Banswarra, Don-Hist or India, i. 2. gurpoor, and the S.W. and N.W. of Mewar or Odeypore, dividing it from the lower region of Marwar or Joudpoor ; and,

ARA-ARC.

³ Annals of Rajasthan, i. 11.

As Soc. i 139 -Tod, Comments on a Sanscrit In-Seruption. Journ. As Soc. i 139 -Beng 1833, 161 The Monte Jain Temples on Mount Abn. BL.C. Ms. Doc.

B.I.C. Ms. Duc.

² Madrae Census Table, 1850-51. ³ Report on Medical Topography and Statistics of Southern Division of Arcot, 57.

⁴ Dairymple, Oriental Repertory, il. 385---Mackenzie, Source of the Pennar River,

proceeding into the districts of Mairwarra and Ajmere, becomes confounded with the low rocky ranges of Shekhawati and Delhi. Its N.E. extremity may, 'perhaps, be assumed in lat. 26° 50′, long, 75°. On the N.W. side, or towards Marwar, it is very bold and precipitous, less so on the S.E.; but according to Tod,[‡] there is no pass over it practicable for wheeled carriages from Edur, near its S.E. extremity, to Ajmere, a distance of 220 miles. Consequently, it would be necessary for the artillery of an invading army to turn the extremities of this long range. The breadth between Komulmair and Ajmere varies from six to fifteen miles, and its deep and nearly impenetrable valleys and gorges have in all ages been the haunts of Bheels, Minas, Mairs, and other predatory "tribes. The formation of the rocks is generally primitive, ! being gramte, quartz, primitive slate, gneiss; Syenite, in many parts abounding in vietals and other valuable minerals, among which may be exu, is led tin, silver, copper, antimony, iron. The most elevated sugarit is Mount Aboo, 5,000 feets above

ARAWUD, in the British district of Khandeish, presidency of Bombay, a town forty-eight miles S.W. from Boorhaunpoor, sixty-one miles N.E. of Dhoolia. Lis -1° 10, long. 75° 39'.

ARCOT's (Southern Division) - 1 British district under the presidency of Madras. It is bounded on the north by the British districts northern division of Vrcot and Chingleput; on the east by Pondicherry and the Bay of Bengal; on the south by the British districts of Tanjore and Trichinopoly, and, on the west by the British district of Salemi. It has between, lat. 11° 11'-12' 39', 1 ng. 78° 42'-60° 4'. The area, according to official authority,? is 1,600 square miles. The general surfaces of the country forms part of the great slope from the Eastern Ghauts to the coast of the Bay of Bengal. In its eastern part, or towards the sea, it is low and level, but in the interior, towards the ghaute, rises into hills, not forming continuous ranges, but in general isolated. The principal river is the Southern[®] Penna or Panar, rising in the territory of Mysore,4 from the eastern declivity of the rock on which Nundy Droog is situate, which taking a direction south-east

* Dakshans Finakani of Buchanan, is map prefixed to vol i. of Journey from Madras, through Mysore, Canara; and Malabar. ARCOT.

through the British district of Salem, enters this district on the western fronther, in lat. 12° 8', long 78° 47', continues to flow through it in the same direction for about eighty-five miles, and falls into the Bay of Bengal a little north of Cuddalore. It is devoid of water during the dry season, and such also is the condition of most of the other streams of this district, which fall either into the Penna or into the Bay of Bengal. The Coleroon, however, which forms the southern boundary towards Tanjore, is abundantly supplied with water during the greater part of the year. The Cauvery, which during the rains brings a vast body of water from Mysore and the ghauts, separates at the western extreminy of the island of Seringham into two great streams; the one taking a direction south-eastward, retains the original name of the Cauvery; the other, flowing -north-eastward, and becoming the principal stream,⁵ is denominated the Coleroon, sung its course in a north-eastern direction, the Coleroph fulls Science, is. Sio. into the Bay of Bengal, near Devicottah. From Devicottah, at the mouth of the Coleroon, the seacoast extends in a northern direction for forty-five miles to lat. 12°, longe 79° 55'; thence, in a north-easterly direction twenty-two miles, to lat . ' 12° 15', long. S0° 4'; fo total length of the seacoast of this district being suty-seven miles.

Porto Novo, nine miles north of Devicottah, is at the mouth of the Vellaur, a river rising towards the base of the Eastern Ghauts, and baying a considerable Ength of course, with an annicut" or dama thrown across if in this district, by means of "Madras Rev which its waters are rendered available for the purposes of. irrigation. It is at all times too much at its mouth to admit of any but coasting craft; but ships may anchor two miles 'Horsburgh, off shore in six fathoms, with good holding-ground of mud, and metory, 1, 690. protected from southerly winds by the Coleroon shoal lying in that direction. . The seacoast is sandy, with small hills, which, viewed from a distance, appear to be is' .s. About fifteen miles beyond Porto Novo, in the same direction, is Cuddalore, at the mouth of the Southern Penna, which, notwithstanding it has a great length of course, is at its mouth of inconsiderable dimensions, and admits only small craft, vessels of any considerable burthen being obliged to anchor a mile and half off shore, with six, seven, or eight fathoms water, - Off this 127

Pur-. ⁵ Madras Journal

Disp. 22 Aug 1849.

Rest-India Di-

ARCOT.

⁸ Horsburgh, East-India Directory, 1. 590. place is a bank with shoal soundings, not exceeding five or six fathoms. From Cuddalore to Pondicherry, "the coast may be approached with safety to eight or nine fathoms, the soundings decreasing regularly to seven fathoms about a mile or a mile and a half off shore. From forty-two to forty-five fathoms, about six leagues from land, the bank has a sharp declivity to no soundings."

The number of tanks, or artificial pieces of water, in this district us very considerable, typecially in the vicinity of the two great streams, the Coleroon and the Penna. Besides the vast Veranum, or Viaran tank.⁹ there is a channel of considerable dimensions fed by the Coleroon, which serves also as a canal for the convergence of one to the iron-foundry of Porto Novo, and communicates with the Vellaur river near that place. There are also two tanks of great magnitude in the north "of the district, fed by" channels from the river Palar, and upwards of 3,000 tanks of scientlor size."

¹ Report, utsupra, 58.

9 Madras Journ

of Lit. and Sci.

iv. 311.

³ Report of Proceedings of the East-India Company in regard to the Culture of Cotton, 404.

³ Heyne, Tracts on India, 11, 13 Madras Journ. of Lat and Sci. in 35 — Wight on the Land-winds of Coromandel. The soil near the coast is sandy,¹ and generally barren; further inland it is mixed with a black mould, and in many places is red and gravelly. A great proportion of the land is waste, and covered with a stunded jungle, so that not more than an eighth of the area is under cultivation; but the practice of clearing the land is annually extending, and the parts under cultivation are skilfully managed, being rendered very productive in rice and most other grains suited tors hot climate and well-irright d soil. Cotton is also grown.²

The climate is exempt from an iden vicisatules of temperature, and storms are less frequent here than in most other places on the Coromandel coast. In the vicinity of the shore the temperature is comparatively moderate during the prevalence of the sea-breezes; but when they give place to the landwinds during spring the heat becomes very distressing, and is accompanied by great aridity, against which neither glass nor wood is proof,⁵ the former breaking suddenly from the expansive power of the heat, and the latter from the samcause warping, cracking, and splitting. The thermomete sometimes reaches 115° in the shade, and according to som reports it occasionally rises as high as 130°.

The mineral wealth of this district is small, with the exception of a rich mine of iron ore in the south-eastern part, fu

nishing metal of excellent quality, which is reduced at Porto Novo by a company of European capitalists.4 No satisfactory & Report, at supra, information is accessible as to either the botany or zoology of ⁶⁶. the district, nor indeed as to any branch of natural history.

According to the census taken in 1851, the population amounted to 1,006,005. Assuming the area at 7,600 square miles, and the population as above stated, the result will show a relative density of 132 to the square mile. The proportion of Mussulmans and others is stated to be about one twentyfifth part of the whole; the remainder of the population being Hindoos.

The principal routes are-1. From north east to south-west, from Madras to Trichinopoly. 2 F om nort'i to south, from Madras, through Pondicherry, to Cuddalors, 8. From east to west, from Cuddalore to the town of Salem. 44. From southeast to north-west, from Pondscherry to Arcot.

Cuddalore is the seaf of the civil establishment of the distruct; Trinomalee, and the Freuch settlement of Poudicherry, also locally within the limits of this district, are described under their respective names in the alphabetical arrangement

ARCOT' (North orn I wission) .- A British district under the 'EIC. Ms. Doc. presidency of Matras. It is bounded on the north by the British district of Nellore, on the east and south-cast by 2 Report on Medithe British district Chingleput, on the south by the British cal Topography district of Arcot (southern division) and Saleis, and on the Centre Division of north-west by Mysore and the British district of Cuddapah; and hes between lat 12° 22'-14° 11 long 78° 17'-80° 12' The area² is e turnated by one authority at 5,571 square miles; according to another, at 5,790. In the south of the district, Table, 1851. Madras Journal and also in the easiern or maritime parts, the surface is low and level; but in the west and north-west hilly, and in some places mountainous, attaining at Climbaucum Durg (a mountain near the northern frontier, and connected with the Eastern, Buchanan, Ghauts) an elevation of 2,550 feet above the level of the sea 4 The prevailing geological formation is stated to be primitive; Mysare, Canara, consisting generally of granite, and the rocks allied to it. the ind Malabas, Those monutains and hills are richly metalliferous, containing supra, 30. ores of iron and copper," each yielding a large percentage on Heyne, Tracts on their respective metals.7 The principal river is the Palar, which, Journ. As. Soc. rising in the territory of Mysore, pursues a direction generally Beng 1835, pp.

and Statistics of Matiras Army, 80. ³ Parliamentary Return, April, 1851. Madras Census of Literature and Science, iv. 197-Monteith, Visit to Cumbaucum Droug. Journ from Madras, through 6 Report, ut India, 108.

easterly, and entering this district about lat. 12° 58', long. 78°.30', flows through it, continuing its casterly course for about 102 miles, passing close to the towns of Vellore and Arcot, and subsequently crossing onto the British district of Chingleput. Though a considerable torrent during the rainy season, it is at other times dry on the surface of its channel, though water may at all times be obtained by digging therein. There are several smaller streams, such as the Poincy, the Soonarmukai, and some others, all devoid of water in the dry season, but during the periodical rains flowing freely, and replenishing the tanks and channels for irrigation. Tanks, or artificial pieces of water, are very numerous, and the dimensions of some are surprisingly great. That of Cauvery-pak is eight miles long and three broad. Besides many channels for irrigation, a canal has been made from the southern extremity of Pulikat Like to Madras, distant twenty miles; and by this communication that city receives abandant supplies of charcoal,⁸ fireward, regotables, grain, fish, and other articles of consumption.

⁹ Report, ut supra, 31.

⁹ Buchanan, Journ from Madras, through Mysors, Canara, and Malabar, 1.24. ¹ Hoyne, Tracts on India, 11. Medras Journ. of Literature and Science, iii. 35.

⁹ Madras Journ. of Literature and Science, iv. 199-Monteith, Yisit to Cumbaucum Doorg. ⁹ Id. uz. 812-Smith on Tableland of Cumbaucum Droog. ⁷ Heyng, IQ.

The climate is very sultry during the spring months," when the atmospheric currents, popularly cerned the hot winds of Coroman 11, prevail, during which the temperature is as high as 115° in the shade,¹ and acc. Jing to sand statements, has even reached 130° in a similar position, On Cumbanoum Durg, however, in consequence of the freat elevation, the temperature is much moderated, and in January was found to be 65° at noon, or 12° below that of the neighbouring seacoast; but during the most oppressive part of the hot senson it has been noted as high as 98° and 99% in the shade." In general the hot and parching land-hinds are found to be more intense in the vicinity of the mouths of the deep valleys of the Eastern Ghauts "These winds' are frequently so hot that they destroy men and animals his exposed to them for a short time. It is not very uncommon to see large kites and crows, while on the wing, drop down at once, as if they had no life in them. Nor is it an unfrequent occurrence for a place having from five to ten thousand inhabitants to lose four or five in a day, in consequence of exposing then selves to this wind for too long a time." Glass cracks and flies in pieces, and nails fall out of woodwork, which shrinks, splits, and shivers. Spontaneous

1.0

ARCOT.

combustion sometimes takes place in the woods and jungles. from the friction against each other of the scorched bamboos and trees. On the coast, and for a few miles inland, this heat and aridity are mitigated by the influence of the sea-breeze. The south-west monsoon, which is felt with great violence in the countries west of the ghauts, and also on the table-lands buttressed by their ranges, is scarcely felt here; except by the freshes in the Palar and other torrents having their risd in the more elevated regions lying west of this district. That monsoon, the influence of which is thus felt, prevails from June to October, and is succeeded by the north-east monsoon, which harbingers the rainy season on the Coromandel coast, and which is felt with varying violence unal February, the average fall of rain during its continuance, being thirty inches." The "Report on Medisoil on the plains is for the most part sandy, mixed with loam of Madras, 14, and gravel it is extensively cultivated, principally with rice it. and other grains, and even in the mountainous tracts there is a considerable portion of fertile.ground. Cotto a is the principal commercial crop.

The population according to the latest official return is 1,485,873,6 an amount in high compared with the area fur a Madres Census nished by the sare withouty (5,790 square miles), indicates a relative density of st. 14 251 to the square mile. The language spoken in this collectorate is the famul. The principal routes are -1. From east to west, from Madras through Arcot to Bangalare. -2. From north-ist to south west, from Madras timb. A recett to Coimbatore. 3. From north to south, from Chittoor to Arcot. Ar ot, the principal place, Vellore, Chuttoor, are described inder their respective names in the alphabetical arrangement. 8 -

ARCOT, if the principal place of the northern division of the IEIC. Ms Doc. British territory bearing the same name, is situate on the right Rennell, Memoir side of the river Palar. The site is advantageous and salu- stan, 265. brious, being of a gentle eminence, sloping down to the bank. The bed of the river is about half a mile wide ;2 but in the dry Buthanan, season the stream is not sufficient to turn a mill, and the Narrat of Journ. channel 13 sometimes even totally dry? Water of good quality through Mysore, Canara, and Malacan, however, always be obtained by sinking pits into the sands ber, t. 16. which form the bed.

* Arkaf of the Oordoo and Persian writers."

Tables, 1851.

ARCOT. The military cantonment can accommodate three regiments;

² Report on Milltary Topography and Statistics of Centre Division of Madras Army, 34 one of European, and two of native cavalry. There is an extensive barrack for Europeans,⁸ built of brick and lime mortar; and contiguous are three hospitals, well constructed, well ventilated, and in all respects commodious; besides other buildings requisite for such an establishment. There is a neat Protestant Episcopal church adjoining. The old fort has been nearly demolshed; but its oftline can still be traced almost throughout its entire extent, which was once very considerable. In the town are the runs of the place of the flawaub of Arcot, bouldes the remains of various buildings erected by Mussulmans, and some mosques, still is a state of repair. The town, with the talogk of subdivision annexed, is stated⁴ officially to have a population of 53,474, inhabiting 10,042 houses.

Arcot occupies a prominent place in the history of the contests waged in this part of India during the earlier part of the eighteenth charury. Here Chve confirmed the military reputation which is find previously acquired by some adventurous exploits in other quartered. The English having previously taken but feeble measures to support their ally, the well-known Mahomet Ali, Clive suggested an attack noon Arcot, then held by a rival power, and offered himself as the commander of the expedition . And suggestion and offer were accepted ; but the force placed at his disposal was alto, ether disproportioned to the service for which it was destined. It consisted but of 800 sepoys and 200 Europeans with three field-pieces; and with this small force an attack was to be made upon a fortress garrisoned by 1,100 mgs. "On spproaching the place, a violent storm of thunder and men full; an event which might certainly be regarded as a misflerune rather than an advantage. It proved, however, the latter; for Clive, marching his small force through this war of the elements, a thing regarded as unparalleled in India, was looked upon as an assailant whom it would be vain to resist;" the gar san accordingly abandoned the fort, and Clive took possession of it. The enemy, however, having received large reinforcements, under Rajah Sahib, son of the celebrated Chundz Sahib, became in turn the assailants, and Clive was called upon to defend the place which had so remarkably passed into his hands. This task he performed with consummate skill, though his force was so small that he was

⁴ Report, ut supra, 32.

ARCOT.

obliged to husband his resources with the greatest care. Being summoned to surrender, he replied in terms of haughty defiance. At length, on the 14th November, 1751, the enemy commenced the attack long threatened, and from which nothing short of complete success was anticipated. This attempt, and its results, are thus recorded in a modern historical work :5-

"The day of attack was one among the most distinguished of British India, in the Mahometan calendar.', Happy was the Mussulman to whom it brought death from the sword of the unbeliever, for his fall was regarded as but a sudden introduction to the highest paradise. By this belief the enthusiasm of the enemy's troops was wrought up at use to madvess, and it was further increased by the free two as in intoxicating substance called bang. The morning same, and with it the expected movement. Clive was awakened, and found his garrison at their posts, according to the dispontion which he had previously made. On the enemy's side a vast multitude were in: motion, bringing ladders to every part of the wall that was accessible. Besides these desultory operations there were others in progress, all directed to the same end. Four principal divisions of the enemy's troops marched apon the four points where an entrance to the fort seened the more likely to be effected-the two gates and the two breaches which had been made in the wall. The parties ho attacked the gates. drove before them several elephants, armed with plates of iron on their foreheads, with which it was expected they would beat down the obstacles which stopped the course of the assailants :' but the device was more disastrons to those who employed it than to those against whom it was direct. The elephants, wounded by the musketry of the British ince. furned and trampled upon these who were urging them forward r. At the north-west breach, as many as'at was capable of admitting rushed wildly in, and passed, the first trench before their opponents gave fire. When given, it was with terrible effect. .A. number of musket were loaded, in readiness, which those behind delivered to the first rank is fast as they could discharge them. Every shot didt execution, while three fieldpieces contributed effectually to thin the number of the assailants. In a few minutes they fell back : but the attempt was only suspended, not abandoned. Another and another party

Thornton, Hist.

followed, and were driven off, as had been those who preceded them.

"To approach the south-west breach, the enemy embarked seventy men oh a raft, who thus atten, ted to cross a ditch, and had almost gained their object, when Chve, observing that his gunners fired with bad aim, took the management of one of the field-pieces himself. This he worked with such precision and effect that a few discharges threw the advancing party into confusion. The raft was overset, and those on board thrown into the water, where some were drowned. The remainder saved themselves by swithing back; abandoning the unfortunate raft which was to have borne them to the breach.

"These various attacks occupied about an hour, and cost the enemy in killed and wounded about 400 men. After an interval employed by the essellants in endeavouring, under much annoyance, to carry off their dead, the firing upon the fort was renewed, both with cannon and musketry.' This was again discontinued. A formal demand of leave to bury the dead was complied with, and 'a truce of two hours agreed upon. At the expiration of the prescribed time the firing once more recommenced, and lasted until two o'clock on U e following morning, when it ceased, never to be renewed." At daybreak the gallant defenders of the fort learned that their besiegers had pre-ipitately abandoned the town. The garrison immediately marched into the enemy's quarters, where they found several pieces of artillery and a large quantity of mnumition. These spoils were forthwith transforred to the fort, and thus ended a siege of fifty days.

"Military insterp records few events more remarkable than this memorable at be." Its conduct at once placed Clive in the foremost rank of distinguished commanders. Justly has it been said that he was 'box a soldier." At the time when with a handful of men, most of them unpractised in the operations of war, he defended the fort of Arcot against a force several thousand strong, his military experience was small, while of military education he was entirely destitute. His boyhood had passed in idleness, or in the reckless perpetration of mischief, while the few years which he had numbered of manly his had, for the most part, been occupied with the details of trade. Deprived of all the means by which, in 184

⁶ Lawrence, Narr. of the War on the Coast of Coromandel, 14. ARC-ARE.

ordinary cases, men are gradually prepared for the duties of military service or compand; he showed himself a perfect master of the arts of war." Like all other eminent commanders, he communicated to those under hua a spirit of devotedness and self-abandonment, which is among the most graceful as well as the most valuable qualities of a soldier. An instance of this occurred among the native troops employed in the defence of Arcot, which is alike honourable to them and to their commander. When provisions became scarce, and there, was ground for apprehending that famine woull compel a surrender, the sepoys proposed that their diet should be restricted to the thin gruel in which the rice was boiled, and that the whole of the grain should be given to the Europeans as they required more nourishment." With such a spirit pervaling his "Malcolm, Life or httle garmson, Chive might well look forward to a successful Clive, 1 96. termination of his brave defence of Arcot, but that spirit his own military virtues i ad fistered and called forth "

On the evening of the memorable day, reinforcements, dispatched from Madras for the support of Chie, entered the town, and a few days afterwards Chye left the rase, for a field where his services were more pressingly required Arcot was taken by Hyder Ah when that invader ravaged the Carnatic; and beyond these facts there is little in its history of interest or importance. Distance froja Madura, NE, 220 miles; Tamjore, N., 145; Cud slore, N., 88; Langalore, E., 118; Vellore, E., 14; Madras W., 65. Lat, 12° 51, long 19° 24.

ARCULGODE .- A town in the native state of Mysore, ELC. Ms. Doc. under the administration and control of the government of India, distant N.W. from Seringapatam 49 miles. Lat, 12º 46', long. 76° 7'.

· ARDANJI, in the British district of Tanjore, presidency of ELC. Ms. Doc. Madras, a town on the route from Tripatoor to Negapatam, twenty-eight miles east of the former. Lat. 10° 11', long. 79° 3'.

ARDYSIR - A town in the native state of Cutch, under EIC. Ms. Doc. the political supremutendence of the presidency of Bombay, distant N.E. from Bhooj seventy-five miles, Lat. 23° 38', long. 70° 50/.

AREFJAW, in Sinde, a large village on the route from B.I.C. Ma. Doc. Sehwan to Larkhana, in the fertile island inclosed between the

ABE-ARK.

Indus and its offset the Narra.' It is situate eight miles south from Larkhana, the same distance west of the Indus, and one mile east of the Natra. Lat. 27°24', long. 68° 9'.

AREENG, Vor AURUNG .- The principal place of the

pergunnali of the same name, in the Reitish district of Muttra, heutenant-governorship fi the North-West Provinces, a small town on the route from muture to Deeg, and nine miles west 'of the former. ' Here the army of Holkar, the Mahrafta chief,

I E.I C. Ms. Doc.

² Thorn, Mem. of. was encamped, Oct. 7, 1804,² and being attacked by the British War in India, 371, 372, which their chief led the way. About thirt of their number

E.I.C. Ms. Doc.

BIC. Ms. Doc.

Statistics of N.W. Prov. 185

1 E.I.C. Me. Doc.

Duff, Hist. of

Mahrattas, lil. 269.

77° 36'

AR EPADGAH, in the British province of Arracan, presidency of Bengal, a town 63 miles N.W. of Arracan. Lat. 21° 6', long, 92° 33'.

under General Lake, sought safety in a precipitate flight, in

were killed, and wever at made prisoners. 'Lat. 27° 29', long.

AREEPORE! or HARBEEPOCK, in the British district of Ghazeepoor, heutenaut governors in of the North-West Provinces, as town 32 unles NE of Ghazeepoor, 40 miles W. of Chupras Areepore has a population of 6.382.2 Lat. 25° 49', long 84° 2'.

ARGAUM, in Hyderabad, or territory of the Nizam, a village near the northern frontier, towards the British territory of Saughr and Nerbudda, some distance southward of the range of mountains bounding the valley of the Taplee on the south. This place is frendered memorable by having been the site of an action which took place on the 28th November, 1803, between the British army commanded by Major-General Wellesley (afterwards duke of Wellington), and that of the Mahrattas commanded by Scindia and Munny Bappoo, brother of the rajah of Berar, in which the latter was defeated with great loss. A medul² in commemoration of the victory was struck in London, in 1851, and presented; under the sanction of the Queen, to the surviving officers and soldiers who were engaged in the action. It is situated in a plain much cut up by watercourses,3 and on the route from Ellichpoor to Aurungabad. Distance 40 miles S.W. of the former, 135 N L of the latter. Lat. 21° 2', long. 77° 2'.

E.I C. Ms. Doc.

² India Military

Disp. 5 March, 1851.

.8 Thorn, Memoir

of War in India,

801.

ARIANCOOPAN .- See PONDICHERRY.

ARKAIRY .- A town in the native state of Hyderabad, or

dominions of the Nizam, distant S.W. from Hyderabad 104 miles. Lat. 16° 50', long. 77° 6'.

ARMEGON, in the British district of Nellore, presidency of Madras, a village situate on the coast opposite to a shoal of the same name, between "the inter edge of which and the coast there is a space from three to four miles wide, now called Blackwood Harbour,"1 One of ist barhest settlements of the 'Horsburgh, East-India Company in the Carnetic was founded at this place, where a factory was created in 16.3.5. defended by twelve pieces of cannon. Distance N. of Madras 66 miles. Lat. 14° 2', long. 80° 12'.

ARMOREE .- A town in the native state of Berar, or ter- EIC. Ms. Doc. ritory of the rajah of Nagpore distant S E, from Nagpore 74 miles Lat. 20° 28', long 80° 2'*

ARMOYAMCOTTA, # the British district of Madura, E I.C. Ms. Doc. presidency of Madres, K , whi intuate 20 miles N. from Ramnad, and 53 wies 5 2. of Madura' Lat. 1 = 40', long. 78° 56'.

ARNALLA.1-An island off the coast of the Northern "EIC Me Doc. Concan, presidency of Bounday, say ate one mule from the mainland, the intervening changel being navigable for vessels of considerable burthen ? On the island is a fort, which, in * Horsburgh, 1781, was taken by the British army under General Goddard 3 tory, 1, 469. Distant N. from the city of Bombay 85 miles, Lat. 19° 28', Mahrattas, ii 434. long. 72° 47'.

ARNEE .- A town in the na ive state of Hyderabad, or ELC Ma Don. dominions of the Nizam, distant S. from Omrawuttee 55 miles. Lat. 20° 4', long. 78° 4'.

· ARNEE, in the British district of Areat, northan divi- 'BLC. Ms. Doc. sion, a town with Butish cantonmerit." Its site is rather 12w² Report on Centre and flat, yet with a sufficient declivity towards a small river dras Army, 43. about a quarter of a mile distant. to carry off the rain thither even during the monsoon The river being fed by springs, affords an unrematting supply of excellent water Thể country around is open; the nearest hills, which consist of granite and syenite, being six miles distant; and there is scarcely any vegetation, except a few straggling raims and some patches of stunted jungle. The soil of the plain consists of disintegrated granite, mixed with sand or clay, and in many places is impregnated with impure saline matter, chiefly salts of soda,

Directory, i 598.

East-India Direc-

Division of Ma-

ARO-ARR.

which during the dry season cause a white efflorescence on the surface. This place, formerly a strong fortress, is now much decayed. It is a station for European troops, the cantonment of which is within the now delapidated rampart, but for some years past has only been occasionally occupied as a temporary depot Immediately opposite to it are two bombproof ranges ut buildings, forming the officers' quarters; behind these, and about three hundred yards distant, are the barracks, calculated to accor modate one European regiment. These are also bomb-proof, and are spacious and strongly built, forming three sides of a square; the fourth side being occupied by a wall with a gateway. Contiguous is a commo-.dious hospital Elevation above the ses 400 feet. Distance from Madura, N.E., 207 miles; Tanjore, N., 131; Bangalore, E., 119; Vellore, S.E., 20; Arm. 9, 17; Malins, S.W., 74. Lat. 12° 40', long. 79° 21'.

AROOA. - See DOMRAWOR

1 R.I.C Ms Doc.

⁹ Garden, Tables of Routes, 207.

AROUL, in the British district of Manpooree, lieutenantgovernorship of the North-West J'a mces, a small town or village on the route from Mutt.s cantonment to that of Mynpooree, and twenty-three miles? west of the latter. Water is plentifu, and supplies may be collected from the surrounding country. The road in this part of the route is tolerably good in dry weather, bu; Caring the rains in the latter part of summer, is in many places under ware to the depth of from Archer, Tours in one to three fort the country in level and partially cultivated. Lat. 27% , long 15° 45'.

> ALPIILLEE -A to m in the native state of Berar, or dominions of the rajah of Nagpore, distant S. from Nagpore 110 - les. - Lat. 19° 44', long. 79° 58'.

ARRACAN PROPER -See AKYAR.

B.I C. Ms. Doc.

³ India Pol Disp.

22 June, 1863.

ABRACAN,¹ & province of India, situate to the east of the Bay of Bengal, is bounded on the north by Chittagong, from which it is divided by the Naaf river and the Walli hills; on the east by the Yoomadoung range of mountains, which separates it from fra; on the south by a portion of the British province of Fegu,* and on the west by the Bay

* The narrow strip of the Arracan province stretching southward from the Kintali pass to Cape Negrais has been recently annexed to the British province of Pegu.

Upper India, i. 55 E.I C. Ms. Doc.

139

of Bengal. It lies between lat. 18° and 21° 33', long. 92° 10'-94° 50'. Its extreme length from the Kintalee pass to its northern extremuty is about 290 miles? Its greatest breadth is at the north, where it measures ninety miles from Ramoo to the central ridge of the Yoomadoung mountains, eighty miles further south it is seventy miles broad, measuring from the mouth of the Kuladyne river to the summit of the mountains. For some leagues south of this, the coast is very much interrupted by bays² and creeks; and thence onward to its most "Horsburgh, extreme point at Cape Negrais (beyond the recently-defined East-India Direcboundaries of Arracan), the mainland is a very part of strip, Crawford, Em-basy to Ave, 473. measuring rarely more than twenty miles, and on as average ³ Pemberton, not more than fifteen miles across.3 The area of the province Report on the Eastern Frontier. is 13,484 square miles.4

The coast is skirted by many islands, the more important of Return, April, which are Ramree, Cheduba, and Shaptree. That parts of the 1851. 5 Pemberton, coast lying between the Naaf and Arracan rivers is lined by 7.84 shoul banks, stretching in some parts two or three miles from tory, il 7. the shore. Further south the coast is lined by a number of Crawford, Emrocky islands, of which these called the Broken Islands and the Terribles are the larger; but neither of these groups has the slightest appearance of cultivation 6 The remainder 6 Horsburgh, of the coast from Ramree to Kintalee is excessive'y rugged and rocky, indenied by bays which afford no shelter for ships, studded by islands, and beset by various sources of peril.7 * Pemberton, 8. "Between the Kuladyne and Sundoway rivers," says Pember- 10-17. ton," the whole coast consists of labyrinth of creeks and Burness War, tide-nullabs, all of which termine at the foot of the lower x xvi ranges, and receive the contribt ons of numerous small supra, 7. streams." The physical aspect of this country is very diversified; hilly, but having briensive flats and valleys, the latter of which are generally fertile and highly, cultivated, being intersected by numerous small privers. There is, however, abundance of low marshy land overrun with thick jungle, . Crawford, Emand so much cut up by rivers and tide-nullahs. as to render bassy to Ave, 473, communication by land very difficult, m some instances almost An Journ. impracticable ;9 the principal intercourse between the stations II. 38, IIII 509, Transact Medical and villages being carried on by water. Along the whole line Soc of Bengal, of the eastern frontier, the boundary between Arracan on the As. Res. avi. 354. one side, and Ava and the newly-acquired British province of Report, 96,

Parliamentary Horsburgh, Direc-

11. 6, 7.

Horsburgh, il.

u. 207.

Pegu on the other, is formed by the Yoomadoung mountains. This range is a portion of the great chain which, running from the south of Assam, in lat. 26° 30', extends to Cape Negrais. The height of the resultains varies, averaging at this part from three to four the word feet. The Blue Mountain, in lat. 22° 37', long. 93° 11', w and to be upwards of 8,000 feet above the level of the seal The inhabitants of these mountainous tracts consist of several independent tribes, who have never submitted to any government. They lead a life of hardship and danger especially the working . Lo are stoutly made, though dimunitive in size. The cultisation consists in clearing away the thick forests and shrubs which clothe the mountainsides,² and preparing the ground for the seed. Rice and cotton are the principal productions; but tobacco and some esculent vegetables are planted by the sides of streams. Over this range there are more al passes, but that called the Aeng resterie superie for all others, and is an in llent road, by means which, be we the Rurness we at 1'95, a great trade was carried on between Area an and Arean which it is said 40,000 men where insuring an dered. "Subsequently, however, this commerce de lined, on are unt of the want of confidenced in the Burnew government and people. There are several low ranges in hum stretching along the coast,4 but all are considered; remiliations of the great chain. They abound i Crests.

The principal rivers of Arracan are the Mooo, K i dyne or Arraca. There, Lemyo, Talaz, and Aeng. The sources of the three former are among the formutains to the north of Arracan, about lat. 22° 30°. They flow in a southerry direction, and are on an average not more than twenty hules distant from each other; after a course of rheat 150 miles they disembogue into Hunter's Bay, where they are connected by numerous creeks, and by which the communication in thus part is carried on. The Talak where is for many nules nothing more than a mountain torrent, and is only navigable for the last twenty-five nules of its course.

The Aeng river during the spring fides is navigable up to the town of that name, which is forty-five miles from its mouth. Both this river and the Talak take their rise in the Yoomadoung mountains, and empty themselves into Comber-

¹ Pemberton, ut supra, S.

² Journ. Às. Soc. Bengal, 1841, pp. 080, 702-Phayre, Account of Arracan.

- 8 B I.C. Ms. Doc.
- 4 Pemberton, 18.

⁶ Phayre, ut supra, 680.

140

mere Bay, twenty-five miles east of the town of Khyouk Phyoo.6 There are no lakes in the province.

The climate of Arracan has generally been considered very injurious to Europeans, as w I as to in tives of other parts of India; and the great montality of Jpa engaged in the first Burmese we forded mela choly a so then of the truth of this belief. The excussive Lost, and the monsture arising from the morasses and swampy ground with which the province abounds, added to the fact of its have to so great and extent hemmes in by sails and mountal samplet r indeed suffi-" ciently account for the unitabliness; but the game mortality among the British in sps was, without doubt,ded by other As Dr. Griefsel Unics as his report on the medical causes. topography of Arracan, " the long and painful marches which the soldiers underwent previous to their tarnval of this fatal spot, the strip of rest after extreme fathers, relaxation of mind after in a resitement, exposure t old and damp, indifferent Void and bad quarters, with other matters freident to a soldier's 'ne, all were are enced by the troops new so universally visited with House I is only the sterior, Transactions of however, which is cuaracter of by the great degree of the Physical Soc. healthine s; Akrop, Sand way, rate Khydel, 11r oo, situate on 1 204. the seashore, have long been known to be har more favourable - to the retention of lealth than most parts of the province, while the town of Arracan and the village of Ralak, situate inland, are peculiarly injurious.8

The sear 2.s and sweet the wet and dry; the first of these Journ of Geo. commences in F ; and lasts till Couber, iter rain gradually Transactions of decreasing in Hunsency and violence from the month of Sep- Medical and Physical Soc ut tember:9 it r.is also occasionally in Noveman and Decem. supra it 205. ber. Sickness prevails at the convencent and cosertion Medical Science, of the rains. The months of Pfurch, April, and May, are the y Journ. As Soc. hottest; and m the interior \$1.0 heat is ver great, the thermo- Bengal, 1841, p. meter' at not generally prove gabove 90°, bu falling gradually As Journ axiii. The n.ghts a ? the seacoast are compara- 509 Halstead, Journ. towards sunset. tively cool, being exposed to the starbreeze from the south- As Soc. Bengal, west : more inland they are frequently accompanied by a dense mist; in the middle of the day there is also frequently a thick haze at this season of the year. The cold season extends from the end of October to April, and is by far the most healthy 141

6 Pemberton, Report, 7.

⁹ Pemberton, 160. Soc 176. Medical and 873

1841, p. 373.

period of the year, the temperature rarely exceeding that of summer heat in England.

The north-east monsoon prevails in this season;² the southwest monsoon setting in at its conclusion, and extending to the time for the first interval of the former, though its course is something interval of the former, though its which come on a sut the charge of the moon. At this time the coast is very perilous to apply wh, on account of the heavy seas and the numerous dangers. In king in $U = min(t)^3$

Very little information has been to be define to the geology of Arradan, the thick and impendentle forests which cover the mountains rendering examination into the different formations and structure of the rocks allost unpracticable. That which exists, has principally been acquired from cuttings made for the construction of the App Pars' clay-slate is found, and lower down, towards the seas', rejendent of formations amin prevail; while on the poster or eastern r in, the ite Man river is filled whit blocks of basalf the man trained are instant to the betweet it and the role of the Man river is shown to the betweet it and the role of the Man river is instant to the betweet it and the role of the formation of the trained betweet it and the role of the sease of the seast the role of the seast the seast of the seast the seast of the seast of

Mr. Crewford whites this range to be of primary formation, and the consideration of plate and granine. Femberton doubts the activacy in this, so he had never allow or heard of the latter being found in any of the hills of Arrayan? The geological formation 4 the low ranges of hills to the north of Arrayan consists of conditions, frequently combined with a stiff ferresimilar (algoright Along the seacoast and in the islands of Ramree and Cheduba, indiction is the provailing rests.

There are vary, a indications of a volcanic to the in Arracan.⁸ Along the coast, and no the islands of Ramme and Cheddla, are clouded "not hy coast one, red with a great sward," from which usue aprings of modely water, emitting by these of gas. Two severe parts gakes have taken place in the province, one in 1763, the other 1.1883, (By the litter four hills were rent asonder to the width of first third out first only feet; and in the plains its effects were summaly, "the earth opening in several places and throwing up water, and of a sulphurous smell." From Nayadong mountain, near Khyoul Physic, in the height of several hundred feet. Of the mineral resources of

² Halstead, Journ. As Soc Bengal, 1941, p. 373 Journ Roy. Geo. Soc. 1831, 176.

³ Journ Roy Geo. Soc 1831, p. 176. Horsburgh, ii. 18. App. to Wilson's Burmese War, p XXXVI.

⁴ Report of Committee for Investigating the Coaland Mineral Resources of Indis, 56. Calcutta Journal for 1838, p. 100.

⁵ Ut supra, 18

⁶ Rmbassy to Ava, 672.

7 Ut supra, 18.

⁸ Report of the Committee on the Coal and Mineral Productions of India. Lieut. Foley, in Jour. As. Soc. Bengal, 1855, p 28. Journ. As Soc. Bengal, 1841, p 436. App to Wilson's Burmese War, p. XXVI.

142

this country very little is known. In some parts, however, iron-ore is found, and in Ramree some iron-mines were once worked; but the working has long been discontinued, the quality and price of the bioduct rend ring competition with that imported from Gr. & Br. an hope le " . " In the island of " Report of Com-Cheduba iron is found but in such small quantita s as to be of mittee on Coal no value.1 Coa has been found in the Sand way district, and ductions, 57. in the island of Ramree, is er ally ouk Physo. Fivourable re- Bengal, 1885, ports have been ins 's of 's quality, but it has not been extensively worked 2 There are several potroloum-wells, in the islands of Ran we and Cheduba, and the oil found is of excellent quality, though not produced in great quantities.8

The natural "150" of Ar 30. n is wery meagre ; the wild Coal and Mineral animal appear to 1 s the slephant, rhinour 1, 1, tiger, leopard, India, 56, 57 bison, hog, jungle est. monkey, and a kind of deer, called by Journ. As Soc. Bengal, 1853, the natives ghs. I the islands of Cheduba and Ramree also i the natives ghs. I the ichnica of Cheduba and Ramree also i p 555, and 1841, found the squired, larger that, that of Europe, and having its Calcutta Journ. back, t 1, and hend of a dua rown colour, what the rest of 1888, p. 158. Journ As. See. the body . * bright yellow. The partridge, pheasant, crane, Bengal, 1841, quail, snipe, and pige on realso met ... th. The latter bird 1 dem, 1835, p. 28. seems to be of a species paculian to this country being of a green cold a and the size of atwood-poreon. The domestic animals are why but do, or, and arres the form a of these assists we finisher our ultural labor ; er equally in treading out the rice, and & used as a beast of 'millon. The flesh forms good food ; . I shain r ligion production the natives from partaking of it. Mer however, are so strict to this part of their creed as wobject b out the flesh when offered - The 'torse is rarely, if exa, ade a beast of burthen; but a generally used The Burmah pony, import If en Ava, " Journ Roy. Gen Soc 1831, for the sada ... which, I work imall, is strong and mady was found particu- p. 177 larly us ful during the campaign of 1825; while camels, elephanis, and builders were rapidly dine poida. in number, this useful hole summal continued heathy; in thestanding Transactions of the want of rest and proper riburishment. - Poultry is Medical and abundant, and fish very plentary. The lat or, with rice, con- Physical Soc. stitutes the principal food of the n abitabits; and when dried forms an article of exportation Oys'ers, and various kinds of Bengal, 1841, shell-fish, are found in great quantities in the creeks along the pp 143, 967. seacoast.6 The edible birdness is found in the province, Soc 1831, p 177. 148

and Mineral Pro-Journ As Soc. p. 22 Id. 1883, p 264. 1 Journ As Soc. Bengal, 1841, pp 369, 449. ⁹ Revort of the Committee on the Productions of

6 Jour As Soc. As Jour. Tr. 356.

7 Crawford, Embassy to Ava, 474.

and is exported to Ava.⁷ Bccs abound near the mountains.

A profusion of fine forests deck the summits and sides of the mountains: the principal times are the α s and teak, masses of which clothe those forming the northern and eastern fror tier. in consequence, however, of the great difficuity and inconv hience attaining the conversione of timber from the hills, it is found 1 when a monikal to import it from the British district of Bassein, in Pegu. Lamboost of every description abound in all the more theights of the province. There " the also various other kinds 'or trees, as the jarul, pepul, toon, tanarind, plantain, girgu., t.lsah, and mimosas.⁹ The girjum is famous for the production of the v od oil, which is extracted by means of an incision made in the lower y. t of the trunk, from which, after the enquisition of fire to the ape, ture, the oil exudes in abundance.1 Inc plant in is another very valuable tree, not only as affording a wholesome sticle of tood, but also as being used for the production of paral. They gamboge-tree is found in the island of Cheduba, of a good size ; but its produce, at late as the year 1841, uses not appear to have been turned to use by the natives ³

P 80.
Id. 1841, p 805.
The soil is generally generally generalized on a time varianty of the seashore, and by the reduce of waters income. a. the bar's prevails. The creek, can? will also which is bar's the fractores all years and attained plane, being damme by a will be reduced to the purple of imigation, nead a first country to will be suited for a cultivation of rice, its staple produce, which is a spin the vicinest orons in India, and afterda a large " rplus for Pemberton, 16.
Pemberton, 16. exploration." No menure enriches the groups, the irrigation is apply of a plane.

These are various other products' in Arrae n. The sheef of these are takened, sugar, cotion, indigo, and black and red paper $m_{ij}^{m_{ij}}$, tobated produced in the Sandowev district and the island of Cheduba has been pronounced by experienced judges to be of excellent dayour and quarkly. The attention which has been paid to its culture for the just few years has been accompanied by the most satisfactory results; and it will most probably become an acticle of general exportation.⁶ Sugarcane grows in the province, and in the islands of Ramee and Cheduba; but its cultivation is little attended to.⁷. Cotton is

⁸ Wilson, Burmese War, App. p xxxv.

⁹ Pemberton, 14 As Res. 1vi. 377. Route by Aeng Pass, 1838, p. 137. Journ As Soc. Bengal, 1885, pp. 27, 86, 84, 88, 93. Journ. As Soc. Bengal, 1885, p 88 Id. 1841. pp. 142, 862 ² Journ. As Soc. Bengal, 1895, p 85. ⁹ ld. 1841, p 863.

⁵ Pemberton, 15, 16, 87 As Res 14, 377, 879 Journ. As Soc. Bengal, 1841. pp. 356, 359 Journ Roy Geo. Soc. 1831, p 177. App. to Wilson's Burmess War, P XEEV. Royle, Resources of India, 187, 250. 6 Pemberton, 167. 7 As Res. zvi. 378 Journ As. Soc

Bengal, 1841, 359.

generally planted on the mountain-sides, in parts of the jungle cleared for the purpose; it is, however, of inferior quality, and not cultivated to any extent 8 The indigo-plant is little re- 8 Journ As. Soc. garded, though the quality of the dye is rich and good.⁹ Bengal, 1895, p. 35. Fruits of various kinds and abundant, and generally fine. Id. 1841, p. 858. Among them are the pineapple, mango, cocoanal, plantain, szs. jack, and sweet lime; water-melons are also plentiful. The lime and orange are found only in the islands or Ramree and Cheduba, in on the mainland. The escule it segetables are the pumpkin, could, onion, yams, sweet p tatoes, and brinjal.1

Arracan possesses no navnufacture of any manufacto; but Journ As Soc. Bengal, 1841, salt² is produced to some estent in parts of the province near p 801. the coast, and in the island of Ramuree, especially at the " Our Soc 1881, p 178. It is obtained entirely by solar vapo a- Bengal, 1841, of Khy it Priva tion, is ." exc. "but mahir, and forms an article of end to . n. p. 144. A kind & coarse club is woven by the women, but it is worn only by the people of the province.

One of the many a hantages "ceruing to this province" from British administration is the sterily increase of commerce since it has come into the possession of that government. Rice and sult constitute the chi_f articles of exportation; the others are tobacco, sugar wood-oil, tet shout, buffalo-hides and horns, elephants' & cta, I stid firsh, and buille birdnests. Akyab is the printing of stole the province, and the trade is there comsideral La.

The imperiateonsist of Print's rates, woodens, muslins, cutlery, and give - most of wh in Micles are to be to and in the principal shart file to a. The tode between Ara can and Ava is carried an chiefly by the routes over the Xoomadoung mountains ; if at of Aeng being u, at reveated so, and bullocks being employee to effect the c. by muce. I is competimes, however, carried on ay ara; but this only in fine weath , Remperton, when boats are all to go round in stire . Ac. , and Task Calcuta Journ. are the principal at to of this thate; and the produces from 1838, p 140. various parts of the provider or brought' o these towns for sale to the Umme e manual ante. (The imports from Ava are becowar, day was weth, ik, beteld at, and passes

Of the runsrous routes and passes between Arracan and Ava over the Yoomadoung mountains, there are four or five used generally or occasionally. The most southern is that

1 Id ib. 877. ⁹ Journ As. Soc.

called the Kintalee Pass, which commences at a village from which it takes its name, and proceeds, in an easterly direction, to the head of the delta of the Irrawaddy. Another proceeds from Sandoway to Prome. The next route commences at the village of Tongo, and reaches to Padoung, a few miles below Prome, on it a Irrawaddy river, a distance of easily miles. So many nullabs ar obliged to be crossed in this route, and the ascent of the Yundoung montains at this pert is so precipitous, that Theulevant Browne, who traversed it in March. 1826, at it e chose of the war, pronounced a " impracticable for troops or laden cattle."4 The next is the Falek Pass, but this is rarely r sorted to, except by merchan's who veside in its immediate vicinity, for, independently of the man. + liff. Ities presenting themselves to the advance of tryps and cartle, arising from prepipitous ascents and descents, and from other auses, there is a for udable and fatal obstands to its general use, in the great scarby of water. The loss to be huned, which has long burn acknowledged the her of all the routes between Arracan and Ava, is that knewn as the Acng route. By this the commercial intercourse between these two countries is principally carried on. It commences at she town of Aeng. from which it takes its name, and process's 's Tsedo, where it d'rides into two branches, one deadu, to . Mage called Mo: boo, on the Irrawaddy river, the i ratio is the subegiven Huant. A particular description of this 1st In the article A. ag. There are two or three route by w. Chittagong and Arracan which deserve mention. "he fir 3 is that called Captain Ferguson's route, which loss from Eedgong vià Finginees, at the southern extremity of Chittagong, across som the ranges of first to the town of Arracan. A great portion of this route passes through a tot ly uninhabited and very runged country, covered in thuse place of the dense forests and uncorrood, and inte , tod by a merous small streams. It is nor or ar a neglected, own it to the decreasing importance of the city of A racan to which it log. I ac econd, and chief route, has its course merally along the cash, and lends from Chittagong to ' . h. Its total leagth 1- about a 20 miles. It is divided in , tour parts, the first of which con probends more than half the entire distance, being 105 miles in length, and extending from the town of Chittagong to Jalliapullung, on the 146

4 Pemberton, Report, 100.

Racezo river, lying within the limit of the province. The second division is from Jalliapullung to Tek Naf, a distance of twenty-four miles, running almost the whole way over a firm The crerks and nullahs which are crossed sandy beach. in this part of the route, are all fordable at low water. The passage of the Tek haf river (about a mile) occupies from half an hour to a hour. The u ind darmon extends from the Naaf to the Myoo about lifty-one miles . For the first to mity miles of this portion, the road runs a short undance inland, to avoid some bread and kep creeks; but for the rest of the way it proceeds along the seashore to the Myoo - This river is by far the most findable obstacle in the whole line, being between three and four miles broad, the time occupied in crossing val's trent an boar and twenty minutes to as much as three hours, according to the degree in which the boots employed are adapted to the purpose, and the strength of the wind. The length of the remainder of the road, after crossing the Myoo, to the town of Akyab, which constitutes the fourth division, is about fourteen miles, and passes over an open and level country.5 The third route is simply a variation of the former, s Pemberton. from which it Imerges at the village of Mungd v, on the south Report, 96-98. bank of the ant, and after passing round the head of the Guide, 1841, vol is. Naaf, joins the main route span at the Paswleh Nullah., This," part i. 217, however, is rarely monitor to, the other road being almost universally prefet al. The tray remaining route in this province worthy of n i.) is that which extends from Eand way north to Talak, and south along the shore towards Cape Megrais. It is but roughly executed, and can only be considered practicable " for light-armed bodies of men, unincumbered by artillery or cattle."6

The provisive is divided into three districts. The first and largest is Akyab, 6 Arracan proper. It consists of a valley running parallel to the seashore, and is very low and flat. The second, Sandoway, compreten ing the mainland between the eighteenth and not eteenth degrees of latitude, is mountainous, and intersected by rivers running across from west to east. The capital town is Sandoway,' and is considered the most ' 1d 93. healthy station of the province. The third, Ramree, * which E.IC Ma. Doc.

Bengal and Agra

6 Pemberton, 98

* The district of Aeng Lus been recently incorporated with that of 1 Agra Gauette Ramree,

May, 1858, p 829.

30

ABRACAN.

includes Aeng and the islands of Ramree and Cheduba. The first of these is considerable, and is separated from the mainland by a narrow and navigable channel. Cheduba is separated from Ramree by a channel some miles bread, and its capital. Khyouk Phyoo, is situate on the northern extremity of the island. It is considered healthy.⁸ The apprical inhabitants of Arracan are termed Mughs. When the province came into the possession of the British, the population was only about 100,000 ' In 1831 it had increased to 1"1540, and in 1839 It is now upwards of 327, WQ1 In 1839 the to 248,000. Mughs amounted to more than half the separation This is probably the case still, though the nor practice numbers must have been in some measure affected by the inerry ration consequent on the increase of commercial programmer's

Bhuddism is the prevailing creed of th's province, and is that universally incintained throughout the Booman empire, of which Arracan for any part. Its tenets seen involved in great obsourity, for while some writers have a sented it as a system of pure therein, and some appear to have glaimed for it even a higher classeter,² others affirm that its Chowe " do not believe in the existence of a Suprome Being, and quities as theirs such language se the following .- "That if there existed such a Creator, the world would not perish and be samulilated; on the contrary, he would be careful to good it in safety, # al pro-Capture Willowy, lowever, serve it from currippibility."8 states, that the founder of this relignor "he " when for his principles, wish m, justice, and benevolence from which principles emanate ten commandments held by h... followers as the true and only rule of their conduct." They believe in the transmigration of souls, and think that their behaviour in the present existence will affect their destiny in a future state, and regulate the number of transmigrations they are to undergo. The better life a man has led in this world, a happier prospect he has for another. How far the purity of moral principle above indicated is really maintaine ? ry the add. reats of Bhuddism may perhaps admit of question, not less that the soundness of their belief in the first great art clo of religion." The priests are said to be chosen from all classes of men: there are generally two or three in each illage, and they employ themselves in the education of the children. Good conduct,

8 Pemberton. Eastern Frontier, 91.

⁹ Bengal and Agra Guide, 1841, vol. ii. part l, 204 ¹ Parliamentary Returns, April, 1851.

² Prinsep, Thibet, Tartary, and Mongolia, 105, 107, 168,

8 As. Res. vii, 85. 4 Ut supra. 40.

5 As. Res avi 356. Lieut Foley, Jour. As. Soc. Bengal, 1885, pp 86, 87 Hodgson, Sketch of Buddhism, Roy. As. Boc. 11 245. Crawford, Embassy to Ave, 889.

and a certain degree of learning, are necessary qualifications for admission into the order. Further, the candidate must be free from blemish in all his limbs, and must be above the age of twenty before he can become a prist. There is little of ceremony in conferring the office. The condulate must answer satisfactorily certain used gradients and he is then invested with the superioral roby, a large yokaw manule reaching below the knew. A prace is obliged to live in cellbary so long as he retains his function; but if he choose, he may resign it and marry. The strikation is not regarded or progatory, or detracting in any degree from respectability of character. It is the custom for we persis to wear their heads shaved. They are allowed to ext nothing that has enjoyed hie, and chiefly subsist on rice. They are supplied with food by the laity. They reade either is bounds (monasteries) or in houses attached to the psychas. In each of the form r there is an unage of Gautma, which is worshipp d twice a day *

Puly for v 10 por atted array the Buddhists, and is in general Journ Geo Soc. 1831, p. 178. practice, the arily in Flat.ou to the number of wives which a man Captain Mahony, may pusses it my the extrat of his means of maintaining dem : Journ As. Soe fer g' known, h, wever, to have had more than three at once. Beng. 1841, p 4 App to Syme's The . . . is as ays regarde I as the head of the family, and Embassy to Ave, is loy, it up to by those who have become alligh to her husband subsequently is h wolf. Marriage is a contract unconnected with any ecclosian al regulation or religious ceremony, and in many cases is on , a private agreement. The want of form does not a, but to impair the validity of the marriage, but the parties thus united are held to be man and wife. When any marriage ceremony is performed, the following seems to be the customary mode of proceeding. The consent of the parties having been obtain I and a day fixed for the weading, the bride and bride, way moreed, accomps id by their relations and friends, to the Louise of the bridd's father, where a feast is provided for the guests, the bride s id bridegroom sitting together, and partaking feury lie same plate. The oldest man of the party strews flowers and pours water over them, and lays the hands of the bridegroom upon these of the bride, at the same time pronouncing his benediction. A ring is then taken from the hand of the bridegroom by his father, who places it on the third finger of the bride's left hand. They are now re-

⁶ Captain Laws, in As. Res. vii 42. Beng. 1841, p 480. 496, 500.

garded as man and wife. The husband generally resides in his father-in-law's house for a few days previously to taking the bride to his own dre"ing. The system of betrothing children is not practised; they marry as soon as arrived at the age of puberty, and the alliance is generally arreaged by the parents of the parties. Courtship some for the most part to be dispensed with. The discontion of murine as a work of little difficulty. If separation is occasioned in head treatment of the wife, she is permitted to depart, taking this her all her children and personal preparty. If, or and sydrary, her misconduct give rise to it, she must pay the hubbred from twen'y-five to third mpees. If it be the yash of both to separate, the desired abject is effected by their appearance before a magisti de mare v hose order she property is equally divided; the male chait to guivate the father, and the female with the mother - I'r V - clus separated are at liberty to form any new allianw⁷

The Mughe of Ar near appear to be long tited, and to retain their strength and faculties to a grad bgr. Mr. Halstend records an instance of a man-a nativo of Spe double-week and reached the age of 106, having weater is a digenere of four teen miles to see him, and the same distance on his return? Great respect is paid by the Vighs to old age. ' **•**

These is no presented method of deposing of the dead; that preferred is burning, which is considered by the Mughs more hono rable than burying, and is practiced by the rich, while the poor "or the sike of eccumy, resort to interment. A funeral is usually the mason of much and rein ang; music "As. Res, avi 375. and dancing frequently ending in dissipation and riot." The corps. of a priest is opened and embacaed; after which it is publicity exhibited for some time. It is then placed in a rich and highly-ornamented coffin, and prose test for about a year in a house built for the purse. At the end of that period the coffin is brought out, when a contran takes place among the villagers for the body, and the provinus party is entitled to pay the last how we to the remains of their priest by burning them. This is effect. I by firing the funeral pile with rockets: in the evening there are further displays of fireworks, and other demonstrations of rejoicing.1

7 Journ. As. Sou. Bengal, 1841, pp. 420, 422. Id 1895, pp. 37-89. AA. Res. xvi 878, 374.

8 Journ As Soc. Bengal, 1841, pp. 424-427.

1 Lieut. Foley, Journ As Soc. Bengal, 1835, pp. 81, 38, Wm. Carey, As. Res. ali, 188-189,

In personal appearance the Mughs resemble the Chinese:

the cheekbone is high and broad, the nose flat, and the eves oblique. They are of a Mulatto colour. Though short, they Their are a well-made people; hardy, muscular, and athletic. children are very slightly clad, and are accustomed to be exposed to all weathers. The custom of tattooing is practised only by the Kyonge, a hill tribe,? poticed a another place. * Dr Grierson, The hair, both of the men and women, is generally very beautiful, and of a glossy black co'cur. Both series pride themselves upon its fine quary. The females wear it parted in the Bengal, 1841, p. middle, and tied in a knot at the back of the head. The men wear a kind of turban, made of fine white cloth, which they entwine with their har They decorate themselves with no The custom, however, of boring the east or sails ornament# among them ; and Mr Halsterd tells us, "the heles is occupied " Journ As. Soc. by the eight," and when py filled with this, its place is taken up by a roll of paper o. a piece of silver. The dress of the Grawford, Emwomen consists of a cloth aghily bound round the bosom, with a large outer dress thrown over the whole person, and reaching to the knee. The unmarried women are distinguished from those married by thas wearing a description of tacket, which is assumed as soon as the girl is marriageable, and upon her entering the marriage state is abandoned. It is again adopted upon widowhood. The dress of the men is composed of a cloth wound round the undays and one thrown over the shoulders. The bachelors among that hve in a part of the village separate from the rest.4 The hat 'a which the Mugh resides is raised 4 Journ. As. Soc. on ples several fort f a che ground, and is constructed of bamboo. The came material is used for the dooring, wall, and framework of the r & which is covered with a thatch, made of the leaf of the har the The dwellings are easily and expeditiously erected, an 1 ----stance is always given by the neighbours of the person engaged in the construction of one. The space between the earth and the floor is occupied by pigs and poultry. The interior of u' e just a badly I ghted and ill ventilated. The furniture consists can of mate made of reed, and a wooden pillow, with which each member of the family is provided, whereon to lay his head. The people are uncleanly in their

Trans. of Med. and Phys. Soc. ii 210. Journ. As Soc. 706. Id 1842, p. 1144. Journ. Roy. Geo. Soc 1831, p 178.

Bengal, 1841, p. 429 bassy to Ava, 374

Beng 1841, p 421.

vent the Mugh from taking the life of any animal,* he partakes * It is to be observed, however, that many now make their livelihood by

habits and manner of hving. Though his religious tenets pre-

⁸ Trans. of Med. and Phys. Soc. il. 210.

⁶ Dr. Grierson, Trans of Med. and Phys. Soc. ii 210, 211 Journ. As Soc. Bengal, 1841, p. 425.

ARRACAN.

of the flesh without much delicacy of selection His appetite appears to be very voracious, and he devours indiscriminately. "From the rat to the elephant," says Dr. Grierson, "there is hardly any animal food too gross for the p late of the Mugh. Some species of maggots, and a variety of vegetable products of every jungle, are and to form a meal where nothing better is procurable."5 The most usual rowar, herever, consists of rice (which is served up in a wooden 's * 2) as d fiel. The Mughe take only two meals a day; one carly in the morning, the other 'at sunset. Thera is a custom knoing them of wa hing the mouth and right hand before and after every much; one of those outward purifications which enter more or less into almost all forms of false religions. Sur king tobacco, in the shape of cigars, is indulged in by work ways, and is a luxury towhich they are accustomed from & Rain i Chewing hobieco and pawn⁶ is also a farourite 1 stat. which blackens the lends, and causes them to have a disagreeable appearance. All classes among the Mughs are very hounable, and a fatour of any kind is et all tames most readily given. Listances are known of orphan endered adopted into fimilier, and treated by the Leads of them as their own offspring. There is in most villages what 11 called a "travellers' house," where a stranger is sure to meet with every care and attention. The Mughs bear the character of being honest, both among themselves and in their dealings with foreignors; their word may get rally be taken. They are very superstitious, and will as proceed out of doors after dark, except in company, facy og that, il alone, they might meet with some eval spirit, which they suppose every tree or rock of a singular appearance to contum. Notwithstanding they are by no means deficient in personal courage. They are indel .ntly disposed, and Jislike any fixed occupation. The men are employed in agricultaral pursuits, or fishing ; the women are engaged in their household duties. Higher wages are enjoyed by the labourers of Arracan than by their neighbours; and at the second of harvest many of the inhabitants of , Chittagong come to seek employment. Although the Mughs are slothful in their disposition, they are very fond of bunting, and delight in all violent exercises, such as wrestling, boxing fishing, which is certainly a practice not reconcilable with that regard for animal life which is understood to rule the Mugh conscience.

and a game peculiar to the country, called keelome, which is somewhat similar to battledore and shuttlecock, 7 only instead 7 Journ. As. Soc. of the hands the fect are employed. They are very partial to 23, 24. boat-racing, and the w boats, like ours, are impelled by oars. They are a contented race, and said to be not merely well disposed towards the Brit. b, but to have a high enteen for them, and to be fully sensible of the benefits which have accrued from their administration of the country. Education⁸ to a certain ⁶ As Res. xvi 878. extent is very general throughout the prevince; and there are Soc 1831, p 178. few persects to be found who cannot read. The instruction of Trans Med. and the childs a is part of the duty of the priest, who is employed in this description of labour a great part of the day. The boys assembly in the monasteries, and go generally bit the age of ten yea v. They are taught reading, writing, and arithmetic. There is no dull rence between the education of the 1kh and the poor.⁹ Journ Roy. The alphabet contains thirty-six letters, which are written p 178 from left to right; they use either the pain-ler or a kind of Journ As. Soc. Bengal, 1841, p. paper manufactured from the bark of a tree. The vernacular 423. language of the Mugh is similar to the Burn dee. The character Bengal, 1835, p. 31. is just the same. Seven government English schools have even established in the province: three in the town of Akyab, and four in that of Ramree. Neveral youths have recently been placed in the Medical College 1 at Calcutta. Prev. wis to admin- 1 India Pub Disp. sion into this institution, they undergo a course of Listruction 15 June, 1853. in the English language, stal are this drafted into the college, where they receive the necessary training, with a view to future employment in the medical service in their native country.

The Kyengs, 2 dready m ntroned, are a large tribe inhabiting *As Res. xvl s78. the moultand Detwice Arracan and Ava, and are very differ- Bengal, 1841, p. ent from the Min hs. A f. w have settled in the plains, and 4.8. have always because und a griet, harmless, and industrious race Nothing appears to be known of their origin; but among the man" surmises upon the subject, one is, that they are de--scended from some Burmese refugees; mother, that their descent is from part of an army lost in the almost impenetrable forests which these people inhabit. These conjectures are probably of about the usual value of such speculations without data; but whatever their origin, the Kyengs have kept themselves independent, in a great degree, both of the British and the Burmese, living for the most part in the remotest and

Bengal, 1835, pp.

Phys. Soc. ii. 211.

Geo. Soc 1831,

7 Crawlord, Embasey to Ava, 474.

and is exported to Ava⁷ Bees abound near the mountains.

A profusion of fine forests deck the summits and sides of the mountains: the principal there are the o c and teak, masses of which clothe those wire ng the northern and eastern fro tier. 1- consequ nce, however, of the great difficuty and inconv hience attending the conversion of timber from the hills, it is found tune of mominal to import it from the British district of Bassein, in Degu. Lamboo-f of every description abound in all the most built of of the province. There are also various other kinds 'r. trees, as the jarul, pepul, toon tanarind, plantam, girgu., theah, and mamosas.9 The girjum is famme for the production of Vin v od oil, which is extracted by means of an mecision made in two lower p. t of the trunk, from which, after the e.y. acation of fire to the apenture, the oil exudes in abundance. I Ino planthin is another very valuable tree, not only as affording a wholesome syticle of tood, a but also as Long used for the production of porcel? The gambog: -tree is found in the island of Cheduva, of a good size · but its produce, at late as the year 1841, does not appear to have been turned to use by the natives 5

P. 85.
Id 1841, p. 805* The soil is generally glia x outs; but in the valinity of the seashore, and by the oldes of waters into a such the value of value. The creek, and real also which the value of value of a large real also which the value of the property of a large real also which the value of the property of the grand of the seash of the value of the property of the value of the valu

These are parous office products' in Arrae n The chief of these are three λ_1 sugar, cotion, indige, and black and red paper — "" a tobacco produced in the Simdows district and, the island of Cheduba has been pronounced by experienced judges to be of excellent dayour and quarkly. The attention which has been gold to its culture for the last few years has been accompanied by the most satisfactory results; and it will most probably become an acticle of general exportation." Sugarcane grows in the province, and in the islands of Ramree and Cheduba; but its cultivation is hitle attended to.", Cotton is

8 Wilson, Burmese War, App. p. XXXV.

9 Pemberton, 14 As Res. Xvi 377 Calcutta Journ.-Route by Aeng Pass, 1838, p. 137 Journ As Soc. Hengal, 1885, pp. 27, 36, 84, 88, 98. Journ. As Soc. Bengal, 1885, p 88 14. 1841, pp 142, 362. ³ Journ. As Soc. Bengal, 1835, p. 85. ⁹ Id. 1841, p. 863^{*}

⁴ Pemberton, 15, 16, 87. As Res. 14. 377, 379. Journ. As. Soc. Bengal, 1841 pp. 356, 359 Journ Roy Geo Soc. 1831, p 177. App. to Wilson's Burmese War. D RENT. Royie, Resources of India, 187, 250. 6 Pemberton, 167. 7 As Res. 1vi. 378. Journ As Soc. Bengal, 1841, 359.

generally planted on the mountain-sides, in parts of the jungle cleared for the purpose; it is, however, of inferior quality, and not cultivated to any extent 8 The indigo-plant is little re- 8 Journ. As. Soc. garded, though the quality of the dye is rich and good.⁹ Bengal, 1885, p 85. Fruits of various kinds and abundant, and generally fine. Id. 1841, p 859. Among them are the ineapple, mango, cocoan it, plantain, size. jack, and sweet lime; water-melous are also plentiful. The lime and orange are found only in the islands or Ramree and Cheduba, no on the mainland. The escule it segetables are the pumpkin, yourd, on on, yams, sweet pot store, and brinjal.¹

Arracan pot. 1908 no manufacture of any moviance; but Bengal, 1841, salt² is produced to some estent in parts of the privince near p 301. Journ. Roy. Geo. the coast, and of the island of Rumree, especially at the ' - our soc 1851, p 178. of Khyout P: roo. It is obtained entirely by solar wape a- "Journ. As. : Bengal, 1841, tion, is of each that mahir, and forms an article of espirite on. p. 144. A kind of character is his woven by the women, but it is worn only by the propie of the province.

One of the many advantages "ceruing to this province" from British administration is to steady increase of commerce since it has come line the possession of that government. Rice and salt constitute the chief articles of exportation; the others are tobacco, suger word-oil, with-nut, buffalo-hides and horns, elephants' typica, disid fish, and dille birdnests. Akyab a the principality is of the province, and the trade is there com siderai lo.

The impo a consist of Brid, i of R'd, woodlens, muslins, cutlery, and give . most of which Micles are to be found in the principal sh ge of the to a. The finde between Aracan and Ava is carries on chiefly by the routes over the Xoomadoung mountains; if it of A ong being in at my stated and buller ke being employee to effect the c. e, muce. This cometimes, however, carried on my set; out this only in fine weath , * * Requeston, when boats are all to go round in server .: Acre and Tinek Calcutte Journ. are the principal saits of this trade; and the predicts from 1838, p 140. various parts of the program in brought 's these towns for sale to the Umme e mend ants. (The imports from Ava are beeswax, algo tues teeth, Lik, beteld at, and paras.

Of the numerous routes and passes between Aracan and Ava over the Yoomadoung mountains, there are four or five used generally or occasionally. The most southern is that 145 3

1 Id. ib. 877. ² Journ, As. Soc.

ABRACAN.

called the Kintalee Pass, which commences at a village from which it takes its name, and proceeds, in an easterly direction, to the head of the delta of the Irrawaddy. Another proceeds from Sandoway to Prome. The next route commences at the village of Tongo, and reaches to P. doung, a few miles below Prome, on it a Irrawaddy river, a distance of chity miles. So many nullahs ar obliged to be crossed in this route, and the ascent of the Yarandoung montains at this part is so precipitous, that Inculcuent Browno, who know used at in March. 1826, at 11 . close of the war, pronounced a - impracticable for troops or laden cattle."4 The next is the lists Pass, but this is rarely resorted to, except by merchan's who reside in its immediate vicinity, for, independently of the man." liff. Ities presenting themselves to the advance of troops and cartie. arising nom pregipitous ascents and descente, and from other auses, there is - for udable and fatal obstatio to its general use, in the great scarby of water. Thus is to be named, which has long b. a scknowledged the be to if all the routes between Arracan and Ava, is that known as the Acng route. By this the commercial intercourse between these two countries is principally carried on. It commences at who town of Aeng, from which it takes its name, and process 's Tsedo, where it d'ades into two branches, one haddet to a juge coled Me boo, on the Lerawaddy river, the cree in Acgiven Buaut. A particular description of this 10 - 1 - 1. - 1. in the article A. ig. There we two or three route ba w. Chittagoug and Arracan which deserve mention. "he tras is that called Captain Ferguson's route, which less from Eedgong vid 1 arginees, at the southern extrematy of Chittagong, across source ranges of trifs. to the town of Arracan. A great portion of this route passes the sugle a tor ly unichabited and very me ; 4 country, covered in the place of the ase forests and uncerrood, and inters, tod by comerous small streams. It is, now on an inportance of a consider the decreasing importance of the city of A racan to which it lock. I no record, and chief route, has its course merally along the cash, and lends from Chittagong to ' h. Its total length is about a 4 miles. It is divided in a lour party, the first of which conprehends more than half the entire distance, being 105 miles in length, and extending from the town of Chittsging to Jallispullung, on the

⁴ Pemberton, Report, 100.

146

Raeezo river, lying within the limit of the province. The second division is from Jalliapullung to Tek Naf, a distance of twenty-four miles, running almost the whole way over a firm sandy beach. The crecks and nullahs which are crossed in this part of the route, are all fordable at low water. The passage of the Tek Laf nver (abov. a mile) occupies from half an hour to an horr. The stird direson extends from the Naaf to the Myoo, about lifty-one miles. For the first to pty miles of this portion, the boad runs a short distance inland, to avoid some bread and free creeks; but for the rest of the way it proceeds along the seashore to the Myoo. This river is by far the most fundable obstacle in the whole line, being between throw and for miles broad: the time occupied in crossing val is from an hour and twenty minutes to as much as three hours, according to the degree in which the boats employed are adapted to the purpose, and the strength of the wind. The length of the remainder of the road, after crossing the Myoo, to the sown of Akyab, which constitutes the fourta division, is about fourteen miles, and passes over an open and level country." The third route is simply a variation of the former. . Pemberton. from which it lover goe at the village of Mungu vs, on the south Report, 06-98. bank of the . ant, and atter passing round the head of the Guide, 1841, vol ii. Naaf, joins the main route sgun at the Paswleh Nullah., This, " part 1. 217. however, is rarely resorted to, the other road being almost universally preter su. The Gray remaining route in this province worthy of noise w that which extends from Eandoway north to Talak, and south along the shore towards Cape Negrais. It is but roughly executed, and can only be considered practicable "for light-armed bodies of men, unincumbered by artillery or cattle "6

The provisive is divided into three districts. The first and largest is Akyab, & Arracan proper. It consists of a valley running parallel to the seashore, and is very low and flat. The second, Sandoway, comprehending the mainland between the eighteenth and nu eteenih degrees of latitude, is mountainous, and intersected by rivers running across from west to east. The capital town is Sundoway,7 and is considered the most 7 1d 93. healthy station of the province. The third, Ramree, * which B.IC Ms. Doc.

* The district of Aeng has been recently incorporated with that of Agra Gazette Ramree.1

May, 1853, p 829,

147

Bengal and Agra

⁶ Pemberton, 99

includes Aeng and the islands of Ramree and Cheduba. The first of these is considerable, and is separated from the mainland by a narrow and navigable channel. Cheduba is separated from Ramree by a channel some miles bread, and its capital, Khyouk Plyco, is situate on the northern extremity of the island. It is considered healthy.8 The appricial inhabitants of Arracan are termed Mughs. When the provision came into ⁹ Bengal and Agra the possession of the British, the population was only about 100,000 * In 1831 it had increased to 177,600, and in 1839 It is now upwards of 321/4221 14 1539 the to 248,000. Mughs amounted to more than half the poynation This is probably the case still, though the compensation music music have been in some measure affected by the hour pation consequent on the iner ase of commercial prosperies

> Bhuddism is the prevailing creed of this prevince, and is that universally incinta ned throughout the z - man empire, of which Armonn for a st part. Its tenets seem involved in great obsourity, for while some writers have a seril of it as a system of pure theism, and some appear to have claimer for it even a higher Classeter," others affirm that its for owr "" do not behave in the existence of a Supreme Being, and quit. as theirs such language as the following .- "That if there existed such a Creator, the world would not perish and be smullulated; on the contrary, by would be careful to guard it in whity, and preserve it from corruptionity."8 Cuptic & hors, lowever, states, that the founder of this religna "he i when for his principles, wish m, justice, and benevolence from which principles emanate ten commandments held by has followers as the true and only rule of their conduct." They believe in the transmigration of souls, and think that their behaviour in the present existence will affect their destiny in a future state, and regulate the number of transmigrations they are to undergo. The better life a man has led in this world, a nappier prospect he has for another. How far the purity of moral principle above indicated is really maintaine? cy the i dl. reats of Bhud-' diam may perhaps admit of question, not less that the soundness of their belief in the first great art clo of religion." The priests are said to be chosen from all classes of men: there are generally two or three in each illage, and they employ themselves in the education of the children. Good conduct.

⁸ Pemberton, Restern Frontier. **Q1**.

Guide, 1841, vol. ii, part L 204 ¹ Parliamentary Returns, April, 1851.

⁹ Prinsep, Thibet, Tartary, and Mongolia, 105, 107, 108.

⁹ As. Res. vil. 35. ⁴ Ut supra, 40.

5 As. Res. zvi \$56. Lieut. Foley, Jour, As. Soc. Bengal, 1685, Pp 86, 87 Hodgson, Sketch of Buddhism, Roy. As. Soc. ii 245. Crawford, Em. basey to Ave, 889.

1.48

ARRACAN. .

and a certain degree of learning, are necessary qualifications for admission into the order. Further, the candidate must be free from blemish in all his limbs, and must be above the age of twenty before he can become a pri-st. There is little of ceremony in conforming the office. The cand, late must answer satisfactorily certain usual a mations and he is then invested with the sportdel roby a large yolicw marile specing below the Lucs. A react is obliged to live in celebert so long as he retains his functions; but if he choose, he may resign it and marry. The similation is not regarded on "progatory, or detracting in any degriss from respectability of character. It is the custom for wh privile to wear their heads shaved. They are allowed to ev nothing that has enjoyed the, and chiefly subsist on rice. They are supplied with food by the laty. They reade either in kionnes (monasteries) or in houses attached to the puledas. In each of the former there is an mage of Gautina, which is worshipp, i twice a day *

Puty gamy is presulted array the Buddhists, and is in general 1881, p. 178. practice, the order is station to the number of waves which a man ingy po-sees & my the exe ut of his means of maintaining I em : Journ As. Soe for y'. 'now, h wever to have had more than tures at cruce. The or a vife is always regarde 1 as the head of the family, and Embassy to Ava, is looj d up to by those who have become allied to her husband subsequently to he welf. Marriage is a contract unconnected with any ecclesias al regulation or religious ceremony, and in many cases is on , a vivate agreement. The want of form does not a, , we to impair the validity of the marriage, but the parties thus united are held to be man and wife. When any marriage ceremony is performed, the following seems to be the customary mode of wocceeding." The consent of the parties having been obtain I and a day fixed for the wealing, the bride and bride, we moreed, accomps i.d by their relations and friends, to the torse of the brid'ors father, where a feast is provided for the guests, the bride s ... bridegroom sitting together, and partaking four the same plate. The oldest man of the party strews flowers and pours water over them, and lays the hands of the bridegroom upon these of the bride, at the same time pronouncing his benediction. A ring is then taken from the hand of the bridegroom by his father, who places it on the third finger of the bride's left hand. They are now re-

⁶ Captam Laws, Captain Mahony, In As. Res VII 4 Beng, 1841, p 430, App to Syme's 496, 500.

garded as man and wife. The husband generally resides in his father-in-law's house for a few days previously to taking the bride to his own dralling. The system of betrothing children is not practised; they marry as soon as arrived at the age of puberty, and the alliance is generally arranged by the parents of the parties. Courtship some for the most part to be dispensed with. The dissolution of warrings as a work of little difficulty. If separative is occasioned !: he of treatment of the wife, she is permitted to departs that is the bor all her ch. dren and personal pupperty. If, on a ve se deary, her misconcuct give rise to it, she must ; ar w har husband from twee y-five to third rapecs. If it be the wish of both to separate, the downed abject is effected by their appearance before a magistical state shose order st. property is equally divided; the male of then guivith the father, and the female with the mother - I'r may clus separates are at liberty to form any new allian w 7 11 %

7 Journ. As Son. Bengal, 1841, pp. 420, 422. Id. 1895, pp 87-89. As, Res. xvi 878, 874.

The Mughs of Armean appear to be long-lited, and to retain their strength and facilities to a grad sgr. Mr. Halstend records an instance of a man-a nativo of Car doube--who lad reached the age of 106, having with 1 a divance of for leen ailes to see him, and the same distantiona his return? Great respect is paid by the Virghs to old age.

There is no prescribed method of deposing of the dead; that preferred is burning, which is considered by the Mughs more hono-rable than burging, and is practiced by the rich, while the poor. for the sake of ecca my, reart as interment. A funeral is usually the coason of mirth and reighting; music " As. Res. and sancing frequently ending in dissipation and riot." The corps. of a priest is opened and embanded; after which it is , puldery exhibited for some time. It is then placed in a rich and highly-ornamented aufin, a id press red for about a year in a house built for the pur main. At the end of that period the coffin is brought out, when a contest takes place among the villagers for the body, and the providens party is entitled to pay the last how we we the remains of their priest by burning them. This is effected by firing the funeral pile with rockets: in the evening these are further displays of fireworks, and h other demonstrations of rejoicing.1

6 Journ As Soc. Bengal, 1841, pp. 424-427.

1 Lient. Foley, Journ As Soc. Rengal, 1835, pp. 81, 38, Wm. Carey, As. Res. zu. 186-189,

In personal appearance the Mughs resemble the Chinese:

the cheekbone is high and broad, the nose flat, and the eyes They are of a Mulatto colour. Though short, they oblique. are a well-made people ; hardy, muscular, and athletic, Their children are very slightly clad, and are accustomed to be exposed to all weathers. The custom of tattooing is practised only by the Kyonge, a hill tribe," poticed a another place. 2 Dr Grierson, The hair, both of the men and women, is generally very beautiful, and of a glossy black colour. Both arxes pride themselves upon its fine qua ny. The females wear it parted in the Bengal, 1841, p. middle, and tied in a knot at the back of the head. The men $\frac{700}{1d}$ 1849, p. 1144. wear a kind of turban, made of line white cloth, which they Journ Roy Geo. Soc 1881, p 178. They decorate themselves with no entwine with their har The sustom, however, of boring the ear or vails ornaments among them; and Mr Halstend tells us, "the heles is accupied " Journ As. Soc. by the eiger,' and when ρ_{1} illed with this, its place is taken $\frac{1000}{422}$. up by a roll of paper or a piece of silver. The dress of the Grawford, Emwomen consists of a cloth aghily bound round the bosom, with a large outer dress thrown over the whole person, and reaching to the knee The unmarried women are distinguished from those married by them wearing a description of jacket, which as assumed as soon so the girl is marriageable, and upon her entering the marriage state is abandoned. It is again adopted upon widowhood. The dress of the men is composed of a cloth wound round the unddis, was one thrown over the shoulders. The bachelors among that hve in a part of the village separate from the rest.4 The hat 'n which the Rlugh resides is raised 4 Journ As. Soc. on piles several test fr as the ground, and is constructed of bamboo. The came material is used for the dooring, wall, and framework of the rook, which is covered with a thatch, made of the leaf of the bapboo The dwellings are easily and expeditiously creeted, an ! ventance is always given by the neighbours of the person engaged in the construction of one. The space between the earth and the floor is occupied by pigs and poultry. The interior of v' = but is eadly highted and ill ventilated. The furniture consists correct mate made of reed, and a wooden pillow, with which each member of the family is provided, whereon to lay his head. . The people are uncleanly in their

Trans of Med. and Phys Soc. ii 210. Journ. As. Soc.

Bengal, 1841, p. bassy to Ava, 374

Beng 1841, p. 421.

vent the Mugh from taking the life of any animal,* he partakes * It is to be observed, however, that many now make their livelihood by

habits and manner of hving. Though his religious tenets pre-

of the flesh without much delicacy of selection. II is appetite appears to be very voracious, and he devours indiscriminately. "From the rat to the elephant," says Dr. Grierson, "there is hardly any animal food too gross for the p late of the Mugh. Some species of maggots, and a variety of vegetable products of every jungle, are said to form a meal where nothing better is procurable." The most usual rough henever, consists of rice (which is served up in a wooden is a) and fish The Mughs take only i wo maals a day; one carly in the morning, the other 'at sunset. Thera is a custom among them of wa hing the mouth and right hand before and after every mush; whe of those outward purifications which enter more or lise into almost all forms of false religions. Surving tobacoo, in the shape of chars, is infulged in by work set s, and is a luxury to which they are accustomed from & All' i Chewing tobaco and pawn⁶ is also a favourite Labit which blackens the teres, and causes them to have a mangree-able appearance AIL classes mong the Mughs are very how mable, and a - blue r of any kind is at all tames most readily given. Instances are known of orphan children adopted into fimilar, and treated by the heads of them as their own offspring. There is in most villages what is called a "travellers' house," where a stranger is sure to meet with every care and attention. The Mughs bear the character of being homest, both among themselves and in their dealings with foreignors; their word may get rally be taken. They are very superstitions, and will not proce al out of doors after durk, except in company, facey og that, il alono, they might meet with some eval spirit, which they suppose every tree or rock of a singular appearance to contain. Notwithstanding they are by no means deficient in personal courage. They are indolently disposed, and dislike sity fixed occupation. The men are employed in agricultural pursuits, or fishing ; the women are engaged in their bousehold duties. Higher wages are enjoyed by the labourers of Arracan slan by their neighbours; and at the second of harvest make of the inhabitants of Chittagong come to seek employment. Although the Mughs are slothful in those disposition, they are very fond of hunting, and delight in all violent exercises, such as wrestling, boxing fishing, which is certainly a practice not reconcilable with that regard for sumal life which is understood to rule the Mugh conscisuos.

⁵ Trans. of Med. and Phys. Soc. il. \$10.

⁶ Dr. Grierson, Trans. of Med. and Phys. Soc. 11 210, 211 Journ. As Soc. Bengal, 1841, p. 425.

152

and a game peculiar to the country, called keelome, which is somewhat similar to battledore and shuttlecock, only instead 7 Journ. As. Soc. of the hands the feet are employed. They are very partial to 23, 24. boat-racing, and thus boats, like ours, are impelled by oars. They are a contented race, and said to be not merely well disposed towards the Brit. th, but to have a high esteen for them, and to be fully sensible of the benefits which have accrued from their administration of the constry. Education⁸ to a certain ⁶ As Res xvi s78. extent is very general throughout the presince; and there are Soc 1831, p 178. few persess to be found who cannot read. The instruction of Trans Mod. and the child. 1 is part of the duty of the priest, who is employed in this description of labour a great part of the day. The boys . assemble in the monusteries, and go generally 'if the age of ten yes .s. They are taught reading, writing, and arithmetic. There is no difference between the education of the lich and the poor.⁹ Journ. Roy. The alphabet contains thaty-six letters, which are written p 178 from kfc to right; they use either the palm ler f or a kind of Journ. As. Soc. paper numufactured from the bark of a tree. The vernacular 423. language of the Mugh is similar to the Burhose. The character Bengal, 1885, p. 31. is just the same. Seven government English schools have been established in the province: three in the town of Akyab, and four in thit of Ramree. Seven & youths have recently been placed in the Medical College 1 at Calcutta. - Prev .wis to admis- 1 India Pub Disp. sion into this institution, they undergo a course of instruction 15 June, 1852. in the English language, and are than drafted into the college, where "toy receive the necessary training, with a view to future emplo ment in the medical service in "beir native country.

The Kyengs,² already monthoned, are a large tribe inhabiting As Res. xvi s7a. the mountains betweet Arracan and Avas and are very differ. Bonned 1941 ent from the Mrs. hs. : A f. w have settled in the plains, and 4.8. have always been a und a griat, hara less, and industrious race. Nothing appears to be known of their origin; but among the many surmises upon the subject, one is, that they are de--scended from some Burmese refugees; mother, that their descent is from part of an army lost in (h) almost impenetrable forests which these people inhabit. These conjectures are probably of about the usual value of such speculations without data; but whatever their origin, the Kyengs have kept themselves independent, in a great degree, both of the British and the Burmese, living for the most part in the remotest and

Bengal, 1835, pp.

Phys. Soc. n. 211.

Geo Soc 1831, Bengal, 1841, p.

Los x

Bengal, 1841, p.

thickest retreats of the forest. They are creatic in their habits, rarely remaining in the same situation for more than two or three years together. They go about in parties, and having fixed upon some fertile spot whereon to pitch their habitations, they commence building their huts, which, though very inferior, are somewhat similarly constructed to those of the Mughs. They ine upon rice, vegetables, fish, and eat the flesh of any animal they can riccure. Their time is employed in hunting, fishing, agricultural labour, and collecting iron-ore (which is found in many parts of these mountains), honey, and elephants' teech, which they dispose of to the Merzus in the plains and in return receive money as well as that eals for clothing and other articles suited to their simple babils. Their implements of husting are the speak crossion, and arrows, which constitute part of their ordinary equipments Tho countenances of the mea are not so good as those of their neighbours in the plains, Il eis features being flatter and more irregular. Some of the young women are, however, naturally pretty ; but they d. "guing bemselves in a most frightful manner by tattooing their i. horizontal lines with ganpowder and indigo-dyo. It is said this custom originated in the following manner. At the time they were conjuered by '- fartars, a tratute was imposed upon them by their conquerors, and in cases of nonpayment, the prettiest of their waver care carried off to the sovereign, the selected some for his her m. To put an end to this gro valce, the women determin d to merifice their personal charms, which they accomplished effectually by dusfiguring themselves in the partner above map coned. If a search into the ground of the legend were i thited by a rigid adherent to the L- + or legitimate evul-nee, it + ould most probably end in disapprovement. Mappily , a ofference custom cles not now provail so much as formerly, and it may be hoped that in time it will cease altogether. The dress of the women consists only of a black petticoat reaching to the knee, and necklaces of beads as ornaments. That of the men is composed of a jacket, a piece of cloth round the luins, and one strip'd with different colours thrown over the shoulders. The women fabricate their own clothes from the cotton found among the mountains. The tribe is uneducated. Their language is peculiar, and very dissimilar to that of the Burmese." 154

Journ. As Soc. Bengal, 1835, pp. 206, 207. Lieut, 7 rant, Journ As, See Bengal, 1842, p. 1144 Symes, Embassy to Ava, 255 Ap to Wilson, Burmese War, P. REEV.

The history of Arracan, till the year 1184, comprises an account of the reigns of 120 princes. We are informed by the only document possessed by the Mughs which pretends to be an historical record (called by them Ra-dzawang,-History of Kings), that the first of these rulers died after a long and happy reign, in the Mugh era 63, corresponding with A.D. 701. The period of which this history treats does not fail to exhibit those scenes of treachery, usurpation, dethronement, and assassination so characteristic of the history of an Indun rative state 4 and there can be no reason for doubting due in this 4 As Res xvi. respond at least the recture bears some reserviblance to the truth, whitever degree of authenticity at may display in Bengal, 1841, pp. general. In 1783 Arrayan was invaded and completed by the As Journ. xxiii, Burmese Then morward the history of the country becomes part of that of Ava, under which head its continuation will be found. The first war betw on that state and the British government ended in the transfer to the latter A certain portions of the Burmese territory, of which Arracan was one.

The annexation o this provide nate considered necessary, not so much from its resources on the first? ty of its soil flee a large pathers swamp and jungle); as from the barger affer ded by the Konredon g mountains against any aggreemon upon the Broush forritory in that quarter. Since, however, this proving. Las been included in the cataly gue of Briefly possessions, a merile and unprofitable track has been transformed into a laghly-cultivated country, trade has increased to an extent that ould not be contemplated, and the variety and quality of the productions of Arracan have been found to equal those I aluest any other part of India. The benefits accruing to the inhibitants inthe these changes may be truly estimated by moving that, instead, of being engaged in incement feuds and quarrels, the jam now a peaceable, contented, and happy people, engaged in the ordinary operations of life.

ARBACAN. Formerly the capital town of the province port on Eastern of the same name, but which, long decreasing in importance, is Front er, 6, 69. now comparatively of little consequence, and only interesting Trans. of Med. on account of its old associations . It is situate in a valley on ii 206 the banks of a small branch of the Arracan or Kuladyne river, Wison, War, 50 and is about fifty miles from the sca. This valley is intersected As. Journ xx. 155

855, 866, 880. Journ. As Soc 685, 689. 508.

¹ Pemberton, Re-Dr Grierson, in and Phys. Soc. Wilson, Burmese 603, 695,

ABRACAN.

by numerous streams and nullahs, all of which overflow, and " convert it into a noisome swamp." It is surrounded on all sides by hills varying in height from 200 to 500 feet: the hollows between them consist of swamps and jungles. On the summits of these hills many temples and pagodas have been erected, which at a distance give a lively and picturesque appearance to the scene. None are of any importance, except to the worshippers of Gautma, of which deity each contains an image. The town is straggling, and the houses are poor and small, constructed of bamboo, and muscl several feet from the ground, to protect them from the wetter, which in the time of invadation flows under them. The principal etceet lies along the bank of the stream which divides the town, and over which several ill-constructed wooden bridges are thrown. Before the war the place was much larger, and contained at ony time, it is said, 18,000 houses; 2 but the number of those inhabited must be fearfully decreased. for, according to Pemberton,⁸ the population in 1835 amounted only to 8,000 or 10,000

The town contains but one place of an particular interest, and that is the ancient fort of Arracen, which is is w in a state of rainous decay. It is situate to the north was of the town. and its condition at the period of its capture by the British is thus described by Professor Wilson : "It consists of three concentric walls, wil intervening spaces between in third and second, and the covind and inner wall, which corms the citadel. These walls are of considerable thickness and extent. constructed with large soones, and with a degree of labour such as a powerful state alone could have commanded. Where the masonry is dilapidated, the interstices have been filled up with piles of timber. This interior work is comparatively truling to that by which i former days, the defects in the co-cumvallation of hills' appear to have been supplied. At every point where the continuity of their potent outline is broken, artificial embankments, faced with masonry, some of a very great height, connect them with each other. The extent of the circumference is nearly nine miles. At the gateways, the stone wills' appear to have been of considerable elevation and great solidity, but where the steepness or altitude of the hill rendered artificial defences of less importance, a low wall

² Wilson, Burmese War, 57.

³ Report, 89.

ARR-ARU.

of brick or stone has been carried along the summit. These defences are said to have been constructed several centuries ago."4 The British succeeded in taking this fort by assault, "Ut supra. on the 1st April, 1825. There is one bazaar in the town, where provisions of all kinds are procurable, and the shops are well supplied with muslins, cloths, and other articles of British manufacture, including glass, crockery, and cutlery, which articles are generally imported from Calcutta.⁵ The position ⁵ Pemberton, Reof Arracan, in a swarpy valley, and surrounded with hills, is prontier, 90. " particularly calculated to engender that condition of the surrounding atmosphere which long experience has shown to be productive of febrile disease."6 Arracan has been the grave of many . Mr. Bernard, at of the Brit. h troops, who fell victims to the invalubrity of the meeting of Med. From this cause, and from its inconvenent situation reported in As. climate in a commercial point of view, it is matter neither of surprise p. 249. nor regret that it should have been superseded by the towns of Akyab and Khyouk Phyoo. This place was taken by the Burmese in 1783; and its capture, in 1825, by the British under General Morrison, was followed by the subjugation of the whole province. Lat. 20° 42', long. 93° 24'.

ARRACAN RIVER .-- A large stream discharging the waters of the Coulyne, and other rivers of Arracon, into the Bay of Bongal. "The entrance of this river is kor, and has Horsburgh, some rocks near it called the 'Fakiers,' covered at high water." Directory, it '7. Lat. 20 5', long 92° 37'.

Al: BAH, 1 in the British district of Shahabad, presidency of IE.I.C. Ms. Doc. Bengal, a town on the route from Dinapore to Ghazeepore, 25 miles W. of former,2 "5 E. of latter. Supplies and water " Garden, Tables are abundant, t.e & rrounding country being fertile³ and well ³ Buchanan, Surcultivated, and a large and beautiful lake⁴ being close to the "ey, i. 412 Roberts, Scenes town. There is a government school here. According to and Characteris-Buch nan, the town contains 2." 5 houses. Lat. 25° 31', il. 182. long 84 43'.

ARBIATOOR, in the British district of Trichinopoly, pre- BLC. Ms. Doc. sidency of Madras, a town on the route from Tanjore to Cuddalore, 24 miles N. of the former. Lat, 11° S', long. 79° S'.

ARRULL -A town in the native state of Cutch, under the B.I.C. Ms. Doc. political superintendence of the presidency of Bombay, distant 1 Outram, 47. N.W. from Bhooj 39 miles. Lat. 23° 26', long. 69° 11'.

ABUL, in Sinde, is a watercourse, or channel, proceeding Kennedy, L 176.

and Phys. Soc. Journ Feb. 1827,

tics of Hundostan, 5 Survey, 1 412.

Burnes, Pers. Narr 41.

from the south-eastern part of Lake Manchur (an expansion of the Narra), and discharging its water into the Indus, on the western side, about four miles below Sehwan, after a course of about twelve miles. At Sehwan it is a deep sluggish stream 200 feet wide. The Narra, the lake, and the Arul form a continuous channel communicating at both extremities with the Indus, and running for above 100 miles use. If parallel to it on the western side. As the current is very moderate in this channel during the inundation, it is then more frequented than the main stream. It fails into the Indus in lat 20° 21', long. 67° 55'.

LBUN, the principal tributary to the Coosy river, rises in Thibet, if several strearus, situate between lat. 87° and lat. 88°, and about long. 25° 45′, and flows upwards of 200 miles through Thibet, first in a south-easter' and then in a westerly direction, to the great snowy range of the Himalayas, where, in lat. 28° 12′, long. 86° 53′, " it passes between their mighty peaks, and receives the toronts which rush from their northern face." The Arun then flows in a southerly direction for 110 miles through Nepal, to its junction with the Coosy, in lat. 26° 58′, long. 86° 57′.

J Buchanan, Survey of Eastern India, iii 11.

E.I.C. Ms. Doc.

E.I.C. Ms Doc.

BIC. Ms. Doc.

¹ Journ. As. Soc. 1840, p 1207-Acc of Kbyrpoor and Fortress of Bukur. ABUNDAWULI — A town in the native state of Jeypoor, one of the hill semindarries, under the political superintendence of the government of Madras, distant W. from Junanagrum 85 miles. Lat. 18° 24', long. 82° 12'.

ARUNG.—A town in the native state of Level inder the political superintendence of the government of Norma, distant E. from Nagpoor 184 miles. 'Lat. 21° 11', long. 22.

ARWAL --- See URWUL.

ABWAPULLY.—A town in the native state of Hyderabad, or dominions of the Nizam, distant E. from Hyderabad 70 miles. Lat. 17° 20', long, 79° 34'.

* Outram, on the authority it Holland, statis (p. 46) that the Arul is a regurgitation from the main stream of the Indus in as outrate or northerly direction, expanding into Lake Manchur, and in this he is fillowed by Postaus, but Westmacott, who gives a minute, well-digested, and prohably correct account of this body of water, notices distinctly (p. 1207) its "emerging from the east node of Lake Munchur," and states that there is through the weedy surface of the lake a channel fifty or sixty feet wide, in which the current sets to the eastward towards the Indus at about two miles an hour.

ARW-ASH.

ARWEE.-A town in the native state of Berar, or territory BIC. Ms Doc. of the raiah of Nagpore, distant W. from Nagpore 48 miles. Lat. 20° 57', long 78° 27'.

ASAMOW, or HUSESMOW,' in the British district of 'EIC. Me. Doc. Cawnpore, heutenant-governorship of the North-West Provinces, a village on the route from the cantonment of Cawnpore to that of Calpee, and thirteen miles² north-east of the ⁹ Garden, Tables latter. The road up this part of the route is e. ellent; the of Routes, 110. country v. 3 cultivated, a. 2 studded with small vuluges. Lat. 26° 15′, long. 79° 5.

ASHTA in the Brit. in territory of Sattara, presidency of E.I.C. Ms Doc. Bombay, a town on the route from Meeruj to Sattara, 20 miles N.W of former. Lat. 16° 57', img 74° 28'.

ASHT! -A town in the native state of Indenabad, or E.I.C. Ms. Doc of the Nizau distant N.W. from Hyderabad 203 dominie miles. 1 . 19° 22', log 7. 75° 19'.

ASHY i in Malwr, in the territory of Bhopal, a town on IEI.C. Ms. Doc. the route (n Sau, or to Mhow, 158 miles SW. of former, 79 N E. of atter. It is situate on the right or seat bank of the r or invbutty, crossed near the town by ford, "bed" about " Garden, Tables 220, id s mam during the dry season the enty-five yards wide; of Routes, 258. botto of rack and loose stones. Depth of water from two and s half to three ies', and sloping bani a at the ghat " Here is a 't w 'h a large work, and supplies are abundant. Malcolm at the First Sen of houses at 500. an amount which " Index to Map of assig 14, 1 milation of about 2,500 persons. It is the chief Malwa, 15. place i a pregunation seted4 to contain 244 khalsa villages, or 4 Malcolm, ut such as belong the swernment, and seventy-three allotted supra, 15. as jagu's or t. s. I han Hunter passed in 1792, it was held "As Res vi S2by a Manatia chief; but having been subjugated by the British a fer, ment, was by treaty, in 1918, granted, with four " Treatnes with other 1 gr. alis, to the nawaub of Bhopal, to mark the 686. approbation of his zeal and fid 14, and to enable him to maintain the costingent force, as " had stipulated. Distant S.E from Oojem 59 miles, S.W. from Allshabad 373, S. from Agra 810. Lat 23°, long 76° 41'.

ASHTEE, or ASHTA, in the British collectorate of Shola- BIC Ms. Doc. Blacker, Mem. of pore, presidency of Bombay, a small town or village near the Operations in eastern frontier, towards the territory of the Nizam. Here, in Thornton, Hist of February 1818, the Peishwa, in his hopeless flight after the British Empire in India, iv. 505. 159

India, 249.

Hunter, Narrat.

Native Powers,

ASH-ASP.

battle of Poona, was surprised by a British force commanded by General Smith; and though Gokla, the Mahratta commander, made a gallant and skilful attempt to secure the fortune of the day by turning the right flank of the British, and charging their rear, he was overthrown and slain, and the Peishwa compelled to hasten his flight. The titular rajah of Sattara and some of his family were thereupon rescued from the thrall of the Peishwa, and subsequently invested with a limited dominion. Ashtoe is distant S.E. from Poons 112 miles. Lat. 17° 50', long. 75° 29. ASHTEH.-A town in the native state of Hyderabel, or B.I.C. Ms. Doc. dominions of the Nizam, distant S.E. from Ahmednuggur 39 Lat. 38° 49', long. 75° 15'. miles. ASH WAPOOR .- A town in the native state of Hyderubad, E.I.C. Ms. Doo. or dominions of the Nizam, distant E from Hyderabad 160 miles. Lat. 17° 50', long 80° 54'. ASHWAROWPETTA .- A town in the native state of E.I C Ms. Doc. Hyderabad, or dominions of the Nizam, distant E. from Hyderabad 175 miles. Lat. 17° 15', long. 81° 11'. ASKOT, in the British district of Kumaon, lieutepantgovernorship of the North-West Provinces, a town 42 miles E. of Almora. Lat 39° 46'; long. 80° 22'. ASMAIL, in the 1st tish district of Mynumsing, presidency of Bengal, a town 52 miles E. from Jumalpoor, 61 railer W of Silbet. Lat. 24° 55', ring. 90° 53'. ASOPHGURH,' in the British district Bijnour, he atenantgov morship of the North-West Provinces, a subj and fort on the route f om Moradabad to Hurster er I lissen miles south of the latter. " It is situate ... the left bank of the Ganges, in a site which is described by Mundy² as very unfavourable. "Asofghier, which must up the deply of malaria and jungle-fever, is hemmed in on all index by forests, intersected by spacious swampy plans, covered with the rankest and most luxuriant grass and rushes. The appearance of the country, and the very smell of the air, were enough to give a fit of the ague." Nearly opp. wite the village is a ferry over the Ganges, there "300 yards" wide, rapid, and with a stony

bottom Lat. 29° 45', long. 78° 15'.

ASPOOR, in the British district of Bareilly, lieutenantgovernorship of the North-West Provinces, a village on the

E.I.C. Ms. Doc.

E.I.C. Mt. Doe.

1 B.I.O. Ms. Doc.

³ Sketches in India, i. 123.

² Garden, Tables of Routes, 136.

R.I.C. Ms. Doc.

ASSAM

route from the town of Bareilly to Pillegbheet, and seven miles N E. of the former. Lat. 28° 26', long. 79 33'.

ASSAM.* - An extensive provide at the north-eastern extremity of British India. It is bounded on the north-west and north by Bhotan; on the north-east by Thibet, on the south-east by Burmah and the Naga tribes; on the south by Cachar, Tuleram Senaputtee's country, Jynteah, and the country inhabited by the Cossyah tribes, and on the west by the British zillah Goa' . a - It may be stated to extend from lat. 25° 49' to 28° 17'. S'al from long. 90° 40' to 97° 1'. The area is returned as 21, -, i square miles.1 On the north, south, 1 Parliamentary and east, Assam is bordered by mountains of great elevation. The face of the country within prosents to the y an immense I lain, siu Jed with nu nerous clumps of his mong abrupily Lom th ... oneral level '

In ti number of its rivers Assam is said to exceed every count, 5. country in the world of Similar extent. The existence of myty-one lass been ascertained, and there are many others of le + importance More than half of the above number flow from the northern mountains. The remainder flowing from the southern mountains, are never rapid, and have no consideral to at until May or June The great over Brahmape ra 'recerses the entire length of the valley, and divides it is to far parts, the northern and the southern. It is fed prine, ... v by three great streams, which unite in lat. 27° 45'. long 1 - 27', the southermost bearing the same name as the great 7 * which it contributes to form. It is represented as ent really of Assant not by a deep defile, but by a series to case des, to asioned by the accumulation of stones of _ imme i- i size, which have been forced forward, and which cause a successor of rapids. This stream after entering the valley receives the waters of the Lundil and the Diagt Nuddies, which the timer rise from the Mishmi hills on the borth, and also those of the Tengapani and Noa Dihing rivers, issuing

The name of this province has stimulated the perverted ingenuity of inquirers to seek its origin in the dreader realing of conjecture, but not to the extent or variety of effort with wh we some other names have been bunted to a derivation. Some have traced it to Assume,' said to be a 'Robinson, De-Sanscrit term, meaning unequalled or unrivalled; others to a tribe called scriptive Account A home or Assam, 2, Ahoms or Asoms, who once ruled the country.

Return, 1851.

⁹ Robinson, Descriptive AcASSAM.

from the Singpho hills on the south-east. The other great sources of the Brahmapootra, which have been already adverted to, are the Dibong and the Dibong. The Dibong is said to be divided on its issue from the hole onto four branches, which, reuniting, form a deep and even stream, but occasionally interrupted by rocks. The Dibong is believed to be hable to considerable periodical interdations. The remaining rivers are too numerous to be particularized

The climate is said to bear a non-reachblance to that of Bengal, but its local position, and prime modifying circumstances, render it far m ro temperate and equal. The degree of heat, even at the war rost senson, is but moderate, and the nights are cool and row ming throughout the year The mean annual temperature is about 67; the mean temperature of the four months when the best is greatest, about 81°, that of the winter about 5". The mans are of long commune, commencing in March, at a lasting until the a iddle of October The cold season is character ced by the daily , bearance of very heavy fogs, arising generally from the Brahmapootia about daylight. They is crease for about two bours, and then ascend, usually waited by a north-cash wind to the couthern side of the river. To sat prevalent study in A son are those from the nor. - w, and the whole valley is swept by them. At the chamen went of the rains, the wind somether s blows from the west, or t the duration and efforts of these winds are pomparative, brief At the season when they alternate with north-easteris winds, severe storms sometimes occu, u willy commencing about the time of the evening twilight 'I y rage with great fury, but for a period rarely exceeding half au hour; and on their cossition , Franquil and temper to period follows. Excloquakes are frequent in Assam : few n uths pass without one or two she ks think experrience, but as in most countries why re such occurrences are common, they are little regarded, and some forgetten. The remembrance of one, apparently of excaverulary severity, in 1607, is preserved. By this consulsion a number of hills are stated to have been rent as inder, leaving wide and open chasms, and a few entirely disappeared; the earth opened in various places, throwing up water and mud; in other parts tracts of ground suddenly sunk, and a number of lives were lost. One 169

of much less violence was officially reported to have taken place in 1847 at Nowgong, when several government buildings sustained considerable injury.8

The soil of Assam is rich, and well adapted to reward agricultural industry. It is for the most part a rich black loam, reposing on a grey sandy clay; son stim. . it is of a light yellow clayey texture. The land may be detrouted into three great classes. The first consists of the hills, of which there are various groups. The second division is composed of lands forming what is called by a writer on the subject the "diluvial plain of the valley." Ins level is above that reached by the ordinary mundations of the Brahmapooirs, or of its tributary streams, though the channels of some of the hill-streams are so shallow, that the highest lands in their neighbourhood are hable to be flooded. On the north in 3 of the Brahmapootra the dil vial land extends, with occhingal attemptions, through the valley : the breadth is in some y des very wifing, in others considerable. On the south bank in same description of 'm 1 is found, but with very great irregularity in point of ext. n. The third description of soil is that formed by the alluvid deposits of the Brahmapootra and its tributaries. This is very widely extended, a specially along the channel of the great river; and by the repeated accumulation of sands, sided by the decomposition of rank vegetable matter, the soil thus formed sometimes attains an elevation so considerable as to be no longer submerged, even during the highest inundations. Aquatic brds resort to such spots in search of fish. As you as vegetation begins to appear, herds of elephants and buffa we are attracted to them by their retired character; and thus these wastes are rapidly converted into rich pasture.

Of the geology of Assam, it is said little is known in deta . 4 4 Robinson, ut The mountains on the northern side of the valley are described supra, 28. as being composed generally of primitive limestone, grante, serpentine, porphyry, and talcose slates; those on the southern of tertury sandstone, sinll limestone, and coal, with metamorphosed gness, greenstone, and syenite. The 1 xk formations of the scattered clump of hills in Lower Assam are supposed to be uniformly granitic, and chiefly of that variety called gneiss or stratified granite.

As among the most useful of the mineral productions of

163

8 Bengal Judicial Disp. 9 Aug. 1848. Assam, coal must be noticed. It has been discovered in a great variety of places on the north side of the Brahmapootra, and is believed to exist to a very great extent all along the southern side of the valley. The quality has not been sufficiently tested; but much of a tolerably fair character has been found, and it is belie at that some much superior may be expected to reward the 'bour of further search.' Iron-ore's is met with in various places. In certain parts of Assam are brine-springs, from which salt is manufactured. The produce is said to be superior to that imported from Bengel; but, from various causes, it is fully as expensive. Gold-dust is washed user the rivers from the neighbouring hills; the deposite are maker in the upper parts of their respective courses, and fresh supplies are found at every monsoon.⁶ Most of the streams yield this much-value is greater or less degree.

. Upon the zool gr cs is am, it may be observed that the forests and mounta a shard with wild animals Elephants Awander in large heres and are very destructive. Many are killed in the forests, for the sake of the ivory which they furnish ; and it is calculated that not less than 500 are annually caught in the province, and transported to different parts of India. Still their 1 unbern are stated not to be perceptibly dimmshed. The mode of catching the wild elephant differs from that purshed in Ci Hugung. There large herds are surrounded by a mass of h grant, and a barricade of trees being forded, with the addition of a trench, a number of tame eleplants are wat into the inclosure, which is called a keddah, and the wild clephants are secured with ropes. In Assam a singl. elephent is selected from the herd, and fairly run down, when the annual is entangled by ropes attached to tame elephants, and thus rendered helpless. The rhinoceros inhabits the senser parts of the forest; it is also found in high grassjungle, rear miry swamps where it is sought by the huntsman for the sake of its skin and born. These animals are easily tamed, and may be seen at Gowhatty, harmless as cows, attended by a single man. Tigers abound, notwithstanding the large sums paid by government in the form of rewards for their destruction. Bears are numerous, as are also leopards, wild buffaloes, and wild hogs. The fox and the jackal are

⁵ Bengul Marine Disp. 11 Aug. 1852.

Robinson, ut supra, 36.

AŠSAM.

met with. Wild game is abundant, and the rivers teem with fish.

The domestic animals of native bried are of inferior quality. The horse is not indigenous to Assam, it is imported from Bhotan; and the pony from that country is described as a superior animal, strong and handsome.

The botany of Assam would admit of very extensive description, did space s' flice for the purpose.* It is for the most part similar to that of Bengal; but a few northern plants are occasionally met with. New species also, unknown to European botanists, have been discovered. The forests abound with valuable trees,7 but they have been but imperfectly explored. 7 Bengal Revenue Some of these furnish excellent timber, applicable to a great variety of purposes : some supply fruits and enable substances, or gums and juices grateful to the taste of useful in the arts.

The tes-plant was known to be redigenous in Upper Assam before that country was in our puscession. It subsequently became an article of culture and preparation, under the management of natives of China shilled in those arts, and brought from that country at the instance of government. The subject naturally attracted notice in English, the great centre of commercial enterprise; and the formation of the Assam Tea Company, now some years in operation, was the result.8

Agriculture in Assam is very in sperfect. Rice, the st wie of 1845. article of food, does not enjoy any superabundance of care; but a small portion of the rico-fields possess the advantage of irrigation, although the means of affording is a.v represented to be as abundant and containing in meet parts of India.9 " Robinson, De-Wheat, barley, and millet, are raised, but out y to a very small 220. extent. Maize is cultivated in patches near the * sures of the farmers, but nowhere on an extensive scale. Leguminous plants of various kinds, and many descriptions of eduble vegetables, are grown to a considerable extent. Opium and tobacco are cultivated. The poppy is said to be the only carp regularly and constantly watered; and the mode of irrigation employed is remarkably primitive. A small wicker basket is tied to the

* The subject accupies many pages in Robinson's Descriptive Account of Assam, to which the inquirer is referred.

Disp 16 April, 1845 India Political, 1 April, 1840.

8 Act of the Govt. of India, No 19

 Robizson, Descriptive Account, 220.
 Bengal Sep Rev. Disp. 17 Sept. 1845.

³ McCosb, Topography of Assam, 80.

end of a bamboo, and with this instrument a man bails up water from small reservoirs made for the perpose.1 No tax is imposed² upon the cultivation of the poppy Sugar-cane grows well; but in the art of manufacturing of the marives do not appear to have dvalled beyond the production of goor. Cotton is cultivated by some of the hill trabes, and a good deal is said to be exported.⁸ Agricultural operations are performed in a manuar the most dumay and inefficient The plough reambles that of Bengal in its simplicit ; a cruple of feeble balocks pat it into motion, and a single man or boy attends it, with one hand hoking the plough, and with the other endearouring to guide the annuals, sometimes by pulling their tails to turn them in the desired direction, sometimes by driving them forward with a stick. The effect of this ploughing is but to scratch the ground to the depth of about four inches. When the farmer can afford it, a succession of ploughings take place, all to deepen the same furrow. Another ploughing is then performed across the former, and sometimes others follow in duferent directions. The instrument used for a harrow is often nothing but the branch of a tree. For the most part no attempt is inade to improve the quality of the land; or recruit its exhaustion by the application of manure, unless so far as 10080 urposes are answered by burning the stubble, togeth... with the grass and weeds with which the fields are commenty overron, and applying the ashes to the renovation of the soil. The manufactures, generally speaking, are of rude character The muslie and calico worn by the poor are of he. o manufacture, the richer classes obtain their supply from Payal. . It is manufactured in much the same way as is cotton. An individual spins, weaves, and dyes his own web; but some of the re-ults of this primitive mode of operation are said to be very creditable to those by whom they are produced. Those mechanical arts of which the exercise usually becomes at a very early period an exclusive occupation, have few followers in Assom. Souths are not numerous; and the smith is often a car, cuter man. Braziers are found, and appear to be the most thriving class of bandicraftsmen. They make about fifty different articles in brass, copper, and mixed metals; but the skill displayed in the fubrication does not seem proportioned to the variety of subjects upon which it is 168

The potters, though not numerous, appear, in exercised. respect of their pecumary circumstances, the reverse of the braziers. They are generally very poor, and very ill supplied with the implements of their art; five or six in some instances having a furnace among them. They are una-quainten with the use of the lathe, and make all their wares by hand. There are some distillers who produce two or three descriptions of arrack from rice and molasses. Confectioners exist only in the more populous parts, where they prepare and vend course sweetmeats, which both children and adults devour in imagine quantities. The consumption is especially great at weddings and other festivals; and an excessive indulgence of the t. ste for these unwholesome laguries is believed to be very injurious to the hearth of ills community. There are neither shoemakers nor washerner. The absence of the former is not remarkable, as until lately no Assamese wore shoes, and the few which are now used are unported from Bengal. The purification of clothing is a process performed at home. Scap is unknown: the ashes of the plantatu-tree supply its place.

The extent of commerce is small. The exports are chiefly lac, cotton (which appears capable of great increase), silk, ivory, mustard-seed, and pepper. The imports consist of a dt (by far the most important article), European cutlery, and glass-w ure, muslins, calicoes, gold and silver cloth, English woollens, taffetas, satins, jewels, pearls, corals, spices, hee, copper, iron, and some ar acles of mine * importance from Bengal. With Bortan the trade at the beginning of the present century was rather considerable; but the anw fled state of Assam for some years inter apted as course, and it does not appear to have revived to any great extent. The trade4 with 4 McCosh, 66, Thibet, formerly of some consequence, has long bosin declining, and is almost extinct. On the other hand, than with China and Ava is said to be increasing. The trade curred on with the surrounding tribes is too limited to call for notice.

The intercourse between Assam and Bengal proper is almost enturely maintained by water,5 the facilities afforded by the 11 c. Brahmapootra and Ganges, with their connecting branches, being available throughout the year. The voyage upward is however always tedious. There are three overland routes to Bengal. One proceeds by Goalpara, Bugwah, Rungpore, 167

Robinson, 845.

⁶ India Pol Disp. 1 April, 1840 Id. 1 Sept. 1841.

Dinappore, Malda, and Moorshedabad. This is the line of the Calcutta dawk, but it is almost impassable during the rains. The second route is by Goalpara, Singuraree, Jumalpore, and Dacca; but this, like the former, is by the rains rendered nearly impassable. The third, across the Cossya hills, from Nowgong to Sylhe, was completed⁶ by the government in 1911, and is at all times practicable. The p. sses along the frontier towards Bootan, and which lead into that country, are numerous. Thibet a accessible from the extreme east of Assam by a route cosset - the Himalaya- but only to foot-travellers: even to · journey is deficult of accomplishment. The country them is raged almost to the degree of being insurmountable, and the treas who are encountered on the road are hostile to all Yew arays these importaneous and perils except stra • ** r* There is a route from Upper Assam into Ava, and pilgr. thence atto I have by which a trade of some extent is carried on, a class in the intercourse with the more remote country is necessarily very tedious. The increased knowledge which has of late years been gained of the Brahampootra, has discovered a method of short out the oute, by records to some of the extreme navigable brancher of that great fiver.

Parl. Return, 1851.

8 Robinson, 264.

The population? "Assam is returned at 710,000. They are chiefly Hindoos; but there is a proportion of Mussulmans, which has been established at a sixth of the whole. A commixture of various tribes and races seems to have composed the aggregate; irruptions of "he hill people, and stragglers from other districts, a har to form the mass.

The exercise is praticular occupations by the members of particular castes seems to be less common here than elsewhere, all the mechanical arts being practised (at least so far as they are practised in Assam) by persons of every caste⁸ and tribe. A race of men called Kyahs, and who were originally emigrants from Marnar, present nearly all the trade of the country. From time source they have acquired considerable wealth. Their habits of life are greatly superior to those of the people among whom they sojourn, and it is and that they disdam to intermarry with them.

The dress of the Assamese has nothing peculiar either in fabric or in form to distinguish it from that of their neighbours of Bengal. Their amusements are chiefly those common in

168

Eastern nations-tumbling, juggling, displays of buffoonery, and story-telling. Music and dancing are not unknown, but the music is intolerable,* av. ' the dancing ungraceful.

The language of the promote is very similar to that of Bengal.

The bulk of the people, as already mentioned, are Hunder This form of religion, however, appears to have been once which more flourishing than at prese t. The priests are said to have acquired an authority more commanding than they had there able to engross in any other part of India, and the temples to have been more numerous, than are generally met with m my province of equal extent. B4 the greater number of these temples are now in runs, as stated by a writer who appears devoutly to mourn over the relics "of the piety of former days"1 One of the more remarkable among those which ' Robinson, 257. remain, is that of Kamakhys, situate on the symplit of a hill about two miles to the west of Gowhaity Thus is frequented by pilgrims from all parts of India. The structure has no pretensions to notice, but it is the scene of the most licentious and abominable rites-rites which may not be described, and which the promptings of the most awful depravity could alone have suggested. Another temple, of almost qual celebrity, is situate at Haju, a village in Kamrup, about an miles from the northern bank of the Brahmapootra, and this building is frequented by Buddhists as well as Brahminste. Another place held to be peculiarly sacred, is the large circular basin termed the Brahmakhun I, to which is popularly as ribed the source of the Brahmapootra. Here, too, the roard of pilgrims is great, the spot-being behavior to confer a peculiar value upon the delusive coremonies performed there.

The Mahomedans of Assam are not remarkable for rigid adherence to the tenets or the practices of their faith, and it is said that they are held in low estimation. The reputed Christians, of whom there are a few, appear to display little more knowledge of the principles of their faith, and little more obedience to its requirements, than do the Mahomedans in regard to their creed. They are wittled at Goalpara,2 and are the descendants ? Macoust, 23.

^{*} Such, on the whole, would seem to be the fact ; but Mr. Robinson, in his Descriptive Account of Assam (pp. 268 and 276), gives statements on the subject somewhat at variance with each other.

of some Portuguese soldiers once entertained by the nawaub of Daccs. Their number is not more than fifty or sixty. Every family has a rude wooden image, generally intended for the Virgin, cut upon a post and stuck into the ground; and this is almost the only indication of either their Christianity or their Romanism. They have no religious assemblies, and do not appear to mark in any way the sturn of the Christian Sabbath. It does not seem to be as a lained whether baptism be practised among them or not. Many years ago the Romish priest of Dacca use 1 to yay them an annual visit; but these visits have been long disco tinued. The community being so small, instringes cannot alate a be readily effected within it; and a disappend d solitary, male or female, will sometimes ; escape the incluses of the single - ate by choosing a Mussulman partner. In su 5 cases, the offending pair are usually cast off by both provides. Tunor 's appear to furnish the most attractive of cases of popular cathering, but the numbers who flock to these mountful festive is are said, and apparently with justice, to be drawn thither of the losire of feasting at the expense of their neighbours an" my, by respect for the deceased, or sympathy with the sur .vors.

3 McCosh, 27. ---

The houses of the natives are of a very primitive description, the walls being made with here trees roughly hewn,³ sunk about seven feet into the ground, covered with mats and reeds, and sometimes plastered with clay.* These houses are usually raised on terraces computed of clay, and about three or four feet from the ground Ine materials employed by the rich and the poor in the construction of their habitations are the same, and the only dist or ions are, that the houses of the rich are more spacious, that t e mate used are finer, and the terras more einsted. It set uncommon to have puts of water ranged ale ... the ridge of a house as a provision against the occurrence of fires, which, from the combustible nature of the materials of which the houses are formed, are not unfrequent The poor can scarcely be said to have any furniture at all,4 and that of the rich is extremely scanty. Mats or

4 Robinson, 273.

^{*} Robinson's account is symewhat different. he says "their bouses are built principally of banboe and reads, and thatched with grass." It is remarkable that both the writers referred to were exewitnesses of what they describe.

carpets for the floor, on which the ...mates both sit and recline, and a vessel or two for cooling, generally constitute the whole of it.

Education was little known previously to the efforts of the British government to extend it. There are now a government schools at Gow hatty, divided into this c departments, - English, Report of Pub-Bengalee, and Oordoo; and another at Sibsaugur, where Lower Provinces English is taught as well as the vernacular. The schools of Bengal Presidevoted solely to the latter are rather numerous, there being in 1851. all fifty-one." There are considerable differences in the state of the different schools; but on the whole they appear tolerably efficient. The cost for each pupil is far less than in Bengal; but this is certainly a minor consideration in comparison with the successful results of expenditure. In a dition to what is done by government,⁶ the American Bastist massionaries appear . Robinson, 278. to have taken up the business of education with energy and success.

This province is divided primarily into Upper and Lower Assun Each of these is secondurily divided into three distitets,--Upper Assam comprising Juorhat or Seebpoor, Luckimpoor, and Sudiya, including Muttrick; Lower Assam containing Kamroop, Nowgong, and Durrung. Each of the subordinate divisions is briefly noticed in the proper place under the alphabetical arrangement, and to the respective articles the reader is referred for any fuformation peculiar to the district, and not applying to the entire province. The chief admic. : " we officer is falled the commissioner and agent to the gon .mor-general for the north-cast frontier.7 ? East-Indus There is also a deputy-cm missioner. The revenue and judicial arrangements resemble, generally, flose prevailing & other non-regulation provinces. The w is a police attailistment of the usual description, and the peace and safety of the country is also provided for by a local military force.*

Gowhatty is the only place possessing say claim to be called a town, and it will be found noticed in the alphabetical arrangement.

That the Assamese were a warlike people may be inferred not only from their conquest of the country, but from their successful resistance of three attempts made on their independence by the rulers of the Mogul empire while in the height

lic Instruction. dency, Calcutta,

Register, 1852.

India Pol. Disp 15 Dec. 1852,

171

ABSANL

of its vigour and military renown. The deathe of the country dates from the latter part of the last confliry. In 1770 a rebellion broke out, which terminated in the cypulation of the rajah. Through the intervention of the British government, the rajah recovered his territories, and a British detachment was located in Assam, with the view of preserving the peace of the country. But the end avour to effect a reconciliation. between the prince and his heaffected chiefs proving fruitless, the force was withdrawn after the expiration of a few months. The government was then seized by the minister, who for a time permitted the nominal sovereignty to remain with the royal family From this period Assam seems to base been abandoned to snarchy. In 1 15 the minister expelled the rajah and asarped has dominious. In this emergency the ex-rajah sought the aid of the Burnese, who replaced him upon the throug, but after a brief reign again deposed him, and made Assam a dependency of Ava. On the breaking out of the first Burmose war, Assam was conquered 1 v the British, and under the treaty with Ava, dated in February, 1826,* the possession of the province was confirmed to the a. A portion of Upper Assam was then constitute 1 into a counte, principality, and conferred upon Poorundor Singh, the rajah who had been expelled by the Burmese, and the remainder of the country became incorporated with the British domial us. The misgovernment, however, of Poorunder Singh, and his utter incapacity for the duties of his position, shortly led to the resumption of his territar, and in 3838 t volume province was placed under British administration.1

Under British rule the wontry has decidedly improved, and there orn he no doubt that the arts of civilization will gradually extend. The cultivation of the tea-plant will give compation to the industry of the people, and conduce to their increased prosperity. The recomment, however, have been constantly annoyed by the hill tribes, whose apparently irreclamable habits of marauding have furnished occasion for very serious discussions on the means of restraining them. In dealing with such persons, severe measures would obviously be the first to present themselves to the mind; but the home authoritics, always reluctant to resort to such measures, have recommended the exercise of that personal influence which has been so suc

⁹ Treatles with Native Princes, 281.

¹ India Pol Disp. 19 Aug. 1840. cessful in similar cases occurring in other parts of India, and the adoption of a course of conciliation, tempered, however, by a judicious firmness, that will not suffer crime to be perpetrated with impunity.

ASSAPOOR .-- A town in the native state of Indoor, or BLC. Ms. Doc. possessions of Holkar, distant S.W. from Indoor 30 miles. Lat. 22° 18', long 75° 89'.

ASSAYE, 1 in Hyderahad, or territory of the Nizam, a village 1BIC. Ms. Dov. on the south or right bank of the Juah, in the doab or tongue Thorn, Mem. of War in India, of 1 id inclosed between that river and the Kaitna, flowing 273. Duff. Hist. of more to the south. Both rivers are fordable, except in the mahannas see. height of the, rainy season. Here on the 23rd September, 1803. Major-General Wellesley, subsequently dake of Wellugton, gained a brillant victory over a combined Mabratta force of immense superiority in point of numbers. The Bruch troops engaged amounted only to about 4,500 men, while the Mahratta force, in addition to 10,500 men disciplined and commanded by European officers, constant of irregular infantry of about the same amount, and a body of cavalry estimated at not less than 30,000; the whole constituting an army of upwards of 50,000 men. A medal,² struck in com- India Military memoration of the victory, was presented in 1851, with the last, sanction of the Queen, to the surviving officers and soldiers who took part in the action. Distance from the city of Hyderabad N.W. 261 miles, from Aurungabed N.E. 43. Lat. 20° 18', long. 75° 55' ٢, 1.5

ASSEAGAUM -A to in the native sale of Hyderabad, EIC. Ma Doc. or dominions of the Nizam, d stars Se from Ellichpoor 75 miles. Lat. 20° 9', long 77° 22'. - 54

ASSEERGURH 1+-I B.1-fort at the north-eastern angle 1 BLC. Ms. Doc. of the invidency of Bombay. It is situate on an isolated mountain, detached from the Satpoora? range, dividing the "Malcoim, Central valley of the Taptee from that of the Nerbudda, and its site india, 1.16; is estimated³ to be 750 feet above the base of the mountain. Jacquement, The extreme length of the fortified summit from east to west "Blacker, Mem is about 1,100† yards, the breadth from north to south about British Army in 600. In consequence of the great irregularity of the outline, Indu, 614.

* Asseer of Briggs's Index.

+ According to Blacker; Jacquemont, however, gives much smaller 1414. dimensions." . VL 478

² India Pol. Disp. 10 Aug. 1853.

Dup. 5 March,

173

. ASSEERGURIL

the area is small in proportion to those dimensions, being not more than 300.000 square yards. The area is much undulated, and has two very great depressions or basins, in which the water of the periodical rains lodges and is preserved⁴ goodthroughout the year in sufficient quantity to supply the garrison : there are also cisterns and a well There are only two avenues of ascent one on the north, where the mountain is highest; the other, and that most used, on the south-west face. The northern avenue proceeds up a ravine, and in its upper part is defended by an outer " rampart⁵ containing four casemales, with embrasures eighteen feet high, as many thick, and 190 feet long," crossing the passage. The easier avenue, that on the south-western side. is defended by a double line of works, through which the way passes by a steep ascent of stone steps, traversing five successive gateways, all constructed in . uncommonly fine masonry; and lower down is a third line of works, called the Lower Fort, which embraces an inferior branch of the bill immediately above the pettah, the rampart of which is about thirty feet high, with towers. With the exception of these ascents, the ar a is everywhere terminated by a precipico from cignty to 120 feet in perpendicular height, so will scarped as to have no possibility of access. Conforming to the edge of, the ar s or the brow of the precipice, is a low curtain, except, where the guns are placed in battery. These are said to be of enormous size, and of singularly rude con truction, being formed⁶ of bars of iron, arranging ale by side like the staves of a cask, and enveloped in a cost - gun-metal, which penetrates the suterstices betweer the I frs, and forms the whole into a solid mass. On each tai. A fibed some pompous name, intended to be significant at its powers of destruction; and the names and titles of all bar and Aurungzebs everywhere occur.

4 Jacquemont_s vi. 473.

6 Blacker, 415.

⁶ Jacquemont, vi. 478.

7 Blacker, 415.

"A sally-port" of 'extraordinary construction descende through the rock at the south-eastern extremity, and is easily blocked, on necessity, by dropping down materials at certair stages, which are open to the top." Within the inclosure o the fort is a small palace, now in runs, and a mosque in tolerable preservation, built by Aurungzebe. It has two inelegant heavy minarcts of trifling height; but as it is erectoron the most elevated part of the mountain, it is a very striking

object, seen at great distances. At present it is used as a military hospital. From the fort is an extensive view of a country, wild, wooded, and almost totally uncultivated, except a few patches about the small town of Asır, at the western base of The buildings used as state prisons contained the mountain several persons in 1832, at the time of the visit of Jacquemont, who describes their physiognomy as well in keeping with the causes of their detention, being invariably determined, intelligent, and treacherous. They are treated with every lenity commatable with their safe custody.

A cording to Ferishta,⁸ Asseergurh was first made a place of *1: 287, 283. strongth in the fourteenth century, by Asa,* a zemindar, surveyed Ahir or "cowherd," from his great wealth in cattle , and that author adds, that the family had previously possessed the mountain for nearly seven centuries The troops of Nasir Khan, sovereign of Candeish, having by a base⁹ stratagem Perishta ir. obtained entrance to the fort, murdered Asa and all his family, and the rulers of Candeish retained possession until 1599, when it was blockaded 1 by Akbar, to whom it was surrendered. 1 14 10. 398. Subsequently to the dismemberment of the empire of Delhi, it fell into the rower of Malhajee Scindia, from whom it was taken by the Britsh,2 under Colonel Stevenson, in 1803, but 2 Thorn, Mem of in the some year was restored by the treaty of Serji Anjengaum. STreames with the In 1819 it was besieged by a British force under Brigadier. Native Powers, General Diveton, to whom it surrendered on the 9th April, "Bischer, Mum. ai.er a vigorous resistance; and has ever since remained in the Brush Arnay, occupation of a British Tails' L. A modul, struck in com- 413, 434. memoration of its capt to in 1803, was in 1851 presented, Dup. 5 March, under the sanction of the O at to the survising officers and 1851. soldiers who took part in & e siege. Distant S.E. from Mow

90" miles, N E. from Bombay 290. Lat. 21º 26', long. 76º 26'. Garden, Tables ASSOORILLI'E .- A town in tre native state of Hydera- of Rouses, 230. bad, or dominions of the Nizam, distant N.E. from Hyderabad E.I O Ms. Doc. 142 miles. Lat. 15° 40', long. 80° 13'.

ASSTE .- See AssayE.

ASUN,1 a small river of the British district of Dehra LEIC. Ms. Doc. Doon, has its source from a spring rising close under a temple Survey.

389, 990

^{*} Briggs, in a note on this passage, states,1 "The temple of Aseer is 1 Perishts, iv. 288. mentioned as the residence of Aswathama many conturies before this period."

is in lat. 30° 20', long. 78° 4', and at the elevation of 2,148 feet²

greater part from the south-western declivity of the mountains

of Gurwhal, holds a north-westerly course of about twenty-six

miles, and falls into the Jumna on the left side, a short distance

below Rajghat, and at the elevation of 1,469 feet⁴ above the sea;

The Asun, collecting several revulets,⁸ the

² As Res. xiv. g30' - Hodgson and Herbert, Teig. Surv of Himalayas. ³ Moorcoft, Punj Bokhara, j 28 ⁴ Journ As Soc Beng 1842, xxxiv - Herbert, Report on Mineralogy of Himalaya.

above the sea.

¹ E I.C Ms Doc As Res vi 17— Hunter, Nariat. of Journey from Agra to Oujein. thus falling a little more than twenty-six feet a mile. The confluence is in lat. 30° 26', long. 77° 43'. ASUN, or AHSIN,¹ in the territory of Gwalior, a small river rising about lat. 25° 59', long. 77° 38'. It fakes a direction generally north-east, and in lat 26° 36', long. 78° 28', joins the Kooaree, a small river, which, sixty-five miles lower down, or farther to the S.E., falls into the river Sindh. The total length of course of the Asun is about eighty miles. At thirty miles from its source, and in lat 26° 28', long. 78° 6', it is crossed by means of an easy ford² on the route from Agra to Gwalior.

² Garden, Tables of Routes, 22.

E I.C. Ms. Doc.

1 R.I C. Ma Doc.

⁹ Tieffenthaler, Beschreibung von Hindustan, i. 135.

E.I.C Ms. Doc.

E.I C. Ms Doc.

1 RIC. Ms. Doc.

² Garden, Tables of Routes, 14, ATALMALICA.—A town in the native state of Keunjur, one of the Cuttack mehals, under the political superintendence of the government of India, distant E. from 'sumbulpoor 80 soiles. Lat. 21° 14', long. 85° 12'.

ATER,¹ in the territory of Gwalier, a town on the right bank of the Chumbul, 46 miles N.D. of the first of Gwahor. It is situate² among quicksands and jungly raymes, and is consequently difficult of access. Before its subjugation by the Mahrattas, it was the residence in print rain, whose owelling was a castle on the west of the town, plosed with a raw part having towers. Lat. 26° 44 mag. 73, 13'.

ATHCATH, in the Britin dispect of Agra, l'eutenantgovernorship of the North-West Provinces, a town on the route from Etawah to Agra, 20 miles W. of the former. Lat. 26° 47', long, 78° 47';

ATKA, in the British district of Ramgurh, presidency of Bengal, a town on the route from Calcutta to Sherghotty, 70 miles S E. of the latter. Lat. 24° 6', long. 85° 49'.

ATORNI,¹ in the British district of Agra, heutenantgovernorship of the North-West Provinces, a village on the route from the city of Agra to that of Muttra, and ten miles² north-east of the former. The road in this part of the route

176

is wide and in general good; the country level, and well cultivated. Lat. 27° 13', long. 77° 58'.

ATPAREE, in the British district of Sattara, presidency of E I.C Ms. Doc. Bombay, a town 65 miles S E. from Sattara, and 65 nules S.W. of Sholapoor. Lat. 17° 26', long. 75°.

ATROWBA TELHENEE, in the British district of Azim- I E.I.C. Ms. Doc. gurh, heutenant-governorship of the North-Western Provinces, a town the principal place of the pergunnah² of the same name, ² Statistics of is situate on the route from the town of Azimgurh to Faiza- N W. Prov. 141. bad,3 in Oude, and 24 miles N.W. of the former, in lat. 26° 20', 3 Garden, Tables long 82° 56'.

ATROWLEE,1 the principal place of the pergumah of the 'BLC Ms Doc. same name, in the British district of Allygurh, heuten sitgovernorship of the North-Western Provinces, on the route from Futtehghur to Meerut, by Bolundshuhur, and 101 miles² * Garden, Tablos It is a large open town, with a N.W. of the former. bazaar; and vater and supplies may be had in abundance. Populat on³ 12,722. The road in this part of the route is rather ³ statistics of good, the country open and partially cultivated, having in some places patches of jungle. The immediate neighbourhood of the town is highly cultivated, and abounds in fine mango-groves. Let. 25° 2', long. 75° 20'.

ATROWLEEA, in the P-itish district of Azimgurh, lieu- E.I.C. Ms. Doc. tenant- overnorship of the North-West Provinces, a town on the route from Arimgurh to Sultanpoor, 25 miles N.W. of the former · Lat. 26° 17'

ATTA, in Bundel, a d, in the British territory of Jaloun, 'EIC Ms. Doc. a town on the route & im Cal so to Jhansin 11 miles 2 SW. "Garden, Tables of the former. It has a 'me and supplies and water are of Routes, 112. abundant. Lat. 20° 3', long 40° 40'.

ATTAIA, in the British district of Mymunising, presidency BIC. Ms. Doc. of Bengal, a town on the route from Dacca to Bograh, 49 miles N.W. of the former. Lat. 24° 11', long. 89° 53'.

ATTANAGAR, 1 in the district of Salon, territory of 1 E.IC Ma. Doc. Oude, a town situate on the river Sai, 65 miles S.E. of Lucknow, 55 N W. of Allahabad. Butter estimates 2 the 2 Topography of population at 6,000, all cultivators, of whom two-thirds are Mussulmans. The inhabitants of the town and vicinity are a warlike race, and furnish recruits for the king of Oude's army in considerable numbers. Lat. 26° 6', long. 81° 20'.

N

of Routes, 58.

of Routes, 41, 175.

N.W. Prov. 64.

Outib, 115.

ATTARAN, a river in the Amherst district of the Tenasserim provinces, formed by the junction of two streams, the Zimme and the Weingo, in lat. 16° 8', long. 98° 9'. The united current flows for forty-five miles in a north-westerly direction, and falls into the Moulmein river about three nules above the town of Moulmein, and in lat. 16° 31', long. 97° 44'.

E.I C. Ms Doc.

ATTABAN, in the British district of Amherst, Tonasserim provinces, a town 39 miles S.E. from Moulmein, and 30 miles N.E. of Amherst. Lat. 16° 9', long 98° 10'.

ATTAUREE.—A village in the Punjab, five miles from the right bank of the Sutlej. Lat. 30 34', long. 73° 56'.

¹ Wood, in Burnes' Pers Narr, 305.

 ² As Res vi. 529, 538—Wilford on Mount Caucasus.
 ³ Leech on Attock, 15.

4 Wood, Oxus, 121.

⁸ Lesch, ut supra.
⁹ Burnes, Pers.
Narr 119.

⁷ Leech, ut suprs, Burnes, Bokh. i. 79. Elph. Acc of (Caubul, i. 97.

⁶ Moorer. Panj.
 Bokh. H 326,
 Lord, Koh-i Damun.
 Elph. ut supra.
 ⁹ Wood, in Burnes'
 Pers. Narr 805,
 ¹ Wood, Ozus,
 121.

² Leech on Fords of Indus, 18, Masson, Bal. Afg. Panj. 1, 140.

ATTOCK .- A fort and small town in the Punjab, on the left or east bank of the Indus, 912 miles from the sex! and close below the place where it receives the water of the Kabool river, and first becomes navigable. The name, signifying obstucle, is supposed to have been given to it under the presumption that no scrupplous Hindoo would proceed vistward of it;² but this strict principle, like many others to similar nature, is little acted on. -Some state that the name was given by the emperor Akbar,³ because he here f and much , difficulty in crossing the river. The river itself is at this place frequently by the natives called Attack. Here is a bridge, formed usually of from twenty to thirty boats across the stream,' at a spot where it is 537 feet wide 6 In summer, when the melting of the snows in the lofty nountaing to the north raises the stream so that the bridge becomes endan-, gered, it is withdrawn, and the communication is then effected. by means of a ferry.7 The banks of the river are very Ligh; so that the enormous accession ich the volume of water receives during inundation scarcely affects the brealth, but merely increases the depth. The rock forming the banks is of dark-coloured slate,⁸ polished by the force of the stream, so as to shine like black marble. Between these "one clear blue stream shat past."9 The depth of the Indus here is thirty feet in the lowest state, and between sixty and seventy in the highest,1 and runs at the rate of six miles an hour. There is a ford at some distance above the confluence of the river of Kabool; but the extreme coldness and rapidity of the water render it at all times very dangerous,² and, on the slightest inundation, quite impracticable. On the right bank, opposite

. 178

ATTREE

Attock, is Khyrabad, a fort, built according to some by the emperor Akbar,⁸ according to others by Nadir Shah⁴ The ³ Leech, Attock, fortress of Attock was erected by the emperor Akbar⁵ in 1581, 4 Elph. i 97. to command the passage; but though strongly built of stone on ^{5 Leech, Attock,} the high and steep bank of the river, it could offer no effectual resistance to a regular attack,⁶ being commanded by the neigh- ⁶ Elph. ut supra. bouring heights. Its form is that of a parallelogram; it is 800 yards long and 400 wide. The town, which is inclosed within Hough, Narr, Exp. the walls of the fort, was formerly considerable, but has now gone greatly to decay. The population is estimated by Burnes at 2, 100.7 Runjeet Singh obtained possession of Attock with 7 Bokh L 79. his characteristic trickery, having by a bribe induced the Afghan commander to surrender it to him.8 Lat. 33° 54', Masson, Bal. Afg. long 72° 20'.

ATTRLE 1-A large watercourse sent off by the Teesta,² in I E.I C. MS. Doc. the British district of Dinajepore, presidency of Bengal, in "Buchanan, Surv lat 26° 22', long. SS° 48' The great stream of the Teesta, ii. 509. deriving its origin from the mountains of Nepal, separates in two branches, the Attree proceeding south; the other, continuing to bear the name of Teesta; flows south-east. The Attree, proceeding from the point of divergence for forty-seven nules, through the distants, of Dinajepore and Rungpoor, throws off at that distance a branch termed the Purnsbaba. Thence a continues its coarse in a southerly direction through Dinaje pore for sixty miles, when it forms the boundary between this district and Bograh for twonty miles. It then passes into the British district Majshal ye, through which it flows south and south-east for seventy-fl, miles, before passing into the Butish district Pubna, shrough which it continues to flow S.E. for fifty miles, expanding into numerous marshes and jhils, or small lakes, and ultimately falling into the Komme (an offset of the Brahmapootra), in laf. 23° 59', long. 89° 45', having had i total length of course of about 252 miles. Like other Indian rivers, it is differently denominated in different parts of its course, and towards its mouth is known by 'he name of Balasar. It communicates right and left with many other rivers; and so gentle is the slope of its waterway, from the alluvial level character of the tract which it traverses, that it may justly be compared to a channel through the Soonderbunds. It is navigible throughout during the rainy season

Moorer Punj. Bokh. il. 324. in Afg 334.

Puni. iu. 28

² Buchanan, Surv.

179

ATU-AUL.

for boats between thirty and forty tons burthen, but in the dry senson the navigation is much impaired.

R.I C. Ms. Doc.

E I.C. Ms. Doc.

ATUK.—A town in the native state of Bhawulpoor, distant W. from Bhawulpoor 28 miles. Lat. 29° 25', long. 71° 20'.

ATUVA, in the British district of Vizagapatam, presidency of Madras, a town 23 miles S.W. from Vizianagruin, and 23 miles N.W. from Vizagapatam. Lat. 17° 59', long. 83° 10'.

AUCKLAND BAY.—A bay on the coast of the district of Mergui, in the Tenasserim provuces. The entrance is surrounded by islands and rocks, forming the Mergui Archipelago. The centre of the bay is in lat. 12' 5', long. 98° 40'.

AUKLAH.—A' town in the native state of Hyderabad, or dominions of the Nizam, distant S.W. from Nagpoor 90 miles. Lat. 20° 8', long 75° 19'.

AULAPOLIN, or ALEPPL^{1*} in the native state of Tra-

vancore, a town on the seawast, having a considerable trade in timber,² betelnut, cont or coccoanut-fibre, pepper, cardamous.

There is no shelter for shipping, but large ship may anchor m

five or five and a half fathoms, and «maller n "our fathoms, about four miles from the shore. The land has be concreached on the sea, and having in front a soft mud-back a ship mayride in this locality with less risk than on any other part of the coast. Bartolomeo³ describes this place, about 1758, as "of

considerable size, inhabited by a large ' mber of l'agans,' Mahometans, and Christians of St. Thomas." - A communicates southward with Quilon and Trivandrum, the capital of Travancore; northwards with the town of Cochin, by means of canals dug parallel to the sandy -accoast, and connecting the series of lakes or backwaters. - De ween these and the sea is a communication by a wide creck or inlet, through which is

⁴ E I O. Ms. Doc, ³ Horsburgh, East-India Direc-

tory, 1 513.

h I C. Ms. Doc.

⁸ Voyage to India ('1*raus.*), 120.

Journ of Reval

As. Soc iv \$27.

floated the timber for exportation, as hither is conveyed for disposal⁴ the produce of the rajah's forests, extending over the valleys and declivities of the Western Ghauss. The rajah has also here an establishment for building small craft. Distance from Cochin city, S., 33 miles; Cammanore, S.E., 178; Manga lore, S.F., 255; Bangalore, S.W., 255; Madras, S.W., 366 Lat. 9° 30', long. 76° 24'.

E I.C. Ms. Doc.

AULATODDY, in the British district of South Canars * Alloppi generally of the British writers; Aulapolay of Trigonometric: Survey.

100

presidency of Madras, a town 46 miles S E. from Mangalore, and 36 miles N. of Cannanore. Lat. 12° 20', long. 75° 16'.

AURAG RIVER .- A feeder of the Mahanuddy, rising in lat. 21°, 20', long. 82° 43', in the native state of Phooljer, on the south-west frontier of Bengal, and flowing in an easterly direction for 100 miles through the native states of Bora Samba, Patna, and Sonepoor, falls into the Tell Nuddee on the left side, in lat. 20° 51', long. 83° 54', seventeen miles before its junction with the Mahanuddy.

AURUNG.-See AREENG.

AURUNGABAD, 1 * in the British district of Muttra, lieu- 1 R.L.C. Ms Doc. tenant-governorship of the North-West Provinces, a town on the route from the city of Agra to the cantonment of Muttra, and four miles south-west of the latter.² Here, October 4th, ³ Garden, Tables 1804, a British convoy,⁸ consisting of a party of sepoys in of Routes, 14. charge of a hundred camels loaded with grain, vere surrounded War in India, by a large detachment of Mahratia horse, who made booty of the cattle and grain, and made prisoners of the troops and camp-followers. The road in this part of the route is heavy and sandy in parts; the country is cut up by ravines, and partially cultivated. Lat. 27° 26', long. 77° 47'.

AURUNGABAD, in the British district of Moorshedabad, E.I.C. Ms. Doc. presidency of Bengal, a town on the route from Burhampore to Raymahal, 31 miles S.E. of the latter. Lat. 24° 37', long. 88° 2'. 🧳

. AURUN(JABAD,' in the kingdom of Oude, a town on the 'E.I.C. Ms Doc. route fror Sectapoor en onment to that of Shahjehanpoor, 28 miles NW. of the in for, 34 E. a fine latter.2 Tieffen- 2 Garden, Tables thaler' de ribes it as Is. g.a brickbuilt, palace, inclosed s Beschreibung with a waii, and a hoining a fort of quadrangular ground-plan, son Hindustan, and having low hexagonal towers. At present it has a bazaar, and is supplied with water from wells. The road in this part of the route is bad, the country open and waste. Lat. 27° 47', long. 80° 27'.

AURUNGABAD, ir Hyderabad, or the territory of the 'BIC. Ms. Doc. Nizam, a city near the north-western frontier, towards the British district Ahmednuggur. It is situate on the river Doodna, a tributary of the Godavery: Approached from the

* "Throne-town ," from Aurung, "throne," and Abad, "town." It is Tables of Routes, erroneously called Nourungabad in Garden 1

871,

15

14.

⁹ Fitzclarence, Journal of a Route across India, 169.

east, the view is pleasing,² trees being interspersed among the houses, and a tall mausoleum rearing its dome and minarets above the other buildings. There is a wall of the kind common in India, low, but strengthened with round towers. The palace, built by Aurungzebe, originally a structure of no great dimensions or architectural beauty, is now in so decayed a state that it is unsafe to pass through the ruins. The chief ornament of the city is the mausoleum, also built by Aurungzebe, to receive, it is said, the remains of a favourite daughter. It bears some resemblance to the famous Taj Mahal of Agra, but is in every -respect greatly inferior. Aurungalud was formerly the capital of the extensive soobab or province of the same name, comprehending a considerable propertion of the ancient Deccan kingdom of Ahmednuggua³ It is now described as an expanse of ruined buildings.4 The town is amply supplied with water. and has been pelect I for one of the stations of the army of the Nizam. Of the present amount of population there is no correct account; but in 1823 it was estimated at 60,000, and the present time it most probably falls far short of that number Distance from Ahmednuggur, N.E., 68 miles. Poona, N.E., 138; Bombay, N.E., 175, Hyderabad, N.W., 27.), Nagpoor, S.W., 263. Lat. 19° 51', long. 75° ?1'.

AUTANCURRAY, in the British district of Martina, presidency of Madras, a town on the seacoast of Palk Strait, 13 miles S E. of Ramnad. I.a. 9° 20', long 79 4'.

AUTERIAH.—A town in the native state of Berar, o dominions of the rajah of Nagpore, dustant S.E. from Rum gurh 40 miles. Lat. 22° 23', long _____26'.

AUTGAWN.—A town in the Surve state of Patna, one of the petty states on the south-worst frontier of Bengal, distan S. from Sumbulpoor 60 miles. Lat. 20° 40', long. 83° 39'.

AUTGURH.—One of the petty native states on the sout west frontier of Bengal, known as the Cuttack Mehals, which became tributary to the British government upon the conque of the province of Cuttack in 1804. Autgurh, the princip town, is situate 20 miles W. of Cuttack Lat. 20° 31', lor 85° 40'.

AUTMALLIK.—A petty native territory on the south-we frontier of Bengal, forming one of the group of districts kno as the Cuttack Mehals. It extends from lat. 20° 34' to 1

E.I.C. Ms. Doc.

3 Duff. His of

Welsh, Mil. Rem. i. 167.

Phys. Soc. ii. 825-326.

Mahrattes, f. 78.

⁶ Trans. Med. and

E.I.C. Ms. Doc.

E.I C. Ms. Doc.

21° 4', and from long. 84° 16' to long 84° 50'. It contains an , Parl. Return. area of 648 miles, with a population amounting to 29,160.1

AUTOOR, in the British district of Madura, presidency of E.I.C. Ms. Doz. Madras, a town 31 miles N.W. from Madura, and 10 miles S.E. of Dindigul. Lat 10° 18', long. 77° 55'.

AUTUNKULL .-- A town in the native state of Travancore, EI.C. Ms. Doc distant S E. from Quilon 20 miles. Lat. 8° 41', long. 76° 52'

AVA,¹ the capital of the Barmese empire, is situate on the ¹EIC. Ms Doc. left bank of the Irawaddy, and on an island formed by that bassy to Ava. river, which flows along the northern face of the city, and two Wilson, Burmese of its confluents, the Myit-nge and the Myit-tha; the former joining it above the town, at the north-eastern angle, and the latter below it, at the western extremity. In addition to the natural defences presented by these broad and rapid streams, the city is surrounded by a brick wall, fifteen feet in height and ten in thickness, strengthened by a : interior bank of earth, on the top of which is a to:re-plein. The wall, however, except at certain points, is stated to be ill constructed and out of repair. Between the wall and the river is a ditch, which, though broad and deep in some places, is fordable in the dry season. Within the walls, which measure five and a half miles in circumference, are comprised the larger and the lesser town The latter occupies the north-eastern quarter, and contains the royal palace, the had of justice, the council-chamber, the arsenal, and the houses of several officers of distinction, the whole being inclosed by a strong, well-constructed wall, twenty feet in height, and defended of the exterior by a teak-wood stockade, of equal evation The palace is of modern' date, and, as might be expected, is.jess remarkable in its architecture for harmouv of proportion, or grandeur of design, than for richness and beauty in details It is thus described in the journal of an embassy to Ava in the year 1827 :2-" That portion of "Crawfurd, Emthe palace which contains the hall of audience consists of a centre and two wings; the first containing the throne, and directly fronting the outer gates of the enclosure. The building is entirely of wood, with the exception of its many roofs, which are covered with plates of tin, in lieu of tiles. Over the centre is a tall and handsome spire, called by the Burmans a pyat-thad, crowned by the ti, or iron umbrella, which is an exclusive ornament of the temple and palace. The hall of

April, 1852.

War.

bassy to Ava, 182.

audience is without walls, and open all round, except where the throne is placed. The roof is supported by a great number of handsome pillars, and is richly and tastefully carved. Tho whole fabric is erected upon a terrace of solid stone and lime, ten or twelve feet high, which constitutes the floor; this is so smooth, even, and highly polished, that I mistook it at first for white marble. With the exception of about fourteen or fifteen inches at the bottom of each pillar, painted of a bright red, the whole interior of the palace is one blaze of gilding. The throne, which is at the back of the hall, is distinguished from the rest of the structure by its superior brill us y and richness of decoration The pedestal on which it stand is composed of a kind of mosaic of mirrors, coloured glass, at lung, and silver, after a style peculiar to the Burmans. Over it is a canopy, 'richly gilt and carved, and the wall behind it is also highly embellished. The palace is new, not having been occupied eltogether above two years and a half; so that the gilding and ornaments were neither tarnished or defa. A, as we often found to be the case in other places. Although little reconcilable to our notions of good tasts in architecture, the building is unquestionably most splendid and brilliant; and I doubt whether so singular and imposing a royal edifice exists in any ot ir country. It has the same form and proportions with that dev rised by Colonel Symes, at Amarapura; but is larger in the propor-, tion of 120 to 90. There are three entrances to the hall of - audience, by a flight of a few steps, one at each wing and one at the centre; the last being appropr-'ed to the king alone."

In the larger town the houses of the better class are, for the most part, constructed of planks, and tiled, few being built of brick ; while those of the lower orders are mere huts : but even these, in point of airiness, elevation, and mode of construction, are represented as constituting better habitations for the poor than are to be met with in other Asiatic countries. In Bengal the sleeping-apartments of the larger portion of the population are level with the ground, while throughout the Ava territories the dwelling of every man is elevated? in proportion to his means; and even those of the poorer classes are raised three feet above the ground. Though the country round Ava is well cultivated, there is little of bustle or activity within the town ; and its stillness and tranquillity indicate no great extent of 184

⁸ Medical Topography of Cal-

industry or amount of population. The latter has been estimated at from 25,000 to 30,000.4 Distant from Prome, N.E., 4 Wilson, Bur-221 miles. Lat. 21° 52', long 96° 1'. For an account of the mese territory of which this place is the capital, see BURMAH.

AVANJAH.-A town in the native state of Hyderabad, or EIC Ms. Doc. dominions of the Nizam, distant S.W. from Hyderabad 48 miles. Lat. 16° 42', long. 78° 19'.

AVINASI, in the Butish listrict of Coimbatore, presidency E.I.C. Ms. Doc. of Madras, a town on the route from Coimbatore to Salem, 24 miles N.E. of the form Lat. 11° 11', long. 77° 19'.

AVUDERCOVIL, in the British district of Tanjore, presi- EIC. Ms. Doc. dency of Madras, a total 50 miles S. of Tanjers, and 50 miles N of Ramned. Lat. 10 54, 1 ng. 79° 5'.

AWEIN, in the British district of Amheres one of the BIC. Ma. Doc. Tenasserim provinces, a town nine miles N.W. of the town of Ye and 63 miles S.E. of Amberst. Lat. 15° 2%, long. 98°.

AWUN .-- A town in the L ipoot state of Jerpoor, distant EIC Ms. Doc. S from Jeypoor 80 miles. 7. 25° 48', long. 75° 47'.

AYAGUDY, in the British district of Coimbatore, presi- EIC. Ms. Doc. dency of Madras, a town 29 miles N.W. from Dindigul, and 20 miles S. of Darapooram. Lat 10° 28', long. 77 38'.

AYAH,¹ in the British district of Futtehpore, lieutenant- 'ELC, Ma. Doc. governorship of the North-West Provinces, a town which with that of Sah gives name to the pergunnah of Ayah Sah. It is miscalled Teah Ly Rennell," and is situate nine miles S.W. * Map of Doals of the town of Futtehpore. Lat. 25° 51', long 80° 42'.

AYEWALRA .-- A town in the native state of Berar, or BIC. Ms. Doc. terntor, of the rajah of Nagpore, distant N. from Nagpore 96 mil & Lat 22° 33', long. 79° 20'.

ATNOR.-A town in the native state of Mysore, distant E LU. Ms. Doc. N W. from Seringapatam 139 miles. Lat. 14°, long. 75° 31'.

ATEW 1, in the British district of Furruckabad, lieutenant- E.I.C. Ms. Doc. governor-up of the North-West Provinces, a town 33 miles SW fror Futty furt, 28 miles N.E. of Etawah. Lat. 26° 54', long 79° Soy.

AZEEMABAD, A Sichind, a town on the route from 'EIC Trigon. Kurnal to Lodiana, and nine miles N.W of the former place. Surv Its site is alightly elevated above the neighbouring plain, which of Routes, 172. is under water in the rainy season ² The town is surrounded ³ Lloyd, Journ to by a high brick wall, pierced with loopholes for musketry, and Himalaya, 1.55. 185

mese War, App.

³ Barr, March from Delhi to Peshawur, 19.

having bastions surmounted with towers.³ Water is at all times obtainable from a large tank, rendered accessible by a flight of brick-built stairs. At the north of the town is a large caravansera, inclosed with a lofty embattled wall, having a handsome tower at each corner, and surrounded by a deep ditch capable of being filled with water. Azeemabad is often in the maps mentioned with the anas of Trowlee Distant "Garden, Routes. N.W from Calcutta 1,098 miles." Lat 19 18', long 77°.

> AZEEZPOUR .- A village in Side, i e on the route from Subzulcote to Shikarpoor, and 18 miles a 1 the south of west of It is situate on the east boah of the Indus. the latter place. over which is a forry called Azer oor Pat. By treaty of Novembor, 1842, it was coded, well or with the buildete and several other towns, to Mahoa d Bhawd a find in the following L bruary it was transferred a conjugly.² Lat 27° 52', long 69° 2'.

¹ Atkinson, Exp. to Afghan, 95

² Cor. on Sinde. 539.

¹ Garden, Tables of Routes, 236.

FLC Ms. Doc.

² Parl, Return, 1851.

AZGURPOOL, in the British district of Bolu id-hubur lieutenant-governorship of the North-West Promote a villag on the route from Meerut to Muttra, and 54 11-1-1 N.E. (The road in this part of the route is good, th the latter. country open and partially cultivated. Lat. 25° 12', 1 / 77° 55'. AZIMGHUR.1-A Bri sh district subject to the he uterantgovernorship of the North-West Provinces, and named from its · principal place. It is bounded on the north-west by the territory of Oude; on the north by the British district of Guruckpore; on the north-east by Sarun; on the south-ast by the British district of Glazeepore, and on the south-west, by the British district of Jounpore. It lies between lat 23° 30'-26° 24', long. 82° 45'-\$4° 12', and Las an ares2 of 2,520 squar miles. It is a low and remarkably he el country, having a ver gentle declivity (probably in the average not exceeding an inche per mile), from north-xest to south-east, as indicated by th course of the streams which flow in that direction. The pricipal rivers are the Gogra, forming the north-eastern, boundar on the side of Goruckpore, for seventy-four miles; the To (north-eastern), holding a course nearly parallel to the last, a an average sixteen miles to the south-west, and almost bisecti the district, into which it passes from Oude on the north-we traverses it for a hundred miles, and then falls into the Surj This last-mentioned river, termed the Chota or Lesser Sur 1.46

AZIMGHUR.

in contradistinction to the Gogra or greater, flows through the district from north-west to south-east, intermediately in regard to the Gogra and Tons, receiving the latter, as already stated, on the right aide. The Gogra is navigable throughout its whole course ; the Tons downwards from the town of Azimghurh, 8 * Butter, Topoalong its sumuous course of nearly forty miles, until its confluence with the Surjoo. The Kunwar, 4 the Nungar, the Udunti, 4 Map of Revenue and some streams of less importance, flow from north-west to Allahabad, 1840. south-east, i the southern part of the district There are numerous thils or shallow lakes, replenished by the tarodical rains, and gradually diminishing both in depth and extent through the drier part of the year. The principal are Tai Sulman, Tal Rutchy, and the jul of Ghosi.

Inc soil is in general fertile, producing crops both abundant and, excellent, sugar, opium, and indigo of fine quality are among them. The attention of the cultivator being mainly directed to these crops, the population is partly surplied with grain from the neighbouring districts of Goruckpore and Behar, mincipally by means of the navigation of the Gogra. There are some few tracts irreclaimably barren, in consequence of the soil being unpregnated with soda, nitre, and other saline admixtures. Under the existing settlement of the North-West Provinces, the lands of the several pergunnahs in this district are not to be held liable to any increased demand on the part of the government until the expiration of the present leases, which will take place on the 1st July, 1867 .

The manufactures of the district are considerable, and were 1846. more so, until their prosperity was impaired by the competition . the cheaper fabrics of Britain. The number of looms has been calculated at 13,682,6 of which 10,560 are for the Bengal and Agra manufacture of cotton, the remainder for silk. Scarcely any cotton is produced within the district; consequently the extent and prosperity of the manufacture here is the more remarkable According to tradition, it was owing to the fostering care of one of the beguns of the reigning family of Delhi, about the reign of Shah Jehan. The cotton used is for the most part imported from the districts lying to the right of the Ganges and Junna. The weavers are all Mussulmans, and are said, though a weak and sickly-looking people, to be highly excitable, and disposed to turbulence, generally armed, for

Survey Office,

⁵ Act of the Govt of India, No. 8 of

Guide, 1841, vol. ii. part i 362,

AZIMGHUR.

the most part of the Soonnee persuasion, and ever ready to encounter the Shiahs, or Mussulmans of the rival sect, and, indeed, religionists of all tenets differing from their own.

The population⁷ is returned at 1,813,950; of which number 915,431 are represented as Hindoos, and agricultural; 241,602 Hindoos non-agricultural; Mahomedans and others, agricultural, 70,646, non-agricultural, 86,271. The collector, in transmitting these results of the census, or rather estimate, added a warning⁶ against attributing to them perfect accuracy, or any value beyond that of approximating to the truth. Populous towns are unknown. There is uone within the district containing more than 19,000 inhabitants - "The mass of the proprietors are stated to be Rypoots, but, like the rest of the people, very illuterate. The Burs," a very low class, generally employed in tending swine, and a milar occupations, are reputed to be the descendants of the aborigines; but it is certain that they retain nothing of proprietary rights, and are in a most depressed condition.

The principal routes through the district are-1. From north to south, from Goruckpore¹ to Ghamepore. 2. From north-cas: to south-west, from Goruckpore² to Azimghur, and continued thence to Jounpore can't we but. 8. From⁸ south-east to northwest, from Ghazeepore to Azimghur, thence, in the same direction, to Faizabad, and from that place to Secrora. 4. From 4 south-east to north-west, from Ghazeepore to Lucknow.

That the primitive inhabitants were not in the lowest singe of barbarism, is proved by the remains of their tage mud forts, which are to be seen in many parts of the district. espacially near Undraganow and the town of Azingbur. The country, however, was early subdued by the Rajpoote ; an inscription at Deogano proves that in the middle of the twelfth century it was subject to the sovereign of Canouj, and on the subversion of that kingdom by the defeat* and slaughter, in 1194, of Jaya Chandra, by Mohammed of Ghor, became part of the Patan kingdom of Delhi, with which, in 7528, it was by the conqueror Baber transferred⁶ to the Timurian or Mogul dynasty founded by him in Hindostan. On the diametuberment of the empire consequent on the invasion of Hindustan, in 1760, by Ahmed Shah Dooranee, the tract comprised within the present district of Azimghur was, with Oude and some 199

7 Memoir on Statistics of North-West Provinces, 169.

⁹ Bengal and Agra Guide, ut supra, 865

¹ Garden, Tables of Routes, 178 2 Id. 56. 57. 8 Id. 56.

4 Id. 59, 294.

Bird, in Preface to Hist. of Gujarat, 82 Ferishta, i. 192,

6 Baber, Memoirs, 881, 409.

⁸ Ib. 142.

AZI-AZU.

other possessions, appropriated7 by Shooja-ud-dowlah, the 7 Repuell, Mem. nawaub vizier of Oude. By the treaty of the 10th November, of Map of Hindu-1801, it, with other districts, was ceded in commutation of Elphinstone, Hist. subsidy, by the nawaub vizier Saadut Ali, to the East-India 652. Company.

AZIMGHUR.1*-The principal place of the district of the I BI.C. Ms Doc. same name, a town situate on the river Tons (north-eastern), here traversed² by a bridge of boats, and navigable⁸ downwards ² Gerden, Tables to its confluence with the Surjoo. Azimghur was founded of Routes, 56. about 162'), by Azım Khan, a powerful zemındar, inhe sting graphy of Oudh, an extensive truct of country conferred⁴ on one of his ancestors ⁴ Bengal and by the imperial court of D. dhi. Little respecting the town is Agra Guide, 1841, vol ii part i. 366. stated by any European except Hamilton, who mentions ' that & Gazetteer, i. 97. "a considerable quantity of cotton goods are manufactured and exported from this place and its vicinity." In the distribution of the Bengal army,⁶ Azimghur is included within the ⁶ Army List, 1851. Benares division, and is the station of a detachment of infantry. The site of the old cantonment proving inconvenient, a more , Bengal Mil. eligible locality was selected to 1849.7

Distant from Calcuita, N.V., via Ghazeepore, 448 miles, ⁸ Garden, Routes. from Benarce, N., by Jounpore, 81; from Allahabad, N.E., 109; from Lucanow, S E., 171. Lat. 26°, long. 83° 14'.

AZOEZPOOR, 1 in the British district of Muttra, lieutenant- 'E.I.C. Ms. Doc. governorship of the North-West Provinces, a village on two route from the cantonment of Muttra to Delhi, and 27 miles N.W. Barden, Tables of the former. The road in this part of the route is good. Lat. 27° 46', long. 77° 31'.

AZUMPOOR .-- A town in the British district of Bijnour, EIC. Ms. Doc. heatenant-governorship of the North-West Provinces, distant N.W. from Calcutte. 990 miles ; E. from Meerut 28 miles. Lat. 29°, long. 78° 14'.

* Azun's fort , from Asun, the name of the founder, and Gurb, "fort."

stan exvi. of India, il. 627, Forster, Travels, 1 165.

Disp 80 May, 1849

of Routes, 148.

Β. BABOOBUND, in the British district of Sumbulpoor, on

the south-west frontier of Bengal, a town on the route from Sumbulpoor to Nagpoor, 11 miles W. of the former. Lat.

BABRA .-- A town in the province of Guzerat, or territory

of the Guicowar, distant S, W from Deesa 70 miles. Lat.

E I.C. Ms. Doc.

EIC Ms. Doc.

21° 22', long. 83° 52'.

71º 33'. '

I E.I C. Ms Dac,

² Transacts Lit. Soc Bombay, i 262 - Mac murdo, Remarks on Kattiwar

23° 50', long. 71° 6'. BABRIAWAR,¹ in the pennsula of Kattywar, province of Guzerat, a district named from the Babria² tribe of Coolies, who formerly possessed the adjacent districts of Kattywar and Gohilwar, but have latterly been driven by the invading Kattis into this comparatively small tract. It is bounded on the north-west and north by the district of Kattywar; on the east by that of Gohilwar; on the south-east and south by the Arabian Sea; and on the south-west and west by the district of It lies between lat. 20° 47'-21° 10', long. 71° 3'-Sorath.

There is no statement of the area that can be relied on as authentic, but 432 square hilles may be considered as a probable approximation. The seacoast, commencing at Runnour, in lat. 20° 47', long. 71° 11', extends in a direction nearly rortheast for about twenty-eight miles, to the estuary of the small river Julani, in lat. 20° 56', long FI? 32'. For about thirteen miles north-east of Rajapour, as far as Jaafarabad, in lat. 20° 52', long. 71° 23', the coast is bold;³ large sh ps can sail within a mile of the shore, and the estuary of the small r.ver Ranuy, on which it is situate, affords commodious shelter for *a moderate number of ships, as, though shoal, they may lie in safety on a soft bottom of mud. Sirbet island, seven miles heast of Jaafarabad, is divided from the mainland by a narrow .channel, generally shoal, and at its eastern and western extremitics, affording anchorage, where large ships may lie in safety during most states of the wind. The rest of the coast to the north-east, as far as the mouth of the Julani, is beset with de-, tached rocks, half a mile, or three quarters of a mile, from the shore. The northern part of the district is rather elevated, rising into the wild and ill-explored mountainous tract called the 190

⁴ Horsburgh, East-Indua Directory, 1. 478.

Gir⁴ (which, however, is beyond Babriawar), from whence 'Jacob, Report on Kattıwar, stream southward numerous small rivers or torrepts, falling 9, 10. into the Arabian Sea. Of those, the principal are the Malun, falling into the sea at Rajapour, at the south-western extremity, the Julani at the north-eastern, the Dhatwani'a few _ miles to the south-west of this last, and the Ranuy at Jaafara-Captain Jacob observes 5-" There is no portion of the 5 Ut supra, 16. bad pennsula that has been more misrepresented than Babriawar, by every writer on it from Colonel Walker down to Mr. Elphinstone, who, copying these several authorities, says, 'Nearly in the south is a fully distr & called Babriawar, which is covered with woods; whereas the . are few trees, and still fewer hills, in this district." 'Besides the aboriginal Babrias, there are numerous Kattis, some Ahirs, and other Rajpoot tribes, besides Sulis, who here, as in Africa, seem to brave⁶ the pestilential ⁶ Jacob, 10 effects of the climate, and one of whom, styled the Zunjera Sidi, holds Jaafarabad, the principal seaport. It contains thirty-three tallooks or sub Evisions, seventy-one towns and villages, and a population estimated at 18,468, paying annually to the Guicowar a tribute of 10,677 rupees; besides which sum, the nawaub of Joonagurh, in consequence of a claim made by hun over the district, extorts considerable sums as a sort of bluck-mail. Jasfarabad, the only collection of dwellings which can with propriety be denominated a town, is described in its place in the alphabetical arrangement.

BABELIGUTE, in the British district of L'iderabad, pro- BIC. Ms. Doc. vince of Sinde, a town on the left bank of the main branch of the rive Indus, 30 miles S. of Tatta. Lat. 24° 20', long 67° 5.ji

BACHMEYEE,1 the British district of Mynpooree, lieu- 1 E.I C. Ms. Doc, tenant-governorship of the North-West Provinces, a village on the route from the c atenment of Allygurh to that of Mynpooree, and forty-nine miles south-east of the former.² The ² Garden. Tablea road in this part of the route is bad, the country level, and partly covered with jungle, partly cultivated. Lat. 27° 42', long. 78° 50'.

BACHOONDA - A town in the Rajpoot state of Joudpore, "E.I.C. Ms. Doc. distant S. from Joudpore 55 miles. Lat 25° 31', long. 73° 10'.

BACKERGUNGE1 (including Deccan Shabazpore).-A 1 EIC. Ms. Doc. British district named from the town formerly the locality

of Routes, 46.

BACKERGUNGE.

of its civil establishment, and within the limits of the presidency of Bengal. It is bounded on the north by the British districts Deccan, Jelalpoor, and Dacca; on the northeast and east by the British district of Bulloa, from which it is separated by the Meghna; on the south by the Bay of Bengal; on the south-west by the Sunderbunds; and on the west by the British district of Jessore. It lies between lat. 22° 2'-23° 13', long. 89° 49'-91°, and has an area, according to official return," of 3,794 square miles. It is throughout a level alluvial country, watered by the two great ifyers the Ganges and the. Meghna, or Lower Brahmapootra and by many streams or watercourses, offsets from those main rivers. The Meghna touches on the district at Raneegong, on its north-east angle, and flows in a south-easterly direction for thirty miles to Muddoopore, where it parts into two great branches, that flowing to the left, or in a direction south-east, being called the Hattia; the other to the right, holding a southerly direction, intaining the name of Meghna. Within these are several islands, two of which, Deccan Shabazpore and Hattia, are of considerable The Meghna, or right branch, after flowing south for size. fifteen nules, is joined on the right side by the Podda from the north-west, and which is considered the main stream of the Ganges. The united stream then flowing south for twentyfive miles, falls into the Bay of Bengal. The Meghna, during the last sixty makes before its junction with the Ganges, is one of the finest rivers in the world. It "is regularly from four to five miles wide,⁸ and, but for its freshness, might pass for an arm of the sea." The Ganges, flowing from the north-west, crosses the northern boundary of this district at Govindpore,, and holds a course of fifty miles south-west to its junction with the Meghna. The Balissur river, called in the upper part of its course the Barashee, a considerable offset of the Ganges, first touches on Backergunge at its north-west corner, at Gopalganj, and flowing south for thirty-five miles, forms the boundary between the British district of Jessore and this district, into which it then passes, and through which it continues to flow southward for thirty-five miles; after which it forms for five miles the boundary between Backergunge and the Soonderbunds, when it crosses into the latter, and finally falls into the Bay of Bengal by a large and deep estuary,

² Parl. Return. 15 April, 1851.

³ Rennell, Mem. of Map of Hindoostan, 857.

BACKERGUNGE.

capable of receiving merchant-ships of considerable burthen.4 4 Horsburgh, There are a great many other considerable watercourses con- tory, i. 640. necting the Ganges and Meghna, or offsets from them; and at the north-western extremity of the district is an extensive swamp, or shallow lake, called by the British the Great Jhil, which during inundations widely overspreads the land; yet the country is represented to be in a considerable degree exempt from the evils usually resulting from profuse moisture, as the drawage is good, in co....equence of the great number of The climate is also regarded as generally watercourses. healthy, being cooled by the numerous streams, so that the thermometer has not been known to rise above 88° in the shade.⁵ To guard against the widely-extending inundations, ⁵ Bengal and Agra the houses of the natives are built on mounds, raised by excavating the ground for materials; and the depressions thus made serve as tanks, which in some parts of the district are very numerous and useful, as the water of the rivers is brackish. The soil is in general a rich alluvial mud, deposited by the streams, which often produce very violent effects, sweeping away land p. some places and depositing it in others, where it is soon cultivated, and yields rich and abundant crops of rice.

The jungles abound in wild beasts, including the rhinoceros, 6 \$ 14. 295. wild buffalo, tiger, leopard, wild swine, deer of various kinds, monkeys, and birds in vast variety and numbers. The water teems with fine fish; but the capture is not unattended with danger, from the number and voracity of the alligators. The domestic kine are of a small and poor breed, and buffaloes are in consequence generally used for burthen, draught, and agriculture.

Besides rice, the principal crops are sugar-cane, cotton, wheat, pulse, mustard-seed, other oil-seeds, peas, and other pulse. Of fruits, there are the coccoa-nut, betel-nut, mango, jak (Artocarpus integrifolia), guava, plantains of various kinds, pine-apple, and lime. Considerable quantities of turmeric and ginger are also produced. It is altogether a very fertile tract even in its present state of imperfect cultivation, yielding much more than is requisits for the support of its inhabitants; so that large quantities of rice are exported to Calcutta, whither also great numbers of cocca-nuts are sent. The betel is

East-India Direc-

Guide, 1841, vol. 1. part i. 292.

BAC-BAD.

exported principally to the eastward...⁴ On the seacoast a considerable quantity of culinary salt is obtained by boiling down the sca-water.

⁷ Parl Return, 15 April, 1851.

⁸ Bengal and Agra Guide, 1841, vol ii. part i. 208. The population, according to official statement,⁷ is 733,800, an amount which, compared with the area, shows a relative density of 193 to the square mile. The Mussulmans and Brahmmets are considered to be in equal numbers⁸ There are also a few Mughs,' or people of eastern lineage, from Arracan and Ava, and a small number of native Christians, descendants from persons of half-blood between Portuguese and Hindoos. These Christians are of the Romiah persuasion, and have a church at Seebpore There are also some converts recently made by Baptist missionaries

Burrisol, the locality of the civil establishment, Backergunge, and Nulcherra, are noticed under their respective names in the alphabetical arrangement.

There are no regular roads in the district, the ample inland mavigation in every direction precluding their necessary.

E.I.C. Ms. Doc.

BACKERGUNGE, * a town in the British district of the same name, presidency of Bengal, is situate on the offset from the Ganges called Backgrounge Creek. It was the seat of the civil establishment of the district providely to its removal to Burrisol, the present locality. Distance from Burrisol, S., 12 miles; Calcutta, E., 125. Lat. 22° 33', long. 90° 22'.

BACOTEE, or BUKOTHE,1 in the British district of

Cawnpore, lieutenant-govern rship of the North-West Pro-

B.I.C. Ms. Doc.

² Garden, Tables of Routes, 120.

⁸ Tennant, Indian Recreations, 11. 861.

E.I.C. Ms Doc.

vinces, a village on the routs' from the cantonment of Futtehghur to that of Cawpore, and 86 miles² N.W. of the latter. The road in this part of the route is heavy; the country level, fertile, and highly cullivated.³ Lat. 26° 53', long 80° 6'. BADAMEE, in the British district of Belgaum, presidency of Bombay, a town and hill fort on the route from Kuladgee to Bellary. The fort was taken by storm in 1818, by a detach-

EIC. Ms. Doc.

¹ Index to Mem. on Map of Hiadostan. BADANPOOR .- A town of Central India, in the native

ment under Sir Thomas Munro. Distant 22 miles S.E. of

Kuladgee. Lat. 15° 55', long. 75° 45'.

* Backergunge of Rennell."

state of Meyhar, distant S.W. from Rewah 40 miles. Lat. 24° 9', long. 80° 54.

BADAPULLY .- A town in the native state of Hyderabad, B.I.C. Ma. Doc. or the dominions of the Nizam, distant S.W. from Hyderabad 49 miles. Lat. 16° 45', long. 78° 11'.

BADARKA, in the district of Bainswara, territory of Oude. I BIC, Ma Doc. a town situate four miles east of the left bank of the Ganges, distant five miles E. of Cawnpore, 42 S.W. of Lucknow. Butter² estimates the population at 8,000, of whom only fifty ² Topography of are Mussulmans. Lat. 26° 28', long. 80° 30'.

BADERHAT, in the British district of Moorshedabad, E.I.C. Ma, Doc. presidency of Bengal, a town 11 miles W. from Moorshedabad, 52 miles S. of Esymahal. Lat 24° 16', long. 87° 59'.

BADHEE, or BUDDLEA, in the Pinjor Dhoon, a village fic Ms Doe. ou the Baladh, a small stream tributary to the Sursa. It is Morerot, Pan. situate on an excellent military road leading from Pinjor to Bosh. L 36. Lloyd, Joarn. to Malewn and Belaspoor. Lat. 30% 55', long., 76° 53'.

BUDINOO, in the Rajpoot state of Bikaneer, a village on Boilean, Rayware, the mute i.e. Rutungurn to the town of Bikaneer, and 30 miles E of the latter It contains 200 houses, supplied with tolerably good water from a well 271 feet deep. The road in this part of the route is rather good, though lying among sandhills. Lat 27° 54', long 73° 51'.

BADLEE in the jaghire of Jujhur, lieutenant-governorship E.LC. Ms. Doc. of the North-West Provinces, a village on the north-eastern frontier, towards the British district of Delhi. Lat. 28° 33', long 76° 51'.

BADOWAS -See BHARAWAS.

BADRAJ, a summit of the mountain- bounding the EIC Ms Don. Dehra Dun on the north, rises over the left bank of the As Res. nv. Jumna, a short distance above its confluence with the Tons. and Herbert, It was a station in the trigonometrical survey of the Himalaya. Himahaya. Elevation above the sea 7,510 feet. Lat. 30° 2%, long. 78° 1'.

BADRAJ DEVI, in the British district of Jaunsar, a balt- As Res. nv. 581 ing-place on the ascent to the fort of Bairat, in the mountains Herbert, Trigon. between the rivers Jumna and Tons. It was a station in the Serv. of Himatrigonometrical survey of the Himalsva. Elevation above the sea 6,043 feet Lat. 30° 83', long. 77° 56'.

BADRAJ MASRAS, in Gurwhal, a summit on a rami- EIC Me Doc. fication from the great Manin Peak between the Jumna and supra.

0 2,

Oudb. 116.

Hemalaya, i. 196. 193.

- Hodgson Trigon. Surv. of

laya.

BADRINATH.

Bhageerettee. It was a station in the trigonometrical survey of the Himalaya. Elevation above the sea 7,344 feet. Lat. 30° 32', long 78° 7'.

EIC Ms. Doc. EI.C. Trig. Surv.

BADRINATH,¹* in the British district of Gurwhal, under the lieutenant-governorship of the North-West Provinces, a town on the route from Serinagar to the Mana Pass, 25 miles south of the latter, and 55 north-east of the former. It is situate on the right bank of the Bishongunga, or Vishnugunga, a feeder of the Aluknunda, in the middle of a valley about four miles long and one broad; and is equidistant from two lofty mountains, one rising to the cast, the other to the west. The bank on which it stand- is stoping; that opprivite is bolder, its brow being on a level 2 with ti 2 top of the temple of Badrinath, situate in the highest part of the town, and rising between forty and fifty feet from the ground. The tailding is of conical form, with a small cupola, covered with plates of copper, and surmounted by a golden hall and spire The original establishment is reported to be of kery great antiquity; the present temple has, however, a modern supearance, several former ones having been overvineland by avalanches, and an earthquake having shaken the present erection so seriously as to render ne essary an almost entire restoration. A short distance below the leaple is the Tapta Kard, a tank about thirty feet square, covered with a roof of planks, supported on wooden posts. It is supplied from a thermal spring, by means of a subterraneous communication, terminated by a spout in the form of a dragon's head. A truck smoke or steam, of a strong sulphureous smell, is sent forth by the water, which is so hot as to be scarcely endurable to the feel until the temperature is reduced by the admixture of cold water from another spring. In this manner a bath is formed, in which the sexes bathe induscriminate'r. The ablution, accompanied by due adoration of the idol, and liberal fees to the attendant Brahmins, is considered so efficacious in cleansing from past

As. Res. xvi 209

 Statistical
 Sketch of
 Kumaon.
 Ib. 105.
 Wilson, Sancrit
 Dictionary, 613, 669.

* "The Lord Badri." Badri, according to Traill,¹ is the name of the beri or jujube in Sanscrit; but it does not appear how the name of that tree became identified with the designation of the idol Traill elsewhere states² that the shrine of Badrinath is dedicated to an incarnation of Vishnu. In this, however, he appears to have been mistaken. Badra is a name³ of Siva, and Nath is Lord. Badrinath, therefore, means Lord Siva.

⁹ As Res zi. 581 ---Raper, Surv. of the Ganges.

BADRINATH.

offences, that from forty-five to fifty thousand pilgrims' visit the " Ut supra, 540. shrine every twelfth year, when the Kumbh Mela is celebrated. They assemble at Hurdwar, and as soon as the fair there is closed, tow..rds the middle of April, proceed on their round of pilgrimage in the mountains, by Devaprayag, Rudraprayag, Kedarnath, Badrmath, and home by Nanaprayag and Karnprayag. In ordinary years the number of pilgrims is considerably less. Much attention is ostensibly paid to the comforts and enjoyments of the doty, who is daily provided with a dinner, which is placed be ore the idol, and the doors of the sanctuary then closed, to leave him uninterrupted during his meal and subsequent repose " The doors are opened after sunset, and at a late hour, his bec being prepared, he is again inclosed, and left in solit. le The vessels in which he is served are of golu4 and silver, and a large establishment of servants is 4 Report, ut kept up. The truple is closed in November, and the treasure supra, 539. and valuable vitensuls buried in a vault beneath; and every human being connected with the establishment then proceeds to Josunatis of some other more genial wintering-place, Badmuch and its vicinity being at that season covered with deep snow Some mountaineers once took advantage of a sudden thaw, and making their way to the treasury, plundered it of 900 pounds yeight of gold and silver. They were, however, discovered and put to death. In former times the rajahs of Gurwhal frequently use le free with the treasure, borrowing sums, and making over villages as security, which were never subsequently redeemed. From this and other sources, the institution obtained possession of 226 villages in Gurwhal and Kumson, which, however, according to Traill, yield collectively " Ut supra, 160, an annual income of only 2001.; and as the annual expenditure sometimes exceeds the income derived from the offerings of votaries and the rents of the assigned lands, the deficiency is supplied by loan, to be repaid in years when the offerings of the pilgruns prove unusually large. The priests (Brahmins from the Deccan) are unlier the control of one of their own caste, called Rawul. As there are no women of their caste here, they live in a state of perfect celibacy, but are in truth a very profligate set; notwithstanding which, it is believed that

* This care for the wants of the idol will bring to the mind of the reader the story of Bel and the Dragon in the Apecrypha.

through their mediation the deity holds forth an unqualified remission from transmigration.

West of the temple about twelve niles is a group of six summits, called the Badrinath Peaks, having the elevations respectively of 23,441, 23,236, 22,934, 22,754, 22,556, and 21,895; and six miles to the south-west is a priorit having an elevation of 21,385 feet above the sea.

About two miles above Badrinath, the Vishnugunga is joined by the Saraswati, a river flowing from the north; and upwards, along the course of this latter stream, proceeds a trading-track, which passes by Deo Tal Ghaut into Tibet. The ghaut or pass is open towards the latter end of July, when the snow has for the most part melted. The trade is in the hands of the inhabitants of Manah, a small town at the exciluence of the rivers. They set off in parties of 100 or 150, with grain and various merchandise, laden upon sheep and goats, and bring in return salt, saffror, borax, dried grapes, becase, blankets, porcelain, dogs, gold-dust, the tails of yaks, and there animals themselves, a bovine species (Bos grannens). Chard raths for these have been made by this traffic, apprently so insignificant, and one of the traders formerly came form at with 20,0002, to assist the rajah of Gurwhal in resisting en invasion of the Goorkhas.

Elevation of the temple above the sea 10,291 feet. Lat. 80° 44', long. 79° 32'.

BADROOAH —A town in the province of Guzerat, or dominions of the Guicowar, distant N. from Baroda 19 miles. Lat. 22° 30', long. 73° 10'.

BADSHAHNAGUB, in the Brit.sh *d* strict of Shahjehanpoor, lieutenant-governorship of the North-West Provinces, **a** town on the route from Futtygurh to Shahjehanpoor, seven miles S of the latter. Lat. 27° 45′, long 80°.

BADSHAPOOR, 1° in the Buille's district of Jounpoor, the principal place of the pergunal of the same name, a town on the route from Allahabad to Jounpeter, 30° miles N E. of the former, 36 S.W. of the latter. It has a large bazaar and water, and supplies are abundant and good. The road in this part of the route is heavy and bad; the country level, and but partially cultivated. Lat. 25° 40', long. 82° 10'.

E.I C. Ms. Doc.

E.I C. Ms. Doc.

E.I.C. Ms. Doc.

1 E.I.C. Ms. Doc.

⁹ Garden, Tables

of Routes, 33.

BADUL WALA, in the British district of Hurriana, licute-* Kingstown; from Badshah, "king," and Par, "town."

way none bacanan, and, and I ar, town.

nant-governorship of the North-West Provinces, a village near the southern frontier, towards Shekhawati. Lat. 28° 49', long. 75° 54'

BAGAPAR. In the British district of Goruckpoor, lieute- BIC. Ms. Doc. nant-gove not bi of the North-West Provinces, a town 32 miles N. c. C. ackpoor Lat. 27° 9', long 83° 35'.

BAGEHWAREE, in the British district of Sholapoor, pre- BIC Ms. Boc. sidency of Bombay, a town on the route from Beejapoor to Moodgul, 26 miles S.E. of the former. Lat. 16° 33', long. 76° 8'.

EAGESUR, in the British district of Kumaon, lieutenant. I BIC Ms. Doc. gove a ship of the North-We + Provinces, a small town at EIC. Tregon. the conducate of the rivers Surjoo and Gaomati. It has a As Res. xvi. 149 be was containing forty-two shops, all belonging to merchants sketch of purviewily residing in the town of Almora, and frequenting this place for two months only in the year during the briskness' of the trude with Jurtary. There are two considerable fairs in the year for the purposes of that trade, which has laiterly been greatly a, the pharease. According to native tradition, the mhabitants of this place and its vicinity are the descendants of Mogula, loft in Kumaon by Tamerlane's orders; and numerous tombs,2 substantially formed of large flet tiles, are, according to *As Res xvii 19-Traill, the memorials of that race. The elevation* is some- Report on Bohila Distance N.E. Mehals. thing more than 3,000 feet above the sea of Almora 17 miles; N.W. from Calcutta, by Almora, 911 miles Lat 20° 50', long 79° 49'.

BAGHAT, or BUC 'AT,' a district among the Cis-' BIC Ms. Doc. Sutlej hill states, i- bounded on the north by a detached por- BIG. Tigon Sur. tion of Patceala anti by Burrowlee; on the east by Keyonthul; Humaisra, 62. on the south-east and south by outlying possessions of Pateeala; and on the west by Beja, Kothar, and Subatoo. It is about nine miles long in a direction from south-east to north-west, and six in breadth; its area being about thirty square miles. Its centre is in lat. 30° 55', long. 77° 7'. On the expulsion, of the Goorkhas, in 1815, the British government sold six perguinnahs of the ten which it comprised, to the rajah of Pateeala,

Map, 8,545 feet.

Traill, Statistical Kumaon.

Traill, Statistical

^{*} Byznath, ten miles higher up on the river Surjoo, has an elevation of 1 Webb's Table of 8,619' feet, so that if the fall be assumed at fifty feet per mile, which & Haights, in Brand's probably above the truth, Bagesur has an elevation as stated in the Journal, vi 61. text.

BAG.

² De Crus, Political Relations, 112, 849.

⁸ Political Relations, 113,

4 India Pol Disp. 21 Nov. 1849 ۴.

* India Pol. Disp. 19 Nov. 1651

B.I.C. Ms. Doc.

² Survey of Eastern India, il. 861.

1 RIC Ms. Doc. Trans. Roy. As. Soc. 1. 279 ---Franklin, Memoir on Bundleeund.

for 13,0001,² * and conferred the remaining four on the rana, or chief, although from his unfriendly conduct he had little claim to consideration. The population, assuming the average of the neighbouring country (114 to the sur ... mile), would be about 3,420. On the death of the rans without heirs, in 1839, his territory was regarded as having easier ed to the East-India Company, and the raiah of Fateeala offered to purchase it for 15,000l. Between 1839 and 1842, allotments of land were granted to individuals for locations, and a cantonment for an European regiment built on the hills.8 The annual land revenue was estimated at 2851., out of which 1281 was paid to the relatives of the late rana. Doubts, however, were expressed at Lome as to the propriety of the resumption; and the question was referred by the then governor-pourral, Lord Ellenborough, to Sir George Clerk, at that time en we it the court at Labore, on whose report the escheat was set about, and a younger brother of the deceased formally recognized as suc-This prince died in the beginning of the year 1849. cessor. and a claim to the succession was then proferred by a first cousin of the last two chiefs. The claim was not al owed; but a discretional⁴ authority was given to the local government, either to resume the estate, or if more expedient, t. hestow it on the claimant by s n w runnud, under proper conditions. The former alternative was adopted, and Baghat is now a British possession.5

BAGHEL,1 in the British district of Goruckpore, heutenantgovernorship of the N.W. Provinces, ~ small town near the south-eastern frontier, towards British Just 7 t Sarun. According to Buchanan,² it contains 100 h area, an amount which would assign it a population of about 6% persons. Distant S E. from Goruckpore cantonment 45 miles. Lat. 26° 22', long. 83° 57'.

BAGHIN.1-A small river rising in Bundelcund, in the table-land surmounting the range of Panna, and in lat. 24° 45', long. 80° 23'. It takes a course north-c. st for about twenty miles, and falls over the brow of the ridge in a cascade, the * Voyages, 111 400. elevation of which is estimated by Jacquemont² at 100 yards. Running north it enters the British district of Banda, and flows along the western base of Kalleenjur; a few miles beyond

> * In the Bengal and Agra Guide, 1841, part ii. 263, the amount is stated at 18,000!.; but this is perhaps an error of the press.

which it turns N.E., in which direction it continues until its fall into the Jumna on the right side, in lat. 25° 33', long. 81° 5'. Its total length of course is about ninety miles. It is called Bagu , by Harden, who mentions,3 that it is crossed forty "Tables of Routes, miles from its source by the route from Banda to Kalleenjur.

BAGHONDEE, in the Rajpoot state of Joudpore, a village Boileau, Rejwara, on the route from Balmer to the town of Joudpore, and fortynine miles east of the former. It is situate in the fertile low senars . n the north or right bank of the Loni, and near the conductive of the Leek, a torrent flowing from the north. It contains seventy houses, supplied with water from several rudely-formed wells. There is also a large shallow tank, the water of which ceases to be drinkable two or three months after the rainy season, in consequence of becoming saturated with salt, free of the soil. The road in this part of the route is level, but hable to become flooded in the rainy season. Lat. 25° 56', long. 72° 12'.

BAGHPUT, in the British district of Meerut, heutenant- FLIC. Ms. Doc. gu a rship of A gra, presidency of Bengal, a town the principal places of the pergumah of the same name, with a popu-Lation² of 6,494 persons. Lat. 28° 5%, long. 77° 17'.

BAGLUNG CHAUR.-A town: in the native state of E.I.C. Ms Doc. Nepal, distant N.W. from Kaimandoo 137 miles. Lat, 28° 23', long. 83° 15'.

BAGMUTTEE.1 #--- A river rising in Nepal,2 and, according ' E I.C. Ms Doc. to Kirkpatrick, on the northern declivity of the mountain "Kirkpatrick, Embassy to Nepal, Shipuri, in lat 27° 53' 1. 1g. 85° 29, about eighteen miles † direct 155. N.E. from the city of Katmandoo. Taking a winding course, but generally south rest, it preses along the east side of Katmandoo, separating it from the contiguous town of Path, situate on the left or east bank; and in this part of its course it assumes the appearance of a "respectable stream."8 Its 3 Kirkpatrick, 156. meandering course in the mountain-gorges between the source and those towns, is probably double the direct distance. Con-

+ Tieffenthaler, though well acquainted with Nepal, states 1 that the 1 Ut supra, 305. Bagmuttee rises nine days' journay N. of Katmandoo.

\$01

112, 217.

Statistics of Provinces, 55.

Eastern India, ii 9.

^{*} According to Tieffenthaler, ' it is so denominated because the natives 1 Beschreibung von suppose that it issues from a rock in the shape of a tiger's head Accord. Hindustan, 1. 805. ing to Buchanan,² however, "the Vagwati [Bagmuttee] derives its appel- ² Survey of lation from one of the names of the spouse of Vishnu."

tinuing its course generally southerly through the valley of Nepal for about fifteen miles, it passes into the Sub-Himalaya, or first range, about lat. 27° 22', long. 85° 18', across which native report states its course " lies4 throng, an immensely wild and rugged country; that its channel is carked with huge rocks, and overhung by impenetrable woods, and that it falls in two or three points in very considerable cataracts." This ragged portion of its course, though very meandering. is in general south for about thirty-five miles to Khfucot, in let. 27° 2', long. S5° 22', a few miles below which is passes into the Terrai, or jungly plain, at the foot of the moundains, and thence becomes navigable. Continuing its course south for twentyfour miles, in lat. 26° 44', long, 85° 25', it passes from the territory of Nepal into the British distinct Sarun, through which it flows in a south-west direction twenty-five miles, to the confluence of the Sakaruna, m int. 26° 27', long 85° 15', at which point it turns south-east. flows in that direction five miles, and passes into the British district Tirhoot through which it continues to flow south-east for nearly 100 miles, to lat. 25° 41', long. 86° 5', where it touches on British district Mongheer, and continuing to flow south-ea t for forty-five miles, forms for a short distance the boundary between the districts of Mongheer and Tirhoot; when, passing from the latter, it proceeds to its confluence with the Ganges, in lat. 25° 23', long. 86° 34', and about eight miles below Mongheer, but on the opposite side of the river. As total length of course is about 285 miles. In fits course throug the plain it receives numerous streams right and left, and as log them the lesser Gunduck ; whence the united stream ... requently denominated the Gunduck.

⁸ Buchanan, Survey of Eastern India, il 9, E.I.C. Ms. Doc.

BAGNAN, in the British district of Hooghly, presidency of Bengal, a town on the route from Calcutta to Midnapoor, 25 miles W. of the former. Lat. 22° 28', long. 88° 1'.

BAGNEE.—A river of Bhotan, rising to the north of the nain range of the Himalayas, about lat. 25° 5', long. 89° 31', nd flowing in a southerly direction through Bhotan for 150 niles, joins the Guddada in lat. 26° 18', long. 89° 50'; the joint treams finally falling into the Brahmapootra.

BAGNUGGUR .--- See BAKHIRA.

B.I C. Ms. Doc.

BAGNUGOUR, in the British district of Goruckpore,

202

4 Kirkpatrick, 156. · lieutenant-governorship of the North-West Provinces, a town on the route from Goruckpore to Bansee, 21 miles N.W. of the former. Lat. 26° 54', long. 83° 8'.

BAGORE. - A town in the Rajpoot state of Oodeypoor, BIG. M- Pordistant N.E. from Oodeypoor 67 miles. Lat. 25°-20', long. 74° 30'.

BAGROD, 1 in territory of Gwalior, or possessions of 'EIC. Ms. Doc. Scindle's family, a town on the route from Saugor to Asseergurh, 39 miles" S. V. of former, 245 N.E. of latter. It has a bazaar, "Garden, Tables and is provided onth water from wells. Lat. 23° 44', long. 78° 13'.

BAGUL or BHAGUL.1-A small hill state, bounded on the 1 EIC Trigon. north by Sooket, from which it is separated by the Sutlej; on Surv. Mooreroft, Punj. the east by Bhugee and Dhamee, and an outlying portion of Bokh. L 87. Pateeala; on the south-east by Koonear, and on the west by ... Hindoor, Kuhloor, and Mungul. It is about eighteen miles long from north to south, and ten in breadth from east to west; containing probably a hundred square miles.² The central statistics of Its surface has Native States. part is situate about lat. 31° 13', long. 77° 1'. in general considucable elevation, especially in the west, which consists of a mountaineds tract, containing the summit of Babadurgarh, C,233,⁹ and Bara Devi, 7 003 feet above the sea. ³ Trigon. Surv. The diamage of Bhagul is principally to the southward, in which direction several small streads and torrents flow and discharge themselves into the river Gunbur. A stream, called in the trigonometrical furvey the Seer, flows in a north-westerly direction, and discharges itself into the Sutlej.

Bhagul' comprise spelve pergunnahs or districts, and has a ' De Cruz, Pol. population estimatea it 40,000, and an annual revenue com- Relations iii. puted at 5,0007. sterling; out of which a thebute of 3607. is states. paid to the British government. This state was, on the expulsion of the Ghoorkas in 1815, restored by the British to the hereditary rajah, subject to the condition of maintaining 100 beegarroes, * of making roads through the distric; and in case. of war, of joining the British troops with his forces. His armed retainers are about 3,000.

BAGULKOTA, in the British district of Belgaum, presi- EIC. Ms. Doc. dency of Bombay, a town on the route from Belgaum to Moodgui, 50 miles W. of the latter. Lat. 16° 10', long. 75° 46'.

- BAGUR. -A hilly tract comprising the eastern part of ' E.J.C. Ms. Doc.
 - Men employed to level roads, and perform other like work.

of Routes, 308.

Rep.

² Malcolm, Index to Map of Malwa. Mem. on Central India, i. 18, if. 479. Guzerat and the western of Malwa, and containing the small states of Banswara and Doongurpoor, and their numerous petty tributaries. It is a very rough country,² consisting of numerous ranges running N. and S, and covered with thick jungle; yet its goeral elevation is inferior to that of Malwa, though greater than that of Guzerat. The boundaries are probably not very accurately defined; but this wract is laid down in Walker's Map of Western India 5 lying between lat. 23° 10'-24° 10', long. 73° 45'-74° 58'.

Garden, Tables of Routes, 296.

B.I.C. Ms. Doc.

BAGURPOOR, in the British district of Moradabad, lieutenant governorship of the North-West Provinces, a village on the route from the town of Moradabad to Meerut, and 23 miles W. of the former. The road in this part of the route is indifferent; the country open, flat, and partially cultivated. Lat. 28° 54′, long. 78° 29′.

BAH, in the British district of Agra, lieutenant-governorship of the North-Western Provinces, giving ritb Pinnahut name to the pergunnah of Bah Pinnahut. It is situate three or four miles from the right bank of the Jurna, 40 miles S.E. of Agra. Lat. 26° 52′, long. 78° 40′.

BAHA, in the Britisk district of Agrs, Boutenant-governorship of the North-West Provinces, a town 16 miles S.W. of the city of Agra. Lat. 27° 1, long 77° 53'.

BAHADERPOOK, a Guzerat, or territory of the Guicowar, a town on the route from Dhuboi to Mow, six miles N.E. of former, 150 W. of latter Lat. 22° 9', long. 73° 34'.

BAHADERPOOR,¹ in 'the British district of Mirzapoor, lieutenant-governorship of the North-West Provinces, a village on the right bank of the Ganges, 14 miles N.W. of Mirzapoor, or, higher up the stream, $73 J^2 N$. W. of Calcutta by water, or 912 if the Sunderbund passage be taken. Lat. $25^{\circ} 16'_1$ long, $82^{\circ} 22'$.

BAHADERPOOR, in the Rajpoot territory of Alwur, a village on the route from Delhi to the town of Alwur, and 11⁴ miles N.E. of the latter. Supplies may be procured here, and water is plentiful. The road to the north, or towards Delhi, lies through the Kishengurh Pass, and is bad; to the southwest it is rather good. Lat. 27° 40', long. 76° 48'.

BAHADERPOOR. - A town in the province of Guzerat, or

E.LU. Ms. Doc.

E LC Ms. Doc. Trans. of Med. and Phys. Soc. of Bombay Gibson, Sketch of Province of Guzerat. ² E.I C. Ms. Doc.

² Garden, Tables of Routes, 161, 168.

¹ Garden, Tables M Routes, 142.

E.IC Ms. Doc.

territory of the Guicowar, distant S E. from Baroda 20 miles. Lat. 22° 10', long 73° 30'.

BAHADOORGANJ,1* or BAHADOORPOOR, in the 'EIC. Ms. Doc. British district of Ghazeepoor, heutenant-governorship of Agra, a town on the route from Ghazeepoor cantonment to that of Goruckpoor, 26² miles N. of the former, 75 S. of the ² Garden, Tables It is situate on the right bank of the Tons (north- of Routes, 178. latter eastern), called in this part of its course the Surjoo; has a bazaar, and supplies and water are plentiful. The road in this part of the route is rather good. Lat 25° 48', long. 83° 21'.

BAHADOORGANJ, in the British district of Bareilly, RIC. Ms Doc. heutenant-covernorship of the North-West Provinces, a village Routes, 87. on the route from Bareilly to Petoregarh, and 42 miles N E. of The road in this part of the route is rather the former. good; the country open, level, fertile, and well cultivated. Lat 28° 44', long, 79° 5°'.

BAHADOORGUNJE, in the British district of Purneah, EIC Ms. Doc. presidency of Bengal, a town 36 miles N.E. from Purneah, 69 miles NW. of Dinajepore. Lat. 26° 12', long. 87° 51'.

BAHADC JRGURH 1-A jaghire, or feudal possession, 1 EIC. Ms. Doc. under the political superintendence of the liqutenant-governor Statistics of Native of the North-West Provinces. It is bounded on the east and south by the British district of Delhi, and on the north and west by that of Rohi :k, and extends from lat. 28° 37' to 28° 49', and from long. 76°, 54' to 77° 1'. The length of the estate from north to south is fourteen miles, and its breadth from east to west six miles, containing an area of forty-eight square miles, The population, if assumed at the average of the adjacent state of Rohtuk (300 to the square mile), would amount to 14,400.

This jaghire,2 though comprehended in the grant made by 2 De Cruz, Pol. the British government to the nawaub of Jhujur in 1806, was specified in the schedule thereto annexed as the portion con-, ferred upon Mohummud Ismael Khan, the brother of the nawaub. It now constitutes the sole possession of Bahadoor Jung Khan, the present nawaub of Bahadoorgurh; the separate pergunnah of Dadur, which was held by his father on the

* Hero's market; from Bahadur, "a hero," and Ganj, "mart on market."

Garden, Tables of

States.

Rel. 85.

205

condition of military service, being retained by the nawaub of Jhujur, who has agreed to furnish the quota of horse for whose maintenance the fief had been bestowed.

The nawaub of Bahadoorgurh is a Mahometan. His revenue³ amounts to 13,000% per annum, and the military force maintained by him consists of 150 horse and foot.

BAHADOORGURH, on the route from Delhi to Hansi, and 18 miles W. of the former, is a considerable walled town. the capital of the jaghire or feudal territory of the sance name. Water and supplies are abundant, and the road in this part of the route is good. Lat. 28° 40', long 76° 58'.

BAHADOORGURH,1 in the Cis-Sutlej bill state of Ifindoor, a fort on a ridge forming the boundary between that state Elevation above the set 6,2332 feet. Lat. 31° 13'. and Bagul. long. 76° 56'.

BAHADOORPOOR,¹ in the territory of Gwahor, or possessions of Scindia's family, a fortilied village on the routa from Etawah to Gwolfor fort, 67 miles² S.W. of former, 17 N.S. of latter. It is of small extent.8 but its defense are lofty, and one of its flanks overhange the right edge of the Oomrar, a small but rapid torrent, undermining the wall, and likely soon to bring it down. Lat. 26° 16', long 78° 23'.

BAHADOORPOOR, 1, the British district of Budayon, lieutenant-governorship of the North-West Pro moos, " village on the route from Allygnur to Moradabad, and '33 miles S.W. of the latter. The road in this part of the route is bad; the country low, level, and partiall / cultivated. Lat. 28° 29', long. 78° 28'.

BAHAR.-See BEHAB.

BAHAR .-- A town in the native state of Oude, distant S. from Lucknow 41 miles. Lat. 26° 17', long. 80° 52'.

BAHAWULPORE, a state of Western India, is bounded on the north-west for a short distance by Sinde, and for the rest of the long frontier in that direction by the Punjaub; on the east, south-east, and part of the south, by the British district of Bhutteeana and the Rajpoot states of Bickaneer and Jessulmere; and on the south-west angle by Sinde. It is a long narrow tract, of shape approaching to that of an elongated oval, lying between lat. 27° 41'-30° 25', long. 69° 30'-73° 58'. It is 310 miles in length from north-east to south-246

³ Statistics of Native States.

EIC Me Doc. Garden, Tables of Routes, 143

E.I C. Ms. Doc.

2 4s Res siv 337* -Hodgson and Herbert, Trigon. Surv of Himalava. 1 E.I.C. Ms Doc.

² Garden, Tables of Routes, 157. ³ Mundy, Sketches, fi, 58,

Garden, Tables of Routes, 48.

ELC Ma Doc.

BAHAWULPORE.

west; 110 in breadth at the widest part, measured at right angles to the line of its length; and 22,000 square miles in superficial extent; of which, however, only about a sixth part is capable of cultivation, or of supporting any considerable population. This fertile tract, extending along the rivers Ghara and Indus, and having a completely alluvial soil, bears a strong resemblance to Sinde, both in climate and aspect. The remainder, though if many parts exhibiting signs of former cultivation and population, is now, from want of water, irreclainable descri, either of h rd dry clay or of loose shifting Bands. The north-western frontier is formed by a river-line, consisting in its successive parts of the Ghara, the Punjnud, and the Iplus. The Ghara, constituting the most northern portion, is the great stream of the united waters of the Sutlej and Beas, the confluence of which is at some distance above the northern extremity of this frontier. The Ghara flows in a direction from north-east to south-west, a distance of 200 miles, to its confluence with the Chenaub; after which, the united stream is called the Punjnud, which forms the frontier of Bahawulpore until its confluence with the Indus at Mittunkote, a distance of fifty miles. The Indus is then the boundary for fifty miles until it flows southward into Sinde. This perfects a continuous river-line of 300 miles in length, and, allowmg for smuo.k ins. ibout 850.

Bahawulpore is a remarkably level country, there being no considerable eminonee within its limits, as the occasional sandhills, seldom exceeding fifty or sixty feet in height, cannot be" considered exceptions 1 The cultivable part extends along the 1 Journ As. Soc. river-line for a distance of at out ten miles in breadth, from the left or eastern bank In the sandy parts of the desert beyond of Wade's Voyage this strip of fertility, both men and beasts, leaving the beaten path, sink as if in loose snow. Here, too, the sand is raised into ever-changing hills by the force of the winds sweeping over it.2 In those parts of the desert which have a hard level s Eigh Caubut, soil of clay, a few stunded mimosas, acacias, and other strubs are produced, together with rue, various bitter and aromatic plants, and occasionally tufts of grass. The mirage or sirraub, that strange illusive vision of lakes or sheets of water, mocking the sufferings of the wretched traveller over the more parched and scorched portions of desert lands, is here of frequent occur-

1837, p 198-Mackeson, Journ. down the Sutlay

Introd 0.

BAHAWULPORE.

rence, and the deceptive effect is rendered complete by the reflection of men and animals passing along the plain, as if from the surface of an unrippled pool. Illusive appearances of battlements and turrets have also been witnessed. Much of the soil of the desert appears to be alluvial: there are numerous traces of streams having formerly passed over it," and still, where irrigation is at all practicable, fertility in the clayey tracts follows; but the rains are scanty, the wells few, and generally 100 feet deep. or more.

The transition from the desert to the cultivated trant is very abrupt and striking.4 In the course of half a mile, or less, the country changes from a howling wilderness to a scene where thick and verdant groves, green fields, and luxuriant raps delight the eye, and offer suppli - for all the wards of man. In this fine tract, if water cannot be de tributed by means of canals, it is found everywhere at a little depth, and raised in abundant quantities by the Persian wheel. But by far the greater part of the water required for irrigation is obtained from the river, and conducted to the crops by innumerable artificial channels. In the season of inundation, the surface is, for a great extent, completely flooded, the banks being in general low. The Ghara⁵ is here a sluggish, muddy stream, and as the soil along its banks is a rich alluvial and tenacious mud, the moisture of the inundation is long retained. This ercumstance, while conducing to the most luxuriant fertility. has a very unfavourable Cost on the he lith of the inhabitants. The water also of the wells is impure and rather nauseous. having a taste as if decayed vegetable r. tter were steeped in it. From these causes result intermittents and disordered state of the lowels, producing inflammation, passing into induration of the abdominal viscora, and terminating in incurable dropsy. In the hot weather, catarrh or influenza is universal, no one escaping at lea's one attack. The chief crops are wheat, rice, and various other grams; u.digo, sugar, cotton, "Hough, Narr of optum; together with the finest fruit " ('ncluding dates' and Exp into Afg. 12. mangoes, oranges and apples), and a profusion of esculent vegetables. Just before harvest the country exhibits a surface of fine grain and esculents, broken only by groves of fruit trees,

³ Masson, Bal Afg. Pani. i. 19.

⁴ Mackeson, ut supra. 198. Conelly, Jour to India, it 282.

⁶ Lord. Medical Mem on the Piains of the Judus, 68.

7 Havelock, War in Afg i 110.

The wild animals are tigers' (which, however, though nume 208

rous,⁸ are timid, seldom attacking man), wild hogs, various kinds " Mackeson, ut of deer, aquatic fowl, and winged game in great abundance. supra, 180. The domestic animals are camels, very numerous, and fine cows, buffaloes, broad-taued sheep, and goats, besides vast quantities of the finest poultry ' The milch cattle yield great quantities of ghee, or butter : that of the buffalo is most prized : that of the cow holds the ment place; after which ranks the produce of the goat and sheep. The fight of the Luffalo is preferred to any oth r. Wild fowl are so abundant that a wild goose, it is said, way be purchased for the value of a halfpenny. In few countries are provisions finer, more abundant, or cheaper,9 and 9 Masson, Bal. great quentules are sent to the less-productive tracts eastward.

The principal exports as routon, sugar, indigo, hides, ghee, and various sort; of provision; drugs, dye-stuffs, wool, and coarse cotton cloths. The imports are not considerable, as the country is rich in natural productions, the inhabitants simple in their habits, and having the uselves som- manufacturing ingenuity The principal imports are the wares of Britain and Hindostan.

There are three principal routes through the state of Bahawulpore: first, that from east to west, across the desert from Beekanaar to the town of Bahawulpore, and across the Indus, forming one of the chief lines of communication from Rindostan to Khorasan; second, that proceeding north-west from't Jessulmair to Khanpoor, where it intersects the next-described line, and then crosses the Indus at Mittunkote, so passing westward into Afghanistan; third, that running in a northeasterly direction from Sinde to Bahawulpore, through Khanpoor, and parallel to the river frontier.

The population of Bahawulpore consists chiefly of Jets of Hindoo descent; of Hindoos of more recent settlement in the. country; of Beloochees, and Afghans, The large admixture of the blood of the hardy mountaineers of the west causes the people to differ widely in a pearance and constitution from the more eastern Hindoos. They are bulky, strong, dark-com- I Elph. Introd. 23. plexioned, and harsh-featured, with long hair and beards. The upper classes use the dress and language of Persia. The language of the bulk of the people is a patous? of Hindostani, 2 Leech. Gram. of mixed with Pushtoo and Belooche, and is rendered disagree- Mackeson, ut able to strangers by the nasal drawling tone in which it is supra, 189.

Afg. Panj 1. 21.

Punjabee, 117

BAHAWULPORE.

Leech, Report on Sindh Army, 80-82
Masson, i 20.
Journ, As Soc.
1638, p 27-----Mohun Lai, Orig. of Daud Putrees. nttered. The khan and a great majority of the inhabitants are Mahomedans, but Hindoos are treated with much toleration. The dominant race is that generally known in the country by the name of Daudputrees,⁸ or sons of David; having been first collected, as is supposed, by David, a man of note, though of the weaver caste, at Shikarpoor, in Sinde,⁴ who, being driven thence, found refuge in the present location of those who bear his name. Bhawl Khan, one of his descendants, founded the capital, and called it after himself. Bahawulpore. The present khan is the lineal descendant of the founder of the race. The annual revenue is about a m.Won and a half of rupees.

The rulers of Bahawulpore were, during the ficurishing state of the Durani monarchy, nawaubs, or deputy-governors, for that power. On its disubmiderment, consequent on the expulsion of E'ah Shoojah, the nawaub of that time, without a struggle, became independent, and assumed the title of khan On the rise of Runjeet Singh, the late ruler Mahomed Bhaw Khan, in alerm for his own safety, tendered his allegiance to the British, and solicited their protection. It being the polic of the British government 10 make the Sutlej the boundary c Runjeet Singh's dominions, the khan's request was complie with as regarded his Cis-Sutlej territories. In 1838, upon th proposed restoration of Shah Shoojah to the throne of Caboo it became expedient to fix the future relations of the nawau both with respect to the British and the restored king; and - treaty was accordingly concluded, by the terms of which Bat wulpore was released from alleguance to Cabool, and plac under the protection of the British government. The kh invariably acted as the steady friend of the British, and tr support given by Mirs to their troops in the wars in Sinde av Afghanistan was rewarded in February, 1843, by the anne ation to his territories of a portion of the northern part Sinde, including Subzulcote⁶ and the fertile district of Bhom Bara. At the commencement of the Mooltan rebellion, 1848, the khan volunteered to the British government t services of the whole of his military force. At the latter e of May, his troops, amounting to about 9,000 horse and fo crossed the Sutlej, and effecting a junction with Capt. Edward and General Courtlandt, sustained an attack at the village 210

Corresp. relative to Sinde, 507.

BAHAWULPORE.

Kinevree from the army of Moolraj, amounting to 8,000 men with ten guns, which resulted in the complete discomfiture of the latter. For this service the khan, in addition to the reimbursement of his military expenditure, received a pension for life of 10,000l. per annum.⁶ In 1844 the nawaub readily ceded ^a Edwardes, Year a strip of land on the Sutlej which was essential to the British 750. for the continuance of a frontier customs-line to that river. Bhawl Khan died in 1852, and his eldest son Hajee Khan having been disinherited and imprisoned, the vacant throne fell to a younger son, Sadık Khan. Hajee subsequently escaped from prisca, and being joined by many of the chiefs and people, and ultimately by the troops, succeeded in possessing himself of the country, and of the person of his brother. No part was taken in the government. Upon its termination in favour of Hajee, they recognised the tile of the candidate why, it appeared, was most acceptable to the population, and interfered no further than to obtain for the deposed nawaub a fitting a ind, with permission to reside within the British dominions.

The regular troops consist of several regiments of infantry, each containing 850 men, and having six field-pieces : the latter are worked by 400 artillery-men.⁸ Besides this and the irre- ⁶ Masson, Bal. gular infantry, 3,000 irregular horsemen are retained, making a total of 13,000 men; but in a populat cause the ruler could draw out the whole of the armed men of the country, probably 20,000. the Jets alone are reputed to amount to 12,000. The total population of Bahawulpore has been rated at 600,000, but this estimate probably errs in excess. The principal town's are Bahawulpore the cap tal, Ahmedpoor, Ouch, and Khanpoor.

BAHAWULPORE,1 the capital of the state of the same ! Leech, Commername, 18 situate on a branch of the Ghara, about two miles from cial Information on Biawlpoor, 60 the main stream, and fifty miles above its confluence with the Chenaub. It is surrounded by a ruinous wall of mud, which is about four miles in curcuit; but part of the inclosed space is occupied by groves of trees. The houses are, built, some of burnt, some of sun-dried bricks, but they are in Trade of Bhawlp. general mean. The residence of the khan, like the rest, is $\frac{71}{10}$ in a very plain style of architecture.² Bahawulpore is cele- Caubul, Introd. brated for the manufacture of loongees, for scarfs and turbans, 200. Havelock, i 109.

in the Punjab,

7 India Pol. Disp. 6 July, 1858.

Afg. Panj. i 26.

2 Mahon Lai, Elph Acc. of

211

⁸ Burnes' Bokh. 111 203. Masson, Bal Afg. Panj.

⁴ Hough, Narr Exp. into Afg. 12, Atkinson, Exp. into Afg. ⁵ India Pol Disp. 26 March, 1851

¹ Tours in Himalays, 251. made by Hindoo weavers, who are numerous here. There are also manufactures of chintzes and other-cottons. Its commerce is considerable, the town being situate on the junction of three routes, from the east, south-east, and south. The Hindoo merchants,³ who are very enterprising, send wares to Central Asia, and even as far as Astrance. The country about Bahawulpore is remarkably fertile, producing in great abundance grain, sugar, indigo, tobacco, and butter; and abundance of mangoes, oranges, apples, and other fruits in perfection. Population about 20,000.⁴ A good road has been recently constructed from this town through the territory of Bilancer to Sirsu, in Bhutteana.⁶ Lat. 29° 24', long. 71° 47'.

BAHILI, in the native state of Bussahir, a mountain-ridge proceeding in a north-westerly dime. Son to the left bank of the Sutlej from Moral-ke-kanda, a lofty range stretching southwestward from the Him days. On the summit is situate a fort, which, at the time of Fracer's visit,1 was a square redoubt, surrounded by an excellent stockade. It was neat'y built, and consisted of one square building inclosing another. The interior serves for a magazine, the outer as a residence for the troops. Its supply of wat r was stored in rule cisterns, made of bollowed trees, as there vas no spring within the ramparts. It was loopholed all round for musketry, but must presently fall before artillery. Diow it, but at a great depth, runs the Nowgurreekhola, a considerable stream, flowing from the east, and falling into the Sutlej on the left side. The descent from . the fort to the Sutlej is fully three miles, and, according to Fraser, "very little of it, if any, could be at an angle of less than forty-five degrees." Though this statement is doubtless an exaggeration, as it would assign to the fort an elevation of more than two miles above the Sutlej, or more than 13,000 feet above the sea, the real amount must be very considerable, and probably not less than 7,000 feet. Lat. 31° 22', long. 77° 42'.

EIC Ms Dor

¹¹ BAHMEIR, in the British district of Candeish, presidency of Bombay, a town 92 miles E. from Surat, 40 miles N.W. of Malligaum. Lat 21° 4', long. 74° 17'.

BAHMINGAW N.-A town in the native state of Nepal, distant N.W. from Khatmandoo 240 miles. Lat. 29° 7', long_81° 40'.

E.I.C. Ms. Doc.

E.IC Ma Dur.

BAHNSDI, in the British district of Ghazeepoor, lieute-

nant-governorship of the North-West Provinces, a town six Bengal and Agra miles S.W. of the right bank of the river Ghogra, 47 N.E. of guide, 1841, vol. il. Ghazeepoor cantonment. Lat. 25° 53', long 84° 12'

BAHR.1-A village in the petty hill state of Beja, at the 1 C.I C Ms Doc. base of the range of hills bounding the Pinjor Dun on the Beng, 1839, p. north-east, and consisting in this part of slate, clay, sandstone, 1045-Jameson, and trap It is situate on the route from Pinjor to Subathu, try between Bliar and six or eight m.les north of the former place. visited by Lloyd, in 1822, it was a small hamlet, with one Tours in Himashop and a storehouse. It is now, however, more considerable, being the station where, in the road from the plains to Subathu, Simla, and Kotgurh, wheeled carriages, tents, and similar bulky articles are deposited, previously to resuming the journey with the aid of jampans, or mountain-sedans. The ascent to Bahr from Pinjor commences about three miles from the former place, and is very gradual and by a good road. From Bahr, in the direction of Subathu; there is an excellent road, originally made for military purposes. It is impracticable, however, for beasts of burthen loaded as in the plains; yet even camels, which are those Fast suited for hill-service, can proceed as far as Subathu² with half-loads. Bahr is sup- "Garden, Tables plied with water by means of a small artificial channel cut 222. from a mountain-stream. Elevation above the sea 2.500 feet.* Distance N.W. from Calcutta 1,060 miles.³ Lat. 30° 53', ³ Id. ib. long 77°

BAHREN-See BARA RIVEB.

BAHUL, in the British district of Hurriana, lieutenant- ELC: Ms. Doc. governorship of the North-West Provinces, a town on the route from Beekaneer to Hanser, 40 miles S.W. of the latter. I B.I C Ms Doc. Lat. 28° 38', long. 75' 10'.

BAICULL,¹ + in South Canara, within the territories subject to the presidency of Madras, a town and fort, the latter situate²

* This elevation, stated by Lloyd, is probably greater than the true one, as Garden^{*} states the ascent to Bahr from Pinjor, only eight miles distant, as "very gradual," and Pinjor is situate in the low Dún which bears its name, and probably little above the plain of Sirhind, where Munimajra, at the base of the first or most southern of the Sub-Himalayan ranges, has an elevation of only 1,200 feet 3 The statement of 3,910 feet as the elevation of Munimajra by Hodgeon and Herbert, * appears to be an error, probably typographical.

+ Beacul of Buchanan.

Geology of Counand Simla. When Lloyd and Gerard, laye, i. 180.

9 Buchanan, Journ from Madras, through Mysore, Malabar, Canara, ili 12. 1 Lloyd and Gerard, Tours in Himalaya, i. 180. 2 Ut supra, 221. SAS Res. XV 475 -Gerard on Climate of 🕈 Subathu ⁴ As. Res ziv, 884*-Trigon. Surv. of Himslaya.

on a high point projecting southwards into the sea. The town, which stands to the northward of the fort, is very small and irregularly built. The tract within which this place is situate, is supposed at the remotest period of its history to have formed part of the realm ruled by the Cadumba dynasty, which was overthrown,³ it has been conjectured, in the second century of 3 Wilks, Historithe Christian era. It subsequently became part of the great realm of Vijayanagar, on the destruction of which by the Mussulman confederacy at the battle of Telikot,4 in 1565, it was seized by the rajah of Bednor. , On the conquest of that state by Hyder Ali, in 1763, it fell to that adventurer, and on the overthrow of his son Tippoo, in 1799, was incorporated with the dominions of the East-India Company. The town of Baucull is distant S E. from Mangalore 37 miles; S.E. from Bombay 480; W. from Bangalore, 177; W. from Madras 358. Lat. 12° 24', long. 75° 6'. E I.C. Ms. Doc.

BAIJNATH.-A town of the Punjaub, in the native state of Mundi, one of the hill states north of the Sutlej, distant N.W. from Mundi 29 miles. Lat. 32°, long. 76° 43'.

BAILA,-A town in the native state of Berar, or the dominions of the rajah of Naguore, distant S. from Berar 25 miles. Int. 20° 48', long .79° 5'.

BAILA,¹ or BYLA, in the British district of Jaunear, a village on a high mountain close to the left bank of the Tons. Here was a secondary station during the great trigonometrical survey of the Himalayas. Elevation above the sea 6,318 feet.² Lat. 30° 45', long. 77° 47'.

BAILAMAN.-A town in the native state of Mohurbunge, situate on the south-west frontier o. Bengal, distant W. from Lat. 22° 29', lorg. 55' 4'. Midnapoor 85 miles.

BAILEY ISLAND .- One of the group of islands forming the Mergui archipelago, off the Tenasserim coast. Lat. 12° 9', long. 97° 50'.

BAILGAON .- A town in the native state of Berar. or the dominions of the rajah of Nagpore, distant N.E. from Nagpore 91 miles. Lat. 21° 58', long. 80° 16'.

BAIMLEY .- A town in the native state of Hyderabad, or the dominions of the Nizam, distant N E. from Sholapoor 40 miles. Lat. 18° 9', long. 76° 16'.

BAING, a river of the Tavoy district of the Tenasserim

cal Sketches, i, 12,

⁴ Perishta, Ill. 127, 130.

R.I.C. Ms. Doc.

I BIC. Me. Doc.

⁸ As Res siv 834*-Hodgson and Herbert, Trigon Surv. of Himainya. EIC Ms. Duc.

E I.C. Ms. Doc.

B.I C. Ms. Doc.

214

provinces, rises in lat. 13° 27', long. 98° 51', and flowing in a northerly direction for sixty-five miles, falls into the river Tenasserim in lat. 14° 14', long. 98° 35'.

BAINPORE, in the British district of Midnapore, presi- E.I.C Ms. Doc. dency of Bengal, a town 29 miles N.W. from Midnapore, 46 miles S of Bancoora. Lat, 22° 35', long. 87°.

BAINROH,1 in Sirhind, avillage on the route from Hans12 1 B.I.C Ms. Doc. to Locdiana, and 45 miles S. of the latter town. The road in this of Routes, 196. part of the route is firm, but narrow and winding, being confined by cultivation and inclosures, Distant N.W. from Calcutta 1,067^{*} miles. Lat. 30° 20′, long. 75° 57′.

BAINSWARA, an extensive district of the native state E.I.C. Ms. Doc. of Oude, is bounded on the north-west and north-east by the district of Lucknow; on the south-gasts by the districts of Sultanpoor, Salon, and Ahladganj ion the south-west by the Ganges, dividing it from the British districts Allahabad, Futtehpore, Cawnpore, and Furrukhabad, hes between lat. 25° 55' -26° 48', long. 80° 20'-81° 35', and is about seventy-five miles in length from east to west, and fifty-eight in breadth. It contains the following pergunnahs or subdivisions :--- 1. Ranjit Purua; 2. Harha; 3. Ateha; 4. Mauhranwa; 5. Kumranwa; 6. Dauńdia-khera; 7. Hasrganj; 8. Majranow; 9. Haidargarh; 10. Rae Bareli; 11. Dala 2 an; 12. Sarendi; 13. Bardar.

BAINTGHUR, in the British district of Hijellee, presidency E.I.C. Ms. Doc. of Bengal, a town on the river Russoolpoor, 43 miles S.E. of Midnapoor. Lat. 21° 55', long. 87° 47'.

BAIRAT, in the British district of Jaunser, North-Western 1 E.S.C. Ms. Doc. Provinces, a fort ou a summit of the range between the Tons and Jumna, and near the right bank of the latter river. It., was a station of the lar, a series of triangles in the great trigonometrical survey of t16 Himalayas. The formation of the As. Res xiv. 322 -Hodgson and rock is of clay-slate veined with quartz. Elevation above the Herbert, Trigon, sea 7,599 feet.² Lat. 30° 35', 16ng. 78°.

BAIRCHUE .- A town in the native state of Gwalior, or ELC. Ms. Doc. possessions of the Scindia family, distant E. from Oojein 34 miles. Lat. 23° 14', long. 76° 20'.

BAIREA or BYRIAH, 1 in the British district of Ghazee- 1 EIC Ms. Doc. Bengal and Agra poor, heutenant-governorship of the North-West Provinces, a Guide 1841, vol ii. town on the left bank of the Ganges, six miles by water S. part 1 855 of Ghazeepoor cantonment, N.W: of Calcutta 607² by water, of Routes, 181, 215

² Garden, Tables

³ Id 1b.

Surv. of Himalavas.

165.

or 784 taking the Soouderbund channel. Lat. 25° 29', long. 83° 32'.

EIC. Ms Doc.

BAIRKAIRA, in the British territory of Saugor and Nerbudda, under the lieutenant-governorship of the North-West Provinces, a town on the river Nerbudda, 39 miles W. of Jubbulpoor. Lat. 23° 6', long. 79 26'.

R I.C. Ms Doc.

BAIROOR .- A town in the native state of Hyderabad, or dominions of the Nizam, distant S.E. from Hyderabad 71 miles. Lat 16° 46', long. 79° 26'.

BAJRSEAH.¹-A district in Central India, bounded on the EIC Ms Doc. north, north-east, and east by Scindia's territory; on the south by Bhopal, and on the west by Omutwarra. It extends from lat. 23° 26' to 23° 52', and from long. i7° 10' to 77° 40', and has an area of 450 square miles. It was formerly a dependency of Dhar, but overrun by the Pindarries previously to the dispersion of those plunderers by the British government under the administration of the marquis of Hastings. At the termination of the war it was ostensibly restored to Dhar by the treaty of 1819,² but was to remain in the possession of ² Tresties, Calcutta, 1845, 1 626. the British for a term of five y-ars, for the purpose of liquidating a loan; after which period it was still to continue pader the management of the British government, which was thenceforward to account to the Dhar state pr the revenue and This arrangement was probably sugwrod use of the district gested by the remoteness of Bairseuh from the territory of Dhar and the seat of its government. In 1821 the district was ceded³ to the British government on condition of the annual payment of a lac of rupees; but the barran being found a losing one, the state of Dher was product upon to take it back 4 This step was not approved by the home authorities, who expressed an opinion that Line had not been liberally dealt with. In consequence, the former relations were reverted to, and Bairseah is now a British possession, subject to the payment above mentioned." The face of the country, is the time of Sir John Malcolm,⁶ was represented as very unpromising; and more recent accounts' do not seem to indicate much improvement. 1 100

BAIRSEAH .- A town in Malwa, the chief place of the British district of the same name. Lat. 23° 37', long. 77° 27'. BAITMUNGALUM -A town in the native state of 216

2 Ibid. 629.

⁴ E LC Ms Doc.

⁵ India Pol. Disp 10 Jan 1838 id, 4 Aug. 1841. ld 13 Peb 1860. ⁶ Memoir of Centrai India, il 482, ⁷ E I C. Ms. Doc. LIC. Ms. Doc. Malcolm, Mem. of Central India, ii 482. E.I.C. Me. Doc.

BAI-BAJ.

Mysore, under the administration and control of the government of India, distant N.E. from Seringapatam 110 miles. Lat. 13°, long. 78° 16'.

BAITOOL or BEITOOL, I in the British territory of Saugor 1 E.J.C. Ms. Doc. and Nerbudda, heutenant-governorship of the North-West Provinces, a town the principal place of the pergunnah of the same name, on the route from Nagpore to Mhow, 112 miles² ² Garden, Tables N.W. of former, 185 S.F. of latter. It is situate on the small river Machna,⁸ a tributary of the Towa; and in a pler sat valley 3 Journ As Sor at the south base of the Satpoora range. There is a fort here. The pergunnah of Baitool contains seams of coal,4 but of ng Country between very good quality. The river Taptee riscs about twenty miles and Nagpore SE of the town, and taking a direction west, falls into the Indian Beng 1838, p 435. The population⁵ of the pergunnah, by the last returns, ⁵ Statistics of Ocean was \$3,441. The Hindoos greatly predominate; being, agri- N.W. Prov. 178. cultural, 49,364; non-agricultural, 42,220: total 91,593, while those of all other denominations amount only to 1,848. The. town of Baitool, originally under the dominion of the Goond rajah of Kherla, appears to have been subjugated⁶ about a ⁶ Jenkins, Report century ago by the Bhonsla rajah of Nagpore or Berar; and on Nagpore, 108. in 1818 was, with the rest of Saugor and Nerbudda territory,. ceded⁷ to the British government. Distant S E from Saugor ' Treaties with 150 mles; S. from Agra 370; S.W. from Allahabad 356, 608. W from Calcutta 677; N I rom Bombay 390. Lat. 21°50. long 77° 58'.

BAJAROW or BUGRE .1 in the Rappoot state of Jeypoor, 1 R I.C. Ms. Doc. a large village² with a fort built on a rock, 50 miles S.E. of the ² Thorn, Mem. of War in India, 348, city of Jeypoor. Int 26° 25', long. "6° 27'.

BAJEE, 1 in Bussnair, a mine fort on a summit of a ridge ! EIC. Trigon. stretching north-eastward hom the peak of Whartoo to the outer Himalava. I, notwithstanding the elevation of its site, is commanded on all sides, and consequently is unimportant in a politary, point of wew Elevening above the sea 9,105 feet 2. Lat 31º 15' long. 77° 87'. "

BAJETPORE, in the British district of Mymunsing, presi- ELC Ms. Doc. dency of Bengal, a town 46 miles N.E. of Dacca, and 75 miles S.W. of Silhet Lat. 24° 12', long. 90° 56'.

BAJPOOR, in Guzerat," or the territory of the Guicowar, B.I.C Ms. Doc. a town on the right bank of the river Taptee, distance from the city of Surat, N E., 60 miles Lat. 21° 22', long 73° 48'.

217

of Routes, 64, 68.

Beng 1834, p 71 - Finnis, Geol of Hoshungabad

² Lloyd and Gerard, Tours in Himalaya, i. 208.

BAJ-BAK.

P Von Hugel, Kaschmir, i. 89.

BAJUNI, in the hill state of Hindoor, a village on the route from Subathu to Bilaspoor, and 22 miles N.W. of the former town It is situate near the Gamrara river, at the eastern base of the ridge of Malown; the fortress of which is built on the summit, 2,000 feet above it. Lat. 31° 12', long. 76° 52'.

E.I C. Ms. Doc.

* Survey of Eastern India.

Survey of Fastern India,

1i 894

i. SD4.

BAKAH.-A town in the native state of Berar, or dominions of the rajab of Napore, distant K. from Nagpore 104 nules. Lat. 21° 2', .ong. 80° 47'.

BAKHIBA, or BAGNUGGUR,1 in the British district of I BIC, Ms Doc Goruckpoor, heutenant-governorship of the North-West Provinces, a small town on the western bank of the Bukra lake. Buchanan,² describing - its condition nearly fifty years ago,states, " Bakhirs contains 250 houses, surrounded by a ditch, rampart, and bamboo hedge, still very inaccessible, although not in repair." Allowing six persons to each house, the population may be estimated at 1,500 persons. It has a market. Distance N.W. from Goruckpoor cantonment 19 miles Lat. 26° 55', long. 83° 4'.

BAKHIRA JHIL, or BUDANCH TAL, in the British I BI.C Ms. Doc. district of Goruckpoor, lieutenant-governorship of the North-West Provinces, so called from the small town of Bakhira, situate on its western bank, is thus described by Buchapan.² "It is certainly the finest piece of fesh water that I have seen in India, but it will not bear a comparison in beauty with Eurones) lakes; for, being fed chiefly by the rains, it. suffers a great diminution in the dry season; and although a large space is always free from weeds, the water becomes very dirty and rather offensive, from the immense flocks of squatic birds by which it is covered in winter. The whole, in December (dry season), may be about seven mikes long and three broad ; but a large part, on the north side especially, is shallow, and covered by reeds and other aquatic plants, through which a canoe can pass only in certain narrow crooked lanes, as it were. Towards Bakhira, however, there is a very large space so deep that few weeds reach the surface; and the plantations on the bank are uncommonly fine and numerous, so that the appearance from thence is very beautiful, and is enlivened by numerous fishing-canoes and vast flocks of various waterfowl." He adds, that though generally known to Europeana **91A**

by the name of Bakhira Jhil, the natives generally call it Barachi; and a nawaub of Oude, accustomed to hunt on its bank, called it Moti Jhil,* or "Pearl of Lakes." Distant 13 miles N.W. of the cantonment of Goruckpore. Lat. 26° 53', long. 83° 5'.

BAKRA .- A town in the Rajpoot state of Joudpore, distant E.I.C. Ms Doc. N.W. from Joudpore 73 miles. Lat. 26° 44', long. 72° 3'.

BAKROO .- A town in the Rajpoot state of Joudpore, B.I.C. MB. Doc. distant S.W. from Joudpore 83 miles. Lat. 25° 18', long. 72° 30'.

BAKUH.-A town in the mative state of Berar, or posses- E.I.C. Ms. Doc. sions of the rajah of Nagpore, distant N. from Nagpore 74 miles. Lat. 22° 12', Jong. 79° 2'.

BAKUL, or PALUL, in the British distinct of Goorgaon, 1 BLC. Ms. Doc. ² Transacts of lieutenant-governorship of the North-West Provinces, a village Geo. Soc 2nd ser. situate at the eastern base of a low rocky range of hills, partly 148, 144-Fraser, Journey from of sandstone,² partly of quartzose³ formation. Distance S. from Delhi to Bombay. ³ Jacquemont, vi. Delhi 20 miles. Lat. 28° 21', long. 77° 17'. 337.

BALA .-- A town in the Rajpoot state of Joudpore, distant E.L.C. Ms. Doc. E from Joudpore 35 miles. Lat. 26° 17, long. 73° 41'.

BALABET .- A town in the native state of Gwalior, or E.I.C. Ms. Doc. possessions of Scindia's family, distant N.W. from Sauger 40 miles. Lat. 24° 20′, long. 78³ 30′.

BALAGHAT DISTRICTS .- This Lame designates a large EI.C. Ms. Doc. tract of elevated country in the south of India, extending from the rivers Toombuddra and Krishna in the north, to the extremity of Mysore in the opposite direction. The area, excluding that pait which forms the state of Mysore, is 28,669 square miles. A large portion of this country is fertile ; but from the misgovernment and oppression prevailing under native rule, and the contests of petty chieftains for dominion, the inhabitants were subjected to intolerable suffering, which, after the establishment of a better system, was prolonged by severe droughts occurring in the earlier years of the present century Since then the country has improved, and cultivation has been extended.

The name Balaghat implies " above the ghauts," as Payenghat indicates " below the ghauts." The district formed part of the ancient Hindoo kingdom of Bijyanagar, or Carnata It

* From Moti, "pearl," and Jhil, "lake."

219

BAJ-BAK.

F Von Hugel, Kaschmir, i. 89.

E.I C. Ms. Doc

I E.I C. Ms Doc.

² Survey of Eastern India.

ii. 394.

BAJUNI, in the hill state of Hindoor, a village on the route from Subathu to Bilaspoor, and 22 miles N.W. of the former town. It is situate near the Gamrara river, at the eastern base of the ridge of Malown; the fortress of which is built on the summit, 2,000 feet above it. Lat. 31° 12', long. 76° 52'.

BAKAH.—A town in the native state of Berar, or dominions of the rajah of Napore, distant R. from Nagpore 104 nules. Lat. 21° 2', .ong. 80° 47'.

BAKHIBA, or BAGNUGGUR,¹ in the British district of Goruckpoor, heutenant-governorship of the North-West Provinces, a small town on the western bank of the Bukra lake. Buchanan,² describing its condition nearly fifty years ago, states, "Bakhirs contains 250 houses, surrounded by a ditch, rampart, and bamboo hedge, still very inaccessible, although not in repair." Allowing six persons to each house, the population may be estimated at 1,500 persons. It has a market. Distance N.W. from Goruckpoor cantonment 19 miles Lat. 26° 55', long. 83° 4'.

BAKHIRA JHIL, or BUDANCH TAL,¹ in the British district of Goruckpoor, lieutenant-governorship of the North-West Provinces, so called from the small town of Bakhira, situate on its western bank, is thus described by Buchapan.² , "It is certainly the finest piece of fesh water that I have seen in India, but it will not bear a comparison in beauty with European lakes; for, being fed chiefly by the rains, it, suffers a great diminution in the dry season; and although i large space is always free from weeds, the water becomes very dirty and rather offensive, from the immense flocks of squatic birds by which is is covered in winter. The whole, in December (dry season), may be about seven miles long and three broad ; but a large part, on the north side especially, 19 shallow, and covered by reeds and other aquatic plants, through which s canoe can pass only in certain narrow grooked lanes, as it were. Towards Bakhira, however, there is a very large space so deep that few weeds reach the surface; and the plantations on the bank are uncommonly fine and numerous, so that the appearance from thence is very beautiful, and is enlivened by numerous fishing-cances and vast flocks of various waterfowl." He adds, that though generally known to Europeans, 218

¹ B I.C. Ms. Doc.

⁸ Burvey of Lustern India, 11 Mai by the name of Bakhira Jhil, the natives generally call it Barachi; and a nawaub of Oude, accustomed to hunt on its bank, called it Moti Jhil,* or "Pearl of Lakes." Distant 13 miles N.W. of the cantonment of Goruckpore. Lat. 26° 53', long. 83° 5'.

BAKRA .-- A town in the Rajpoot state of Joudpore, distant E.I.C. Ms Doc. N.W. from Joudpore 73 miles. Lat. 26° 44', long. 72° 3'.

BAKROO .- A town in the Rajpoot state of Joudpore, BI.C. Ms. Doc. distant S.W. from Joudpore 83 miles. Lat. 25° 18', long. 72° 30′.

BAKUH.-A town in the mative state of Berar, or posses- B.I.C. Ms. Doc. sions of the rajah of Negpore, distant N. from Nagpore 74 miles. Lat. 22° 12', "ong. 79° 2'

BAKUL, or PAR UL,¹ in the British district of Goorgaon, ¹ E LC. Ma. Doc. heutenant-governorship of the North-West Provinces, a village Geo. Soc. and ser. situate at the eastern base of a low rocky range of hills, partly 148, 144-Fraser, Journey from of sandstone,² partly of quartzose³ formation. Distance S. from Delhi to Bombay. ³ Jacquemont, vi. Delhi 10 miles. Lat. 28° 21', long. 77° 17'. 837.

BALA .-- A town in the Rajpoot state of Joudpore, distant ELC. Ms. Doc. E from Joudpore 35 miles. Lat. 26° 17, long. 73° 41'.

BALABET .- A town in the native state of Gwalior, or EI.C. Ms. Doc. possessions of Scindia's family, distant N.W. from Saugor 40 miles. Lat. 24° 20', long '78' 30'.

BALAGHAT DISTRICTS .- This Lame designates a large E.I.C. Ms. Doc. tract of elevated country in the south of India, extending from the rivers Toombuddra and Krishna in the north, to the extremity of Mysore in the opposite direction. The area, excluding that past which forms the state of Mysore, is 28,669 square miles. A large portion of this country is fertile ; but from the misgovernment and oppression prevailing under native rule, and the contests of petty chieftains for dominion, the inhabitants were subjected to intolerable suffering, which, after the establishment of a better system, was prolonged by severe droughts occurring in the earlier years of the present. century. Since then the country has improved, and cultivation has been extended. ÷.

The name Balaghat implies " above the ghauts," as Payenghat indicates " below the ghauts." The district formed part of the ancient Hindoo kingdom of Bijyanagar, or Carnata. It

* From Moti, "pearl," and Jhil, " lake."

219

BAL.

was conquered by the Mahomedans, and upon the fall of the Mogul empire was split into various states, more or less powerful and independent; some of them originating in the claims of official rank, some in local possession, and others in undisguised usurpation. The notorious Hyder Ali conquered, but did not tranquillize the country; the petty chiefs, called poligars, continuing to disturb it; these men, while exacting from the cultivators all that they could, being engaged in constant struggles with the government, to evade or withhold any payment on their own part. Hyder was succeeded by his son Tippoo Sultan, whose headstrong perverseness led him into hostilities with the British, which subjected him in the first instance to the deprivation of half his cominions, and ultimately to the lose of the whole. On his defeat and death, the country was partitioned. The chief of Kurnool was permitted to retain his patrimony, which was of ancient tenure. The remainder was shared among the rajah of Mysore (restored by the conquerors), the British, and the Nizam; but the whole is now either nominally or actually British. In 1800 the Nizam ceded his portion in commutation of subsidy. In 1841, the nawaub of Kurnool, by misconduct, incurred the penalty of forfeiture; and Mysore, though not formally British territory, has long been under British managements Excluding Mysore, the country is divided into three districts, Fellary, Cuddapab, and Kurnool. Under the above heads more detailed information will be found.

E.I.C. Ms. Doc.

BALAGUTCH, in the British district of Tirboot, presidency of Bengal, a town on the route from Mongheer to Hajepoor, 50 miles W. of the former. Lat. 25° 29', long. 85° 43'

I E I.C. Ms. Doc.

⁹ Garden, Tables of Roytes, 2. Heber, Narr of Journ i. 636. Boileau, Tour in Rejwara. 160 ⁸ Thorn, Mem of War in India, 336. **B.I.C. Ms Doc.**

BALAHARA,¹ in the Rajpoot state of Jeypore, a village with a fort, on the route from Agra to Ajmere, 78 miles W. of former,² 150 E. of latter. It is situate close to a pass through a chain of rocky hills⁶ running north and south. At the close of the last century the fort was bombarded,³ and partially demolished by Duboigne, the general of Scindia. Lat. 26° 57', long. 76° 47'.

BALAN .-- A town in the Rajpoot state of Joudpore, dis

* According to Heber, of granits.

tant S.E. from Beekaneer 51 miles. Lat. 27° 19', long. 73° 44'.

BALANA, in the Rajpoot state of Jessulmer, a town in the Boileau, Tour in desert, 35 miles N.E. of the city of Jessulmer. Lat. 27° 13', Rajware, 32, 187. long. 71° 29'.

BALAONEE, in the British district of Sattara, presidency E.I.C. Ms. Doc. of Bombay, a town 45 miles S.E. from Sattara, 29 miles N.W. of Meeruj. Lat. 17° 11', long. 74° 32'.

BALAPOOR .--- A town in the native state of Hyderabad, E.L.C. Ms. Doc. or dominions of the Nizam, distant S. from Hyderabad four miles. Lat. 17° 18', long. 78° 33'.

BALARAMPOOR -See BULRAMPOOR.

BALASINORI .- A petty native state or jaghire in the province of Guzerat pulitically connected with the government of Bombay. It is bounded on the north by the Myhee Caunta; on the south-east by the Rewa Caunta; on the south-west and west by the British district of Kaira. It extends from lat. 22° 53' to 23° 17', and from long. 73° 17' to 73° 40', and contains an area of about 258 square miles. The jaghire is held by a Mussulman nawaub,¹ a scion of the powerful family of ¹Clungs, Appendix to lunerary of Babi. Joonaghur, in the peninsula of Kattywar, and Theraud, Western India, in Guzerat, are in the possession of other branches of the same family. The nawaub of Balasinore has an income of 4,1541., out of which he pays annually a tribute of 1,0001. to the Braish government. The population is about 19,000.2 The "EIC. Ma. Dor. jaghire was originally a grant from the government of Delhi, tive States, but in 1768 at became tributary to the Peishwa, by whose fall, in 1818, the claim passed to the British government. The estate was some vears ago placed under attachment,8 in conse- * Political Disp. to quence of the murder of a state creditor, whose uebt had been 13 Oct. 1841. guaranteed by the British government, and was retained under British management pending the minority of the rajah, but restored to him in a figurishing condition in the year 1846, upon his attaining the age of nineteen.4 The nawaub main- 4 Id. 30 March, tains a small military force, consisting of fifty peons and eight 1847. ' horsemen, who are employed indiscriminately in revenue, police, and miscellaneous duties.

BALASINORE .- A town the chief place of the petty state bearing the same name. It lies on the route from Neemuch to Baroda, and supplies and water are abundant. It

Statistics of Na-

is surrounded by a wall, and is rather a thriving place. Distant from Neemuch, S.W., 147 miles; from Baroda, N., 49; from Ahmedabad, E., 49; from Mhow, W., 160; from Bombay, N., Lat 22° 58', long. 73° 20'. 280.

BALASORE,¹ in the British district of Cuttack, within the

The sea rises on the bar³ from twelve to fifteen

Bala: 0.0 is provided with dry docks, to which vessels

presidency of Bengal, a town situate near the Boorahbullung,

a small river^a falling into the Bay of Bengal a short distance to

feet in common spring tides, but there is not more than a

depth of two or three fect on the bar at low water in the dry

can be floated during the spring tides.4 It is frequented

chiefly by vessels from the Maldives, and by craft engaged in taking rice and salt to Calcutta. 'The situation of the town is unfavourable, being on a low dreary plain, deformed by numerous unsightly ridges as d sandhills. The trade of the place was formerly extensive and important, but is now much decayed. The Portuguese and Dutch, in the early period of European intercourse, held possessions here, and a factory belonging to the Danes, with adjoining lands, was called to the British government in 1846 for a pecuniary ~neideration.⁵ As

large ships cannot enter the river, they must be anchored in

Balasore Roads, where they are in some degree sheltered, and

may he over good holding ground five or six miles off shore

Balasore Roads⁶ form an extensive bay, which stretches from

. Point Palmyras to the south-westernmost banks at the mouths of the Hooghly. This town is the locality of the civil establishment of the northern division of Cuttack. Distance from Madras, N E., 730 miles; Cuttack, N.E., 100; Nagpore, E.,

507; Calcutta, S.W., 116. Lat. 21° 80', long. 87°.

E.I C. Ms. Doc.

² As. Res xv 101-Stirling, on Orissa Proper. ³ Horsburgh, East-India Directory, 1 612.

the eastward.

season.

4 As. Res. ut supra.

⁵ India Pol Disp. 2 July, 1845 Id 20 May, 1846. Bengal Judicial Disp. 21 March, ⁶ Horsburgh, ut

E.I C. Ms. Doc.

BALBEEGA, in the British district of Behar, presidency of Bengal, a town on the route from Calcutta to Shergotty, 15 miles E of the latter. Lat. 24° 30', long. 85° 8'.

BALCHA, a pass on the frontier separating Gurwhal from Bussahir, hes over a crest of the ridge dividing the valleys of the rivers Tons and Pabur. This ridge is covered with lofty and dense forests, abounding in the celebrated deodar, considered identical with the cedar of Lebanon. Elevation of the pass above the sea 8,898 icet.¹ Lat. 31° 4', long. 78°.

- BALCHORAH.-See BALZORAH.

222

1 Jacquemont, Voyage, iv. 145,

1849.

euora.

BALCONDAH .--- A town in the native state of Hyderabad, EIC Ms Doc or dominions of the Nizam, distant N. from Hyderabad 100 miles. Lat. 18° 51', long. 78° 20'.

BALDHI, in Thibet, a town on the northern shore of the great lake of Yarbrough Youmtso, distant N. from Durrung 191 miles. Lat. 29° 3', long. 91° 14'.

BALDOOM CHITTY, in the British district of Chota EIC. Ms. Doc. Nagpoor, presidency of Bengal, a town 95 miles E. from Sirgoojah, and 63 miles S.E. of Palamow. Lat. 23° 4', long. 84° 37'.

BALEHBA .-- A town in the Rajport state of Joudpore, BIC. Ms. Doc distant W. from Joudpore 139 miles. Lat. 25 56', long. 71°.

BALIBANG .-- A town in the native state of Nepal, dis- E.I.C. Ms. Doc. tant W. from Khatmandoo "120 miles Lat. 27° 49', long. 83° 21'.

BAILING, in the British district of Kumaon, lieutenant. ELC. MS. Doc. governorship of the North-West Provinces, a village on the right bank of the river Dhouli, in the Bhotia subdivision of Dharma, c. the route from Askot to south-western Thibet by the Noe As, 25 miles S. of Noe; 33 N.E. of Askot. Elevation above the sea 11,000 feet. Lat. 30° 12', long. 80° 35'.

BALIYA, in the district of Sultanpoor, territory of Oude, a ' E LC. Ms Doc. town 87 miles S E. of Lucknow, 22 S. of Sultanpoor cantonment, 45 N. of Allahabad. It is situate in an extensive jungle, seven miles north of the left bank of the river Sai. Butter² ² Topography of estimates the population at 6,000, all Hindoos and cultivators. Oudb, 116. Lat 25° 55', long. 82° 5'.

BALKISSEN, in the British district of Burdwan, presi- EIC. Ms. Doc. dency of Bengal, a town 11 miles N. from Burdward, and 27 miles W, of Nuddya. Lat. 23° 224, long. 87° 56'

BALLAIRAI PROOG - A town in the native state of B.I.C. Ms. Doc. Mysore, distant N.E. from Seringapatam 100 miles. Lat. 13° 9', long 75° 29'.

BALLAMGARH. See BULUBGUER.

BALLAPOOR .- A town in the native state of Mysore, EIC. Ms. Doc. distant N. from Bangalore 23 miles. Lat. 13° 17', long. 77° 36'.

BALLAPOOR .-- A town in the native state of Mysore, E.I.C. Ms. Dos. distant N.E. from Seringapatam 99 miles. Lat. 13° 26', long. 77° 47'.

route from Cheetapoor to Sekrora, 30 miles² S.E. of the former,

50 N.W. of the latter, 35 N. of Lucknow. Lat. 27° 22', long.

I BIC Ms. Doc. ² Garden, Tables

of Routes, \$11.

81° 6'.

BALLARY -See BELLARY. BALLASAR .--- See ATTREE.

ELC Ms Doc.

E I.C Ms. Doc.

E I.C. Ms Doc.

EIC. Ms. Doc.

BALLAVEDDER.-A town in the native state of Mysore, distant N.W from Seringapatam 152 miles. Lat. 14° 27', long. 75° 52'.

BALLEABERA, in the British district of Midnapoor, presidency of Bengal, . town situate to the south of the route from Midnapore to : Inbulpore, 27 miles S.W. of the former. Lat. 22° 16', 'ong. > ... وأيتر فللمستر

BALLIAPUD., in the British district of Cuttack, presidency of Bengal, a town on the river Mahanuddy. 24 miles E. of Cuttack. Lat. 20° 27', long. 86° 19'.

BALLIABEE, in the british district of Hyderabad, province of Sinde, a town on the northern boundary of the great western Runn of Cutch, 108 miles S.E. of Hyderabad. Lat. 24° 21', long. 69° 46'.

BALLPOOR,¹ in the kingdom of Oude, a town on the route from the cantonment of Sekrors to that of Sultanpore, seven² miles S.E. of the former, 76 N.W. of the latter, 50 N.E. of Lucknow. Lat. 27° 3', long. 81° 45'.

BALMER, in the Rappoot state of Joudsore, a town of about six hundred houses,² built principally of stone, with s small fort occupying the summit of a conical hill three hundred feet high, at the foot of which is the town. It was some time since a military station, and a cattle-establishmat, was main-³ Bombay Milliary tained here by the British government.⁴ Distant S.W. from Joudpore 119 miles. Lat. 25° 47', long. 77 ? 22'.

> BALOAMOODRUM, in the British district of Madura, presidency of Madras, a town 31 miles W. from Dindigul, 54 miles N.W. of Madura. Lat. 10° 25', long. 77° 34'.

> BALOTRA,1 in the Rajpoot state of Joudpore, a town on the route from Balmer to the city of Joudpore, and 62 miles S.W. of the latter. It is situate on the right bank of the Loonee, and on the high road from Joudpore to Dwarks, a celebrated place of pilgrimage at the western extremity of Guzerat. There is, consequently, a great thoroughfare of

BIC. Ms Doc. ⁹ Garden, Tobles of Routes, 189,

1 EIC Ms Doe. ⁸ Boileau, Tour ha Rajwars, 110,

811.

Disp. 19 Nov. 1845. E.I.C. Ms. Doc.

¹ Bolleau, Raj-Wara, 117, 218,

pilgrims and other devotees, and of those requisite to minister to their wants; so that the balaar is crowded with passengers, and filled with goods of various kinds. The dyeing and printing of calicoes is carried to some extent, and employs seventy or eighty small establishments; and embroidered velvet shoes are made in large quantities. The turnery in ivory and wood is remarkably neat. The inhabitants have 2,000 camels,² em- ² Bouleau, ut ployed principally in carrying to market the salt made at the neighbouring saline lake of Puchbudra. The surrounding country is fertile, having water everywhere at the depth of fifteen feet from the surface, besides that deried from the river Loonee, which in the rainy season has extensive inundations. , The town is supplied with good water from 125 wells, had with masonry., The population consists of 6,750 Hindoos and 525, Mussulmans.³ Lat. 25° 52', long. ³ 1d 225. 72° 21'.

BALOUN.-A river rising in lat 26° 41', long. 86° 22', in the Term or marshy lands at the base of the Sub-Himalaya range. At the distance of eight miles from its source, it flows over the northern boundary of the British district of Tirboot, and holding a course southerly for sixty miles, falls into the Gogaree in lat. 25° 50', long. 86° 16'.

BALOWAL, in the Sungurh district of the Damaun divi- BLO. Ms. Doc. sion of the Punjab, a town 60 miles N. of Deca Ghazee Khan, 70 miles S.W. of the town of Ders Ismael Khan. Lat. 30° 53', long. 70° 81'.

BALUMBA, in the peninsula of Kattywar, province of E.I.C. Ms. Doc. Guzerat, a town in the north-eastern quarter of the district of Hallar, and eight miles from the coast of the Gulf of Cutch. Distance from Ahmedabad, W., 139 miles : Baruda, W., 180. Lat. 22° 42′, long. 70° 30′.

BALUNG .-- A town of Bonei, one of the petty native states B.I.C. Ms. Doc. on the south-west frontier of Bengal, under the political superintendence of the government of India, distant N.E. from Sambulpoor 50 miles. Lat. 21° 42', long. 84° 46'.

BALWA -- See BAUTWA.

1

BALZORA, or BALCHORAH, I in the kingdom of Oude, E.I.C. Ms. Doc. a fort and trading station in the sequestered and ill-explored tract near the northern frontier, towards Nepal. It is situate

supra, 225.

225

in a low swampy island, formed by the great river of Nepal, which a short distance above the fort divides into two branches, discharging themselves about thry miles lower down, or farther south, into the Ghoghra. The fort is about ten miles south of the first mountain-range forming the southern boundary of Nepal, and the river is described as rushing down the steep brow with vast violence² and normal, and in time of inundation hurrying along uprooted trees and large stones. For two months every summer a mart is held at Balzora, the mountaineers bringing their native products to exchange for the wares of the plant. Distant N. from Lucknow 120 miles. Lat. 28° 39 long. 3' 12'

BAMAN VAL., ' or BUNYAWALA.—A village, with a Hindoo temple, in the Batish district of Debra Doon. Here was one of the stations for the series of small triangles in the great trigonometrical survey of the Himalaya. Elevation above the sea 2,220 feet.² Lat 30° 19, long. 78° 1'.

BAMBHOLA,' or L')MB()LA, in the native state of Kushengurh, in Raj, witana, a town 5.4 the route from Agra to Nusseerabad, 115 malger S.W. of former, 28 N.E. of latter. It has a bazanr, and water is abundant. Lat. 26° 27', long. 75' 12'

BAMBHORA, or BHANIBORA, in Bussahir, a fort in the district of Choosen, on a lafty summit rising about two miles north of the right back of the Pabur Elevation above the sea 9,844 feet. Lat 31° 14', long 77° 50'.

BAMINGOLAII, in the Brush district of Dinajepore, presidency of Bengal, a town 30 miles 8. W. from Dinajepore, 15 miles N E. of Maldah. Lat 25° 7', long. 88° 21'.

[•] BAMNEE — A town in the n the state of Hyderabad, or dominions of the Nizam, distant E. from Jaulnah 49 miles. Lat. 19° 47', long. 76° 41'.

BAMO MYO, in Burmah, a town situated on the left or eastern bank of the Irawaddy river, 174 miles N.E. of Ava. Lat. 24° 14′, long. 97°.

BAMOULLI, or BAMBOLEE, in the Bajpoot state of Alwur, a village on the route from Muttra to the town of

• Conjectured by Buchanan to be the Setiganga,¹ or White River; and called by Theffenthaler³ the Renar.

² Tieffenthaler, 1. 203.

 E I C. Ms. Doc. E L.C. Trigon. Surv.
 2 As. Res. xiv.
 350*-Hodgson and Herbert, Trigon Surv of Himalayas.
 4 E.I.C. Ms. Doc.

² Garden, Tables of Routes, 20.

E I.C Ms. Dor. E I C Trig Surv. As Res. xiv. 837*-Hodgson and Herbert,-Trigos. Surv. of Himaleya. E.I.C. Ms. Doc.

E I.C. Ms. Doc.

Oarden, Tables of Routes, 265,

⁻¹ Survey of Restern India, 11 200. ³ Beschreibung

Yon Hindustan, 1. 208.

Alwur, and 12 miles S.E. of the latter. Lat 27° 29', long. 76° 48'.

BAMOURI, or BUMBOUREE, 1 in the British district of 'E.I.C. Ms Doc. Pillibheet, lieutenant-governorship of the North-West Provinces, a police and trading-station on the route from Bareilly Sketch of kumeon. to Almora, and 42 m⁻les south of the latter. It is situate near the right bank of the Goula, or Bullea, which here passes from the mountains to the plain by an extensive ravine described by Heber² as "the gorge of a delightful valley, with woody moun- 2 Journ. in India, tains on either side, and a considerable river running through it, dashing over a rocky bottom with great noise and violence." The road, though a much-frequented channel of communication between the district of Kumaon and the 'ains, is, according to Heber,³ so difficult as not to be passable for horses ³ Ut supre, 475 accustomed only to the plain; and this unquestionable evidence is corroborated by that of Garden,4 stating the road to 4 Tables of It is Routes, 50. be indifferent, and intersected by several small streams. consequently viewed rather too favourably in the following passage in Hamilton : 5 " An excellent road, twelve feet wide, 5 East-India having been constructed with great labour and expense, Gazetteer, 1. 127. between Bamori and the fortress of Almora. This road is in some place out out of the solid rock, in others supported by parapet walls, winding round the face of a hill." Bamouri 6 As Res xv. has an elevation above the sea of upwards of 1,700 feet, Lat. App. u p. x.-29° 13', long. 79° 35'. 4 . Sec. 3

BAMRA .- See Bombra.

BAMSARU, in Gurwhal, a pass over a mountain proceed- *B.I.C. Ms. Doc. ing from the cluster of the Jumnotri peaks, separating the BIC. Trigon. Ganges from the Jumps. Its summit enters within the limit. of perpetual congriation, as a British party, which crossed it; at the end of Angust, found it then covered with deep. 3As. Res. ziv. snow² Elevation above the sea 15,447 feet. Lat. 30° 56', and Herbert, long. 78° 86'.

BAMUNGAON .- A town in the native state of Indore, B.I.C. Me. Doc. or the possessions of the family of Holkar, distant S.W. from Mhow 41 miles. Lat. 22° 6', long. 75° 20'.

BAMUNGAON -A town in the Rajpoot state of Boondee, BIC. Ms. Doce distant N.E. from Boondee 33 miles. Lat. 25° 46', long. 76° 5'.

BAMUNHATEE .- A town of Mohurbunge, one of the E.I.C. Ms. Doc. petty native states on the south-west frontier of Bengal,

Q 2

- 227

logical Journal.

Trigon, Surv. of Himalaya.

· BAM-BAN.

under the political superintendence of the government of India. Distant W. from Midnapore 80 miles. Lat. 22° 16', long. 86° 10

BAMUNWAS,¹ in the Rajpoot state of Jeypore, a town on the route from Agra to Nusserabad, 102 miles² & W. of former, 118 N E. of latter. It is Considerable size, has a bazaar, and water and supplies, except, firewood, are abundant. Lat. 26, 34', long. 76° 37'.

BANAAR, an offset of the Brahmapöotra river, leaving the parent stream opposite the town of Jumalpoor, in lat. 24° 51′, long 90° 4, and flowing in a southerly direction for 120 miles, to lat. 23° 37′, long. 90° 31′, where it i dis into the Dulasseree niver, about seven miles above r^{*} . junction with the Megna.

BANAGANPILLY, in the British descrict of Cuddapah, presidency of Madras, a town on the rest from Bellary to Guntoor, 90 miles E. of the former Lat 1529, long 75 17.

BANAIRA.—A town of Bappetter in the native state of Ooderpoor, distant N.E. from Conversion 88 miles. Lat. 25° 30', long. 74° 45'

BANAPOOR. A town in the native state of Berar, or possessions if the rajah of Nacpore, distant N E. from Nacpore 92 miles. Lat. 22° 10', long 78–14'.

BANAS¹ (Eastern).—A rive f bajpootana, rising on the western frontier of Mewar, amile is a choose of summits of the Aravulli range, five miles S.W of the station or encampingground of Saimur,² and in lat. 24° 47', long. 73° 25'. The word is significant in Senserit, and seens "Hope of the forest;" having been, according to the local legend, originally the name³ of a "chaste shepherdess, who, while disporting in the waters of this natural fountain, espeed to her horror an intruder gazing on her charms," and praying for aid to the guardian divinity of the place, was retamorphosed into the stream. Holding its course through Mewar, a little north of eastward for 120 miles, it is joined on the right side, and in lat. 25° 18', long. 75° 6', by the river Beris,^{4*} or Beruch,⁵ which rises in the Udaisagar, or lake of Oodeypoor, or at least

* Jacquemont," mistaking this river (Beris) for the Banas, states erroneously that the latter has its source in the lakes of Udalpur. Heber^{*} also mistakes the Beris for the Banas,

¹ E.I.C Ms Doc ² Garden, Tables of Routes, 21.

EIC Ms. Doc.

E I.C. Ms. Doc.

E I.C. Ms. Dog.

¹ E I C Ma Duo. As Res xviif part iii. ??--Hardle, Geology of Central India. ² Tod, Travels in Western India, 23.

⁸ Tod, ut supra, 24.

 ⁴ Tod, Annals of Rajasthan, 1 655.
 ⁶ Maicoim, Index to Map of Malwa, in v. Beeruch, 87,
 ¹ Voyage, vi. 406.

² Journ. in India, 11, 57,

BANASA.

issues from it. As this lake is 2,046 feet 6 above the sea, and 6 Malcolm, Index the Beris is little inferior in length to the Banas above the (Ooderpoor), size confluence, it may be concluded, on the supposition that the Dangerfield, in declivities of their respective channels do not vary, that the Gentral India, elevation of the latter is equal to that of the former, or about " 849, 2,000 feet above the sea. The route⁷ from Neemuch to Deesa, ⁷ Garden, Tables by Sirohi, ascends to the source along its course. Close to Nathdwara the river finally leaves the Aravulli range for the more depressed country of Mewar Tod," who visited it here, & Rajasthan, i. found "the stream clear as crystal, and of great depth; the banks low and verdant, and fringed with wood. It was a lovely, lonely spot, and well deserved to be consecrated by legendary tales. In ancient times, ere these valleys were trod by the mfidel Tartar, cocos auts were here presented to the genius of the river, whose arm appeared above the waters to receive them; but ever since some unhallowed hand threw a stone instead of a cocoanut, the arm has been withdrawn." Having received the Beris on the right, and a few miles beyond that confluence the Botaseri on the left, it continues its northeasterly course, receiving on the left, in lat. 25° 57', long. 75° 35', the river of Ajmer, and subsequently several torrents flowing from the territory of Jeypore in the rainy season. At the town of Tou's, in lat. 26° 12', long. 75° 55', and about 235 miles from its sprace, i's direction changes, first to southcast, and sweeping round the hills in which are situate the stronghold of Run. mbor," " falls into the Chumbul on the "Trenslator of right side, and in let. 25° 54', long 76° 50', after a total course Baber, Mem. 313, Note. of about 320 miles At Ton's its bed is about a mile wide, l'of ' Garden, Tables heavy sand, with a shallow narrow stream in the dry season. of Routes, 306. The route? of the British army under Monson, flying before " Thornton, Hist. Holkar, in 1804, lay across the river in this part of its course ; of British Empire and on the 22nd of Angust the stream was so swollen from flood as to be for two days unpassable for the army.

BANASA,' in Gurwhal, a village in the valley of the Jumna, 'EIC Ms. Doc. and seven miles below the source of that river. It is situate Lacoumment on the left bank of the Jumna, at the confluence of the Banass Voyage, iv. 80. torrent, and on a natural ledge of, rock, a series of which, in that part of the valley, rise over each other on the side of the mountain. According to Skinner,² the site is picturesque and ³ Excursions in sublime in the highest degree :-- "The scenery around is of the India, i 286.

App to Malcolm's

of Routes, 279.

Jacquemont,

229

mountains, about a hundred yards behind my tent, and from

3 As. Res. xiv. 141 -Hodgson, Surv. Jumna.

¹ B.I.C. Ms Doc.

² Journey from Madras, through Mysore, Canara, and Malabar, ili, 2 388, 385.

* Wilks, L 213

4 Buchanan, in. 884, 885.

E.I C. Ms Doc.

BANCANEER .- A town in the native state of Gwalior, or territory of the Scindia family, distant S.W. from Mhow 40 miles. Lat. 24' 13', long. 75° 14'.

I E-I C. Ms. Doc. . BANCOORAH, a British district within the territories subject to the presidency of Bengal, and having its name in 1 Hist, Sketches * Baunavaram of Wilks." 1. 219.

a cleft in one of them, from a height of eighty feet, falls a tremendous body of vater, without anything to break it: the river which it forms runs with great rapidity into the Jumna. This is the most magnificent spot imaginable." The Banasa³ of the Ganges and is at the confluence about two-thirds the size of the Jumna. In 1816, half the village of Banasa was overwhelmed and destroyed by the fall of a precipice. In the vicinity are numerous thermal springs, the waters of which are too hot to be borne by the touch Lat. 30° 56', long. 78° 27'. BANAWARAML^{1*} in the territory of Mysore, a town situate in a one open country on the side of a large tank,² which, when volted by Buchanan, was dry. Fevers are rife

here, arising from causes not apparent, seeing that the soil is dry and sandy. Here is a mud fort, which has at all times defied the hostilities of the Mahrattas, who repeatedly ravaged the surrounding country. It formerly belonged to a polygar or feudatory of the Jain persuasion, and the runns of his palace still occupy a considerable space, surround by a very high wall in good repair. After various viciesitudes, it was, in 1691,' taken in a night assault by Chika Deo, rajah of Mysore. Hyder Ali, in establishing his ascendancy over the posterity of that prince, made bimself master of Banawaram in the latter part of the eighteenth century. At the time of his making this acquisition, it is said there were about two thousand houses⁴ in the place, but most of the inhabitants were removed, with those of five other towns, to Nagapuri, which Hyder had recently founded in the vamity. The new town, however, being found extremely unhealthy, the surviving inhabitants, who had been drawn from Banawaram, were allowed to return home. Distance from Seringapatam, N.W., 76 miles; Bangalore, N.W., 100; Madras, W., 280. Lat. 13° 21, long. 76° 13'.

²³⁰

BANCOORAH.

common with its principal place. It is also called West Burd-It is bounded on the north by the British district Beerwan, bhoom, on the east by the British district Burdwan, on the south by the British district Midnapore, and on the west by the British districts Pooraha and Pachete. It lies between lat. 22° 53'-23° 46', long. 87°-87° 39', is 60 miles in length from N. to S., and 42 m breadth. The area? is 1,476 square, miles. 2 Parliamentary It is generally a level tract, yet with gentle undulations, and Return, April, including⁸ gradually towards the south-east, the streams all ³ Calcutta Gleanflowing in that direction. In the south and south-west parts in science, iii 129-Everest, the soil is a disintegrated granite, forming a coarse earth, rest. Geological Obsering on a slaty gneiss, which it covers to such a depth that the rock rarely appears. Under the surface, clay-ironstone, with latente, is common; and in such parts traces of a volcanic⁴ "Journ As Soc action may be observed. At Chatna, on the western frontier, Beng. 1842, pp. 7. 725-Hommay, is an insulated group of granite hills, and from them is a gra- Descript of Coal-field of the Dadual descent northwards to the valley of the Damoodah, where moodah Valley; is the great carboniferous and iron-ore tract, the most valuable and 1838, p 481part of which, at Raneegunje, in the north-western part of Remarks. the district, is now worked. The country in that part is in general of no great fertility, jungly and neglected. The surface having but a slight average elevation above the sea, and the situation being intertropical, the means of temperature is high. Sourd. As. Sor degree of the thermometer in January was 62°, the highest 67°; Register for 1883. the lowest in June 93°, the highest 97°. The amount of rain in the same year was 54 inches; in 1831 it was 69; in 1811 73 mches. The Hadjee river, a considerable torrent, touches on the district at its north-west corner, in lat. 23° 45', long. 87°11', and flows in a south-easterly direction for thirty-five miles, to Ilambazar, lat. 23° 36', long. 87° 36', forming the boundary between Bancoorah and Beerbboom. The Damoodah, running a course nearly parallel to that of the Hadjee, flows from the British district of Pachete, and entering this in lat. 23° 42', long 87° 11', holds through it a south-eastern course for twenty-five miles, and subsequently following the same direction for twelve miles more, it forms the boundary between this district and that of Burdwan, into which latter it passes in lat. 23° 15', long.' 87° 38'. Both streams are navigable for about ten weeks during the periodical rains of autumn, and are

ings in Science. vations.

Beng. 1842, pp. 724,

BANCOORAII.

6 Journ. As Soc. Beng. 1842, p. 228 —Homfray, Descript of Caalfields of the Damoodah Valley; and 1843, p. 660— Heatly, on Mineral Resources of India. then the channels⁶ for the conveyance of iron and coal to Calcutta and its vicinity. The communication, however, though quick, is precarious and difficult, and will shortly be superseded by a branch from the Calcutta failway, diverging from the main line in the vicinity of Burdwan, and proceeding to Raneegunje The Dalkisore, flowing from the British district Pachete, crosses the western boundary of Bancoorah in lat. 23° 16', long. 87°, and flowing by the town of that name, holds through the district a course in a direction easterly, or south-easterly, for forty-five miles, to a point in lat. 23° 5', long. 87° 34', where it passes the eastern frontier into the British district Burdwan.

The most important forest-trees r imerated as found in the district, are sal (Sharea robusta), ~ 1 the mowah (Bassia latifolia), the petals of the flowers of which form a palatable, and to some extent important article of diet, and distilled yield an ardent spirit, drunk to great excess by the lower orders of the people.

Of wild animals there are tigers, leopardy, bears, hymnas, jackals, foxes, wild swine, and some others of less importance.

The principal crops are rice, wheat, burley, gram (Cicer arietinum), and some other costs of pulse, oil-seeds, sugar-case, indigo, and cottor. Many of the esculent vegetables of Europe are, during the cool season, successfully cultivated by the European residents. A considerable portion of the territory, however, is covered by a growth of unprofitable jungle.

The population is stated at 480,000. Bancoorsh contains some Mussulmans, but the great majority are Brahminists, divided into numerous castes and classes.

The town of Bancoorah, the principal place, also Sunamuki, Bishenpore, Banneegunje, are noticed under their respective names in the alphabetical arrangement.

The only important educational establishment appears to be the government English school at the town of Bancoorsh. The number⁷ of pupils, by the latest returns, amounted to seventy-six.

Two great military routes traverse the district from southeast to north-west, from Calcutta to the upper provinces; one through Bishenpore, Oondah, and the town of Bancoorah; the other running in some measure parallel to the last-mentioned, but about twenty miles more to the north-east, and passing

⁷ App to Report from Commons⁶ Committee on Indian Territories, 1852, p. 327. through Burdwan, Caksa, and Mongolpore. There are also roads connecting the town of Bancoorah with Burdwan, Barrackpore, Midnapore, and Berhampore.

This district was formerly part of Burdwan The northern part was obtained by the British from Meer Cossim, in 1760,8 "Treaties with the the cession being confirmed by Shah Alum in 1765, at which 182. time the southern part vas also acquired from the last-named authority.

BANCOORAH.1-A town, the principal place of the dis- ' EIC. Ms. Doc. trict of the same name, on the route from Calcutta to Benares, 101 miles² N.W. of the former, and 327 S.E. of the latter. ³ Garden, Tables It is situate on the left bank of the river Dalkisore, has a of Routes, 165, 166, bazaar and a spacious public building for the accommodation of travellers. There is also a government English school, for the purpose of which a large airy building has been provided. It is under the management of a local commutee, consisting of eight members. The courses are English and Bengalee,3 coni- 3 Report on Public plising writing, arithmetic, history, algebra, geometry, and p 209. general literature.

Bancoorah is the sudder or principal station of the civil establishment, which consists of the ordinary European functionaries, judicial and revenue, with a considerable staff of native officials. There are a well-built gaol and hospital. The lines for the military are situate rather lot, and hence are rendered damp Formerly a regiment of native infantry was stationed here, but of late there have been only two companies. Distant SW. from Berhampore 115 miles.⁴ Lat. 23° 14', ⁴Garden, Routes, p iv. long. 87° 6'. ۰.

BAND .- A town of Bundelcund, in the native state of EIC. Ms. Doc. Tehree, distant E. from Tehree 15 miles. Lat. 24° 44', long. 79° 8'.

BANDA.I-A British distant in Bundlecuna, under the I-BIC Ma. Doc. lieutenant-governorship of the North-West Provinces, named from its principal place. It is bounded on the north by the* British district Futtehpoor; on the north-east by the British districts Futtehpoor and Allahabad; on the south-east by the territory of Rewah; on the south and south-west by some of the petty native states of Bundlecund; and on the west and north-west by the British district of Humeerpoor. It lies between lat. 24° 53'-25° 54', long. 80° 3'-81° 35', and has an

Native Powers.

² Caulley, Report on Ganges Canal, sect in 18. Bacon, First Impressions, 11. 417-421.

³ Transacta. of Royal As Soc i. 278—Franklin, Mem of Bundelkund ⁴ Id. 274.

⁵ Jacquemont, Voyages, iii. 442, Bacon, First Iinpressions, ii. 413. Journ As. Soc Beng, 1842, p 304 — Adam, Geology of Bundelound,

⁶ Franklin, ut supra, 375. Jour. As Soc. Beng 1842, p. S09 -- Adamps Geology of Bun4 delcund. 7 Jacquemont, ill. 427, 431, 432 Adam, ut supra, 407-403. ¹ Travels and Adventures, i sli1

¹ An. Res XV. Appendix, p. x.---Meteorological Journal, area of 2.878 square miles. The Jumna divides the district from the Doab, and forms its northern and north-eastern boundary for 130 miles, through the whole of which distance it is navigable² for craft of considerable burthen.* It first touches the district in lat. 25° 54', long. 80° 21', and leaves it in lat. 25° 17', long. 81° 32'. The Cane or Keyn either traverses or bounds the western part of the austur'. It passes to the westward of the town of Banda, and, proceeding northward, falls into the Jumna on the right side at Chilla Tara Ghat. Its total length of course from the point where it first touches the district to its confluence with the Jamna is about ninety-five miles, in no part of which is it navigable throughout the year,⁸ though in the rainy season small craft may proceed from the Jumna as high up as the town of Banda.4 The Runj or Baghin holds a course in some degree parallel to the Cane, but to the south-east of it, and like it fails into the Jumna. The Pysunnee, flowing on an average fifteen miles more to the south-east, has a similar course and termination. The bank of the Jumna, though of no great elevation, is bold,⁵ consisting in many parts of the calcareous substruce known throughout India as kunker. The elevation of the waterway of the Jamna at the north-western extremity, where it is highest, does not appear to have been determined.† The country extending west and south-west from the Jumna is an extensive alluvial plain, rising gradually towards the south-west and south, and terminated in those directions by the Bindacha' range, in which is cituate the celebrated hill-fort of Kalleenjur having a considerable elevation, but far inferior to that of some parts of the highest summits, which are 2,000 feet above th level of the sea.⁶ They generally are of primitive formation, -granite, syenite, or granitoid overlaid by trap or sandstone.

* Davidson mentions' that the hoats is which, during the season of low water, he navigated the Suma downwards from Calpee, were of 1,000 maunds, or about thirty-five tons burthen.

+ The elevation of Cawnpore on the Ganges, forty miles to the north of this place, and at the other side of the Doab, is stated by Prinsep' at 403 feet above the sea. The general elevation of the bed of the Jumna bounding the Doab is perhaps greater than that of corresponding parts of the Ganges.

The hills about Kalleenjur abound in iron-ore,8 so easily 8 India Rev Disp. reducible, that, notwithstanding the rudeness of the means employed by the native workmen, the metal in its earliest stage is sold at the mines for about three shillings and sixpence per maund of 80.1bs.9 It requires some further process, however, " Transactis. Roy. before it is fit for the general market. The soil of the level \$77. tract, which constitutes the greater part of the district, is a black friable earth, considered to be formed mainly of thedisintegrated basaltic rocks,¹ the remains of which may still be ¹ Journ. As Soc. Beng 1842, pp. observed in the hills. With this is mixed much decayed vege- 394, 401, 402. table matter, perhaps the accumulation of a long course of years from the debris of forests which formerly overspread this part of the country. "At present there are no forests,² nor 2 Transacts. Roy. any timber which could be turned to use on an enlarged scale; the jungle of the low lands, of which indeed there is too much, particularly in the native states consists generally of the wild jujube (Zizyphua jujuba) and wild carandas (Carissa carandas), with much gigantic swallow-wort (Asclepias gigantea), and other brushwood, which is convertible into no other use than to burn as manure or fuel." Among the hills, however, the bamboo abounds, and teak and most other Indian timbertrees grow, though but to a small size, and to up great extent. Much catechu is collected, the species of mimosa which yield as being abundant. The climate is productive of ague to Europeans, who sometimes can be freed from its attacks only by removal to purer air; but the natives enjoy at least the usual average of Lealth. The black soil of the plains is noted for fertility,8 producing in great abundance and perfection \$ 14. 278. wheat, barley, maize, millet of various corts, and pulse. Sugar , Report on the also, and indigo, are successfully cultivated; but of commercial Culture of Cotton crops by far the most important is cotton, for which the dis- ses, 419 tract is so celebrated 4 that the produce is distinguished in Report of Select Committee of commerce by the prefix of its name. It is mostly exported in House of Comits raw state by way of Calpee and Chilatara,5 on the Janna, India Produce, there being scarcely any manufacture, except of coarse cloth, 573. Royle, Productive dyed red with a colour obtained from the root of a plant called, Resources of Inda, 831-335. al (Morinda multiflora).⁶

Though part of the extensive tract called Bundlecund, the India, i 139 6 Royle, Bot. of district of Banda contains few Boondelas. The inhabitants Himalays, 238.

29 Dec. 4848.

in India, 159, mons on East-

² Cautley, Neport on Ganges Canal, sect ii 18 Bacon, First Impressions, 11. 417-421.

³ Transacts. of Royal As Soc L 278—Franklin, Mem of Bundelkund ⁴ Id, 274.

⁵ Jacquemont, Voyages, ni. 442. Bacon, First Inpressions, 11 413. Journ. As. Soc Beng 1842, p 304 -- Adam, Heology of Bundelcund.

⁶ Franklin, ut supra, 275. Jour. As. Soc. Beng 1842, p. 399 — Adamps Geology of Bund delcund. ⁷ Jacquemont, ii. 437, 431, 432. Adam, ut supra, 401-403 ¹ Travels and Adventures, i 311.

¹ As. Res xy. Appendix, p x----Meteorological Journal. area of 2,878 square miles. The Jumna divides the district from the Doab, and forms its northern and north-eastern boundary for 130 miles, through the whole of which distance it is navigable² for craft of considerable burthen.* It first touches the district in lat. 25° 54', long. 80° 21', and leaves it in lat. 25° 17', long, 81° 32'. The Cane or Keyn either traverses or bounds the western part of the distant It passes to the westward of the town of Banda, and, proceeding northward, falls into the Jumna on the right side at Chills Tars Ghat. Its total length of course from the point where it first touches the district to its confluence with the Jumma is about ninety-five miles, in no part of which is it navigable throughout the year.⁸ though in the rainy season small craft may proceed from the Jumna as high up as the town of Banda⁴ The Runj or Baghin holds a course in some degree parallel to the Cane, but to the south-east of it, and like it falls into the Jumna. The Pysunnee, flowing on an average fifteen miles more to the south-east, has a similar course and termination. The bank of the Jumna, though of no great elevation, is bold,⁵ consisting in many parts of the calcareous substruce known throughout India as kunker. The elevation of the waterway of the Jamna at the north-western extremity, where it is highest, does not appear to have been determined.† The country extending west and south-west from the Jumna is an extensive alluvial plain, rising gradually towards the south-west and south, and terminated in those directions by the Bindachal range, in which is cituate the celebrated hill-fort of Kalleenjur, having a considerable elevation, but far inferior to that of some parts of the highest summits, which are 2,000 feet above the level of the sea.⁶ They generally are of primitive formation," -granite, syenite, or granitoid overlaid by trap or sandstone.

• Davidson mentions' that the boats is which, during the season of low water, he navigated the Jumas downwards from Calpes, were of 1,000 maunds, or about thirty-five tons burthen.

+ The elevation of Cawnpore on the Ganges, forty miles to the north of this place, and at the other side of the Doab, is stated by Prinsep' at 403 feet above the sea. The general elevation of the bed of the Junna bounding the Doab is perhaps greater than that of corresponding parts of the Ganges.

The hills about Kalleenjur abound in iron-ore,⁶ so easily ⁸ India Rev Disp. reducible, that, notwithstanding the rudeness of the means employed by the native workmen, the metal in its earliest stage is sold at the mines for about three shillings and sixpence per maund of 80 Jbs.9 It requires some further process, however, 9 Transactis. Roy. before it is fit for the general market. The soil of the level As. Soc. ut supra, tract, which constitutes the greater part of the district, is a black friable earth, considered to be formed mainly of thedisintegrated basaltic rocks, I the remains of which may still be Journ. As Soc. observed in the hills. With this is mixed much decayed vege- 394, 401, 402. table matter, perhaps the accumulation of a long course of years from the debris of forests which formerly overspread this part of the country. "At present there are no forests,² nor ² Transacts. Roy. any timber which could be turned to use on an enlarged scale; the jungle of the low lands, of which indeed there is too much, particularly in the native states consists generally of the wild jujube (Zizyphus jujuba) and wild carandas (Carissa carandas), with much gigantic swallow-wort (Asclepias gigantea), and other brushwood, which is convertible into no other use than to burn as manure or fuel." Among the bills, however, the bamboo abounds, and teak and most other Indian timbertrees grow, though but to a small size, and to no great extent. Much catechu is collected, the species of mimosa which yield a being abundant. The climate is productive of ague to Europeans, who sometimes can be freed from its attacks only by removal to purer air; but the natives enjoy at least the usual average of Lealth. The black soil of the plains is noted for fertility,⁸ producing in great abundance and perfection # 16 278. wheat, barley, maize, millet of various sorts, and pulse. Sugar , Report on the also, and indigo, are successfully cultivated; but of commercial Outrure of Cotton crops by far the most important is cotton, for which the dis- see, 419. trict is so celebrated 4 that the produce is distinguished in Report of Select commerce by the prefix of its name. It is mostly exported in House of Comits raw state by way of Calpee and Chilatara, 5 on the Jamna, India Produce, there' being scarcely any manufacture, except of coarse cloth, ⁵⁷⁸. Royle, Productive dyed red with a colour obtained from the root of a plant called, Resources of Indta, 381-835 al (Morinda multiflora).6 -¢

29 Dec. 4848.

Beng 1842, pp.

in India, 159, ⁶ Sprv, Modern

Though part of the extensive tract called Bundlecund, the Indus, i. 139 6 Royle, Bot of district of Banda contains few Boondelas. The inhabitants Himalaya, 238.

7 Franklin, ut
supra, 280.
⁸ Bliott, Supple-ment to Glossary, 99.

⁹ Tieffenthaler, Beschrobung vom Hindustan, 179, ¹ Jour, As Soc. Beng 1843, p 1086 of Bundelkund. ² Parliamentary Return, 1801. ³ Stnistics of N W: Provinces, 1848, p 169

⁴ Act of the Goveroment of India,

No. 8. of 1848.

⁸ Aycon Abbery, ii 36 Periada, i. 66. Bird, Preface to Hist of Gujarat, 85-54.

Elphinstone, Hist. of India, L 556.

formerly had the character of "desperate thieves,"⁷ illustrating in this respect the proverb,⁸ that "one native of Bundlecund commits as much fraud as one hundred Weighmen."

Hence, too, the name of Dangaya, or Thiefland, as the distract is popularly denominated.⁹ The ordinary dualect of the country "is a mixture¹ of corrupt Sanscrit and perverted Persian, a kind of slurred and slovenly Oordoo,"

The population is officially stated to be $552,526^{\circ}$ Of this number $375,777^{\circ}$ are returned as Hindow agricultural, 142,309Hindow non-agricultural, 16,007 Mahomedans and others agricultural, and 18,433 of the like classes non-agricultural. The towns and willages are classed as follows: Number containing less than 1,000 inhabitants, 982; more than 1,000 and less than 5,000, 131; more than 10,000 and less than 50,000; one; making a total of 1,114.

Under the recent revenue-settlement of the Ivorth-West Provinces, the government demand on the lands of this district has been fixed for a term of yearly and is not liable to be increased until the year 1874.⁴

Notices of Bank, and Kalleenjur will be found in the proper places under the alphabetical arrangement.

The principal resides through the district are-1. From north to south, from Caun, ore, crossing the Jumna at Humeerpore, to the town of Banda, and continued thence in the same direction by a route which about twenty miles south of the town divides, one branch proceeding south-east to Kalleenjur, the other south-west to Adjyghur. 2. From Cawnpore to Banda town, nearly parallel to the former route, but a little east of it, crossing the Jumna at Chilatara. 8. From east to west, from Allahabad to the town of Banda, and thence continuing in the same direction to Kutha, and subsequently to Jhansi. 4. From north-west to south-east, from Calpec to the town of Banda. 5. From north to so th, from Banda to Janna, and thence in the same direction to Jubbulpore. 6. From north-west to south-east, from Banda to Rewa. 7. From north-east to south-west, from Banda to Saugor.

Possession of the tract comprised within this district appears to have been much contested in the struggles for dominion in Hindostan. In 1023 Kalleenjur was in vain besiegod⁵ by

^{*} Banda, in the pergunnah of the same name, 33,164 inhabitants.

Mahmood of Ghizni; but in 1196 it was taken⁶ by Koth-ood- ⁶ Ferishta, 1. 180. deen, an officer of Mohammed Sultan of Ghor. It seems to have been partially retained by the Patans, when most other parts of the possessions of Delhi had submitted to Baber, or his son Humaion; as the latter besieged7 Kalleenjur in 1532 7 Ferishia, ii 72. Its rajah probably aimed at independence; without success. as in 1545 he defended Kalleenjur against Humaion's Patan rival, the renowned Shir Shah, who succeeded in taking it, though mortally wounded in the attack; breathing his last at the moment of its capture.⁸ About 1735 the rajah of this part of Bundlecund transferred⁹ it by will to Bajee Rao, the Peishwa; and by the treaty' of Bassein in 1802, and the supplementary treaty of 1803, it was ceded to the East-Tr ha 2016, 267 Company.

BANDA, 1 the principal town of the district (North-West 'B.I.C. Ms. Doc. Provinces), and also of the pergunnah of the same name, is situate on the right side of the river Cane, or Keyn, which here is described as having " steep banks," sandy bottom, and usual " Carden, Tables depth of water from November to June from one and a hali to two feet " Its situation is rather striking at the fout of a hills " Journ As Soc. of red granite, attaining an elevation of three or four hundred fect above the plain; the figure being pyramidal, and divided at the top into smaller elevations, of which the central alone terminates with a pointed summit. " The appearance⁴ of the hill from below is singular and fantastic; huge masses of stone presenting themselves in every position, and seeming quite unconnected the one with the other; while the few shrubs growing out from between them serve as a contrast to the nakedness of the rock." The town is of considerable size, but straggling and ill built; the houses being of mud,⁵ though there is abundance of excellent building-stone procurable. The babitation of the nawaub, or titular prince of the place, is an exception; being at the time of Jacquement's visit, in 1830, new, spaceous, and built with solidity; but in vile taste, partly Indian, partly European; wretchedly furnished, and having a profusion of gross sculptures. This nominal prince* has, how-

* There seems great obscurity respecting his creed. The name Zoolficar Ally, as well as the title of nawaub, are both of Arabic origin," and consequently savour of Islam ; and by a writer, ' usually trustworthy, ' Mundy, the late nawaub was styled an "orthodox Islamite." He was, however, 131.

Price. Mahomedan History, 111. 719.

⁸ Ferishta, n. 124, Elphinstone, ii. 151. Price, in. 824 9 Duff, History of Mahrattas, 1 515. Pranklin, ut supra, Native Princes,

of Routes, 73.

Bengal, 1842, p 394 - Adam Geology of Bundelcund.

4 Adam, ut supra,

⁵ Jacquemont, Voyages, in. 338.

Sketches, il 127,

BAN.

⁶ Jacquemont, Bi. 489.

7 D'Cruz, 287.

⁸ Davadson, Travels in Upper India, i. 800,

⁹ Shakespear, . Statistics of North-West Provinces, 133

1 E.I.C. Ms. Doc.

² Garden, Tables of Boutes, 80. As. Res avill, 24-

89 Bengal and Agra Ouide, 1842, vol. H. part 1, 821

Gerard, Koonawur, table iii at end of roluma. Trans of Roy. As Soc 1. 347---Colebrook on the Setlej. Lloyd and Gerard, Tours in Himalaya, ii 27. E I C. Ms. Doc.

² D'Cruz, Pol. Relations, 60,

¹ Indus Pol Disp. 26 June, 1850. ever, an annual income equal to 40,000l, which his father, the late nawaub, is said to have expended in conviviality⁶ and genual enjoyment. This provision is secured to the family by an engagement? with the East-India Company, concluded in 1812. He has an armed force^{*} of 440 men, comprising infantry, cavalry, and artillery, dressed and equipped in imitation of the British troops. The cantonments of the latter are on the east or right bank of the river Cane; and though the site⁶ would appear primal face to be judiciously chosen on a calcarcous ground, well drained, it is found to be exceedingly unhealthy; so that few escape fever.

In a commercial point of view, Banda is considered a thriving place, being a great mart for cotton. The population amounted in 1847 to \$3,464.⁹ Distant S.W. from Allahabad 95 miles; N.W. from Calcutta 560; S.E. from Agra 190. Lat. 25° 28', long 80° 23'.

BANDA CHHOTA, or BANDA THE LESS,¹ in the British district of Banda, lieutenant-gow manager of the North-West Provinces, a village on the route from the towa of Banda to Rewa, six miles² S. of the former. Lat. 25° 24', long. 80° 25'.

BANDAIB. — A range of hills to the p. thward of the valley of the Nerbudda, commencing about lat. 24° 30′, long. 80° 49′, in a south-westerly direction. Its termination does not appear to be viry precisely ascertained. The formation of the range . is, according to Franklin, altogether of sandstene, horizontally stratified.

BANDAJAN.—A pass over the range of the Himalaya, forming the southern boundary of Koonawar. It consists of gness, and is covered with perennial snow, which extends in an unbroken sheet to the river Sipun, a depth of 1,200 feet. The summit of the pass is 14,854 feet above the sea. Lat. 31° 22', long. 73° 4'.

BANDE.—A town in the native state of Sawunt Warree, under the administration and control of the government of

a reputed descendant³ of the Peishwa, a Mahratta; and consequently, it may be inferred, a Brahminist.

* Upon the occurrence of the death of Zoolficar Ally in 1850, and the succession of this son, it was determined that the privilege of maintaining a military force should cease, and that the new rajah should be allowed to retain only a suitable retinue." Bombay, distant E. from Vingorla 13 miles. Lat. 15° 49', long. 73° 56'.

BANDERPOOR, 1* in the British district of Futtehpoor, 'ELC. Ms. Doc. lieutenant-governorship of the North-West Provinces, a town on the right bank of the Ganges, 869 miles² from Calcutta by ² Garden, Tables the river; 61 miles² above Allahabad; -82 miles S.E. of the of Routes, 162. town of Futtehpoor. Lat. 25° 48', long. 81° 18'.

BANDHUA HASNPOOR,¹ in the district of Sultanpoor, ¹ E.I.C. Ms. Doc. territory of Oude, a village with a fort five miles W. of Sultanpoor can't ament; 78.8 E. of Lucknow; 104 E. of Cawnpore; situate five miles S.W. of the right bank of the river Goomtee. A chief or petty rajah resides there, and, including his armed followers, Butter estimates² the population at 600, of whom ² Topegraphy of 100 are Mussulmans. . Lat. 26° 16', long. 82° 4'.

BANDOOGURH, in the territory of Rewa, in Baghelcund, BLC. Ms. Doc. a fortified post near the south-west frontier, and 60 miles S. of the town of Rewah. In the great MS, map of Bundlecund by Franklin, who had the most ample means of information, it is set down as situate on an eminence, having on the west a jhil or small lak, and on the north-east and south another, of horseshoe shap. Lat. 23° 41', long. 81° 6'.

BANDOBA.-A town of the island of Salsette, situate at the southern p sut, where the island is connected with that of Bombay by the causeway and arched stone bridge constructed by the local government from funds principally contributed by the Parsee merchant Sir Jamsetjee Jejeebhoy. Distant N. of Bombay Public Bombay fort nine miles. Lat. 19° 1', long. 72° 55'.

BANDRA, in the Rajpoot state of Joudpere, a village two Bostern, Rajwara, miles N. of the route from Balmer to the town of Joudpore, and 10 miles N E. of the former place. It contains 150 houses. Lat. 25° 52', long 71° 28'.

BANGA BAZAR, in the British district of Silhet, presi- EI.C. Ms. Doc. dency of Bengal, a town 22 miles W. of Silchar, and 41 miles. E. of Silhet. Lat. 24° 50', long. 92° 30'.

BANGALORE, 1 + in the tearitory of Mysore, a town, the 1 B I.C. Ms. Doc. principal place of the district of the same name, and the chief station of the British military force in the territory, is situate of Map of Hin-

* "Monkey's town ;" from Bandar, "monkey," and Pur, "town;" or Thornton, Hist. of perhaps "port town ;" Bandar signifying also a "port."

+ Bangaluru of Buchanan ; Bangalore generally of the British writers.1 Wilks, Historical

289

. Oudh, 117

Diap 23 Aug 1843, Id. 18 Oct. 1847.

217. H

¹ Rennell, Mem. doostan, 187. British Empire in India, ii 246. Sketches, i. 55.

BANGALORE.

² Report on Medical Topography and Statistics of Mysore, 43 ³ Buchanan, Narnt, of Journ, from Madras, titrough Mysore, Canara, and Malabar, 1 44. ⁴ Report, ut supra, 52

⁵ Heyne, Tracts on India, 85.

⁶ Antiquities of India, part li. Nos. 5, 6. on a high ridge of primary formation, the rock being generally granite² or gneiss. The fort, of an oval ground-plan, constructed of strong masonry, with round towers and powerful cavaliers, was nearly dismantled⁸ by Tippoo Sultan, on his finding it incapable of resisting the assault of a British army; but in 1802 it was put in thorough repair by Purneah, the minister of the rajah of Mysore.⁴ The palace of Tippoo Sultan, within the fort, is a large building of mud, yet not ill constructed. After the overthrow of that chief, it was occupied for the purpose of barracks until the cantonments were laid down in 1809. The town is tolerably well built, has a good bazaar, and is inclosed by a wall, a ditch, and a broad f nce of thorns and bamboos. There is a manufacture of silk here; but that of cotton is the most important, Laving been calculated at one period to employ 5,000 looms.⁵ There are numerous Brahminical temples, many of them in a splendid though peculiar style of architecture, of which no technical account appears to have been anywhere given; but their growral aspect is admirably depicted by Daniell.⁶ The present importance of the place results from its being the localit, of the great British military establishment for the territory of "vscre. The cantonment, on an elevated ridge of ground, running longitudinally east and west, and sloping north and south, is nearly two miles and a half in length, and one mile in breadth. It is two miles east of the fort. The dragoon barracks consist of eight ranges of buildings, parallel to each other, and one hundred and twenty-six feet apart, each extending two hundred and twenty-four feet in length, forty-three in breadth, and being twelve in height, all tiled, and built of brick, and the whole inclosed by a wall of the same material, nine feet high. The European infantry barracks are sufficient for eight hundred The native troops live in huts; the officers in detached men. bungalows or lodges, the compounds or inclosures of which are separated from each other by hedges of aloes or euphorbis; and the profusion of planting, though perhaps carried to an insalubrious excess, gives a delightful appearance to the cantonment, strikingly contrasted with the bare aspect of the surrounding country. The gardens produce the usual vegetables of Europe in great abundance, and the products of the flower-garden are remarkably varied, vivid, and luxuriant. 240

BANGALORE.

Water is good and abundant, there being eight large tanks in and about the place, besides several of smaller dimensions. "Bangalore7 may be considered one of the finest climates in 7 Report, ut India, being cool and pleasant throughout the greater part of the year. The sun is generally powerful; but in the shade and in the house it is always cool. The mornings and evenings during. the months of October, November, December, January, and part of February, are cold, and blankets are indispensably necessary at night. The mornings in these months, particularly December and January, are often moist and chilly ; there is generally much fog, or the clouds approach so near as to rest on the surface of the carth ; and there are likewise heavy dews. March, April, and May, are somewhat disagreeable, in consequence of the prevalence of strong dry winds, which raise clouds of dust; but the nights are seldom oppressive, even in the hottest seasons. In April and May there are sometimes what are called mango-showers; but these are very uncertain, and frequently fail altogether. About June the south-west monsoon commences, the approach of which is known by clouds collecuiz for some time before the rains commence. June, July, and August constitute the wet season. The monsoon months are very agreeable when the sun is obscured; but should the sky he but partially overcast the heat often becomes intense, from the refraction and concentration of the sun's rays." The temperature, as compared with the latitude, is wonderfully molecrate, as, during six years, from 1820 to 1825 inclusive, the maximum of fleat⁸ in but two instances exceeded * 1d. 63, 64. 90°: those were in April, when it reached to 92°, and in May of the same year, 93°. The minimum during the same number of years was 61°, which occurred in December, 1824. Such equability of temperature is perhaps surpassed nowhere on the globe, except in some elevated parts of equipoctial America; and results probably from the influence of the vast oceans on the east, south, and west. The low maximum of temperature must mainly depend on the considerable elevation; which is estimated at 3,000 feet* above the level of the sea. The race-

3 14, 389.

241

supra, 59.

^{*} According to official report, Savendroog, eighteen miles west of Ban- 1 As. Res. x. 382-galore, is 4,004 feet 1 above the sea, Bonnairgotta,2 twelve miles south of Lambton, Trigon. Baugulore, 18 4,004 foet. above the sea, Donnairgotta, tweive mitter south of Operations in Sangulore, 8,305, so that there is no improbability in assigning to the Peninsula, Peninsula, cantonment an elevation of 3,000 feet.

BANGALORE.

course on the south-east side of the cantonments is an elevated piece of ground, a mile and a half round. Of European places of worship, there are the Episcopal church,9 a Wesleyan chapel, and a chapel belonging to the London Missionary Society.

Bangalore, from time immemorial, was a place of importance ; but the foundation of the present fort was laid by a descendant! of Kempe-Goud, a husbandman of the neighbouring country, who, probably in the sixteenth century, had left his native village to avoid the tyranny of the wadevar of that place, and settled on a spot a few miles to the north of Bangalore. To the peaceful occupation of a farmer be added that of a warrior, and his first exploit was the conquest of this place, where, and at Savendroog, his family subsequently erected fortresses. Bangalore, with other possessions, was, however, wrested from them by Beejapore. Somewhat later we find it enumerated among the jaghires of Shahpe,² father of Sevajce, the founder of the Mahratta sway; and at an corly period of his career in the service of the Becjapore state, that adventurer seems to ³ Wilks, ut supra, have fixed his residence there.⁸ It appears to have passed into the possession of Vencojee, one of the sour of Shabiee ; but he _ having occupied Tanjore, deemed Bangalore too distant, especially under the circumstances of the times, to be safe. He accordingly, in 1687, entered into a Lugain for its sale⁴ to Chick Deo, rajah of Mysore, for this-o-lacs of rupees; but before it could be completed, Kasim Khan, commander of the forces of Aurungzebe, marched upon the place, and entered it almost without resistance. This event, however, had no other result than to transfer the stipulated price from one vender to another; for that general, not coveting the possession, immediately delivered it over to Chick Deo, on payment of the three lacs. In 1758, Nunjeraj, the powerful minister of the rajah, caused Bangalore to be granted, as a jaghire or fief. to Hyder Alı, afterwards usurper of Mysore, who greatly enlarged and strengthened the fort, which in 1760. on his expulsion from Seringapatam, served as his refuge from destruction.⁵ In 1791 it was stormed⁶ by a British army, commanded by Lord Cornwallis. Distance direct from Seringapatam, N.E., 71 miles; Mangalore, E., 185; Bellary, S., 155; Madras, W., 185. Lat. 12° 58', long. 77° 38'.

9 Madras Eccles. Disp 19 March, 1844.

Wilks, Historical Sketches, 1 65

⁹ Duff, Hist, of Mahrattas, 1 281.

1, 78,

4 Id. 1, 91, 92,

⁵ Id i 490. 8 Id. H. 129.

E.I C. Ms. Doc.

BANGAON, in the British district of Shabjehanpoor,

lieutenant-governorship of the North-West Provinces, a town 29 miles S.W. from Shahjehanpoor, 18 miles N. of Furruckabad. Lat. 27° 39', long. 79° 38'.

BANGAON, in the British district of Nuddea, presidency E.I.C. Ms. Doc. of Bengal, a town on the route from Calcutta to Jessore, 39 miles N.E. of the former. Lat. 23°, long. 88° 50'.

BANGARAH, one of the numerous outlets by which the Ganges discharges its waters into the Bay of Bengal, Lat. 21° 50', long. 89° 42'.

BANGERMOW, in the territory of Oude, a town on the 'EIC. Ms. Doc. route from Lucknow to Nanamow Ghat, 43 miles W. of the former, four E. of the left bank of the Ganges. Lord Valentia² 2 Travels, 1. 184. describes it, at the beginning of the present century, as " prettily situated on a small rise, surrounded with mangotopes [groves], and a nullah [rivulet] running close to it;" and adds, "this place has the appearance of having formerly been more considerable than it now is." Tieffenthaler," who "Beschreibung saw it about thirty years earlier, describes it as a place of some 1, 192. extent, having many houses of brick, built on sandhills, mostly deserted and falling to pieces, and a quadrangular mud fort, of no strength, situate on the south-west of the town. He mentions that the revulet which flows by it bears the name of Caliani; but probaby confounds it with the Kali Nadi, the course of which hes on the other side of the Ganges. Baber⁴ . Memours, 380, represents it as situated on the banks of a pool. Distant N. from Cawnpore, by Nanamow Ghat, 47 miles. Lat. 26° 53', long. 80° 16'.

BANGHEYA .- A town in the native state of Nepal, dis- E.I.C. Ms Doc. tant N.W. from Khatmandoo 230 miles. Lat. 28°, 55', long. 81° 46'.

BANGSEE .- See BANSES.

BANGUNGA, * a river rising in the territory of Nepal, ' E.I.C. Ms. Doc. from a source which, though as yet unexplored, is probably in about lat. 27° 43', long. 82° 55'. It takes a southerly course, and in lat. 27° 25', long. 83°, crosses the northern frontier of the British district of Goruckpore, through which it continues its southerly course for twenty-three miles, and joins the Booree Rapti on the left side of the latter. It is probably the greater

* According to Buchanan, " "arrow river ;" probably from Ban, "arrow," " Survey of and Ganga, "river." 248 в 2

Bastern India, 11. 310.

on Hindustan.

of Bangunga. The confluence is in lat. 27° 13', long. 83° 3'; and below it the united stream has a channel² a hundred

yards wide, with a considerable volume of water, scarcely fordable even in the dry season. Above the confluence the Bangunga is navigable, and a considerable quantity of timber is

BANGUNGA.^{1*}-A river rising near the north-western

frontier of the Bajpoot state of Jeypoor, in about lat. 27° 30', long. 76° 10'. For a considerable distance it is merely a channel for water in the rainy season, and quite dry at other times. Jacquemont,² who crossed it thirty miles east of its

commencement, found it totally without water in February.

Near the same place it is crossed⁸ on the route from Muttra to

Nusseerabad, and is found to become dry soon after the cessation of the rains. At Maunpoor, eighty miles from its source, it is described by Boileau,⁴ after the commencement of the

rainy season in August, " with a channel 600 yards wide, and

nearly dry." Forty miles lower down, the same traveller," a few days later, found it, after heavy rains, fordable for camels. Twenty miles beyond this point it is joined by the torrent Gumbeer, and thence is called generally by the latter name. Thirty-three miles to the east of the junction, and 173 from its source, it is crossed on the route from Agrs to Gwalior, and even at that point has only a small rill of clear water in the dry season; but its sandy bed, 130 yards wide, indicates

² Buchanan, ii. 310,

¹ E.I.C. Ms. Doc.

floated down by it.

² Voyage, vt. 865.

⁸ Garden, Tables of Routes, 269.

⁴ Rajwarra, 169. Garden, ut supra, 268.

⁵ Rajwarra, 161.

⁶ Garden, Tables of Routes, 22.

Boil...., So.

miles. It is sometimes called the Ootungun. BANGURSIR, in the Rajpoot state of Jessulmer, a village on the route from Bahawulpoor to Bap, and 120 miles S.E. of the former. It is situate two or three miles from the eastern frontier, towards Bikaneer, and contains about eighty dwellings, dispersed around a small defence, which can be scarcely deemed a fort, consisting merely of a house on a small eminence,

that the body of water may be considerable during the rains.

Its final discharge is into the. Jumna, on the right side, in lat. 27°, long. 78° 32'; the total length of channel being about 220

¹ As. Res. riv. 456-Wilford on the Ancient Geography of India.

• According to Wilford, describing an old bed of the Ganges, and now deserted by the stream, "Bansganga,¹ or the Reed River; because when th Ganges, or any other river, foreakes its old bed, this old bed and its bank are soon overrun with bana, or reeds, which form numberless thickets."

inclosed with a wall of mud and bushes, and having a gateway and two bastions. The heat at this place is very great before the setting in of the periodical rains at midsummer. Boileau gives the following memorandum on this point: "Thermometer on the table in my tent on Saturday, 9th May, 1835, at nine AM, 101°; at noon, 120°; at one PM., 123°; at two P.M., 119°; at three P.M., 116°; at four P.M., 113°; at five P.M., 111°, and at six P.M., 105°; so that the average heat for nine successive hours was nearly 113°; the minimum being * 101°, and the maximum 123°." Bangursir is in lat. 27° 59', long. 72° 34'.

BANIA CHUNG, in the British district of Silhet, presi- E.I C. Ms. Doc. dency of Bengal, a town 83 miles N.E. from Dacca, and 40 miles S.W. of Silhet. Lat. 24° 32', long. 91° 22'.

BANIHAL, in the Northern Punjab, is a past over the mountains of the same name, bounding Kashmir on the south, The formation is a mygdoidal trap. The ascent is much more considerable on the southern than on the northern side, where it descends into Kashmir, which country has a greater elevation than that part of the Punjab lying to the south. Though by no means the highest, being but 8,500 feet above the sea, it is one of the most difficult passes into Kashmir, and is seldom attempted with horses, though Vigne¹ passed it in that way. 1. 354. Forster² entered Kashmir on foot through this pass. The Von Hugel, Kaschnir, h. 169, pergunnah, or district, also bears the name of Banihal. 33° 21', long. 75° 20'.

BANKEE .- A town in the native state of Oude, distant BIC. Ms. Doc. N E from Lucknow 83 miles. Lat. 28° 4', long. 81° 43'.

BANKOTE, in the British district of Rutnagherry, pre- ' E.I.C. Ms. Doc. sidency of Bombay, a town with a small haven, at the mouth of the river Savitree. Fort Victoria, situate on a high barren hill of red colour, is on the south side of the entrance. On the north side is Harissa Hill. The anchorage is in five² Horsburgh, fathoms low water, abreast of the fort. Bankote is 68 miles India Directory, S. of Bombay. Lat, 17° 58', long. 73° 8'.

BANKY, one of the native mehals in the district of Cuttack, presidency of Bengal, paying an annual tribute of 4,1621 Parliamentary rupees to the British government. Its centre is in lat. 20° 18', Return, April, long. 85° 35'.

BANMOWTEE, or BUROTI, in the British district of EIC. Ms. Doc.

245

Lat. 172. ² Journey Beng. Eng. i. \$18.

Allyghur, lieutenant-governorship of the North-West Provinces, a village on the route from Mecrut to Muttra, and 39 miles N.E. of the latter. The road in this part of the route is good, the country open, with a sandy soil partially cultivated. Lat. 27° 59', long. 77° 55'

1 E I.C. Ms. Doc.

² Journey from Madras, through Mysore, Canara, and Malabat, ni. 230.

E I.C. Ms. Doc.

1 E I.C. Ms. Doc.

² Garden, Tables of Routes, 54.

¹ Pol, Disp. 10 Bombay, dated 15 May, 1850. 1d. 11 Aug. 1852, BANNAWASSI,¹ in North Canara, within the territory subject to the presidency of Madras, a town once of much celebrity, but subsequently greatly decayed, and represented by Buchanan,³ at the period of his visit half a century ago, as containing not more than three hundred houses, with a population of about two thousand. Here is a temple of Siva or Mahadeva, which had formerly very large endowments, and although a very mean building, was kept in good repair and very much frequented. Distance (direct) from Soonda, S.E., 20 miles; from Bombay, S.E., 840; Madras, N.W., 370. Lat. 14° 33', long. 75° 5'.

BANOULI.—A town in the native state of Hyderabad, or dominions of the Nizam, distant N. from Hyderabad 109 miles. Lat. 18° 50', long. 78° 5'.

BANS,¹ in the British district of Kumaon, lieutenantgovernorship of the North-West Provinces, a village on the route from Almora to Petoragarh, and 43² miles N.E. of the former. There is encamping-ground near the village, but supplues must be collected from the neighbouring country. Lat. 29° 40', long. 80° 13'.

BANSDA, or BAUNSDA .- A petty native state, under the political superintendence of the government of Bombay, through the governor's agent at Surat. It is bounded on the west and north by the British collectorate of Surat ; on the east by the Daung; and on the south by the native state of Dhurrumpore. It extends from lat. 20° 35' to 21°, long. 73° 8' to -73° 28', and contains an area of 325 square miles, and a population of 24,050. During the minority of the young chief, ' the management of the district was assumed by the British government, and under its auspices considerable improvement! has taken place, both in regard to the increase of revenue and the dominution of crime. The British officer in charge was also assiduous in training the young rajah to such habits of business as might fit him for the administration of his affairs, when it should become expedient to intrust it to him. The 246

present amount of revenue² is 47,000 rupees, or 4,700*l*. per ³ EIC. Ms Doc. annum, subject to the deduction of 7801. per annum for chouth, States. or tribute, to the British government, which was transferred to it by the Peishwa in 1802, under the treaty⁸ of Bassein. ³Clune, Itinerary A small military force 15 kept at the cost of the chief, but it Treaties with is not superintended or controlled as to discipline by the Native Princes, British government. The town of Bansda, distant from Surat, .S E. 45 miles, is in lat 22° 44', long. 73° 25'.

BANSEE, or BANGSI,¹ in the British district of Goruck- 'EI.C. Ms. Doc. pore, lieutenant-governorship of the North-West Provinces, a town the principal place of the pergunnah of the same name, is situate on the river Raptee, having there a channel 200² Buchanan, Surv. yards wide, with low banks, inundated to great extent during of Eastern India, 1 the rainy season. Buchanan,⁸ describing the town at the time s in sec. of his survey, forty years ago, mentions that the rajab, or petty native chief, occupied the northern bank, and the officers of government' the southern, and adds, ""The rajah's present abode consists of several mud-walled quadrangular towers of two stories, and covered with roofs somewhat after the Italian fashion. These towers are joined by huts of one story, with windows towards the interior. Before the principal gate is an area through which the street passes, It is surrounded by mud buildings, some of them two stories high." The rajah had formerly his residence on the south side of the river, and 'Buchanan, H. extensive runs of the buildings are still there; but he was ³⁹⁸. · frightened from it by some superstitious terror respecting the imagined ghost of a Brahmin Buchanan⁵ styles Bangsi a & Id ib. very sorry place.6 It has, however, a market, and 600 houses, 6 Ut supra, soc. and allowing six persons to each, the population may consequently be estudated at 8,600. Distant N. from Benares 130 miles, N.E. from Allahabad 136. Lat. 27° 7', long. 82° 58'.

BANSEE, in the British district of Allahabad, lieutenant- EIC. Ms. Doc. governorship of the North-West Provinces, a town 23 miles 8. of Allahabad, 51 miles E. of Mirzapoor.' Lat. 25° 4', long. 81° 50'.

BANSKERA .- See BAUSHKEBA.

BANSRORE, or BYNSRORE, in the territory of Kota, in 'BIC. Ms Doc. Rajpootana, a fort situate² in the angle of .confluence where * Tod, Annals of the river Bhamuni falls into the Chumbul. Its site is the Rejasition, ii. 650. summit of a great rock, from 300 to 700 feet above the average

Stat. of Native

height of the surface of the water in the river, which is here 500 yards wide, and even in the dry season forty feet deep. The stream is very rapid and violent, there being a fall of between thirty and forty feet above the fort, and another of equal depth below. The base of the rock is washed on all sides except the north, and is there only accessible; but the rock has been artificially scarped. The fort, however, could without much difficulty be reduced by shells; and even before the introduction of artillery, was taken by Alauddin, the Patan sovereign of Dolbi, who reigned from 1295 to 1316. Distant direct from Kota, S.W., 22 miles; from Oojein, N., 127. Lat. 24° 58', long. 75° 36'.

E I.C. Ms. Doc.

BANSWADDY.—A town in the native state of Hyderabad, or dominions of the Nizam, distant N.W. from Hyderabad 81 miles Lat 18° 23', long. 77° 57'.

BANSWARBA.—A petty Rajpoot state in the western quarter of Malwa, bordering on the province of Guzerat, and politically under the Governor-General. It is bounded on the north by Dongurpoor and Oodeypoor, or Mewar; on the northeast and east by Pertaubgurh; on the south by the dominions of Holkar and Jabooa; and on the west by the Rewa Caunta. It extends from lat. 23° 10' to 23° 48', and from long. 74° 2' to 74° 41'; it is about forty-five miles in length from north to south, and thirty-three in breadth from east to west, and has an area of 1,440 square miles.¹ The population may be assumed at 144,000.

The ruling family of this petty state is a branch of that of Oodeypoor.² It was dependent on the empire of Delhi until the ascendancy of the Mahrattas, by whom it was fearfully oppressed. In 1812 the ruler of this principality made overtures to the British government, and sent an agent to Baroda with the draft of a treaty, offering to become tributary, on condition of the expulsion of the Mahrattas. The agent was referred to the British authorities at Delhi, to whom he was subsequently accredited by his master; but the negotiation seems to have slumbered, for it was not till 1818 that a treaty was concluded. With the treaty thus negotiated the chief was dissatisfied, and about two months afterwards it was replaced by another. Most of the articles in this, the existing treaty, are of the usual charactes; but the advice of the British

¹ Journ As Soc. Beng. 1889, p. 1 490.

² Treaties and Engagements with Native Powers of Asis—Calcutts, 1845, i. 695. Sutherland, Sketches, 108, 109.

BANSWARRA.

government was to be followed in settling the affairs of the principality: the British government was not only to defend the country from external attacks, but also, if necessary, to afford to the chief aid in reducing his refractory connections and relations to obedience. The chief stipulated to pay tribute to the British government, increasing annually as the territory should recover its prosperity, till it should attain the amount deemed by that government adequate to the charge of protecting the country, provided that it should never exceed threeeighths of the revenue. In 1819 the tribute of the first year was fixed at 7,000 rupees; that of the second at 20,000 rupees; and that of the third at 25,000 rupees. The revenue of the country was in the year following estimated at 207,860 rupees,⁸ ³ Malcolm, Index of which rather more than 100,000 rupees were appropriated to Map of Malwa, to the rajah; something less than that sum fell to the thakoors, or nobles, and the remainder was applied to purposes considered religious. In 1824 the tranquillity of the country was secured by the suppression of the Bheels and other plunderers by whom it was infested; a measure of the greatest importance to the prosperity of the country. In 18254 the revenue 4 Sutherland, ut had reached 300,000 rupees, and according to the report of the political agent, would have been much greater but for the vices and unsconduct of the ruler and his favourite minister, whose attainments in profligacy were so nicely poised that the British representative found it difficult to say which was the more unworthy. The amount of tribute paid in 1824 was 33,000 rupees; for 1825 it was fixed at 34,000 rupees; and for 1826 at 35,000 rupees, which was the amount formerly paid to the Mahrattas. No increase was to take place until 1832. In 1829 Captain Spears proceeded to Banswarra to effect certain necessary reforms, in the course of which a certain officer of police was dismissed. After repeatedly importuning the good offices of the British agent, which that functionary deemed it proper to withhold, the wretch formed the design of destroying the man who stood, as he believed, between him and profitable employment; and the crime was effected through the instrumentality of a Mahomedan servant. No doubt, it is said, existed as to the guilt of the accused parties, yet they were sentenced only to transportation; probably because the evidence against them was altogether circumstantial. ' Even this

supra, 108.

BANSWARRA.

lenient punishment the principal criminal found means to elude, having succeeded in making his escape on the way to Bombay. In 1831 the tribute was fixed for a period of five vears at 25,000 rupees, a sum falling far short of the threeeighth share to which, under the treaty, the British government was entitled if it should be deemed necessary to require it. Moderate, however, as was this charge, it was not paid with regularity. Neither the rawul nor his minister paid the slightest attention to anything but sensual enjoyment. The Bheels and other maranding classes, now totally unrestrained, again indulged their lawless habits, not only within Banswarra, but by committing the grossest acts of outrage in the neighbouring In 1835,5 a large balance was due to the British states. government for tribute, nearly the whole of the revenues of the country having been expended by the thief and his minister in wasteful extravagance and shameless debauchery. The reiterated exhortations of the British agent, Colonel Spiers,* for a reform of the administration, had been wholly disregarded, and his demands for the restoration of plundered property were in the same manner unbeeded. Strong remonstrances on the part of the British government were made, and the consequences which must follow perseverance in the reckless course pursued by the rawul and his minister, distinctly pointed out. Some effect was thereby produced ; part of the arrears of tribute were paid; the minister was dismissed, and an arrangement was made with the rajah of Pertaubghur for co-operation in the suppression of plunderers. The career of the prince whose misconduct had given rise to the evils thus sought to be abated, was not long protracted; and his death raised the question, often productive of confusion in Oriental states, of the right to the succession. He left no direct male heirs; and females in Rajpoot states have no claim to succeed. The difficulty, however, was happily got over without disturbance. The chiefs were called together, with the sanction of the political agenf, and proceeded in conformity with usage, as Id. 18 Jan 1840. was understood, to an election. The result⁶ was the installa-

* Pol Disp. to India, dated 24 Jan. 1838, No. 7.

^{*} It is scarcely necessary to caution the reader against being misled by the similarity of the name of this officer to that of another, whose tragical fate is related a few lines previously. The dates will show that they were two persons.

tion of Bahadoor Singh, a member of the family, who it appeared had in all respects the best claim.

The tributary thakoors of this state are thirty-three in number, and their forces, with those of the state, amount to 7 EIC. Ms. Doc. about 525,7 inclusive of the military police establishment.

The practice of suttees has been recently abolished in Ban- " Pol Dusp to swarra.

BANSWARRA, 1* on the route from Mhow to Deesa, 123 ' BIC. Ms. Doc. miles² NW. of the former, 178 SE. of the latter, a town the ³ Garden, Tables principal place of the small Rapport state of the same name. It is situate eight miles west of the left bank of the river Mahye, and has a rampart⁸ inclosing a considerable area; much, ⁸ Heber, Nare. of however, of the inclosed space being occupied by gardens. The palace, or residence of the rawul or chief, is a large, turreted, battlemented building, on a rising ground overlooking the town, and near a beautiful tank overhung with trees, access to the water being gained by a fine ghaut, or flight of steps. Within the town are some handsome Hindoo temples and an extensive bazaar. The majority of the inhabitants are Brahminists, but there is a considerable number of Mussulmans. Distance direct from Neemuch, SW., 76 miles; from Nusserabad, S., 200; from Oojien, N W 91; from Bombay, N.E., 830; from Agra, S W., 350. La 30', long. 74° 24'

BANTER,1 in the district of Bainswara, territory of Oude, 1 E.I.C. Ms Doc. a town five miles N.E. of the left bank of the Ganges, eight mild E. of Cawnpore, 38 SW. of Lucknow. Butter² esti- * Topography of mates the population at 5,000, of whom 150 are Mussulmans. Lat. 26° 29', long 89 32'.

BAONEE, or BOWNEE, in Bundelcund, a jaghire or 'R.I.G. Ms. Doc. feudal possession held under the East-India Company. It is inclosed on all sides by the British territories, except on the south-eastern corner, where it adjoins the small state of Behree, and lies between lat. 25° 54'-26° 7', long. 79° 44'-80° 1'. Its length from north to south is about fifteen miles, and its breadth is of similar extent. Its area is stated to be 127 miles, and it "is estimated to contain fifty-two villages," with a " De Cruz, Sketch population of 18,800 souls, and to yield a revenue of one lac 39. of rupees (10,0001) per annum." It was originally granted about the middle of the last century to-Ghaziud din Khan, at Hist. of Gejarat,

* Banswala of Briggs's Index ; Branswarah of Ab Mohamed Khan. 251

Statistics of N. States. India, dated 21 Feb 1849.

of Routes, 251,

Journey, ú. 89.

Oudh, 117.

translated by Burd. p. ni.

³ Elphinstone, Hist. of India, ii. 627. Scott, Hist. of Successors of Aurungzebe, in Appendix to Hist. of Deckan, ii 230. ⁴ E I C. Ms Doc. Stat. of Native States. ⁵ Sect. 69.

Boileau, Tour in Rajwara, 30, 196. one time the vizier⁸ of Alumgir II., emperor of Delhi, by the Peishwa. The grant was confirmed by the British government on obtaining possession in 1802, and the Mahomedan descendant of the original grantee still holds the jaghire. He resides at Calpee, and maintains fifty horse and 300 foot.⁴ In the large map⁵ of India published by Horsburgh, 1827, it is denominated "Bownie of Calpie."

BAP, 'in the Rajpoot state of Jessulmere, a small town close to the eastern frontier towards Joudpore, on the route from the town of Beekaneer to that of Jessulmere, and 100 miles N.E. of the latter. It is an important place in this arid country, in consequence of a very fine tank of water close to the town to the south-east, and several wells of fresh water about three furlongs to the southward. On the west edge of the tank is a small shrine of great sanctity, being supposed to have the power of conferring children on those who are not blessed with offspring. There are 130 houses, containing probably a population of about 700 persons. The surrounding country is open. Bap is in lat. 27° 22', long. 71° 26'.

E.I C. Ms. Doc.

¹ Journ. As Soc. 1838, p 478-Court, Meen of a Map of Peshawur; and 1838, p. 771-Irwin, Mem. of Afg. Masson, Bal. Afg. Panj. i. 165; itt. 283. BAPIOO - A town in the Rajpoot state of Beekaneer, distant S E. from Beekaneer 48 miles. Lat. 27° 50', long. 74° 8'.

BARA '-A small but highly-important river of Afghanistan, in the province of Peshawur. It rises in Tirah, or the hilly tract lying between Sufeid Koh and the Salt Range. From the benefits which it confers on the country through which it flows, it has, in conformity with oriental feelings, become an object of veneration. The Afreedies, who possess the highlands through which the Bara flows, can stop its stream, and during the occupation of Poshawur by the Sikhs, caused the latter much vexation and injury, by frequently cutting off the supply. The Sikhs lost many troops in conflicts with these mountaineers, originating in their attempts to restrict the flow of the river. On one occasion the Afreedies, by allowing the water to accumulate and then cutting the mound, caused so great an 'inundation that Runjeet Singh's camp was nearly swept away, and those alert freebooters, who had watched the opportunity, secured great plunder. The length of the river is about sixty miles. It enters the plain of Peshawur in lat. 33° 53', long. 71° 30'. The rice grown in this plain is considered superior to any other, and so highly 05.9

esteemed, that in the tripartite treaty of 1838, Runjeet Singh stipulated to supply a certain quantity of it yearly to Shah Shoojah.2

BARA, 1 or BAREH, in the British district of Ghazeepore, ' E.I.C Ms. Doc. lieutenant-governorship of the North-West Provinces, a town on the route from Chupra to Ghazeepore, 17 miles E. of the latter. It contains a population of 7,042.2 Lat. 25° 30', long. * Statistics of 83° 51'.

BARABUTTEE.-A fort in the province of Cuttack, presidency of Bengal, situate about a mile from the town of Cuttack. It was stormed in October, 1803, by a British force under Colonel Harcourt, and its capture was followed by the submission of the province. Lat. 20° 29', long. 85° 56'.

BARA DEVI,¹ in the hill state of Hindoor, a peak, ten miles 'EI.C. Ms. Doc. south of the left bank of the Sutlej, of the lofty range of mountains extending from north-west to south-east through the sAs Bes NV. SSO western part of that state. On the summit is a small temple. - Hodgson and Elevation above the sea 7,003 feet.² Lat. 31° 11', long. 76° 57'. Sur of Himalaya.

BARAGHEE.-A town in the raj of Odeipoor, one of the BI.C. Ms Doc. petty states on the south-west frontier of Bengel, distant N, from Odepoor seven miles. Lat. 22^b 44', long 83° 22'.

BARAGU POINT .- The southernmost point of fland on the coast of Pegu. Lat. 15° 44', long. 95° 30'.

BARAH, in the British district of Cawnpore, lieutenant, BI.C. Ms. Doe, governorship of the North-West Provinces, a town on the route from the cantonment of Cawnpore to that of Calpee, and 26 miles² N E. of the latter. It has a bazaar, and is well sup- ⁹ Garden, Tables phed with water. The road⁸ in this part of the route is excel- of Routes, 110. Lent ; the country partially cultivated. Lat. 26° 23', long. 80° 5'. Papers.

BARAH, in the British district of Allahabad, lieutenant- ELC. Ms. Doc. governorship of U. North-West Provinces, a town on the route from Bandah to Mirzapoor, 90 miles E. of the former. Lat. 25° 14', long. 81° 49'.* · 3 7 4 **8 4 4**

BARAHAUT, in the native state of Gurwhall on the right, 'EIC Ms. Doc. bank of the Bhageretiec, as the Ganges is called in the upper surv. part of its course . The honses are built of large stones, and covered with slabs or coarse slates laid on strong timbers. At the time of Raper's² visit, in 1808, they were generally ruinous, ² As. Res 1. 476 having suffered much from an earthquake in 1803; on which -Surv. of Ganges. occasion between two and three hundred persons were killed, 253

³ Article viii.

North-West Provinces, 165.

Herbert, Trig

E I C. Trigon.

besides great numbers of cattle." From the central position of this place, there are lines of communication with various parts of Gurwhal. The distance to Gangotri is estimated at seven days' journey; to Jumnotri, at five; to Kedarnath, at twelve; to Srinagar, at six. Here travellers proceeding to Gangotri lay in provisions, as no supplies can be obtained higher up in the route. Near the village is a remarkable trisul, or trident, no doubt set up in honour of Siva, of whom it is, according to Hindoo mythology, the proper equipment.⁸ The base or pedestal, made of copper, is about three feet in circumference, and supports a shaft of brass twelve feet long, surmounted by a trident, having prongs each six fect long. By whom, or at what time, it was constructed, is unknown; and though it bears an inscription in legible characters, no one has yet succeeded in deciphering any part of it. The natives have a notion that the Chinese formerly hold this country, and attribute to them the construction of this relic. The Brahmins maintain that this lefty trident is miraculously main to 24 perpendicular on its narrow base, and defy any one to over the vit; but it is in fact fixed into the ground by an iron bar. There was formerly a temple over it, but this was destroyed by earth-Barahaut is in lat. 30° 43', long 78° 29'. quake in 1803.

E I.C. Ms Doc.

BARAHULLY. A town in the netwo state of Hyderabad, or dominions of the Nizam, distant N.W. from Hyderabad 111 miles. Lat. 18° 34', long. 77° 23'.

BARAI, in the Punjab, a town situate in the Jetch Dooab, 106 miles N.W. of the town of Lahore. Lat. 32° 30', long. 72° 40'.

BARAK.,-A considerable feeder of the Megna river, and an offset from the Jeeree, which it leaves in lat. 24° 43', long. 93° 13', and flowing first westerly through Cachar and Silbet for ninety miles, and then south-westerly for 170 miles, falls into the Megna in lat. 24°, long. 90° 59'.

BARA LACHA PASS, in the Punjab, a pass leading over the Himalaya mountains from the British district of Labul, into the dominions of Gholab Singh. The crown of the pass is about lat. 32° 44', long. 77° 31'.

BARA LOHAKUR, in the British district of Bolundshuhur, lieutenant-governorship of the North-West Provinces, a village on the route from Allyghur cantonment to that of Delhi, and

As Res. | 251-Jones, on the Gode

of Greece, Italy, and India.

ELC Ma Die

40 miles! N.W. of the former. The road in this part of the ' Garden, Tables route is good; the country level, having cultivation in some of Routes, 44. places, in others patches of jungle. Lat. 28° 22', long. 77° 49'.

BARAMAHAL .- A subdivision of southern India, situate within the presidency of Madras. The tract was annexed to the dominions of Mysore by Hyder Ali. It was ceded to the British in 1792 by Tippoo Sultan, under the treaty of. Seringapatam, and now constitutes the northern portion of the t British district of Salem. Its centre is in lat, 12° 30', long. 78° 20'.

BARAMULA, in Kashmir, is a gorge in the mountains forming the south-western boundary of the valley. Through this aperture the Libelum flows, draining the whole of this extensive basin. The Hindoos attribute its formation to Vishnu; 1 Vigne, Kashmir, some give the credit to a saint called Kasyapa² by the Hindoos, ³As. Res xy, 9-This remarkable opening, Wilson, Hist. of and Kashib by the Mahauetans. according to Vigne³ and Bermier,⁴ has been caused by the ³ 286. gradual operation of the r.vc: Jhelum wearing away the in- ^{Von Hugel}, Kaschmir, I. 859 The soil and hills in the Moorer Puny. closing barrier, or by earthquake. unmediate neighl authood of Baramula are alluvial, but below 'voy, aux Indes the town the Jhelum enters into a channel in the rock, the In one place is vigne, Kashmir, sides of which are from 500 to 1,000 feet high.5 this river passes through an opening only fifteen yards wide. The scenery⁶ in the pass is described as singularly beautiful. ⁶ Id. i. 279. The town is situate on the west or right bank of the river, here crossed by a bridge of eight piers. There are about 300 houses and a small fort, garrisoned by the Sikhs. This is the most practicable pass for an army invading Kashinir, and that by which the Sikhs themselves entered it, carrying a six-pounder, their only artillery, slung on a pole." Near this place the river ' Moorer, ii. sic. ceases to be navigable, and does not again become so until it reaches Om, in lat. 33° 46', long. 73° 29'. It holds a rapid course until it enters the plain of the Punjab, near the town of Jhelum. Baramula is in lat. 34° 10', long. 74° 30'.

BARAMUTTEE, in the British district of Poonah, presi- E.I.C. Ms. Doc. dency of Bombay, a town 55 miles S.E. from Poonah, and 50 miles N E. of Sattara. Lat. 18° 10', long. 74° 39'.

BARANDA,-See BUBENDA PASS.

BARASET .- A British district under the presidency of E.I.C. Ms. Doc. Bengal. It is named from its principal place. On the north

255

877 Bokh 1i 280. Orientales, ii. 268.

1, 279.

BARASET.

it is bounded by the British district of Nuddea; on the east by the British district of Jessore; on the south by the Sunderbunds; on the south-west by the Twenty-four Pergunnahs; and on the west by the river Hooghly, separating it from the British district Hooghly. It lies between lat. 22° 16'-22° 59', long. 88° 25'-89° 22'; is about sixty-three nules in length from south-east to north-west; and in breadth about thirty-one. The area is about 1,424 square miles The population has been returned at 522,000. The Hooghly forms for fiftgen miles the western boundary of this district towards the British district 7 JIooghly, The Jaboona creek parts from the Hooghly at the north-western or ner of the district : forms its northern boundary towards , bu district Nuddea for about forty miles, and falls into the Isamuttee or Jaboona river, a considerable offset of the Ganges, which, flowing in a southerly direction, crosses the northern frontier of this district, through which it meanders in a direction generally southerly, and passing the southern frontier, is lost in the Sunderbunds. As to, I knigh of course through the district being about sevening wies, throughout which it is, during the rainy season, navi, a le for large rivercraft. The Kubbuduk, also an offset from the Ganges, and flowing southerly from it, touches this distrut at its north-east corner; and holding a course very sinuous, but generally southerly for about eighty miles, forms the eastern boundary between this district and the district of Jessore, and beyond the southern frontier is lost in the Sunderbunds. A great number of other streams and watercourses, offsets of the Ganges, traverse the country in various directions, especially during the periodical rains, and in many places lay the surface extensively under water, particularly in the south-eastern part, where the Bairs ihil or lake extends over about a fifth of the district duing the rains, and is at other times a mere swamp. This red adant, moisture, and the pestilential atmosphere resulting from its action on the alluvial soil and decayed vegetation, appear to have prevented the full development of the natural resources of the district, which, under adequate culture, might be expected to yield more abundantly sugar, cotton, indigo, and rice. The district is traversed by the road from Calcutta to Dacca.

B.I.C. Ms. Doc.

BARASET.1-A town the principal place of a district of the

same name, under the presidency of Bengal, is situate three miles north-east of an offset from the Hooghly to the Sunderbunds, and eight miles east of the main stream. It is an insignificant place, httle deserving notice, but as the locality of the civil establishment, consisting of a magistrate and collector, with other European and native officials a Baraset is on the road² from Calcutta to Dacca, 15 miles ² Garden, Tables N E. of the former, 172 S.W. of the latter, 'The road in. this part of the route is well made and good. Lat. 22° 43', long 88° 33'.

BARASHEE .-- The name giver to one of the numerous streams intersecting the delts of the Ganges In the upper, part of its course it bears the name of Koomar, and in lat. 23° 28', long. 89° 38', separates suto two channels, the eastern branch receiving the name f PA, shee, which it retains until it divaricates in to the Attara Lavia and the Balissore.

BARATH .) R .-- A town in the native state of Nepal, distant ELC. Ms. Doc. N.W. from b bar saudoo '4 miles. Lat. 28° 30', long 84° 4'.

BARAUNSA : In the ustrist of Sultanpore, territory of BIC. Ms. Doc. Oude, a village five miles F. of Sultanpoor castorment; 80 SE of Lucknow. Butter² timates the population at 300, "Topos of Oudh, including 100 Mussulmans." Lat 26° 21', long. 82° 22'.

BARCOOR,¹ or BARKURU.-A town, the principal place² 1 EIC. Ms Doc. of a subdivision of the same name, in the British district of Travels from South Canara, presidency of Madras. It is situate in a fertile Madras, through Mysore, Malabar, well-watered country. The town is now much ruined, as is the and Canara, iii. Hara, rajah of Vijayanagar, who reigned from 13674 to 1391. / Prinsep, India Tables, ii, 122. The subdivision of which it is the principal place comprises a portion of the western declivity of the Ghauts, and is consequently very hilly, and traversed by numerous mountain-torrents, which, on entering the low country along the seashore, become sluggish streams, affected by the tide, and generally terminate in broad shallow estuaries communicating with the North Indian Ocean. Though in many places sandy, the soil is productive of rice⁵ and cocoa-nuts, which are extensively Buchanan, cultivated. The less fertile parts are carefully planted, to yield Madras, through building-timber and fuel. The population consists principally Mysere. Malabar, of Brahmins, who speak the Canarese, or language of Carnata; 104. but the Mussulmans use Dordoo or Hindostanee, the dialect

of Routes, 163

• Wilks, Historical Sketches, i 12.

7 Ferishta, iil. 127, 130.

compounded of Persian and Hindee. The tract, within the remotest known period, formed part of an ancient realm, ruled by a dynasty named Cadumba, and overthrown in the second century⁶ of the Christian era. It subsequently was comprised within the vast realm of Vijayanagar; on the overthrow of which by a Mussulman confederation, at the great battle of Talikot, in the year 1564⁷ it became part of the dominions of the rajah of Bednore; on whose overthrow by Hyder Ali, in the year 1763, it was subjugated by that adventurer; and on the overthrow and death of his son Tippoo, in the year 1799, was incorporated with the territory of the East-India Company. Distant from Mangalore, N., 42 miles; Bombay, S E., 400; Bangalore, W., 195; Madras, W., 378. Lat. 13° 28', long. 74° 49'.

B.I.C. Ms. Doc.

¹ E I C. Me, Doc. E.I C. Trigon. Surv Jacquemont, Voyage, is, 78, As Res xiv, 141-Hodgson and Horbert, Survey of Charges and Jumna

² Excursions 18 India, 1, 284.

1 E.I.C. Ms. Doc.

Baber, Mem. \$14, \$79.
Butherland, Sketches of Pol. Relations, 139.
Treaties with the Native Powers, 582.

of the presidency of Bombay, distant E from Surat 20 miles. Lat. 21° 4', long. 73° 10'. BAREE,¹ in the native state of Gurwhal, a village on the left bank of the Jumna, Las Belonging to it a few fertile patches of and, yielding good of a sof grain and of potatoes, the culturation of which has recently been introduced here from the British settlements. There is here a petty manufacture of woollen cloth, the material being supplied by the native flocks and worked up by the men, the women being otherwise

BARDOLEE .- A town of Wix aree, one of the petty native

states of the Rewa Caunta under the political superintendence

employed. "It is strange," as Skinner' observes, "to meet in these wild passes with men, each sturdy enough to make a Hercules, armed with a distaff and a work-basket." Bares is in lat. 30° 55', long. 78° 26'.

BAREE,¹ in the native state of Dholpoor, a town, the principal place of a small district of the same name, situate among hills² in the south-west part of the territory. The rana of Gohud' liaving by treaty, in 1805, relinquished³ Gohud and some other districts to the East-India Company, was granted⁴ the districts of Dholpoor, of Baree, and of Rajakhera, which he now holds with the title of rana of Dholpoor. It appears to have been^{*}, little visited by Europeana, Distant W. of

1 Gazetteer, 4, 136.

* Hamilton' states, "The streets are narrow; but many of the houses, built of red stone, are two stories high, and have a comfortable appearance. Dholpoor 18 miles, S.W. of Agra 44. Lat. 26° 38', long. 77° 42'.

BAREE, in the territory of Bhopal, a large town, the prin- 'E.I.C. Ms. Doc. cipal place of a pergunnah of the same name. It is situate in a mountainous country on the north or left bank² of the river ² Malsolm, Index Jamneer. The pergunnah of which it is the principal place to Map of Malwa, contains 140 khalsa villages, or such as belong to the government, and 81 in jaghure, or granted as fiefs. The town was taken³ from a Hindoo zeminder, about the year 1725, by Dost ³Malcolm, Central Muhammed Khan, first nawaub of Bhopal. Distant S.E. of the town of Bhopal 46 miles, S.W. of Saugor 70. Lat. 23° 3', long. 78° 4'

BAREE, in the British district of Ghazeepoor, lieutenant- BLC. Ms. Doc. governorship of the North-West Provinces, a town on the right bank* of the Ganges, at ite confluence of the Karamnasa. Distant N.W. from Calcuth, by water, 576 miles, or if the Sunderbund passage be taken, 753, by land, by the new line of road passing through Sasseram and Buxar, 400; E. from Ghazeepoor cantonment 13. Lat. 25° 32', long 83° 52'.

BAREE .- A town in the native state of Oude, distant N. E.L.C. Ms Doe. from Lucknow 29 miles. ' Lat. 27° 15', long. 80° 53'.

BAREE DOOAB .- One of the natural sections into which the Punjab is divided. if it lies between the river Ravee on the. north-west, and the Ghava or Sutlej, and the Beas rivers, on the south-east. Its Fagili is 370 miles, and its average breadth about forty-five. Though not the most extensive, this doeab. is one of the most important of those of the Punjab, both in a commercial and agricultural point of view. It contains the towns of Lahore, Mooltan, and Amritsir, and is traversed from north-east to south-west by the great canal (now under construction), which, diverging from the Ravee at Mahadeopoor, proceeds to Tibri, a distance of twenty-seven miles, whence. throwing out branches at various intervals for the supply of the adjacent district, it pursues its course to the vicinity of Chichawutni, where it rejoins the parent stream. Its total length, inclusive of its branches, will be about 480 miles. The cost is estimated at 527,6971.1

It is chiefly inhabited	hy Patana and contains	several handsome Maho-	1858.
medan tombs."	by recently white contracting	A .	*
* Garden' states erroneously on the left.		~ .	¹ Tables of Routes,
	1.2	259	161,

India, i. 351.

India Revenue Disp. 23 March,

1 E.I.C. Ms. Doc

² Parliamentary Return, 1861. ³ Davidson, Travels in Upper Indin, i. 14. Heber, Journ. 11 India, i. 437, 439.

⁴ Heber, i 429, 437

⁵ Heber, ut supra, 435.

⁶ Journ. As. Soc. Bengal, 1832, p. 835—Hodgson on Mammalia of Nepal.

BAREILLY.1-A British district within the jurisdiction of the lieutenant-governor of the North-Western Provinces. The portion of country now included within it, was formerly divided into two districts; one bearing the name of Bireilly, the other called Pillibeet. The district, as at present constituted, is bounded on the north by Kumson; on the east by Oude and the British district of Shahjehanpore; on the south by Shahiehanpore and Budaon ; and on the west by Budaon, the Rampoor territory, and the British district of Moradahad. It lies between lat. 28° 2' and 29° 19', long 79° 4' and 80° 12'; contains twenty-three pergunahs, and has an area of 2,937 square miles.² It is a level country,⁸ watered by the Western Ramgunga, the Goulah, the Gurrah or Deoha, and the Gogra or Surju, which latter for a short distance forms the northeastern bounday towards Qude. The general slope of the surface is towards the south, as in indicated by the descent of the rivers in that direction, as well as by actual measurement; Birindeo, at the northern figutier, where the Gogra passes from the mountains to the jum, having an elevation of 798 feet above the sea; Rodu-poor, on the north-west frontier, 629 feet; the town of Pillipert, farther south, 517 feet; while that of the city of Bareilly, 4 multy miles more south, is only 470. The climate is fine, suffere g httle from the hot winds,4 though colder in winter than night be expected from the latitude and elevation. The soil is fertile ist, exernin a part of the northern division, highly culturat d, anoducing excellent wheat, " the original seed of which was "reaght from England," very fine rice, cotton, sugar, tobacco, barley, maize, millet, pulse, plantains, dates, ... unuts, grapes, strawberries, apples, and pears. The country is spotted with groves of . oble trees of various kinds, and abounds with nest villages and cottages. The extreme northern section is part of the Torai, a tract of jungle, forest, and marsh-produced by redundant moisture, arising from numerous small streams oozing from the bases and sides of the Sub-Himalaya. The forest⁶ comprises a prodigious assemblage of fine trees, interwoven with gigantic creepers, and encumbered above with air-plants, below with underwood and the most luxuriant herbage. Those parts devoid of forest are generally overrun with rank grass and other herbage of enor mous growth, which are annually fired, to allow fresh pasture

to spring up. Those wild and gloomy coverts are tenanted in great numbers by the elephant, rhinoceros, tiger, leopard, lion,7 7 Heber, 1. 448. panther, cheta or hunting-leopard, bear, jackal, fox, wild dog, various small feline quadrupeds, the monkey, stag-deer, antelope, wild hog, hare, and porcupine Wolves commit great depredations, and are so numerous as to call for the interposition of government, who offer rewards for their destruction.⁸ ⁸ India Jud, Disp. The boa-constrictor, and some other reptiles, attain a great size. In most parts of this tract the air is highly pestilential, and almost inevitably produces agues and fevers of the most fatal kind in such strangers as venture to encounter its influ-. ence from April to October; and though some of the indigenous population remain throughout the year, the pernicious effects of malaria are indicated by their stanted neagre forms, sallow complexion 3, and listless temperament. Even domestic animals perish, if brought from healt'ner regions into the Hodgson, at Terai during the pestile stial season. This appalling character is, however, principally applicable to the western part (the tract, which is the most swampy. The route from Birine eo to Pillibeet, which lies farther east, is frequented1 with impunity 1 Delhi Gasette, even in June. There is consider the traine? driven in the "As Res. xvi 196timber of the Terai, that selected * , the purpose being chiefly Traill, Statistical Sketch of sal (Shorea robusta) and sisu (Drift agia sisu), and the transit Kumaon. trade³ between Churse Ta 3 * * 1 the mountains on one * 1d 226. side, and the plains on the other, " also considerable.

A writer, quoted ab en us describes this traffic in opera- 1 Delhi Gaz. 1843. tion :-- " The place [Bur ** (*o] was crowded with native traders in borax, drugs, &c., and substantial figur and six-bullock hackeries. The Neral merchants ward encomped on the opposite side of the Saids or Palar, and a brisk traffic was being carried in. Societys of hackeries could be seen wending their way of wasards to Pilibhit, sa well as on their way up."

The population, according to official ... turn, is 1,143,657.5 Mem. on Sta-Of this number, 668,074 are Hindoos occupied in agriculture ; West Provinces, 215,721 Hindoos following other pursuits; 113,594 Mahome- 1848, p. 169. dans and others, agricultural; and 146,268 persons not Hindoos, and engaged in other avocations than the tillage of the land. The number of towns containing less than 1,000 inhabitants is 3,298; more than 1,000 and less than 5,000, 107;

15 March, 1848,

supra, 336.

1848, p. 400

tistics of North-

⁶ Mem. on Stats. of North-West Provinces, 84. India Jud. Disp. 81 Jan 1844. ⁷ Act of the Gov. of India, vili. of 1840.

^a Mundy, Sketches in Indus, ii. 4.

⁹ Heber, ut supra, i, 440.

more than 5,000 and less than 10,000, 2;* more than 10,000 and less than 50,000, 1;† more than 50,000, 1:‡ making a total of 3,409. The union of the district of Pulhbeet with Bareilly was arranged in 1842. In 1846 the incorporation of the two was complete,⁶ and under the existing settlement of the North-West Provinces, the government demand on account of the land revenue has been fixed, and is not liable to increase until the year 1867.⁷

The Rohilla Patans, formerly the ruling race, are numerous, and are easily distinguished by their superior stature and fairer complexions, as well as by their arrogart air.8 They are stated to be a clever animated race, but devoid of principle, false and ferocious, like their Afghan forefathers; and in consequence, crimes, both of fraud and violence, are very pumerous : perjury is said to be almost universal. The pirture given of these people by Heber is very unfavourable,. " The country' is burdened with a crowd of lazy, profit at 3, self-called suwarrs (cavahers), who, though many of them are not worth a rupee, conceive it derogatory to their gentility and Patan blood to apply themselves to' any honest industry, and obtain for the most part a precarious livelihood by spunging on the industrious thad shaen and fair era, con whom they levy a sort of blackmail, or as hangers & to the few wealthy and noble fumilies yet remaining in the pr. viu." Of these men, who have no visible means of advatenade stall, and no visible occupation except that of loanging up and down + th their swords and shields like the ancaut Highlanders, whom in many respects they much resem z . the number is rated at, perhaps, taking all Rohdcund a giving not fewer than 100,000." These are host is to the Britislige anneat, the power of which, enforce: g tranquillity, restrains the sine abord sate babits, and precludes them from maintaining them area by predatory warfare. In 1815 a serious more fomented, if not originally excited, by the more fanatical Mahometans, endan, cred the safety of the city of Bareilly, and was suppressed only by resorting to strong military measures. In this disturbance the Patan portion of the population were the chief actors. Akin to the Rohillas in feelings and pursuits are the Moguls, Arabians, and other

* Aoulah, 7,649; Beesulpoor, 7,245. + Pullibeet, 25,157.

Mahomedans. The Hindoo portion of the people are said to be better affected, having by the change of rule been rescued from Mahomedan oppression and rapacity. The condition of the population, with the exception of a small proportion constituting the higher order, is poor; and in former times they have occasionally been so straitened for food, 1 that the more 1 Transactions of scrupulous castes have had recourse to wild roots, herbs, and Giymon Populainsects ; and the outcasts to vermin, dead fish, and carrion.

The principal routes are that proceeding northwards from Bareilly, by Bamouri, to Almora, in Kumaon; another, also from south to north, but east of the former, proceeding from Bareilly, by the town of Pillibeet and the Birindeo Pass, 10 Petoragarh, in Kumaon; another, in a direction from southeast to north-west, from the 'ora of Pullibeet to Nugina; another, in a direction from with to east, and leading from Roodurpore to Birindeo.

The Barelly district forms part of the country called Rohilcund, deriving its name from the Rohilla Patans, sprung from the Yusufzai Afghans, who settled in the tract about 1720,2 ³ Forster, Journ. and the character of whose descendants has been adverted too its. in the course of this article. Though often a struggle against the supremacy of the sover igns of Jelhi; " by maintained a precarious and in-defined-independence until 1774, when a body of British trops unler the command of Colonel Champion, acting it co peration v. th Solah ad Dowlah, the nawaub vizier of Oude," totally defeated the confederated "Thornton, Hist. Robillas at Tessunsh, a short distance thom the town of in India, i. 46. Barelly, and hence named Tutty sunger a "Place of V., tory." Forster, ut supre, In 1796, a disputed a sense it to g & bills jaghire again alled for the interference of the Tritish, whose army, under the command of Sir Kobert At crombie,4 defeated the Reinitias 4 Thornton, ut close to the village of Betourn, a few miles from Bar A Mundy, Sketches village, now situate on the field of battle, also bears the name in Indus, 11. 19. of Futtygunge, from the result." By these events a large tract " Garden, Tables of territory, of which Barelly formed part, passed into the hands of the nawaub vizier. In 1801, both Bareilly and Pillibeet were included in the cessions made by that prince, in commutation of subsidy, to the East-India Company.6

Royal As Soc .-tion of Bareilly, 483.

Beng Eng i.

of British Empire 1. 198.

of Routes, 85.

⁶ Treaties w th Native Princes.

BAREILLY, the principal place of the British district of 'B.L.C. Ma. Doc. the same name, is situate in a pleasant and well-wooded

Sarden, Tables of Routes, 85.

India, i. 439. ⁴ Mundy, Sketches in India, ii 14. 8 Id. ib.

⁶ Transacts of Royal As. Soc. vol. i part il 471 -Glyn on Population in Bareilly.

7 Memoir on Stats of NW. Provinces, 90.

East-India Gazetteer, i. 138,

country on the left bank² of the Jooa, a tributary of the Western Ramgunga. It is a considerable town," and though ⁸ Heber, Journ. in somewhat ruinous,⁸ has a brisk and lucrative commerce,⁴ and some manufactures, of which the principal is that of housefurniture,⁵ more part/cularly of chairs and tables, which, though wrought, painted, and gilt very handsomely, are sold remarkably cheap. Besides the hands engaged in this branch of handicraft, there are cotton-weavers,⁶ dressers, and twisters, manufacturers of muslins, and also of silks and brocades, dyers and colour-makers, linen and cloth-platters, gold and silver lace-makers, jewellers, goldsmiths and silversmiths, placksmiths, coppersmiths and timmen, cutlers, armourers, sealmakers and engravers, turners, saddlers, tailors, shoemakers, and various workers in leather performers, distillers, printers, stampers, carpenters, and some the trades of less importance.

Much the greater part of Manan facturing business is in the hands of the Hindows, whi she far store industrious, persevering, and frugal than the Mahomedans.

The total population in 18487 was stated to be 92,208.

The most numerous and important class of Mahomedans are the Rospir, " Ifghan origin ; besides whom are Sayvids, who claim to the 'le offspring of Mahomed n sheikhr of Arab descent, Moguls, and Kunbohs, which Las, are a mixed race between Hindoo- and Mahom Maus, who regard them with contempt. The cantonment f'r the roots is at the south side

* Hamilton' says, "The principal street or basar is nearly two miles long, and tolers' ly well built, convising, however, suport entirely of booths only one sto." high. One mosque, from its style of architecture and high position, fas a striking appearance; and there are several other tolerable buildings of the same class. The old fort, situated at the western extremity or be m in street, is crumbling to run , h it after the insurrection of 1813, , gover went judged it advisable to erect a small regular oitadel on the plain to the south of the town, for the eventual protec pri of the Europ int . inhabitants, should for mular commotion arein occur. It is of a quisdrangular form, has good ditch, and two bastions projecting from posite angles, an arrangement which gives the whole miner an old appearance; but it is quite of sufficient strength for the object contemplated."

+ The mode of conducting the census was as follows :- certain houses were selected in various parts of the city and outskirts, in such manner as to embrace every variety of situation, construction, and population. The number of persons in these houses was ascertained by actual enumeration ; and upon this basis an estimate was formed of the whole.

Ť.		73
B.	a	.К.

of the town, near the new fort. It is the head-quarters for the division of Rohilcund. Elevation above the sea 470 feet. Distance N.W. from Calcutta 788 miles, E. from Delhi 152.[#] Garden, Routes, p iv. Lat. 28° 23', long 79° 28'. BARENGEE, in the British district of Cutfack, presidency ELE. Ms. Doc. of Bengal, a town 40 miles W. of Point Palmyras, and 40 miles N.E of Cuttack. Lat. 20° 40', long. 86° 30'. BAREWELLEE.-A town in the native state of Hydera. ELC. Ms. Doc. bad, or dominions of the Nizam, distant S.W. from Hyderabad 95 miles. Lat. 16°4', long 78°. BARGA, in Koonawur, a pass leading across the range of the Himalaya, bounding that district on the south. This, with three other passes, occurs in a space of httle more than a mile. Of these Dargu is the ' - at, and probably has not an elevation of more than 15,000 the above the sea. Lat. 81° 16', "Gerard. Koonawur, 45. long . 78° 19'. BARGAUT, in the Brown district of Saugor and Nerbudda, E.I.C. Me. Doc. under the lieutenant-governor snip of the North-West Provinces, a town on the route from Rutjunpoor to Jubbulpoor, 60 miles W. of the former. Lat. 22° 29', long. 81° 12 * BARIPOOR, in the British district of Prizapoor, lieu- 1 B.I.C. Ms Doc. tenant- ternorship of the North-West Previnces, a village on the left bank sellie Ganges, close to the frontier towards the British district bi Linarey instant N.W. from Calculta, by the river, 7492 miles; 'S. 7. 5. m the city of Allahabad, by the same ² Garden, Tables course, 77. Lat. 25° 16', long & 15'. BABKALOOFA in the British district of North Canara, BIG. Me. Doc. presidency of Madres, it wur once of great celebrity, but now so ruined that its name has disappeared from the maps? of India. Faria y Sousa, in his Annals for A 1 1581-1584, observes :2-" Bracalor, a city seated on the cust of Janara, 2 iii, 18 in almost 14 degrees of fatitude, was once one of the most noted places of trackin India, in the form of a commonwealth, but much decayed since the Portuguese built a fort there." It is not given in the accurate and comprehensive Trigonometrical Survey Map of India; but in that work, the name of " Collodr" is set down in a site corresponding to that of the ancient town. Horsburgh⁸ mentions, "Barsalor Peak, in lat. 139 50', ³ India Directory, long. 74° 54', is a round mountain, about three and a quarter 1 508. * It is the Barcalore of Wilks ; Barcelore of Rennell and of Hamilton. 1 Historical 265

Sketches, i. 61.

leagues inland, having the high chain of Bednore mountains for its base." This site corresponds almost exactly with that of Colloor in the trigonometrical survey; so that it may be concluded that Colloor of the present maps is identical with Barkalur or Barcelor of the earlier. Colloor is distant (direct) from Mangalore, N., 68 miles; Bombay, S.E., 880; Bangalore, N.W., 195, Madras, W., 370.

E.I.C. Me. Doc.

1 BIC. Ms. Doc.

² Forbes, Oriental Memoirs, ii 287

⁸ Heber, Narrat.

BARKAROONDEE.-A town in the native state of Berar, or dominions of the rajac of Nagpore, distant S.E. from Nagpore 90 miles. Lat. 20° 27', long. 80° 20'. BARODA, ** a city of Guzerat, and the capital of the territory of the prince called the Auicewar, is situate near the river Biswamintri, which is the crossed by a stone bridge,² consisting of two ranges of & hes one over the other. The town

is surrounded by numer as lux must and dease groves, containing great numbers of a require, seauce 'sa, and tombs of Mussulmans, giving an uppressive colomnit - to the scene. Interspersed ro numerous baolis or fells, with architectural decorations, having grand flights of steps descending to the water through rows of stone pillars and pilasters. Of these, the fine - is that called the Baoli of Suliman, made in the year 1.3, by a Patan governor of the city, of that name It is as remarkable for the excellence of the water ap for its architectural eplendour. The fortifications of the town are of no great strength, consisting of slight wal', with towers at irregular intervals, and several double gateways. The town is intersected and divided into four equal quarters, by two spacious streets, meeting in the centre, at a markes-place, containing a square pavilion, with three bold arches on each side, and a flat roof, adornal with seats and fountains. The houses are in general very high, and built of wood, with sloping tiled roofs. The palace, or residence of the Guacowar, is a building of the same fort, having wooden gallerize projecting one over another; and though the edifice is lyge, it is but of mean appearance. The house of the British relident may be characterized in like terms. The British cantonment is outside the town, and consists of "a number" of small brick houses, with of Journey, ii, 127, trellis, wooden verandahs, sloping tiled roofs, and upper stories, each surrounded by a garden with a high green hedge of the * Broders of Forbes.

milk-bush." "The church is a small, but convenient and elegant Gothic building, accommodating about 400 persons extremely well, and raised at an expense of not more than 12,000 Bombay rupees, or 1,000*l*." The population⁴ some years since was reported at 140,000.

The dominions of the Guicowar, over which the government of India exercise political superintendence,⁵ are described in the article on Guzerat. His annual revenue is estimated at 66,87,443 rupees (668,7441).⁶ The military establishment of this prince, in addition to his regular troops, amounting to 6,059 cavalry and intentry, comprises also the subsidiary force at the disposal of the F the government, which consists of five regiments of infartr', completed to 600 men each, two regiments of cavalry, and is completed to 600 men each, two regiments of cavalry, and is completed to 600 men each, two regiments of cavalry, and is completed to 600 men each, two regiments of cavalry and is completed to 600 men each, two regiments of cavalry and is completed to 600 men each, two regiments of cavalry and is completed to 600 men each, two regiments of cavalry and is completed to 600 men each, two regiments of cavalry and is completed to 600 men each, two regiments of cavalry and is completed to 600 men each, two regiments of cavalry and is completed to 600 men each, two regiments of cavalry and is completed to 600 men each, two regiments of cavalry and is completed to 600 men each two regiments of cavalry and is completed to 600 men each, two regiments of cavalry and is completed to 600 men each two regiments of cavalry and is completed to 600 men each two regiments of cavalry and is completed to 600 men each two regiments of cavalry and is completed to 6000 men each two regiments of cavalry and is completed to 6000 men each two regiments of cavalry and the completed to 6000 men each two regiments of cavalry and the completed to 6000 men each two regiments of cavalry and the completed to 6000 men each two regiments of cavalry and the completed to 6000 men each two regiments of cavalry and the completed to 6000 men each two regiments of cavalry and the completed to 6000 men each two regiments of cavalry and the completed to 6000 men each two regiments of cavalry

The state of Baroda was a branch of the great Mubretta confederacy, and its ruler the Guicowar, one of the priacknowledged the puppet rajah of Sati ara, the destand

Sevaged, as their chief. Palajee Guinow or succeeded into 100 ac Dunnajce, Guico art as second in command of the Mahratta armies in 1721. In 1725 he obtained by treacherous dealing a share in the chouth of Suret, and from the hill-fort of Soneghur, which he built on the south ank of the Taptee, lifty miles east of that city, he made aredetory excursions, by which he gradually extended his authority over Guzerat. The Mahratta power in that province had been established chiefly by Dabara Sepaputtee, the hereditary commander-in-chief of the Liahratta nation. Dabari being slain in battle with the Peishwa, was succeeded in 1731 by his son Yeswunt Rao, but this prince never possessed any real authority, it being usurped in Guzerat by Pelajee, on whom Bajee Rack the first Pershwa, conferred the title of "Leader of the roy.d troops." Pelajee was murdered in 17?? by the rajah of Joudpore, and succeeded by his son Damajee, still further extended the authority of his family, obtained a share of the revenue and customs of the town and port of Broach, and levied tribute annually from Kattiwar, and contributions from Surat. Damajee then threw off allegiance to the Peishwa, and

⁴ Trans. of Victical and Physical Soc. of Bombay, 1888, *j.* 47—Gibson, Sketch of the Province of Giugerat. ⁵ Indua Pol Disp. ⁸ June, 1853 ⁶ E I C Ma, Doc. Statistics of Native States.

BARÓDA.

joined a conspiracy in favour of his rival; but being treacherously made prisoper, he was not allowed to obtain his liberty but at the sacrifice of half his possessions, and under acknowledgment that he held the other half in fief to the Peishwa. Subsequently, in 1753, Ahmedabad, the capital of Guzerat, was besieged and captured from the Moguls by the joint armies of the Peishwa and the Gunower ' Damajes dying in 1768, the succession was disputed i two of his sons, and finally decided in favour of Syajee, a prince of weak intellect, to the exclusion of Govind Rao, his older brother. This , with had been brought about through the intrigues of a younger brucher, Futteh Sing, who had bribed the Peishwa to recognize the supersession, he (Futteh Sing) being acknowledged as regard. Syajee died without issue in 1792, and was a .cc. ded by his elder brother, whom he had upplanted in 1768. In 1800 the Govind PA governmes, devolved upon Ana v. & 1 vo, a prince of weak intellect. His illegitimate brothin Canojce us aped the administ 'v ry but was speedily eject ' by Rawajce, the minister of the site Govind R.y. Shortly Arrwards Rawajee solicited the

is ... Fig of the British government, for the purpose of rei eng Me ar Ros, and tive of the late prince, who, advancing if an i s m support i Canojee, had commenced hostilities agandars Juicowar. A body of troops was detailed by the government of Bombay, to prevent the subversion of Annund Rao's authority, and M Juar Rao professed submission; but while negotiation was in progress, he availed himself of an opportunity to make a treacherous attack upon the British detachment, which was, however, successfully repelled, and on the are tal of reinforcements under Sir William Clark, Mulhar Reo was outirely defeated, and compelled to surrender at discretior. During the proceedings, a guvention was concluded betwee with government of Bombay and Rawajee, on behalf of Annund Rao. This was signed on the 15th March, 1802. Thus the British governmen'; by treating with the Guicowar as a substantive state, secured his independence of the Peishwa. Under the treaty, the Guicowar had agreed to receive a British subsidiary force; and the Arab soldiers in his service being no longer required, it was resolved to disband them. These foreign mercenaries had for some time ruled at Baroda; and, alarmed at the prospect of reduction, they placed the Guicowar in confinement, and refused to release him till their claims were They permitted Canojee to escape from Baroda, and satisfied. serious disorders were apprehended. Major Walker called in the aid of an European regiment from Bounbay, which, with the subsidiary force under Colonel Woodington, invested the ge of ten days, a practicable town of Baroda, and after breach having been mad * ' i gurison surrendered. The arrears of the Arab mercenaries, amounting to 175,0001., were duly discharged Most of the Arab chiefs adhered to the conditions, and left the country; those where forfeited their pledge and joined Canojee, were pursued and defeated by Major Holmes, at the village of Sauree, and finally dispersed near Kupperwing, 1st the zillah of Kaira. Mulhar Rao had been pensioned, and provided with a residence at Netliad, in the zillah of Kaira. During the size of Baroda he disappeared from Nerriad, but was subsequently captured, and treated as a prisoner at large ab Bombay, "I we he die." Canojee's repeated treasons led to his being findly correct " Bombay as a state prisouer.

Other engagements between the Guicowar and free itish government followed, dated respectivel the 6th Jure and the 29th July, 1802; and on the 21st Apr , 1805, the stip lations of the existing agreements were consolidated in a definitive treaty of general defensive alliance The Guicowar thereby agreed to receive a permanent substituty force of not less than three thousand regular native infantry, and to provide funds for their payment, as well as the liquidation of certain advances of money made for the benefit of the Guicowar state, and the interest thereon. The usual articles were inserted against. either of the two governments entertaining the services of any subjects of the other without co ent, and against the native government retaining any uropean or American. Henceforward there is little to notice in the history of the Guicowar state till disputes betweet, the Guicowar and the Peishwa, in regard to certain territorial claims, gave rise to a series of events which dissolved the great Mahratta confederacy, and hurled its leader from usvereignty to captivity. To enter minutely into these disputes is here neither necessary nor practicable. It may suffice to state, that with a view to their termination, Gungadhur Shastry, an able and upright

servant of the Guicowar, proceeded to Poona, whence he was seduced to Punderpore, under pretence of devotion, and there treacherously murdered by the contrivance of a wretch named Trimbuckjee Dainglia, a prime favourite of the Peishwa. This led to a succession of hostile operations between the British government and the Peishwa, ' ... 'nating first in the humiliation of the latter, and ulto rate. de destruction of his state and power. When is a would of his first discomfiture, the Peishwa yielded to the British grounment his rights in Guzerat, the Gricowers and a stand of a stand of territory; and a new treaty, supply util to former, was concluded by the resident, Captain Carray, "Finder this treaty, the subsidiary force was micreased, by a battalion of "native infantry, of not less than one thousand men, and two regiments of nativo cavalry, the mensuin which was provided for by the cession to the British government of with Juicowar's rights, under the Peishwa, in the porcitual last or Ahmedabad. Certain exchanges were made between the contracting part ... and the Guice . undertook to raise and Mintain three thousand horse to ack with the subsidiory force. Annund Rao died in 1819, and was succeeded of Brail Bao, when the commission establishe ' in consequence : A the isray ity of the former prince was inscontinued. But the violation of faith with creditors of which make was given was given ment to interfere (the objective creditors being maranteed by the Company), and is set a portion of the territory for the payment of the debts. Some further erquestrations took place, to provide for the payment of the contingent of three thousand men; but in 1882 the Guicoww made arrangements for the lischarge of the guaranteed der", est gass security for the regular payment of the contingen where the the sequestered districts - r appored. Further differences, however, remained to be adjusted , bick not being satisfactorily effected, the Bombay governmen, in 1837, under the order of the Court of Directors sequestered certain tribute collected by the government of the Guicowar.

From the earliest period of our connection with the Guicowar state, a system prevailed of granting the Britishguarantee to officers of state, bankers on raising loans, and others, to insure them against the violence or want of faith of

their prince; and thus an influence was exercised over the families of many of the principal persons in Baroda, which placed them rather in the position of subjects of the British governme t than of the Guicowar. The hostile feeling of the Baroda durbar had for some time been manifest, from, the outrages committed on severation and this guaranteed, and other acts of an unpustifial a vie in r frequent and ineffectual remonstrances, the tember, 1838, was instructed to reduce the country of the British govern-ment to writing, to escape to a spring in person, and to warn him of the danger of string comphance with the just claims of the British govern and. In the event of the Guicowar failing to give an unqualified assi i. an or before the 1st November following, the reading was entropy led to despatch a force, and place the interact of the seques-tration, and to acquaint the Grid and the fail within two months from the attachmen 'o' Pullad to accede to all the demands imaght to his Torne, the sequestration would be declared permanent. Among the demands were the deposal of the Guicowar's minister V Faran Aditram, and is nomination of another deway, a supproved by the Srisish government,* the surrange is a covar's office in had instigated various piracies on Drives commerce, and of State who had been guilty of injustice "ad oppression; satisfich ? for the past in regard to complaint. fve i from almost ever British aut? mitv in Guzerat againer ute Guicowar government of a systematic wint of go-operation in matters of police, and the prevention of the eccurrence of the like conduct in future. The seque and of Pitlad was carried into effect on the alteration in the conduct of Synjee. It was not till the 28th. November, 1839, that he tendered at the residency his submission to the demands of the British government. Through the

* This was strongly objected to by the Guicowar. But while the necesmity of the approval by the British government of any individual nominated to that office has been maintained, the requisition we made less unpalatable upon the occasion of Sir James Carnac's visit to Ent is, when governor of Bombay, by an intimation that so long as the British relations with the Guicowar continued in their then satisfactory state, he would not be required to appoint a minister, and that the resident might continue to transact business with himself personally.¹

¹ Pol. Disp. to Bombay, dated, \$1 Dec. 1849.

servant of the Guicowar, proceeded to Poons, whence he was seduced to Punderpore, under pretence of devotion, and there treacherously murdered by the contrivance of a wretch named Trimbuckiee Dainglia, a prime favourite of the Peishwa. This led to a succession of hostile operations between the British government and the Peishwa, " "nating first in the humilia-and power. When a would of his first discomfiture, the Peishwa yielded to the British Sweetment his rights in Guzerat, the Chicowerand a of a graden of territory; and a new treats, suppling night to fir former, was concluded by the resident, Captain Christer Wilder this treaty, the subsidiary force was mercased, by a battalion of hative infantity, of not less than one that wind men, and two regiments of native cavalry, the "pense in when was provided for by the cession to the British government of any Juicowar's rights, under the Peishwa, in the periodual table of Ahmedabad. Certain ex-changes were made between the rot traveling pastice and the Guice . undertook to reise and funtain three thousand horse to ach with the subjidiory force. Annund Rao died in 1819, and was succeeded by Braj & Eao, when the commission establishe in consequential the spray ity of the former prince was iscontinued. But the violation of faith with creditors of which majoe was gi. v, compelled the Bombay government to interfere (the cle min creditors being maranteed by the Company), and is see ster a portion of the territory for the payment of the debts. Some further enquestrations took place, to provide for the payment of the contingent of three thousand men; but in 1832 the Guicowm made arrangements for the lischarge of the guaranteed det ", and ga a security for the regular payment of the contingen where you the sequestered districts is vestored. Further differences, however, remained to be adjusted , bick not being satisfactorily effected, the Bombay governm m, in 1837, under the order of the Court of Directors, sequentered certain this ate collected by the government of the Guicowar.

From the earliest period of our connection with the Guicowar state, a system prevailed of granting the Britishguarantee to officers of state, bankers on raising loans, and others, to insure them against the volence or want of faith of

270

their prince; and thus an influence was exercised over the families of many of the principal persons in Baroda, which placed them rather in the position of subjects of the British governme it than of the Guicowar. The hostile feeling of the Baroda durbar had for some time been manifest, from the outrages committed on several sore this guaranteed, and other acts of an unjustified and in the transformed and ineffectual remonstrances, the - Cost, is Sr tember, 1838, was instructed to reduciate a start the British governto warn him of the danger of string compliance with the just claims of the British govern whe. In the event of the Guncowar failing to give an unqualified assim. on before the 1st November following, the reading was entropy and to despatch a force, and place the state of the later was a sequestration, and to acquaint the Grip to that should he fail within two months from the attachmer of Pitlad to accede to all the demands impught to his Thice, the sequinitation would be declared perminent. Among the demands were the depassal of the Guicowar's minister V Jaran Aditram, and in homi-government," the surrouse the Surrowar's offer thad instigated various piracies on Data commerce, and at 2 who had been guilty of injustice ad oppression; saturf tow ? for the past in regard to complaint. Fved from almost even British auti prity in Guzerat against we Guicowar government of a systematic wint of go-operation in matters of police, and the prevention of becacurrence of the like conduct in future. - The sequer wat of A Pitlad was carried into effect on the alteration in the combuct of Svalee. It was not till the 28th. November, 1839, that he tendered at the residency his submission to the demands of the British government. Through the

* This was strongly objected to by the Guicowar. But while the necessity of the approval by the British government of any individual nominated to that office has been maintained, the requisition we made less unpalatable upon the occasion of Sir James Carnas's visit to Bai is, when governor of Bombry, by an intimation that so long as the British relations with the Guicowar continued in their then satisfactory state, he would not be required to appoint a minister, and that the resident might continue to transact business with himself personally.¹

¹ Pol. Disp to Bombay, dated 21 Dec. 1842.

	,	able and persevering exertions of the resident, most of the demands of the British government had been complied with in the early part of 1840. The rite of suttee was abolished throughout the Guicowar's dominions, by proclamation dated the 12th February in that year; the obnoxious minister Veneeran was diamissed; the information criminals were given up for punishment, and the partic protected by British guarantees were respected in their persons and property. In 1841 Sysjee agreed to pay into the information frequery the annual sum of three lace of ruppers to mainter in the Guarantees the formation of the second states of the secon
		a corps which is orig
		on their occi. On of The Thaid out of the revenues of
		that prove c he as he is the option of dismissing
		a portice of the weather to main-
		tain; but of the declar a real hinself, and the province
		of Pitlad was restor. And in considered of his full though tardy submission. The Cuicowar has it in contempla-
	 Bombay Pol. Disp. \$0 Oct. 1852. 	tion to connect his capital by "way' with Tangeon, on the
		coast of the Colf of Cambay, a stance of abo horty miles.
		The T p' Baroda is d': rom Ahmedalad, SE, CS.
		I Surat. N. ' habay. N., 231 : from Poona.
		in Mhor 💙 🦦 imm Calcutta, W., 980.
		^{2°} 16', long. 73°
	BIC. Ms Doc.	Lus ODA A town's , the native state of Gwalior, or pos-
		Constant of Scindia ("" W. from Gwalior 103 miles Lat.
	E.I.C. Ms Doc.	BARONI A town in the native strain
		province of Bundlecury and der the per tal st perintendence
		of the government of India, distant S. July Y. ah 30 miles.
	т	Lat. 24° 6', long. 81° 18'.
	Bolleau, Tours in Rajwara, 31	BAROO, in the Rajpoot state of Jessulmeer, a village 71
		* The sum actually expended on the Guzerat Trregular Horse, up to the
	-	year 1846, fell short of the assignment of three lacs, by an annual average
		balance of 30,500 rupees, which was saved to the Guicowar. "On a repre-
		sentation in that year of the insufficient strength of the orthographic for the duties as igned to 1, an increase was sanctioned at an annual expense of
	•	12,000 rupees, still is wing the cost of the corps short of the assignment by
	Pol. Disp to Bombay, dated	18,500 rupees annualty. ¹ The corps is under the exclusive control of the resident with the resonancian that and a submat a bar and a submat a ba

readent, with the reservation that any detachment, when on service with troops of the line, becomes subject to the orders of the senior officer in

.

¹ Pol. Disp to Bombay, dated Srd Feb 1847.

* 1d. 5 Feb. 1845. command.*

BAR.

272

miles N.E. of the town of Jessulmeer. Its inhabitants are notorious for their marauding expeditions to plunder all whom they may be able to master. Lat/ 2." "d', long. 71° 59'.

BAROO BARYE, in the British traitory of Saugor and B.I.C. Ms. Doc. Nerbudda, lieutenant-governorsbip of the North-West Provinces, a town 75 miles S. from Saugor, 70 miles E. of Hoshungabad. Lat. 22° 46', 1/1.g . 73° 49'._

BAROWNDA, 1 in the Batis' district of Mirzapoor, lieu- 1 E.I.C. Ms. Doc. tenant-governorship of the Nuch-West Provinces, a village on the route from the sty of The sport 's Rewa, and 25 miles S.W. of the former. It was larr iof sandstone formation, slightly eler the be to the ier of the Ganges, ² Jacquemont, Voyages dans Pinde, L. 375. and bounded in that d² and or con-by the small range of this care full by the small range of this are full the spin at this part of the route 's excellent," having been is " and the super- " Garden, Tables intendence of the East-India Corpa: agine.'s; the country of Reutes, 263 As Res. zvii. 42 barren, we got totally devoid of a 'van Jn. Ek bore -Frankin, Geol. 153 the ses 1) feet.4 Lat. 24° 57', long. 82° 12'.

BAn us in Ted Pritishes e strict of Patna, proving by of BIC Me Doc. Bengal, a town on the right to 's of the Gauges, on the rute? Heber, Nur of Journ. 1. 294. from Berlunpore to Din por 138 miles N.W. 102 . Valentis, Travels, 1 218. E of latter. The houses a constant over a extent, and their number-is . im. A at between " ' 's " enorm as for would appear to be about 25,000 a rather insignificant place, though states, by " an 4 to + Ut supra, i. e. " have a consistent in le. It is the print thana or police diversities area of which is estimated at 166 square milestand zamber of inhabitants at 96,950,5 of whom & Buchanan, i. 24 237 are Mussultans, and 72,713 Brahminists. Lat. 25° 27', Append. 2, 4. long. 85° 47'. 1. 1 -

BARRA, in the British district of Tannab, presidency of RIC. Ms Doc. Bombay, a town on the r.ver Vyturna, 30 miles N. of C J.ance. Lat. 19° '40', long. 73° 11'.

BARRABHOOM, * a British district within that 1 at of EIC. Ms. Doc. the presidency of Bengal which is under the political scent for the south-west fronticr, and named from its principal place. It is bounded on the north by the British district of Pachete;

* Burraboom of Rennell,1

Section of Bundelkhand. ² Garden, Tables of Routes, 98,

т

on the east and south by that of Pooralis; and on the west by · Singboom and the British district of Pachete : it hes between lat. from east to west, and anroy-five in breadth. The area is 860 square miles. The information respecting the district is scanty and obscure in the extreme. There is no account of its population exce, in connection with the larger district of Pachete, the united numbers of the 180 being supposed to be about 772,000. Barrabhoom appears to be 'as than on fifth of the size of its associate district, and 👘 pertion of pope lation may be presumed to be in the s

EIG. Ms Do o.

² Heber, Narrat. of Journ. i. 31.

Von Orheh, Travels in India, li, 192.

29.

⁵ Topography of Calcutta, 4.

wu with military contonment in BARBACK. the British & Carl 1 + wonty-unix Pergunnabs, presidency of Bengal, on the set: Lunk of " a ther Hooghly, here about three quarters of a m infantry are and the place, hutted in commodious : . En adjo, mg me the bungalows or lodges of their Eure work on others. There are also other lodges, the r. adences of Elloy can frailies, "attracted hither by the say writy of the air, the vicinity of the 're mor-fieneral's resident , or the it is convenied to be ever." The house of the son General is harded in and formodious, but not very 1987 "." It is gituate in a p. * ... about 250 acres, laid out we first taste and picturesque stirt the surface being artiicial, varied in elastic with much farment, and " offering. s beautiful a di 1 of turi, tree, and flowering shrub, as any "Heber, ut supra, scene in she and i can produce."4 Here was formeray a menagene, a several minis, and but the collection was nearly broken up dun, the read william Bentinck. From an oral tradition at prevale: , among the natives of Barrackpoor, it appears that the founder of Calcutta, Mr. Job Char . . built a bungalow here in 1689, and that a flour hing be ar arose under his patronage, before the site of Calcitta had been selected for the new settlement * Distance N. from Calcutta 16 miles. Lat. 22° 46', long. 88° 26'. * .

> BARRACKUR .- A river of Bengal, rising in lat. 21° 4', long. 85, 27' in the British district of Ramgurh, through which it flows in a circuitous course for 120 miles, and, passing into the district of Beerbl.pom, which it traverses for thirty-five miles, falls into the Dammoodah in lat. 23° 40', long. 86° 51'.

274

BARRAH, 1 in the Rajpoot state of Kotah, a town on the 'EI.C. Ms. Doc. route from Calpee to the city of Kotah, 2752 miles S.W. of 2 Garden, Tables former, 46 E of latter. It has a buzaar, and supplies and ve Routes, 117. water are abundant. Lat. 25° 7', long 76° 33'

BARREEAH, 1 or DEOGHUE BARREEAH.-A petty 'EIC. Ms Doc. Rajpoot state of the Rewa Caunta, 1. "We province of Guzerat, under the political experintendence of t. government of Bombay. The tract of windry of the stretches from lat. 22° 21' to lat. 22° 5. a. from 2°, 75° 41' to long. 74° 18'. It is bounded on the normality of Loonawarra and Soauth; on the sec. Jabboah; and on the weet at a same. Auncer. The ette an i area is 870'square mile 🛶 😽

The clirate² of Barrech is thin pair of third ut saithy, 19 Pol. Disp. to and even noninus. It is is with pair of the saibuted to the Bombay, dated greater part of the forwarry being cover a way be jungle, which preventing a speedy evaport with the . " unwhele. some exhibits na are the result. This bad quality of stater, strees mapregnated as in Succuss with research is in its conset through these in the part nother is in this ness. The fact of the the distribution of the inhalignment of the second by the second these causes combined a veriety of diseases prevail; the most fatal of which is called Mubarakee. In this disease the abdo. men swells to an immense size, and the while body becom ye of a bilio." yellow colour, a symptom more at thest in the. eyes After the it. I feren of a bad dese. Thion generally prevail through dense: int is stranger, therefore, would visit Barreeah from cher . I but httle intercourse woull subsist between it and her places during a great part of the year, did not one of the principal envinercial rook. "retween the provinces di Hindostan, Quzerat, ud Iralwa, lead throt. h it.

The - def rivers of Barreeah are the Panum, the Gomaun, the Kuric, the Horb, the Gorauk", the Vankree, and the Kubootree. These principally have their source in the country itself, and are mostly tributaries to the rive "Myhee. The first four become formidable streams in the raing season, L. their channels are either wholly or partially dry during at least one half of the year.

ЯŚ

BARREEAH.

The forests of Barreeah belong exclusively to the government, an² constitute one of the sources of its revenue, the privilege of cutting the timber being annually farmed to the highest bidder. From this quarter P and and other parts of Guzerat derive the greater portion of the timber required for building purposes.

\$ E.I.C. Ms Doc.

The connection start the waves the British government and the Barreeah start if a 1803, when Scindia's districts in Guzerat with the prosection of by a British force under Colonel Murine Storess of that campaign appears to have a material scillated by the good-will displayed towards the Distribution the rajah of Barr, why whose conduct throughout called with the warmest praises of the examanding officer; and a tree's war entered into by the British, submining officer; and a tree's war entered into by the British, submining officer; and a tree's war entered into by the British, submining officer; and a tree's war entered into by the British, submining officer; and a tree's war entered into by the British, submining officer; and a tree's war entered into by the British, submining officer; and a tree's war entered into by the British, submining officer; and a tree's war entered into by the British, submining officer; and construction of this tribe, and enabled our troops to pass through the country without molestation.....

⁴ Pol. Disp. to Bombay, dated 25 Jan. 1843 Id. 21 Jan. 1846.

The Line bah principality was one among the firm undependent of fitty whites not only exerned from the payin at of the start of the s

In the year 162.4, the sould at of Barreeah consented to make payment of 12,000 to the British government in consideration of its the state of the British governincrease in proportion to any tabled in improvement in the amount of the revenue of the state. The crangement was ratified by the Govern General, under date 20th April, 1824 The amount is parts appropriated to defray the expense of maintaining a chain of police thanahs from Bard to Neemuch; and with reference to this tribute the expense of a military force sent a few years ago to suppress the Naikra disturbance, was bane by the British government.

The revenue of the state is estimated at 57,651 rupees, or about 5,7652. The population, estimated at seventy-four to the square mile, would amount to 64,380. The country, as well

⁸ Pol. Disp. ut ⁴ supra, 21 Jan. 1846. Id. 24 Dec. 1844.

BAR-BAS.

as the neighbouring districts of Godra, Chota Oodepoor, and Narookote, contains a great number of Naikras, who exceed even the Bheels in their predatory and la .less habits.

The military force at the disposal of the rajah, including the feudatory troops, a voults to 416 men, a small portion only

BARREEA, in Guovrat, a town by the name to the small ter . ory so call it. I'ver ter Baroda, N.E., 50 miles; Ahmedabed, S.E., Mar. Lat. 2. Long. 73° 51'.

rience the levy of a ties by the native government on goods in transit between . . . and the British fiontier, it was proposed 2 to the Trees to abandon his right, in con- India Pol. Disp. Bideration a pechanitry compensation, or to + le for an # 19 Dec. 1845. valent, in of lerritory sufficient to unna Barsee with " the remainder of the collectorate. The question has been settled by the recent cessions of territory for the maintenauce of the Nizam's milling contingent. Distant 43 miller N. from Shokapoor, 128 miles E. of Poonah, Lat. 1997, why 75% Control of the N. from Parket of Poonah, Lat. 1997, why 75% Control of the Network of Southern slop, of the State of Southern slop, of the State of the State of Southern slop, of the State of the State of Southern slop, of the State of State of

the second structe in the second star Pass tions the studies and studies is beautiful and pictures at the extreme row a dark and deep defile, throw in which the Punch rive in Close in the town is all fort, garrisoned by a start of There are probably 400 or 500 inhabitants, who ard em down in weaving shawls. The has he as above the sea is 6,54 "Jet. Lat. 23° 36', long. 74° 40'. -

BARUT .--- A town in . Instive state of Hyderabad, or E.F.C. Ms. Doc. dominions of the Nizam, distant N.E. from Nandarr 10 miles. Lat 13° 14', long. 77° 31'. BAT MAH, main & British unstrict of H vjam, presidency of ELC. Ms. Doc.

Madras, a toy - he seacoast, 48 miles S.W. of Ganjam, 94 miles N.E. c. Franagrum. Lat. 18° 53', long. 84° 40'.

BASANTGANS, 1 in the district of Salon, territory of Oude, 1 EIC. Ms. Doc. a walled town on the western boundary, towards the district of Bainswara, 65 miles S.E. of Lucknow, 70 S.E. of Cawnpore, 55 N.W. of Allahabad. Butter² estimates its population at outh, 117. 277

6,000, of whom half are Mussulmans. Lat. 26°, long. 81° 20'. BASANTPOOR .- A town in the native state of Oude, dis-

tant S.E. from Lucknow 29 m . . . La! 26° 42', long. 81° 28'. BASHTA, in the British district of Bijnour, heutenant-

governorship of the North-West Provinces, a town on the . route from Meerut to Chilkes, 31 miles E. of the former.

E.I.C. Me Doc.

B.I.C. Ms. Doc.

Garden, Tables of Routes, 299.

Lat. 29° 3', long. 78° 18'... BA3NEE, in the Rajpoot 's'ate of Joudpore, . Mage on the route from Pokhurn to the town of Joudp ____ and 12 mil s N. of the latter. It is a uate on the banks of a torrent, which in the rainy season discharges itself into the river Loni. Wells are numerous; but the water which they yield is brackish. The road in this part of the route is very good. Lat. 27 Inrg. 43º 12'.

BASCDA,1* or BASONDAL territory of Gwalier, or

¹ E 1.C. Ms. Doc.

posselsione of Scindia's family's shown on the route from Teleres to Ougein, 78 miles2 S.W. of former, 100 N.E. of 2 As Res vi. 29-Hunter, Narr. of latty "t is situate on a stream tribution to the Betwa, and Journ from Agra is the principal place of S pergunnah dille same name. Poputo Qujein.

⁸ Malcolm, Index to Map of Malwa, 30.

lation BLO, t 10,000. Lat 23° 51', log 77° 58'. BASOUDT TSO. A large lake the libet, sixty mol circumferent. The same a the libet about lat 2. long 94° 85'.

BASSEIN, in the percently-acquired British " ince a "r m a town the principal na of the district of the same , nar - is cituate on the left of each in it ak of one of the main arteries by which the waters of the mawaddy discharge linearselves into the ses. The order pice in this part of its course is called the Bassein River in a parent stream in lat, 17° 45', long. D5° 14', and the in a southerly direction for, eighty-five miles, reaches in town () Bassein, where its deep channel affords a safe phasage for ships of the largest Below town the river takes the name of barthen. miles, to lat. 15° 55', long. 94° 25', where it falls into the Bay of Bengal a few miles south of Cape Negrais.

Bassen occupies an important position in the military occu pation of the country, from its complete command of the navi

* Basoda of Tassur.

278

ETO HE Date

BASSEIN

gation of the river on which it is situate It was captured by the British with trifling loss, on the 19th May, 1852, in the first campaign of the second Burmese war. Lat 16° 45', long 94° 50'. BASSEIN,* in presidency of Bombay, a town on an island separated by a narrow, channel from the mainland of the Northern Concan. The island hes between lat. 19° 20' ard 19° 28', long 72° 48' and 72° 54', is about eleven miles in length from south-east to nortE-west, and three in breadth; and has an area probably of about thirty-five square miles. It appears to be of which arregular surface, and he home rugged eminence of considerable elevation; amongst others, " one! ! Heber, Narr of Journ il, 178. very high hill of table form, and an ther, not quite so elevated, rising in a conscal peak ' ' 1 3th some of

ing in a conical peak In 1940, the Court'of Directory same same tioned the class rate a Bombay Pub. of a b ... ' or embauking it is the Callian and the Disp 21 Oct 1940. island of fassin; the object here to prevent the contact." ment of the set and to reclar to the several hundred or or and of land

The town of Be as it consecorable, sizes in her B. Reber, at supra, rounded by a reg. . Re. richation of mp it and bastance 188 At the time of Hole start in 1823, the place wie, uninhe' and though my mig a great number of streets and how it was over the jungle area in the restation. The were then some caurdier, and the poir, and a Brah-mulcal term de but the work deals of Train party attracted the notice of the Portogram is the separation the vi id from the second succession a party rendezvous for shipping t check the nomino openation is the neglibour-Farle y Sousa. ing quarters Istant a to redea to she Portagaese by Bahadur Shah of Gr. xt 7. The Portugue & were bound to have ceded it the the Portugue and sutlighted as part of the

of Farma y Sousa (tram " Research generally of the British writers," Russeen of Rennell, who and surfy saides it to be on the mainland.

+ Hamilton, without Ming any authority, states" "the Portuguese early as 1531," but this appears to be sourced, as Faria y Sensa men. 4 Portuguese tions that they Lurned and dest, yed that place in 1532." · ...

I Styled by Fana y Sousa and ag of Cambay " but at that tune Cambay Khan, Mist. of was included within the realm of Guzerat.3

¹ Mem. of Map of Hindostan, 39. * Gazetteer, 1 144. Asıs, i 361 ⁵ All Mobammed

Guzeral, trans-

lated by Burd, 248,

270

BASSEIN.

Duff, j. 549.

6 Id. il. 425.

7 Treaties with Native Powers, 382. ⁶ Treaties with Native Princes, 894.

* Romber Lee Disp SUA 1834. Id 8 Feb. 1887.

dowry of the Infanta on her marriage with Charles II., retained it until 1765, when it was invested by the forces of the Peishwa;* and, though well main si . 1, the defences having been rendered untenable, it was surrendered on good It was in 1780 invested by a British force conditions. or amanded by General Goddard, who, "owing to the great st ugth of the place,"6 made regular approaches with " a very powerful artillery, principally twenty-four pounders, and one battery of twenty mostars, at the distance of 500 yards, which did great exec ition;" and after a sicge of twelve days the place surrendered. It was restored to the Mahrattas by the humiliating treaty of Salbye.7 Here, in 1802, was concluded the important treaty by which the Pershwa agreed to maintain a Bg w sub idiary force, thus escenally and formally dissolving the confederacy. In the final overthiow of the Fride 1518, Basseid a state porated with the presi-The Same Straul of the common . Suriety. The Maurinachter for eat been found to the sta small quantity is man within and exported and low Attempts have been the cultivation and made to electuroge the exchange A grant of land wer to the Markenberg out of TILF assessment for firty when the put and extendenting on a grandly and earrying an again that the second the solution failed, and the proper is subsequences well firsted to other hands, "Id 23 Oct 1850. but with per solar success." . Tak the solar the land had been altogether m'scaken. It of the same quality as that of Dus in which sugar-cane is grown, whereas a le rat pre-1 ... s Little more than pure cane does not thrive unless om the sra-breeze. The sugar-mills consequent? cease worked, and the machinery was reported to be report disuse. The nachinery was reported to be. restored disuse. The Bassein plantains are largely experied liere is a species called "Rajela This rins" divated more, which are dried in

Gazetteer, 1. 145. * Hanulton' assigns in erroneous d. to see ling it to have been "captured by the Mahiattas in 1750,"

the sun like figs. A considerable not ber of plantains and ++ +2 other trees were place at in 1845.

. is distant 🐩 🔭 Bombay 28 miles. The town of 🛩 🏎 ,3'. Lat 19° 20', lor .

BASSIM --- A the native state of Hyderabad, or ELC Ms. Doc. Commons of the Nyan, distant S. from Ellichpoor 80 miles. المعار. Lat. 20° 8', long. 77° 11'.

BASSWARAJE DROOG, 1 in the British district of North 1 E.I.C. Ms. Doc. Canara, presidency of Madras, called, by the British navigators Fortified Island, from the defences erected or it by an ancient "Mysorean rajah² It contains coccount-palms, and plantain- ² Buchanan, trees, with abundance of fresh water. Though level and not Madras, through much elevated, it forms on the west the shelter of Honnawar Mysore, Canara, Roads, where shirs may same a mile and a halt Thus the ise shore in five or six fathome there, with a soft and the india Durect

Web aistrict of Arth. BASTENDA Stor AV Mar & L C. Ms. Doc. werey of Berg's k 141-12-454 north-east quarter route from Runs. Lat. 26°, long 90 . NY 8.

BASTI --- See T.

The A port- state of Found S. EIC. Ms. Doc. BASTNEE -- A: *. distant' N.E. rom f. , Fre PS miles, file, 27 35, long. 74° 15'.

BASUNES, in the Berroot star the parent rillinge on Boileau, Raywara, the route four-start to tre town of a four and eight 119, 218. miles S. of t's nuter that a routy plain at the south-sector base part of the route is least bly good, passing through a , tract. Lat. 24 × 7', ---Jessulmere, and I hades to the state of Jessulmere, a Boileau, Tour in Jessulmere, and I hades to stater. It is situate at the base of rocky hills in above it on the north and west, and contains thirty hour is in which water from a tank. The road to the north-energy is to table, that the in which to the town of Jessulmere, is bad is stony and it country. Lat. astony and foountry. Lat. 26° 55', long. 71° 7'. 💐 -

BASUTEA, in the British district of Highlee, presidency ELC. Ms. Doc.

and Malabar, in.

India Directory,

BAS-BAT.

E LC. Ms. Doc.	of Bengal, a town of the from Calcutts to Kedjeree, nine miles N. of the 1 22°, bug BASWAPATA own in the set of Mysore, distant W. from Chur et Droog 40 3 14° 11', long. 75° 52'. BATALAA town of the Punjaub, in the Baree Doab division, situate on the left black of the Kussoor Nullah, dis- tance N.E. from Amritsur 24 miles. Lat. 31° 49', long 75° 14'.
¹ E I C. Ms Doc-	BATCULL, ¹ in the British district of Canars, presidency
	of Madras, a town situate on a small stream which a mile and
	a half lower down falls into the Arabian Sea, or North Indian
² Buchanan,	Ocean. This stream waters a beautiful valley, ² surrounded on
Journ from Madras, through Mysore, Maiabar, and Canara, iti.	every side by hills and highly on uvated, the current being
	stopped by several dames, and di Jused over the fields. The
191.	town has two measures, the agh she inajority of the inhabitants
	are protoniniste. The total population simated at 3,000.
	HE The derect from Mongaleor, No Massas, N.W.,
	. 593. 1 2 1, 2 3° Alie Jong. 742 30'.
-	A TATISTICAL - See Bran Date
R I.C Ms. Doc.	BAT's mid, Lowr Daman, situate 31
	miles 2 1
	long of the state
f E I C. Ms. Doc	· Signa in a heutenant-
	guran the in the in the second in the
	light product also and state and the of Agra.
2 First Impres- sions, 1. 411.	It is a contained a contained and a province for the
	execchan the may of he seeners would at the the broad lake
	like appearance of the niver a made s numbry shough its
	precupitous banks." Lat. 78 36. BATHERI, in the nate
As Res 7 478	stream, and close to the c. A sto 3(1) fee al.
- Raper, Surv. of Ganges,	rent falling into the Bhagiratia one in side. There is a
wankes, .	small temple ded 2 d to Mah
	conical form, c tiones pile bder, without mortar
	or cement. The out is square and storing, and altogether the
	building has a great resemb'ance the finese model. On the
	opposite side of the river an en raordinary cascade tumbles
	283

from the brow of the apow-clad summit of a lofty mountain in five distinct falls, the second most considerable descending hady of water from the height of in a perpendicult. ninety or a hundred int L. appears to be fed by the melting of the sow on the mount "tops, Lat. 30° 59', long 78° 36'.

BATINDA .- A town in the r. e state of Patalah, one of BIC. Ms Duc. the protected Sikh states, distan. W. from Patial h 90 miles. Lat. 30° 10'. long. 75°.

BAT KOOCHEE, in the British district of Durrung, in E.I.C. Ms. Doc. Lower Assam, presidency of Bengal, a town on the northern boundary of the district, 20 miles N. of Durrung. Lat. 26° 40', long. 91° 59'.

BATTA,' or BHUTAH, in Sirmor, a stream draining the 'BI.C Ms Doc. Kyarda Doon, the waters of which it discharges into the EIC Trigon Jumna. It rises seven mile. S.E. of Nahun, and in fat. Clerk, Political Relations, 77. 30° 30', long 77° 28', and collecting the various torrents of the Doon, hel a first and orly and then a southerly course A. Il into the Jumna, in let 9524 long 77 W, close 🖠 t where the strive conner one to sik range. The Mary at the passage through th "1800,2 40 LGA Moorcroft, Panj. its course is dry in the Yokb. 1 27. route from Hurdwat T. 198 21 Lo ... A TO THE DESTROY DESTROY OF BIC Me Doc. BATTANA, iar TSBUT - for to Di Alight 19 Bombay, a town m and Difference of the " Link and "

miles N.W. of the 137. BAUG, a the row a small at a real a state of the a 'ELC Ms Doo. fort, situate on a se restored billing to the state, we style track, " Trans of Geol. and at the condition of the State Waster Lad Girna. 107-Fraser, Here are furnades for smd . On-ore raised, whe neigh. Journ from Delhi bouring hills 10 days of wa low mad wall," and is "Trans Lit Soc. t which amount, according to Bombay, 11 104, 195-Dangerfield, stated to com * 300 house, 11 app sars to be about 2,000 Account of Caves the usual ave. settis por persons. " Previous' to the jast twenty years of anarchy and desolation, Baug is said to mire contained between two and three thousand icum In a range of hills extending NE and S.W., and the -out the 👌 quarter miles S.E. of the town. at · skable s ded in the . Dangerfield ut NW. face of the rock the toy A guare, measuring is in best preservation, he's an area, a rega eighty-four feet on each side. "Its beight is fourteen feet

Soc. 2nd series, 1. to Bombay. near Baug.

supra, 197.

	and a half; the roof is supported by four ranges of massy
	columns, the two-centre ones being roward, those on the right
	and left sy are at the base, but at the base of five and eight
	feet formed into hexagons and dodecagons." Communicating
	with this ample area are numerous small apartments, orna-
	mented by and and female uman figures larger than life, and
	hewn in the real. Another cave, of nearly equal dimensions
	is similar in its arrangement to the first, and of much superior
	work nanship, but is much dilapidated by the falling in of the
	rock forming the roof. The other caves are less worthy of
	notice, but the raintings which remain are much superior to
	any similar works which or 32 how be executed in India. Their
	exploration is net used with fauger. According to the fabu-
£	a state that the state of the s
⁵ Dangerfield, 201.	
*** · · ·	Panch Paushous, twice at 1 uted horoes of Hindoo mythology
⁶ Note on Danger- field, in Bombay	
Trans. ut sup-a 203.	bowever, her althe nuned that she temple are . Wist. Baug
	is the principal plan of a restant of the star anne, con-
⁷ Malcoim, Index to Map of Malwa,	
\$1.	Inough ULLS ded vith Cashe similar a secret it appears to
	have going the day and the Scin? manted it, with its
	estim tod burbi de " to mal 9 100 1 - al is a gof his relatives.
•	Bear is suit to the first and the state of t
Dangerfield, in ~ Bombay Trans	18 t diverge from
11. 195.	Der , she the them, break the Martin he other
E I C. Ms. Doc.	the Think a group of right a Indere and Out in : this last is by
	far the best carries at the Solarca S.W. from Mow 61 miles
	La! 22° 23', long, 121, 19
	PAUG-CHERRER town in the nerve tate of Gwa
	and "issession of Acin" of int N.W. from Gralior 27
E.I C. Ms. Doc.	
A.A. C. AIR. 1996.	At Stat, in the Britis " are of Nudden, presidency of
	E 11374 . worn 26 miles S . Cishungar, and 23 miles W
E I.C. Ms. Doc.	of Jessyr, Int. 23' 12', long. 88' 50. 7
	BAUGLEE, in the territory . " dior, a town in M. Jus
	belonging and f rajah, the Scinaia family situate on the scinai well-built for
	situate on
	and about : * * * * ith a por stal on of about 3,000. Di
	tant 54 miles be , 6 Oojein. Lat. 22° 38', long, 76° 21'.
	BAUG NULDEL A small river rising in the Cuttac
	201

Mehals, in lat. 20° 16', long_ 84° 14', and flowing north for about sixty miles, principal wigh the petty state of Boad, falls into the Mahanuddy way is the town of Sonepoor, in lat 20° 55', long 84° 9'.

BAUJPOOR -A town in the native state of Wusravee, E.I.C Ms. Doc. presidency of Bombay, 58 miles N.E. from , my and 34 miles E. from Wusravee. Lat 21° 22, Long. 75° 2 2 .

BAULAP()OR, in Hyderabad, or territory & Nizam, a B.I C. Ms. Doc. town on the route from Ellichpoor to Aurungabad, 65 . Hes . S W. of former, 102 N.E of latter, on the river Mun, a tributary of the Taptee Lat. 20° \$3', long. 76° 50'.

BAULEA, 1 a town in the Pritich district Rajeshahye, and 'EIC. Ms. Doc. the seat of the civil establishment of the district, is situate near the left bank of the Peida, or great castern I ranch of the Ganges, on the route from 14 chargements Jumsiyore. It fię. The Coules public has a h ner and consider the school 🍟 🤟 ed by a local change ter, Empresed of fig a mempers at ctary, 1.d itsi the big and ounducted by five nasters and a pundit. It was at 11 a 1837, and on the 30th Sc. "Sor, 1850; the date the second state the num-per of pupils on the books was the second state the second of the district was found of at Nates Line 2. Comparison low, Stand with Er. Trill Untiloved 2As. Res. vill. 7ind very unhealth Dis- Colebrooke on the Course of the o Baulea, which it.

Arracan into Pegu. The et-wn of a stat lat. 17° 25', Starting and long. 94° 50′.

BAUN, or OOTUNGHU A reerring in the Bauts Munchuipoor ; and flowing 2. miles, first south an 1. Train west, passing in its course through the states to Bourse one Dholpoor, and the British district of Agra, it falls f - t.9 Jumna on its right side, in-lat 26° 58', long, 78° 81'. 4.

BAUNDA, in the Way of Dooab Status of the Punjab, a BLC. Ms. Doc. . town 58 miles N.E. of the own of Mochan, 10° 46', long. 72° 3'. 5. M

BAUNK, in the native state of Korea, off the S.W. frontier E.I.C. Ms. Doc. of the presidency of Bengal, a small town or willage among

· BAU-BAZ.

the mountains of Gondwava, 44 nules N.W. of the town of Sirgooja, 108 S of Mirzarcon 200 W. of Calcutta. Let 23° 34', long 81° 42'. . .

branches of the family of the second nawsub of Joonagurh,

from Ahrs Au; S.W., 100 miles. Lat. 21º 30', long

BAI SPECTRA, in the Brank district .: Moradabad, lieuto-

which lits by estimated at about 100,000 rupees

" to is the principal place of a tallook or

15. ig fifty-four villages² and a population

BAUNSDA .--- See BANEDA BAUNTWA,⁷ in Gazerat, a town of Kattywar, in the dis-

> ~

trict of S

70° 1.J.

subdivi 10h

LEIC Me D

² Jacob, Report on hattewar, 62-

Cluue's Append. to Itinerary of Western India, 51. by whom at was elignment in 1740, have an aggregate income

Garden, Tables of Routes, 54

E.I.C. Ms. Doc

FIC No Die

B Garden Tables of Routes, 50

E I.C. Ms Doc.

house, in the district of Peshawar, a division of th Punjub, a town "tuste 50 miles 2" . I the town of Peshawa Lat. 31° 33', 1 1.10. 1.

E.I C. M. Doc. lientenant-gover ship of the North-West Provinces. Is 29° 9', long. 79° 10'.

nant-gev " lisbly & the North-West Provincer," I llage on the rate in the town of " .adabad to Almer . . 17 nules "Je is be N. of he former The road in this part of the fu vizseled car. 214 15 Line co ove in el, he i sountry 3] (L'IUSUR ---we native state of Hyderabad, o

dominions of the state of New York of the state of Hydrabad, o dominions of the state of the sta

BATTER in a real habiting of And and heatenan Forternorship of in finite Works to Tre Live Darks hige on th route by the logat of the and the Allaliabad canto ment to to the the store and the to the former, 44 Wy of the latter of the in this part is in excellent made is net inste in the los, flat, and partially cultivated. Lat

. BA 1821 in the Annjau 74 town of the district of Bunnoo some of for right bank the Khoorum river, 60 miles N W: 4" . Jonald Khan. Lat. 32° 39', 1 - 70° 42'.

Distance

BEARA, in the native state of Wusravee, under the poli- BIC. Ms Doc. tical superintendence of the government of Bombay, a town and Phys Soc. of on the route from Boorhanpage to the city of Surat; 190 miles Bombay-Gibson, Sketch of W. of former, 39 E. of latter. Population about 4,000 Lat. Guzerat. 21°C, long. 73° 26'.

es on the BEAS, one of the great rivers of the southern verge of the Rotang pass, in L. . hunlayan ")0 feet region north-east of the Punjab, and at a pea above the sea, in lat. 32° 24', long. 77° 11'. This information is derived from the lamented Moorcroft, who matted the spot, I punt. Both i. which is considered sacred by the Tundon, like, the other 190. sources of their great rivers, and has its napportrom being consecrated to Beas or Vyasa, who is reputed . Sompiled the Puranas, and arranged the Vadas "I the law, and hence is called Bean Bakhi, or the reger in The tow takes a southerly course of about early miles to Micht. and being increased he in access f numer is so alds, Las there a considerable is if water, and a wider of free 150 to 200 server, with a most of twelve feet. The jth, however, if a we warm s on constantly va a strate on well is the evening, straining its maximum through the data losin tout the strate of the strate. This periodical formation of the strate periodid' starte will be to at the periodic the start stranally periodical discrete sum. From Municipality of the Social Social States of the Social Social States of the Social S it in the 3. w eesson the rule with a same deep, and Withun this distance from its 1.5 numerous feeders, of which only ind require they are both from the north: the more eastern, the E. d. ; stures Moorer 1. 105. of about thirty miles, and joining the A Febra as and of Mundi; the more western, the Bina. , hick a the straight having a course of about filly miles, and john and john and john and the about twenty miles rest of the same place. The state 1. 200 crossed the Beas a t distance below Nadaun, at a 20 found it to have a rapid so ym about 100 yards wide, but the breadth frequently varie, a. I Moorcroit & at a quarter of a 54.69. mile above the town, found if only 100 feet will, and running at the rate of five miles an hour. B. Von Hugel describes it here "Kaschmir, in 70. as an unfordable clear rapid stream, running between steep and 287

Trans of Med.

BEA-BEC.

lofty banks, access being obtained to the water by large and well-constructed stairs. From Nadaun it takes a wide sweep of about eighty miles to the north-west, and having entered the plain of the Punjab, it, about lat. 32° 1', long. 75° 20, turns southward, a course which it holds for about eighty mile ? " Aluence with the Sutluj. A short distance further 👞 eccives the river of Kunyar, flowing from below as .acartney measured it at the ferry of Dayrawal, the sou about twenty miles above the confluence, and there found it 740 yards wide, and so rapid that, in crossing, the boats were driven too or twolve tales down the stream. This was in August, 4: a scason when the river is at its greatest height In the if a reason it is fordable in most places. By the computation for a last quoted, the Beas is regarded as larger i on they aday, though in length of course it is greatly inferior to take river. But Burnes states, that though they have the same breadth each, about 200 yard a southing has the greater volume of water." The conflu y 😇 the Beas with the Sutluj takes place at Endreess have the village Hurekee, and in lat. CLI 10, long. 73° 4 giver i course by the former ever of 200 railes. The Beas sight digits be iden tical with the Typicity of Arnan,? the treet, r ... being i corruption of Heypnehn given it be thoget to uniter stream below de the bonce the the set of the Ghar until the cord * * JEAW! 9

TEAW and a set of the prisoners. Lat the prison of the prisoners. Lat the prisoner of the prisoners. Lat

. BECHORE.-See PICHORE.

BECTALUNG, in the British district of Sylhet, presidenc of Bengal, a torus on the left hag's a small revulet runnin into the river back, 52 miles S.W. of Sylhet., Lat. 24° 25 long. 91° 12'.

7 F Von Hugel, 1. 77

⁹ Bokh i 7.

⁹ L. vi. c. 14. Reonell, 82.

¹ E I C Ms. Dog ² Garden, Tables of Routes, 295.

Srvins, Tapography of Ajmer,
Jacquemont,

Voyages, vi 395

EIC Ms. Doc.

PED _

BEDER, 1* in Hyderabad, or the territory of the Nizam, a "E.S.C Ms. Doc. large town near the right bank of the Manjers, a considerable tributary of the river Godavery. It is is on a table-land . 2,359 feet 2 above the sea, and about 100 seet above the level of 2 Journal As See. the adjacent country.³ It is surroun led by lofty walls, and is Bengal, 1938, p. still a large city, though greatly declined the its former Geology of Haidavabed. state, en it was the capital of a principality " ... the residence " Asiatic Journal, of king It is at present chiefy noted for the manufacture -Heyne, Account called Bidari ware, used particularly for the bottoms or bowls of Bidderyware. of hookas or tobacco-pipes, and for ressals to hand round betel The material is an alloy, consisting of iv onty-four to guests parts of tin and one of copper. The ware la volumed black with a preparation for which this place is veltorated and which is made by mixing equal parts of anyonic circumnia and saltpetre-earth with water, bomper using with a paste. The colour is said to be very durable ; and . it lighting impaired, it is restored by the application the culler butter. The sable hue of the true thus fabricated in relieved by inlver ornaments. Beold Ts: 75 miles N.W. of the atr of Hyderabad. Lat. 17° 53', 1919. 75' 36'. BEDNOU 4 A. wwn in the Reduced st 16 5%. Oodeypoor, BIC. Ms. Doc

distant N. torg Godevpor: 93 miles. - Lat. 25° 51', long. 74° 20' ر در میں مرد م

under the administration of the gorgenr a sity, the principat place of a same . Nu, situat, in 1 1 - mg the midst of a b fair? a spectrum in a set agent table-land on " Wilks, Histori-the Western" flints, ho fair a low strong estimate the flore than 449 4,000 feet above the se Che grower part The surrounding country is covered with danse and hard forests, nearly impenetrable from underwood, and and the extraordinary moisture borne along by the pievailing winds blowing from the Indian Ocean, and condensed and precipitated by those lofty mountains. Nine months rain are expected³ every * Wilks, us supra,

1. 449.

and Malabar, iii, 961.

289

Beder was enlarged and beautified by Ahmed, one of the Bahmanee 1 Mill, Hist, of sovereigns, who gave it the name of Ahmedabad. Hence the new kingdom. India, il. 351. of Beder was sometimes designated." Ahmedahad Beder."1

⁺ Bidderurg of Buchanan, who states that the word means "place of Mysore, Canara, bamboos "

BEEANS.

⁴ Buchanan, Journey from Madras, through Mysore, Canara, and Malabar, in 261. Wilks, ii. 461.

⁵ Buchanan, iii. 254.

⁶ Wilks, Historical Skeiches, i. 451.

7 Wilks, il 461,

year, and for six of those the inhabitants lay in provisions as for a siege or voyage. The town does not appear to have been at any time fortified, "ts defence having been injudiciously intrusted to the line of posts⁴ erected on the summits of the surrounding hills. On a bold eminence within the lines of defence are the citadel and the runed palace of the rajah. The town is favourably situate for commerce, on the road leading from Mangalore, through Hosso Angadi, one of the best passes through the Western Ghats. Originally 8 village, this place in 1645 became the seats of government of the rath of Iken, who thenceforward was denominated ratah of Bednory, and its prosperity rapidly advanced, so that the population soon exceeded 100,000 persons. In 1763 it was taken by Hyder Ah, the usurper of Mysore, who pillaged it of property of the estimated value of 12,000,0001., and subscquently made it the seat of his government, and, in honour of himself, called it Hydernuggur, or Hyder's Town, subsequently abbreviated replacing into, Nuggur, by which name it is at occupied is a st the head of a considerable withsh by Tippoo with a vastly force; but ... 🖌 🖄 a after attar superior in the stempts at a fance were quickly overpowered, and the British force maving surrendered, General Bednare is distant from a rive rotatin 2.58 · Han; Bangaloor, N.W., 183 : Dialization, N. Tr. Synt & W., 360. ·+

BEEANS, in F. Finned marriet of Kannel, in atenantgovernorship of the first of marriet of Kannel, is subdivision of collection of interact. If the under notified who course of the river Raice. As The art of the course of the river Raice. As The second of the course but it may be stated to be Decode. If is north and northeast by South-Western Tuber, out the south-east by the territory of Nepals on the south by the more and as lying between lat 30° 3-101 by, the BO 42-80° 57'; and having an area of about 2000, area is a the Kalee and a few portion consists of a part of the first of the Kalee and a few

gorges opening into it; the rest is a chaos of rocks and vast peaks, rising for above the lower limit of perpetual snow. Kuntas Great Peak has an elevation of 22,313 feet; Kuntas Less Peak, of 21,064 feet; Gula Ghur, of 21,222 Beeans Rikhi Peak, of 19,929. It contains nine villages, in which are collectively 184 houses,² * As. Res will 5 and consequently, if six persons be assigned to each house, the tics! Survey of population may be estimated at 1,104, or about seven to the Kamaom square ode. It is altogether of Tibetan lineage, and belonging to the Mongohan variety of the human race. Notwithstalling the ungenial character of the soil and chir are, the population is in general in wher good directionstance, i.e consequence of the active carrying-trade driven into South-Western Tibet through the two passes, the Becaus on the north, and the Tuklakot on the east. Very numerous flocks of sheep and herds of goats' carry grain, sugar, cotton, broad- * Trail, ut supra, cloth, hardware, with other manufactures, and timber, from the 40. south to Hundes or Tibet, and bring back salt, borax, wool, gold-dust, and some other articles of less importance -

BF-"NS PASS,1 on the northern houndary of the British 'ELC. Ma Doc. district of Kumaon, lieutar 1st-governor the of the North-West _ Provinces, forming a cost which betw ou Bevens mehal, or kouth-Western Tibil subdivision, and Hiunk Webb, who prohebly approached morer to it than he woiher European, thus describes " in ha hald book .- "A pass anding into Oondes (lite shift) distants from hence three day " sourney for laden goods (these about twelve miles, including the passage of the Max Make an reys according to it is laid down ably much touch of an Willie Star ond of June travelled of Kamaoa. Becans, and huges the sugarants vievation of 18,907 feet above the sea, asc we with the passage of the Beeans Ghat did not become practicable fund August.

BEEANS RIKE (1) . in, the British district of E.I.C. M. Doc. Kumson, lieutenaut gunz - Kp of the North-West Provinces, a summit of the strue range of the Humalaya, on the north-eastern frontier, is a Linedes, in Chinese Tartary or South-Western Tibet. In rises, to the south of the Tuklakot

-Traill, Status-

Pass, to the elevation of 19,929 feet above the sea,* and far beyond the limit of perpetual snow. Lat \$20° 10', long 80° 58'.

E.I C. Ms. Doc.

E.I C. Ms. Doc.

BEEAS, in the franch district of Rajeshaye, presidency of Bengal, a town on the route from Dacas to Bograh, 26 miles S, of the latter. L.d. 2 20, long. 89° 15'.

BEEBAMEYOO, in the British district of Etawah, lieutenant-governor-hip of the North-West Provinces, a town on the route from Etawah to Agra, 16 miles N.W. of the former. Lat. 26° 56', long 78° 53'

PEEBEEPOOR, in the British district of Cawny, i.e., lieutemant-governorship of the North-West Provinces, a village on the route from the entremain of Whichgurh to that of Cawnpore, and 32 miles N.W. I the late of The road in this part of the route is rather lad. the cash why of with a soil, which, though sandy, is highly cultivated, and abounds with groves of mange-trees. Lat. 26° 49', long. 80° 8'."

BEEBREE, in the British district of Mynpooree, lieutenant-governorship of the North-West Provinces, a village on the route from the cantonment of Allygurh to that of Mynpooree, and 30 miles N.W. of the latter. The road in this part of the route is rather good " (nuntry is flat, open, and have partially culture and Tet 2" (1, ing 78° 46'.

BELCHA DOR: 4 town in the Latits state of Nepal, distant S W. from Kitching in size weight 27° 17', long. 85° 1'.

BEEDASIR' or BIDASTR, 1922 and any ask of Bikaner, a town near the stath-content fronts of a state of Bikaner, five miles south-read of the town, more the solution of the south-read of the town, more the first of any season, is a piece of water about four with a grane to from the breadth, with a dopth of four of five loss of the first problem in the hot season, diaming a thick crust of whith of the is taken off both for home use and exportation. The number of houses, according to Tod, is 500. The adjacent, country is the least storile part of the territory of Bikam r, in consequence of the nearness of water to the surface. Lat. 27 and long, 74° 26'.

BEEGOM -A town in the shire state of Beekaneer, distant & From Beekaneer 52 miles Lat 23° 4', long, 74° 13'.

BEEGHUR, in the British d.scrift of Hurriana, division of * According to perveyor-general's map. Welb, however, in his Field-

book, states the elevation at 19,857.

1 E.I.O. Ms. Doc.

² Garden, Tables of Routes, 121.

³ Lord Valentia, Travels, i. 204.

Garden, Tables of Routes, 49.

E.I C. Ms. Inc.

¹ Boileau, Rajwara, 169, 187.

² Annals of Rejasthan, 31, 203,

B.I C. Ms. Doc.

Gardon, Tables of Routes, 193. BEE.

Delhi, lieutenant-governorship of the North-West Provinces, a village on the route from Hansi to ELutneer, and 42 miles N.W of the former. It is a poor plase, being , antily supplied even with water. The road to the south-east is generally good, but in some places sandy and heavy, to the north-west it is firm and good. Lat. 29° 22', long. ; 54 84'

BEEHEE, in the British district of Shahabad, presidency EIC. Ms. Dec. of Bengal, a town on the route from Threecor to Benares, '39 miles W of the former. Lat 25° 80', long. 54° 31'.

BEEHUR,1 a river of the district of Boghelkhund, or terri- 1 BIC. Ms. Doc. tory of Rewah, rises in lat: 24° 15', long 81° 5',2 about 25 miles 2 As. Res. avii -S.W of the to to Lot Post I The elevation above the sea, of its Franklin, Geol. Map of Bundelsource; must corradiant exceed 1,000 feet, as at the Chachye cund Fall, fifty mina Such r north, or down the stream, the bed has an elevation of 990 feet.8 At the Chachye Fall, the stream, *Frankin, ut passing from the plateau of Rewah to the more depressed Barometaical obcountry farther to the north-east, is precipiteded down the servations in Bundelcund, 42. face of the bounding ledge a depth of 200 foet.4 Two miles 11d, 27. below this it falls into the Tons, on the right side, & lat. 24° 48', long. 81° 22'. At Tomah, thirty miles from it softry", it is crossed by the row - Additional to and in and at that point is forder of the Bear of the Area of the Area of Routes, 80 wide. Jacquerus the Area of the Area of Routes, 80 wide. Jacquerus the Area of the Area of Routes, 80 wide. Jacquerus the Area of the Area of Routes, 80 Rowing dux a state of the Area of the Area of the Area of Routes, 80 BEEN REAL of the Area of the Are that point is fordation if ...

30 E of prine Third is an a fart of magonry on an emi- of Routes, 114. nence.³ A small a refer is criven in smelting and selling Beschreiburg von . the south, Lat. 26° 10', Jolg 77' 37.

BEEJAPOOR. *- A runded town in Sattara, near, the in part i. 408. eastern frontier, towards Hydraliad, or the territory of the Nizam. Duff 'gives the "his wing account of its peudenon : ' Het of " The walls, which are at how grone and very folly, are to Mahrattes, 1. 341." this day entire, and being armounted by the Supplies and minarets of the public' fullings, still present to a spectator from without the appearance of a flourishing city ; but within

* Beejapoor of Briggs's Index , Bijapur of Elphinstone and of Sydenham. < 294

Bengal and Agra Guide, 1842, vol.

BEEJAPOOR.

all is solitude, silence, and desolation. The deep mcat, the double rampart, and the ruins of the splendid palaces in the citadel, at at the former magnificence of the court. The great mosque is a gland edifice, and . a comb of Ibrahim Add Shah is remarkable 19 de rlegant and graceful architecture. But the chief festilise in the scene is the mausoleum of Mohummud Adil Shah, the Louis of which fills the eye from every point of view; and though in its h eatnely devoid of ornament, its enormous dimensions and austers simplicity invest it with an air of melancholy grandent, the harmonizes with the with and desolation that a strugge it. If then viewed as "surry runs, the remains of that we rether as present exist are erceedingly grand, and as a standard of unord anything of the 1 and in Europe." The four without with the walls of the city, is a tramport flanked by this way is of different dimensionally ditch and a very set unding it, and a citadel in the aterior. Pless works as hery strongly built, having a toment both insele and out, of hewn stone, careful-j and skillidity hild in hummortar. The parapets are of the sidne materal, and are nine f. * high and three feet thick. The ground plan of each tower . - "vicircular, having a radius of about thirty-six fect, and the curtains, which appear to rise Linia i a bottom of the litch, vary with thirty to forty feet in height, their thick the tening same first and fort. The ditch, which in many part and to interview cash in rock, is from forty to fifty feet in blog ith, styrable c ... ht en m depth. A reveted counterscarps in anserrought ; many places, and the remains of a line of masching a murraits a parallel direction, at the discusse of about saven pr yalls to hout of this, point out the be redary of the case of the counter-scaring for the data of the counter-something a current of the counter-tion a curcle. The works of the counter, or inner the start of the counter-id, are also of hewn stone, constructed with great substity, " the defences consist of a rampart and fausso-braie, funked by towers," and a wet ditch about 120 feet in breadth the space between the ramparts and the wall of the fausse-braie is very broad; the ditch, entirely surrounds it." . "The circumfer," of the counter-scarp of the ditch is about five furlongs water is good, and contains abundance of fine fish, but no alligators, as has 294

 As Res xiii, 434
 —Sydenham, Account of Bijapur.

⁹ Sydenham u‡ supra, 405.

⁻ **2**21

BEEJAPOOR.

been stated by former writers." To the westward of the fort is the ruin of a vast city, which, from the innumerable tombs, mosques, seraies, and edifices of every description, may be concluded to have been one of the greatest cities of India. It was formerly divided into several guarters, one of which is six miles in circumference, and is said to mave contained a hundred thousand dwellings. Within the fort is the mausoleum of Sultan Muhammad of Beejapar,4 who died in 1660. It is 4 Sydenham, ut 150 feet square is inside, and upwards of 150 feet in Prinsep, India height to the to Tables, i. 151. Outside the the part , punded from the face of the buildon, by an iron Cold Free perolite, which is popularly reg rd 1 as a press all a first "he effects of lightning . The way" Masjit, ol rul 1 .: Swidth, is a beautiful structure, But 704 deeps icd be Kinghan is isplendour by Aurungzebe, who plundered it when I Frank she oity. Among the various wonders , of this runned der this of the extinct kin doin of Beejapoor, not the least remarkable is the vast gun-called Kark i Maidan, or " the King of the Plain," was of the largest pieces of brass ordnance in the world.⁵ . The muzzla is four loss eight inches * Elphinstone, in diameter," the calibre to feet four inches, the length nearly ton. fifteen feet, the weight borcy tous, to Its removal to England "Duff, Hist of Mahrattan, I. 118, has been suggestift by the Bombiy gevenment; but as the expense of its and the a store the a store the at st. 00,000 rupees, the horas dimension an epinion, that the object proposed as " " alicent importance to justify the expense." There is find wells, yielding excellent "Bombay Pub. water a still mind I have supply was, formerly afforded by aquedacts from the same and the same tormeria anoraed destroyed previously to the same to with the view of strait-ening the supplies of the best of the best of the citadel is the ancient temple in a style similar to that a filtera a state of pears to "sydenham, ut supra, 447. * According to Sydenham, Colonel Sykes states the diameter to be 116 feet.

116 feet. 🕴

† This monster gun was cast by Chulchi Rumi Khan at Ahmednuggur, 1 Briggs in Note where the huge mould may still be seen. It was taken from the king of on Fenshta, ill. Ahmednuggur by Muhammud, the king of Beejapoor, who reigned from 1626 to 1660. This fact was recorded in an inscription² on the gun, erased * Sydenham, ut by order of Arungzebe, who substituted the present inscription, stating supra, 445. that he conquered Beejapoor in 1685, w

supra, 436.

Disp 3 Nov. 1853.

230

295

be the sole relic of the race which ruled here previously to the Mussulman conquest.

9 III. 8.

¹ Perishta, ut supra, Sl.

The founder of the Mussulman state of Beejapoor was, according to Ferishta,9 a son of Murad II., the Osmanli sultan; on whose death, his enccessor, Mus annual II., gave orders that all his brothers should be strangled. From this face one only, named Yusuf, escaped, by a stratagem of his mother. After many adventures, Yusuf is stated to have entered into the service of the king of Abmedabad Bieder. in which he raised himself to the highes pflices of the state. On the king's death, he withdrew from Ahmedabad to Beejapoor, and ded mad, since if its king; the poor is at the same tine acknow in the thirt Lin. Youd's with great prosperity, and estimate is doministic strated to the some con took Ton from the Portuguese ! His resources must how yr is as he ben't the vast citadel of Perpapoor. He dud 24 3610, 22 gris marceeded by his son Ismael, who died in 15th a state of his sog and ing or Mill's Add Shah was widely different, he h. view best i wied sud blinded, after a directious and in-given is the state of a sub blinded, thus making way for his yes i on it our Ibrusie, a profugered man, who died 1557, and was sheen tool by his som - h Add Shah. This king contode (dea main the kings of Athreednuggur and of Golconda, against has been, the rao or sovereign of Bygm agar, and, with the excertion of the pailshah of Delhi, by h. . , greatest potentate of India. Raja Ram was, in 1564, As ted in a * Perishta, III 181. great Latit 14 of Talikot, on the river Krishna, a Thang made prisoner, was 1 at to death in cold blood, and is think taken and sacked The wall of Beejspoor, the Jan. " sept or great mosque, the aqueducts, and zome other great works of the city. were constructed by Ali Add Shah, whose death occurred in 1579. The throne, on this event, passed to his nephew Ibrahim Adil II., an infant, whose interests were managed by Chaund Bibi, widow of the late king, a woman celebrated for her determination, talents, and energy. On Ibrahim arriving at years of discretion, and assuming the government, he ruled with ability; and dying in 1526, after a reign of fortyseven years, was succeeded by Muhammad Adil Shaw, under whose reign Sevajee, the notorious founder of the Mahratta 296

BEEJAPOOR.

sway, rose into notice. Shahjee, the father of Sevajee, had been an officer in the service of the king of Beejapoor; and the first aggressions of Sevajee were made at the expense of that state, from : "iv, in the interval³ between 1646 and 1648, ³ Elphinstone. he wrested seve. Tts: soon afterwards he took possession of 425-427. the greater part of the Concan. Muhammad, however, had a more formidable enemy in Shah Jehan, whose son Aurungzebe, in obedience to the imperial mandate, besieged the city of Beejapoor, and was on the eve of taking it, when he precipi- " tately marched away to Acre, whither he was drawn by intelligence of some court intr. wes, which he feared might end in " but at supra, his destruction. After humale is the power of Sevelor 1 160. rapidly increased, and think of the and I Bue foor propurtionally declined. If the mail is a first of the in 1572, bolt the Scott Hist of kingdom, they good descending to the infate structure in 25. Deccap, il 35. Secunder Admit hab, the list of the infate structure in the throne, as, in 1686,* Aurungzeb: to K . . . end to its existence as an independent, where is not your was and wonderful raise passed, with the adjustic together the Mahrattas during the decline of the Way of Dets, in the early part of the eighteenth control of the pushed into the pu government, and were included within the survey survey and by that government to the migh of Saward and As mise of that state manufactor I way anxiety for the procession of the Transdan grandeur in Beejapoor, and splendid rema adopted moses - - mairing and upholding there and since its escheat, the Bor. government has acted in laudable spirit, having orken measures, with the are said of the home authorities, for arresting the further player so of dilapidation in the buildings, as well as for collecting and preserving the relics of manuscripts, coins, copper-plate inscriptions, and other curious and interesting relics of the past." " Bombay Public Distance from Sattara, S.E., 130 miles; from Poons, S.E., 170; 1850. from Bombay 245. Lat. 16° 50', long. 75° 48'. . .

* In Scott it is stated to have by a taken in 1688; but Elphinstone, Duff, and Sydenham agree on the data i tod In the inscription m de on the great gua by order of Aurungzelle, the date is stated to be 1685; but Sydenham observes, "The neatness of the chronogram is a sufficient excuse for the mistake of one year." 297

-... Id. 29 June, 1859. 2.*

¹ D. 444

1 E.I.C. Ms. Doc.

² Transactions of Medical and Physical Soc of Bombay, i. 51---Gibson, Sketch of Guzerat.

E.I C. Ms. Doc.

¹ E.I.C. Ms. Doc.

² Garden, Tables of Routes, 145.

L.I.C. Ms. Doc.

LIC Ms. Doe

annexed to Tour in Rajwara,

Annals of ² Hist of India. 3 i. õ. ⁴ Memoir, exarlii ⁵ Index to Man. 6 Malionaedan Hist iik 791. 7 Ferishta, iv. ⁸ Trans. in India, # 367. ⁹ Rejwara, I. 1 Mem of G. ٦ Thomas, 128. ² East-India Gazetteer, Index. ³ Utsupra, H. 178, 184,

BEEJAPORE, in Guzerat, or territory of the Guicowar, a town on the route from Mow to Deesa, 200 miles N.W. of former, 60 S E. of latter/ Population 12,000.² Lat. 23° 32', long 72° 45'.

BEEJEE -See Baujes.

BEESEEPOOR .- A town of Purlahkemedy, one of the Koold states, on the north-east frontait of the Madras presideney, distant S.W. from Goond in the rules. Lat. 19° 33', l'ug 84°. õ

BELIUL .-- A river of Baghelrund, rising in Rewah, about lat 24° 10', long. 82° 30', and, flowing in a north-easterly direction for, thirty miles through Bowsh, and twenty-five miles - mark Mappine, falla - the river Sone on the right bank. 11 1at 21 ?2', long. 33' 1

· REEJWAR, Su'the Raipoot state of Alwur, a town near the deft bank of the Saufie Nulla, a torrest dry from November o July, Low & Ay, Speading during the raine. Distance S.W. fight T ... us miles. Lat. 27 45 stong 78° 35'. BLODE T . in these India, & we got the native state of

Took, Dr. How win 72 of Streer Khall, History Tipl' from Took 18 miles , Ist. 25 23, tong. 75° 446 40- 5 .

PEEKALARIN or BIKANEER, I water of Pit totana, is bounded or the worth by the British district of the gennah; on the east hy heat of fluxing and a Sherry uter; on the south-east hy Sherry uter; on the con. So is and on ." and on •& we between the west by Jessuliant with Bahar & por *#90 miles² ² Boileau, in May lat. 27° 83 - #9° 55', long. 759, 30-75' perms, of a direction from poky to sor a direc-11 2

* There # ; "but diversity in the manne" el is spelied. Rajasthan, il. 178. It is given "Bikanor" by Tod 1 In Elphins. ↑]us# it is written 4.8 "Bhicaner;" in his "Account of Cabool" it a the d "Bikaneer;" in Rennell' we find it "Bickaneer," and again," "Bickanere ;" in Price," "Bikkaneir ;" in Briggs's Inder," "Bhikanere," in H. T. Prinsep, "Beekaneer;" in Boileau, " "Beekaner," in irancklun; " Heykaneer;" in Hamilton, " "Bicanere.", According to the account of Tod, " the town and state were founded 1459, by Books, a Report adventurer; and "the spot which he selected for he capital was she birthright of a Jaut, who would only concede it for this " we, on the condition that his name should be linked in perpetuity" " " "surrender, Naura, or Nera, was the name of the proprietor, at en lin a called to us unn ; thus composing that of the future capital Bikaner," .

tion at right angles with the former. The area is 17,676 square miles 8 There is throughout the whole country pro- 3 rigon. Surv. bably no eminence having an elevation of five hundred feet Report. above the average level, though in many places the whole surface is overspread with undulating sandhills, described by Elphinstone4 as "exactly like those which are sometimes 4 Account of formed by the wind on the seashore, but far exceeding them Caubul, 1. 6, 7. in their height, which while from twenty to one hundred feet." The consistence of these is so loose, that men and quadrupeds stepping off the besten with sink as if in snow. It does not appear that there a 3% permanently-running stream throughout this territory, though considerably exceeding Skily in an. Boile us states, the "incutry may be traversed for a hundred " supra, 168 miles w hout meeting a sunning Gream was inch do p" The K Sari nuddy or stream flows from Shekaweth e ares to eastern frontier, and is shortly lost in the sand; of B. chancer, The river Gagur, the channel of the dramer fion has part of the Sub-Humalsyn extending Patrice I the Sur A the Jumna. scarcely entens Burket, or ere it is grears, if so the effects of evaporative and sometion, during & optimus has bed, with the durante the Ghara, at a point about twenty miles 107-Colvin, on above the ware a boundpore. Water for the most part the Ancient Canale Who obtained, the quality of the water-is and forey id brackish and the supply generally d'spinet, that two" that two" the set of a might exhaust it " The gentite Elphinetone, ut well for 7. is fort of Beekaneer is three handled supra, 1 7 feet deep, and the bucket is let down, the noise pro- 1d. 16. duced from its striking the water is represented as equal to . that of a great gun Bosides the supply from those wells, a scanty and precarious resource is found in reservoirs of masonry, ten or twelve feet deep, and about half that width, replenished by the periodical rains.¹ After heavy and conti- 1 Boileau, 18. nued rains, there are a few shallow salt-lakes, or surrs, as they are vernacularly termed, that on fuc setting in of hot weather become dried up, and leave a thick crust of salt,² which, though 2 rod, if 208. of inferior quality, is removed, and used for commercial and

BEEKANEER.

¥ £ 208.

domestic purposes.* Rock formations appear to be not of frequent occurrence. Tod³ states, without specifying localities, that "occasionally the sandstone formation rises above the surface

At Khs. * between thirty and forty miles north-east of the

Near the essturie is atio, at

town of Beekaneer, is a rock at present quarried, and yielding a fine hard red stone, universally the infacing the better class of houses, for which purpose it is risk attry and curiously carved by the native stone of the sufference interview to the southeast of the town, the formation is high soft instance, and in the same vibility are querris direct matter conglomerate, like massive agates embedding is a light sclearbous matrix, which is broken up and burned into line, the nodel scrates

up from beneath the early and in the same valuety is the little qualcal hill of Betunneir, in which copper-bures have been worked, but some rainquished, in consequence of the unprofitable result. Altogethetic for thing can be bure dreary than the general aspect of the country, eval to the univ great of the capital. Elphinstone⁶ says, "Within ten y that the town

was as waste as the wildest part of ATI Fire Nor did his experience of remotor parts lead has to be a fire of favourable opinion of them. "Among the most design of sand," he observes, "one occasionally in ets with a visue, if such a

name can be given to a few rows when a view of it will an the low walls and realised of 2 like little ske a of come are are sur-

fields, which depend for water calls and dows, and which bear thin erops of this poores live of antre and of bajra, or Holeus spicatus; and this last, is full it to risk on the most sterile countries, goods here with difficulty with stalk several

the well as the houses, whe so dry, the is stery happened the titch fire, the village weu't be reduced to askes in five

These miseralls about no surrounded by a few

being used as brilling-stone.

⁴ Boileau, 178,

"Elphinstone, 1 6. Chooroo, 5 large ma ses of kunkur, or soft Hogestone, are dug

⁶ L 15.

7 Id L 7,

¹ Ut supra, p 20. ² 105. mių stes.

* foileau mextons, at Kollath, thirty miles south-west of the capital, a collection of water, which he in one place' styles a "very extensive sheet of water," in another, " a very large tank;" but does not state whether it is freah or otherwise.

feet from its neight "a" The least parren tract is on the

south-east frontier, where are many patches of arable land, 8 . Bolleau, 169. and where water is found nearer the surface than in other parts of the country. The sandhills in some places produce a scanty growth of harsh juiceless grass, and of mimosas, caper-shrubs, and phoke, a shruk from slight and tender stem, and branches . . 9 Elphinstone, i 5. serving as fodder for somels.9 ٠,

The climate is characterized by extraordinary extremes of temperature, as warding is "the sun man te above or below the horizon. These is the artoeptional to evidence of Elphinstonel respective the state of the regards the closing part 1 Id. L 12. of the year'. Press of the capital the beginning of November, the number of the mission # great mortality. "Thirty sepoys," he sistas, " without reckoning followers, were taken di us the course of one day at Nuttoesir, and forty persons of all descriptions expired during the first week of our halt at Bikanter. The great difference between the temperature of the days and nights no doubt contribut and this mortality. Even the English gentlemen used to entire Your cold during the night-marshes, and were happy to kindle a large fire as some transference our grand; 5 to the the became powerful si carifing tile auroing, & Fro w. is w. is with a feverish her Thich bred till ta set." Boileau found the weather pierch it cold in whiter, and even in the beginning of February ico was formed in consideral my antities on the ponds, and the "Serence several of water make a shall were fundpletely fiv . - But we the 5th May the temperature was * Rajwara, 167. in the same test. Yet ander this great heat the air was not found unhealthy, and there was not a sikk man in camp; so that a comparison with the effects of the seasor excountered by Elphinstone, would seem to show that the many waltry is the A. 5 5 1 more healthy part of the year.

On the number rat asture of the tid at insis in this country accounts do your Art othy agree. Tode says, "The "Ut super, il 204. nil-gau, or elk, and deer wars kind, 'are plentiful, and the fox of the desert is a besutiful lig "Inimal. Jackals and hyænas are not scarce, and even hit we by no mean" "nknown in, Bikaneer." Boileau, Lowever, though not positivaly denying the alleged fact, helic on 5.1t tigers and leopards are never He adds:4 "A few deer are to be found eastward 4 170. seen. 801

of the great desert, but game, or game-birds of any kind, are very scarce in these quarters. A few wild ducks and grey partridges now and then show themselves, but I do not remember hearing that hypenas, wolves, jach als, foxes, porcupines, hares, or any of the ordi-ary denize . of Indian jungles, are commonly found here. Stakes are, Lovever, so common in some parts, that the villagers wear longings or long gatters of ³ Ut supra, i 0. leather, as a protection "minut these reputes" Elphinstones reports the presence of the garakir, an equine quadraped generally called the "wild ass," but the shape of which he considers more resa. Aling that of a mule. He also mentious antelopes, and roman and called the desert rat, but which " is more like a squirret than a rat; has a tuft at the end of its tail, and is often seen sitting upright, with its forefeet crossed, like a kangargo. It is not unlike the jerboa, but it much less, those of a dam, with backs of a brown columna. 'In one part of the 'A with their legs and held up to a period height are block, c. To enother white 124 : "his bolween these colours and the brown is so distinctly marked, which the one kind seems as if it is the the ding of a laber think and the other in white wat? 3 Parts 18 1 1 and 1 to a whit is salt "

The people find their promotive regentric in pasturage. ' Near 8 Bolleau, 194, the town of what wher is a true salled the John Jungul. ret fine bread of cancels and of horses. . Of such a . A number are sent to Amere and of an place to the curvaid, and find a ready sale. a bagy Marrel fetching between 71. and 81., a r . bout .. In that sum. Tod⁹ reports that 1001 mar-Tod⁹ reports that 1001 way given for superior one. Kine are not not so any gold as a med: their pulk forms an intert at pass of dias any for signalarified butter, is a considerable . rhele of trade. Large & Time of sheep contuive to subsist out it is senaily here in the connect shrubs of the deserv, and the recently here is bod, is "the staple commodity both of manufacts is is the in this region. It is worked into every article the stable and female, and worn by all, rich and post. Is is reduced from the loom of every tarture sud quality for the post of the tot the senate between the tot the senate between the of every texture and quality, from the coarse blanket at three rupees per pan, to thirty rupees. the quality of these last is very fine, of an intermediate texture between the shawl and 202

- 61.8.
- 719.

- 11, 203,

1 11. 204.

BEEKANEER,

camlet, and without any nap. It is always bordered with a stripe of chocolate-brown or red. Of this quality are the do-patis, or scarfs for the ladies. Turbans are also manufactured of it, and though frequently from forty to sixty-one feet in length, such is the fir nese of the web that they are not bulky on the head" Mon, goats are kept, and their hair and the refuse of wool are put affactured into cordage and coarse Under the " amout agriculture of this corrtry, the cloth crops are a sort of mult, That's (Holens spicate strand C'sa seolus aconstifoliur : A the some situation will finche sains fall abundantly and searonably, the produce is considerable. Wheat, barley, and the better kinds of pulco, are of necessity imported. Some of the cucurbitaceous tribe succeed well, especially the water-melon. Explanatone observes: 417, 36 midst of so and a country, the water-melon, the most juice of fruits, is found in profusion. It is really a subject of wonder to see meloin w. es or four feet an circumference growing from a stalk as stender as the of a common if migin the dry sand of the desert. They to se, and perhaps re bure some cultivation, but they say it been a share all are prance, as if they grew will be there is that a large a suffices to allay the there is a first set is more in the creating, 2 Tod, 0. 201. however, is of a must a particulation acter. Tod, who had the all sol. inclined to view the dark mac of his subject, thus describes the straits to which human dature is reduced for obtaining subsistence in this ill-favoured soil --- " In these and -- sgions, where they depend entirely on the boy was for water, and where they calculate on family ever, . r, nothing that can admi-• , seeds of the grid grapes, nister to the wants as the bhoorwi, buroo, . , an, calletied wil mixed with bajra-flour, enter much para the food of the poorer classes. They also store an gleat quarter ies of the wild ber, khyr, and kharil berries; as ' by long pods of the "yra, ast-ingent and bitter as they are, are dried and formal . to flour. Nothing is lost in these regions which can be converted into food."

The manufactures and handloss of arts, with the exception of those in wool already adverted to, are of no great moment. The most important are in leather, sugar-refining, goldsunths' work, iron, brass, copper, stonemasonry, currying, weaving, dycing, and carpentry. The artisans of Chondasir are noted

Bolleau, 175.

for making very handsome carts 4 for the draught of two bullocks. They are constructed in a rather ornamental style, are light, strong, and skilfully put together. They are sold at prices from 61. to 101. each, "though barely carrying more than the vile sug:... of Bengal, which is rudely built," and seldom costs mare "han (..., shillings.

The manufacturate of Beekaneep waa formerly much more cons is will than at present, and pendely at one time formed the primeipal resource of the country. As long as Sirhind was the scene of frequent and sanguinary contacts for the empire of India, the channels of commerce passed farther south, through Rajpootana and the descel : but British supremacy over the 81kh states having . As which have complete security for person and property, the 'r ar tranks of commercial communication from east to way, are 1 my in the vicinity of Loodiana. Ac ording to Tod, with a state of the capital tions formarly , reded "dra here leeted throughout the whole of the R Smilling will as estimated at above two has, though an felling short a one. Of this amount, half is coll . A at Ruggurh, 153 shief, commercial mart of Bikaneer a grand of the Barrie , the have cut off the com-munication and the run de, a set of much of principle within this state, have had the effect of managing merchants from visiting it; and the caravana from ? Alit. Heavilpore, and Shikarpoor, which presed through the more in the eastern states, have we rly Nar luned the round of The only duties of which he [the rank] is bertwin me plosy of grain." Still Boilean considers that, in a - on with the rest of Rajpootana, Beekaucer retains some f commerce, as he found articles; French musical-boxt, choware, ivory toys from Herat, American glass versels, fine fabrics of silk and cotton. gold thread mlaby "y, c inm, sugar, and other valuable

The majority of the population are by descent Jauts, a people inhabiting from a very remote period a widely-extended

* II 20**6**,

country on the east of the Indus from the Himalaya to the Indian Ocean.⁶ To that ancient stock it is believed about h 179. three-fourths of the people of Beekaneer belong. The predominant race are Rapposts* of the Rahtore tribe, of which class is the rajah, a descendant from Bika, the founder of the state and capital. Brahmins of the Sarsote (Sarasvati) tribe are numerous, and are is to be peaceable and industrious; lax in practising the inter their religion. . they est flesh of various kinds, 3 bie tobacco, and trade in kine There is also a considerable number of Jains," The Charuns, t of 7 Boileau, 24. Rajpoot origin, are an infifential class, who, by the assertion of the loftnest preventions such the evercise of the most wily arts of priestoraft, or trive the thempile is and properties of the community at a mark the projudices of users, eating and the projudices of users of the projudices and drinking with bittle either the scrupic or discrimination. Tod," whose ad air fion of the angiears to be far more urdent than judnemus, save sould make the best soldiers in the world if they woah, Jubma to discipli ö, as they are brave, Soorus Will wond for a the Kohen without a single suttee sharing the formal jule." - A: the Jist sacrifice of this kind that occurred uf the Rive will, the spar ed rajah's second son, an exceedingly and m, was burned "with the widow Deep-jee, a print-.house of Oodepoor, who was in the prime of eas it and, being reported about sixteen or seventeen year. of age at the time of this craw sacrifice."⁹ This was in the Hindow sort 1882, corresponding with A.D 1825.

⁶ Tod, i, 106.

iı, 199.

Boiless, 21.

The language of the country is a dialect of Hor is The annual revenue of the rajah is stated at 55,0002.1 the 'BIC Ms. Doo. . * The Rajpoots form a subdivision of the Khatid mania. vy (aste, one of the four primary castes of the Hindoos. The four set is point is the

Rajpoots are Sesodyas, Rhatores, Kutchwas, and Chowst . ¹ + A sensible account of the Charuns, and of the Bhats, a class resembling ¹²⁸. them, is given by Ma'--'- '

Statistics of Native fillest es. 1 Malcolm, Central India, IL

1 Id. 131.

806

⁹ Elphinstone, i. 6. Boileau, 19.

⁹ E.I.C Ms Doc. Statistics of Native States.
⁴ Tod, ut supra, in. 198.

⁶ Franklin, Mem. of Thomas, 186.

India Pol Dirp. 11 Nov. 1835. half of which is derived from the land. With such moderate resources, the rajah is reported by Elphinstone to have contrived to maintain some degree of decent state.² The military force, maintained partly by feudal arrangements, amounted in the year 1848 to upwards of 5,000 regulars, horse and foot.³ The population is stated to all parts to 539,250.⁴

Beckaheer, Chooroo, Kosseth, Ruttungurh, and Reni, the principal picture are separately noticed in the alphabetical arrangem T.

In 1799 Pockaneer was invaded by the adventurer George Thomas, who forced the raish to pay 20,0001 as compensation for all and proper in the raish of securing binsel " a solution of Bahawulpoor, as well as proved in the raish sought English protect in a solution into a treaty with the East-Indue Computer and the most of his brethren, was not

The rain of Beekar is the most of his brethren, was not so forther is the to source if a unit of og obedhence of his delets is the to course if a unit of the succeeded, by means of aid alloyed by a British Authorities of Delhi, in suppressing and a source of a pair among his thakoors, he applied at a second of a pair among his thakoors, he applied at a second of a pair among his thakoors, he applied at a second of a pair among his thakoors, he applied at a second of a pair among his thakoors, he applied at a second of a pair among his thakoors, he applied at a second of a pair among his thakoors, he applied at a second of a pair among his thakoors, he applied at a second of a second of a second of the treater. The Course of the second of the treaty was concise with second of the second of the suppression of a second second of the second of the second of the treater is a second of the second of the second of the manently against his own subjects. He must, it was determune free them in obelience by his own means, or if conditions is submitting the whole of his differences will his is a submitting the whole of his differences will his is a submitting the whole of his differences will his is a submitting the actualistation of the British government be better administration of his territories. This decisif, and appear to be a sound one. If the Britis government be squared to interfere, they have at least a righ to understand the grounds of the quarrel, and grant the r quired aid only on terms consistent with justice to all partie

It seems, moreover, quite clear, that the fifth article of the treaty does not apply to cases of internal revolt, and that the operation of the seventh is restricted to the particular case which gave rise to it.

Among the original contributors and of the fund for the maintenance of the Shikawuttee bilete was the righ of Beekaneer, whose quota amount ad to 2,200%. per annam. The payments were made till the first 1844, when the British go mment reliev I the rajah W whis charges thing upon thenisei - the er wexpense of the force, - Sir Sungh the 7 India Pol. Disp. reigning, source, apacended his father Maharajah Autoun Singh in 1851.2

In the Ayean Athen and the tor ary is mentioned a paircar in the Soubah Applet and in start in the start of anticipant of a start of a

u be iqual to IV, 40) BEEKANEER 1. B. A. S. A. Capital S. (" Luppoot LIC. Ms. Doc. state of the same grant of the singularly desolate tract, the soil being hard, shony, and totally unfit for cultivation." Viewed from the structure of Boileau, Rayword is Boileau, Rayword is Soileau, Rayword is Soilea a great and magnus the ter in a mounted by Elphinstone, Acmany round towners, and rest in the indian battle count of Caubul, in ments. So imposing the task and the approached lowers whether if the Thinking is a set maker. Some striking outline of the lofty fort, add to the I distant management ance of the place The will is three miles with the bart win circuit, built whok- of stone, with five gates and, three sally-It is six Lot thick, and from fifteen to there get ports. high," including a parapet size study and two feet at the Boilean, 18. of the site being interest of deep in the solution of the site broken up the whole esplanate in that que a site soil is kunkur, or calcareous conglomerate, interprojed with mliceous pebbles, the aides of the ditch, though not lined with masonry, are nearly perpendicular; the dept's as about fifteen feet, the breadth twenty, the interval between the wall and the - 807

21 May, 1844.

8 Id. 16 June, 1859.

Raywara, 169.

x 2

ditch from twenty to thirty yards; but in some places the excavation has been quite filled up and obliterated. The interior exhibits an appearance rather flourishing, there being many good houses fi ed with red sandstone richly carved.4 Even the poorer kind of houses are carefully painted with a sort of reddish ochre, "busdes! a. . . abouts, which gives the place an appearance of great matuces and uniformity, the walls being all red, and the doors and windows white. There made or sublivious allottid exclusively to are distir the respecties trades and crafts Instead of the we great well described by Elphinsteue, there are now with the walls eighteen, each having a dep'h of about 240 feet i several of these are grite new, be is ally faced with stone, and each secured by in inclosure and days. Some of the temples are conspicates objects, especially the minerpal one belonging to the James, which is summer and it is lefty spire visible for many will a every dia to the "a mile north-east of the city, P 2 Corr detacher. To T . Jeliadel. It is about three-growing of a mile rate two gates, and is surrounded by a rampart with _ merous large bastions about forty feet high, and * fausse-brane, running all round in a direction paral 27% the curtains, subout following the convexity of the bashers . All these definers are constructed of good masonry. The desidestearp of the deals is not fixed with mean pry all my -. "watheretion is weak, being harrow at bettom, there is this bast file at the top, and twenty or twenty for the p. Guisido the citadel, and close to its nd Ames Lagle, is a tank now dry, fared with masonry, 200 yaths long and 140 yards broad ; and on the north side of the cities ber carthen tank, containing small quantity of water. " The raub's residence occupies nearly the a hulp aside of the citadel, and contains siz ral gorgeous state aper ments, right and tasks if gravented with mosaic, * duary; and other sculpture ar in aufusion of bage mirrors. In, adately a name to winder of the palace is a nonagerie, containing with "stills, tigers, nyl-gaus, and various other wild animals. Four miles east of the city is a place called Devi Kund, where the bodies of the deceased members of the ruling family are buried, and their monuments erected. Those of princes who died married exhibit their effigies, and those of the

⁴ Boileau, 17.

⁸ Account of Caubul, i. 16.

808

suttees, or wretched women who had been burned alive on their funeral piles.

The inhabitants of, Beekaneer are very slovenly in their habits, wearing their clothes in a state of extreme filthiness, and allowing the most louthsome dirt to accumulate in their houses, as well as in the streets and other places of public resort. Boileaus states the population at nearly 60,000, which 6 175. coincides with the estimate of Poll who states the number of # 1. 198. houses at 12,000, and assigns free persons to each house; but it seems scarcely credible that a country so sterile should be able to jurn h the necessaries "" "e to a town having a population of 60,000 persons. Dissice of Beekanee, N.W from Calcutta 1,175 miles, from 5 1, 113 miles, Aux 28°, long. 73° 22'.

BLEKASUR, in the Sarpoh state of Bickapper + Tillage Garden, Tables of on the route from Nager to the er Bickaneer and Balance S.E. of the latter. It contains sixty houses, Anjugi downs. water from a well. Lat 27° 4°, loit, 73° 50 . .

BEELARA .--- A town To native state. I Margar, or B.I.C Ms. Doc. Joudpore, distant E. from pore 42 miles and 32 11', long 73° 49'. . ⁴* × ...

BEELKAW .- A town in the peninsula of Kattywar, form- BI.C. Ms. Doc. ing part of the possessions of the Guice gar, but place ader the political management of the pressioncy of Bort I, distant S f . "Palkote 61 miles. Tan 25 77 Ing. 70° 40.

BEE T'm the Baree Donab different f the Purjuh, a EIC. Ms. Doc. town situated on the left bank of the Chensel, the miles N. of the town of M. Lat. 30° M', long. 71° 34',

BEEMA .-- A I rising about lat 19°5', long . 1 the table-land of the ict of Poena, preads of 25, in (25, 1), elevation of 24, is above the level of the west if usies a sykes, Deccan, south-easterly direction, and traversing, during a course 2.380 413. miles, the listricits of Poons, Ahmednugger's "holager's and the territory of Shitars, enters the dompset of the and after a further course of 120 miles, for juin the E. ou. river in lat. 16° 24', long. 57° ?0'. - - BFEOR .- A yillago in the shire sughur, lieutenant- E.I.O. Ms. Doe.

governorship of the Norta West Provinces. Lat. 28°, 11', long, 76° 19'.

BEERBHANWALLA, in the British district of Bijnour, E.I.C. Ms. Doc.

Routes, 296.

BEERBHOOM.

lieutenant-governorship of the North-West Provinces, a village three miles from the right bank of the Ramgunga (western) Lat. 29° 32', long 78° 42'.

2 E.I.C. Ms. Doc.

² Parl Reture, April, 1851.

³ As. Res. zviti

-Uaider on 🏾 🍽 Geology of India.

728, 784, and

Damoodah Valley.

1 Dict. 807.

map-liomfray on Coal-field of

Journ As. Suc. Beng, 1842, pp.

BEERBHOOM,1 * a British district in the presidency of Bengal is bow ded on the north by the British district of Bhaugalpore; on the east by the British districts Moorshedabad and Nuddea; on the stark by the British districts Burdwan, Bancoora, and Pachete; and on the west by the British districts Ramgurh, Pachete, and Monghyr. It lies between lat 23° 32'-24° 40', long. 86° 25'-88° 30'. The area is 4,730 square miles.2 Though part the district is a thin eighty miles of Calcutta, hittle anerectory information xists concerning it In the ner " And herry-east part are extensive highlands, connected with the Bajmairt hills. The remainder of the territory, about three- out the of the whole ? level, and traversed by numerous torrents desonader; from the highlands, ad, taking a direction esst or south bet until discharging themselves into the charge's sider of the Bhagrunce or Damoods, shour contents find 1 ir way to the estuary of the Gaugas. Of those torres to sue of the principal is the Hadice, which mong in the Redard de wiet of Ramgurh, flows through it south-eastersk section is a less then outers this district, three dishes the section is a southerly course for forty miles, and iquentiy to a ra cast, forms for ninety, nilos the boundary between it and "." British districter Parhete, Bancoors, and Burtten, and discharges inall at 4 south-ession extremity of the district into the magnitude. The Barak a rises in the Pr E "istrict of R = th, and traversing the said western er a for this diam i for thirty miles, falls were tor Dame is, which last river ... this district for twelve miles, filling in that distance the so the boundary towards Inchefy. The other stream "must policeable are the "attarjor, Dalada M. J. ad Kalph Laterite, "posing some-- sandstown," but more frequerly on gness or granite, ŧ. : I is to be the preve ag formation, especially in the eastern Coal⁴ an⁻ iron-ore in vest quantities and excellent DELL quality exist along the example * the Damoods and Hadjee, in the southern and western parts of the district. Much the * Birbhum, "Heroes' land," from Bir, "hero," and Bhumi, "land." Birbhum of Richardson.

greater part of the country is under forest or jungle, harbouring tigers,⁵ leopards, bears, jackals, foxes, wolves, and wild Bengel and Agra · buffaloes; wild boars commit great havoc, and rewards are part i. 486. offered by the government for their destruction.6 Serpents " Bengal Rev. are very numerous, including the monstrous boa and deadly 1851. cobra-di-capello. The most important timber-trees? are teak - 7 Bengal and Agra (Tectona grandis) and sal (Shorea robusta). Rice, sugar-cane, and indigo are the staple trops there are besides cultivated gram (Cicer arietinum), tobacco. various kinds of millet, maize, sesame, and other sorts of oil-souds, ginger, and turmeric. The most important articles of same coal and iron, lae, indigo; tumber, corres sugar, hides, silk, and coarse piecegoods

people are reprovented is in the most part a rude race, addicted to the excerning of intoxicating drinks, opium, and macking! The pear, to be fer places which can properly be styled towns. Suri, P. hwari, Sarhat, Surul, Nigor, are the principal places."

Of three ver sular schools previously in operation in this distingt two have a start with abolished by the start ment author ties. Of is..., sing, the latest report able, both the attendance of minils and their R

Beerd acquired by a East-India Company in Provinces of Bengal. Calc 1765, by the standard of Shah Allnm, padshah of Delhi,¹ granting free wanny of Bengal, Bei and Orissa.

BEERCO , in the British dimit Anapore, presidency BIC. Ms Doc. of Bengal, a towns two miles N. of the share of the Bay of Gladwin, As. Bengal, distant from the town of Mil ... re, S miles; from Celutta . Lat. 25 3, 10. 3. 87° E.

BEERGUNATION British of trict of Dinajepers, pre- E.I.C. Ms. Doc. N. of the first A. Lat. 25° 43's mg. aldency of Belly Darjeeling, 1'r 88° 36' * -An Ex AC 1.

BEERKOOR.---A town in the native, sate of Hyderabad, E.I.C. Ms. Doc. or dominions of the Nizam, distant N.W. from Hyderabad 89 miles Lat 18° 29' long 75° 52' miles Lat. 18° 28', long. 77° 52'. 2

BEEROOL, in the British district of Nuddea, presidency BIC. Ms. Dos. 311

Guide, 1842, vol. ii. Disp 19 March, Guide, at supra.

April, 1851.

DUT- 9 General Report hcy.9 on Public Instruction in Lower Bengal . Calcutta, ¹ Treaties with Native Powers. Miscell. ii. 10.

of Bengal, a town on the route from Hooghly to Jessore, 40 miles S.W. of the latter. Lat. 23°, long. 88° 35'.

BIC. Ms Doc.

⁸ Garden, Tables of Routes, 248

³ Clune, Append. to Itinerary of Western India, 49.

Garden, Tables of Routes, 5.

E.I C. Ms Doc.

Garden, Tables of Routes, 46.

Boileau, Rojwara, 11, 173, 193 Tod, Annais of Rajasthan, it 203.

Boileau, Rajwara 104, 216. BEERPOOR,¹ in the presidency of Bombay, a town of Guzerat, on the route from Mow to Decka, 180 miles² N.W. of former, 146 S.E. of latter. It has a bazaar, and is well supplied with water, and belongs to the nawaub³ of Balasinore, a descendant of Osman Khan, who received it from Shahjehan, padshah of Delhi. Lat. 23° 10', Long. 73° 29'.

BEERPOOR, in the British district of Bareilly, heutenantgovernorship of the North-7 est Provinces, a village on the route from the city of $A_{1,2}$ +. Turcilly, and 24 miles S.W. of the latter. It is situated at the l, fertile, well-watered, and well-cultivated country $A_{1,2}$ = $A_{2,3}$ = $A_{2,3}$

BEERPOOR, in the N ... Litrat of Tirhoot, presidency of Bengal, a town on size increasing the left bank of the Ganges, from Mongheer to Product Enter E. of the latter. Lat. 25° 32', long. 25° 33'.

Bi "RPORE, in the British district of Furruckabad, lieutenant-govern n-hip of the North We Vitori, ecs, a vill go on the route from the contournant of Alegurh to that of Futtehigurh, and 17 miles N. H. with Latter. The road in the part of the route is bad, the context Net, and in some places cultivated the there over a with thist. I state 27° 26, long 79° t

MSIR, a village at the Dayboot state of Bickanere, on the Castern frontier? route from Price to the supplier of the miles E. of the latters and the supplier of the second moment of the supplier eminence on the supplier of the supplier of the second moment bourn of the supplier of the supplier of the second se

PEJ 0, in the Raj, state of Jun. or village on the route the Pokhurn to I almer, and thunks N. of the latter. The road in this part of the route is induffment, passing over a sandy tract, with occasi as febbly hillocks. Lat. 26° 16', long. 71° 24'.

¹E.I.C. Ms. Doc. [•] BFESULNUGGUE,¹ or BISANAGAR, in Gozerat, or 312

territory of the Guicowar, a town on the route from Mow to Deesa, 220 miles N W. of former, 50 S.W. of latter. It has considerable transit-trade,² in sending iron and some other ² Trans of Med. heavy goods to Marwar; and the manufacture of cotton cloths Bombay, i 52-Population 18,000, Gibson, Sketch of is carried on to a considerable extent among whom are many of the Mussulman sectarians called Boras. Distance from Abmedabad, N, 45 miles. Lat. 23°40', long 72° 33'.

BEESULPOOR, in the state of Joudpore, a town Bolleau, Rejwara, on the route from the city advore to that of limeer, and 140, 210, 227. 18 miles E of the former. It cartains 800 houses, and a bazaar of 100 shops, and is supplied with godd water from seventy wells lined with brick, and from fifteen to vienty feet deep. Population 4,050. The road westward towards the city of Joudpore, is tolerable, though and in the other direction it is rather hard a twee Lat. 26° 16', long 73° 26'. BEESULF, JE.I. A town in the British district Barelly, 'EI.C. Me. Doc.

heutenant-governorship of the North-Western Provinces; and on the route "o.n the town of Barelly to Sectapoor, being 25 miles 2 S V . of the former place FI has a good bazuar, 2 Garden, Tables

72° 46'. 🐛 28 ξ.

BEET Is in the Ling set of strudporp, a village on Garden, Tables of 10 1 ussee abad, and 202 miles IV. of the latter, 1 2 . Left & sith good water from two wells 200 feet deep. The wirt of the route is strile plain. Lat. • 27° 5′, long 72° 23′.

BEGERWAL, is Strind, a village on the oute from BL.C. Ms Doc. Hansee to Lodisus, and 75 miles N. of the former town. It is situate in a level, itrile, "-cultive ed country. The road in this part of the route is in general good, but miry after heavy rains. Distant N.W. from Culy 14 1,051 miles.2 Garden, Tables of Lat 30° 6', long. 75°, 53' * n 14

BEGH, in the British district of Furrackabad, lieutenant- Garden, Tables governorship of the North-West Provinces, a village on the

Guserat.

,.eer, E.I.C. Ma Doc.

Routes, 301.

Routes, 142, 172, 196 of Routes, 46.

route from the cantonment of Allyghur to that of Futtehgurh, and 13 miles N W. of the latter. The road in this part of the route is heavy and bad for carts, the country is open and partially cultivated. Lat. 27° 26', long 79° 30'.

BEGOKE, in the P^{-*} sh district of Bhuttiana, lieutenantgovernorship of the $\frac{1}{2}$ ath-West Provides, a village on the route from Hansee to Bhutnair, and $9 \mp$ miles N.M. of the former. It is a providence, being scantily supplied even with water. The road in the state of the route $\frac{1}{2}$ good. Lat. 29° 31', long 75° 3'

BEGUMABAD,¹ in the British district of 24², ut, lieuteant government ip of the North-West Provide a town on the index from De Life the farm of Meerut, and 29 miles? NE of the former and a start of the former and a bazaar. West and a start of the former and a start of the

BEGUMGUNJ, in the bat, Just inter on the rout from Azingurh to be had 66 miles, W. of the former, 20 S E of the state of 26° E7, long. 22° 22'

lieutenant-governorship of the North-West Provinces, a village on the rop "" Rajapoor ferry Lom the cantonment of Allahabad to Balida, and 13 miles" the former. The road in this part of the routs Abad, "" of matry level and well cultivated. Lat. 25° 24', long. 51° 46'.

BEHADARPOOK in the British district of Mozuffurnuggur, a village on the route from M. 7 ut to Suharunpoor, and six miles S E. of the town of Mozuffurnuggur. Lat. 29° 24', long 77° 50'.

* "Lady's town," from Begam, "lady," and A'ad, "town."

E I C Ms. Doc. E I C. Trigon. Surv. Garden, Tables of Routes, 221.

Garden, Tables of Routes, 193.

¹ E.I.C. Ms. Doc. Bacon, First Impressions, ii 206 ² Garden, Routes, 144.

BIC Ma Do ⁸ Garden, Labiet

of Routes, 38

E I C. Ms. Doc.

B.L.C. Ms. Doc.

⁴ Garden, Tables of Routes, 28,

EIC. Ms. Doc.

BEHAR.

BEHAR. -- A British district under the presidency of Bengal, 'E I.C. Ms. Doc. so called from a town of the same name. It lies between lat. 24° 12'-25° 22', long. 83° 25'-86° 6, is 165 miles in length from north-east to south-west, and surty-eight in breadth. The area is 5,6942 square miles. It is boundar on the north * Parl Return, by the British district of Patna ; a the east and north-east by that of Monghes.; on the south " Eamphur and Palamow; on the west by Mi zapore ; and on the north-wost by Shahabad. It is a well-watered trac'. The great river Vix. touches the western frontier in lat 44° 28', long & - 40 and proceeding along it in a north-east? . direction for Lic miles, for . for the first seven miles of the distance the boundary between this district and Mirzapore, and for the remainder the boundary between this district and Shahabad, "I 'y at all times navigable upwards from the poir thats departure from this district as fur as D adnage, a tance of thirty miles; for the rest of Sprinsen, Steam Nay in British its course along the frontier, it can be only turned to account India, 48. in this months ing the periodical inundations, when great quantities of anore that bambees are floated down 🕷 Ganges, " ... th on this district, but " us paralle 'r "ing separated from it to a E stish disnorther. hower, receives numere - - ams, or trict of . rather torrows. Lowing if a north-west direction, from the hilly conserv in the 1.8 of the "sector". Of those streams the most consideral the ringi, a vast torrent provmencing4 during that in fical rains u few wiles above Geysh, . Buchanan, and in lat. 24° 44", a g. 85" pring for . by the conjunction Eastern India, 1. 18. of two torrents, the Mehanne, and Tull. . At Gayah, a hitlebelow their confluence, to be a the way is tream, bounded by high and The banks to be yurds wide; in some places rather you At the n. pseuson, in the early part of the year, there are no contrauous stream; the during the periodical rains, in the periodical rains with the periodical rains of the periodical rains are stream to the periodical rains of the periodical enormous rapidite . I violence. The general surection is first north, and subsequently "sith-east; then, traversing Patna and Monghyr, it finally sucharges itself into the Ganges on the right side, in lat. 25° 17', long. 86° 11'. During the rainy season it ramifies in an extraordinary degree, intersecting the north-east quarter of the district, and inundating part of it.

April, 1851.

The greater and less Punpun, and many other streams of inferior importance, flow also from the more elevated tract in the southern part of the district, and are generally dry in spring; but during the periodical rains become torrents, everywhere traversing the country, and in some places laying it under water. These altimately discharge themselves into the Ganges. By mu.' the greater part of the district is T_{μ} and during the rainy season mo-the marshy. A narrow the so of mountains he hern bound by dividing this district extends alor. from that on the set. The range is traverse! by many narrow gorges, as de ensuly-prace the passes between the districts of Bails and Is ngurh. T average elevations is probably in some parts about 1,000 Est; in others 1,200. Those hills are of profile formation. - is red and barren, yet in many parts work There are many other hills attered over the plain of Penar with great is, ularity, and completely isolated : of these the primingal are the Barabar Palar, on the west side of the river Phalgu, extending between in 242 50-# 35 C These are by France called ** ** Hills. A - informed more consideration active more in Lothicast to south works of this y to us, bety entry and 20 10, long. Fill Lawren 5° 30 Altor elevatic Jy on an average het Ten 600 and in feet the the same the plain, or between 800 and 200 above the is of the series They bear the name of the Hills of Raje A. Palace Hills, from Rajugi ha," " a palace" of the and Flovereigns of Behar.

Of the numerals the most apportant is work with has been dis-* Report of Comcovered? at Deory in souther verter way of the district, on the right bank of the over Son, ' marks marks, " of the moun-tains on the south montier are quarked for 1. Thick is sometimes obtained in Ujeks" a yard To long a, and i if that in ⁶ Buchanan, ut / bres wh, and bears \$, be divided into thin transparent laminæ, nearly as pellurid as glass, and as the instant advantage of the fragility of that material a start main when a ready sale, being much used in the tawir, decore 'and to much in vogue in Hindoor i.cs, al in the interior f native houses. Potters' earth abounds 14 " any parts of the district. The prevailing winds⁹ in Behau, so that from the east and that from the west. The west winds blow from the middle of January to the end of

* From Rajah, "king," and Griha, "house."

Buchanan, ut supra, i. ö.

6 Bengal Atlas, No. 8.

supra, i. 248. ,

mittee on Coal

Calcutta, 1842, p 67.

Id. 17, et seq. '

316

BEHAR.

March; from that period to the middle of June, both east and west winds occur with equal frequency and strength; thence to the end of July, the east winds prevail, and throughour August the west. Throughout September 🕋 Potober, the east winds again prevail; and from thence to the middle "of January, the prevalence of the two winds (cast and west) is The weight winds are considered injurious nearly on a balance to vegetation, but favourable to animal Lie poshile the east winds are decidedly unhealthy. The sort is which some-times blow for a few days, are consider in the source of th Autumn is marked by the periodical rains usual vegetation. in this part of India. The nights in vinter are cool, and frosts part of spring and the summer and the annoyance resulting is increased by denote there being then no vest 1 of verdure. Gays, about the middle of the district, is considered the most sultry place within the district of the set of the s radiation from the , tensiver ; wis of the riv. , party from

. Mid ferocity. Let was exist in great numbers, and destroy both men and "a" Ha The other beasts of prey are the " dog, jackal, wolf, for joar, with attains a great bize, but otter, and ichneumon " There are also porcupines, wild hogs, antelopes, deer, meel. · nirrels. Of birds there are the hawk, in, the quail, Lettindge, paroquet, and cranes of value various kinds of singing to cit Structs are so numerous and streams, ponds, and watercourses; but except some of fine quality in the river Son, they are very small and ill flavored.

The domestic quadrupeds' are the fulles, sheep, goats, \$1, 295 and horses; the latter very small and wretched.

Buchanan computed that in the district 489 : 190 square miles3 were under wood of natural growth, and for the most ' - ---part stunted and of small value; the tree principally tamarisks, tamarinds, jujubes, and catechus." The bamboo is not met with of large size in a state of nature, but thrives well under cultivation, which, however, from the neglect of the 817

supra, i. 226.

cr,

BEHAR.

people, is very limited. The cocoanut-palm does not mature its fruit, but the khajur-palm is extensively cultivated for the sake of its juice, to be fermented into an alcoholic beverage. The tar-palm i ...td' more valuable for this purpose, a single tree yield ng above sixty gallons during the season Of cultivated fruit, there are the mango, apple, European fig, Hindoostan fig, mulberry, pipal. (" as religiosa), and grape. The mahua (Bassia latifolia) forms Insiderable plantations; the dried calyx of the flower, resembling a raisin in appearance and taste, is good as food, and still more extensively for distillation, by which process it yields a spirit affording the favourite means of intexisy on through the greater plat of Northern India. Rice,4 theoryhout the districtions generally the most important crop : the grain, while , fory fine, is largely expîted, being much in demand in the Calcutta market. WI sat is next in importance, then barle,, then maruya (Eleusine corocanus), maize owie (oleus sorghum), various , kinds of millet. * ease, lentil, gr. n (Clock are t nam), and many It have a list in the second of the second s informs, cucumbers, # where a sufference growths of various suits. The point state duced ... The point sufference of the to gree + cont. V - Cabbage, carallower, lettuce, turnip, and European garden vegetables succeed and in the niost cold (A on. Of the commerce d crops the growt important as opum " and this article Treas productive sarce of revenue to gover ment. Sugar and a conf are and extensively produced "Lobacco, indigo, and kusum or calla, w.r., are raised, but in no great quantity; and the betrie af, though considered the

Agricultural soc. of Indus, 1842, p. 16 The manufak for industry is rath for control for the plankets, silk fabrics, p. 16 plankets, soc. plankets, tents, tape, thread, ropes, paper, torches, glass, coarse Agra Guide, 1841, jewellery, coarse cutles in the dard sare, turnery, leather, sadvol 1 part 1. dery, shields and other in the dard sare, turnery, leather, saddery, shields and other in the pold, silver, and other metals; in the mahue, flowers. Perfumes from sandalwood, roses, and jasmine, are also made to a considerable extent. Dyeing is largely practised, but with no great skill.

⁴ Buchanan, i 276.

 Transacta of Med and Luo.
 Soc of tailot.
 Proceedings of Agricultural and Horticultural Soc.
 India, 1842,
 16
 Bengal and Agra Guide, 1841,
 Vol 1 part 1.

The district is divided into the following pergunnahs:---Behar, Bhillawur, Bilonjeh, Chirkanwan, Dadur, Dukhnair, Ekil, Gya, Goh, Jurrah, Jupla, Kabur, Kootoombeh, Muheir, Munora, Nuchut, Okree, Purbrookhee, Pubra, Roh, Rajgeer, Sumace, Sunout, Sherghotty, Sir 2, Utree; Urw 1, Unchal. Their aggregate population is 2,50th > ⁶ buing 439 to the square ⁶ EIC Ms Doc. mile. Buchanan estimated the number of Mussulmans⁹ at Brinsh Possessomething more than a fourth of the entire population; an sions. unusually large proportion. But W ust be considered, that p. 4. during the survey y of the Mathadans, Febar was on def their most in mat rossessions in Eastern Lundman.

Hindee is the general language of the s, and that in Buchanan, ut which the chuldren are instructed to r write. Where are, however, the so of the language of the 1 fles, regarded as the boriginal i. ce of the country. The Mussulmans partially use Sordoo or Hindostanee, and in a still more limited degree the Archic, control the latter, for the most part, to subjects cours of which the religion. .

The disist in Lahar at one time constantive with he province of Behar Proper. has of later real been materially altered by changes in regard to adjoin filistricts. Thus, the extensive thannahs of poorah and Dinnipore were in 1817 annexed to the joint magistracy of Monghyr; the thus-Bohar, Juhanabad, and Urwal, were transferred to the this wis- 10 Bengal, duted diction of Palis." Under this arrangement (1837), the refisiue of Patna willing, be n materially increased and that of Behar subjected to a corresponding duction

The towns are Gayah, the chief placer Pehar, Shergotty, Daudnagar, Urwul, Juhanabad, Au angala , Reisernha, and And a fact Holasganj.

Holasganj. . Of routes, first, the grad way is road from a to the North-West Provinces traveness it south-west, at de district, in a direction from a state stat to north-west. Second, a route proceeds from north to south, from Patn "Glaya, where it takes a south-western direction to Shergon" " whence it is continued in the same direction to Palamow. With respect to the roads in general, Buchanan observes that he has seen no

Statistics of

country, at all civilized, so ill provided with them. It must be observed, however, that the innumerable torrents traversing and inundating the country during the rainy season, render it very difficult e ther to make good roads or to keep them in repair.

In every part of the count is the relics and ruins, generally of rather rude construction, and apparently of very remote antiquity; but respectives are origin and purposes of them, scarcely any consistent way ont, or even plassible tradition, exists. Their dates are generally referred is in introduction or romant poriods of Hindooism. The second worth notice are the ruine of third of Gaya for 198 bi-Tum present is district of Behar computers a portion

³ Ayeen Akbery, ji 29.

⁴ As Res. viil. 269—Wilford, Essay on the Sacred Isles of the West. ⁵ 270,

6 As Res in \$2~ Wilford Essay on the Kings of Magadha

7 Ferishta, iv. 328.

Mem. 399, 407,
 409, 410, 411, 418,
 Perushta, IV. 352.

¹ i. 193 ² Bird, Preface to Translation of Hist. of Guzerat, \$1.

recent writer.

only of the south-west half ." the great w ." or province which bore the same name and ng the chier antisious' of the empire of Delhy. Previously to the compare why clear accounts derivable from the Moslem 7. 12, a start in appears in the legendary love of the Hund Sty & P - a comprised within the realm of Magadha 4 Wilford 3. ves,5 "It is universally acknowly deed that the court of the kings of Magad's, new the province of Bahar, was one of the most brilliant that ever existed " Its mendian greatness has been etured to have continuer above two thousand years, dr. ang which "the hungs" of in the will flords paramount and emperate of India" 5" / (the tine" of Kath-uddin, views of M. hammed, the " I dman sultan of Ghor, it formed part of the durations or Jaichand, king of Kannouj † Jaichand was in 1191 defeated and slain Ly the Mussulman general, and Behar and Bengel added to the ...minion7 of Delhi, from which copital governors were thenceforward appointed. Our of these governors was in 1340 slain by Malek Fakh Man a she way ned the title of king of Bengal and Behir. This power or the ty which he founded was weakened in Baber, whis whise from it Behar, and was finally overtheover's by Shir shah, the Patan, who dethroned Humayon, the son of Baber * write xpelled him from India. * See those play on the alphabetical arrangement.

+ According to 167 shts,' an author generally accurate, but whose geographical deficiencies have been severely animadverted upon³ by a

820

Bengal subsequently revolted, but was again united by Akbar to the empire of Delhi, of which it thenceforward remained a part until 1765, when, being virtually in the possession of the East-India Company, it was formally granted to that body by the firman of Shah Alum, the painshah of Delhi.9 The tract 9 Treaties with thus conferred comprised not only the present British districts Powers, 132, 136. of Behar, Patna, and Shahabad, on the right bank of the Ganges, but an extent nearly equal be the left bank of that river, and at present coextensive with the Brit is listrict of

BEIIAR, 1* in the British district of the same name, pro- BLIC. Ms. Doc. sidency of Bengal, a place now Luch decayed, the original city being nearly deserted,² and the present tow consisting of a Buchanan, collection of a wlings dispersed are d its remains. The India, 1, 84. whole is divided at 15 ranty for which is wards, confirming houses intersection of fields, grad, and groves. From the old city h was a and south and It is roughly paved, and altogethen a rectained street, though there are a for renod houses in raw re a sight " d left of it. There are some ins of mosques or game's well-built structures. During the hir . medan sway is this part of India, the town is . - to have surrounded the old ditch on every side for at least a mile. It ruin dated fro.n its seek by the Mahrattas, why they invade Bengal and Behar, t 1742, Ah Verdi Khan being want of the province, ⁸ and relick of prosperity were swell and Buchanan, ut anormal 85. by a dreadful famine which occurred some years subsequently, sapra, 1 85. See Mutagherias, The number of inhabited houses, however, was estimated by 1. 428. Buchauan,⁴ fifty years ago, at 5,000; which, according to the ⁴ Ut supra, 1. 85. usually admitted ratio of persons to dwellings, would Snote a population of 30,000°, mons. Distrit S.E from Patna 37 miles, N.W. from Cases is 255 Lin, 25° H , ing. 85° 35'.

BEHAR.-A town in the nate 3 12. e Behar, in E 10. Ms. Doc. North-Eastern India, distant N 1 Jun Bring of 41 miles. Lat. 26° 16', P. 59° 29'.

BEHABEE, In the Brit sh district of Cawnpore, lieute- 'ELC. Mr. Doc. nant-governorship of the North West Provinces, & village on 2

* Bihar of Tasan ; Behar of Briggar 1 12 3; Bahar of Rennell 1 Ac- 1 Mem. of Map of cording to Buchanan," "the word should be written Wihar, signifying Hindoostan, cx. pleasant, a name to which, from its natural beauty, fertility, and salubrity, I. 89. the place is well entitled.""

the Country

Survey of Eastern

country, at all civilized, so ill provided with them. It must be observed, however, that the innumerable torrents traversing and inundating the country during the rainy season, render it very difficult either to make good roads or to keep them in repair.

In every part of the count relics and ruins, generally of rather rude construction, and apparently of very remote antiquity; but respective we origin and purposes of them, scarcely any consistent in whit, or even plausible trudition, exists. Their dates are generally referred mythological or romant's periods of Hindcoism. The main worth notice are the mine with tribat and of Gaya then going. The present that district of Behar commerces a portion

³ Ayeen Akbery, il. 29.

4 As, Res, vili, 269-Wilford, Essay on the Sacred Isles of the West. 5 270.

6 As Res in 82 Wilford Lssay on the Lings of Magadha.

7 Perishta, iv. S28.

⁸ Mem. 399, 407, 409, 410, 411, 418. 9 Perishta, 1v. 852.

1 | 198. ⁹ Bird, Preface to Translation of Hist. of Guzerat, 81,

only of the south-west half . the great wat or province which bore the same name among the chier taristons' of the empire of Delhi, Previously to the compared why clear accounts derivable from the Moslem This was a soft appears in the legendary lore of the Hind in the second comprised within the realm of Magadha.4 Wilford dia ves,3 "It is universally acknow bedged that the court of the kings of Magadha, now the province of Bahar, was one of the most brilliant that ever existed." Its meridian greatness has been ctured to have continued a above two thousand years, at my which " the kings" of a that will lords paramount and emperate of India." ; a the time of Kath-uddin, vicency of Milhammed, the, lman sultan of Ghor, it formed pair of the dominions or Jaichand, king of Kannoui + Jaichand was in 1191 defeated and slain Ly the Mussulman general, and Behar and Bengel added to the Jominion7 of Delhi, from which capital governors were thenceforward appointed. One of thee, governors was in 1310 slain by Malek Fakh: Ma is not ped the title of king of Bengal and Behar. To power or the to which he tounded was weakened on Baber," who who who is a from it Behar, and was finally overtheover's by Shi, shal, the Patan, who dethroned Humayon, the son of Baber r i expelled hum from India. * See those play an ise alphabetical arrangement.

+ According to 167 shta, an author generally accurate, but whose geographical deficiencies have been severely animadverted upon^{*} by a recent writer.

Bengal subsequently revolted, but was again united by Akbar to the empire of Delhi, of which it thenceforward remained a part until 1765, when, being virtually in the possession of the East-India Company, it was formally granted to that body by the firman of Shah Alum, the pourhah of Delhi.9 The tract "Treaties with thus conferred comprised not only the present British districts Powers, 132, 136. of Behar, Patna, and Shahabad, or the right bank of the Ganges, but an extent nearly equal by the left bank of that river, and at present coextensive will be Britishistict of Tirboot and Sarup. Tirhoot and Sarup.

BEHAR, 1 * in the Butish district of the same ham 3, pro- BLC. Ms. Doc. sidency of Bengal, a place now Luch decayed, the original city being nearly deserted,² and the present tow consistent of a Buchanan, collection of displayed dispersed are dits remains. The Survey of Eastern India, 1. 84. whole is divided an approacht of u to the wards, configurate houses int a same which fields, good and groves. From the old city the we dends south and. It is roughly paved, and altogeth i = 7 " to ba street, though stere are a fer mod houses in the we at a left of it. There are some ins of mosques de gandley well-built structures. During the Die e medan sway in this part of India, the town is a to bate surrounded the old ditch on every side for at least a mile. ľ run dated fro. 1 its seek by the Mihrattas, when they invade Bengal and Behar, t 1742, Ali Verdi Khan being waut of the province, ³ and relick of prosper, ty were sw. ² ^a ay ³ Buchanan, ut by a dreadful famine which occurred some years subseque utby, supra, i 85 Seur Mutagherias, The number of inhabited houses, however, was estimated by 1 428. Buchauan,⁴ fifty years ago, at 5,000; which, accorded to the ⁴ Ut supra, i. 85. usually admitted ratio of persons to dwellings, world Snote a population of 30,000 mons. District S.R. from Patna 37 miles, N.W. from Carrow in 255 Line 25 11 Jung. 85° 35'.

BEHAR.-A town in the nation 12, 12. e Bohar, in BIC. Ma. Doo. North-Easter India, distant N.1 Str. Bung in 41 miles.

BEHAREE, in the Brit da district of Cawnpore, Lieute- 1 EIC. M. Doc. nant-governorship of the North-West Provinces, & village on

the Country

^{*} Bihar of Tassin ; Behar of Briggst Lide Bahar of Rennell ! Ac- 1 Mem. of Map of * Bihar of Tassin; Behar of Brigger 14 . 5 Danar of Armine Hindoostan, ex. cording to Buchanan,² "the word should be written Wihar, signifying Hindoostan, ex. pleasant, a name to which, from its natural beauty, fertility, and salubrity, 1.89. the place is well entitled."

Water is obtained from

and 36 miles W. of the latter.²

² Garden, Tables of Routes, 120.

I E.I C. Ms. Doc.

² Garden, Tables of Routes, 179.

E.I C Ms. Doc.

E.I.C. Ms. Doc.

India.

BFULL in the British J. The of Rooms, presidency of Bonib. s town on the left has a the Kokree river, 39 noles W of Ahmednuggur Lax 12 Ang 74' 11'.

BEHLAPUOR, in the district of Ahmednuggur, pressleavy of Bomt y, . , a a f the left . f for the river Paira, 35 miles No of Ahmednuggur. Lat. 19° 36', long 74° 39'. * - **- - - ****

I E.I.C Ms. i. Walker, \$2.4 Gud ar, distant S.W. from Ajmeer 136 miles. Lat. 25° 4', ÷ lon ... 73° 15'.

> 'BEH (JEA) in Bundelcund, a jaghire or foudal possession, memed from its principal place. It is bounded by the British strict of In merpore on every side, except for two or three whiles are the " at, where it adjoins the De. Tchieftainship of Bow serve its centre is in lat. 25° 55', a . 79° 59'; and it comprises thirty square miles, five villages, with a population of 2,500 and yields a revenue of 23,000 rup or (2,3001.).

TL The beder or feudatory, a Bhoondela Rajpoot, maintains twenthe borse and 100 foot. In 1811, this jeghire was granted J be held in perpetuity of the East-India Company, as a reward to the y discover for activity rendered to the British government

BEHRE Bundele my the principal place of the feudal possession of, the same name; 1. situate on "he left bank of the Betwa, 20° miles S.E. I. Malpre. 79° 58'. Lat. 25° 54', long.

BEHUR, in the Biffsh district of Bijnour, lieutenantgovernorship of the North-West Provinces, a town 39 miles E. from Bijnour, and the same distance N of Moradabad. Lat. 29° 21′, long. 78° 50′.

* D'Cruz, Pol. Sketches, 54-271. EIC. Ms. Doc. Statistics of Native States Pol. Dispatch to India, dated 18 Aug 1894.

I E.I.C. Ms. Doc.

E.1.C. Ms. Doc.

E.I.C. Ms Doc.

wells. Lat. 26° 21', long. 79° 55'. BEHAREE, in the British district of Ghazeepoor, heutenant-governorship of the North-West Provinces, a town on the route from Ghazeepor cantonment to Jounpoor, 30 miles W, of the former, eas 30 S.E. of the latter 2 The encamping-ground is ronfingate to bad; but good water and supplies are abund as The rot in this part of the route is very good.

822

BEHUT .- A town in the territory of Gwalior, or pos- E.I.C. Ms. Doc. sessions of Scindia, distant S. from Gwalior 82 miles. Lat. 25° 1', long. 78° 30'.

BEHUT, 1 in Bundelcund, a small town on the right bank 'B.IC. Ms. Doc. of the river Deesaun, 54 miles S.W. of Calpee. It is the jurine cipal place of a jaghire or feuga. gravy nade in 1317, by the *D'Cruz, Political Relations, 49, East-India Company to a descendant in or a of the Kalleenjur ass. Cowbeys, or Brahminical possed 2. - : (that for tress, who, in 1812, surrendered it on regulitions to the Hirin firms. It is stated to comprise fifteen square unles : intain seven villages, with a population of 2,500 souls, and the sidd a revenue of 15,500 ru, ses the his par annum. The bary strength of the mall d' correspond with a lun se extent; amounting to only we we men, sen += cavalry. t lighiredar of Bebut holds he moun 's of Lophy & windows British government, subject to the payme - br a review b of 1,400 rup a per annem. Behut is in k. 25, 34 las 79° 25'. BEIRWALL or BHATTAWALL, a Sirbird's fills, on the route from Hant and a sub-state in the strine miles south of the latter to a. It is, note in a cor. I y hav in a slightly undulation in the part of the route is generally a cultivated. The state in the part of the route is generally a - Me. Doc. ¥ firm and good; but thing i she rains becomer in some places miry: Distant N.W. shom Cautta 1,071 mir 1.2 1 90° 24, Sarden, Tables long, 75° 5%. BEJA.1-An insignit cant hill state in the long. 75° 5% 🔭 172, 196. PTI- 1 B.I C. Ms. Doc. tory, bounded on the side by Kother, on the side with lapsed territory - Bughas, it's the source by Indeeala, and on the west by All and It is the first to be from north-No' se greatest east to south-west, and not the. breadth. Its centre is in the sector, while the sector is a population of 3,000,2 and yields sie caus to 101. 2. Thich a tribute " De Craz, Pol. Relations, iil. 330. of 184 is paid to the Br tish growment. This state was, on the expulsion of the Goorkas in 1915, conferred on the rajah, on condition of subordinate military co-operation. He employs about 200 armed retainers.

BEJAGURH .- A town in the native state of Indoor, or E.I.C. MS. Doc. 8:8 -¥ 2 ·

BEJ—BEK.

possessions of the Holker family, distant S.W. from Indoor 75 miles Lat. 21° 40', long. 75° 32'.

E.I C. Ms. Doc.

BEJAURA — A town in the native state of Sirgoojah, on the south west frontier of Bengal, distant N.E. from Sirgoojah 36 mil. J. M. 23° 16', long 83° 40'.

- BEJIGURH, in the British district of Aligurh, lieutenantgovernorship ... the North-West Provinces, a town with a fort on a route from the carton ment of 'ligurh to that of Futeh-

gurh, and 18 miles S.E of the former. Elevation above the

BEJD . RH .- Se SILJERGURH.

Sea 71 Post,2 "Tat. 27" + 11 30g. 702 17.

I E I.C Ms Dog

² Cautley on Prolongation of Ganges Canal, App. 11. 4

- E.I.C. Ms. Due.
- ² Garden, Tables of Routes, 162.
- F With in the 1 with " "and" "Allahabad, fleutenantmetric of the " "and" " Allahabad, fleutenantmetric of the " and " a constant of the second of the reserviced, and 25 miles S. 2 be us city of Allahabad by the same. Lat. " 16', long 25' 5'.

BIC Me Doe, BIKHUAT. A vulage and fist of Chinese Trary, and "BIC Me Doe, BIKHUAT. A vulage and fist of Chinese Trary, and "Torm in eastern frontier of Bussafer." Also at it is where the surface I the country descended, the table-land a Tartary, about eight talks is if the table table by the

* Voyage, iv. 292 Ter rung. P. 18. A The' & mtry," overvos Stoppemont,2 "open hefor us to the eas., "as 1.2h. "Id desolate to a degree, Lor 3 I had nowhere else Muneral and the thole, adorizon throughout its boundless execut gave to view a monofor many of desolation." The site A Belly is on a slope to the superstance of a distance in improvementation of the second sec A M the peculiar outline of the rocks on which it is built. Las muses an mult stone concreted y mud. and roofed layer of placer in this are several temples in this small place. I have been fromemont penetrated were painted inside " Lance with "pierent ations of battles between combatants growings. in figure and datas, some mounted on attempts at representing figers sure dephants, but several . figures of horses and yaks were remarkably correct. Another temple contained colossal idols; the largest, a female figure sitting, resembles the Isis of the Egyptians, and is of such a

824

TOT
BEL.

size that the height of a standing figure of corresponding proportions would not be less than fifteen feet Near it is a gilt image of Buddha squatting, and another standing; and a profusion of other images of smaller size. The sculptures are far from bad, though in the sig Egyptian style. ' J.equemont considers them not interior so the bet of similar ronuments at Bombay. T' - fort is on a hill-side .pposite the village. Bekhur was visited by Gerard, """ at stess the C wation above " Map of Koo-the ses at 12,676 feet Lat. 31° 38'. long 79°; of the latter " Wat 24° 5 jul . N. BELAH, or BEYLUT 1. . S-ts.' Livit of Etawa ' mic Me. Doc. Pården, Tables It has the ar, and supplies and the are abundant. This thaler is as it is a supplies and the supplies abundant. This water from the first of the loute is good, of Routes, 158. the country forth, and the way Lot. 26° 49', long 79° 44'.

BELANDQ, in the jachure or # 1 possessin " of Juphur, B.I.C. Ms. Doc. lieutenant- e prourship of the North-West Fre inces, a village

governorshment, the North-West Provinces, the second route from the man to Moradabad, by Bamor Andrew Street poor, 72 mass 5.W. br Alsonch fort, 18 miles N. 200 bb, Fieldvisions. The roac a this plat of the oute is bad. . There above the sea probably about 560, 30 ise that q. 1 - neighbouring crit as Rampor ; estimate of Webb at She iset, and the fail of the surface which is the Being to signary gentle. Lat. 28° 53', long 79?

BELASPOOR. 1- "se principal place of the small mountain ' EIC. Trigon. state of Kuhloor, and eresidence of the rajah. It has a pic- BIC. Me Does turesque site" on the lef. or eastern bank of the Sutluj. At "Vigne, Kashmir, the time of Forster's visit in 1783 it was a flourishing town,⁸ Journey Bengal well built, with a degree of regularity unusual in that country. Eng. i. 239. 825

ek, No. 4, leaf 9.

The houses were constructed of stone and lime mortar the streets paved strongly, though roughly; but at the ti i Moorcroft's⁴ visit in 1820, it was in a runous condition consequence of having been twice staked by the Gorkhan, bazaar is now much dilapidat 🦛 😁 f slenderly stocked ornament of the t ar is the residence of the rajah, a but of moderate us out next and decorated with flow ir .co. A g. len containing pear, aprico., and other trees rose-bushes, and a I of shrubs and flowers We takin, a deer and b on all wred to fall into a " Moorcroft, Panl. viver, and raping at 12 🖛 ns 2422 hour? is 61 about two mile ab. 3 15 The provented at turning a courr destin Project. roration * Lloyd, ut supra, the sea 1,48 fre 1. M & 762 J. Belastoolsty . 1. 17 OUR. Ant Eline North State in the native sty 69 wies. Let. 2 10, long of Fr 2 TEEN, In the British Aunt 🖌 🚛 reside Beilinal, & sown 20 milet " im the left this of the rever 62 miles S.L. gu. Lat_172 is ; long. 97' is dri MandSJ in the PA. district of Az West Provinces, lie * ». town is from showing a Azimgurh to t Grant and 10 mless A show the form , it dam that is plentiful, and supplies may is pursuit the starting plages. The prop in this prove the , od, the coustry oper, and F .: #ultivared. Dis "ung.-83° 12'. 🖘 🔹 63 miles. Dar.h SELA M, a writigh collectorate is the reside Loubers in bounded on the north by the territory of f the Som of Mahratta jaghter, and the British collecty * High and he to avers were traveyed across in a sort of a b construct mussuk or noc; formed of the inflated skins of kine. These we well suited for the purpose. The "party consisted of about three a persons, sixteen horses and mules, and about two hundred mans : 140 tons) of merchandise and baggage. Thirty one waterin i managing a skin, conveyed the whole across in little more than , and half." 22

⁴ Travels in the Punjab and Bokhara, 1. 89.

⁵ Lloyd and Gerard, Journ. to the Himalaya, j. 119. 4 ⁶ Vigne, Kashmir, 1. 64.

Bokh, L 40.

1. 116.

E.I.C. Ms. Doc.

B.I.C. Ms. Doc.

1 E.I.C. Ms. Doc.

Sarden, Tables of Routes, 56.

BEL.

BELGAUM.

Sholapore; on the east by the dominions of the Nizam; on the south by the British collectorates of Dharwar and North Canara; and on the west by the Portuguese territory of Goa and the native states of Sawunt Warree and Colapore. . It extends from lat. 15° 23' to 16°, 39', and from 100. 4° 2' to. "6° 23'; it is 160 miles in length f me mat to west, we 89 m breadth, and contains au area of with square miles, with a population of 1,025,882 1 Formerit The Belgaum 1 Census, Feb. oustituted a portion of the collectorate of D art r; but in 1836, owing to the great extent of the latter, i war distributed : nto two divisions, we t where socarring the appellation of -Belgaum, and the sentering retained is former nar c." The Bombay Rev. principal review are to a west to east from the port of 1888. Vingorla it was the Jowns of Leig way and Kuladgee, to Moodgul, Funt Anzam's terring , and from north-west to south-east from Colaport Grotgh 6x 100 5 gar of en 1 Belgauner & Dharwar Canarese 15 . 1. to of the people." Lie distante of Belgaum, forut in the there?" Bomboy Judicial torial conston made a to Pershwa, under the Caty of June, 1988. 1817, for the maintenance of a subsidiary for the be by the British government.4 4,5

BELG VUM .- ' town, the principal rince of the Brit. h 412 collectorate of the same name, situate ; the scate from Dharwar to Colapere . If I as after the west with the Peishwa, the place was lowerty by a British force withe fort is of an cvyl ground plan, about 1,000 yards in length; 700 m days, the garrison, consisting of 1,600 provide optimated, bar a Blacker, Mem. lost twenty and Raywounder Alls the loss of the 100 200. Initish amon wonly to eleven killed a water sound 1

Within the last for years consil arthe on fringents' Lave Bombay Public been made in the town In 1519 the principal unhabitants Dies 4 Dec. 1850. formed themselves into a committee, and in the course of four months, aided solely by the voluntary subscripting of the townsmen, effected a complete reconstruction of the roads and lanes of the town, extending in the aggregate to a length of between nine and ten miles. The example thus set was followed in several towns and villages of the district; and the sense

1851.

⁴ Treaties with

BELGRAM.

entertained by the government of the public spirit of the inhabitants of Belgaum was testified by the grant of 6001. to be expended in the further improvement of the town. Additional importance has been conferred upon this place, from its selection as the s,te of the educational institution for the instruction of P mos of natives of rar. Ti is institution is supported by subscription a the chiefs and putive gentry of the Southern Mahrattan ambry, amounting annually to about 60018 A separate grant was rule by the British government for the envision of the building; and the funds required for supplying the school with furnitre, books, &c., were used by private subscription. At a new e recent period it was coerned "Id. 19 July, 1858. desirab's to throw open the un lic wat y 2 g and of the middle classes of the sountry ; and the F of a propidly was at first worked by the higher cigrathe ers, none, of whom availant the sa dies of the proffered it muss of instruction ; this, however, the sin succeeded by a better spirit, and the list of pur a w Chtains we names of two of the descendants 4. Anatesta i & Sanglee, while the young chief of that state -Inc mall requescended to receive instruction from the head Beyoun, which is situate on 4. plain east of the Y. Or. Chauts, is 2,500 ; ; * above the level of the sea. A is distant N.W. f ~m Dharwar 42 m 4 . 15° 50', long 74 36'

BELGIAM, in the taw Dude, a town on the route by Shahahad from Shahappert to Lucknow, 75 miles2 Hard & thy passed "praigh it in 2824, NW. of the latter, describes it as a small to that marks of an beca much mere considerable, but still containing still and good, though old, Mussulzer pouses." Tieffenthairf' describes it, about sixty are a town-situe . " midst many orchards, a with traff streets and many brick built houses, and posses i a # mud fort wit sour high round towers, one at each angle.", 'Even in the time of Tennant,⁵ at the most of the last century it was greatly decayed ; "a bap of builduigs, intersected with a few huts, under which the small remnant of a wealthy people are obliged to eke out their days of misery." He attributes its ruin to the remorseless exactions of the eunuch Almas Khan, the farmer of the revenue of Oude under Asaf-ud-daulah and Saadat Ali Khan. Heber was 909

³ Bombay Pol. Disp. 17 April, 1850.

⁵ Madras Journal of Lit. and Science, x, 118. ¹ E.I.C. Ms Doc.

² Garden, Tables of Routes, 234, ³ Journ. in India, 1. 418.

⁴ Beschreibung von Hindustan, i. 199.

⁵ Indian Recreations, il. 397, 398.

⁶ Ut supra.

informed that it had at one time been a station for the East-India Company's troops; "first" fixed on for the British advanced force, as it then was, which was afterwards fixed at Cawnpoor." " In the Ayeen Akbery' it is mentioned as 'il. Append. S6. assessed at 128,102 rupees, and having a brick tort; also as very healthy,8 and 'scious for prof ang men with lively imagi- 8 a. 43. nations and mek de us voices. The the less wonderful, if we believe what is added :-- "Heref "well, of which wh sever drinks for forty days' continuance, 🖉 👾 his e user anding and brightens his eyesight." Af this is that a mezaar, and is " Garden, ut well surveys at with water. The road in this part of the mute is very start and bad. Lat 1110, long. 80° 5'. ..

BELIA in the distance of Pertabgurh, territory of Oude, 'E LC. Ms. Doc. s town on the left bun't of the Sat, five miles east? Loue town of Pertabgurh . There is states its population to be 3,000, all "Topography of Hindoos. - Distriction of Lucknow 115 mailing N. of Allahabad . Garden, Tables Lat. 25° 50', long. 82°. BELJIA, in the British String Tirhoot, providence of 1 B.I.C. Ms Doc. 33

Bengal, a town 36 tarlas N.L. Karbunga, 59 miles N of Mongheer Lat 26° 10 10ng: 86° 30'.

BELHA, in the Branch district of Azimghur, heutener, ELO. Ms. Doc. governorship the North-Western Lever ses, a town the principal 1 5 of the perguanak calls is situate close to the southern fronting in a swampy tract, much cut up, by watercourses, some due the time themselves into the Ganges, others into the north-easter 20 miles S. of As m-ghur, 26 North As acceptor 20 Benares, and in lat. 25° 48', log

BELHAMIT , the British district of Saugor and Nerbudda, 1 E L.C. Ma Doc. a town on the north that frontier town is indefound, to the Beng 1843, p 408 route from Allahoby is bulpoor, 200 S.W. of trmer, 52 N E. of latter 2, a final span, amids is neive of Buedelcund runs, proofs of its is a party from with the rade of Routes, 25. ably decimed, having . or sunst totally have by the proda-a . tory attacks of the Finds were and other freebooters. The

* Hamilton I repeats this statement. No mention of the circumstance" | Gasetteer, 1.166. is, however, made by Malcolm, who treats" in considerable detail con- 2 Political Hist. of India, i 100-115. corning the location of the British troops in Gudh.

+ According to Fitzclarence, 1 it is the first town in Gondwana in 1 Journal, 77. proceeding from Bundelcund.

sopra, 1884.

829

are, however, still some fine Hindoo tomples in the town and its environs. Lat 23° 44', long. 80° 22'.

E I.C. Ms Doc.

EIC Ms Doc.

BELHIR.-A town in the native state of Oude, distant N W. from Lucknow 32 miles. Lat. 27° 14', long. 81° 20'.

BELHUTTEE .- A town in the native state of Sanglee, one of the Southorn Mahratta jaghires, under the political superintendence of the presidency of Bombay, distant S.E. from harwar 53 cules Lat. 15"4" Jorg. 75° 47". " BELJOOR BY or BAI 30 BEE! in the British district Dharwar 53 cules

¹ È I.C. Ms. Doc. of Moradulad, lieutenant-g. vernorship of the North-West

² Statistics of N.W Prov. 79

EIC Ms, Doc.

miles NW. of the former. Beljooree has a per distion? of 7,354 BELLAMACONTA, in the British' different of Guntoor, presidency of Madaman town on the routs from Guntoor to Nelgo 1 4sh, 32 mil . W. of the form r I.at. 16° 80', long.

Provinces, a town on the route from Kasheepoor to Sonra, two

80° -√ BELL ', RY.'-A Born Star at of the presidency of Madras, E.I.C. Ms. Doc. named from its principal a ft is bounded on the north by the territory of the Nizam, from why it is separated by the river Toongabudre or Tumbudda; on the east by the forfeited jughire of Kurnets and the British district Cuddapab; on the south-west and some Dy lie territory of Mysore ; and on the west by the British district Dharws' - It lies between lat 13" 40'--15° 58', long 75° 41'-78° . Its area, according to official retr m,² is 13,056 square, 4. The country altogether a Parliamentary Ghats, and to the outh, where it rises to ... isvated tableland of Mysord . 'S slopes in each of these directions are indicated by the state of height, in morited by a writer he vis ? "ad much opportunity of se, Self Joeal information :--Newbold, Account a We nril the beight of the plain out of the We nrid that at Belgaun, in the southern Mahralta courty, to be 2,500 feet above the level of the sea. at Beliary, 1,000; the average of the plain east of Belis y and Gooty, 1,152; proceeding easterly to Cuddapah, 507." "The plain has another and more gentle dip towards the north, viz. to the beds of the Kistnah and Tumbuddra, rising southerly as it passes the frontier to Nun didroog, in Mysore, whence it slopes to the southward, forming

380

Rétura, April, 1851.

⁸ Madres Journ. of Literature and Science, x 113-Districts.

BELLARY.

the table-land on which stands the cantonment of Bangalore. The bed of the Kistnah, on the northern frontier of the Ceded Districts, is 1,000 feet above the level of the sea ; the plain rises, as we proceed southerly to the centre of the district, to 1,500 feet; on the north frontier of Mysore to 2,223; at Nundidroog to about 3,500; whet for solve southerly to Bangalore, which . is about 3,000 feet above is the of the ocean." "Towards the centre of the district the surface of the plain presents a monotonous and almost treeless extent, boun led by -'- "orizon, and unbroken save a few rocky elevations that stud forth abruptly from the sheet of black soil, like rocks from the ocean " The pr valing geological formetions are primitive, consisting of Fine, e, granitoidal gneise, gneise in distinut strata, mica-slate, hor bland schist. "The print ba ranges of hills" are the Nullamulic on the north in Fontier, and the " Report on Kamply and Sundoor on the western Car former is 2. 3posed of sandstone and clay-slate, the wo latter of a chimerie Statistics of slate. in many of the hills log r mer-coloured trap-dykes shoot out prominer the walls, are 5 the subsce. A spur from the Sundoor new runs along the south 1 as of the cantour whit of Bellary, and extends in an easterly direction to Loodiaul eight miles distant, where it abraptly terminates." A high point in this range, opposite to the fort of Bellar "a.d within five miles of it, is called the Copper Manifian, the height of which is 1,600 list above the plan, or 5 10 above the sea. The copper tran ish is how town us the green carbonate, in the state of may is ing belt and from of the southern face of the hill , Lad and a are still to be seen, said to be the remains of mines worked by order of Hyder Ah. Among the mineral products are also ion, lead, antimony, So ganese, culmary salt, natron or nation soda, and alum, the p-t-nation in small quantity There are dynamines in the district parts of the district war Gutti. Iron of good quanty 3 2 2 manufactured & Report, ut supra, in Sundoor as the few other places of 13. in Sundoor as fa few other places."

The principal rours the Turbudda or Toong. somira, the Vedavutty or Hugry, and the Northern Penna or Pennair. The Toongabudra, flowing northward from Mysore, touches on the district at its western frontier at Biddarce, eight or nine miles north of the military station of Huryhur, and continuing to flow circuitously, but generally in a direction northwards, for

Medical Topography and Ceded Districts, S.

BELLARY.

thirty-five miles, to Mewoondee, at the confluence of the Wurda, and for that distance forms the boundary westwards towards the British district of Dharyar; for twenty-eight miles farther it continues to hold the same direction, and forms the boundary between the districts as far as Moodlapoor. From this point it maintains a north-easterly Jurse for 117 miles, to Hurrwelli, and from that place - me and continues to flow easts in for forty-wo miles, to Garlapad. For the distance from Moodlapoor to Garlapad, 159 m to it forms the boundary between this district and the terms the Nizam. The Hugry & Vedavutty, flowing from . Sore in a direction morth-east, enters this district at Byranti * 1 on its southwestern frontier; and fing first for ab., eighteen miles north-eastward, subsequently for eighty-four northward, passes eight miles east of we cantonmark of Bellary, and in lat. 15° 44, long. 76° 59 the n to the Toongabudra on the right side. The Northern Dyss. . Pennair, also flows northward from the sciritory of M and prove wing the southern boundary of "I ar district near Choliog, Antinuce as " so generally murtherly for about ninety-six miles, to Ooder, & Droog, where, turning to the ease, it flows in that direction sixty-one miles, and in fat. 14° 51', long 78' 10', passes the east on frontier into the British district schuld spain. Its principal leeder is the Chittravatty, flow a fin is northerly direction from Mysore, and crossing as \$7.700 do the southern boundary of this district, through which it hilds a course gonerally northeasterly for nucly miles, to the confluence with the Northern There are many other streams or torrents which fall Penna. into the Tumbuddra; but all are devoid of a der during the dry season, when twee channels are expension of sand, often blown over the # 5 bouring lands, thick he thus reduced to might be much C. . extensive and ruin. 1.5, where it not checked by the growth of the nuth-grass, a species of and four, which, with its kidely-spreading roots7 str.king downwards between four and five feet, binds and fixes the previously loose mass. None of the streams are navigable at any period of the year by boats of the usual construction; but such as become unfordable during the rains are crossed by means of basket-boats. These are generally from six to eleven feet in diameter, of a circular \$32

⁶ Madras Journal of Literature and Science, ix 309, 810 - Newbold, Notice of Riverdunes on the Banks of the Hogri and Pennaur; and x. 118 -id. Account of Ceded Districts. 7 Id op. ii. 138-Wight, on the Nuth-grass of the Ceded Districts.

form, the framework being of slit bamboo, cased outside with hides closely sewed together, and secured and rendered watertight by some cement or rosin. One of the usual dimensions serves for the transport of a mounted sur-pounder, and one of fifteen feet diameter, and between three and four feet deep, with flat bottom and upright or slightly curved sides, will carry a brass eighteen-pound r or eight-inch bowitzer, or a tumhril loaded with ammunition; while, if emp'v, it can ess carried on the shoul ?

The climate is of sic ged by great aridity, the vapours of the ocean driven the south-west monsoon being arrested, condensed and precipitated in enormous quantities8 on the " wiks, Historiseaw.ard or western sides, and on mmits of the Western 449. Ghauts, so that but a small quantity reaches the surstal or Transacts of Med. eastern parts of the district, which being als. com Bay of Bengal on the cast, is beyond the inf. since of it, borth- Climate of east monsoon; so that less rain; on f Tago, falla 7 Tellary Mababuleshwur. than in any place in Southern Jake, Le 1839 of 1. inches and three quarters of raik in that was required 9 Madras Journ. Newbold at anon as an unusualiy thy season. In 1841 the tain-fall amother to Newbold, ut supra, to twenty-six inches.¹- The most oppressive part of the Cover dia Report on Med. usually fin to o'cd . to seven in the evening. In the sold Topography, 18, season, care in January, the thermometer 31 the open all the the morning fails to 55°, and sometimes even below 50°. Upon the whole, the climate is considered healthy; and so favourable s report has been received of its salubrity on the Ramanahally Hills, that it is in contemplation to establish a sanatarium it that locality.2. Lightning and thunder-storms are not periodi- 2 Madras Mil. mon from April (Jy, and also from September to the inter; 1840, and the explor owne very violent, frequently injuring parsons and buildings." A terrific storm occurred in this the tim 1851, causing great injury to works of irrigs unand involving serious loss at fe and prop thy." * 1 No 14

Of wild shanals in this district, there are the tiger, leopard Disp. 1 July, 1852. chita or hunting-leopard, bear, hyena, wolf," fox, jackal, wild swine, porcupine, hare, monke," squirrel, antelope, and elk, deer of various kinds Among birds are the eagle, vulture, hawk (in great variety and abundance), owl, crow, paroquet, kingfisher, woodpecker, peafowl, jungle-fowl (wild gallinaceous poultry), partridge, floriken, bustard, quail, plover, sparrow,

the Bombay, i 106.

⁹ Madras Rev.

BELLARY.

swallow, snipe, stork, heron, gull, wild goose, black-backed goose, teal, and other wild birds of the duck species, and the pelican. In other departments of zoology are the fresh-water tortoise, geometrical-shelled toriouse, alligator, chameleon, and other lizards in great variety; the cobra-di-capello and whipsnake, both dreadfully prisonous, the prime be, and green snakes of various-kinds. Of more useful francter may be in useful the relation, lac-insect, and honey-bee. The horse is rarely bried in this district, here is guerally imported from the Signater Mahratta counts, here tattoos or ponies are numerous and hardy. The buffand of the common longborned description, and this animal is muchused in agriculture. The sheep are remark for the excellence of their wool," which is guerally work into blankets.

In the level \neq is of the district the soil⁵ is generally the - regure that otton ground, mixed with calcareous matter derived them the last cause of Lunkur or calcareous tufa, a whit decayed then and animal substances. In the vicitaly a property is shown in some places occur, the soil is for the most wart for and of their disintegrated particles, is , 5 to 13 red or all mechany, and of superior fortility. Irrigoties meffected by means of tanks, wells, me rand water-- 122 ... eading from larger streams. One of the margest tanks is that of Durogee, about eighteen miles west full lary, which "the Sundoor is chiefly fed by a small river running through valley, and an extensive sheet of cultivation has how its banks. W. As vary in depth from Include to thirty fact, * according to one statement, according to another,? from six to diffy feet; and then stor is raised for the parpose of the la means either the bucket or + leathern bug, raise, by Greel worked by one reveng, down an inclined planur mar poured into a receptive artificially elevated above the land to be i-righted. In these rop ingedrostatics a use while ingenuity is said to be displayed. For garden and other cultivation of small extent, the yeitum or balance-Leam, turning on a pivot, and moved, on the principle of the lever, by a coory, is resorted to. When the water in streams requires to be raued or diverted, the object is attained by anicuts or weirs, formed, in rule but

* Such at least is the statement of Newbold; but in the official report it is stated that "the fleece or hair is coarse, and of a black colour."

⁴ Newbold, ut supre, 199.

5 Id. 117.

⁶ Report, ut supra, 4. ⁷ Newbold, ut supra, 121.

^{- 454}

massive style, of large stones, in some instances clamped together with iron. Of such there are reported to be in this district forty-six constructed across the larger streams, and two hundred and eighty-five across those of smaller dimensions. The number of tanks in repair is a'so stated to be upwards of one thousand four avoired; of wells, considerably more than twenty-two the property It is remarked as an excellent property of good reguriand, that, provided a propert station of crops be observed, Ly manure nor irrigation is required.

The most val ber 'd-forest growth sists principally of teak, black-wood, frims of various kinds, and bamboos. The most common indigenous trees are the babool, the ber, and the wild date. The babool, or gray arabia tree, is chiefly met with along the banks of nullahs, out it is also found on the plains : the wood is very hard, and is useful Triber its and other agricultural intigenents. Gum is likewise collected from it, and the bark is used in the man also is the distillation of arrack. The ber-tree, or the pitche has yor the work ance to the birch the wood in the building, for the wood in the building. wild date are made into mats, and, staining, Splets. The trees most commonly net with in gards a re- see same as those in other parts of Int . such a spe mailed banian and mecoanuts. Extensions within of fract and forest times have been made from time with by the government in this district ; the number planted siz 325. mounting to 185,000.8 +

Of alunentary crops, the staple are jowal (Jolcus sorghum), isa barra (Hoten' apic t is), elenna or gram (Cicer arietinum), rice, the most '& portant are cotton, indigit and tco, and castor-oil seeds. In the gardens, carrots pnions, and capsicute are produced in great abundance and axcellence. According * official report," the quantity of entron yearly produced is considerable. " Reports and

The principal manufactures are in oottons woollen blankets, Conton-wool, 414. brass, iron, gold, silver, diamond-cuttufg, st.re-carving, pottery; glass, and indigo. .

The chief exports are cotton, indigo, coarse sugar, grain, tobacco, and cloths of silk, cotton, and wool The principal imports, silk, iron, steel, betel, and cocoanuis. " The population, according to a recent official statement, 1 amounted to 1 Census of 1851. 385

⁸ Madras Rev. Disp 11 Dec. Id 10 Nov. 1859.

Documents on

BELLARY.

1,229,599; indicating a relative density of ninety-four to the square mile. It is composed of a great variety of castes. People of two different tongués, the Teloogoos and Canarese, meet as it were in the centre of the district. The Teloogoo language is spoken in the eastern part of the district, and the Canarese in the western ; the line of a cration lying half-way ture, and the tending of cattle are in general the avocations of the Brahminists, who are about eightern * 1 in more numerous than the Mussulmar . These last preser to safe service in the army and police, or even to waste their lines in precarious, discred. able, and unprofitable courses.' The inhabitants are in general a tall, robust, well for the ince, well clad, and having abundance wir getable foo ; consisting chiefly of milles and maize, rice belt find a reach expensive, and within the reach of those in easy circums makes only. Actual pauparism? is not very prevalent; but the industriant members of society are much plagned by swarme of abise to men being to, professing to b, of vat a signous sects (2 alled) in go from door to done ever a whire, singing, or playing Anusical instruwhich and de the sting relief, which they wipt only in money or second viewals

ce seconded viewals "All the villages of the index and the boases and constructed of stones of mud, the roofs being as, and control with earth. The doors are under of planks of wood, or the branches of a store of yough wattled together and plastered over with clay. The antry carts in use are of a singular construction, the wheels being from one and a half to two feet in diameter, and made ther of flat circular pieces of a bid or of stone slabs: the antry carts with the wheels, and the body of the cart is well raised above tarm. Carts with large wheels composed of spokes are however, coming into use.

composed of spokes, we however, coming into use. Les chief places we to the capital and principal military cantoament, Good, Mary and Harpunhallimare noticed under their respective name is the alphabetical arrangement.

The principal routes through the district are, first, from south-east to north-west, from Madras, through Cuddapah, to the cantonment of Bellary, and thence, through the villages of Hospett and Humpsagur, to Dharwar and Belgaum; second, from south to north, from the military cantonment of Banga-

¹ Report, ut supra, 8.

Id. ib.

BELLARY.

lore to that of Bellary; third, from south-west to north-east, from the military station of Hurryhur to Bellary, and thence to Hyderabad ; fourth, a new trunk-road4 from Madras, through * Report on Chittoor and Palmanair, to Bellary.

The Ceded Districts came into the possession of the East-India Company in the year 1800, by a treaty entered into with the Nizam, subsequent to the fall of Tippoo Sultan and the. partition of histdommons. The collectorite of Bellary forms the western division of the districts so called.

BELLABY. The principal place of the British district of I E LC Ms. Doc. the same name, under the presidency of Madras. It is the chief seat of the judicial and revenue establishments for he district, and the head-quarters of the military force of the Ceded Districts consisting of Bellary and Cuddapah. The fort or fortified rock, round which the cantonment is situate, is a hill of bare gravite of semi-elliptical form, the length of which; in a direction from nor? . at to south-west, is about 1,150 feet. "It rises acrupily. ... the plain to the set of 450 -feet,² and is above o mity is circumference. It's ad on the ² Report, at eastern and soul sides, resents a boln and precipit. As aspect, and appears to be a weat of a large heap of lace? fragments it regularly piled as another, but on its wester a face at dollars with a grad bowards the plain, and exhibits a smooth subroken surface.

"At the listance of a few hardred yards to the northward, is a long ribe of bare sugged reaks of similar formetion, ar i at a short distance to the eastward are sever: lesser levations of the same charact with the sur to this hill to the fat, and. surrounded by a rampart of granife, c institutes & A a styled the Upper Fort, which might be rendered impregnable; but having no accomplications for a garrison, is unoccupied by troops, except a small guara baving custody of prisoners detained there. It contains several tanks or cisterns, excavated in the rock, from its south-western to its north-eastern corner; and outside this turreted rampart are a dateh and covered way. The lower fort is half a mile in diameter, and contains barracks for a regiment of the crown and for the East-India Com- Medical Statistics pany's European artillery, the arsenal and commissariat stores, and Topography . a Protestant church, and several bungalows, or lodges for Districts, a * Bellary of the official report 1 Ballary of the trigonometrical survey." Walker, 58,

Madras Roads, 1 May, 1848, p. 8.

Report on of the Ceded "S Engraved by

837 -

BEL.

officers. On the south-east side of the lower fort, about a hundred yards from the rampart, is a large tank, and on the south-west side of the upper fort the ditcli is widened, so as to form another tank. On the south-east of the lower fort is the pettah or native town, to which, at considerable expense to government, the inhabitants were removed in 1816, having previously inhabited the forts. About half a mile south-west of the base of the vick on which the fort is vituate, is the cantonment, with its azaar, native barracia, and officers' houses. The surfact slopes in section is the forts and cantonment; and there are no swamps in the vicinity, which is perform the Tumbudra.

The court-house, jail, and hospital, are situate in one large inclosure, half a mile castward of the first, and close to a small rocky hill, which protects them in some stream from the strong unpleasant with west winds which prevail during several month. It is in its is high and dry. The jail is spacious with constructed, and calculated to contain from 550 to 600 primerers. The told a size population, exclusive of mill tary, is stated to have by p. in 1836, 80,426. Elevation above the size of the size o

supra, 16 4 Madras Journal	above 18 3 3 . 4,500 feet 4
of Literature and	Dissission Bon, 5, 1380 miler Lingalore, N E.,
Science, z 113. Report, ut supre,	210 ; t. T.E., 280, Bally lore, N., 18. Ladras, N.W.,
1.	270. Lat. 15' 8', long. 76° 59'.
E.I.C. Ma. Doc. *	BE WAT UNGADY, is, the British dise, so of South
	Orneral group a " of Madars, a town or the route from Man-
	geines in the law 25 miles N. of the former. Lat.
	19° 59' X 46 75° 20
E.I C. Ms. Doc.	"BELLOOD A town a live state of Nagpoor, or
	possessions of the rajal ev Para distant E. from Nagpoor 124
	miles * Lat. 20° 45', long. al * 1'.
E.I.C. Ms. Doc.	BELLOOR, in the territory of Mysore, a large town, with
	a fort strongly fortified with a mud rampart and ditch. There,
	was formerly a similar defeure round the town, but it is at
	present ruinous Distant from Seringapatam, N., 89 miles;
2	from Bangalore, W. 58. Lat. 12° 58', long. 76° 48'.
¹ E.I.C. Ms. Doc.	BELLOOR, ¹ * in the territory of Mysore, a town the prin-
	cipal place of a subdivision of the same name. It is situate

8 Report, ut

* Bailury of Buchanan,

a mile from the right or west bank of the river Yagachi or Bhadri, and on the north margin of a large tank. It has a . Buchanan, good fort built of stone,² and a large temple in repair. Distant Journey from Madras, through from Seringapatam, N.W., 76 miles; Bangalore, W., 118. Mysore, Canara, Lat. 13° 9', long 75° 55'.

BELLUBUTTI -A town in the native state of Hyderabad, E.I.O. Ma gloc. or possessions of the Nizam, distant E. from Beejapoor 60 miles. Lat. 16 , ng. 76° 424

BELLUNDA The Britist's tict of Futtehper r, heute- 'E I O. Mar Doc. nant-governors' p of the North Wey, Provinces a miall town Beschreibung von with bazaur, on the route and Luch labed to Cathe and 75 Hindustan J. 167. miles N.W. of 🚙 forme: 4 Tieffenthaler styles to " a town ? Garden, Tables formerly very populous, as may be concluded ifrom its ruined struct was of kiln-burned brick and stone. ' "The road in this part of the route is good, the country level acacultivated. Lat 25 54', long. 80° 59'

BELMARTA, in the British districts of Milest Are, presi- LI.C. Ms. Doc. dency of Bengal, a town on the route C. . Pring & Rampore, 20 miles N W. W say Lymer. Lat. 24 11, long. 89-14

BELOUT, 1 1 154 Bri ich district of Alligurh, heutenaut. 1 E.I.C. Me. Doc. governorship of the North West Provinces, a vulage on the route from the from the of Alligurh to the My Multra, and 17 miles2 S. W. of the byter. The rought and part of 2 Garden, Tables the route is Leavy and Bay we carriages ; the country open, Bandy, and partially cultivaly. Lat. 27° 40', long 75° 2'.

BELOWREE, in the Brish territory of A . . . , presi- EIC. Ms. Doc.

dency of Bombay, a town on the left bank of the Kistuah river, 58 miles J.E. (2) wird. Lat 16° 59', long 2' to 33'. BELOWTEG, in Ass. To tak, district Shall al, provide E.I.C. Ms. Doc. dency of Bengal, a small for the Market Shall al, provide E.I.C. Ms. Doc. Ghazeepore, 40 miles We of the main of E. of latter. The town is in lat 25° 23' long of 60' (a start of the town is in lat. 25° 33', long. 5# 28'.' - ~

BELPUR VILLAPOORAM, in the British district of E.I.C. Me. Doc. South Arcot, presidency of Madras. s. town on the route from Trichmopoly to Lisdras, 98 miles N.E. of the former. Lat. 11° 57', long. 79° 33'.

BELUN, or BELUND.1-A small river rising in the south- ' E.I.C. Ms. Doc. western part of Boghelkhand,² about lat. 24° 35', long. 81° 55'. Geological Map It first runs about twenty-five miles eastward, then about an Geology of equal length northwards, and then turning westward falls into Bundelcund, As. Res. xvii 9.49

and Malabar, in. 400, 401.

of Routes, 29.

of Routes, 43.

BENARES. the Tons on the right side, in lat. 25° 5', long. 81° 50', after a

total course of about ninety miles. It traverses the plateau lying between the Tara range and the Kutra, at an elevation of between 500 and 600 feet above the sea.⁸ and is probably in

the dry season a very insignificant stream, as Jacquemont,4

who then crossed it, classes it among the patty brooks which

⁸ Franklin, ut supra, Geol Sect. of Boghelkhund ⁴ Voyages, i 875.

1 E.I C. Ms. Doc.

Garden, Tables of Routes, 128. flow through the country. BELWIN,¹ in the British district of his poor, lieutenantgovernorship of the North-West Provine , a village on the route from Change is the city of Micapoor, 10 miles² W. of the form r. 1) E of the latter. It is situate on the Belwin, a small river with a bed forty yards wide, and a stream in the dry season ien yards wide and incoderp. Lat. 25° 77, long. 82° 50'.

¹ B.I.C. Ms. Doc.

⁹ Buchanan, Survey of Eastern India, 1. 402.

⁸ Bengal and Agra Guide, 1841, vol. ii. Part 1 870,

BENARES,1 under the lieutenant-governorship of the Nor ... West Provinces, a British district, named from its principal place It is bounded on the north by the British district Jou pore for the north-cast by Ghavepoor; on the south-east by Shahalast; on the south a dis. . h-west by Mirzapoor; and on the west by Mil rapour and Joanpore. It lies between lar. 25° 7'-25° 82', '>p" " \$5'-83° 38'; is fifty-five miles in 1m, th from east to gest, ... d, " my in breadth, and embraces an area of 994 C. Ganges, very sinuous in this part of its v -se, touches on the district in lat 25° 10" long 83°, separati #, it for about ten miles from the dista of Mirzapore, while it enters the district of Benares, . about twent, and traversing it in a north-easterly direction for thirty-"x miles, passing during this latter part of its corne D. " sity of Benares, it finally quits the district at the non Frestern angle, in lat. 25° 27', long. 82 27; its total length, June connected with it being forty-six miles. The Karamnasa for about thirty-two miles flows through this district along its south-eastern frontier. forming it ; boundar's wowards She'sabad * The Goomtee for about twenty miles terms the no h-eastern boundary towards the British districts of Lippers and Ghazeepore. The Burna nullah, flowing from the British district of Mirzapoor, enters this district, and flowing eastward for thirty miles, falls into the Ganges on the left side, at Benares. It is represented to be navigable during the rainy season.³ There are several smaller

streams, of which the Gurohee and the Nand are the principal. Lakes and tanks are numerous, but of small size; the principal one, which is twenty miles east of the city of Benares, not exceeding a mile in circuit.

The elevation of the city of Beneres above the sea is estimated by James Prinsep4 at 270 feet; and as the surface of the As. Nes. xv. district is remarkably level, probably 22 part of it has a Jacquemont, greater elevation 'hun 300 feet. There are, howay i numerous Voyages, il. 825. Foster, Journey ravines," farrowing dee & the Lunkur or ester sous conglo- from Bengal to merate which in many places on is the is of the work This & Bengal and Agra alluvial stone, when burned an as good How and in its natural Bude, ut supra, state is an excellent mat 🐔 for roads, as its fragmen, a chalosoe into a uniform drissing, witting admirably the wear and tear resulting either from tra ling or from the violence 2. the periodical rains. The soil the for the most part either yey 7 Monthly Journ. or a sandy lost, some is with so large an ad the of Agricultural and Horticultural line as to be nearly steril : in general 1. is characterized be of India, Nov. 1842, No. iv. by great fertility. The perpupties on the left bank of the 251. river are more productive that thee on the opposite side; the two richest are those of Re Cont and Kolasla prewing sugar very largely. * "ever describes to soil on the while of the Ganges" a "S light arrly ham, like garden' mould, dry. " Journ. in India, sound, and friable, which any intermixture of stones or cold clay, and with very little sand." There are, however, cinsulerable tracts de: Sminated usur, which are barren,* in consequence . Journ. Agriof being impresented with soda, nitre, and other salts. Of ticultural and Hor less extent is a black peaty soil, nearly unproductive, under in India, ut supra, present management, but capable of affording ge it ero, in fa supplied with lime and other stimulating ingredients.

The clunate, though this frace is scarcely beyond the strics and little elevated above the sea, is is winter gool and rather and, 1 frosts sometimes at that season occurring ry such severity + Journ Agrie. as materially to injuse the subbee or early r.p. On the and Hortic of whole, however, the mean temperature is greater than might be 252. supposed. According to James Prinser, who mean tempera- 2 As. Res. XV. ture is 77°. "In the month of Mr." for several days the Meteorological thermometer rose to 111° 5', and in January it fell at night to Journal kept at . 45°; including a range of 66'." The average annual fall of * 14 ib. rain, though less than in Bongal, is still considerable, as it exceeds thirty inches, and in 1823 it amounted to the amazing 341

india, ut supra,

Senares.

⁴ Prinsep, ut supra, p. xii. quantity of eighty-nine inches 4 The rains commence in general from the 10th to the 20th of Jane, but sometimes not until July, and are ushered in with much thunder, lightning, and wind. They usually cease in the end of September. The want of rain in winter fatally elter B vegetation, unless the deficiency be supplied by artificial irrigation from the wells or tanks. During the 'nter end of March, in April, May, and the early part of June, the "he's winds" provide and are parthing and sultry in " degree dreadfally irring to animal and vegetable hife.⁵ The close of the terminal of October, and the early part of N. fember, how's r constitute the most unhealthy period (f.the jar.

⁵ Tennant, Indian Recreations, it. 178.

⁶ Bengal and Agra Guide, ut supra.

⁷ India Judiciał Disp. 12 Sept.
1849.
Id. 27 Mar. 1850.

• ⁸ Memoirs, 407.

B Royle, Productive Resources of India, 87. I Report of Select Committee of House of Commons on East-India Produce, 54-56. The foldingy of the district is is resented as comprising fors for , wild hogs, porcupines, otters, rats, bats, mungoose, squirrels, mice, musk-rate being, porpoises, flying-fores, hyænas d wolves." The ray goon is inited by the two lastmentioned have become so serious as to induce the government to offer rewards for their dostruttion.". The hammen monkey, highly revered by the Hindow, swarms every share. The rivers are usisted by alligned, and the land by various reptiles Bab is mentions is clored, is in occros, the wild buffalo, and the hon, as infamilies this trate in the early part of the sixteenth century; but fit of a those are now found, nor does that for the sixteenth century; but fit of the series are now found,

The stapid suducts of the rubbee or spring-crop are wheat, * barley, pulse of various kinds, millet, maize, al seeds, tobacco, " "Ever, optum, and most of the esculent vegetables of Karope. The crops seven jate in the spring, and seaped in . surprise, concert of rise, # agons descriptions of pulse, hemp, cultivated in its inton aming products, indigo, ginger, turmeric, and maize. One of the most important exchangeable products ' furnished b sugar-cane;" this district, in the article of ingar,1 whether regard to abundance of produce or a excellence of quality repressing nearly every other part of : British India. Opur stat udigo are likewise cultivated with success, and the produce in these two commodities has been considered to be of equal value with that of sugar. The prin-· cipal cultivated trees are the multierry, tamarind, lak (Artocarpus integrifolia), mango, mahua (Bassia latifolia), custardapple (Annona), hme, ber (Zizyphus jujuba), guava (Psidium).

The Ricinus communis, or castor-oil plant, grows in great abundance and luxuriance, but its medicinal properties were so little known, that the government formerly imported the medicine from Europe.² The rich cultivation, numerous thriving ² Lord Valentia, villages, and groves of luxuriant fruit-trees; render the aspect of this district very striking and delightful. The manufactures of the district are varied, numerous, and of sevie Suportance, especially in cotton, coarse woollens, all, and lowher

According to the census of 1848, the population of the district, excluding the city of Benares, cantonments, and civil station, appoints to 549,842, and if that of the city &c., be added, the umber would be increased to 71: 426. Of this total, 676,050 ore Handen, and 65,376 Manofiether and sthers not Hindoos. The most willing peculiarity i the statement is a preponderance in numbers of the non-agricultural classes over the agricultarial, a circumstance very unusual in India, and attributible chiefly to the influence on the return of the large popy of the city of Benares, long the most honoured seat of 🌈 🛥 superstition.

The propertion of the different places in the district is thus represented :-- Numl * if to an containing los in 1,000 inhabitants, 1,818; ditto have than 1,000 and less than 5,000; sixty-seven; diff more than 5,000 and less than 29,000, two,* ditto more than 50,000, one.† 🔬 * * * * * · č

The puncipal router are. 1. Fron south is in youth-west, from Calcutta to the city of Beneres, and thence in a we write direction to Allahabad. 2 A continuation of the Cike - a route through the constant Benares and the Sekrol contents. in a north-westerly dusction, to Jounpore. 3. Let a northeast to south-west, from the call inment of Ghat epore. by that of Sekrol, to that If Mirzapore. 4. From normality south-west, from the city of Benards and the Sekrol cantouments to Chanar.

Benares, the capital, Buragaon, and Ramnuggur, the other towns requiring notice, are described in their respective places م میں د in the alphabetical arrangement. -4 4

In the Ayeen Akbery⁸ Benares is noted as forming a sircar or division of the province of Allahabad; its annual revenue

* Ramnuggar, 9,499, the Cantonment and Civil Station, 8,093.

343

+ City of Benares, 183,491.

Travels, i. 93.

4 Buchanan, Survey of Eastern India, il 339 Liphinstone, Hist. of India, 1. 397. ⁵ Bird. Preface to Hist of Gujarat, 6 Ferishta, 1 170. Elphinstone, i. 612. 7 Baber, Memoirs, 405, 406, ⁵ Forster, Travels from Bengal to England, i 160 Elphinstone, 11. 627 9 Treaties and Grants from the **Country Powers** to the Last-India Company. 1 De Cruz, Pelitical Relations, 12.

² Treatics, nt supra, 156.

⁸ Hodges, Travels⁵ in India, 20.

being stated at 221,732 rupees, its military contingent at 8,400 infantry and 830 cavalry. The tract comprised within the present district of Benares was at a very remote period the seat of an independent Hindoo state, founded, it is said, by a . Kasi rajah, represented as the sixth in descent from Buddha, about 1,200 year. before the Christian era.* It subsequently formed part of the dominions of the Rajpoot sovereigns of Canouj, and east, fell under the Mussulman yoke, having in 1193 ber . taken by Mahomed,⁶ the Afghan king of Ghor. About 1529 it was wrested from the Patan sovereign of Delhi by the votorious Follor 7 On the dismon Serment of the empire, it formed part of the proviseized The Mar Jung," the nawaub vizier of Oude, by ware grandshe Asof-al-Dowlah, it was ceded to the East-India Company, under Article V. of the treaty of 1775,9 and has since remained an integral part of the British dominions in India. At the time of the pession, the city of Benures, with a such and extensive tra ... exed to it, was hold by Chevt Sing' the grandson and solow. If Mun-saru, who early in the barne certs, had by series p-hud, course of intrigue successfi in becoming Sainiar, or feudatory holder of extended person ms, which were greatly. increased by, he sur Filtunt Singh. Chey Lingh engaged to sh ge actment the same want for his zould ary pay to the that he have set to the Nat b vizier,2 When the Governor-Geiæral, Warren Hastings, becania pressed for peculiary resources to carry on the extensive warlike operations r which he was engaged, he mad Tems ds on the rajah of Be a to Cheyl Photo was st : 2, not contributions Garial's __ stipulated "1 st ficture. After repeated attempts at or non, the demands were met by determined resistance, and Cheyt Singh, resorting to arms,3 cut off two companies of sepoys in Benares, and inflicted other losses and disgrace on the British. His career of success was, however, cut short by the arrival of reinforcements, the unimate results being his overthrow, deprivation, and flight to Gwahor, where he died in 1810. His rights were considered forfeited, but by the indulgence of the British authorities were transferred to a relative, According to the authority of Hindoo legendary testimony, the city of Benares existed from all eternity.

whose descendant resides generally at his palace of Ramnuggur, on the right bank of the Ganges, nearly opposite the city of Benares, but two or three miles higher up the stream, and has also a large mansion⁴ in the neighbourhood of the cantonments ⁴ Roberts, Scenes of Sekrol, where he frequently entertains Europeans, to whom i, 187. he is very accessible. The family of Chevt Singh also partake of the bounty of the Fritish government, the representate of this personage residing 'ander British surveillance" at Agra, " Bengal and Agra where he receives an annual prosion of 24,000 rupeer 5 .

BENARES,1* the principal place of the Britisk Estrict of FI.C. Me Doc. the same name, is situate on the left bank of the stanges. "The depth of water? in front of the town in the dry reason ? Pri is more than fifty feet, and the said of September add fortytwo to this level. The breadth are Gange . 600 yards at low water, and Fitle more than half a mile in the rains. This splendid stream forms a bay indenting the front of the town, so as to display its picturesque be usies to great advantage." The measured length of \$20 citys / my the banks of the river " Id. ia. by survey, is bardy the siles is with average do if days ghats or fights of bread sters, & forately and solidly constructed of the fine freq one of Chung and its vicinit > often in a highly ornamented Fale. " In the ghata the inased 'Id 16 the busiest and happiest hours of early saudoo's day; towhing, dressing, praying, preaching, lounging, gos-ge to or sideping, there will be found. Excepting from the dias Hawholesome, and confined streets, it is a luxury for history bit upon we open steps and the fiesh air of the river; so that on the ghats are concernated the pastimes. I the idler the area of the devout, and much of the necessary intercoules of basiness ", They stend nearly along the whole length . the san river's bank in the city.5 thougu in some places interrupted. Prinsep, 16.

* Benaris of the Ayeen & bery, and of Briggs's In. ax; Banaras of Jones, 2 As. Res. 1 16. Benares generally of the Lirtuch writers : according to Prinsep' (James), "Benares "Bunarus." It is called in Sanskrit⁴ Varanasi; from Var, "best," and Anas, "water;" a very appropriate name for a city built on the bank of Dict 758 the revered river Ganges. Prinsep, therefore, appears to be in error in trated, 7 stating⁵ that it "derives its name from two streams, the Burna and Ussee, ⁶ Journ. in India, statung' that it "derives its name from two streams, the Julia and Julia", i 300 which bound it on the north-east and south-west." His view is, however, i 2 refkunde, vi. followed by Heber, 8 Ritter, 7 and some gthers.

ff Hindostan.

Guide, at supra vol. ii part 1i 277,

lenares illustrated, 15.

⁵ Jacquemont, iii.

¹ ii, App. 28, 8 Benares illus-* Wilson, Sanscrit ⁸ Benaves illus-

+ 1

345

1154 ¹ Descript. of

Hindostan, i. 205.

by temples reaching down to the water's edge. Around these are posted hideous fakirs, and other ascetics of revolting appearance, " offering⁶ every conceivable deformity which chalk, ⁶ Ileber, i. 283. cow-dung, disease, matted locks, distorted hmbs, and disgusting and hideous attitudes of penance can show." Of these ghats the Ugneswur, Ghoosla, Madhoray, Punchgunga, Munikuruska, Brukma, Rajrajeswuri, Shridur, Munshi, Dusaswumedk and tas Rajghat, are selected by Prinsep as peculiarly worthy of delig stion by his pauli. 'A fine view of the Dusas-"Oriental Scenery, wurnedh ghat is also given 'r Onniell." Some narrow ghats vol. i. No. zvi. are not priated to fix Lurning of dead bedies, the ashes and unconsumed bones of which are thrown into the river; and here suttee was performed the practice was forbidden by ⁸ Jacquemont, thirty years aga, self-immolation by drowning in the Ganges 9 i. 205. was frequent. The city rises from the line of ghate so as to form a vast amphitheat, prese ting a picturesque and noble 1 Jacquemont, ill. view to epochators I on the apports give of the aver. Above the sume and and an and houser, in var and and atriking s of ant Recture. 👍 🍻 the zanaclés et Hindoo pagothe and Fire all the figurets and donies of the great mosque of Augurizzebe, the markement sile structure in Benares, theigh nestar of grading dimensions or striking architeo. 1 7 19 19 Thomas in a rises from the plats in over the Balancess the stand the erected on the prior of the temple of 2 111. 100. the covering I great extent of ground. This Aurungzebe demolished, and to signalize the triumph of Jahm over Brah. minism, employed the materials in the building of the mosque. ³ Prinsep, View "The vurars³ have been deservedly admirel for their simof Madhoray Ghat, plicity and boldness of execution. They are only eight and a quarter feet in diameter at the Line and the breadth decreases to seven and a hal teet, while they have an altitude of 147 feet two inches from the subun or terraced theor of the Masjid, to the kulsa or pinnesie. The terrace is elevated about eighty feet above thanver at low-water level." Though so slender, ⁴ Lord Valentia, they have staircases inside; + but the ascent is not devoid of Travels, L. 106. hazard, as they each lean fifteen inches from the perpendicular, and one of them was, in a state of very hazardous decay, until repaired some years ago, under the direction of James

iii 849.

832.

There are few mosques in the centre of the city. Prinsep. or along the river's bank; but they are numerous in the northeastern quarter. They are generally elegant little edifices marked by small slender minarets, and usually stand in gardens planted with tamarinds : but they seem little frequented Most of them were, like the great more is, constructed on the sites of demolished Hindoo fanes," and with the materials "of those The total number of mosques was ascertained⁵ in ⁶ As Res xvii. structures. 1829 to be 333. The number of Sivalas, or Hindor temples, Census of the was 1,000; which can scarce!, be regarded as large, s was reli- Population of gion "is the staple article of com percent through which the Prinsee, is. holy city flourishes and is enriched? .

The divinity mincipally ador d here is the creative energy Siva or Mahade ," " the great press Asmodeus, or the demon of lust, as he is indignantly sty ed by Tieffenthaler.7 The 'Beachreibung hings or ithyphallic emb ar workling to our notions of 168. decency, is ever where the state ; but in a form so conventional,⁸ that a straig > constituted aware of its cisit to wart a staquemont ill. expressly informed. Hence the city is sometimes that R 4349. vasa † Of these temples the most remarka a ford no a the most ancient, is the temple of Newswara, or; of 4 40 . Lord of the Uniteria," one of the and mainted titles of Siva. This building on sted into a mosque Litains its sut dome, constructed not on the mathewat ml principle - ".*: arch, but of layers of stone, so simulged that the upper and proaches nearer the centre than the lower, until the highest meeting k the top complete the hemisphere.

After the appropriation of this building as a mosque, the Prosep, Elevation Hindoos built in its vic in another temple, which remains a of the Temple of beautiful⁹ specimen of the mixed style of architecture, so pre- ¹ As Res. xvil. valent in the structures of Benares. According to Wilson, 1 it Bects of the was built by Ahalya Bai, a Mahratta princess, v to died 1795.2 Hindus. Indeed most of the temples, though not remarkable in their on Central India,

* According to Wilson, " " Benarce is the peculiar seat of this form of As Res. xvii. worship; the principal deity, Visweswara, is a liaga, and most of the chief 194 - On the objects of the pilgrunage are similar blocks of stome. Particular divisions the Bindus. of the pilgrimage direct visiting forty-seven lingas, all of pre-eminent sanctity; but there are hundreds of inferior note still worshipped, and thousands whose fame and fashion have passed away ". ".

† The abode of Rudra ,⁴ from Rudra or Siva, and Avasa, "abode."

847

² Malcolm, Mem. 1 102

Religious Sects of

¹ Wilson, Sanscrit Dict. 708.

dimensions, present exquisite illustrations of elaborate, florid, intricate architecture, mixed Moresque and Hindoo. Of these, perhaps the finest is that at the Ghoosla ghat, of which a striking outline view is given by Prinsep. It is not, however, dedicated to Siva, but to Visbnu. "The number of temples," observes Heber," is very great, mostly small, and stuck like shrines in the angles of the state of the shadow of the lofty houses. Their forms, "however, are not ungraceful; and these are many of them entirely covered over with! beautify and elabered carvings of flowers, animals, and palm-branches, equility is minuteness and richness the best specimens that I have seen of Gothic or Grecian architecture."

⁴ Ward, View of Lit. Hist and Relig. of Hindoos, 1, 272.

Princep, 13.

⁶ Id. View on the Eve of an Eclipse of the Moon, ⁷ Ayeen Akbery, iii 265. 2 ⁸ Prinsep, 13.

⁹ I. 284.

Bathing in Figure and in the juil treatises of the Brahan a things the aga in it which no imagination can consult of Bengreb m my fed as one of the principal place, of playimage, hering traordinary efficacy for this purper " qourable conjunction: ")e planets, occasions of eclipser raw simes of the sun's entrants into the zodiacal signs, are the to offer the most auspicious periods for immersion. For two or three days previous to such an event, vast crowds of pilgrims may be seen moving along the roads inter g to the sacred city, or prowded on r's ghits, streets, and tor g . Room is in such request, that ground is let by the "foot ; and the M "," umans do not scruple, for tempting considerations, to throm upon their mosques for the accome modation of strangers arrived to practise a superst. on which the followers of Islam shor. The concourse of strangers on such occasions has sometimes, and ding to a moderate computation, exceeded 100,000; * and some years ago, on occasion of . an eclipse of the moon, forty persons were trampled to death in the croyd. " As those who die in the holy city, assisted by due rites and observances, or within a circuit of about ten miles' round it, are, according to Brahminical doctrine, certain of entrance into Siva's places of bliss, great numbers of Hindoos retire to end their days here. Those penitents or aspirants to felicity distribute alms and oblations to the divi nities, according to their means. One of them is mentioned by Heber⁹ to have distributed about 15,0001. annually. Hence the number of Brahmins is large, consisting, it is said, of no

a j. 282,

less than 20,000,¹ supported principally on such distributions, ¹ Prinsep, 18. but sided in many instances by considerable endowments. As the bull Nandi was a favourite of Siva, whom he carried on his back, and who sent him on earth incarnate," in the shape of "Wilson, ut supra, the sage Basava, to promote the worship of the linga, many bulls, dedicated to the deit", if at uncontrolled and unmolested through the streets of Be- ire perfectly tame and gentle," and in excellent conditiont from the abundance of food & Heber, Travels gratuitously afforded them by the Hindoos, together with what Jacquemont, iii. they can plunder from the dealers 'n grain or vegetables Troops of monkeys, entertained in honour of Hanuman, the monkey-general of Rama, gambol about the roofs the projections, rob the shops of fruiterers and confectioners, and even snatch food from the hands of children ; m Treat flocks . of parrots, paroquets, and pigeons, dapping a five in the air. Few objects in Benarcs are bethe, which seeing usin the Man Mandil, or house of Man Burgh Formed4 in 1650, into As Res. v. 201an observatory ny J sing ; or at lease supplied by him with the Man Mandil the vast astronos instruments, the relicant which still * Princep, 11. excite the wonder of European visitants. According to Princip. the Man Mandul is the most moment building in Benares, though not dating later than the latter end of the sixteenth century. Though greatly decayed, 't presents some noble specimens of plabdrate, tastetul; and highly-finished architecture. The · importance and architectural stor tour of the city are recent. "The principal⁶ place of teersth (pilgrimage), near 14.10. Munikurnika ghat, must have long somtinued surrounded by jungle; they even now point out trees built into the walls of houses, as veterans of the original forest. Many of the title deeds in the neighbourhood date from the first 'clearing of the land;' and Toolsee Dâs, the celebrated author of the popular version of the Ramayana, lived in the sixteenth century (1574) 'on the skirts of the forest, the present temple of Bhyronath. There were, doubtless, Wways habitations and places of worship in abundance; but the rapid increase of the present city, the restoration of its temples, and the embellishes

* Perhaps somewhat latery as, according to Hunter, Jysing succeeded to the throne of Ambher 1693;' according to Tod, 1699; and completed As. Res. v. 177, his tables 1728.² Heber assigns no authority for his statement³ that it ³ Id. 187. ³ J. 991. was "founded before the Mussulman conquest,"

As. Res. xvn. 198.

899.

ment of its ghats, must be dated from the period of Mahratta ascendancy (close of the seventeenth century), when the influence of religion once more drew tribute from the Hinduo princes of Central India, for the endowment of muths or monastic establishments; and when the place began to benefit by the incomes of court pundits and spiritual munisters, who were glad to spend the evening of their lives in the exercise of religious rites, or in the studious repose of the holy city-...... perhaps in other pursuits." So wild and thinly-peopled was + the country abov (Benares in 1529, that Baber⁷ then hunted ' there the hon, rhiboceros, wild elephant, and buffalo. In the northern part of the town was formerly a line of jhils or ponds,⁵ ' probably the pressions of a deserted channel of the Ganges. By the for, y is of a tunnel some years ago, these were laid, dry, and the with of one is now a grain-marker.

One of the greatest entires of Benares is the Jain Mandir, : or temple⁹ of those singular talignomists the J... us, who refuse to acknowledge the same authority and is allibility of the Brahminical Vodas ; hold in researce certain mortals, who, by self-inial, have attained a mat giously and incomprehensibly musited nature; and profess and " mome tenderness for the lives add foolings of all animals. Their ML are performed in deep seclusion, though Hebert was solutied to the interior of their principal temple, which he minutely des. bes A Benards, long regarded as the centre of Hundoo religion and science (such \$ they were), h, of lote transiderably declined in this respect Prinsar the schools and hallowed retirements of the Benares puttoda are sought after is the fountain-heads p hy ubminical learning, and are in sequently filled with pupils is from a prevailing idea that the receiving of remuneratio would day in the merit of teaching the Yedas, the punditsi donation is and stipends from raishs and men of rank. In th present my encouragement from such quarters is becomin more and more procations, and Sanacrit learning is cons quently on the decline; while the great success of the ne colleges in Calcutta, in which the study of European literatu

7 Mem 407. 4 4.5-4

8 Prinsep, View of Benares from the Mundakines lalao.

⁹ Princep, View from Ugneswar

248-Wilson on Religious Sects of

Ghat. 1 As., Res. zvil

the Hindus.

* 1, 293.

³ Prinsep, 14,

As Res xvii. 248 — Wilson, Relig. Sects of Hindus. Journ, As. Soc. Bengal, 1833, p. 161-Princep, Ugneswur Ghat.

* Who erroneously makes mention of their god Purnavesa, obvious meaning Parswanath," the twenty-third, and the most revered of the deified saints. ¥

is united with that of India, will tend further to eclipse the alma mater of rigid Hindooism." A Sanscrit college was instituted by the British government at Benares. in 1792,4 in A Trevelyan, on which an English department was at a later period established. Bducation in India; 1. The subjects⁵ in which competitors for scholarships in the sagra Gazette, English department were required to quality themselves in 1854, comprised English poetry and histo. y. publical economy, and mathematics The languages Aught are Persian, Hindee, Sanscrit, and English. The nember of pupils in 1850 amounted to 240, of whom six were native Christians, sixteen Mussulmans, and 208 Hindoos 4 A new government collenders just 6 Records of the been completed in this city, at a cost of 12.6 1

prooked, and so narrow that even narrow seems a term too T Hut Heree wide" . They reight more properly be styled alleys : so confined are they as not to admit? of sheeled caurage of any " Heber, i. 282. description; sud they indeed scarcely afford room for the Roberts, i 176. passage of any sort of beat -, whether der by haddle or ' Jacquemont, iii. bearing a burthen. The thoroughfare such confiderably see. below? the basement story of the houses, which have government there, a 282. an arched passage in Yout, behind which is a shop and and the room. The houses any with little exception, built, v' stat, and they are generally lofty; some are two stories bigs mly, but most of them are of three, and not a few have four, five, and even six; the upper in many instances properting beyond the lower. It is not uncommon for a " suse on an sid "of the street to be in its upper part connected with austhe: it the opposite side. The windows are smart the extender strong light, heat, and the inquisitive glances or strangers, of which the inmates are very impatient. Most of the fronts are stained deep red,⁸ or else are fantastically painted in get is wirs, to represent "flowerpote," men, women, bulls, elophanic cols and "1a. 1. 202. weaponed varieties." During the find season the hours of sleep among the higher classes are passed "in light pareened enclosurest of carved stone, elevated on the most prominent + Prinsep, View of points of the roof, open to the sky above, and to the gentle Sleeping Apertnight-breeze on the four sides." The same writer adds, "The meras Mul's universal practice of sleeping on the roofs of houses in the hot season gives the town somewhat of a diable boiteux appearance,

1853, p. 359.

BIC 7 India Pub. Disp.

House.

BENARES. when viewed from the summit of the minarets at daybreak."

The gaudy festivals here celebrated give incredible delight to this childush people. Of these the principal is the Ram Lila,* representing the trium ph of the incarnate deity Ram over the grantic demon Ravan, who is personated⁵ by a huge ogre-like

figure, filled with explosive combustibles, and blown up at the

conclusion of the performance. The concluding ceremony, styled the Bhurut Melao, is still more splendid, forming \$

Prinsep, View of Festival of the Ram Lila.

⁸ Prinsep, Description of the Bhurut Melao. ⁷ Roberts, 1 194.

8 Prinsep, 16.

9 p. 18.

1 1. 289.

picture to which it has been said no description can^e do justice. Wonderfully splendid also is the Duxallee, + celebrated with a universal illumination. "The city appears? like the creation of the hre-king, the view from the water affording the most superb and romanic spectacle imaginable. The cutlines of a whole city are marked in streams of fire, and the coruscations o light shoot up uno the dark blue sky above, and tremble in long a undulations on the rippid g waves below." The mercantile (year finishes" on this fostival h much propriety, if it be de ; voted to be goddens of weath; those engaged in commerce . then carefully cloudes and desprate the exteriors of their houses : "...." the credit of a morehaut who should neglect to do a pould be seriously shaken. According to Prinsen,9 "the class of merchants is ver numerove, and comprises many of the mchest capitalists c India. The trade in the produce of the district is considerable comprehending sugar, salspetre, indigo, opium, and embroidere clothas here in which whe city has advantages in its positio on the greet river, nichaig it, jointly with Mirrapoor, the dep for the commerce at the Deccan and interior of Hindostan

Heber observes' that it "is, in fact, a very industrious as wealthy, as well as a very holy c'by 1t is the great ma where the showle of the north, the diamonds of the south, as the mushers of Dacca and the castern provinces centre; and

" Play of Lim ; from Ram, and Lila, "sport."

+ In Sanskrit, Dipati; from Dip, "a lamp," and Ali, "a row;" according to Wilson," the day of new moon in the month Aswin, or Kar (September-October), a festival, with nocturnal illuminations, in bonour Kartikeya, the Diwali, as it is usually termed. Skakespear² states it to in honour of Lakaban, wife of Vishnu, and the deity presiding over west and prosperity. Coleman³ represents it to be a festival in honour of K So obscore are even familiar points in Hindoo mythology.

1 Sanscrit Dick. 411. ² Column 921.

⁸ Mythology of the Hindus, 379.

has very considerable silk, cotton, and fine woollen manufactures of its own, while English hardware, swords, shields, and spears from Lucknow and Monghyr, and those European luxuries and elegancies which are daily becoming more popular in India, circulate from hence through bundlecund, Gorruckpoor, Nepaul, and other tracts which are removed fin the main artery of the Ganges." Jacquement mentions, a song the native manufactures, good but high-priced clocks. He remarks on the striking scantiness of European wares, or rich goods of any sort, among the articles exposed for sale; being probably not aware that the more valuable articles of commerce in India are usually kept out of sight, in storerooms, Few Europeans hve within the c.tr; their ordinary residence being at Secrele, where also are the military caronments, as well as the government buildings for civil purpost. Of this place on account is given under its name in the alphabetical arrange-Benares and its environs, being well drained, are ment healthy,2 notwithstanding the sultry climata. The amount of Heber, 1. 289. population had long been strangely over-estimated The number, according to Crarman,³ is 1,000,000. Lord Valenta . Mythology of states4 the number of 101.2 stants at 582,625; and this estimate the Hindus, 886. is adopted by Hamilton,⁵ but it is considered by Heber "an ⁶ Descript. of enormous amount." Frinsep, by direct inquiries, checked by Hundostan, 1. 305. calculation founded on the quantities of salt, sugar, butter, oil, tobacco, and other articles of many communition, and subject to duty, formed an estimate" in 1829, according to which, the " Calcutta population of the city and suburbs of Benarce, but exclusive Betence, H. 25. of the cantonnent, amounts to 183,4914 of which number, As Res. zvil. 147,082 are Hindoos, and 36,409 Mahuim tans and others not being Hindoos. The number of house in Benares Proper was 30,205; 7 of which 12,000 word brick Ficond : 10 number 7 Prinsop, Bensres in Secrole was 3,000. In 1850 the 't'r was visited by an awful calamity, attended with great destruction et life and property. A fleet of boats, laden with 3,000 barrels of gunpowder,⁶ and manned by 500 sailors, in proceeding from Cal- * Bengal Mil cutta to Allahabad, had been detained at Echares, and on the Disp. 11 Dec 1850. 1st May were lying off the Raj ghat, within a few yards of 20 Aug. 1851. the river-bank, when an explosion took place, causing death or injury to 348 individuals, and the damage of property to the extent of 17,0001." Immediately preceding the accident, the

470, 498.

illustrated, 12.

ţ,

2 4 3 *

9 As. Reg. i. 75.

¹ Genealogies of the Hindus, Introduction 20, 91. Survey of Eastern India, ii. 338.

³ Ferishta, i 193. Bird, Pref. to Hist. of Gujarat, 4 Memoirs, 405; 406.

6 As. Res 17. p. r. Garden's Routes.

Delhi 463

S. lat. 3° 47', long. 102° 19', ...

Lett. 25 17', long. '33' 4'. -BENCOOLEN, formerly the chief establishment possessed by the East-India Company in the island of Sunatra, on the south-western cospt, but ceded to the king of the Netherlands

B.I.C. Ms. Doc.

BENDA, 1 in the British district of Cawnpore, heutenant-**`**•1

in 1825, with all the other British possessions on the island, in - exchange for the Dutch settlements on the continent of India.

Calcutta 421 miles, by the Gauges 629, or 846 if the Soonder-· bund passage ic rakes; E. of Allahabad by land 74; S.E. from

° د .

[†] Description of Hindostan, I. 908.

* Hamilton' states, "In A.D. 1017, Sultan Mahmood of Ghizni took Benares and the town of Cassum or Casuma, now Patna, and went as far as the country of Ouganam or Uaya, to the west of the Cossun-bazar river. The next year he overrup these countries again, and penetrated as far as Kisraji or Cooch Bahar," He, however, adduced no authorities for the statement,

powder-boats had been approached by a pinnace, a spark from which, it was conjectured, had caused the explosion. In the suburbs of this city a tragical occurrence 'took' place in 1799, when the British agent Mr. Cherry; and other Englishmen, were murdered⁹ by Vizier Ali, the deposed ruler of Oude, who had been permitted to reside at Benares.

tonares, though its pretensions to architectural distinction are recent, is probably a town of great antiquity. It was originally known by the name of Kasi and Kasika, and, according to N. milton,' by that of Keethra, said to be derived from Kshetra Buddhe, she first rajah of Kasi of whom there is any certain notice, and who is conjectured? to have reigned about sixteen centuries before the Christian era. The learned writer says, "Kasi continued to have kings of its own until the Mohammedan invasion; and considerable ruins of these princes' palaces will a main." It was first subjected' to the Mohammedan and robably about 1193,* by Mohammad "dtan of Ghon is Afghanistan. It was subjected by Baber,4 taken from but by his Patan opponents in 1529, and immediately regained. Talling a pay to the Nawaub vizier of Oude on the dissolution of the erapire of Delhi, about 1760, it was by treaty of 1775 coded by him to the East-India Company. Lievation above the sea 276 freed, Distant' N.W. from

BEN.

governorship of the North-West Provinces, a village on the route from Allahabad to Calpee, and 24 miles? E. of the latter. . Garden, Tables The road in this part of the route is tolerably good in general, of Routes, S1. but in parts much cut up. Lat. 26° 9', long. 80° 10'.

BENEER.-See BOONEERE.

BENEEGUNJ .-- A town in the native state of Oude, dis- BI.C. Ms. Doc. tant N.E. from Lucknew 41 miles. Lat 27º 18', long. 80° 31'.

BENGAL .- The chief president of British India, con- 1 BLC. Me Doc. taining Calentta, the seat of the supreme government, and surpassing each of the other two presidencies in area, popula-. tion, and resources. Exclusive of the states which are subject to the control and politics. wpremacy of the I'r tish government, and exclusive also of the provinces emiciaced within the jurisduction of the heutenant-governor of the Norsa-Western Provinces" and the commit touer of the Punjaub, the tract of country included within the presidency of Bengal extends, south to north, from the mosth of the Pak Chan, river, in Tenasserum, in lat. 10° 50', long. 98°- 38', to 1 northern frontier of Assem, in lat. 25' 16', long. 95' 40'; and west to east, from the so of easters boundary of the district of Mirzapoor, in lat. 22, 142. 93° 19', to the western frontier of Siam, in lat. 12°, long 39 302? It is bounded on themetra by Nepaul, Sikkim, and Bhotan, on the north-east by Thibet; on the east by Burmah and Sign; on the sonth by the Bay of Bengal; on the south-next by the petty "plependent states on that frontier; and on ice yess is the terricer under the lieutenant-governorship of the North-West Previnces. The area is 225,103 square miles." The se coast of the presidency cour Parliamentary prises a considerable portion of the north-western shore of the Return, April, 1851. Bay of Benga', its inversest or northern recess, and a great extent of its eastern con. Commencing at Priaghi, on the coast of Orissa, in lat. 19° 27', long. 85° 15', it proceeds thence in a direction north-east, across the or pings of the river Mahanuddy, for 130 miles, to False, Point, in lat. 20° 22', long. 86° 59', where it is indented westward, forming a bay, ter-

* Under the Act 16 & 17 Vict. cap. 95, a heutenant-governor of the lower provinces of Bengal may also be appointed. This power is about to be exercised ; but until the territory to be assigned to the new functionary be determined, it is obvious that nothing further on the subject can be stated in this place. : 865

2 1 2

^{3*}As Res. xv. 184 —Sterling, on ^{4*} Orlssa Prinsep, Steam Navigation in British India, 42.

4 Horsburgh, I. 627.

⁵ Rennell, Mem. of Map of Hindostan, 358.

minated to the north, at a distance of thirty-five miles, at Point Palmyras, in lat. 20° 44', long. 87° 8'. No ships of burthen can enter any of the mouths of that great river, though coasting and river craft of considerable tonnage may navigate it." From Point Palmyras the coast makes a more considerable indentation to the westward, forming the bay called Balasore I. ada, the shore of which extends north-east to the mouth of the Hoegly, a distance of 130 miles. This bay or great read-' sterl, is or high importance, as having electiont and brage for shipping frequenting the Hoogly; but the coast is low, and large shipping can weldom approach it nearer than three or four miles. From the mouth of the Hoogly, in lat. 21° 40', 10 2. 88', the coast turns nearly eastward for 180 miles along the shore of the Soonderbunds, being indented with merous inlets, the estuarces of various offsets from the Ganges insulater many low tracts of land. Few of those inlets are frequented by shipping, though the Hooringotta estuary is large enough to admit vessely of four or five hundred tons. Off the mouth of the Hoogly, and about twenty-five miles from land, is a depression in the bottom of the sea, where are no sound-This remarkable depression is about fifteen miles across, 11.29 and is known by the name of the "Ywatch of no Ground."" From Rabnabad island, in lat. 21° 52′, long. 90° 23, the coast has a direction north 50 miles, and subsequently east for 65, to Chitagoes, where it takes a direction south. This conformation of var cotto makes 2 ber which on its northern side receives the great definition of the affin streams of the Ganges and Brahmapo. u, which appear, however, to have been little explored. It is north this gulf is "interspersed with islands, some of which that in size and fertility our Isle of Wight. The water at one cary times is hardly brackish at the extremities of these islands, and in the rainy season the sea, or at least the surface of m, is perfectly fresh to the distance of many leagues out. '. From Childgong the coast takes a southeast direction for 530 miles to Cape Negrais, at the extreme right, or western estuary of the river Irawaddy, and in lat. 16° 1', long. 94° 16', where the coast of the recently-acquired British province of Pegu commences, and continues 250 miles to Martaban, in lat. 16° 27', long. 97° 80'., At this point it is connected with the coast of Tenasserim, which extends in a

southerly direction for 400 miles, as far as the mouth of the Pak Chan. Thus, the total length of the seacoast of the presidency is about 1.770 miles.

With the exception of a part of Orissa and Chittagong, and other districts extending along the north-eastern and eastern coasts of the Bay of Bengal, this presidency is situate in the basins of the rivers Ganges and Brahmapootra, and comprises the entire of the great delta formed by the joint waters of those two rivers. From the Himalayas stretching along its . northern frontier, the general slope of the surface is southward; from the mountains of Assam, Sylhet, and Tipperah it is westward and south-westward; and from the highlands connecting the Vindhya range with the Western Ghauts, the slope is eastward and south-eastward. No tract of the same extent in the world is traversed by so great a number of rivers and watercourses. The Ganges, flowing from the British district of Ghazeepoor, in the lieutena. -governorship of the North-West Provinces, touches on the western boundary of Bengal at Chowsa, in lat. 25' 27', long 83° 58', and for seventy nules holds a circuitous course, but generally in a direction northeast, to the confluence of the Gogra, flowing from the north-west, and joining it on the left side, with a volume of water not. inferior to that of the Ganges itself. At that confluences the Buchanan, Surv. Ganges passes into the presidency, and turning to the south- il. 299. east, receives, twenty miles lower down, on the right side, the Sone, another very large river flowing from the south-west. From this confluence it assumes a direction barly east, and at a distance of twenty miles, it on the left a de. at Hajeepoor, receives the Gunduck, flowing from the north. From that confluence its course is sinuous, but generally easterly, for 160 miles, to the confluence of the Co sy, flowing from the north, which it receives on the left side, at Kuttree. This accession gives the Ganges its greatest volume of water, as at a short distance lower down it begins to send off numerous branches, to the left, which by meandering courses traverse the country in various directions, and ultimately rejoin the much stream, or are lost by evaporation, or absorbed, in the purposes of irrigation. Below the last-named confluence, and in lat. 21° 44, long. 87° 59', it throws off on the right side the Bhagruttee, and at this point commences the great delta of the joint streams of

⁴ Horsburgh, i. 627.

⁵ Renuell, Mem. of Map of Hindostan, 858,

minated to the north, at a distance of thirty-five miles, at Point Palmyras, in lat. 20° 44', long 87° 8'. No ships of burthen can enter any of the mouths of that great over, though cousting and river craft of considerable tonnage may navigate it." From Point Palmyras the coast makes a more considerable indentation to the westward, forming the bay called Balasore. I ands, the shore of which extends north-east to the mouth of the Hoogly, a distance of 130 miles. This bay, or great roadstead, is or high importance, as having excellent anchorage for shipping frequenting the Hoogin; but the coast is low, and largo sh pping can weldom approach it nearer than three or four miles. From the mouth of the floogly, in lat 21° 40', 10 2. 88°, the coast turns rearly eastward for 180 miles along the shore of the Soonderbunds, being indented with merous inlets, the estuance of various offsets from the Ganges insulater, many low tracts of land. Few of those inlets are frequented by shipping, though the Hooringotta estuary is large enough to simil vessels of four or five hundred tons. Off the mouth of the Hoogly, and about twenty-five miles from land, is a depression in the bottom of the sea, where are no sound-This remarkable depression is about fifteen miles across, in, s and is known by the name of the "Ywatch of no Ground."" From Rabnabasi island, in lat. 21° 52', long. 90° 23', the coast has a direction north 50 miles, and subsequently east for 65, to Childgoed, where it takes a direction south. This conformation of iso cotor makes a bar which on its northern sude receives the great definaries of the main streams of the Ganges and Brahmapor a; which appear, however, to have been little explored L. as norse in part this gulf is " interspersed with islands, some of which first in size and fertility our Isle of Wight. The water at one pary times is hardly brackish at the extremities of these islands, and in the rainy season the sea, or at least the surface of it. is perfectly fresh to the distance of many leagues out. '. From Chittagong the coast takes a southeast direction for 550 miles to Cape Negrais, at the extreme right, or western estuary of the river Irawaddy, and in lat. 16° 1', long. 94° 16', where the coast of the recently-acquired British province of Pegu commences, and continues 250 miles to Martaban, in lat. 16° 27', long. 97° 80'. At this point it is connected with the coast of Tenasserim, which extends in a

southerly direction for 400 miles, as far as the mouth of the Pak Chan. Thus, the total length of the seacoast of the presidency is about 1.770 miles.

With the exception of a part of Orissa and Chittagong, and other districts extending along the north-eastern and eastern coasts of the Bay of Bengal, this presidency is situate in the basins of the rivers Ganges and Brahmapootra, and comprises the entire of the great delta formed by the joint waters of those two rivers. From the Himalayas stretching along its . northern frontier, the general slope of the surface is southward; from the mountains of Assam, Sylhet, and Tipperah it is westward and south-westward; and from the highlands connecting the Vindhya range with the Western Ghauts, the slope is eastward and south-eastward. No tract of the same extent in the world is traversed by so great a number of rivers and watercourses. The Ganges, flowing from the British district of Ghazeepoor, in the lieutena, t-governorship of the North-West Provinces, Louches on the western boundary of Bengal at Chowsa, in lat. 25° 27', long 83° 58', and for seventy nules holds a circuitous course, but generally in a direction northeast, to the confluence of the Gogra, flowing from the north-west, and joining it on the left side, with a volume of water not. inferior to that of the Ganges itself. At that confluences the Buchanan, Surv. Ganges passes into the presidency, and turning to the south- it south east, receives, twenty miles lower down, on the right side, the Sone, another very large river flowing from the south-west. From this confluence it assures a direction hearly east, and at a distance of twenty miles, it on the left b de, at Hajeepoor, receives the Gunduck, flowing from the north. From that confluence its course is sinuous, but generally easterly, for 160 miles, to the confluence of the Co sy, flowing from the north, which it receives on the left side, at Kuttree. This accession gives the Ganges its greatest volume of water, as at a short distance lower down it begins to send off numerous branches to the left, which by meandering courses traverse the country in various directions, and ultimately rejoin the min stream, or are lost by evaporation, or absorbed in the purposes of irrigation. Below the last-named confluence, and in lat. 24° 44, long. 87° 59', it throws off on the right side the Bhagruttee, and at this point commences the great delta of the joint streams of

the Ganges and Brahmapootra, the whole country towards the sea being an extraordinary reticulation of watercourses. Below the divergence of the Bhagruttee, the main stream of the Ganges, called in this part of its course the Podda⁷ or Pudda, continues its coarse south-easterly, and seventy miles lower down throws off on the same side the Jellinghee, which subsequently uniting with the Bhagruttee, forms the river Hoogly, which flowing southward by Calcutta, falls into the sea at Saugor Island, and is almost the only estuary, with the exception of that of the Hooringottah, frequented by large ships.[•]

The Podda continuing its course in a direction south-east for 100 miles to Juffergunje, there unites with the Konaie, a great branch of the Brahmapoutra; and the combined stream flowing in a southerly direction for 150 miles, falls into the Bay of Bengal in lat. 22° 15', long 90° 43'.

The Brahmapootras touches the presidency near Soom, at the north-east extrem ty of the valley of Assam, about lat. 27° 51', long. 96° 48'. In lat. 27° 48', long. 95° 27', it is joined by the Dihong, the name given at this part of its course to the Sanpoo, a river having its source north of the Itimalayas. From this confluence the course of the river is very sinuous as far as Mehindergungs, where is divaricates into two great branches, that to the right, or south, and of the greater size, being called the k of are and that to the left, or east, retaining the name Brahmapootra. The Kousie holds a course nearly due south, to its communication, by means of an offset, with the Ganges at Juffergunje, and subsequently south-east, under the name of the Dulasseree, to its reunion with the parent stream. The Brahmapoetra takes a wide circuit to the south-east, as far as Bairubbazar, in lat. 24°, long. 90° 59', where it turns to the south-west, being in this part of its course denominated the Megna, and thus flows to its junction, as above stated, with the Dulasseree, and thence onward to its confluence with the

* It being renerally 5-hered that the channel of the Hoogly is gradually deterioration and that ultimately it may cease to be navigable, a committee has been appointed to investigate the alleged proofs of the alting up ρ_i^{-1} , ρ_i^{-1} river — bhould their report prove unfavourable, it has been suggesters that the Mutwal, a river flowing about twenty-five miles more to the eastward, is well calculated to supply the place of the Hoogly, and might be connected with Calcutta either by a ship-canal or a railway.⁴

⁷ Heber, Narrat. of Journ. 1. 170 Rennell, Mem. of Map of Hindoostan, 385.

⁸ As. Res xvii. , 314---Wilcox, Map accompanying Memoir of a Survey of Assam.

¹ Friend of India Newspaper, 1853, pp. 466-488,

Kirtynassa, a considerable offset of the Ganges. At this point it again turns south-east, and divides into three branches; the first, called the Hattia, falls into the Bay of Bengal. in lat. $22^{\circ} 25'$, long. $91^{\circ} 22'$; the second, known as the Shabazpore, enters the bay in lat. $22^{\circ} 20'$, long. $91^{\circ} 8'$; and the third forms a junction with the Ganges.

Of the other rivers which drain the waters of the southern face of the Humalaya, and of northern Bengal, into the Ganges and Brahmapootra, the principal are, the Teesta, falling into the Brahmapootra near Mehindergunie ; the Ataree, falling into the Konaie four or five miles above Juffergunje. Those of less dimensions are very aumenais. The hill country to the right, or south-west side of the (langes, supplies it with few perennial tributaries; that of most considerable mountude, besides the Sone, being the Daramoodak, which, rising in the highlands of Ramgurb, takes a course south-eastward, and falls into the Hoogly a few miles above last Mornington, in lat. 22° 13', long 88° 7'. The Cousing in Ramgurh, takes a south-easterly course, in some measure parallel to that of the Dammoodah, and falls into the Hoogly, near Basutea, in lat. 22°, long 88° 4'. The Soobunreeks rises in Chota Nagpoor, and taking a course south-east, falls mito the Bay of Bengal a few miles below the town of Peeply, and in lat. 21° 35', long 87° 23'. The Byeturnee, ut der the names of the Sunk and Coel rivers, rises in the same district, and passing through the native states on the south-west 'ro itier, enters the district of Cuttack, and flows south-east to Point Palmyras, where, under the name of the Dumrah, it falls into the Bay of Bengal, m lat. 20° 50', long. 87° 3'.

The Braminy uses in the district of Palamow, and taking a direction south-east, and, like the Byoturnee, flowing for the greater part of its course idrough the native states on the south-west frontier, it subsequently enters the district of Cuttack, and falls into the Bay of Beugal at Point Palmyras. The Mahanuddy enters the presidency from the Cuttack Mehal states, in lat. 20° 24', long 85° 38', and holds an easterly course to the town of Cuttack, where it parts into several branches, the-principal of which falls into the Bay of Bengal near False Point, in lat. 20° 20', long. 86° 50'.

The inland navigation, at all times considerable, is vastly

BENĢAL.

Rennell, Mem. of Map of Hindoostan, 349.

¹ Id. 885.

⁹ Prinsep, Steam Navigation in British India, 48,

increased during the periodical rains, when "all the lower parts of Bengal⁹ contiguous to the Ganges and Brahmapootra are overflowed, and form an inundation of more than a hundred miles in width, nothing appearing but villages and trees, except very rarely the top of an elevated spot, the artificial mound of some deserted village, appearing like an island." **A** . vast increase of the facilities for navigation at the same season takes place throughout the streams traversing any parts of the lèvel alluvial tracts of the presidency. Rennell computed the number of persons' employed in this inland navigation, when he wrote, about seventy years ago, at 30,000; and it is no improbable conjective that, in consequence of the increase of traffic resulting from the greater security of property conveved by water, and the ore extensive use of that mode of conveyance for military and other purposes, the number is now quadrupled. Jhils or extensive shallow lakes, are very numerous, but then binits are generally ill-defined; in the dry season their extent is greatly diminished, and several are totally dried up. The most extensive and remarkable are the Monda jud, the Dulabari juli, and the Chullum jud, in the British district of Rajesnahi; the Aka jul, in the district Jessore; and the Great jhil, 16. the district Backergunge. " The boats² used in this extensive commerce are of various forms and construction, influenced by local circumstances. The patella, or baggage-boat of Hindoustan, is of saul-wood, clinkerbuilt, and flat-bottomed, with rather slanting outsides, and not so manageable as a punt or London barge. Its great breadth gives it a very light draught of water, and menders it fittest for the cotton and other up-country products, which require little better than a dry and secure raft to float them down the stream. The colak, or common baggage-boat of the Hoogly and central Bengal, has a sharp bow and smooth rounded side : this boat is the best for tracking and sailing before the wind, and is tolerably manageable with the oar in smooth water." The Dacca pulwar is more weatherly, although, like the rest, without keel, and the fastest and most handy boat in use for general traffic. The salt-boats of Tumlook are another distinct class. The light boats which carry betel-leaf, the wood-boats of the Sunderbuns, of various forms and dimensions, from the burthen of one hundred to that of six thousand maunds; the Calcutts 360

bhur, or cargo-boat of the port; the Chittagong boats; the light Mug boats, with floors of a single hollowed piece of timber, and raised sides, neatly attached by sewing, with strips of bamboo over the seams; and an almost endless variety of others might be enumerated, besides the small dinghee and the panswee, the common canoe, and the ketch-rigged pinnace, the budgerow, and the bauleah; the three last employed by Europeans for their personal conveyance ... native traveller, according to his degree and substance, engages a dinghee or a panswee, a pulwar or an oolak; the man of wealth puts his baggage and attendants in these, and provides a budgerow or a punnace for his personal accommodation. Officers of high standing in the civil or military service, travelling with a large retinue of servants and a quantity of baggage, seldom have less than five or six boats (one of them a cooking-boat, another fitted with an oven for baking bread), and sometimes as many as fifteen when they carry their how a and equipages, and the materials of housekeeping for their comfortable establishment on arrival."

No part of the great culminating ridge of the Ilimalaya is situate within the limits of the presidency, though in the extreme north-eastern corner of Assam, a spur from it, closing in the northern branch of the Brahmapootra for a short distance,⁸ about lat. 23° 10', long. 96', forms the northern * As. Res. zvii. boundary of the British territory. The greatest elevation pro- Survey of Assam. bably within the presidency is 1:uphs Boom, separated from the spur just mentioned by the valley of the Brahmapootra, to the south of which it rises. Its summit, in lat. 27° 38', long. 96° 40', is 14,540 feet above the level of the sea, and covered with perennial snow. Westward of the spur, the northern boundary of the presidency is formed by an expansion of the Himalaya Mountains, lower than the eliminating range, and forming part of that great physical feature of Northern India called by Europeans the Sub-Himalaya. Farther to the west, the British fronteer recedes from the base of the range, and proceeding from east to west, passes through the Terai, a marshy wild of luxuriant4 productiveness, but pestilential cli- 4 Prinsep, Hist. mate, and separated from the Sub-Himalaya. by a long narrow of Polit, and Milit. Transacts, forest, chiefly of the sal, or Shorea robusts. Divided from the in India, 1. 61. Himalaya and its subordinate ranges by the valley of the

\$14-Wilcox,

Ganges, is the extensive mountain-tract which, connected with the Vindhya on the west, extends over about a third of the area of the presidency, comprising the British districts Bhagulpoor, Monghyr, Beerbhoom, Pachete, Ramghur, Singhboom, Palamow, and the northern part of Orissa. Those mountains also extend into the southern part of Behar, the northern part of which district, towards the right bank of the Ganges, is a plain, except where varied in one instance by an isolated⁵ group of huls. There is also an extensive mountain-tract in the eastern part of the presidency, forming the south-eastern barries of the valley of the Brahmapootra' in the upper part of its course. This tract, which has been explored with much care, on account of its valuable deposits of coal, iron, and limestone, is connected with the ranges called the Tipperah and the Chittagong hills, which, extending thence in a southerly direction through Arracan, under the name of the Youmadoung Mountains, for a the western barrier of the valley of the Irawaddy. Some withe summits of the mountainous tract in the east of the presidency are stated to have an elevation of 5,000 feet.⁶ The geological formation there appears to be granite overlaid with carboniferous sandstone, abounding with coal and iron-ore,7 interaized with intestine of excellent quality. In the great mountain-tract in the west of the presidency (where in some localities it attains an elevation of about 3,000 feet above the sea), grauite is also found to be overlaid with carboniferous sandstone, containing iron and coal in great abundance, the localities of this last mineral being found at wide intervals through a track probably of no less extent than the whole of England, extending from the vicinity of Rajmahal on the north-east, about lat. 25° 6' long 87° 45', to the banks of the river Son on the north-west, about lat 24° 30', long. 83° 20', and southward as far as Talcher, in Orissa,8 lat 21°, long. 85° 10'; and throughout the tract the distribution of iron appears to be equally extensive. Gold⁹ is obtained in the form of dust at Sumbulpore, in Orissa, which locality moreover contains diamonds. Gold is also met with in considerable quantity in the sand of streams in Assam ; but altogether the presidency does not appear to be very rich in the precious metals. Rennell, describing the alluvial nature of the soil of the delta, observes,¹ "There is no appearance of virgin earth between the Tiperah

⁶ Buchanan, Surv. of Eastern India, i. 100.

Journ. As. Soc.
 Rengal 1840, p.
 812—Flaher,
 Memoir of Sylhut;
 and 1834, p. 25—
 Watson, on
 Chirra Punji.
 id. 1834, p. 296
 —Cracroft, Geol.
 Specimens in
 Cosaia Hills.

8 As. Res zvilL pp. 162, 170-Jones, on Coalmines of Burdwan. Journ. As Soc. Bengal, 1889, p. 144-Kittoe, on Coal and Ironmines of Talcheer 9 Jourb, As Soc. Bengal, 1839, p. 1057-Ousley, on Gold-dust and Diamonds at Heers Khoond. 1 Mem. of Map of Hindoostan, 348.

hills on the east and the province of Burdwan on the west, nor on the north till we arrive at Dacca and Bauleah. In all the sections of the numerous creeks and rivers in the delta nothing appears but sand and black mould, in regular strata, till we arrive at the elay that forms the lower part of their beds. There is not any substance so coarse at gravel, either in the delta, or nearer the sea than 400 miles. where a rocky point, a part of the base of the neighbouring hills, projects into the river." The enormous depth of alluvisi deposit at Calcutta was ascertained in the unsuccessful² at empt to form, by ² Journ. As. Soc. boring, an Artesian well, between the years 1835 and 1840, 666,687-Report when the borer, after penetrating through alternating strata of of Boring Opera-tion in Port Wilpeat, sand, and clay, reached a depth of from 400 to 481 feet, ham. when "fine sand, like that of the seashore, intermixed largely with shingle, composed of fragments of primary rocks, quartz, felspar, mica, slate, limestone, prevailed; and in this stratum the bore has been termulated."

The climate is characterized by great Lumidity, in consequence of the maisture ewept over it from the ocean and the Bay of Bengal, and precipitated in the form of the periodical rains. These prevail in summer and autumny and in some seasons are very heavy, the annual rain-fall at Calcutta? ranging from fifty " Journ. As. Soc. to eighty-five incluss. In the office of the surveyor-general at Calcutta, a register of meteorological facts is carefully kept, and the following is an abstract of the mean annual summaries for the ten years commoneing 1841 and ending 1850.4-

A	Annual Mean Temperature-Fahrenheit.							
Years.	At Sunrise.	At 2 40 PM	At Sunset.					
1841 1842 1843 1844	Degreen. * 727 733 733	Degrees, 890 - 88.0 87.6 -	Degrees. 824 82.1 825					
1845 1846 1847 1848	727 737 743 732 ***	87 6 86.9 86 3 86 1	823 823 819 811					
1849 1850	741 736 731	87 4 86 7 86 1	* 82 5 **** **** **** **** **** ****					
Mean	734	87 2	82 0					

Bengal, 1840, pp.

Bengal, 1856, p. 286-Everest, on Rain and Drought.

4 Journ. As. Soc. Bengal, 1851, p.

⁵ Horsburgh, East-India Directory, 1. 846. The stormy weather of the south-west monsoon,⁶ a strong aerial current, sets in early in June, and continues with little intermission until the middle of September, bringing with it the periodical rains of that time of the year. The north-east monsoon follows, setting in either in October or early in November; and in the course of December is followed by more settled weather, which continues through January, and brings the cold marking that season. During February, March, and April, the prevailing wind is from the south. In May the air is for the most part still, there being little steady wind, though at the commencement there are occasionally violent unsteady gusts.

⁶ Buchanan, Surv. of Eastern India, il. 1454 111, 184, 572.

⁷ ii. 146; iii. 574.
⁸ Picquot, quoted by Ritter, Erdkunde, vi. s. i. 207.

⁹ Buchanan, ut supra, iil. 576 ¹ As. Res. viil. 61 492.

The zoology of Bengal is extensivo, varied, and interesting; wild elephants^e are numerous in the forest zone along the southern base of the Sub-Himalaya, and in the extensive uncultivated wilds of Assam and Chittagong. The rhinoceros frequents the same locality and both are found in small numbers in the British district of Bhaugulpore, on the right or south-west side of the Ganges.7 The rhinoceros is also found in the southern⁸ part of Bengal, toward the Sunder-Bears are numerous and very dangerous; both the bunds. black bear (Ursus indicus) and the species analogous to the ursine sloth of tropical America. The tiger infests the dense jungle, and checks the increase of herbivorous quadrupeds, as those mark by their surprising abundance the extraordinary luxuriance of the vegetation. The leep and and lynx are also of common occurrence; as is the wild buffalo⁹ in close marshy The gayal,¹ a huge bovine quadruped, is met with in coverts. the range of mountains that form the eastern boundary of the . provinces of Arracan, Chittagong, Tipperah, and Sylhet. The stag, elk, antelope, and deer of various kinds, are abundant; as are also wild swine. Monkeys and lemurs, and some other quadrumanous creatures, harbour in most of the woods; and the former, favoured by popular superstition, infest many of the habitations and some of the towns. The canine genera are numerous, and comprise the hyena, wolf, jackal, fox, and wild dog of two varieties.

The Sunderbunds produce great quantities of wood, but seldom of very large growth or first-rate quality; but the sal (Shores robusts) and some other trees attain great size, and

-

afford excellent timber in the belt of the forest which extends along the base of the Sub-Himalaya. The extensive teakforests of Tenasserim are of great importance, and an abundance of fine timber is also produced in the western highlands and in Orissa; but in most places the distance from navigable streams diminishes its value.

The principal alimentary crop throughout the presidency is rice, though wheat and other cereilia are grown largely in the more elevated and northern parts In the fertile and irrigated tracts, two crops of nce are usually produced from the same ground in one year The other grains mest commonly cultivated are bajra + (Holcus spicatus) and jowar (Holcus sorghum). Oil-seeds are largely cultivated, the consumption of oil among the native . being very great The principal crops of this kind are mustard, til or + sain, and rightus or castoroil plant. Ginger, turmeris, capaionen, and chilles, are largely grown for condiments. The escuient vegetables comprise most of those usual in Europe. Of fruits the principal are the mango, Jak (Artocarpus Lategrifolia), orange, lime, shaddock, citron, cocoanut, tamarind. plaurain, betelnut. guava, and mulberry, which is cultivated more for the sake of its leaves, used in feeding silkworms, than on acrount of us fruit.

The principal commercial crops are cotton, indigo, coffee, safflower, hemp, flax, tobacco, so ;ar, rice, and the opium-Poppy In Assam the genuine tea-plant abounds,2 and some * Royle, Botany of its produce of hun quality has found a ready market in of Himalaya, 338; London, but the dense population, indefiningable raduetry, and Resources of long experience which the Chinese tea-districts possess, must for a long' time many. Them a supervority in supplying this important article, unless political events should arrest their prosperity. The manufacturing industry of the presidency has everywhere waned before the influence of British competition. The extensive manufactures of muslins⁸ of Dacca, formerly so ³ As. Res. avil. much prized, have nearly ceased, and that of the cotton- goods 533-Walters, Consus of the City of Balasore has had a similar fate. The principal manufac- of Decca. tures in the presidency are now conducted in Calcutta and its

* Bajra resembles the balrush, the head being covered with a small, round, and sweet grain. Jowar grows on a reedy stem, eight or ten feet high, and bears irregular clusters of grain, double the size of the mustardseed.

also Productive India, 981, 296.

vicinity, and consist of coarse cottons, sailcloth, rope-making, ironwork, sugar-refining, tanning, and distillation of rum. The Cossipore iron-foundry, on the left bank of the river Hoogly, three miles north of Calcutta, when in full work, annually turns out 200⁴ pieces of ordnance.

* Bengal and. Agra Guide, 1941, vol. 1. part iii. 36.

Nearly all the export and import trade of the presidency is conducted through the port of Calcutta. The principal articles of export are cotton, indigo, sugar, rum, rice, saltpetre, lac, silk, opium, and limited quantities of coffee and tobacco; those of import are British cotton goods, salt, iron, copper, and hardware. The value of the foreign export trade in 1834-35 'amounted to 2,645,3551, and in 1850-51 to 7,304,6851. The values of the foreign 'import trade at the same periods was 4,158,5981, and 10,273,8571. Six principal sources supply the government revenue, amounting to ten millions sterling per annum. These are the land, ep. um, salt, stamps, excise, and customs.

A list of the government colleges and schools, and an account of the number and religion of the pupils receiving instruction therein at the date of the latest returns, are contained in the following statement —

Ynstitutions.	Christiana	Mahomedans.	Hindoos.	Other Persuasions.	, Total.
Hindu College			488		488
, Pautshala		4	215		215
, B. School		ľ	453		453
Sanscrit College			299		299
Calcutta Mudrissa		280		1 .:	280
Hoogly College.	7	5	395		407
B School		1	165	1	166
, Mudrissa	1	151	30	1	182
, Makhtub		1 22	11		83
Sectapore Mudrissa		40	1		40
Dacca College	32	26	328		886
Kishnagur Čollege	1	4	195	i	200
Chittagong School	18	9	98		125
Commillah "	4	10	69		83
Carried forward	63	548	2,746		3,357

BENGAL.

Institutions.	Christians.	Mahomedans.	Hindoos.	Other Persuasions.	Total.
Brought forward	63	549	2,746		3,357
Syllet School	3	19,	110		132
Reviewh	2		80	•	82
Midnapore "	-	4	113		117
Cuttack "	19	13	89	1	122
Patna "					61
Bhaugulpore		15	1 70	30	115
Moozufferpore "	1	22	1 24		57
Gyah ,	1	19	83		103
Jessore "	1	5	80	,.	86
Burdwan "	*	2	64	1	66
Bancoorah "	۰.		70		70
Baraset "		1	146		147
Howrah "	2	3	139		144
Ooterparah "			208	•	208
Beerbhoom "	•				87
Barrackpore . "	•	1	88	•	89
Russapuglah		37	14		51
Assam (seventy-two schools)				20	4,025
Arracan (two schools) .	8	- 75	1	72	150
Tenasserim (two schools)	9	23	1	74	107
8. W. Frontier (two ach.uls),		9	18	12	39
Vernacular Schools	•				1,904
- Grand total .	104	794	4,153	189	.1,319

The presidency contain the indermentioned British districts, having the areas and population stated below :

Jessore Miles Jessore 3,512 Twenty-four Pergunnahs 1,186 Burdwan 2,224 Hoogly 2,089 Nuddea 2,942 Bancoorah 1,424 Baraset 1,424 Carried forward 14,853			1
Twenty-four Pergunnahs 1,186 283,000 Burdwan 2,224 1,854,152 Hoogly 2,089 1,520,840 Nuddea 2,942 298,736 Bancoorah 1,424 522,000 Baraset 1,424 522,000 Carried forward 14,853 5,345,472	Districts.	Square Miles.	Population
Hoogly 2,089 1,520,840 Nuddea 2,942 298,736 Bancoorah 1,4764 480,000 Baraset 1,424 522,000 Carried forward 14,853 5,345,472	Twenty-four Pergunnaha	1,186	381,744 288,000 1 854 152
Baraset 1,424 522,000 Carried forward 14,853 5,345,472	Hoogly Nuddea	2,089 2,942	1,520,840 298,736
	Baraset	1,424	522,000
	Carried forward	14,853	5,345,472 867

vicinity, and consist of coarse cottons, sailcloth, rope-making, ironwork, sugar-refining, tanning, and distillation of rum. The Cossipore iron-foundry, on the left bank of the river Hoogly, three miles north of Calcutta, when in full work, annually turns out 200⁴ pieces of ordnance.

⁴ Bengal and. Agra Guide, 1841, vol. 1. part ili. 36.

Nearly all the export and import trade of the presidency is conducted through the port of Calcutta. The principal articles of export are cotton, indigo, sugar, rum, rice, saltpetre, lac, silk, opum, and limited quantities of coffee and tobacco; those of import are British cotton goods, salt, iron, copper, and hardware. The value of the foreign export trade in 1834-35 amounted to 2,645,3551, and in 1850-51 to 7,304,6851. The value of the, foreign import trade at the same periods was 4,158,5981 and 10,273,8571. Six principal sources supply the government revenue, amounting to ten millions sterling per annum. These are the land, soprum, salt, stamps, excise, and customs.

A list of the government colleges and schools, and an account of the number and religion of the pupils receiving instruction therein at the date of the latest returns, are contained in the following statement —

a'. Instituțions.	Christiana	Mahomedana.	Hindooe.	Other Persuasions.	Total.
Hindu College Pautshala B. School		 \$-***	488 215 453	 	488 215 453
Sanscrit College	 7	280 5	299 395	···· ···	299 280 407
, B. School Mudrissa Seetapore Mudrissa A	1	151 122 40	165 30 11	···· · ····	166 182 33 40
Dacca College Kishnagur College Chittagong School	32	26 4 9	828 195 98	•	386 200 125
Commillah "" Carried forward	4 63	10 548	69 2,746		83 3,357

BENGAL.

Institutions.	Christians.	Mahomedans.	Hındoos.	Other Persuasions.	Total.
Brought forward	63	519	2,746		3,357
Sylhet School	3	19	110		132
Bauleah	2		80		82
Midnapore "		4	113		117
Cuttack "	19	13	89	1	122
Patna "					61
Bhaugulpore "		15	1 70	30	115
Moozufferpore "	1	22			57
Gyah ,	1	19			103
Jessore "	1	5	80	1	86
Burdwan " .	*	2	64		66
Bancoorah "	*	•••	70		70
Baraset "		1	146	••	147
Howrah "	2	3	139		144
Ooterparah " · .		••	208		208
Beerbhoom . "				•••	87
Barrackpore "	•	1	88	••	89
Russapuglah		37	14	•	51
Assam (seventy-two schools) Arracan (two schools)		~*		70	4,025
Tenasserim (two schools;	3 9	75	1	72 74	150 107
8. W. Frontier (two schools,	9	23 9	18	12	39
Vernacular Schools		5	13	14	1,904
					1,001
- Grand total	:04	79/	1,153	189	1,319

The presidency contain the undermentioned British districts, having the areas and population stated below :-

Twenty-four Pergunnahs 1,186 288,000 Burdwan 2,224 1,854,152 Hoogly 2,089 1,520,840 Nuddea 2,942 298,736 Bancoorah 1,4764 480,000 Baraset 2,224 1,4764		.	
Twenty-four Pergunnahs 1,186 288,000 Burdwan 2,224 1,854,152 Hoogly 2,089 1,520,840 Nuddea 2,942 298,736 Baneoorah 1,4764 480,000 Baraset 2,22,000 1,424	Districta,	Square	Population
Bancoorah 1,4761 480,000 Baraset	Twenty-four Pergunnahs Burdwan	1,186 2,224 . 2,089	381,744 288,000 1,854,152 1,520,840 298,736
	Bancoorah Baraset	., 1,4764- ., 1,424	

•

BENGAL.

Districts.	Area. Square Miles.	Population.
Brought forward	14,853	5,345,472
Bhaugulpore	5,806	2,000,000
Dinsipore	3,820	1,200,000
Monghyr	2,558	800,000
Poorneah	5,878	1,600,000
Tirhoot	7,402	2,400,000
Maldah	1,000	431,000
Cuttack	8,061)	} -
Pooree	1,768	1,000,000
Balasore	1,876	556,895
Midnapore and Hidgellee	5,029	666,328
Koordah4	930	571,160
Moorshedabad	1.856	1,045,000
Bagoorah	2.160	900,000
Rungpore	4,130	2,559,000
Rajshaye	2,084	671,000
Pubna	2 606	600,000
Beerbhoom	4.730	1,040,876
	1,960	600,000
Dacca	2,052	855,000
Mymensing	4.712	1,457,000
Mymensing	-8.421	880,000
Bakergunge, including Deccan Sha- bazpore	3,794	733,800
Shahabad	3,721	1.600,000
Pataa	1,828	1,200,000
Behar	5 694	2,500,000
Satun, with Chumparan	2,560	1,700,000
Chittagong	2,560	1,000,000
	í (806,950
Tipperah and Bulloah	4,850	. 600,000
The Sunderhunds, from Saugor)	1	••
Island or the west to the Ram- nabad Charnel on the east	6,500	Unknown.
Cossya Hills	729	10,935
Cachar.	4,000	60,000
	2,788	800,000
Anone { Nowgong	4,160	70,000
(Durrung	2,000	80,000
TT (Joorhat (Seebpoor)	2,965	200,000
	2,950	30,000
Assam (Sudya, including Mutruck.	6,942	30,000
Carried forward	146,786	87,629,916
		363

BENGAL.

Districts.	Area. Square Miles.	Population.
Brought forward Goalpara	146,736 3,506	37,629,916 400,000
Arracan	15,104 29,168	321,522 115,431
Sumbulpore	4,603	800,000 372,216
Lohurdugga Chota Nagpore	5 3C) 3 468	48 2,900
Singhboom	2 944 . 4,792)	200,000
Maunbhoom { Pachete	860	772,340
······································	225,103	41,094,325

Bengali, Hindostance or Oordoo, Ooriya' assamese, and the Burmese, are the languages spoken. The following are the principal towns, with their population, as far as i, can be determined with any probable approximation to accuracy ----

. 65		15	*	Populs don	
Calcutta ⁵	· .		·	413,185	
Moorshedadad ⁶		• • •	••	146,963	
Dacca ⁷		••		60,517	
Burdwan [*]	••	••	· • • •	, 50 000	

⁵ Survey of Calcutta, 1850 6 Journ As. Soc. Heng 1833, p .569. 7 Taylor, Topography and Statistics of Ducca, 222.

The other towns of note are Patna, Sugness Chuppra, -Bayley, Statis-Hoogly, Midnapore, Hayah, Cultack, Balasore, Pooree, Rayma- Burdwan. hal, Bancoorah, Berhampore They are described under their ; respective names in the alphabetical arrangement. ٠Č

Of the early history of Bengal little is known, and not only 18 fact mixed with fable, but, as is the case - ith the early history of every part of India, the fabulors partion is by far. the larger. In passing to the period w'en India began to attract the attention of Mahomedan, invaders, we come to firmer ground. At the death of Shahab-od-Deen, which took place in 1206, Bengal, if not entirely subdued, was in the process of absorption into the dominions of that conqueror. The commander, however, by whom it was reduced, took the not unusual course of disclaiming the authority under which he had served. He was, however, compelled to succumb, and

8 As Res. xil 558

1

ł

BENGAL.

deprived of the province of Behar, but was allowed to retain that of Bengal in feudal subordination. Making, however, an attempt to recover what he had lost, he perished in battle in 1225. A subsequent governor, named Togral, commenced resistance by refusing to share with the throne of Delhi booty which he had acquired in a successful expedition, and pursued his contumacious course by assuming in 1279 the title of king. Having defeated two armies sent against him in succession, he was compelled to fly before a third, led by the emperor in person, and being overtaken, paid the price of his ambitious daring with his life. A son of the emperor appears to have succeeded to the government, and to have held it for a very long series of years. In 1340, during the reign of Mohammed Toghluk, the province again revolted from the empire, and thenceforward almost every ruler claimed independence, but rarely enjoyed it for any lengthened period, the kings of Delhi from time to some as oring their supremacy by the despatch of an army to merrun the country; the only measure by which they could enforce recognition of their superiority. In 1356, Ferose the Third of Delhi received an calbassy from Bengal, an act which would seem an acknowled ment of the independence of its meansh War was renewed, however, with his successor, and the Delhi someogn marched an army to the extreme south-costern point of argal. Amicable relations, or at least , is from apparently anneable, after a time were again established, by the server of the treaty concluded with the predecessor of the then seigning monarch of Bengal. In 1528 we find the king of Bengal engaged in hostilities with Baber . Shortly after Bengal was conquered, and its king expelled by the baa and adventurous Shir Khan, who assumed the title of king, and being opposed by Humayon, son of Baber, compelled that sovereign to reture; a movement which was attended by the loss of the greater part of that prince's army. 1. 1. • 4

The subsequent fortune of Shir Khan, or Shir Shah, brought Bengal again under the rule of the throne of Delhi. Under the emperor Mohammed Shah Sur Adul, who usurped the throne in 1553, the governor of Bengal, Mohammed Sur, like former governors, revolted. He was successfully opposed by Hemu, the able minister to whom Aduli had intrusted his

affairs, and perished in the conflict which terminated his rule. Another pretender, however, appeared, and in contest with him the emperor Aduli lost his life. A few years later the good fortune of Akbar reunited the province to the empire A mutiny, caused by the introduction of financial reforms, followed, and was not suppressed without difficulty. An insurrection of the Affghan settlers, who were very numerous, and were naturally attached to the Affghan chiefs who had in succession held sway in Bengal, succeeded the nutre, and it was not till after fifteen years of disturbances that the royal authority was finally established. In 1624, Shah schue fiving from his father Jehangur, against whom he had a gelied approxessed himself temporarily of Bengal, but was spec used driven out,

The eighteenth century was marked in India by the breaking up of the empire of Delhi; the progress of the Mahrattas, who had risen into notice in the preceding century; the wars between the French and English, and the find thimph of the latter. Among the factories established by the English East-India Company for carrying on their trade, we some at Hooghly, and another at Cosmubazar. That of Houghly in the year 1700 was transferred to Calcutta, then a new British settlement, and destined shortly to become the capital of British India. In 1756, the nabob of Bengal having takin possession of the factory at Cosmittate, proceeded to attack Calcutta, which surrendered after a brieffield. The Company's servants became prison is, and ways treated with barbarous cruelty. The details are too well known to require notice. Calcutta was retaken by Chve, and peace restored; but subsequent disputes led to a renewal of bostilities, which terminated in the battle of Plassy From this time the fortunes of the British rose in the ascendant, and in the year 1765 the conperor of Delhi conferred upon the East-India Company the provinces of Bengal, Behar, and Orissan. Thus did this part of India become British, and in this manner originated that mighty dominion which in less than ninety years has been matured into the British empire in the East.

BENGSOLLEE — A town in the native state of Bhotan, K.I.C. M. Doc. distant N.W. from Gaalpara 36 miles. Lat. 26° 36', long. 90° 23'.

BENKAR, or TASS-GONG .-- A town in 'the native state E.I.C. Ms. Doc.

2 в 2

BEN-BER.

of Bhotan, distant N.E. from Goalpara 95 miles. Lat. 27° 19', long 91° 29'.

R.I C. Ms. Doc.

BENKYPOOR.—A town in the native state of Mysore, distant N.W from Seringapatam 120 miles. Lat. 13° 50', long. 75° 46'.

E I.C. Ms. Doc.

BUNNOUR A town in the native state of Hyderabad, or possessions of the Nazam, distant E. from Bejapoor 60 miles. Lat. 16 :: long. 76° 41'

BENTI CK ISLAND.—One of the group forming the Mergui archipeligo. It is about twenty miles in length from north to south, and six in breadth; its centre is in lat. II° 45', long. 98~ 9'

BEUUR, - of FRAUE.

Garden, Tables of Routes, 5. BERAH, or BUXAL, in the British district Budaon, lieutenant-governorship of the North-West Provinces, a village on the route from the city of Agra to Barelly, and 39 miles S.W. of the latter. The road in this part of the route is good, the country partially cultivated, but in some places overspread with jurgle. Lat. 25° 5', long 75° 5'.

Id 49

BERAHERAPOOR, in the British distict of Mynpoorie, lieutenant-gove norskir of the North-West Provinces, a village on the route from the cantonment of Allygurh to that of Mynpoorie, and 33 miles N.W. of the latter "The road in this part of the route is good, the country low, level, and partially cultivated. Lat. 27° 25', Mag 78° 42'.

BERAI GUNGA,¹ is the native state of Gurhwal, a feeder of the Jumna, rises on south-we tern foot of the great snowy peak of Banderpuch, in lat. 30° 57, long. 78° 35′, and at the elevation of 12,489 feet above the sea. It holds a circuitous course first in a southerly direction, for about four miles, and then westerly for nine more, and unites with the Jumna on its left side, in lat. 30° 55′, long. 78° 27′.

BERANAH, in the Bares Docab division of the Punjab, a town situated on the route from Lahore to Loodhianah, 22 miles S.E. of the town of Lahore. Lat. 31° 29', long. 74° 30'. BERAR.—See NAGRORE

BERAR.—A valley? of Hyderabad, or the dominions of the N12am, bounded on the north by the Sautpoors range of mountains, dividing it from a detached portion of Scindua's territory and the Nerbudda provinces; on the south by the Maiker

Surv. ² As. Res. xiv.

⁴ R I.C. Ms. Doc. E I.C. Trigon.

\$27*—Hodgson and Herbert, Your in Himalaya.

E.I.C. Ms. Doc.

¹ Report of Commons' Committee on-Growth of Cotton in India, 1848, p. 87.

Bassim and Mahur districts of the Nizam's country; on the east by the territory of the rajah of Nagpore; and on the west by Candeish. It lies between lat 20°15' and 21° 40', long. 76° and 78° 2', with an area estimated at from * 8 500 to 9,000 The Poornah river, a branch of the Taptee, square miles. running from east to west, affords with its numerous ributary streamlets an ample supply of water to the value, the soil of which is peculiarly suitable to the cultivation of cotton Ellichpore is the chief town, but as a place of i ie, Oomrawuttee, the depôt for the raw cot on of the district, a the most flourishing town in this part of India. The valles of Berar is included in the territory recently assigned by the A cam to the British for 'the maintenance of the military force termed the "Nizam's Contingent" Under the new administration, the district lands will be subjected to a moderate assumet, and the trade at once relieved from the oppressive syst on of transitduties in force throughout the remainder of Hyde bad. If to these encouragements be added facility of tran-port to the western coast,-and this boon also is about to be conceded by the construction of a railway from the cotton districts to the port of Bombay,--- no further interference by the government in the agriculture or trade of the country can be needed, and sanguing expectations . in be entertained that the produce of the great cotton-field of India will at length be enabled to compete with America for the supply of cotton to the British market.

BERARU, in the British district of Bareilly, lieutonant- Garden, Tubles governorship of the North-West Provinces, a village on the route from Bareilly to Petoragurh, and 49 males NE. of the former. Supplies may be had from the neighbouring country, and water is abundant, though unwholesome in the hot season . The road to the south-west is rather good, and lies through a level, fertile, cultivated country; to the northeast it is bad, and the country overrun with grassy jungle. Lat. 28° 50'; long. 79° 57'.

BEREE, in the British district of Bolituk, lieutenant- 1 E.I C. N. Doc. governorship of the North-West Provinces, a town having a Garden, Tables of Routes, 196. population² of 9,397, on the route from Hansi to Goorgaon, ² Statistics of and 50 miles S E. of the former. It was comprehended in the N.W. Prov. 38. grant made by the Mahrattas to the adventurer George 473

of Routes, 67.

	BER.
Prancklin, Mem of Thomas, 22, 26.	Thomas, whose occupation of it was resisted by a strong gar- rison, principally of Ralpoots and Jats. It was, however, after an obstinate resistance, stormed, and the defenders put to the sword, except a few who escaped into the neighbouring jungles.
4 Id. 92.	Thomas ⁴ since that the petty district of Beree, before it was desolated by the Mahrattan, had twenty-four villages and a revenue of $3,000l$, at the time of its acquisition by him, sixteen villages, and a revenue of $1,000l$. Water and supplies may be obtained and there is good continuing ground. The road in this part of the onte is good. Salt 25° 40', long. 76° 40'.
E I.C. Ms. Doc.	BER INVIN, ¹ in the Birt sh distinct of Hummerpore, lieutenni -generiorship of the North-West Provinces, a small
⁹ Garden, Tables of Routes, 112.	town on the route? Thun Calpse to Jhansee, 46 miles S.W. of the forme It has water and supplies in abundance. Lat. 25°,53', long 10° 13'.
E.I C. Ms. Doc.	"BERGAW 111,1 in the territory of Gwahor, a village on the
³ Garden, Tables of Routes, 157.	route from Etawa to the fort of Gwahor, 23 miles ² S.W. of former, 60 N E of the layer. It is situate on the small river Coharcy, on the right back of which is room for encampment, though rather rough. Let 26° 39', long. 78' 44'. BEItHAY PORE - See BURHAMPORE.
E.I.C. Ms Doc.	BERHAMPOOR - A tong in the nature state of Nepal, distant S.E. from Khating do , 60 miles Lat 26° 54', long. 55° 44'
¹ E I.C. Ms. Doc.	BERHAMPORE, in the British district of Ganjam, presi- dency of Madrin, p fown with military cantonment; the latter
² Report on Medical Topp- graphy and Statis- tics of Northern Division of Ma- dras Army, 80.	situate ² on a rowky ledge of ground, in the midst of a cultivated plain of considerable extent to the south and east, but on the west and north bounded by hills at the distance of from five to ten noise. The western hills, which are of considerable height, are covered with juligle of bambols and brushwood, and have a bold continuous outside ' These to the north are less ele- vated, and have an undiffating online. The plain is studded with numerous tanks; but there are no perennial streams, though several nullishs, usually dry, become torrents during the rainy season, when they convey the water from the Western Hills to the Ganjam river. Water, however, is abundant throughout the year, being readily obtainable from wells of the
⁹ ld. 81.	depth of ten or twelve feet. The soil ³ of the cantonment is

BERIS.

dry and gravelly, and in many places granite rocks protrude from the surface.

The native town is adjacent to the sepoys' lines, but lies somewhat lower. It is reputed to have a population of 20,000. The streets are narrow, and, like those of the majority of Indian towns, dirty. The houses are mean a few constructed with bricks, but mostly of mud pnly. There are, however, wellsupplied bazaars, in which the nocessaries of life and some of its luxuries are met with in aboi dance. Silk and cotton cloths are manufactured here to some extent and sugarcandy in large quantities.

The south-western monscon sets in it the beginning of June, and continues until Septer, ber, y ' en it is succeeded by the north-east, which usually terminates its yist uon by the close of October. The weather from that one with the end of February is both pleasant and healthy, the sky coing clear and the air cool and bracing: the dews at night are heavy The thern ometer at this season ranges from 50° to 75% April and May are hot and unhealthy. the chermon ster then ranges from 75° to 90°, and fevers and rheumatism preval. Distance from Chicakol, N.E., 90 miles; Avzagapitan N.E., 150; Masuhpatam, N.E., 325; Madras, N.E., 525, Ganjam, S.E., 20; Cuitack S.E., 108; Calcutts; S.E., 345. Lat. 19° 20', long. 84" 50' -

BERIS,1 BERUCH,2 or BVIRAS, a rest tributary to the 1 E.I.C Ms. Doc. Banas, races in Mewar, in the Aravulli range a few miles west to Malwa, in v. of the town of Gogonda, m at. 21' 34', ing. 23° 42', and Beeruch, 37. flowing first north-east and subsequently ir. a south-easterly direction, during which it receives the waters of two small streams usuing from the tank at the city of Oodeypoor, it passes that city, and enters the artificial lake of Udaia on the west, and emerging from the south-east angle of its embankment, pursues a very sinuous course, but principally northeasterly, to the town of Chuttorgurh, receiving in this interval several small streams, the chief of which is the Western Gumbhir, falling into it on the right side. From Chittorgurh it takes a course rather more northerly, and finally falls into the Banas on the right side, in h.t. 25° 18', long 75° 6', having + flowed 120 miles. Jacquemont,³ who crossed it near the con- ³ Voyage, vi. 406.

⁹ Malcolm, Index

BER. fluence of the Gumbhir, mistakes it for the Banas. and

Blumenthal's map to the work is still more incorrect. Heber.

who also prossed it at the same place, erroneously designates it the Bunass "He states that in this place it "runs with a considerable," stream of very bright and beautiful water. On our left hand, were the ruins of a long, lofty, and handsome bridge, of eight Gothic arches, and one semicircular one in the centre,

with a ruined tower and gau vay at each end.

⁴ Journ. through India, ii, 57.

⁸ Garden, Tables of Routes, 299, E I.C. Ms. Doc.

the Gumbnir,⁵ the confluer se of which is close to the ford. - BERLO - A allage in the jaghire or feudal possession of Jujhur, heutenant-governorship of the North-West Provinces. Lat 28° 32', lon * 76° 5'

deep, with a sharp gravely bottom." He does not mention what we learn from Garden, that the ruined bridge which he describes was not over the stream which he crossed, but over

BERMA.—A ever rising in the states of Bundelcund, in lat. 25°, long. 79° 36', near the town of logassi, and flowing in a north-easterly direction for about eight, miles, principally through the Br tish districtor for Humeerpore, falls into the Betwa on the right and it fut 25° 53', long, 79° 59'

BERMYA, in the Britsh district of Darca, previdency of Bengal, a town 85 miles N. of thesenty of Darca. 12. 21° 13', long. 90° 30'.

BEROUNDA,1* or BURBOUNDA, in Bundelcund, a town or stronghold at a difficult ghat or pass, by which hes a route from Banda to Rewa, 35 miles S.E. of the former, 77° NW. of the latter. It is the principal place of a chieftainship, "possessed by a family⁸ of the Raibunsce caste, and totally unconnected with the chueftains of the province. How the family obtained the raj is not ascertainable, and the succession does not seem to have descended in a direct line." On obtaining supremacy in Bundlecund, in 1802, by the treaty⁴ of Bassein, the British government found the present family in possession; and in 1807 confirmed its claims by a sunnud,⁵ or written "The raj^{\$} is estimated to yield \$5,000 rupees per grant. annum. It comprises 275 square miles, and contains seventyfive villages, with a population of 24,000 souls," and maintains a force⁷ of forty horse and 200 foot, with one gun. Berounda is in lat. 25° 4', long. 80° 43'.

E.I.O. Ms. Doc.

I E L.C. Ms. Doc.

⁴ Garden, Routes, 80.

³ D'Crus, Pol. Relations, 40.

⁴ Treaties with Native Powers, i. 404, art. vi. ⁶ D'Crus, 251.

6 Id. 41.

7 E I C. Ms. Doc. Stat. of Native States. I Cfransacts, Roy. As Soc 1, 279-... Mem. on Bundelcund.

* Baraunda of Franklin.

376

The ford was

BER-BET.

BERUMBAH .-- One of the petty native mehals of Cuttack which became tributary to the British upon the conquest of that district in 1803. Berumbah Gurh, the principal place, is distant W. from Cuttack 38 miles. Lat. 20° 23', long. 85° 22'.

BESSERAH,1 or BISEORA, in the British district of 'BIC Ms Doc. Mirzapoor, lieutenant-governor-hip of the North-West Provinces, a small town on the route, or the right bank of the Ganges, from Allahabad canto .nent to that of Mirzapoor, 45 miles² S E, of the former, 16 W. of the latter. It has a ² Garden, Tables bazaar, and is well supplied with water. Lat 25° 15', long. of Routes, 38. 82° 20'.

BESSONA,1 or BUSSOAH, in the native state of Macherry, 1 B.I.C. Ms. Doc. a small town on the route from Lelhi to the Rayport town of Jeypore, 50 miles? N.E. of latter. It is situate sucongst some * Jacquemont, isolated rocky hills rising from a samir plain, and is surrounded Voyages, vi 848 by a strong mud rampart. Lat 27 9, lon, 76 40'.

BESTHAR, in the distinct of Ballswars. territory of Oude, I BIC Ms Doc. to miles N E. of the left bank of the Canges, 12 S.E. of Cawnpore, 40 S.W. of Lucknow Ba ter2 estimates its popu- "Topography of lation at 4,000, cf juhota 600 ar Mi skilmans Lat. 26° 25', Oudh, 117. long. 80° 30'.

BESULEE .- A rive of Givenor, roong in lat. 26° 9', long. 78° 21'. It flows in a circuitous bu, generally north-easterly direction for 63 miles, to lat. 26" 4, unge 79° 1', when it falls into the Sinderiver.

BETAUL .- A town in the maive state of Nepal, distant E.I.C. Ms. Doc. W. from Khatmandoo 107 mil - Lat. 27° 37', long. 83° 34'

BETAWUD, in the British district of Khandelsh, presi- B.LC. Ms. Doc. dency of Bombay, a towa on the left ounk of the over Panjur, 20 miles N.E. of Dhooha. Lat. 21° 8', long. 74° 52'.

BETHYAN -A town in the native state of Kashmir, or E.I.C. Ms. Doc. dominions of Gholab Singh, distant N.W. from Jamoo 33 miles Lat. 33° 4', long 74° 43',

BETIGANOW, 1 in the district of Ahladganj, in the terri- IE.I C. Ma. Doc. tory of Oude, a village on the left bank of the Ganges, 88 miles S.E. of Cawnpore, 90 S. of Lucknow. Butter² states it ^a Topography of Oudh, 118. to be the unhealthiest spot in Southern Oude. Lat. 25° 42', long. 81° 24'.

BETOURA, in the British district of Bareilly, lieutenant- Garden, Tables governorship of the North-West Provinces, a village on the of Routes, 85.

BET.

route from the town of Bareilly to Moradabad, and 13 miles N.W. of the former. The road in this part of the route as good; the country open, flat, and cultivated. Lat. 28° 28', long. 79° 22'.

BETTADAPOOR.--At. wn in the native state of Mysore, distant W of Seringapatam 41 miles. Lat 12°29', long. 76°9'.

"BETTIAH,¹ or BETIYA, in the British district of Sarun, presidency of Bengal, a town on the route from Goruckpoor to Mullye cantonment, 82 miles² E. of former, 67 W. of latter. It is the principal place of Champaran, or the north-east division³ of the district, and that portion is thence frequently denominated Bettiah. Supplies are abundant here ; and a mile and a half E. of the town is an encamping-ground, on a grassy plain. Tieffenthaler,4 + entioning its state about eighty years ago, describes it as a putous town, having a large fort of masonry, with a ditch and towers, and containing several tanks within its eircuit. Distant N.W. film Patna 95 miles. Lat, 26° 46', long. 84° 34'.

BETWA,¹ * or BETWANTI.²-A river rising in Malwa, in the raj or principality of 3. spal, one m ' and a half 3 S. of the large tank at the town v' Bhopal, and Lonla. 23° 14', long. 77° 22'. I rom its source * flor 1 u a outh-casterly direction, parallel to the road leading from Boopel to Hosingabad, for twenty miles, to Suttapoor, whence it takes a north-easterly course through the raj fa about thirty-five miles, and in lat. 23° 28', long 77' 48', near Bhilsa, crosses the northern frontier into the territory of Gwallor, through which it continues to flow nearly in the same direction for about 115 miles, to lat. 24° 53', long. 78° 17', where it arrives in the province of Bundelcund, which it does not leave for the rost of its circuitous course of 190 miles to its junction with the Jumna at Humeerpoor, in lat. 25° 57', long. 80° 17'; its total length of course being about 860 miles, generally in a north-easterly direction. It receives many small streams_right and left. Of these, the . Dhasan, the principal, falls into it on the right side, in lat. 25° 48', long. 79° 28'; the Jamni eighty miles higher up, on the same side; and still higher up, the Beena. The route from Neemuch to Saugor crosses it near Bhilsa by a good ford;⁴ fifty miles lower down, or more north-east, it is also * Betwah of Briggs's Index. In Sanskrit, Vetravanti.

•E.I.C. Ms. Doc.

1 E.I C. Ms. Doc.

² Garden, Tables of Routes, 188.

⁸ Bengal and Agra Guide, 1841, vol it. part i p. 253.

⁴ Beschreibung von Hindustan. 1. 304.

¹ B.I.C. Ms Doc. ² Transacts. Roy. As Soc 1 274-Franklin, Memoir on Bundelkhund ⁸ Malcolm, Index to Map of Malwa, 40.

⁴ Garden, Tables of Routes, 292, 1 Wilson, Sanscrit Dict. 806.

BEW-BEY.

crossed by the route from Goonah to Saugor, and it has there a "bed⁵ 220 yards wide; bottom rock and stone, banks sloping ⁵ Garden, Tables at the ghat (ford); stream thirty yards wide, and two deep;" of Routes, 186. again, ninety miles further down, and in lat 25° 23', long. 78° 46', by the route from Agra to Saugor, where it has a bed⁶ ⁶ Id 23. 600 yards wide, full of rocks and loose stones, and 110 miles farther down, by the circuitous course of the rver, and in lat. 25° 52', long. 79° 52', by the route from Banda to Calpee, where it has a "bed" 550 yards, and stream in the dry season 7 1d. 72. 180 yards wide; bottom sand and gravel." J.cquemont, who saw it in the beginning of spring or dry souson, states⁸ it "Voyages, 11. 442. to be then, at its junction with the Jumna, half a mile wide, and in some parts not fordable. He styles it an enormous river, being during the periodical rains fre a one to two miles wide, with a current of six, seven, or nine miles an hour. It is, As Soc. 1. 274however, not navigable⁹ in any part of its course. Baber Franklin, Mem erroneously states1 that it falls into the 'Janges. -

BEWAR,¹ in the British district of Hummerpore, lieute- 'ELC. Ms. Doc. nant-governorship of the North-We & Provinces, a town on the route from Banda to Calpee, 39 n. 382 N.W. of former. It 2 Garden, Tables has a bazaar, and is well supplied w th water Lat. 25° 46', long. 80°.

BEWUR, 1 in the British district Mynpooree, the principal 'BLC. Ms. Doc. place of the perguanah of the same name, is a small town half a mile from the right bank of the Kali Nadi (east), on the route from the cationment of Futichgarh to that of Mynpooree, and 15 miles? E. of the latter It has a bazaar, and "Garden, Tables water is plentiful. The road in this part of the route is good or Routes, 176. to the west, or towards Mynpooree ; bad to the east. The in Upper India, country is low, 8 low 1, and cultivated Lat. 27° 13', long. 79° 21'. 1.59.

BEYLA .--- A town in the native state of Cutch, under E.I.C. Ms Doc. the political superintendence of the presidency of Bombay, distant N.E from Bhooj 75 miles. Lat-23° 50', long. 70° 40'.

BEYLA,¹ in British district Sarun, presidency of Bengal, ¹EIC. Me Doc. a town on the route from Dinapoor to Khatmandoo, 106 miles² ² Garden, Tables N. of former, 91 S. of latter. Lat. 26° 52', long. 84° 52'.

BEYLUH,-See BELAH.

BEYPOOR, or BAIPOOR, 1 * in the British district of IBIC. Me. Doc. Malabar, presidency of Madras, a seaport, situate at the north India Directory,

* Vapura of Buchanan.

on Bundelkhund. ¹ Mem. \$13.

of Routes, 72.

of Routes, 153.

Horsburgh, Easti. 512,

² Buchanan. Narrative of Journey from Madras, through Mysore, Canara, and Malabar, Il. 471. S Journ Roy As. Soc 11. 332 Edve on the Seaports of Malabar.

4 Madras Journ. of Laterature and Science, xi. 239of Carboniferous Stratum at Bay-DOOF.

⁵ Madras Military Disp. 20 Oct. 1852.

E I.C. Ms. Doc.

R.1.C. Ms. Doc.

side of the estuary of the Sharapoya or river of Beypoor, which rises in the Western Ghats. **Vessels** drawing fourteen feet water may, when the tide is in, be floated² over the bar by means of casks : and within there is good depth of water. The situation of the town is very beautiful, but it has little trade, except in timber, the greater part of the teak, the growth of the forests on the ghate to the eastward, being floated³ down the river for exportation at this place. This circumstance induced some project or to prepare accommodations for building ships of was here, in t the small depth of water on the bar rendered he selection absurd for such a purpose. With ' similar views saw-mills were constructed here, but wind, which. was employed as the motive power, was found too precarious and feeble for the purpose. From the great abundance of wood for fuel, steam "night obviously he advantageously employed for this purpose; and competent judges are of opinion,4 that there are encouraging inducations of coal on the banks of Newbold, Account the river below high-water much. Iron-ore is found in the neighbourhood, and smelled at the iron-works established here. Purchases of the article have recently been made by the government for the service of the gun-carriage department, and favourable reports of its , unlity transmitted to the home authorities.⁵ Buchanan, at the time of his unit in 1800, estimated the number of houses at 120, which might contain about 600 inhabitanty Distance S.E from Campanore 56 miles, from Bon; y 970, from Calicut six. Lat. 11° 10', long. 75° 51'.

BEYPOOR A rver deriving its origin from the Neilgherry Mountains Tw. head of this tream 13 formed by the . drainage of the elevet of tabular mass of hills which occur to the north-west of the group at Neddiwuttur ;; and though it descends the face of de hills at no great distance from the fall of the Moyaar, the intervention of a sharp spur diverts its course into an exactly opposite direction, forcing it over the ridge called the Carcoor or Yellamullay Hills, to find its way to its embouchure on the stern coast at Beypoor, near Calicut.

BEYREAH, in the British district of Ghazeepoor, lieutenant-governorship of the North-West Provinces, a town on the left bank of the Ganges, 58 miles N.E. of Ghazeepoor. Lat. 25° 44', long. 84° 32'.

BEYRUDONI -A town in the native state of Hyderabad, Bl.C. Ms Doc. or territory of the Nizam, distant S.W. from Hyderabad 120 miles. Lat. 16° 16', long 77° 10'.

BEYT, or BET, 1 in Guil rat, or terr tory of the Guico war, 'EIC. Ms. Doc. an island at the entrance² of a bay, an inlet of the Gulf of ² Horsburgh, Cutch, and indenting the north-east cast of the district of tory, 1. 481, Okamundul, in the peninsula of Kat'ywar The castle. or fort, formerly called Kullorkot, 18 A the wer's sides of the " Tod, Travels in island, and is compact and imposing having lofty making western India, towers mounted with iron ordnance, and with its narrowest and most efficient face towards the water. It fo 'nerly belonged to a Rajpoot pirate, but now belong, it the Tuicoward The whole island singularly abounds with tems as and shrines in honour of Crishna; and the population, pridcipally consisting of Brahmins, is mainly supported by the sesors of pilgrims. The place is also called Sankhodwara, or " the Deor of the Shell;" a great number of fine couch she"; being obtained from the various banks off the shore, and experied to all parts of the world, principally for the purpose of being carved into ornaments. The fort is di tant from Ahmedabdd, W., 225 miles; Baroda, 265. Lat 22' 28', long. 69° 10'.

BEZWARRA, in the British an trict of Ma alijatam, pros E.I C Me. Doc. sidency of Madras, a town on the route from Guntoor to Ellore, 20 miles N.E. of the former The tank-road from L. C. 16° 31', long. provided with the means of trang i 80° 41'

F 41' BHADARSA, in the district of Pacific ist, torritory of BLC. Ms. Doc. ude, & town nine m. b. S. of Face and the state Oude, a town nine miles S. of Fear and To E. of incknow, situate on the river Tons (eastern)," are the an demosynary establishment "Th an annual income of 25,000 rupees, the endowment of the nawaub visier Ast in Daulah. The establishment is under the care of ender Als or descendant of "Butter, Topo-Fatima, and the proceeds of the tado's nent are distributed 118, 102, induscriminately among Mussulman and Findoo religious mendicants. According to Butter," the por "lation of the place is \$14.118. 5,000, of whom 2,000 are Mussulmart. Lat. 26° 38', long. 82° 8'.

BHADER .- A river rising in the peninsula of Kattywar, province of Guzerat, about lat, 22° 10', long. 71° 18', and,

East-India Direc-

BHA.

flowing in a south-westerly direction for 135 miles, falls into the Indian Ocean pear the town of Poorbunder, in lat. 21° 38', long. 69° 46'. . 1

1 E.I.C. Ms. Doc.

2 Butter, Topography of Oudh, ĭ 18.

BHADINYA, in the district of Sultanpoor, territory of Oude, a town on the right bank of the river Goomtee, 15 miles S.E. of Sultanpoor cantonment, 98 * E. of Lucknow. Here is a ruined fort,² formerly held out, by a refractory zemindar or landholder, against the officers of the Oude government, two of whom were killed in the attempt to take it. The British troops under Colonel Fashfull subsequently captured it, and gave it up to the gover ment of Oude, through the supineness of which the zemine, was allowed to redccupy and repair it. An officer of the Oade government succeeded in taking it in 1836, when it was dismantled; and since that time it has remained in After the destruction of the fort, the cultivators of the ruins surrounding country emigrated in great numbers. Butter estimates as population at 2,000, including 100 Mussulmans. Lat. 23° 10', long 82° 18'.

BHAD()WEA .- A town in the native state of Gwahor, or possessions of Scindis, distant S.W. from Gwalior 110 miles. Lat. 24° 47', long 77° 28'.

BHADREZ, in the Rajpout state of Joudpore, a village on the route from Pokhurn to Balmeer, and 12 miles N.W. of the latter. It is situate at the eastern base of a range of rocky hills, streading about twenty miles in a direction from north-west to south-cast. The road in this part of the route is sandy and upeven. Lat. 25° 52', long. 71° 16'.

"BLIADEL¹ in Mar district Ahladganj, territory of Oude, a town cle a to the statt east frontier, towards the British district of Junabal Jag Mulnun Singh, the zemindar or landholder of this place and of the surrounding country.² held out against the Ouds good ment, until in 1834 all the disposable forces of the Lagdom, with 100 pieces of artillery, were brought against mn Atismpting to escape with ten cannon ac.oss the Ganges, he was overtaken, killed, and his head carried off in triumsh: the estate, however, was given to his son. Distant N. of Allahabad 22 miles, S.E. of Lucknow 90. Lat. 25° 47', long 81° 45'.

BHADRINATH.-See BADBINATH.

E.I.C. Ms. Doc.

BHADU .-- A town in the native state of Kashmeer, or 882

BIC Ms. Doe.

E.I.C. Ms. Doc.

Bollean, Rajwara,

108, 217

² Butter, Topo-

graphy of Oudh, 118.

possessions of Gholab Singh, distant E. from Jamoo 36 miles. Lat. 32° 30', long. 75° 36'.

BHAGA PURANA, in Sirhind, a village on the route from ' E.I C Ms. Doc. Ferozpoor to Simla, and 43 miles S.E. of the former town. It is supplied with water from three wells, each 150 feet deep-The surrounding country is wild, and c errug with jungle. The road is in general good, but in a few places' andy and heavy. Distant N.W. from Calcutta 1,081 miles 2 . at. 30 40," long. " Garden, Tables 75° 5'.

BHAGEERETTEE .- The name by which the Ganges is designated in the upper part of its course. The stream first issues from the mountains of Guryhal, in ls. 30° 54', long. 79° 7', and holds a direction north-west to U angotri, and thence to Bhairogati, where it receives the Jahnavi. They course of the united stream is then south-westwarly to Southee, where it breaks through the "Himalaya Proper." A' er a further course of pinety niles, during which it is joined, by the Julkar and the Bhilling, it unites at Deoprag, in lat 30" 8', long. 78° 39', with the Aluknunda, and from this confluence the stream is called the Ganges. Upwards of 1,000 miles below Hurdwar, where the Ganges first enters the plans, it throws off an extensive branch, which is regarded by Hindoos as the genuine stream of the sacred favor; for the particulars of which see BRIGRUTTEE

BHAGELKHUND .- See REWA.

BHAGMARA, in the British district of I . Tung, province BIC. Ms Doc. of Assam, presidency of Bengal, a town on 'v route from Bisnath to Luckimpoor, 10 miles N. of the i. . . Lat. 26°49', long. 93° 12'.

BHAGRUTTEE.1*-A large branch of the Ganges, and 'EIC. Ms. Doc. regarded by the natives as the genuine s.ream² of the sacred ² Heber, Narrat. river, which at Jagotnathpur, † in lat. 14° 40', long. 88° 7', of Journ 1 170. Buchanan, Survey separates into two branches, the right, or western, being denor of Eastern India, muated the Bhagruttee, the eastern bearing the name of Podda, and conveying the greatest volume of the water to form a junction by various channels with the Reuhuspootra. Taking

* Bhagirathi of Shakespear. Bhagirath was "a pious king,1 at whose * Shakespear. intercession the Ganges descended from heaven

+ Or, according to Garden, at Mohanaganj, ten miles higher up the stream.

of Routes, 171, 227.

Dict. col. 298.

- 888

⁸ Valentia, Travels, i. 231.

4 Garden, Tables of Routes, 168.

⁵ Prinsep, Steam Navigation in British India, 50. 6 Mem. of Map of Hindoostan, 250.

¹ E I.C. Ms. Doc.

² Trigonometrical Survey Map, 1849-50.

⁵ Id. 86.

⁵ Id. ib.

1 Col. 296.

* Transacts. Roy. As. Soc. vol. iii part i. p. 5. ⁸ Elliot, Supplea course very sinuous,³ but generally south, for 135 miles, it at Naddya, in lat. 23° 25', long. 88° 22', unites with the river of Jellinghee, an offset of the Ganges, sent off from the main stream more to the east. The united stream flowing by Calcutta to the sea is called the Hoogly. Through this channel the passage made to Rajmahal and the North-West Provinces is 177 miles⁴ less than that by the Soonderbunds passage, more to the east; and hence is followed for the greater part of the year; but in sprin , the depth of water being reduced to one foot,⁵ navigation of large craft through this channel is at that season precluded It is by Repnell⁶ denominated the Cossimbazas river, from the circumstance of its flowing by that place. FHAGUL .-..... BI OOL.

BIIAGULPOLE.1 A British district under the prosidency of Bench, and named from its principal place. It is bounded² on the north by the kingdom of Nepsul and the British district of Pornes; on the east by the districts of Purnea and Mentah; on the south by the British district of Beerbhoom; and on the west by the British districts of Monghy * and Tirhost It lies between lat. 21° 17'-26° 20', long. 86° 15'-88° 3'; is 150 miles in length from north to south; and . 18 in breadth, and has an area of 5,806 square miles. The district is intersected by the Ganges, which running west and east, divides it into two parts, the northern division being , in extent about a tourth of the whole. Of the p rion south of the Ganges, the north-western extremity has some hills" "Id. 1b. and 54. finely wooded. In general the bank of the river * consists of a . tenacious red clay, and is of considerable height; but further. inward the surface of low, inundated during the periodical rains, and in the dry wason, being much neglected, is a dismal waste At a greater distance from the river the tract improves, and "batomes" a very beautiful level country, well occupied, and finely posited with mangoes and many palms. It contains a few scattered .eks; that add to its beauty, but is in general low, and well supplied with water." South of this tract the river Chandar, from the town of that name, inter-

* Bhagalpur of Ehakespear. According to Buchanan," the name signifies "abode of refugues;" but he does not specify the etymology. The name may, perhaps, be derived from Bhagel, "tigers' whelps;" and also the ment to Glossary, Rajpoot tribe "Bhagel."s

BHAGULPORE:

secting the district in a northerly direction, passes through a beautiful and fertile country.⁶ In the western quarter, and ⁶ Buchanam, ut about twenty miles south of the Ganges, rises a group of hills, which form the north-east face of the highlands, stretching a vast distance south and south-west, and connected with the Vindhya range and the highlands of he Deccan. Indented by an extensive plain, these hills stretch along the south of the district, and then turning northwards, spread widely over the eastern part, and terminate on the south bank of the Ganges at the pass of Sikrigali. They are of moderate elevation, but poor, and covered with woods.7 Abour a fifth of the whole 7 Elphinstone, district is overspread by those bills. The eastern part is in 184. considered by Buchanan of volumer origin,⁸ the rock being, ⁸ Buchanan, II. according to him, a variety of trap, and he notices in one place ⁹ p. 172. a conical hill having at the top a cavity resembly g the creter of an extinct volcino A neighbouring hill sends with a smoke, luminous at night, the rock in that part being so out that wood thrown upon it quickly flames. In the westen and southwestern hills the roc. is of earlier date, long quarts or coarse jasper and flint. It is metalliferous, continuing ore of iron' and 1 Id. H. 198. lead,2 though neither is marked to as y great exist The 14. 189. Ganges touches on this district in lat 25° 13', long 86° 10', and taking a course south-east for twenty-two miles, forms for that distance the boundary towards the British distant Monghyr It the enters the district of Baagulpord which it traverses with a course rather sinuous, but in general east-rly, for thirty-five miles, to Kuttree, whence for fort "miles it forms its northern boundary towa. Is the British d strict of Purneah, and for the like distance its eastern boundary towards the district of Malda; thus traversurg or skirting the district for a distance of 137 miles. In this part of it. course the Ganges attains its greatest dimensions, having received, reserved, reserv Paturghata, the great river Coosy, and not Vivin (Fit lost any of its volume of water by offsets flowit ## awayds from the main stream. Above that confluence, how, or, "the channels Buchanan, il. 6. is about a mile wide, but in the dry pros one-han, or perhaps more, is a white gluttering sand " \$

The Gogares passes into this district from Monghyr, in lat. 25° 30', long. 86° 50', and flows through it in a south-eastern direction for thirty miles, to its junction with the Coosy. It is

2 C

Supra. L 11.

BHAGULPORE.

4 Trig Survey Map, 1849-50

navigable at all times for small craft, and during the periodica rains for boats of considerable burthen. The Douse, or Liara touches on the northern 4 boundarys in lat 26° 16', long 87° 2' and holding a course southerly, forms the eastern boundary towards the British district of Purnea for seventy miles, when it falls into the Gogaree. On'the south side of the Ganges numerous torrents of great size rush down from the hilk during the rains, and discharge th mselves into that river; but though their chauncle are in scheral of great width, they become devoid of water d ring the dry season.

Bhagulpore being nearly intertropical, and the elevation above the sea maonsiderable, the heat in the dry season, com prising spring and the certy part of summer, is great, and more ⁶ Buchanan, n 10. so in the hills⁶ ti an in the plan a the reflection of the sun's rays and radiation & heat from the micks of the highlands, greatly increasing the temperature The winters are mild, though slight fronts sometimes occur, and jee is occusionally obtained · by expe. a.g boil. I water to the might any The winds prevailing from Filmuary to June bring aridity; those which prevai during the remainder of the year are moister; but, altogether the climate is drive here than in the tracts more to the north The periodial raises of the class of summer and and east early part of autumn are heavy.

> Wild Plephants infect the woods and jungly valleys of the hills in g.e eastern and south-eastern parts of the district and issus g. thence, commit great rayages among the crops The rhinoveros⁶ is sometimes met with. Wild hogs are most numerous and trouba some on the no, thern side of the Gauges The gaur, or gayal, a great bovine quadruped, is sometimes met with. There are besider, the sold buffalo, the nylgar (Antilope picts), various other species of antelopes, deer, por cupines, us nkew in great numbers, and hares. The beasts o prey are tiger, leopaids, bears, hyænas, wolves, jackals, foxes Of, birds there are cranes, peafowl, parrots, paroquets, par tridges, quails, ortolans, ducks, teal, and snipes. The box * constructor, or some other huge snake, lurks in the rocky recesses of the jungles, but it is not dreaded by the natives who state that it preys on deer and wild swine. Venomous serpents are, however, very numerous, and, if native report may be trusted, destroy annually a very considerable number' a

⁶ Id. 146.

7 Id. 149.

2,36

BHAGULPORE

individuals. In the Ganges, and other large streams, both the blunt-snouted crocodile and the long-snouted are numerous. Large tortoises abound, some being five or six feet in length. Fish are abundant, and many are of fine quality. The trade of the fisherman is pursued by numbers, according to Buchanan " ## 150. amounting to many thousand-Honey-bees abound in the woods, and their produce is largely gathered, but consumed by the people on the spot, and not sade an article of commende.

Buchanan estimated? that 3,0818 square miles of the district " Survey, il. 153. were covered with forest or jub de-, but it be berne in mind that, when this estimate was forned, a considerable portion of the duffit of Monghyr was comprued in that of Bhagulpore. Much of tais, moreover, is coveral morely by brushwood, or stunted tabler trees, in consigurate of the frequent practice of firing the goods for the planass of improving the pasture. The most import at trees for the wall the rearobusts), mahua, palms of various so ta, orn if illy or is iding sap affording spirituous " vers, manness often at, yielding the gum catechu, Terminai a alasa, the leage of which are largely used for feeding adknorms, extensively seared in the country The mango-tree 18 very abundant. 承 . 3

Rice is the staple crep - next in inviortance is wheat; then barley, maize, maruva (Vensue corocanal, sarous kinds, of, millet, jowar (Holcus mirghum), bairs (Holcus interstus), oilseeds and pulse in gr at shundance and variety, and encurbitaceous plants. The pointo is cultivated, t a con-derable extent, as also are carrots, onions, aspans, and sone other European esculent vegetables during the car season. The sugar-cane is midely cultivated, and thrin a remarkably well; cotton and indigo are grown inreely, and are of good quality; the optum-poppy and torachol receive little attention ; husura / Buchanan, it. or safflower, for dyoing, is an important object of culture, as is ^{\$13.} the jujube, being used as food for the inc-producing insect.

Iron-mining and smelting are carried on The principal manufactures are glass, pottery, works in gold, silver, copper, and iron, tanning and shoemaking cotton-spinning and weaving, dyeing to considerable extent, alk-winding and weaving; but much of the manufacturing industry of the district has decayed before the competition of British manufactures. A few years since, search was made for coal, and

BHAGULPORE.

⁹ Bengal Public Disp. 18 June, 1884. though some was found, it was of such inferior quality i discourage the pursuit.²

Notwithstanding the vast advantages offered by the t channel of the Ganges, water-carriage is much negle intercourse between places consultrably distant along banks being maintained by traught-oxen.

The population is stated at 2,000,000, of whom the Mu mark are reputed to be about two aty-three in the hundred remainder being Brahman dz. The civil establishmen located at the town of Rhage. Pore, and comprises a releven Europeak 8, with a considerable staff of native f tionaries. The lowns most worth notice are Bhagulpore, principal place, Rajmahal, Sikrigali, Paturghata, Lokmann and Gogri. 4

Though the thoroughfare between the northern province Bingal and the North-Western Provinces, there are only great routes,-their lying as ng the right herk of the Gat through Bajmahas, Schrigali, Di agulpore, and Monghy's that north of the Ganges, from Purnea through Singher to Mozufferpore.

The territory of Bhagulpore, concilered to have been or nally part of the great realm of Magadha, became part of Mahowedan kingdom of Gour," and, subsequently subjuge nominally by Akber, was by him declared part of the domini of the monarch of Dolhi. In 1763, Cossim A's attempted make a stand against the British for es at Udanala, in south-eastern put of this province, but his intrenchme were forced with great slaughter, and all within them fell i the hands of the victors. It passed to the East-India G pany⁴ by the grant of Shah Alum, emperor of Delhi, in 170 BHAGULPORE. The principal parce of the British dist of the same name, a town on the right bank of the Gang here seven miles? in width during the rains. It lies out route from Berhampore to Dinapore,3 150 miles north-west the former, 143 east of the latter. Though represented⁴ be two miles in length and a mile in width, it is a poor plu consisting of scattered market-places, meanly built, s owing to the declivities of the ground; very inconvenien It is, however, ornamented by many handso nituated. houses of European restdents, and also, by mosques. Th

⁸ Buchanan, Survey, ii. 25.

 Treaties with Country Powers, 138.
 B.J.C. Ms. Doc.

² Heber, Narr of Journey, i. 217. ³ Garden, Tables of Routes, 97. ⁴ Buchenan, Survey of Lastern India, ii 27.

-

BHAGULPORE.

1 is also a Romish chapel. The cavalry barracks⁵ are now only ⁵ Mundy, occasionally occupied; but four miles from them are the barracks of a native corps formed of the highlanders of the Rajurahal wilds. There are also a court of justice, and a jail,6 6 Heber, 1. 205 "a very neat and creditable building," and which has lately Bengal Judicial Disp 5 Feb. 1851. been well ventilated and otherwise mproved. An educational institution, in which En. ish instruction is afforded, has been established in the town by the British government The number of pupils in 185 ' amoun' d to 1157 Adjacent to the ' Parliamentary town are the Cleveland pronuments," erected to the mer ery of Buchanan, il. 27. a meritorious civil functionary of that name who filled the Heber, i. 96. office of judge and magistrate about the year 1780, one in the Hindoo style, raised by native subscription; the other created at the cost of the Last-I dia Company. In the vicinity are two round towers, each shout wyonty feet high. The names of their founders are unknown, as are also the sra and object of their erection; but the relosely resemble the pyre Ara, so numerous in Affglanis'er, Persia, and Saria, as well as the round towers of Irelan 1. The site of the ancient Pal bothra Pranklin, Inhas been conjectured" to be contiguous to this town Bha- site of Ancient gulpore is distant N V from Calcutta, by Berhampion and Palibothra Moorshedabad, 268 miles, by the course of the Gau, es, 326. Jarden, Tables Lat 25° 11', long. 87°.

BHAGULPORE, in the Entish district of Cornekpore BL.C. Ms. Doc. (North-West Provinces), a + all town which frequely gave name to a pergunnah or subdivision. It is situate on the left bank of the river Ghoghra, and was repeated by Buchanan² to ² survey of contain a hundred a d t ent dive but, but to be neater, is sou cleaner, and more thrivin that nost native towns of its size. One of the streets is wid and has a row of sheds for the hucksters on the margin days. Many of the buts are very neatly roofed with thes, It , said to have been the birthplace and residence of Parein R ma, an incurnation of Vishnu, and highly famed in Hundoo legendary 1 w. In the neighbourhood are several ruins, but none that would seem worthy of so extraordinary a personage A stone pillar, attributed by some to Parasu Rama, by others to Bhim, the son of Pandu, is generally popularly known by the name of the Staff (lath). Bhagulpore 18 50 miles S E. of the cantonment of Goruckpore. Lat. 26° 10', long. 83° 52'.

Sketches, il, 179.

Return, 1852

quiry concerning of Routes, 98.

Eastern India.

BHA.

BHAGWANGÓLA.-See Bogwangola.

E.I C Ms. Doc.

I E I C. Ms. Doc.

² Garden, Tables of Routes, 143, 171, 228.
¹ Fraser, Tours in Himalaya, 463

⁹ As. Res. xiv 87 ---Survey of Ganges and Jumna,

³ As. Res XIII 220 —Praser, Journ. to the Sources of Jumna and Bhagirathi Rivers. ⁴ Journ. As Soc. Beng 1335, p. 094 —Everest, Geological Observations in a Journey from Mussooree to Gangautn. ⁵ Ut supra, 69.

Skinner, Excursions in India,
 ii 47
 As. Res. xiv 328
 Hodgson and
 Herbert, Trigon,
 Surv.of Himalaya.
 E I.C. Ms Doc.

¹ Garden, Tables of Routes, 44. BHAGWEE, in Central India, in the jaghire of Jujhm lieutenant-governorship of the North-West Provinces, a tow on the route from Rohtuk to Narrol, and 25 miles S. of the former. Lat. 28° 35', long. 76° 27'

BII AINEE,1 in Sirhind, a village on the route from Feron poor to Sunla, and 72 miles S.E. of the former place. Distant N W from Calcutta 1,098 mile -. Lat 30° 35', long. 76° 86' BHAIROGATL¹ in Gurwhal the confluence of the rives Jal nevi with the Bhageerettee, as the Ganges is called in the upper part of its course. Holgson² describes it as "a most terrific and really avfid-looking place," and adds, that he had seen nothing to be compared with it in horror and extravagance It th rivers are confined within high perpendicular walls of social granite, and in the scute angle formed by the conflience a lofty massive rock projects downwards between the strokas like an enormous wedge." The Jahnevi, the larger stream, is beautifully clear, with a bruch tinge; the Bhageorettee of a dingy hue.4 Hodgson' compares this scene of terrific sublimity to "the aprearance that the ruins of a Gothic cathedral might have to a spectator within them, supposing that thouderbolts or earthquakes had rifted its bity and massy towers, spires, and buttreeses; the parts left standing might then, ut miniature, give an idea of the rocks of Bhairoghati." The Dhrgecrettee, where here is feet wide and rather deep, is traversed by a safiga or wooden bridge, saty feet above the stream Hence is the name of the place, signifying the ghat or pass of Bhairo, some mythol queal personage, worshipped. in a small temple near the grot. Hevation above the sea 8,511 feet.7 Lat. 31° 2', long. 78 54

BHAIROWAL, in the Jaree Doold division of the Punjab, a town attacted on the right band of the Beas river, 31 miles S.E. of the town of Attacker. Lat. 31° 26', long. 75° 14'.

BHAKURI, in the British district of Aligurh, heutenantgovernorship of the North-West Provinces, a village on the route from the cantonment of Aligurh to that of Delhi, seven miles N.W of the former.¹ The road in this part of the route is in many places heavy, and confined between sand-drifts; the country is open, sandy, and partially cultivated. Lat. 27° 59', long. 78° 3'.

BHALKEE, in Hyderabad, or territory of the Nizam, & B.I.C. Ms. Doc. town on a stream a feeder of the river Manjera, distant from the city of Hyderabad, N.W, 98 nules. Lat. 18° 3', long. :77° 17'.

BHALOD, in Guzerat, or territory c' the Guicowar, a town B.I.C. Ms. Doc. on the left or south bauk of the river Nerbudda, 35 miles S. of Baroda, 55 N. of Surat Lat. 21° 48', long. 73° 15'.

BHALOT .- A town in the Rajpoot territory of Sheka- B.R.C. Me. Boc. wutee, distant S.W. from Delhi 82 miles. Lat. 28° 10', long. 76° 6'.

BHALTHA .- A town in the Rajpoot state of Jhalawar, BIC Ms. Doc. distant E from Neemuch 100 miles. Lat. 24° 17', long. 76° 30'.

BHAMANIKHERA, in the Bruish district of Guorgson, I BI.C. Ms. Doc. lieutenant-governorship of the North-West Provinces, avillage on the route from Della to Muttra, and 47 miles? Si of the Darden, Tables of Routes, 147. former city. The vicinit; new ill cultivated," appears to have shaker, Journ in been once populcus and presperous, as it abounds in the India, 1 576.

remains of small mosques⁴ and ornamented tombs. Water is ⁴ Jacquemont, supplied from tanks and wells, and supplies are procuratile.^{10 480} from the surrounding country . The road in this part of the route is good Lat. 28° 4', long 177° 21'.

BHAMGUEL -A town is the native state of (Iwalion, or EIC. Ms Doc. Scindia's possessione, distant S.E. from Mhow 72 miles. Lat. 21° 48', long. 76° 35'. 4

BHAMONCALLEE, in to British district of Jessore, ELC. Ma Doc. presidency of Bengal, a town on the route from Jassore to Fureedpore, 12 miles N.E. of the former. Lat. 23° 15', long. 89° 21'.

BHAMON, or BHA MUN. AGBA, in the British district of Budaon, heutenant-gevernet hip of the North-West Provinces, a village on the route, by Kanaguni, from Bareilly to Allyghur cantonment, and 30 m. les! S.E. of the latter, 56 N.E. ' Garden, Tables. of Delhi. The road in this part of the route is generally good, but in some places heavy; the country open and partially culti- . vated. Lat. 27° 51', long. 78° 34'.

BHANDUK .- A town in the native state of Nagpoor, or EIC. Ms. Doc. the rajah of Berar's dominions, distant S. from Nagpoor 70 miles. Lat. 20° 8', long. 79° 12',

BHANEYRUH, 1 in the British district of Allyghur, heu- ' E.L.C. Ms. Doc. • **391**

of Routes, 43.

The road in this part of the route is tolerably go

Lat 27° 51', los

It is situate on the

Buchana:

Elevation*

Lat 27° 7', long 76° 2

tenant-governorship of the North-West Province, . . .

the route from Meerut to Muttra, and 33 miles² N.E. of 3

BHANGURH .- A town in the Report state of Alwa

BHANLOOR, in the British district of Goruckpoor, he

tenant-governorship of the North-West Provinces, a small tor

states the number of its houses at 100, and consequent!

BHANPOORA'* Is territory of Indore, or possession .

of Holkar's 'amily, a town on the route from Necmuch to Kot

river Rewa, at the base of a rdge of hills, and has a fort built

whils is also unflaighed. In h of these were commenced by

Jeswunt Row Holkar, of wass there is a beautiful cymarble statue in the palace; and as the walls and gateway at several figures of animals of various descriptions. The city is sur-

above the sea 1,344 feet. Let. 24° 30', h.rg. 75° 45', ?

It is the principal place of a pergunnal

Population 20,000

r allowing five persents to each, the population may be estimate

58 miles Is W of the cantonment of Gorackpoor

the country open and well cultivated.

distant S.W. from Alwur 38 miles.

at 500. Lat. 27' 6', long 62° 37'

rounded by a wall."

containing seventy villages.

60 roles / E of former, 60 > of latter

٩. ١

* Garden, Tables of Routes, 237.

1

latter.

77° 54'.

B.I.C. Ms. Doc.

I E.I.C. Ms. Dot.

² Survey of Rastern India, il. 388.

1 E.I.C. Ms. Doc.

⁹ Garden, Tabies of Routes, 286.

* Malcolm, Index of stone, has not finished. "There' is a fire palace in the inside to Map of Malwa, 41.

4 Dangerfield, in Appendix to Malcolm, Central India, ii. 848 E.I.C. Ms. Doc.

E.I C. Ms. Doc.

E.I.C. Ms. Doc.

E.I.C. Ms. Dog.

Goruckpoor. Lat. 26° 59', . sug. 82' 43' BHANRA, in the district of Socitanpoor, territory of Oude, a village a mile from the right bank if the river Goomtee, five miles N W. of Socianpoor mantonment, 77 SE. of Lucknows Butter estivates is per lation at 400, all Hindoos. Lat 26° 20', long. 82° 4.

BHAN OOR THANA, in the British district of Goruck-

poor, heutenant-governoiship of the No the West Provinces, 4 town on the left bank of the K man , iver, 49 miles N.W. of

BHANSTON.-A t wn in the Rajport state of Kotah, distant E. from Kotah 60 miles. Lat. 25° 7', long. 76° 49'. ł

BHAOON, in the British district of Boolundshuhur, lieutenant-governorship of the North-West Provinces, a town on

Garden, ut supra, 286.

^{*} Called Rampoora by Garden erroneously.

the route from Anoopshuhur to Meerut, and 26 miles S.E. of the latter. Lat. 28° 38', long. 78° 1'. ۰, ^۱

BHAPOORUH, or BOPRU, in the British district of BIC Ms. Dor. Paneeput, lieutenant-governorship of the North-West Pro- Boutes, 148 Boutes, 148 vinces, a village on the route from the cite of Delhi to Kurnool, and 46 miles N.W. of the former. The road in this part of the route is good. Lat 29° 14', long. 77" 4'. <u>ب</u>ر .

BHARATGANJ, in the British district of Allahabad, "E.I.C. Ms Doc. heutenant-governorship of the North-West Provinces, a small town on the route by the Kuttra Pass, from the cantonment of Allahabad to Rewa, and 40 miles² S.E. of the former city. It 2 Garden, Tables has a bazaar, and supplies and water are abundant. The road in this part of the route is rather good, the country level, well cultivated, and studded with small villages. Lat. 25° 4, long Ň 82° 15'

BHARAWAS,1 in the British district of Goorgaon, Loute- 1 E.I C. Ms. Doc. nant-governorship of the North-West Provinces, a torn on the route from Delhi to Rewari, and 50 no as 8. W of the former. " Garden, Tables It has a small bazaar; there is water from wells, and supplies of Routes, 145 are procurable from the vicinity of Rewari, five miles distant The old cantonment of Rewari is a mile N.W. of Bharawas The road in this part of the rouse is good, the adjacent country open. Lat 28° 8', long. 76° 39'

BHARERA, in the British district of Shilishanpoor, Garden, Tables lieutenant-governorship of the North-West Prova 1. 34, a village on the route from Futtehgurb to the cantonment of Shebjehan-, poor, and 15 miles S W. of the later. The road in this part of the route is indiff rent, the country open, level, and partially cultivated. Lat. 27° 46', long. 7° 50'.

BHAROLE,' in the British : strict of Mynpooree, lieute- ' B I.C. Ms. Doc. nant-governorship of the North-Sest Provinces, a small town or village on the route from the city of Agra to the cantonment of Mynpooree, and 23 miles? W. of the latter. The read in this 2 Garden, Tables part of the route is laid under water to the depth of from one to three feet during the periodical rains in the latter part of summer, at other times it is tolerably good. The country is flat and partially cultivated. Lat. 27° 8', long. 78° 46'.

BHASEYPOOR, in the British district of Tirhoot; presi- E LC. Me. Doc. dency of Bengal, a town 28 miles N.E. from Mozufferpoor, 82 miles N.W. of Durbunga. Lat. 26° 30', long. 85° 39'.

7 893

Garden, Tables of

of Routes, 84.

of Routes, 177.

of Routes, 15.

E.I.C. Ms. Doc.

² Garden, Tables of Routes, 142,

172, 196.

BHASOUR,' in Sirhind, a village on the route from Hansee to Lodiana, and 86 miles S. of the latter town. It is situate in a country with a slightly undulating surface, moderately fertile and partially cultivated. The road in this part of the route is generally good, but hable to become miry in heavy rains. Distant N.W. from Calcutta 1,074 miles² Lat 30° 25', long. 76°.

BHATGONG, in the native state of Nepaul, one of the chief towns of the kingdom, and the favourite residence of the Brahmins of the country "Its palace! and buildings in general are of more striking a pearance, and its streets, if not much wider, are, at all events, much cleaner than those of Kantinandoo." | Lat 27 37', long. 85° 22'.

BHAUBEIR. A small district in the north-west of

BHATNEER. See HETNEER.

BHATTIES .- See BHUI FEEANA.

Guzerat, Laving a population composed entirely of coolies. It is bounded on the north by Deodur; on the south by Radhunpore; on the east by Thurwarra; and on the west by Soorgaum. It is about fourier miles long and twelve broad, and consists of a flat juagle country; the soil being principally sandy, and producing only me crop of the commoner grains . vearly. The population does not exceed 300; 4 and the revenue is little more taan 1,200 rupses. Four fifths of the population are described as armed men. The district pays no tribute to-gay government. It because connected with the In ish government in 1819, upon the expulsion of the Kosas from Guzerat; and a further agreement was entered into in 1826. The policy observed towards it is that of non-interference with us in ernal affairs, but control in its external relations, which are superint nded by the government of Bombay.

The town of Bhanbeir a distint W. from Deess 39 miles. Lat. 24° 7', long .71° 30'

BHAUBRA .-- A town of Malwa, in the native state of Jabboah, distant S.W. from Jabboah 18 miles. Lat. 22° 83', long. 74° 25″. 👞

BHAUGULPORE .- See BHAGULPORE .

E I.O. Ms. Doc.

R I.C. Ms. Doc.

"BHAUL, in the British district of Khandeish, presidency of 304

¹ Kirkpatrick, Nepaul, 168.

1 E.I.C. Ms Doc.

² Statistics of Native States.

Bombay, a town on the left bank of the Girna, 81 miles E. of Malligaum.- Lat. 20° 35', long, 75°

BHAWALPOOR,1 in the British district of Etawa, lieute- 'EIC Ms Doc. lant-governorship of the North-West Provinces, a village on he route from the cantonment of Etawa to Allahabad, and 24 ~ niles² S E. of the former The road in this part of the route ² Garden, Tablas s bad; the country level and cultivated. Lat. 26° 34', long. 79° 22'. 🔬

BIIAW ULPOOR .- See BAH LWUI 1.008.

BHAWUR.-See JAUNSAR.

BHAYNSEEA, in the British district of Bareilly, heute. BIC. Ms. Doc. nant-governorship of the North West Provinces, 3 village on the route by Nanakmail and Ruder; oor, from the to 7n of Pillibheet to that of Kasneepow, 23 miles 8 E. of the lattery Lat. 29° 2', long 79° 19'.

BHEEAMOW, or BETIME W, in the British district of EIC. Ms. Doc. Futtehpoor, lieutenant-governeship of the North West Provinces, a town on the right lask of the Ganges, 10 miles N. of the fown of Futtehpoor. Vest, 26"8, long 80° 51'. #

BHEEGA, in the British us ict of Ramgur, presidency of EIC Ma. Doc. Bengal, a town on the main trustmoad from Calcutta to Benares, 30 miles N. of Harveetigh. Lat. 24° 24', long 85° 20', 2 3. ¹.

BHEEKUNGHAM .- A ton in the native state of Indoor, BIC Ms. Doc. or territory of Holkar's family, disjut 8. from Indoor 60 miles. Lat. 21° 51', long. 76 %

BHEELS. See CANDEISH.

BHEELWARA - A town in the Rajpoot state of Oodce- E.I C. Ms. Doc. poor, distant S. from Ajmeer 50 miles. Lat. 25° 20, long. 74° 44'.

BHEEMAR, in the Rapoot state of Joudpore, a village on Boilean, Rajwara, the route from Poksurn to Baluer, and 56 miles N. of the latter. It is a prosperous little place, inhabited by Charuns, a singular Rajpoot tribe, combining the avocations of priestcraft and trade, and retaining by their artifices a wonderful influence over their superstitious countrymen. Water 18 obtained from two wells about 1:0 feet deep. The road eastward, or towards Pokhurn, is good, but in the other direction indifferent. Lat. 26º 19', long. 71° 33'.

108, 216.

395

of Routes, 8%.

1 R.I C. Ms. Doc. B.I.C. Trigon. Surv. ² As Res. xi. 458 -Raper, Surv. of the Ganges,

3 Ut supra, 452.

4 As. Res. ziv. 827*-Hodgson and Herbert, Trigon. Surv. of Himalaya. E.I.C. Ms. Doc.

E.I.C. Ms. Doc.

E.I C. Ms. Doc.

72° 20′.

B.I.C. Ms. Doc.

E.I C. Ms. Doc.

E.I.C. Ms. Doc.

dominions of the Niram, distant NW from Hyde miles. Lat. 19°, long. 75° 55'.

miles. Lat. 19° 46', long. 78° 85'

BHEEBJORA, in the British district of Goalp dency of Bengal, a two 21 miles N.W. from Ge miles N.E. of Hungpore. Lat. 26° 27', long 90° 32' BHEEBNAGUR, in the British district of Purn-

* From Bhima, a fabulous here of Hindco mythology, and horse," the mark of whose kick is pointed out'there.

74º 16'. . BHEENMAL.-A town in the Rajpoot state of . distant S.W. from Jondpore 100 miles. Lat. 25°

BHEEN POOR -A town in the native state of H

BHEER -A town in the native state of Hyde

or dominions of the Nizam, distant N from Hyde

29° 58', long 78° 14'. BHEENDAH .--- A typn in the Rajpoot state of O distant SE. from Ooder vor 30 miles Lat. 21²

tained by Webb is that of the summit of Luces

above the river. Hurdwar is 1,024 feet4 above the a

BHE.

According to th

BHEEM GHORA,1 * in the British district of

poor, a place of Hindoo pilgrimage, about a mile north

Hurdwar. It is in a small recess of the mountain

the Dehra Doon on the south, and in a perpendic

about 350 feet high. Here is a kunda or pool supr water from a small branch of the Ganges and frequ pilgrims to practise the ablate a which they can

Bheema was posted here to prevent the Ganges to

or artificial excavation, in the rock. It is pointed miraculous indenture nade by the kick of the horse Bloema was mounted, and though only fire feet squar

shelter, to a fakir. Raper' states that his associat took the beight of Cheema Chops, and round it to be but as the hunda is supplied with water from end small characels of the river," it r ust be almost exact same level as the Changes, i by the expression of " 1 that great stream be meant. Per aps the we at

Immediately acove the cold is a r

cacious to wash away their sure

another course.

BHE

ncy of Bengal, a town on the right bank of the river Coosy, miles N.W. of Purneah. Lat. 25° 59', long. 87° 10'. BHEETAH, in the British district of Allahabad, lieute- EIC Ms. Doc. int-governorship of the North-West Provinces, a town on the ute from Mirzapore to Banda, 11 miles S. of Allahabad. Lat. 1° 17', long. 81° 52'. BHEKORAEE, in the Lispoot state of Joudpore, a village Boileau, Rajwarm. h the route from Poklarn to Balmer, and 82 miles 8. of the It is inhabited by Cheruns, a tribe of Rajpoots, who ormer y priesteraft have acquired an extraordinary influence over heir countrymen. There are about a hundred houses, geneally supplied with water from a large tank, which fails in the lry season, and then recourse is by So two wells, one of Cesh, he other of brackish water. There s a small fort or to for for he defence of the village. The row is tolerable on the north, or towards Pokhurn, but in the other threation sandy and bad. Lat. 26° 30', long. 71° 50' BHENTPOOR, in the British () rist of Pource, presidency EIC Me. Doc. of Bengal, a town nine mues W. of angurn 12t, 47 miles S of Cuttack. Lat 19° 50', long 85 47 BHERACOLE .- One of the pery native states on the outh-west frontier of the Bengal prediency. It contains an rea of about 200 square miles, and is sentia is in lat. 21° 5', ong. 84° 20' BHERFE .- A village in the Brutch district of Hurriana, EIC. Ma. Doc. heutenant-governorship of the Nord-Vest Provinces. Lat. 29° 29', long 75° 58' BHETAEE -A town in the rat in state L. Nepal, distant BIC. Ms. Doc. W. from Khatmanuoo 132 miles. J & 27 46', long4 83° 10'. BILEWANNEL' or BOWANI, is the British district of 'BIC. Ms. Doc. Rohtuck, heulenaur-governorship of the North-West Provinces, a town with a fort, which was taken? by the British in 1809, * Prinsep, India in consequence of howlie acts committed by the chief who Tables, 189. possessed it. "The population" is returned at 29,442. "Lat. " Statistics of N.W. Prov. 38. 28° 45', long 76° 14'. BHEWNDY,' in the British district of Tannah, presidency 'E.L.C. Ms. Doc. of Bombay, a town on the route from Bombay to Nassick, 29 miles N E. of the former. The town is supplied with water by means of an aqueduct constructed by the inhabitants, the government having contributed 5001.² in aid of its cost. The ² Bombay Pub.

population and mercantile importance of this place are officially "nombery successed by the increase." Lat. 19° 19', long. 73° 9'.

BIII.

I ELC Ms Doc Journ As Soc Bengal, 1837-Mackeson, Journ. of Wade's Voyage down the Sutley, 178.

³ Bombay Judicial

BHIDANWALA,¹ in Sirhind, a village situate on a high bank, beneath which flows a large offset of the Sutley, issuing from that river on the left, a short distance below its junction with the Beas. About three noise below the junction is a ghat, communicating with Marikepatan, on the Punjaub, and distinguished as being an important channel of traffic. Lieutenant Mackeson thus describes the scene :--- " Thirty-two boats. with three men to each, were unceasingly employed from morn to right in transporting loaded backeries and beasts of burthen of every description across the river. I observed little difference one day from another, it was a scene of constant merly belonging to the Alar da Sikh day C one of those under the control and protection of the Land but who, failing in his allegiance, untured they enalty of folloiture of his dominions. Distant N.W. from (Maila 1,167 miles.2 Lat. 81° 10', long. 75". ...

² Garden, Tables of Routes, 172,

¹ E.I C. Ms. Doc.

Id. 87.

BHIKAREEPOOR, if the British district of Bareilly, lieutenant-governors! ip of t e North-West Provinces, a village yon the route from Largily to Petoragurh, and 40 miles N.E. of the former. Water and supplies for croops are here abundant. The road in this part of the route is bad, the country level, open, and cultivated. Lat. 28° 42', long 79° 52.

BHILKHET, 1 in the British district of Kumson, lieutenant-governorship of the North-West Provinces, a haltingplace on the route from Fillibheet to Petoragurh cantonment, 62 miles⁸ N.E. of the 10 mer. It is situate on the river Ludhia, here fordable, and on the bank of which is e. camping-ground for a regiment. Supplies must be collected from the adjacent country, as there is no village. The read to the south west, or towards Pillibheet, is bad, stony, and has a steep seducity; in the other direction, or towards the north-east, it is better, but with steep ascent. Lat. 29° 11', long. 86° 6'.

BHILLUNG.1* in the native state of Gurwhal, a considerable feeder of the Bhageerettee, as the Ganges is called in the upper part of its course. It rises in lat. 30° 46', long. 78° 55', "Travels in Hima- and taking a south-westerly course of about fifty miles, falls

laya, Panj. and Bokhars, L 13.

The Bilangra of Moorcroft,' who designates it a "respectable river."

² Garden, Tables of Routes, 87.

1 E I C. Ms. Doc. E.I C Trigon.

Bury.

BHILSA.

into the Bhagecrettee on the left side, in lat. 30° 23', long. 78° 31'. The elevation of the confluence is 2,278 feet² above * As. Res ziv. the sea. Raper,⁵ who crossed it by means of a jula, or rope- and Herbert, bridge, about five miles above the mouth, found the stream Trigon. Surv of there, in the beginning of May, between sixty and seventy feet, 3 As. Res. xi 487 wide. It abounds with fish, called by Moorcroft trout, which Ganges are taken by snaring. Herbert4 estimates the length of course 4 Jours As. Soc. of the continuous stream of the Ehille or and the part of the Beng. 1849, 1881 Bhageerettee below the confluence noise red from the source Mineralogical of the former to the point at which the latter basses into the Himalaya. plains near Hurdwar, at a hundred of J finy noises More recent information leads to the conclusion that this estimate is in excess of the true distance, which may be computed at one hundred and twenty miles The Lo Lan, & cousidored a sacred stream by the Hundoos.

BHILS 1,1* in the cervitory of Gwal & = the possessions taic Ms. Doe. of Semdia , family, a to vnethy principal Jean of a pergunnah of the same name. It is situation a the rich? on the right "As Res. will. or eastern bank of the river Bet : and ba s fort, inclosed the Trap Pormaby a wall of stone, furnished wills ", tar: to are and a ditch. tion of the Sagur The suburt or taids has some spacious strepts, containing good * As. Res vi 80houses 4 Here is a gun, 5 " measu 1 ? L. steen ' and a Joarn from Agra half in leveth, with a bore of ten in Ka, it elevint proporto Oujem. tions, at 1 aighly ornamented. It is of the finest brass, and it 299. cast with us appearance of a network over it, and bos on it on Mag vol. large range celd by dolphins." It is all ged to 'a s been made by order of Jehangir. At Sanchi Karsthern, four judes and a halt southwest of Bhilss, on a deta. vd Lille on the left bank " Jour. As. Soc. of the river Beturk, are some vad wan meints of antiquity. Beng 1834, p 400 The principal is a heraisphere, for structed of thin layers of on the Bhiles freestone, arranged in steps, without as a cement, and overlaid with a cost of mortar four methes thick. It has on the summit a level Lorizontal area, thuty-five feet in diameter, and was formerly surmounted by a cupola, the fragments of which remain. The hemisphere stands on a base twelve feet high, and extending all round seven feet from the termination of the hemisphere to the outside. The circumference of the building, measured round the base, is 554 feet. A hne drawn from the

• Bhilsah of Busawun Lal; Bhilsa of Briggs's Index; Bilsah of Khan. Rennell,* 900

Himelaya. Survey of the

District.

Inscription.

1 Meta. of Amer of Hindoostan.

BIIILSA.

base to the centre of the crown measures 112 feet : the height from the ground to the summit is between seventy and eighty Facing each of the cardinal points is a vast gateway. feet. The north, east, and west gateways are forty feet high; their sides and upper parts being masses of stonework, carved in the most elaborate manner into the forms of elephants, human beings, and other shapes. Opposite each of these gateways, and resting against the ince of the circular basement, is a figure of Paddha. The conthern gateway is plain. Around are scattered numerous runs and shattered sculptures : and at a short distance is a her-usphere similar to that already described, but unornamented, and of less deconsions, being only 216 feet in circunference. These buildings have been conjectured to be monuments raised to enshmine some relic consecrated by Buddhist superstition From a shaft' sunk lately from the summit, thirty feet below the foundation, it has been ascertained that the inner par of the bundler g is solid brickwork, without any chamber. On ... to parts of these buildings are numerous inscriptions in the tak charagter commemorating⁹ gifts made by various parties, for the raising decoration, or maintenance of the work Bhisa was taken in 1230 from the Hindoos by Samsuddin Altural, sovereign of Dohn. It appears, however, to have soon again fullen into the power of the Hundoos, ss in 1293 it was weesled from them by an officer¹ of Jelaluidin Ferose, sovereign of Delhi; and it must have equiphessed to the Hindoos, as in 1528 Baber states" that 't belonged to * Perishia, iv. 271. Pagans. Is was a is w years after taken by his son Humayoon, and subsequently second by hist successful Afghau r val Shir Shah. It was finally (A.D. 1570) in corporate 2 with the empire of Delhi, by Akbar! Bhilsa and its annexed programah are stated to yield⁶ at present an sunual revenue of 325,000 rupees. The tobacco produced in the vicinity of the town is considered the finest in India.7 The space, however, producing the very fine sort is very circumscribed, not exceeding three acres.8 "The chief, if not the only cause of the goodness of the tobacco of this single spot, is the very careful and high cultivation applied." The sorts produced in the neighbouring fields are of ordinay quality. Population about 30,000.9 Distant E. from Oojein 134 miles, S. from Gwalior 190. Lat. 23° 30', long. 77° 50'.

Journ As Soc Beng. 1895, p. 712.

8 Id 1837, pp. 454-477. ⁹ Id. 1838, p. 563, Fermhta, i. 211.

⁹ Id. L 303.

⁸ Mem. 378.

5 Id 279. ⁶ Further Gwallor

Papers presented to Parliament. April, 1844, p 93. ? Hunter, at supra. 80. Rennell, Hindoetan, 233. ⁸ Proceeds. of Agric. and Hortic. Soc. of India, Sept 1841, p. 15, and 1848, pp 279, 280 9 Malcolm, Central India, ii. 482.

BHIMBUR, in the Punjab, a town on the route from Lahore Vigne, Kashmir, It is situate on a F von Hugel. to Kashmir, through the Baramula Pase small stream, which falls into the Chenaub, from which river Reschulr, i 35. Bernier, Voyage, the town is distant about forty miles. The houses are low and " 203, Their number is estimated at 1,000, and that of flat-roofed. shops at 150. About thirty years ago, it was governed by an independent rajah, who had an annual income of 60,000 rupees. He was seized and blinded by the Silitar Lat. 32° 59', long. 74° 6'.

BHIM TAL, * in the British district of Kumson, heutenantgovernorship of the North-West Provinces, a small lake near the southern frontier, about ten miles stove Bhumowree, on the Almorah read. It is situate a the lettom of a valley about three mi's long, and is it + \$ 3,000 feet in length and 2,400 in breadth, and the deput in the middle has been ascertained by sounding to be sixty four for 1 - It is described "As Res. Mil. 309 by Heber² as "a very beautiful place I is a little mountain of Kemacon valley, surrounded on three sider in woody hills, and on the lourn. As Sec. fourth by a truct of green memic ", wit' a fine lake of clear bert, Report on A small and very inder pattin's, of trey stone, with a Survey of Himawater. coarse slate roof, under some File provid trees, be ked like a httle church; and the whole scene, except that the hills were 1 476. higher, so strongly reminded me of Wales that I mill any heart beat as I entered it." Near, and connert -" with it by a stream. 18 a piece of water of considerable extent, tot shallow and overgrown with aquatis vegetation. Both sprear to be in course of being filled up by detritus brought down by streams from the higher grounds Their waters re empired by a tor- vi. 60-webb, rent falling into the Goula, a feeder of the Ramgunga Llevation above the sea 4,271 feet.8 Lat. 29° 19', long 79° 41'

BHINAY .- See BUNAEE * ٠,

BHIND, in the territory of Gwahor, a town on the route 'BIC. Ms. Doc. from Etaws to Gwahor fort, 29 miles? S.W. of former, 54 'Oarden, Tables N E. of latte. Supplies and water are abundant, and there is ground for encampment near a tank on the west + de of the town. Though now much decayed, at was once important, and a Mundy, populous, with a fort surrounded by a double rampart, the Steiches, ii 51. inner of masonry, the outer of mud, and strengthened by Beschreibung von Hindustan, L 196.

* Probably so called from Bhim, a grant famous in Hindu fiction, and Tal, "a piece of water " ŝ ٦

-Webb, Survey deng 1849-Her-Mineralogical laya, p. xxxvili. ² Journ. in India,

Brande, Journ. Table of Heights of Himalaya. As. Res. ziii 808 --Webb, Survey of Kemson.

of Routes, 157.

BIII-BHO.

towers. In his inclosed pleasure-ground, near the town, a) three fine buildings, supported on columns and arches of ston Lat. 26° 33', long. 78° 52'.

EIC Ms Doc.

EIC. Ms. Doc.

EIC. Ms. Doc

BHINDUS, in the jaghere of Jujhur, lieutenant governo ship of the North-West Provinces, a village situate on the le bank of the Hansoutee Nullah, a torrent dry for a great pa of the year, but spreading widely during the rains. La 28° 32', long 76° 37'.

Bill NGA.-A town in the native state of Oude, distant \$ from Oude 61 soles. Lat 27° 10', long 82° 1'.

BHINGNEE, in the British district of Goruckpore, lieute mant-governorship of the North-West Provinces, a small tow on the south-eastern frontier, towards the British district Sacon, situate equidistruct between the rivers Chhota Gunds and Jhuraie, and grout six rules from each. According 1 Buchanan, it contain 100 .ouses, an amount which woul assign it a population of 60% Distant S.E. from Goruckpot cantonment 50 miles. Lat. 26°,22°, long. 54° 4'.

BHIRANUH.—A village of the British district Hurriani heutenast-governorship of top North-West Provinces. La 29° 33', long 75° 83

¹ BHITARGANAW,¹ if the district of Bainswara, territor, of Oude, a town 25 rolles S. of Lucknow, 34 E. if Campore Butter² estimates the population at 4,000, of whom fifty an Mussulmans. Lat. 26° 29', long. 80° 54'.

BHITREE,¹ in the British district of Ghazepore heute nant-governorship of the North-West Provinces, the principa place of the pergunnah of the same name a small town o village on the routo from Benares to Ghazepoor, 28 miles N.E. of the former, 17 W. of the latter, and four N. of the lef bank of the Ganges. Lat. 25° 33', long. 82° 17'.

BHOELEE, in the British district of Muzapore, lieu tenant-governorship of the North-West Provinces, a town the principal place of the pergunnah of the seme name, on the river Karamasa, 10 miles E of Chunar, 15 S. of Benarer Lat. 25° 6', long. 83° 3'.

BHOGNEEPOOL in the British district of Cawnpore, the principal place of the pergunnah of the same name, a smal town with a bazar, on the route from Calpee to Cawnpore and eight miles² N.E. of the former. The road in this part o

E.I.C. Ms. Doc.

¹ E.I.C. Ms. Doc.

² Topography of Oudh, 119.

¹ E I C. Ms. Doc. Bengal and Agra Guide, 1841, vol ii. part i. 859.

² Garden, Tables of Routes, 94.

E I.C. Ms. Doc.

1 E.I.C. Ms. Doc.

Garden, Tables of Routes, 110. he route is good, the country well cultivated and studded with illages. Lat. 26° 12', long. 79° 51'.

BHOGPOOR, 1* or BAUGPOOR, in the British district of 1 E.L.C. Ms. Doc. Jaharunpoor, lieutenant-governorship of the North-West Proinces, a village on the route from Moradabad to Hurdwar, and It is situate on the right bank of " Garden, Tables 3 miles² S. of the latter. he Ganges, which here, according to Davidson,³ "is split up a Travels in Upper nto innumerable small and rapid streams, each perisos eighty India, 1 71. vards wide " About three miles below the vilage is a ferry over the river, " there 300 yards wide, rapid, said with a stony "Garden, Tables bottom. Nearly opposite the village, the Ca ges becomes in February forduble for elephants and camels, and in 1828, the laden cattle of Lord Combermers arm brdet it there Bhogpoor was formerly fortified, and three regious bastions are yet remaining. Lat 29° 48', long 582 134.

BHOJPOOR, in the distinct of Baneskara, territory & "Brown Doe. Oude, a town five miles from the kill ask of the Ganges, 50 S. of Lucknow. Jutter' estimates is p valation at 9,000, of * Topography of whom 150 are Massulmans. Lat 27 4 2 1 mg. 81° 6'.

BHOJPOOR, in the British distant of Morada ad, heute- KIC Ms Dec. nant-governorship of the North-West Promes a town on the Harrison, Tables of Bonton, 54. route from the town of Moradalized to ' sory and nine miles Meber, Journ. in N. of the former. It has a bazase and a sosque; a proportion me of the inhabitants being Mahometars 11 was once a flourishing place, but wis ruined in the U hills war, though still cottons are manufactured and dvid has to a considerable extent. The surrounding country is open level, and fertile, producing the mgar-cane in perfection Lat. 29° 57', long. 78° 53'.

BHOJPOOR, in the British dis not of Shuliabad, presi- 1 R.I C. Ma. Doc. dency of Bengal, a town a mile to the right of the route from Dinapoor to Ghazeepoor, 59 miles? W.: of former, 40 E. of 'Garden, Tables latter. It has 209 houses,³ and, assuming the usually received Buchanan, average of five inmates to each, the population appears to be Survey, ii. 418. about 1,000. It is the principal place of a pergunnah of the same name. Lat. 25° 32', long. 84° 11'.

BHOKAREREE, in the British district of Muzuffurnugur, BIC. Trigon. heutenant-governorship of the North-West Provinces, a village Garden, Tables

* Perhaps Baghpur, or "Tiger Town." The surrounding country is Mundy, Sketches remarkably infested by tigers."

of Routes, 196.

Oudh, 119.

Routes, 54. Vpper India, s.

E I.C. Ms Doc. Surv in India, 1.123, on the route from Moradabad to the town of Muzuffurnu and 14 miles E of the latter. It is situate near the ri bank of the Ganges, in a country partially cultivated ! road in this part of the route is bad. Distant N W fi Calcutta 942 miles. Lat. 29° 80', long 78°.

BHOKUR -See KERIALL.

BHONGAON,¹ the principal place of the pergunnah of same name, an two British district of Mynpooree, heutena governe ship of the North-Western Provinces, is on the rofrom Futtebrurh cuntonment to that of Mynpooree, and set mdes² E. of the latter. It has a bayan, and "the remains⁴ a mosque, berpeaking the once respectability of the place," a is well supplied with water. The road in the part of the rot is good, the country level, open, and how partially cultivate Lat 27° 15′, long. 79° 4′.

BHONTA,¹ in Ray votana, a term in the native territory Godwar,² distant SV⁺ from Armeer 91 miles. Lat. 25° 3 long. 73° 39'.

BHONTEE — A to The Control India, in the native sta of Jhanne, distant W. from Sharsee 31 miles. Lat. 25° 20 long 78° 11'.

BHOOJ.—""he capital of the native state of Cutch, a tow situate at the base of a "ortifies hill, and containing abou 20,000 inhabitants. Make rise observes, nat "the town when viewed from she porth, has an imposing appearance; an the number of white buildings, mosques, and pagodas, interspersed with plantations of date-trees, give a stranger an ide of the respectability of the town, which is removed on enterinrise gates." A Chinese appearance is communicated to the respect which is a castle of good masonry, by a coat o ensmel which is spread over the cupolas and roofs. A larger tank has been excavated to the west of the city. In 1819 dreadful earthquake took place, which destroyed the fort and principal buildings, and occasioned great loss of life." Lat 23° 13', long. 60° 44'.

BHOOM.—A town in the native state of Hyderabud, or dominions of the Nizam, distant N.W. from Hyderabad 200 miles. Lat. 18° 29', long. 75° 42'.

BHOOMPOORA.--- A town in the native state of Gwalior,

¹ E I.C Ms. Doc. Thorn, Mem of War in India, 852.

² Garden, Tables of Routes, 17t ³ Archer, Tours 19 Northern India, 1. 53.

¹ E.I.C. Ma Doc ² Walker, Map 1 India.

E I C. Ms. Doc.

Trans. Lit Soc. Bombay, 217.

² Clune, App. **to** Itine**rary**, 63.

EIC Ms Doc.

1

FIC Ms. Doc.

⁴

or possessions of Scindia, distant W. from Gwalior 49 miles. Lat. 26° 23', long 77° 30'.

BHOOMUII, in the British district of Mozu-Turnuggur, lieutenant-governorship of the North-West Provinces, a town, the principal place of the pergunnah of the same name, situate in lat. 29° 16', long. 78-

BHOON, in the Butish Istrict of Gurwhal, licutenant- E.I.C. Me. Doc governorship of the North-West Provinces, a town 38 miles S. of Streenugur, and 41 miles W. of Almora. Lat. 29 44, long. 79° 1'.

BHOONAGEER, ' or BHUNGIR, in the territory of Hy- 'EIC. Me Doc. derabad, a town ut the south-west bass of a mount...n,2 distant "Trigonometrical Survey Map. N E from the city of Hyderabad 32 miles. Close to the westward of it is a tank of considerable size, and in the same direction beyond the tank extends a well-cultivated, populous country Lat 17° 30', long. 78° 58

BHOUNG PAR L-A pergunnah or district of Sinde, in Correspondence the vicinity of Mubruleote. It centains inteen villages, and 415, 501, 567. when suly t to the Talpoor ameers of h hverpo a yielded an annial revenue of 60,000 rupees. This territory had been wrested by the ameers from the khan of Brawl poor, but in the beginning of 1843 the British authorities in Sinde transferred it to Mahomed Bhawl Khan, the reler of Bhawloor, as a reward for his zealous and long-tried friendship. The principal place, Bhoong, is surnate on the left bank of the indus, in lat. 25° 21', long 19° 50'. +

BHOORA - A town in the matter state of Nagpoor, or the BIC. Ms. Doc. rajah of Berar's territory, distant N & from Nagpor 85 nules. Lat. 21° 50′, long. 80° 17′.

BHOORPAH, in the British district of Kumaon, heutenani- EIC M. Doc. governorship of the North-West Provinces; a village in the surv. Bhotia subdivision of Juwahir, on the route to Hundes, and 17 miles S. of the Juwahir Pass. It is situate on the left bank of the river Goree, which runs 140 feet below, and is crossed by a bridge close to the village. , Elevation of the village above the sea 10,836 feet. Lat 80° 22', long 80° 13'.

BHOORS PEAK, 1 int Sirmoor, a summit of the lower sait-Hodgson Himalayas, commanding an extensive prospect. On the top is and Herbert, a small Hundoo temple. Elevation above the sea 6,439 feet,⁴ of Himalsya. Lat. 30° 46', long. 77° 12'.

BIC Trigon.

. BIC. Ms Doc. Mundy, Sketches in India, i. 220.

BHOOSKEE, in the British district of Patna, presidency of Bengal, a town on the route from Bhagulpore to Patna, 15 miles S E. of the latter. Lat 25° 27', long 85-27'

BHOOSNI GRA, in the British district of Allygian, heutenant-governorship of the North-West Provinces a value on the route from the city of Agra to Adventhe cantonment, 28 $n_{\rm ext}$ s¹ N. of the former. The oad in this part of the route is excellent, the orientry highly cultivated — Lat. 27° 34', long. 78° 6'

BHC "AL -A native state in Malwa, r sidency of Bengal, haver the political superintendence of the Fovernor-General. It show led on the north by Galance, or the possessions of Schull, and the British district of Bairseah; on the north-east and sour case by the Saugor and Merbudds territory; on the south-wen by the possessions of II dkar ar I of Scindia, and on the nor h-west by Scindia's districts and Omutwarra It hes between lat 22° 32' and $2 \neq 46'$ and long 76° 25' and 78° 50'; is 157 miles in length from that to wort and 76 in breadth fr m'north to south. The area is estimated af 6,761 square miles? The extreme s . . . in part of the factory is a portion of the valley of the N condus, from which F ver the ground rises northward to the Vielay, range. The greater part of Blanal hes on the other FL of the range, and is a table-land as ming northward from the The range holds a direction from a sth-east to Fouth-w.** The encome to be little processe mu nation as to it he dit but the el vations above the sea of a me peak near Raysen is something more than 2,500 From the general inclination of the country towards the feet north, most of the rivers flow in that direction; but a few of no great size fin I their way through the gorges of the Vindhya to the Norbudda That great river touches ch the territory in lat. 25° 2', long. 75° 43', and flowing in a south-westerly direction, forms the south-east boundary for about 134 miles, passing from it in lat. 22° 33', long, 77° S'. It is navigable⁴ from Hosungabad downwards towards Hindia during the rains. The Dhasan, a tributary of the Betsa rises in the north-cast corner of the territory, through which it holds a course probably not exceeding ten or twelve unles. The Betwa, rising twenty-eight miles south of the town of Bhopal, flows in a direction generally north-easterly, and receiving the small river

¹ Garden, Tubles of Routes, 4

E.I.C. Ms. Doc.

1 E.I.C. Ms. 1 .c

³ Trig Surv. Report.

⁹ As. Res. will. 52—Coultherd, on the Trap Formation of the Saugor District.

⁴ Journ. As. Soc. Beng. 1844, p. 499 —Shakespear, Note on the Navigation of the River Nerbudda.

Bes, descending from the tank of Bhopal, crosses the northern frontier of the country into the Gwahor territory. It is probably little more than a great torrent during its passage through the territory of Bhopal. The length of its course The Parbutti, rising at the therein is about fifty miles. western end of the territory, twenty miles from the town of Ashta, and flowing north-east about thir , unles, there becomes the boundary for about forty-five miles in the same direction, and then passes into Gwalior The Newry, which rises a few miles south-west of Ashta, flows acress the western extremity, in a direction from south to north, for about twenty miles, and passes into the Gwahor territory. The country does not appear to contain any natural lakes, as the tanks at Bhopal are obviously artificial. : 1

The prevailing geological formate n app are to be trap⁵ over- • As Res. with lying saudstone. Minerals are tow and unanportant. Coal 61-Coulthard, may, perhaps, be found in the southern part of the territory Formation of the near the forether, as it is abundant in the Saugor a id Nerbudda district of be British government - Red Luthy iron-ore⁶ is # 14. 70. found in several places, but is of poor mainty. Rock salt is met with in the vieimity of Bling al Water seems abundant. "Whether a will be such in the i p or the sandstone," 7 16 66. the water is always found at a very easy distance. It may often be come upor, even daring if e dry season, without three feet of the surface, in the valleys momentimes it will be as low as twen live feel, whilst the modula is about twelve, and from that to filteen," From this even unistance, and the fertility of the sou (probably a disintegrated trap), the country is productive, and provisions abundar t rid chap -

A considerable portion of the population, as well as the nawaub or sovereign, are of Paisn interage, descended from a colony settled in the territory in the time of Aurungzebe.8 sutherland, With these are intermixed Patans who have more lately Relations, 124. migrated from Rohilcund; and in the town of Bhopal and some Prinsep, Trans. in others are many of the Borah tribe," or commercial Maho- Malcom, medans, who have migrated from Guzerat. - The great mass of gentral India, the population, however, is Hindoo, comprising Brahmins, Rajpoots, Soodars, and some other lass-important and less easily defined denominations, as well as the hill tribe known 1 Bengal and Agra as Ghonds, who are believed to have been occupants of the Guide, 1642, vol. ii.

Sagar District

country at a period antecedent to the appearance of the whom they now share it. If the relative density of the lation be taken at the rate assumed by Malcolm for India generally—ninety-eight² to the square mathematication gate will amount to 662,872.

Bhopal is ruled by a covereign having the taue of but his power appears to be in some a meet his ted government, according to Sutherland,³ is more of a i rm than any other Blahomedan government in India principles which govern the Affghan councast of Cast

very neart of India." The revenues of Bhopal were in 1790 estimated at of rupees (100,0001.), but at a subsequent period, whe ratta deprodations and encroachments were at their heig sank as low as one lac (10,0001.) In 1820 they were of at use lacs, and in 1848 they had reached twenty-two 220,00014

having infused themse...s into this small colony planted

The principal routes are, 1. from north-east to sout from Singer,⁵ through the tewn 'f Bhopal, a Mhow; north to south, from Bhiles to Hosingabad, and the Narrowe; 3. from south-east to sorth-west, from Hosin to Normuch; 4. from east to west, from Jabbu'poor, t Hosingabal, to Mhow.

The principal towns-Biry al, it is capital, Islamnagar, Scher, Rus-n--are noticed under their respective names alphabetual arrangement

In the earliest recorded period, the present territ Blopal was divided between Malwa and Goudawoa, the mon boundary⁶ passing through the town of Bhopal, an of which was in the form + territory, the other with The existing state of Bhopal was founded by Dost Mahi Khan, an Affghan adventurer, who having obtained the g ment of a district in Malwa by the favour of A rung succeeded, in 1723, in expelling several Hindoo prope Thereupon he fortified the town of Bhopal, built for hi dence the fort of Futtyghur adjoining it, and on the de Aurungzebe he assumed the title of nawaub. In 1778 the British army, commanded by General Goddard mi across⁸ the greater part of Hindostan, the state of I

⁹ Central India, ii. 229.

³ Sketches, 127.

⁴ B.I C Ms Dec. Statistics of Native States.

⁵ Garden, Tables

of Routes, 258.

⁸ Malcolm, Central India, h. 483.

7 Id. 1, 850.

8 Id 366

s the only Indian power which manifested a friendly spirit, ? • Sutherland, d in 1809, when another British expedition, commanded by Sketches of Relaoneral Close, appeared in that part of India, the nawaub of iopal earnestly, but in vain, petitioned to be received under ntish protection. "The slege of Bhopal, 1 which followed in 1 16 125." 13, by divisions of Sciudia's and the Nagpore army. amount- Malcolin, Central India, i 396-410. ing to fifty or sixty thousand men, is one of the most remarkable in later days; and the conduct of the chief, who garrison at the commencement of the siege did not exceed clubt or ten thousand men, is the theme of praise and the addication of the Mahomedans of India." The sidge lasted nine months, and after it was suised the state appeared destined to enjoy but little repose. In the same year a movement by the descipline + Mahratta battalions of General Baptiste was dire ted against Bhopal; but the medicated attack was abandoned, and it is believed through the intervention of the British government * Prinsep, Trans. These friendly offices kd tue way to the treaty of 18193 Most et seq of the articles of this treaty are of the paral character,-pro- "Treates win Native Powers, tection by the British government, and usknowledgement of its 1 635. supremacy by that of Bhopal, with an understanding for subor dinate co-operation. By the last article excepting that formally announcing its condusion, and containing the agregement for the ratification, the British government, on account of the zeal and fidelity of the vawaub, gratuite isly bestawed on him in perpetuity the distant of Ashta and four others. These districts, which had been taken from the Peis'iwa, were of considerable value The prince will whom this treaty was negotiated live ! but a short time after its conclusion, having met his death from a pistol accidentally discharged by a child His nephew, an infinit, was therein on declared his successor, and betrothed t the infant daughter of the deceased prince. An attempt subsequently made to disturb the succession was put down by an intunation that the British government was prepared to maintain his claim, if necessary, by force "During, the minority of the prince," says Sutherland,4 " the form of " statches, ut admunstration was somewhat remarkable. The widow of the supra, 127. late nawaub was considered the head of the administration : the other influential persons being a Mahomedan, a Hindoo. and a Christian." Of the last Sir John Malcolin thus speaks ; - "Shahzed Musseah," or Belthazzar Bourbons, with whom I 1 400.

in India, i. 235. ³ Treaties with

⁵ Central Indua,

am well acquainted. This person, who is an able me brave soldier, is the descendant of a Frenchman call boun, who had come to India in the time of the Akber."

By the treaty of 1818,6 article s v, it was stipulated state of Bhopal shall furnish a contingent of 600 h 400 infantry, for the service of the Linch gov , 7 sutherland, Y28. In 18242 an arrangement? was effect i, by which portions of the contingent were alter d to 300 cav 673 infantry, with two six-ponucers manned by two This change was made with the view of oper ners an in-fucements for allowing the surce to be placed European convuland. According to the litest retu contraight at present consists of three floors of caval bering 259 men; six companies of in intry, 522 men eight art-flerymen, and four European willicers. In ade the contingent, the military force at the d-posal of th inclusive of the quotas of the jaghtredure, or foundal ch consists of 4,246 men" c all arms of the s rvice.

> In 1827 a new dispute arose The nawsub had atte ego when he might expect to be a latted to the unre exercise of his authority, but the begum (widow of t hawaub) refused to surrender it, on the ground, that hight of the claimant resulted from her adoption of cmained in abeyance during her life. She also ref function his maniage, with her daughter, and decla betrothal void, assigning a reason not necessary to discussed The British government expressed an opt favour of the claim of the young nawaub, and in oppor fliat of the begum, but did not attempt to enforce its v the only arguments which seemed likely to be effective results were, that the begun triumphed, and the ence a but now rejected heir, was compelled to forego his pret both to the government and to the begum's daughter, ing them in favour of a younger brother. When th candidate attained an age to assert his claims, the appeared as unwilling to yield to them as to those of the tunate aspirant who had preceded him. On various pl postponed the intended marriage of the prince wi daughter, and was evidently determined to retain him

⁶ Treaties with Native Powers. 1. 686.

6 E.I.C Ma. Inc. Statistics of Native States

possible in a state of publiage. The marriage, however, at th took place; but this event wrought no change in the ings of the begum, or, if any, it was that of inflaming her nosity towards the young nawaub. The contest for power tinued until the ultimate mede of arbitration was resorted and the collision ended in twour of the nawaub. Under prince an additional sum was set apart for the support of contingent. But his reign was brief, and on his death the cession passed to his daughter, a child only six years of , her future husband being regarded as the eventual ruler Bhopal. A regency was of course appointed, and was subuently replaced by another, including the begum, under ich various useful reforms have been effected.*

BHOPAL 1 +-- The minupal place of the furritory of the 'BIC Ms. Doc. ae name. The town is surrounded by a wall of masonry 2 * As Reg ii. 290 but two miles in corners within which is a fort also of sonry, but all much dilapidated. Outside the town is a go k ... or commencial quarter," with wide straight streets, "As Res vi. 91 On the south- of Journ from t ana sing like appearances of decay st of they town, and on a huge solid rock, is a fort calle. Agra to Oujen. ttygues, having a rampart of masonry wil's square towers Central India, much d inpidated, it migh the residence of the nawaub, the 'ereign of the state. On the south-west of the fort is a lake' out ious; miles and a half in length, and a mile and a had bread.", and on the last of the town another, two miles m igth. Both appear to be artificial, yet have considerable pth, and abound⁶ m ash and alligators. From the former ues the Bess⁷ river from the latter the Patr. Bhopal is seat of the Britah political residency 8 "The place is said have derived its name⁹ from its Rajpoot founder, the mster to the celeorated Hindoo rajah Bhoj. Being noted ' its fine tank, it is often denominated Bhopal Tal,§ or opal's Lake. Distant E. from Oojem 105 miles; S.W. from

The historical notice of the Bhopal administration is given upon the hority of the Political Dispatches to India, dated 27 May, 1835; March, 1836; 5 January, 1838; 17 August, 1838, 26 January, 1842; May, 1845; 21 February, 184"; 31 July, 1850; 18 June, 1851.

· Bopai and Bopaul of Rennell.1

A writer in the Asiatic Res. vi. 31, says mx miles

Tal, "pould, or small lake," '

¥, 'n

-Hunter, Narrat. H. 483

* Id. 1b.

⁶ Tieffenthaler, Jeachrelbung vo Hindustan, 1 251. 7 Malcoim, ut lupra. . Bengal and Agra Guide, 1842. vol ii. part 11. 76, ⁹ Malcohn, ut 4 19 supera, i. 12. As. Res. vi. 31.

¹ Mem of Map of Hindoostan, 132.

¹ Shakespear, Dict. col. 484.

am well acquainted. This person, who is an able man and brave soldier, is the descendant of a Frenchman called Bour boun, who had come to India in the time of the empero Akber."

⁶ Treaties with Native Powers, i. 685.

7 Sutherland, 128.

By the treaty of 1818, article s v, it was stipulated that the state of Bhopal shall furnish a contingent of 600 horse and 400 infantry, for the service of the British government In 1824, an arrangement? was effect i, by which the proportions of the contingent were altered to 300 cavality and 673, infantry, with two six-pounders manned by twenty gun-This change was made with the view of operating as ners an inducement for allowing the force to be placed under Europe in consuland. According to the intest returns, the contingent at present consists of three troops of cavalry, numbering 259 men; six companies of infantry, 522 men, fortyeight art 'lerymen, and four European whiteers. In addition to the convingent, the military force at the disposal of the state, me usive of the quotas of the page reduce, or foundal chieftains, consists of 4,246 men⁸ c all areas of the service.

⁸ B.I C Ms. 1><. Statistics of Native States

In 1827 a new dispute a cose The nawaub had attained an rge when he might expect to be a latited to the unrespected mercise of his authority, but the begum (widow of the late lawaub) refused to surrender it, on the ground, that as the sight of the claimant resulted from her adoption of L m, it ismained in abeyance during her life. She also retired to function his marriage with her doughter, and declared the betrothal void, assigning a reason not necessary to be here The British government expressed an opinion in discusse d fevour of the claim of the young unwaub, and in opposition to flust of the begum, but did not attempt to enforce its views by the only arguments which seemed likely to be cflective. Tho results were, that the begun triumphed, and the ence adopted, but now rejected heir, was compelled to forego his pretensions both to the government and to the begum's daughter, resigning them in favour of a younger brother. When this new candidate attained an age to assert his claims, the begum appeared as unwilling to yield to them as to those of the unfortunate aspirant who had preceded him. On various pleas she postponed the intended marriage of the prince with her daughter, and was ordently determined to retain him as long

possible in a state of pupilage. The marriage, however, at ngth took place; but this event wrought no change in the elings of the begum, or, if any, it was that of inflaming her imosity towards the young nawaub. The contest for power mtinued until the ultimate mule of arbitration was resorted , and the collision ended in twoir of the nawaub. Under his prince an additional sum was set apart for the support of ie contingent. But his reign was brief, and on his death the accession passed to has daughter, a child only six years of ze, her future husband being regarded as the eventual ruler f Bhopal. A regency was of course appointed, and was subequently replaced by another, including the begum, under thich various useful reforms have been effected.*

BHOPAL 1 +- The minupal place of the ferritory of the 'ELC MS. DOC. ame name. The town is surrounded by a wall of masonry 2 * As Reg. al. 290. bout two miles in circuid within which is a fort also of assonry, but all much dispidated. Outside the to-n is a arge gunge or commentat quarter," with wide straight streets, "As Rea vie SI ut manifesting like appearances of decay On the south- ef Journ from vest of the town, and on a huge solid rock, is a fort calles Agra to Ougein. futtygurh, having a rempart of masonry will source towers Central India, Il much dilapidated, it ugh the residence of, 'o nawaub, the povereign of the state. On the south-west of the fort is a lake' ' id. ib about four i miles and a half in length, and a mile a d a half in breadth; and on the jast of the town another, two miles m length. Both appear to be artificial, yet have considerable depth, and abound⁶ in ash and alligators. From the former "Tieffenthaler, issues the Bess⁷ river. from the latter the Patra Bhopal is the seat of the Brituh political residency 6 The pluté is said to have derived its name⁹ from its Rajpoot founder, the Bengal and minister to the celeorated Hindoo rajah Bhoj. Boung noted for its fine tank, it is often denoministed Bhopad Tal, 8 or Maicoln, ut Bhopal's Lake. Distant E. from Oojein 105 miles; S.W. from supra, i 12.

* The historical notice of the Bhopal administration is given upon the authority of the Political Dispatches to India, dated 27 May, 1835; 23 March, 1836 ; 5 January; 1838 ; 17 August, 1638 , 26 January, 1842 ; 21 May, 1845; 21 February, 1849; 31 July, 1860; 19 June, 1851.

+ Bopal and Bopaul of Rennell."

1 A writer in the Asiatic Res. vi. 31, apys ma miles

§ Tal, "postd, or small Lake,"

-Hunter, Narrat. 8. 483

Beschreibung von Hindustan, L 201. 7 Malcoim, ut

Agra Guide, 1842, ul ii, part ii,

As. Res. vi. \$1.

¹ Mem. of Map of Hindoostan, 132.

1 Shakespear Dict. col. 484. Saugor, 100 ; S.W. from Allahabad, 325 ; S. from Agra, by Saugor, 335; N.W. from Nagpore, 185; N.W. from Calcutta, by Sambulpore and Nacpore, 790. Lat 23° 14", long. 77° 33'

I E LC Ms Doc. ² Garden, Tables

of Routes, 291

BHOPALPOOR. -A town of Omutwarra, in Malua tributary to Scindia, situate on the route from Neemuch to Saugor, 157 miles² E. of former, 149 W. of latter. It is situate, on the right or east bank of the river Newuj, and appears to have been a British cantonment, subsequently done away with as Garden styles it "old cantonment" Lat. 23° 44'. long 76° 56'.

' HOPAWAR,¹ in the territory of Gwahor, or possessions of 5 adia, a ruinous town containing about 130 houses. It is held by the petty rajah of Amjerrah, who pays² an annual tribute of 2,000 rupees. Distant S.W. of Oojein 64 miles, S W of Gwalior 330. Elevation above the sea 1,5363 feet. Lat 22. 35', long, 75° 1'.

BHOPRA, in the British district of Hydrabad, province of Schude, a town on the left bank of the river Seer, 42 miles S.E of Tatta. Lat. 24° 12', "nong 68" 19'.

BHOPRA .- See BAPOORUR.

BHORANEE.-A town in the Repoot state of Joudpore, distant S.W. from Joudpore 56 mBes. Lat. 25° 37', long. 72 43'.

BHORASO,1 in the native territory of Gwaltor, a considerable town on the left or west bank of the river Betwa,² facing the town of Koorwaee, on the opposite bank. Lat. 24° 8', long 78º 1'.

BHOREE .-... A fown in the native state of Nagpoor, or raich of Iserar's dominions, distant 5, from Nagpoor 15 miles. Lat. 20° 56', long 79° 3'.

BHORE GHAUT, in the North Conress, or collectorate of Tannah, presidence of Bombay, a pase through the ghauts on the route from Bonibay to Poona, 40 miles & E. of the town of Bombay and about the same distance N.W. of the town of Poona. It was considered the key of the Deccan in the early wars of the East-Lodia Company with the Mahrattas of Poons; and in 1781, General Goddard, under such an impression, proposed to fortify it;⁴ but the proposal fell to the ground, heing disapproved by the governor and council of Bombay. The pass is now traversed by an excellent road connecting the cities 12

EIC Ms. Doc

² Malcolm, Central Ind's u 488 ⁸ Id n 348

E.I C Ms. Doc

1 E.I C. Ms. Doe,

⁹ As Res vi, 28-Hunter, Narr of Journ from Agra to Oujein

E I.C. Ms. Doc.

1 Duff, Hust of Mahrattas, ii 439

E.I C. Ms Doc.

BHO.

if Bombay and Poona Sir John Malcolm, to whom the merit ' if this work is due, observes, " It' is impossible for me to give Select Committee ts correct idea of this splendid work, which may be said to) reak down the wall between the Concan and the Deccan - It will give facility to commerce, he the greatest convenience to 1832, i. Public, ; troops and travellers, and lessen the expense of European and P 114, vol iv other articles to all who re-de in the Deccan" Tolls are i levied at this pass according to rates prescribed by law, and vin or iss which are to be limited to the amount necessary for keeping is July, 1859 the road over the gheat in good repair.3 Lat. 18° 48', long. Frond of India 73º 24'.

BHOREKPOOR, in the British district of Furruckabad heutenant-governorship of the North-West Provinces, a town on the route 1. om Etawa to Futteligurh, and 14 miles² S.W. of the latter. The read in this part of the route is very ba'; the country fertile and highly cultivated.3 Lat. 27° 12, lon 3. Archer, Tours, 79° 34'.

BHORUIL, in the British district of Gongain, lieutenan. #10. Ma. Doc. governorship of the North-West Travincis, a time on the route from Dely to Rewaree, 35 miles SW of the former. Lat. 28° 17', long 70 54'.

BHORUNPOOR, in the British district of Ghazeepoor, 'BLO Ma Doe. heutenant-governorship of the North-West Provinces, a town on the left # bank of the Janges, 522 miles * N.W. of Calcuita * Garden, Tables by water, or if the Sunderbund passage he taken, 899; or 181, 163. by land, 425; E. of Ghrieepoor cantonment, 50. Ist. 25° 45 long 84° 83'.

BIIOTAN.1-A native territory on the north-eastern frontier 'BLC Ms. Doc. of Bengal, situate among the mountains forming the southern alope of the Himsl yas. It is bounded on the forth by I hibet, . on the east by tra- + inhabited by uncivilized mountain tribes; on the south by the British districts of Assam and Goulgara, and by the native state of Cooch Behar; and on the west by the native state of Sikkim. It extends from lat. 26 18' to lat. 29° 2', and from long 88° 32' to long. 92° 30'. Its greatest length from east to west is 230 miles, its breadth 120, and re contains an area of 19,000 square failes.

Little appears to be known regarding the political existence * In the surveyor-general's map it is erroneously set down on the right hank and consequently in British district Shahabad

⁸ Appendix to Report from of House of Commons on Affairs of the East-India Company, Aug. vernment of India, u of 1897, and Bombay Pub Disp. N. wapaper. July. 1859, p. 428. 'EI.C Ms Doc.

² Garden, Tables of Routes, 157.

ii, 23

² Treaties with Native Powers Pemberton, Report on Bhotan, 84.

⁹ India Pol. Disp. 11 May, 1841. Id. 20 Jan 1842. Id. 6 Oct. 1852.

Garden, Tables of Routes, 68.

the territory of Cooch Behar being invaded and ravaged by the Booteahs, its ruler had recourse to the British opvernment for military aid, which being granted, the Boot, ahs were expelled, pursued, and attacked within their own dominions. The Bootealls in their turn solicited the mediation of the authorities of Thibet, who, proposing a cessition of hostilities, a twaty of peace was in 1774² concluded between the British and the rajah of Bhotan. From this period little intercourse arm are to have taken place with Bhotan, until the occupation by the British of Assam. In the interim, the Booleahs, taking advantage of the weakness of the native government of Assam, had seized upon several tracts of low lands lying at the foot of the mountains, called Dooars or Pasws; and these were used as fae nieans of committing depreditions within the British territories. The mission of Captair Pemberton, for the purpose of putting an end to these gristances, having filled in its object, and all other means of obtaining redress and security proving alike, un-use assful, it became necessary to attack the Dooars, and measures were accordingly then, by which they were brought under British management."

BHOTIYA COOSY.—One of the principal tributaries of the river Coosy. It rises on the southern face of the main Himalaya range, about lat. $28^{\circ} \pm 3'$, long. $86^{\circ} 15'$, and flowing through Nepal in a southerly direction for 100 miles, fulls into the San Coosy about lab. $27^{\circ} 28'$, long. $85^{\circ} 41'$.

BLOUNRAHA, in the British district of Bareilly, lieutonant-governorship of the North-West Provinces, a village on the wate from the town of Bareilly to Sectapoor, and 17 miles S.W of the former. It is situate on the right bank of the river Gurrà, the bed of which is 2-70 yards wide, and fordable from November to June; the depth of water in that interval being usually about two feet. After the rains have set in, the passage must be made by ferry. The road in this part of the route is good; the country open, fertile, and cultivated. Lat. 25° 18', long. 79° 49'.

¹ E I.C. Ms. Doc.

² Garden, Tables of Routes, 144. BHOUPURUH,¹ or BHOPERA, in the British district of Meerut, lieutenant-governorship of the North-West Provinces, a village on the route from Delhi to the town of Meerut, and nine miles² N.E. of the former. The road in this part of the

BIIO.

puts is good; the country open and partially culturated. Lat. 18° 42', long. 77° 24'

BHOUROOPUOR, in the British district of Mirzapoor, BIC. Ms. Doc. i jeutenant-governorship of the North-West Provinces, a village in the right bank of the Ganges, 38 miles N W. of the city of Mirzapoor, and higher up the stream; 758 N.W. of Calcutta by water, or 935 is the Sunderbund passage be taken. Lat. 1 25° 12′, long. 82° 15′.

BHOVANI -- A river taking its re-e amongst the southern purs of the Koondah group of the Neilgherries, about lat. 11° 15', long. 76° 4'. At the Madour, or Shoondaputty Ghaut, it receives a considerable tributary, and swelling into a large stream, continues an easterly course, and forming a junction with the Moyau near Danaskencouts, it flows into the Cauvery near the town of Bovanikudal, after a course of about 120 miles.

BHOWANEEPORE, in the British district of Purne h, BI.O. Ms Doe, presidency of Ben, al, a to an tive niles from the right bank of the Coosy river, 50 miles S W. of Purteah Lat 2" "", long. 87° 9'. 计数

BHOWANELPORE 1-One of the southern suburbs of PEIC M. Doc. Calcutta, and the locality of the asylum in which losticate European and country-born lunatics are mainter und at the expense of government. In sanctioning the stablishment of a new public asylum of this character, the home authorities have suggested the select on of a more convenant and salu-⁹ India Public brious site for the building * Lat. 22° 31', long 88° 25'. Disp 23 March,

BHOWANNY .--- See BHEWANNEE.

Bengal and Behar.

BHOWAPAR, * in the British district of Gornekpore, * B.I.C. MS. Doc. heatenant-governorship of the North-West Provinces, a fown, the principal place of a pergunnah, ou the eastern route from Azimgurh to Goruckpore cantonment, 53 miles2 N. of the *rables of Routes, former, 12 S. of the latter. It is situate on the river Baptee, " here crossed by ferry * There is sufficient encampingground for a regiment, and supplies may be obtained. Buchanan," in his report, made forty years ago, states, " Bhowapar, s Survey of where the office of police stands, contains 125 houses, huddled Eastern India, together, and buried in a thicket, the remains of a hedge by

* Erroneously named, Bellipar in Garden, t and in Tassin's great map of I Tables of Routes.

1858.

11. 874.

57.

which the town was defended"' It has a market; and, allo ing six persons to each house, the population appears to 750 'Lat. 26° 40', long 83° 20'.

I E.I.C. Ms. Doc.

BHOWDA,¹ or BHOURA — A jaghire or feudal dependen of Colapore, within the presidency of Bombay. La centre is late 26° 33', long. 73° 53'. The climate is unhearing, and a country wild and rugged, a great part being over in with the jungle. The people are hardy, and of a wallke temperance and until lately travelling through the tract was attended wi danger. A line of road, intended to traverse it, will materia conduce to its improvement. Where cultivated, the products a rice and the inferior grains. The forests supply the adjace parts with wood, which is floated down the streams after 4 mensoon. The revenue is something more than 50,000 rupee and the military force of the chief amounts to about 5 men.

⁸ E I.C. Ms Doc. Statistics of Nati.e States.

E.1 C. Ms D-

² Garden, Tables of Roates, 161.

Į.,

¹ E I.C. Ms. Dec. Transacts. of Lit Soc of Hombay, i. 200---Macmurdo, Remarks on Province of Kattiwar ³ Tod, Travels in Western India, 200. ⁴ Jacob, Report on Kattewuch 43

I E.I C. Ms. Doc.

² Garden, Tables of Routes, 1.

E I.C. Ms. Doc.

BIC Ms Doc.

BHOWGAON,¹ in the Brits¹ district of Mirzapoor, hi to int-governorship of the North West Provinces, a ville or he left bank of the Ganges, six miles² N. of Mirzaport loger down the stream; 714 N.W. of Calcutta by water 891 if the Sunderbund passage be taken. Lat. 25° 14', 14 82'-32'

"HOWNUGGUR,¹ in the British district of Ahmedda in the pennsula of Kattywar, a town near the west could the Gulf of Cambay. It is situate² on a small stream whi falls into the gulf at a few miles' distance, and is converted the tide into a good and safe harbour for shipping; and in er sequence is a place of extensive trade³ Though under t jurisdection of the British district of Ahmedabad, it w pesidence of the rang or chief of Gohnlwar, hence cal thakoor of Bhowinggur. Distance from Ahmedabad, S 1 80 miles; Bombay, N., 200. Lat. 21° 45′, long. 72° 10′

BHOWPOOR,¹ in the British district of Agra, a village, the route from the town of Agra to Jeypore, and 27 miles⁴, of the former.¹ The road in this part of the route in genera good, though in a few places heavy; the country rather fort and highly cultivated. Lat. 27° 3', long. 77° 40'.

BHOWRA.—A town in the native state of Bhopal, dista S.W. from Bhopal 44 miles. Lat. 22° 55', long. 76° 50'. BHOWREH, in the British district of Poonah, presider

I Bombay, a town on the right bank of the river Beema, 85 miles S.E of Pooush. Lat. 17 58', long. 75° 1'.

BHOWURGUBBEE.-A town in the native state of Nag- E.t.C. Ms. Doc. boor, or the rajah of Berar's dominions, distant S.E. from Nagpoor 170 miles. Lat. 19° 11', long. 80° 43'.

BHUBEEGHUR, in the British district of Allyghur, lieus B.I.C. Ma. Doc. enant-governorship of the North-West Provinces, a town with " a fort close to the left bank I the Kalee Nuddee' (east), 10 miles E. of Allyghur cantonment, 52 miles NE. of Agra Lat 27° 57', long. 78° 18',

BHUDDAW UR -- Formerly the designation of a jaghire on the banks of the Chumbul, from which the rajahs of that hame derive their title. During the disastrous retreat of Colonel Morean' before Holkar, u. 1804, the chief of Bhuddsynr 1 De Crus, Fol. afforded valuable assistance to Lord Lake's division; and in Relation, 1. acknowledgment of past services, the family hold several gra to of rentsfree land in the district of Agra. The present ch If, being a minor, is a ward of the British government, unser whose arrangements a suitable education is being bestoped upon the young prince."

BHUDDUR, 1 or PUDHOR, in Sichind, & town thirty- x 'ELC Ma Doc. miles from the left bank of the Sutlej It belongs to a S.h chief, who has been deprives of independent author ty in casequence of non-performance of feudatory oblightons; and sith the annexed territory, yields him an annual revenue esti- " Bengal and Agra mated at 3,0001.ª Distant N.W. of Calculit, by way of Delhi, a part i 281 1,060 miles.³ Lat. 30° 27', loss. 73° 19'

BHUDLEE.-A town in the pennsula of Kattywar, or E.C. M. Doc. terniory of the Guicowar, under the political management of the presidency of Bombay, distant S E. from Rajkote 46 miles Lat 22°, long. 71° 30'.

LAUDOEE, in the British district of Mirsapoor, heutenant- B.I.O. Ms. Doc. govern rship of the North-West Provinces, & town 20 miles . N from Mirzapoor, 29 miles W. of Benarce. Lat. 25° 29, long. 82° 38'.

BHUDOUSA, the principal place of the perguanah of the ELG ME Doc. same name, in the British district of Banda, lieutenant-governorship of the North-Western Provinces, & shall town situate on the Bhagee, a tributary of the Jumna, 31 miles S.W. of the right bank of the latter river, 25 miles SE. of the town 17

⁹ India Pol. Disp. 1 Dec 1847.

Ounde, 1642, vol. Garden, Tables of Rontes, 171.

of Banda, 80 miles W, of Allahabad. Lat. 25° 15', long 80° 42'.

I B I.C. Ms. Doc.

³ Garden, Tables of Routes, 94. BHUDOWLEE,¹ in the British district of Mirrapoor, lieutenant-governorship of the North-West Provinces, a town on the right bank of the Ganges, on the route from the cantonment of Mirzapoor to that of Benares, six miles² N E. of the former, 21 S.W. of the latter. The route here crosses the river by ferry; and at season of low water there is about a mile of heavy sand to pass in the bed of the roter. Distant N W from Calcutta by water 705 miles. Lat 2.5° 13', long. 82 40'

E.I.C. Ms. Doc.

Bal CDRUCK, in the British district of Balasore, presidency of Bengal, a town on the route from Balasore to Cuttack, 41 miles S.W. of the former. Lat. 21°, long. 86° 35'.

1 E.I C. Ms. Doc.

² Garden, Tubles of Routes, 49.

¹ E.I.C. Ms Doc. E.I.C. Trig. Surv.

⁹ Preser, Tour to Himalaya, 52.

³ De Cruz, Pol. Relations, 112-329. Bengal and Agra Guide, 1841. WITTIWAS.¹ in the British district of A^{**}_{JK} why, heutenantgovernorship of the North-West Provinces, a value on the route from the cantonment of Mynpoores to that of Allygurh, and 3 \pm failes? S.E. of the latter. It has water from wells, and supplies may be obtained from the surrounding country. The road in this part of the route is good, the country open and perially cultivated. Lat. 27° 38', long. 78° 35'.

BHUJEE, or BEEJEE, a small hill state, is bounded on the north by Sooket, in the Punjab, from which it is separated by the Sutlej; on the vast by the petty chieftainship of Goond, tributary to the state of Koonhal; on the south by Kothee Dhami and a detached district of Pateeala; and on the west by Shagul It is about twenty ailes in length from east to west, and seven in its greatest breadth from north to south Its srea is about seventy miles, its centre lying in about lat. \$1° 13', long. 77° 16'. It is a long narrow strip of land, extending along the left bank of the Sutley, and up the declivity of the mountaine which rise south of that river. I'reviously to the invasion of the Goorkhas, is was one of the twilve lordships' occupying the country between the rivers Tonse and . Sutlej; and on the expulsion of those aggressors, was by the British government conferred on the present family. It comprises³ ten pergunrahs, having a population, estimated, perhaps too highly, at 25,000, and a revenue of 3,000%; out of which a tribute of 1411. is paid to the East-India Company. _ The rana has about 1,000 armed retainers.

BHUGOO, or BHUGGU, in the Rajpoot state of Jondpore, Garden, Tables village on the route from Nagor to Bickaneer, and 22 miles of Routes, 295. N.W. of the former. Lat. 27° 27', long. 73° 37'.

BHUGWANPOOB, in the British district of Bareilly, 1d. 84 ieutenant-governorship of the North-West Provinces, a village in the route from the town of Bareilly to Shahjehanpoor, and 15 miles S.E. of the former-place. The road in this part of the route is generally good, the country level, open, and cultivated. Lat. 28° 10', long. 79° 38'.

BHUGWAN TALAO, 1 in the British district of Mirzapoor, ' B.I.C. Me. Doc. lieutenant-governorship of the North-West Provinces, a village on the route from Mirzapoor cantoonent to Saugor, 13 miles 2 Gamen, Tables S.W. of the former, 74 N.E of the latter. Supplies are scale, of Boutes, 202 the neighbouring country being viry barren.3 The route in * Jacquemont, this part is an excellent made ros l. Lat. 25° 4', long. 82° 27'. Voyage, Hi 374.

BHUGWUNPOGR, in the Batish district of Subarunpoor, BIG Ms. Doc. lieutenant-governorship of the North-West Provinces, a town Bic. Trigon. on the route from Suharunpeor to Hurdwar, and 18 miles E. Gurden. Tables of the former town. It is situate in a level and cultivated. "Routes, \$12. country, and can yield considerable supplies. Distant N.W. from Calcutta 963 miles. Lat. 29° 56', long. 'Nº 33'.

BHUGWUNTGURH,1 \$ the Rajpoot state of Jeypore, a ' ! I C Ms Doc. village on the route from Ara to Boondee, 130 miles S.W of former, 67 N E. of latter.² It is situate at the base of a hill, 'As Res vi 71. on the top of which is a fort. Lat. 26° 9', long 76° 24'

BHUKRA, in the British district of Allygurh, lieutarant- ' LIC Ms. Doc. governorship of the North-West Provinces, a village on the route from the cantonment of Allygurh to that of Mutter, and five miles² S.W. of the former. The road in this part of the "Garden, Tables route is good, the country open, with a sandy soil, partially of Boutes, 43. cultivated. Lat 27° 49', bdg 78° 7'.

BHUMAL, in Sirhind. Avillage on the route from Loodiana ' B I C. Me. Doc. to Ferospoor, and 23 miles W. of the former town. It is situate a mile and a half from the left bank of the Sutlej, in an open country, partially cultivated, and having in general a sandy soil. Distant N W. from Calcutta 1,125 miles.2 30° 56', long. 75° 82'.

BHUMREE .- A town in the native state of Oude, distant BIC Me. Doc. N. from Oude 53 miles. Lat. 27° 84, long. 82° 22'.

BHUNDELI in Sirhind, a village on the route from 'E.L.C. M. Doc. 19 c 2

Lat. Garden, Tables of Routes, 173, 225.

Journ. As. Soc. Beng. 1837, p. 172 - Mackeson Account of Wade's Voyage down the Sutlei.

⁹ Garden, Tables of Routes, 178. Boileau, Raywara, 108, 216.

BIC. M. Doc. E I.C. Trigen. Surv.

B.I C. Ms. Dec.

E I.C. Ms. Doc. Garden, Tabies of Routes, 84.

BHURHILLS, in the British district of Bareilly, heutenantgovernorship of the North-West Provinces, a village on the route from the town of Barelly to Shah hanpoor, and four miles S E. of the former The road in this part of the route is good, the country open, level, and cultivated. - Lat. 28° 17, long. 79° 83'. /

E I.C. Ms. Doc.

It is sit_ste on the left bank of the Sutlej, and seems likely soon to we swept away by the violence of the current. It is meanly built of mud, the roofs of the houses being either of the same material or of thatch. There are a few shops and a mosque, most of the population consisting of Musulman, of Rapport descent. The population is about 600 Distint NW. from ('alcutta 1,122 miles." Lat. 30° 58', long 73 35' BIIUNEEANA, in the Rappoot state of Jon. or, a small town on the route from Pekhurn to Balmers, and 22 miles \$ of the former. It is situate in a depressed tract, traversed by

a torrent, the bed of winch w devoid of water in the dry season, but in the rainy season there '- a considerable current, which was formerly collected by an unbankment, to as to form a very large tank. In 1822 !' violence of the stream mude a breach in the embankment, so that the tank was emptied, and though repaired in the following year at an expense of 400%, it was again, in 1824, rendered useless by a fresh flood, which, making its say through all obstacles, a rept over the country and destroyed a village several miles lower dow ... The tank has not since been a abundant sur, ly of good water is obtained repaired; but from twenty-four wells, most of which are twenty feet deep, and some not more than ten. if ere is a fort three vards loog And twenty yards broad, with four bastions, the whole being built of sun-dried brick. The population is about 2,000. Lat. 28° 39', long 71° 53'.

BHUNGAR, or MINUS, in Survous, a stream rusing on the east \n declivity of the Chur Peak, a lat 30° 41', long. 77° 88'. After) course of about fifteen miles in a nor b-easterly direction, it alls into the Tons, in lat. 30° 46', long. 77° 46'.

BIUNOOR A town in the native state of IIvderabad, or ¿ dominions of the Nizam, distant S.W. from Hyderabad 139 miles. Lat. 15° 39', long. 77° 6'.

BHURKHORA, in the British district of Saran, presidency

P BHU.

' Bengal, a town six miles W. of the route from Chupra to ettiah, 22 miles N. of the former. Lat. 26° 5', long. 84° 46'. BHURMSIR, in the Rapport state of Jessulmeer, a con-Bolleau, Tour in derable village in the great desert, 100 miles N.E. of Jessul- Rajwara, 187. eer. Lat. 27° 42', long. 72° 1J. BHUROKHAREE, in the British diswist Kumaon, BIC. Me Doe.

eutenant-governorship of the North-West Provinces, a fort BIC. Trigon. a the route 1 om Almora t Barelly, and 30 miles S of the mer It is rituate on the right bank of the river Bulles or fouls, which here flows to the plain down a beautiful² and ² Heber, Journ rell-wooded vallay. Elevation above the sea 1,709 feet. Lat. in India, 1, 471. 9º 15', long 79- 36'

BITUROLE .- A town in the native state of Baroda, or EIC, Ms. Doc. lominions of the Guicowar, distant N.W from Deesa 40 miles. Lat. 24° 31' long. 71° 80'.

BHURTAPOOR, in the kingdom of Oude, a town near the 'BLC Ms. Doc. northern frontier towards Nepsul. It is situate in a low swampy expanse or island, at the confidence of some large streams,* which, flowing from Nepaul, fail into the Gogra at this place. Tieffenthaler' nontions, that in his take (eighty . sos. years ago) it was surrounded by a wall. Dr' & 100 miles N. of Lucknow Lat. 25° 20, Long 81° 3' ...

BHURTPOOR, a the Watish distant of I choot, presi- BIC. No Spedency of Bergal, a town on the left bank of the ever Byar 24 miles S. of Mozufferpoor. Lat. 25 44, long, 25 32.

BI URTPORE.1-A Lative state, named from its principal ' B.I.C Ms Doc. place, and politically connected with the government of Yadia. It is bounded on the north by the British district Goorgson; on the north-eas! by Muttra, and on the east by Agra; in the south and south-west by the Bajpoot states of Kerovice and Joypore; on the west by that of Macherry or Alwur, and hes between lat. 26° 43'-27° 50', long. 76° 54'-77° 49 It is about seventy-seven miles in length from north to south, and fifty in breadth. The area is stated to be 1,078 square miles.? * Trg. Surv. The country is in general level," having an average elevation of "Calcutta Gleanabout sixty feet above the waterway of the Jumna, or probably ings of Science,

* These are described by Tieffenthaler' as arms of a river, which he 'Beschreibung calls Renar in the surveyor-general's map, the eastern branch is called you Hindustan, Kumaar; the western, Kurnalli. Buchanan? calls the streams Neaula 2 Survey of and Geruya. 21

Eastern India. 11. 200.

BHURTPORE.

700 above the level of the sea. The principal inequalities are small detached hills in the northern part, and the slightly elevated ranges which near the town of Biana form ridges. proceeding from north-east to south-west. The sandstone of which these hills are compose is thought to "belong to that great formation⁴ which o ure by extensively distributed throughout Hindostan, and which is now very generally considered identical with the usw red-sandstone formation of the English geologists. The rocks of this series, which occupy so conspicuous a place in the geology of the southern boundary of the valley of the Ganges and Jumpa, appear to be continued on with but little interruption into the Bhurtpore district, where they occasionally appear near the surface, though, generally speaking, they are hid from view by the great allovial and diluvial deposits of the Gangetic provinces. These deposits in many cases seem to occupy extensive internal valleys or basias in the above formation. In the Bhurtpore district, as in other situations, the rocks of this series are characterized by the horizonthi position of the strata, and by the total absence of inclosed organic remains. There are no partings interposed between the strata, and sections of the rocks exhibit a succe sion of huge recilinear tables piled directly the one upon the other These strata are remarkably free from voins or fissures of any kind, and contain few, if any. included minerals; and, as far a external characters go, they have all the appearance of pure chemical deposits." There are several varieties of these sandstones, one of which is of a dark-red colour, close-grained, but soft, and easily decomposed 5 Of a much better description is the salmor coloured variety, which is admirably adapted for purposes where slabe of great dimensions are required, and also for ornamental architecture. About three miles south-west of the town of Bhurtpore is a low hill-range, which has a north-east and south-west direction, with an e evation in few places exceeding 200 feet.⁶ The prevailing formations are stated to be graywacke, or rather transition greenstone and plato The slopes of the hills are strewed with stones, which consist principally of conglomerates of a ferruginous nature; and several specimens of iron and manganese ores have been found in such situations; iron-ore is indeed abundant in the belt of hills flanking the Bhurtpore district. Though it does

⁴ Calcutta Gleanings in Science, ii. 144.

 As Res. xv. 430
 —- Voysey, on the Building-stones of Agra...
 Calcutta Gleanings in Science, H. 158, 159— Bolieau, on the Sandstones Bear Agra.
 Calcutta Gleanings in Science, H. 146, 147.

BHURTPORE.

t appear that there are any deposits of either gypsum or sk-salt in this territory, the surface is v re generally covered a saline efflorescence,7 and the soil is impregnated with "Calcutta Gleantine particles to a considerable depth. The aster from the 11 145. eater part of the wells is binchish, the partion of salt Journ As. Soc. Beng 1832, p. 149 ntained in it being freque the maiderably varying from one -Everest, on three per cent. by weight. From these sources salt of Indian Baline ferior quality for ordinary use is procured. Its taste is bitter, id crystals diposited in the process of evaporation are occaonally tinged with iron. The northern part of the territory ppears to be for the most part depressed," so as to form an stensive irregular and shallow basu, bounded by low hills, nd receiving tocrents from Alwur, terminating in the juils or mall lakes of Decg and its vicinity. The order perennial treams app ar to be the Manishi⁸ in the north, a in the Balla Baber, Mem. iver, with its tributary the Gumir, in the south, but the two atter are mere rills during the dry scanin." The opuring "Garden, Tables aiffers from want of water , yet the soil, though many places of Routes, 22. andy, is rendered highly productive by the redefitig its ndustry of the inhabitation to premoting its irrigation from numerous wells, who of them very deep. Heart Heber, Joan. says, "The crops of som now on the grand were ready tous beautrial; that of cotton, though gone by, slowed mark having been a very good one, what is a sure proof f weak. I saw several sugar-mills and large pieces of ground when a the case had just been cleared. 1 He adds that the whole proseated a picture of prosperous industry superior to anythin, which he had been led to expect, or which he had seen a tim British territories since leaving the southern parts of Rohdcund. 'A far less favourable account is, lowever, given by Sleeman² of the aspect and productiveness of the territory ; * Rambles and but he appears to have believed that the unmediate vi mity of a recollections, the town of B. artypre was improving.

The country, exposed to the fury of the hot winds blowing from Rajpootana, and previously to the periodical rains, an extremely sultry climate. Thorn," describing its burning heat " Mem. of War at the end of May, compares it to "the extreme give of an mindia, sea. iron-foundry in the height of summer; though even that," he

ings, ut supra,

^{*} Hamilton ! mys, "the country from Deeg to Bhurtpoor is so low that ' Gasetteer, I. 233. during the heavy rains it may be said to be completely mundated." 28

, BHURTPORE.

700 above the level of the sea. The principal inequalities are small detached hills in the northern part, and the slightly elevated ranges which near the town of Biana form ridges, proceeding from north-east to south-west. The sandstone of which these hills are compose ; is thought to "belong to that great formation⁴ which a ure by extensively distributed throughout Hindostan, and which is now very generally considered identical with the new red-sandstone formation of the English geologists. The rocks of this series, which occupy so conspicuous a give in the geology of the southern boundary of the valley of the Ganges and Jumna, appear to be continued on with but little interruption into the Bhurtpore district, where they occasionally appear near the surface, though, generally speaking, they are hid from view by the great alluvial and diluvial deposits of the Gangetic provinces. These deposits in many cases seem to occupy extensive internal valleys or basins in the above formation. In the Bhurtpore district, as in other situations, the rocks of this series are characterized by the horizonthi position of the strate, and by the total absence of inclosed organic remains. There are no partings interposed between the straia, and sections of the rocks exhibit a succession of huge rect linear tables piled directly the one upon the These strata are remarkably free from voins or figures other of any kind, and contain few, if any, im bodded minerals and, as far as external characters go, they have all the appearance of pure chemical deposits." - There are several varieties of these sandstones, one of which is of a dark-red colour, close-grained, but soft, and easily decomposed." Of a much better description is the salmor coloured variety, which is admirably adapted for purposes where slabs of great dimensions are required, and also for ornamental architecture. About three miles south-west of the town of Bhurtpore is a low bill-range, which has a north-east and south-west direction, with an elevation in few places exceeding 200 feet.6 The prevailing formations are stated to be graywacke, or rather transition greenstone and slate. The slopes of the bills are strewed with stones, which consist principally of conglomerates of a ferruginous nature; and several specimens of iron and manganese ores have been found in such situations; iron-ore is indeed abundant in the belt of hills flanking the Bhurtpore district. Though it does

⁴ Calcutta Gleanings in Science, 11. 144.

As. Res. IV. 430 → Voysey, on the Building-stones of Agra., -Calcutta Gleanings in Science, il 158, 169--Boileau, on the Sandstones near Agra. • Calcutta Gleanings in Science, il. 146, 147.

BHURTPORE.

ot appear that there are any deposits of either gypsum or ock-salt in this territory, the surface is v ry generally covered y a saline efflorescence,7 and the soil spregnated with 7 Calcutta Gleanaline particles to a considerable depth. The aster from the in 145. reater part of the wells as & ackish, the , portion of salt Journ As. Soc. Beng 1892, p. 149 ontained in it being freques div "onsiderably, varying from one --- Everest, on o three per cent. by weight. From these sources salt of Indian Saline nferior quality for ordinary use is procured. Its taste is bitter, and crystals deposited in the process of evaporation are occasionally tinged with iron. The northern past of the territory appears to be for the most part depressed," so as to form an extensive irregular and shallow basis, bounded by low hills, and receiving torrents from Alwur, terminating in the julis or small lakes of Deeg and its vicinity The only perendual streams app-ar to be the Manishis in the north, and the B. 10 " Baber, Mem. river, with its tributary the Gumur, in the south; but the wo latter are niere rills during the dry scaron." The courtey " Garden, Tables suffers from want of water , yet the soil, though in many pies of Routes, 22. sandy, is rendered highly productive by the indefatigals industry of the inhabitaria in promoting its irrigation from numerous wells, sure of thom very deep. Heler' Heber, Journ. says, "The crops of com now on the ground were really 1 602. beaut ul; that of cotton, though gone by, showed marke of having been a very good one; what is a sure proof of weath, I saw several sugar-mills and large pieces of ground whence the case had just been cleared." He adds, that the 1, hole presented a picture of prosperous industry superior to anything which he had been led to expect, or which he had seen in the But siteratories since leaving the southern parts of Rohilcund. A far less favourable account is, however, given by Sleeman? of the aspect and productiveness of the tretitory; * Rambles and but he appears to have believed that the immediate vi. inity of Becollections, the town of B. urtpore was improving.

The country, exposed to the fury of the hot winds blowing from Rajpootana, ass, previously to the periodical runs, an extremely sultry climate. Thorn," describing its burning heat " Mem. of War at the end of May, compares it to "the extreme glow of an iron-foundry in the height of summer, though even that," he

* Hamilton' mys, "the country from Deeg to Bhurtpoor is so low that ' Gasetteer, i. 233. during the heavy rains it may be said to be completely mundated."

ings, ut supra,

in India, 345,

says, "is but a feeble comparison, since no idea can be formed of the causticity of the sandy particles which are borne along with the wind like hot embers, peeling off the skin, and raising blisters wherever they chance to fall," "The thermometer in the shade wassabove 130°, and numbers of soldiers on the match daily dropped dead from the effects of the heat."

Of 1° sumbers of the population no information exists, but from 1 general aspect of the country, as well as from its containty seven a towns of importance, the relative density of population to 1° area may perhaps be assumed at not much less than bo0 to the square mile. This estimate would furnish an aggreg to of 600,000 souls. To Heber,⁴ however, the population did not seem to be great.

⁴ Journal, 1. 603.

⁵ Journ. As Soc. Beng. 1838, p. 2⁻⁴ —Lushington, on the Marriage Rites of the Jata. ⁶ Journ. As Soc Beng 1833, p. 205. The wish and most of his people are Jants, professing Brahm lam, with considerable latitude "Whilst where retain many parts of the ancient ritual,⁵ they omit other, and substitute a their place people and users a, which, though evaluate innequences, are held by them is the highest esteem" The writer field them also above passings a quoted, asserts that the diabolical rite of sutties is unknown among the Jaus? but from his remarks, it would appear that the horrible come of fam do infanticide is practised to some extent.

The revenue of the rajah of Bhurtpore is stated at about 1700002 per annum.

A considerable debt had been incurry 1 by this state to the British government, and notwithstanding all interest had been remitted, a belance remained underuidated in 1848, at which period no instituent had been paid for more than ter years. The principal was made up of the charges of the British armament which in 1827 overthrew Doctjun Stat, and of the expenses of the political agency, which had been established for the wire benefit of the state during the rajah's runnerity. An instament? of 15,2002, was at length paid by the ratio, with

⁷ Pol. Disp to, India, dated 1 Aug. 1849,

 Osborne, Court and Camp of Runjeet Sing, 223
 Vigne, Travels in Kashmir.
 Von Orlich, Travels in India, 1, 170.

* the assertion is applicable only to the customs of the Jants of Plan were, Why, though deriving from a common stock, have become altogether a distinct tribe from the Jit or Jat peasant y of the Punjaub, Rajpootana, and Sinde. Runjeet Singh, maharaja of the Punjaub, was of Jat husage, and several of his wives and female slaves were burned alive with his corpsa.

understanding that a like sum should be paid off every six aths until the whole should be discharged. Che military force maintained by the rajah consists of 1,500 alry, armed with matchlock and sword, 200 artillery, and 00 mfantry, with a sebundy corps of about 2,200, mainned for purposes of police and revenue A few field-pieces addition complete the military strength of the state. The principal towns are Bhurtpore, Deeg, Waer, Koombher, d Biana.

The chief routes⁸ are, from north-cust to south-west, from "Garden, Tables uttra to Mhow, by the towns of Bhurtpore and Biana. From north-east to south-west, from Muttra" to Nusses 9 Ut supre, 267. bad, through the city of Bhurtpore. 8. From cust is way, om Mutira to Alwur, through Deeg. 4. Irom south-east 'UI supra, 205. north-west, from Agra, through the towns of Bhurtpure, leeg, and Kcombher, to Ferozepore. 5. From east to week, om Agra to Ajmere, by Waer.

Probably the first authentic information respecting the emote ancestors of the present possessor of, Bhurtpore 14 to se found in Ferishta, who states, that in 1026 a horde of J ats *1 st. w Jute molested Mahr.cood of Ghuznes on his return i am Riphinstone, Hist of India, Guzerat, and was nearly exterminated by him. In 2 37, 1 and Tamerlane, marching towards Delhi, fells in with and me wa- " Periahia, at cred a horde of the same race, then, as well as others of their Incage long after, noted fre-booters. In 1525, the army of Baber4 was harassed by 12 om in his march through the 4 Mem. 294. Panjsa. Ferhaps no race more distinctly exhibits the physical traits . . Hindoo lineage, and they may with probability be regarded as the aboriginal population of the plains lying along ' the Indus and 15 tributaries. Tod, in Journal Assatique, As reviewed in May, 1827, maintains that the Jauts are of the same stock as Oriental Mag. vill. the Getæ and Massagetæ of the classical writers, the Jutes of Jutland in Denmark, and, consequently, as the Angle Saxon conquerors of England. He does not, however, adduce any even slightly plausible grounds for so improbable a notica. Elsewhere he states," that the Kentish-men are of the same annals of Rejam stock ; to which, according to him, they owe the custom of than, i. 107. gavel-kind, of the nature of which custom, bewever, he does not show hunself well, informed. Among other vague and

at itomes, 268.

supra, 1, 400.

BHURTPORE.

Journ. As. Soc. Bengal, 1883, p. 278--Lushington, on Marriage Rites of the Jats of Bhurtpore. Seir Mutagherin, 1, 17, ⁹ Thornton, Gazetteer of the Countriesadjacent to India on the N.W. h. 216. ¹ Idem, if. 137. Forster, Journey. 1 812. Masson, Journey in Belochistan-&ce 1. 419. ² Or. Mag v. 84 Sketch of the rise of the Jats.

S Elphinstone, ut supra, fi 559. Or. Mag. ut supra, v. 85.

I Hist of Makratias, 1. 563.

² Or. Mag ut supra, 85.

³ Elphinstone, Hist. of India, il, 511. 4 1. 17.

inconclusive assertions, he maintains' that an antique inscrip-7 Id. i. 795, 797. tion in his possession proves that the Jauts, proceeding from Central Asia, colonized the Punjab in 409. It may be observed. Lowever, that the Jauts, so far from having the nomadic traits of the population of Central Asia, are generally remarkable as laborious and skilful agriculturists. The recoy nise ' claune of the Jauts to a spurious descent from the Rap poot iso preconcilable with this theory. In Sunde they still for " a large portion of the population; and the Sikha as well in the Punjabl as on the left bank of the Sutley, are generally of Jaut lineage. At a remote period they were the ruling power on the district of Biana. Three centuries ago they were subjugated by Abubeker, of Candahar, and they agains' sine into notice at Biana or its vicinity in the reign of Shabyelian (1923-1658). In the reign of Aurungzobe, the which of the latter part of whose life was passed in the Deccan Zorawar Singh, an opulent and influential semindar among the Jaum, took advantage of the emperor's abserve, and the comquep' weakness of the government, to destroy some neighbors ing genundars, seize their possessions, and plunder * farial. wide He was overpowered, however, and taken to the prosence of Aurungzebe, by whose order he was put to death In the wign of Muhammad Shab, of Delbi, and in the year 1720; Choraman, the elected leader? of the Jants, supported the cause of the Seiads Husan A's Khan and Abdullah, who had He was rewarded for his aid with 200,000 mohurs; refolted. but the Seiads being overe, ne, Chooraman incurred the ennuty of the padshah. After the death of Chooraman, his son, growing in undacity, disdained to preserve any semblance

> * Duf" states, "The Jats, a tribe of Shooders now the backs of the Indus, had a short time berry the death of Aurungzebe established themselves in the to story between Agra and Jersoor. Their chief, Chouraman, attained power laring the confusic; of the times; and the plunder of the baggage of Aurs 'rebe's wrmy is said to have furnished 'as means of beginning the fort nontions of lishurtpoor." This statement, however. a incorrect, as Chestawan did not become the leader of the Jauts until after" the death of Aurunyzebe. Baides, the scene of the operations of the Jauts was widely remote from that of the disasters of Aurungzebe, which occurred near Ahmednuggur." According to the Seir Mutagherin, " during the struggle between Aurungzebe's sons Asim and Moaszim, Chooraman beset the camp of the latter for the purposes of plunder. -

BHURTPORE.

f subordination towards the court of Delhi. A considerable rmy was despatched against him, but it was atterly defeated,4 . Or. Mag. at nd a rich booty gained by the Jaut victor Sooraj Mal, grand- supre, v. 85. on of Chooraman, was favoured by the ranks of Jeypore, by those and the forts of Deeg' and Koombacs were bund, pro- or. Mag. v. so. ably about the year 1730. Bhurepore is not ced⁶ as a place of ⁶ Id. v. 88. trength about the same time, or perhaps a few years later berry Mal bore an important part in the distriction which barked the fail of the empire of Delhi. In 1701 he was mailed, by the strength of his forts, to baffle? the confeder '. d ? Id v. 88, 89. press of the Vizier Ghazi-uddin, the Mahrattas, as 2 the Int- Biphinstone, Hist. loots of Jeypore, but thought it expedient to soothe his memies by a payment equal to 70,0001 In 1750 . specered to the of rajah . Subsequently the power and "wourses "Franklin, Hist. if the Jauts became so cons scrable, that in 1760, to mir -, er, of looraj Mal, rajah of Bhurtpore, as he was now caller joint * Duff. Hist of with 30,000 men, the great army of Hindoos, and feder used Elphinsons, it. inder Sedasheo Bhas, to oppose Ahmed Slah Looranee 1 1.01 100. and solution of Hindos an Alarmed at the misconduct, and "rri-Auranguese's ated at the insolence of Sedashee Bhao, Suprai N'al se ded Successors in Aprom the confederacy, and thus e-eaped the caresgue the Dercan, in 240. mouing defeat at Paniput. It was string the containon we alting from this batti., and probably in 1761, that Sooral 1 'Ial 'Seir Mutaghenn, pbtamed possession of Agra, by briding the commander of & garrison; and having thus brought the power of the Jauk- to the greatest height which it ever attained, he was soon after killed in activa? * against Nujeeb ad Lawlah, commander of * 14 11 237, 238. the forces of Delhi. Agras was in 1774 wrested from Nawal 1 210 Singh, the Yes of Sooraj Mal, by Nujeef Khan, nominally the Or Mag. v. 91. commander-which of the army of Delhi, but in reality an or. Mag. v. 84. independent potentate. Rennell⁵ observes, that prevenue to South ii 258. this reverse, the Jauts of Bhurtpore ? appear to \$ 1.8 pos- seir Mutagherin, Beysed a tract of country along it th sides of the Junna river, Mem. of Map of from the neithbourhood of Gwalior to flat of Dalhi, in length Hindostan, exvili. about 160 miles, and fifty broad. " Coloured Dow, in 1770, estimated their revenus (perhaps extravagantly) at 200 lacs of rupees (2,000,0067), and their force at 60.000 or 70,000 men."

of Shah-Aulum,

pendix to Hist of

us 902.

* There are faw facts better ascertained than the mode of Scoraj Mal's death, yet Tod' states, "his career was cut short by a party of Baloch 1 Annals of horse, who slow him while chioying the chare"

27

Rajpootana, ii. 871.

BHURWAROO, in the British district of Humerpore, 'B.IC. Ms. Doc heutenant-governorship of the North-West Provin. vs, a town on the route by Keitha from Jubbulpore to Calp -, 65 males S. of the latter 3 Water is plentiful but supples must be 2 Garden, Tables collected from the surrounding country. Lat 25 23', long. 79° 37'.

BHUTEURA, a village in t hil state of Joobul. Cis- Fraser, Tour in Sutley territory, is situate on the r ate own Chepal to Dephra, and four miles N. of the former place. It is laid down in the trigonometrical survey under the name of Briteowry. Lat, 30° 58', long 77° 40'.

BHUTNEIR, or BHUTNAIR.1* -A lown at present be- IBIC Ms. Doc. longing to the raish of Biksneer, but formerly the principal place of B u lans or the country of the Thattis or Bhuttis. Tod' gives it as his minion, that " to a color of this race Blut - " Tod, Annals of nair owes its name, though not its existency. The whole of Rejustion, il, 211 Belleau, Rajwara, the northern part is called Nair in the ancent geographical 18.7 nomenclature of Marousthali; and when some 4, the Bhatti clans became proselvtes to Islam, they changed this wowel a to u, to distinguish them from the parent stock, the as to say, Bhatti for Bhutti" This emigration of the Bhatti Jajputs is stated by Thom 13³ to have taken place about six centimes ago. They a Memoirs by permanently established whemselves as the presominant class, though the majority are Jats, supposed to be the coriginal Population of the country. Though the surrounding country is now a desert, and water can seldoin be met with out-ide the town at a less distance than twelve miles,4 it was for very well 4 Franchlin, ut Wat red, cultivated, and populous, as appears from the nume- supra, 173. rous sites of towns and villages built of excells: s brick. The universal dischation and depopulation is attributed by Colvin⁶ S Journ. As Soc. to the want of water, caused by the inhabitant of the pro-Bergal, 1883, p. tected Sikh states further north, who, for the surpoles of Ancient Causis in the Delhi Terriirrigation, dam up the Gagur and other rivers, and ause them torve to spread over the country, where they are lost by absorption and evaporation. Sharifuddin, however, describing its attack "Histoire de by Tamerlane in 1397, mentions that the surrounding country Petu de la was then a desert, and that the town was supplied with water Crois, iii. -

of Routes, 115.

Himalaya, 153.

Francklin, 171.

* History, ill 243.

.

^{*} Bhutnair is the spelling of Tod , Batner appears to be the spelling of Briggs, iv. 614. Ferishta,' Estair is that in the translation of Sharifuddia by Petis de la ² iil. 65 Croix ,* Batnew is the spelling of Prite.**

BHUTORA.

		DHUIUMA.
 7 Ferishta, I. 489. Price, Mahorume- dan Hist. Ili 347. Elphinstone, Hist. of India, il. 78. PranckHa, at supra, 173. 	transit-trade had to the viaders, w began to plunder despair having r on the Miguls, ge- were shan to a na- no trace remained rebuilt and fortifier in 1800, when it to Thomas to whom breach a The P of freeher read-	I be longed to the maharajah of Bickaner attacked by the fold adventurer George capitulated after the rampart had been as at that time formed a collection of hordes eld the tract now forming the northern part, d of Bickaner, the nouthern of Sirhind, and
⁹ Prancklin, 167.	"hat part (1 the) Thomas" reports	ritish district of Hurrians west of Hansee.
·	ferocious in the	", ", " at they have an utter abhor-
	rence of all a	*
	both, and se	or previa ory incursions into the
	neighbouring	et et to add murder to
	robbery." I	the rest of an making leng exper-
	ditions on A.s.	a second by the second se
	scives by the sciences, water at the sciences, water at the science of the scienc	is a greviously sent off on
	and if su	- provis d'at spects agreed on ;
		· bill sist on cattle driven
	along with Arrow arrows are at the second se	er of Barrenov. Ley
	however the *	La sort's smike,
	medai - with the	bough Malem-
	restra i w	i r . igion. Women,
	exce and a	what unvelled, and without
	10 v . • * 1	y use male part of the family.
	P+4 6	- vet avocations. The greater part of
' Garden's Routes.	t say a	uprise 1 in the British district' of that
	Te en inter .	A distart N.W. from Calcutta 1 004 miles
	is bec Frag Lesia 2	17 Lat. 29° At long 710 96'
¹ B.I C. Ms. Doc.	L L L DRI, or	BETOURA, in the British district of
	i mes atenit, neutret	aut-gove norship of the North-West Pro
	THOSE & LOWD OD	the right bank of the Ganges wilt miles
	N. of the town of	Futtehpoor. It is a place of some note,
		- uncupour, It is a tigne of some note

and is mentioned by Heber as the station of the civil magin- ' Journ. in India. trate of the district at the time when he are it, about thirty years ago. Distant N.W from Calcutta by and 592 miles, by the course of the Ganges 906 * Lat 26° 2 long 80° 5%

of More had, 1d 48 BHUTOWLAH, in the Lorish distric lieutenant-governorship of the North-West Pressnees, a volage on the route from Allygurh to t + town of M musbed, wil 29 miles SW. of the latter. The read in this $\gamma + \tau$ of the route is good; the country open, and sca this cultivate Lat 25 33'. long 78° 32'.

BHUTTEEAREE, in the Bri - dustrict of Childhong, BIC Me Doc. presidency of Bengal, a town on the route for y Chillagong to Typerah, 12 miles N.W. of the former. Lat 222 30 long. 91° 49'.

BHUTTIANA .-- A. British district 1: Northern Julia, 'ELC. Ms. Doc. subject to the jurisdiction of the lieu must-governor on the North-West Provinces, and so called the having been the possession of the Bhuitis or Bhattis, of Lapoot descent. It is bounded on the north by the territories of Bahawulpore and the protected Sikh states; on the cast will be British district of Hurriana; on the south by the state of D haner and on the west by that of Bahawulpoor. It has be ren lat 29° 12' -30° 29', long. 73' 1'-75° 22', and extands is an tive worders of Hurrars to the river Sutlej. Its athre, which is very irregular, incloses an area of 3,017 square miles. The western Part, being the northern skirt of the great andy unvert, is nearly waste and aninhabited. Is' the middle and eastern parts, the soil, when properly watered, 's very productive. The numerous runs of towns and villages throughout Bhuttiana prove it to have been once prosperous and populous, probably when the river Guggur, Javing b th town of Bhutneer, made its way to the Suther above fishan a cor' That * Joan As Sec. this tract was formerly less and, is proved b the int stat d by Bournal, 1883, p. Sharifuddin," that at the time of Lameriane . in asion, at the the Ancient close of the fourteenth century, briat acer was an pled with point Territory, water from an extensive lake. George Thon .u, when at Loutneer, was informed that the Guggur forme by rai along the as. north4 side of that place, but that "its channel had been choked 4 Memoirs by up by vast quantities of earth forced down from the mountains; Francklin, 164 and, according to the prevailing opinion of the natives, though

³ Garden, Tables of Routes, 162

⁸ Trad. par Petis de la Croix, in.

BHUTTIANA.

⁴ India Rev Diep. 16 April, 1845.

⁶ Colvin, ut supre, 106, 114.

⁸ Colvin, ut supra, 105.

⁹ Act of the Government of India, No. vi. of 1846.

Stat. of North-Western Fromvinese, 1848, p.
 179.
 India P.J. Disp.
 27 May, 1840.

³ Id. 195.

now lost in the sands west of the city, it formerly extended as far as the Sutlui, which it joured in the vicinity of Ferozepore." Measures are in prezides for the improvement of the irrigation of the district, by means of channels connected with this river.⁵ The Chitang, a river running in some measure parallel to the Guggur, but a little farther east, formerly united with it near Raneah, and a fev years ago a canal⁶ was made by British engineers, to draw from the canal of Feroz Shah a supply of water to replenish the Chitang, which in this part of its course had been (carly ibl terated. " Where the river [the Guggur] ovarflows, wheat rice, and barley are plentiful; and in the bigher parts of the country are likewise to be found those d Terent species of rais which are common throughout h dia."7 The erstern part of Bhuttiana is extremely and, and " as quittly boren. Where springs occur, they are oftens.'t, and the wells are generally 130 feet deep."

the district of Bluttuna is divided into pergunnaha, denom nated after the proceed places in them; viz , Sirsah," Durbah, Raacah, coolla, Malout, and Wuitoo. A portion of the territor larger than my - these pe gunnabs, and situate at the south-wester rox'. in of the district, appears to have received no distinction approach, being regarded as merely waste. The annul and the ender of Pluttiana, according to recent returns, t 18 16, 12 The p dion of this thinly-peopled? tract is reckoned #\$ 12,974, of whom 65,363 are Hindoos, and 47,611 Mahometans and others: but from the nomadic character of the peasantry, file amount is slways fluctuating From February to July it is at it's minimum, in consequence of om grate in the banks of the Satlej for the purpose of grazing the heres of the district; from July to December the country has its full number of inhabitants, for with the arrival of the mousoon all return to cultivate? The presions made by Sundia in 1803, up for the treaty of Serjee Angengaum, brought the British into immediate and intunate comm. tion with this country, which they made great efforts to improve, but the lawless and predatory habits of the people long resisted all their attempts. In 1810 it became necessary to march into the country a military force, under Colonel Adams, when the ebief, Bahadur Khan, was expelled ; but his ann, Zabeta Khau, having submitted unconditionally, the greater part of the

⁷ FranckSu, ut supra, 164.

country was placed under him. It however remained in an unquiet and unsettled state, and within a very f. .. years it became necessary formally to und stake the task of defining 4 its 4 India Pol Disp. boundaries and those of the neighbourng a ater, disturbance 17 Aug 1838. and confusion having produced their usual ents in oblite- 1889. rating them. This territory forms one of t Non-regulation Districts, the revenue and judicial administration being confided to an agent of the Governor-General' A strip of land + act of Gove. or on the Sutley, required for the continuation of the British Inna, vi. of 1846. customs line to that river, was readily cede? y the rajah of Bahavulpor," in 1944, and constitutes the ner + western angle 6 Treaties with of Bbut:

P IY ' in the British district of Muttra, | entenant-gover- outer, Tablesor nors p - the North-West Provinces, a village on the route Bours, 4. from the city of Agra to Bareilly, and 19 mars N.E of the fori r. The road in this part of the route " goe ", the country well woode 1 and highly cultivated . Tat 27° 22', long. 78' 15'.

BHYNTHUREE, in the native stile of " on a fort on BLC. Me. Doc. the summit of a mountain two miles E of the left bank of the Kalee (eastern), 14 miles E. of Petornhypuh antonment Elevation bove the sea 5.615 feet Lat 29° 34', Ing 30° 35'

BHYRAH, in the British district of Tirhoot, presidency of ELC Me. Doc. Bangil, a town on the route from Paths to Carave, 61 miles N E. of the former Lat, 25° 51', long. 86° 16".

BHYROWALLIH .- A village in the Punjah o a forry over Macariney in App. the Bras river, here found to be 740 yards w de . 1 crossed to Elph Account of Caubul, 662 by the British mission under Ely lanstone, in the and of July, F. Von Hugel, at which season the water is highest. The current was so rapid on that occasion, that several of the bosts employed were swept ten miles down the stream, Though the river is so formidable, the boats are wretch a craft, no better than small rafts, with a plank one f ot high all round, and drive only six inches water Lat 31° 25', long 75° 13'.

BHYRVEE .- A river of Nepa! rising in lat. 2# 16, long. 81° 58', and, flowing in a south-westerly direction for about seventy miles, fails into the Kurnalli in lat. 2.' 38' long. 81° 17′, on the borders of Oude.

BHYS, or BHAIS.1-A amall myer, the head-water of which 1 E.I.C. Ms. Doc. 18 supplied from the tank of Bhopal,² in lat. 23° 14, long. ³ Malcolm, Mem. of Maya, 40, ~ 27

Native Princes, 764

Kaschmir, ini. 409.

BHY-BIA.

77° 22'. Illowing north-east for forty-five miles, it falls into the Betwa, on the left side, near the town of Bhilss, and in lat. 23° 32' long. 77° 50'.

BHYSONDAH - See BYNSONT.

EIC.Ms. Doc. ² Garden, Tables of Routes. 7. ³ Or. Mag. vili p. eczy - Hardia on Stratification of Hills near Biana.

4 As. Res. vi 74-Hunter, Narrat. of a Journey from Agra to Oujeia.

⁵ Tieffenthaler, Beschreibung von Hindustan, i. 128.

- 6 Garden, 8. 7 1. 560.
- 6 Mem 33"
- 9 Id. 845.

1 Baber, Mem. 355, et seq.

E.I.C. Ms. Doc.

² Transacts. Boyal As. Soc. 1 978-Pranklin, Mem. on Bundelkhand. ³ As. Res. xviil. 45 - Franklin, on Geol, of Bundelkhand.

. Mem 839

Gazetteer.

BIAN 4,1* in the fact there of Bhurtpore, a town on the route from Agrs 1. Mhow, 50 nules S.W. of the former.² It is atuate ou : emineure in a small plain, between two ranges⁸ of hills, ran in sime measure parallel to each other, and in a direction from no h-east to south-west. The town contains may temples, and se whole ridge of the hill is covered with the retainer of in a buildings; among which, the most remarka'de a fort containing a high pillar of stone, called Blum Lr. or the Staff of Bhim, conspicuous for a great ough the country. This place was forrently of distance much 5 ver popurtance; its downfall was havened by the right of surgiver, who, in the middle of the last century." expelled is n the considerable number of the Musculman inhabitants of Aghfn descent. Laster, however, it appears to have revive 1: a 12 2 m of considerable size, and romy says some large we'ld as houses of slowe." It is mentioned by Ferishta? as a place of importance in 1491, when it stood a more against Lik nder Loi, + the Patan monarch of Delhi. Habers describes it in 1536 sione of the most famous forts in India. It was at that time hald by an Afghan chuf, who surrendered? it to Baber. In the following year a very sanguinary and obstanately-contraded battle1 was I " ght near this town, between Baber and Rata Sanka, the Rainost prince of Oodeymor, who was ultimately defeated with great slaughter. Biana w doctaul N.W from Galcutta 851 miles. Lat. 26° 57', long. 77° 20'

"IANS Bee BEEANS

LIARMI, or BEARMA.1-A river ruing amidst the Vindhys range, in the Saugov and Nerbuilda territory, at an elevation? of 1,700 feet above the sea, at i in Lat. 23° 20', long. 79° 3', such taking a north-east course of about 110 mil + falls into the Sonar, on the right side, 10 lat. 21° 20', long 79° 55'. About ten miles lower down, or is ther north-east, the united stream ialls into the Cane. The slope of its channel us 700 feet a

* Bysus of Briggs's Index ; Bians of translators of Baber.

+ Hamilton states that Sikandar kept his court b. re, and that it was first conquered by the Mahometans A.D. 1197.4

BICCAVOLE, in the British district of Rajahmundry, pre- E.L.C. Ms. Doc. sidency of Madras, a town 18 miles E. from Richmundry, 16 miles N. W. of Corings Lat. 16° 57', long 82' (...

BICHNEE .-- See BIKAINL

BICHOLIM, in the Portuguese territory of Goa, a town on the route from the scaport of Agoada to Belga nu. distant N E. from the former 14 nules, N. from Goa 8 miles Lat. 1: '36'. long 74° 1'.

BICKANLER .--- Soo BLI KANEFE

BICKRAMPOOR, in the British distric' of South on ELC. Me Doc. Cachar, presidency of Bengal a town 52 nules . From Spire 13 miles N W of Silchar. Lat. 24° 55', long. 92 42'.

BIDDR. -A town in the Southern Mahrat a jagh re o Jamkundee, wesidence of Bombay 11 is situated on the world or left bank of the river Kistach, 14 miles E. from the tart of 4 : Lat 13 \$2', kong. 75° 31' Jamkundee

BIDHNOO, 1 in the British district of Cawnpore, heutenast. ' E.L.C. Ms. Doc. from the cantonment of Band, to that of Cawnyvre, and 11 miles² S of the latter. Tat. 20 20', long 80° 19.

BIDJEY GURH, or BIJIC (RIL1" in the British district ' EIC. M. Doc. of Mazapore, under the heutenant-governaship of the North-Wettern Provinces, a ruiz-rus fortress * on the top? of a high * Nodges, Travels mountain, covered from is base to its summit with good." in India, 85, and most difficult of access. Some of the bastions in the eastern side are supported on ledges of took, which project Porster, Journey eight or ten feet borizon-ally into the air. Three deep teser- 1. 76. voirs, excavated on the top of the hill, yield an abundant sopply of water. The sloping event up the side of the hill is from base to summit about two miles in length. In the autumi of 1781, Cheyt Singh, the afractory semindar of Benares, tok refuge in this fort, where he had previously placed his faitly and the greater part of his 'reasure ; but Major Popham has bg advanced to invest it. the zemindar took to flight, with everything taluable which he could remove. The place was, however, defended for a time in the names of the wife and mother

* Prohably Bingarh or Vinigarh, the "Fort of Victory," Vinaya mean- Dict. 763. ing " tictury," i and Garh," " fort or fence."

+ Hodges gives a view of the fort as woll in his Travels' as in his "Select Views in India.""

Wilson, Sanscrit Shakespear, col. 1448. ¹ p. 85. 2 Vol. L. No. 10.

² Garden, Tables of Routes, 72.

from Bengal,

BHY-BIA.

77° 22'. Howing north-east for forty-five miles, it falls into the Betsa, on the left side, near the town of Bhilsa, and in lat. 23° 32', long. 77° 50'.

BIANA, 1* in the tarritory of Bhurtpore, a town on the route

from Agrs 6 Mhow, 50 miles S.W. of the former.² It is

situate on a eminence in a small plain, between two ranges⁸

BHYSONDAH .- See Bynsont.

1 EIC. Ms. Doc. ² Garden, Tables of Routes, 7. SOr. Mag. vill n. ecxxv .- Hardie, on Stratification of Hills near Biana.

* As. Res vl. 74---Hunter, Na rat. a Journey from Agra to Oulein.

⁵ Tieffenthaler. Beschreibung von Hindustan, i. 128.

- ⁶ Garden, 8. 7 1. 569.
- ⁸ Mem 839
- ⁹ Id. 845.

¹ Baber, Mem. 955, et sec.

I E.I.C. Ms. Doc.

² Transacts. Boyal As. Soc. 1 373-Franklin, Mem. on Bundelkhand. 8 As. Res zviji. 45—Franklin, on Geol. of Bundelkhand.

à ¹ Mem 339.

* Byana of Briggs's Index ; Bisus of translators of Baber." + Hamilton states that Sikandar kept his court bre, and that it was first

Vindhya range, in the Saugor and Nerbudda territore, at an elevation? of 1,700 feet above the sea, at 1 m lat. 23 27, long.

79° 3', s2" taking a wirth-east course of about 110 m.J. s, falls

into the Sonar, on the right adu, 12 lat 24° 20', long. 79° 55'.

About ten miles lower down, or is then north-cast, the united

stream islls into the Cane. The slope of its claunel is 700 feet."

¹ Gazetteer.

conquered by the Mahometans A D. 1197.4

of hills, running in some measure parallel to each other, and in a direction from no h-east to south-west. The town contains many temples, and she whole ridge of the hill is covered with the remains of tree buildings; among which, the most remarkable' is a first containing a high pillar of stone, called Blim Lat, or the Staff of Ihum, conspicuous for a great distance though the country. This place was form, in of much of eler importance; its downfall was hastened by the rajah of Furfroor, who, in the middle of the last century. expelled from t a considerable number of its Mussulman inhabitants of Jachan descent. Lutterly, however it appears to have revived; it is word considerable size, and prove sees some large well-hads houses of slows." It is mentioned by Ferishta? as a place of importance in 1491, when it stood a siege age nat Eik ad . Ld . the Patan monarch of Delhi. Babers describes it in 1526 alone of the most famous forts in India.' It was at that time hild by an Afghan chief, who surrendered⁹ it to Baber. In the following year a very sanguinary and obstinately-contrand battle1 was for ght near this town, between Baber and Bas Sanka, the Report prover of Oodeypoor, who was ultimately defeated with great slaugher. Biana is distant N.W from Galcutta 851 miles. Lat 25 57', long. 77° 39'

"LANS. Bee BERANS. BIARMI, or BEARMAL-A neer riging amodet the

BICCAVOLE, in the British district of Rajahmundry, pro. B.I.C. Ms. Doc. sidency of Madras, a town 18 miles E. from Rechmundry, 16 miles N. W. of Coringa Lat. 16° 57', long 82' 0.

BICHNEE .- See BIK. IRI.

BICHOLIM, in the Peruguese territory of Gea, a town on the route from the scaport of Agoada to Belgs me. listant N E. from the former 14 nules, N. from Goa 8 miles Lat. 15 36', long 74° 1'.

BICKANTER .--- Soe BLIKANEFE.

BICKRAMPOOR, in the Bratish district of South on ELC Ms Doc. Cachar, presidency of Bengal, a town 52 miles . from S, in 13 miles N W of Silchar. Lat. 24° 55', long. 92 42'.

BIDDR: .-- A town in the Southern Mahrat a jaghere of Jankundee, residency of Bombay 11 is situated on the vori or left back of the over Kistah, 14 miles E. from the to reff 4: Jamkundee. Lat 15 32', long. 75° 31'

BIDHNOO,1 in the British district of Cawnport, Keutenast- ' E.L.C. Ms. Doc. governorship of the N Ah-West Provinces, a town on the roate from the cantonment of Baud. to that of Cawngore, and 11 miles² S. of the latter - Vat. 207 20', long. 80° 10 -

BIDJEY GURII, or BIJ16 (RII, 1* in the British district ' RIC. Me. Doc. of Marapore, under the heutenant-governmanip of the North-Wettern Provinces, a ruinous fortress? " on the top? of a high 2 Modges, Travels mountain, covered from its base to its summit with good." ", 10dia, 85. and most difficult of acress. Some of the bastions in the custern side are supported on ledges of rock, which project. " Forster, Journey eight or ten feet borizon-ly into the air. Three deep teser- 1. 76. voirs, excavated on the top of the hill, yield an abundant supply of water. The sloping sment up the side of the hill is nom base to summit about two miles in length. In the autumn of 1781, Cheyt Singh, the refractory zemindar of Benares, tok refuge in this fort, where he had previously placed his family and the greater part of his reasure; but Major Popham has hg advanced to invest it, the zemindar took to flight, with everything taluable which he could reme we. The place was, however, tofended for a time in the names of the wife and mother.

* Phohably Buigarh or Vijigarh, the "Fort of Victory," Vijaya mean- Dict. 768. ing "victory," and Garh," "fort or fence"

+ Hodges gives a view of the fort as well in his Travels' as in his "Select Views in India."" ້.39

Wilson, Sanscrit 3 Shakespear, col. 1448. ³ p. 85. * Vol. L. No. 10.

² Garden, Tables of Routes, 72.

from Bengal, j

4 Thornton, Hist. of British Empire in India, is. 201.

of the fugitive, who remained, but finally surrendered 4 The treasure secured, though less than was expected, was considerable, but it was unceremoniously appropriated by the military as prize, to the great disappointment of Hastings, then (lovernor General, who was, however, compelled by his precarious position to acquiesce in the proceeding. The fort 15 s mate in semiles N. of the left bank of the river Son, and 50 S.S.C. Lonares Lat. 24° 34', long 83° 9'.

BL JWASIN, in the Brit -h district of Della, lieutenant-

BID(R LIG) a shall to u, the principal place of the

pergunaar 🕁 the same name, in the British district of

gover stop of the North-West Paramers, a village on the conte ... Dolla to Rewari, and 15 rules S.W. of the former.

E I.C Ms. Doc.

E.I.C. Ms. Doca

Lat. 25 "", long. 77" 7'

⁹ Garden, Tables of Routes, 218.

Lasu" nuggue, light-nant-governorship of the North-West "rovinces, is doaw on the route from Kuresl to Meerut, and 13 miles" 3 12 f the former . It has a baze a wat is abundantly supplied with water. The road in the cart of the roats is indifferent, the country open and culturated. Lat MP 84', long 77 10.

I E.I C. Ms. Dut.

⁹ Topography of Oudb, 120

E.I C. Ms. Dos

E I C. Ms. Doc

Fraser, Tour in Himaiaya, 156.

I E I C. Ms. Doc.

BIGAP POOP,1 in the distint of Bainswara, territory of Oude a town four miles N.E. of the left bank of the Ganges, 40 S.W. of Lucknow. Butter estimates? the population at 6,000, including 100 Mussulmans. Lat. 26° 24', long. 80° 83'. BloANBARLE, in the British district of Mymunsing, press ency of Bengal, a town on the > 4 bank of the Kunkas

river 19 miles N. of Jumalpoor. Lat 25° 10', long. 90'. HIGGAREE.-A canal of progata., in the Shikarpoor

district of the province of Sinde, issuing from the Indus in lat 28° 3', long. 69° 8', and having a course of about thirty miles. BIGHEURA, in the British district of Parieah, presidency of Bengal, a town on the right bank & the river Nagore, 32

rules S.E. of Purneah. Lat. 25° 32', 1- g 53'.

BIGROULI, in the hill state of Joobul, Cu-Sutley territory, under British protection, a considerable village on the poute from Chepal to Decura, and five miles N. of the former. It has a romantic site on the right bank of a stream call d the Nar, and is inhabited by Brahmins. Lat. 31° 1', long 77° 38'.

BIHAR, or BAHADURGANJ.1-A town and fort in the native state of Onde, 75 miles S. from Lucknow, and 44 miles

N.W. from Allahabad. Population 10,000.2 Lat. 25° 50', Butter, Topog. long. 81° 24'.

BIHTA,1 in the district of Bainswara, territory of Oude, a 'BIC. Ms. Doc. village on the left bank of the river Sai, 55 miles2 SE. of Luck- Butter, Topog. It is noted for its manufacture of Oudb, 120. now, 60 N.W. of Allahabad. of salt. Lat. 26° 10', long 81° 20'.

BIJAHUREE, in the Britsh district of Allygurh, lieutenant-governorship of the N arth-West Provinces, a village on the route from the city of Agra to Allygurh cantonmert, and The road in this par of the route ' Garden, Tables 15 miles¹ S of the latter Lat 27° 42 long ~ 9'. is good, the country well culturated

BIJAWUR, 1* m Burdeleund, the principal place of the 'EIC Me Doc. small territory of the same name, is situate in a mountations tract 23 noles S. of Chutterpore, 70 N.E. of Sugar, and in lat: 24° 37', long. 79° J1'. The small ray or state of while it is the capital hes beix een lat 24° 22' and 26', long 78° 38' and 79° 50', and was supposed, in 1832, to contain 9% square iles, and 344 villages, with a population of 90,000 south? In 1849 * Derus, Political it was reported to yild a rever to of 22,5000 This state pays Relations, 18. no tribute, but maintains a sece of 100 korse and 1,30 toot. Statistics of Nativa The right of the rajah, a Be adela Raipoot, i. alts fr n his sporing Letter descent from Dewan Beer Singles Deo, natural sout of Juggut from India, 3 Oct. Raj, son of Chuttur Sal, the f under of the short-live i inde- "Iransass. of pendence of Bundelcund After the acquisition of Bunaslcund 1 gene Pranktin, by the East-India Company, a grant was made in 1811, con- Mer on Bundelfirmings the right of Ruiter. Singh, then rajah; on whose death & D'Cruz, 18. without issue, in 1833, he nephew succeeded.

BIJAYANAGAR .- A runed city, formerly the metropolis of the Brahminical realm of Buddanagar, or Carnata, the power of which was destroyed in 1505, at the battle of Talicoi ' by ' Elphinstone, Pat. 384. a confederacy of the Manulman kings of the Deccan. 15° 10', iong. 76° 32'.

BIJBAHAR, or VICLPARA, in Kashmir, the largest town Moorer Puni. in the valley, after the car tal, us antnate on the banks of the Bokh. ii 240. Jailum, about 25 nodes S.E. of the city of Kashmir. the river here is one of those sugular and simply constructed timber bridges, which, notwithstanding the apparently frail nature of their fabric, have endured for centuries, in conse- I Transacts. of quence of the exemption of the country from storms or incle, Roy As. Soc.

* Bijawer of Franklin ;1 Bijour of the surveyor-general's map. 41

of Routes, 4

EIC Ms. Doc. 1849, No 45 Royal As Soc cand

Hist, of India, il.

Over Kaschmir, i. B. 273 S.

> Mem. on Bundelcund.

ment weather. There is nothing else worthy of notice except a considerable bazaar. Lat. 33° 47', long. 75° 13'.

E.I C. Ms. Doc.

BIJEYPOOR, in the British district of Mirzapoor, lieutenant-governorship of the North-West Provinces, a town three miles S. of the route from Mirzapoor to Allahabad, 15 miles W. of the former. Lat. 25° 8', long. 82° 24'.

BIJIPOOB .-- A town in the native state of Gwalior, or

E.I.C. Ms. Doc.

Relations, 43, 203.

possessions of Scind.a, distant S.W. from Gwalior 52 miles. Lat. 26° 2', long. 77° 20'. BLO. Ms. Doc. BIJNA, in Baddheund, a town of the route from Banda B'Crus. Pol. A. Theorem 10. F. of the latter. It

BIJNA, in Beachlourd, a fown or the route from Banda to Jhana, 95 miles W. of the former, 40 E. of the latter. It is the principal place of a jugiare or found possession, which, despoiled of several villages by the state of Jhansi, is now comprised within an area of twenty-aren miles, containing six vinages, with a population of 2 500 stals, and yields a revenue of 8,000 rupees (8001.) Thus jagiare was formerly tributary "to Jhans, but in 1821 the obligation for the annual payment of 2,500 rupee was carted in contideration of the value of the resumed vinages. The military force manufaced consists of 125 foot and fifteen horse, with two guins. The gravit was made by the East-India Company in A; rd, 1823, is favour of the 1 even Scoriun Singh and Dewas Beejye Babadoor. Bijua is in b. 25° 27', long, 79° 5'.

B JNEE.-A town in the sative state of Bhotan, the put. pal place of a subdivision of territory of the same name, distant N.E. from Goalpars 20 miles. Lat. 26° 23', long. 90° 50'.

BIJNOUR,¹ in the territory of Oude, a town on the route from Allahabad to Lucknow, 11t miles² N.W. of the former, 14 S. of the latter. It has a large baraar, and supplies and water may be had in the takance. It is mentioned by Tieffenthaler,³ who, however does not state any particulars respecting it. The road in this part of the route is good. Lat. 26° 44', long. 80° 59'.

BIJNOUR,¹ a British district, under the heutenant-governorship of the North-West Provinces, is bounded on the north-east by the British district of Gurhwal; on the east and south-east by the British district of Moradabad; on the west by the British districts Meerut, Mozuffurnugur, and Saharunpore; and hes between lat. 28° 54'-29° 58', long. 78° 1'-

¹ E I.C. Ms. Dos. ² Garden, Tables of Routes, 37, 38.

³ Beschreibung von Hindustan, 1. 178.

E.I.C. Ms. Doc.

BIJNOUR.

78° 53'. The area? is stated to be 1,904 square miles. The "Memoir on district is level, and there are probably few places within it Provinces, 169. more elevated than Kotdwara, on the northern boundary, where the surface rises towards the Himalaya, and is 1,343 feet' above the level of the sea. Though in many places the " Surveyorsoil is hight and sandy, there are some tracts of great fertility General's Map. in the west, where there is much kadir or rich marsh-land. along the east lunk of the Gauges, and in the north, which forms part of the Terrai so n ted for its most ire, fertility, rank vegetation, and estilential atmosphere. It's soil and chinate are well suited to the growth of the supar-cane, the produce of which is in much demand, and is considered and inferior to that of the West Indies. Cotton is cultivated to considerable extert, as is also wheat for exportation, especially to the west. Some is consumed within the district, but the quantity is not great the principal food of the native population consisting of maine, millet, and pulses. Under the existing revenue settlement of the North-West Provinces, ad increase of the land assessment in this district can take plate until the year 1866.4

The rivers are the Koh and the Ramgunga; one rising in Gurwhal, the other in Kumaon, and, flowing across the nor iern ' boundary, unite at the south eastern angle.

The amount of population, according to the returns of 1º485 SHeen. Stat. N.W. (in the accuracy of which use collector expresses his belief), is 620,546. Of this number, 225,049 are returned as Hudoo agricultural, and 130,513 is Hindoo non-agricultural; 41,843 as Mahomedana and others not Hindoo, agricultural, and 160,639 as persons rejecting the Hindoo profession, and neaagricultural. The villages are stated at 1,976, but few of these contain a sufficient collection of houses to entitle them in strict propriety of speech to the name of a town

The principal routes are-1 That from Moradabad, proceeding to Dehra in a direction from south-east to north-west, and crossing the Ganges by ferry at Asafgurh. 2. That into Kumaon, crossing the northern frontier by the pass of Kotdwara. 3. Another in the same direction, but about twenty miles farther to the eastward, which crosses the northern fron- . tier at a village called 10 our maps Kulsi Bayyıd'a Tomb.

Bijnour is part of the territory bearing the name of Rohil- .

Statistics of N.W.

* Act of Govt. of India,vill. of 1846.

Provinces, 68, 169.

ment weather. There is nothing else worthy of notice except a considerable bazaar. Lat. 33° 47', long. 75° 13'.

E I C. Ms. Doc.

BIJEYPOOR, in the British district of Mirzapoor, heutenant-governorship of the North-West Provinces, a town three miles S. of the route from Mirzapoor to Allahabad, 15 miles W. of the former. Lat. 25° 8', long. 82° 24'

BIJIPOUR.—A town in the native state of Gwalior, or possessions of Semilu, distant S.W. from Gwalior 52 miles. Lat. 26° **2**, long. 77° 35

BIJNA, in Bankeleund, a town so the route from Banda to Jhana, 95 miles W. of the former, 40 E. of the latter. It is the principal place of a jugiture or foundal possession, which, despoiled of several valages by the state of Jhansi, is now comprised within an area of twenty-ascen miles, containing six valages, with a population of 2 800 solds, and youlds a revenue of 8,000 rupees (8007.). This jaglates was formerly tributary "to Jhans", but in 1821 the obligation for the annual payment of 2,500 rupees was care-field in consideration of the value of the resumed villages. The military force many sized consists of 125 foot and fifther horse, with two guins. The grant was made by the Kast-Indua Company in Arcl, 1823, o favour of the Terman Scorian Singh and Dewan Beejye Bahadoor. Bijna is in la 25° 27', long, 70° 5'.

B. INEE.-A town in the pative state of Bhotan, the prin. [a] place of a subdivision of territory of the same name, distant N.E. from Goalpara 20 miles. Lat. 26° 23', long. 90° 50'.

BiJNOUR,¹ in the teritory of Oude, a town on the route from Allahadad to La know, 114 miles² N.W. of the former, 14 S. of the latter. It has a large basar, and supplies and where may be had in character. It is mentioned by Tieffenthaler,³ who, however does not state any particulars respecting it. The road in this part of the tout is good. Lat. 26° 44', long. S0° 59'.

Doc. BIJNOUR,' a British district, under the lieutenant-governorship of the North-West Provinces, is bounded on the north-east by the British district of Gurhwal; on the east and south-east by the British district of Moradabad; on the west by the British districts Meerut, Mozuffurnugur, and Saharunpore; and lies between lat. 28° 54'-29° 58', long. 78° 1'--

E.I.C. Ms. Doc.

B I.C. Ms. Doc. D'Crus, Pol Relations, 48, 2634

¹ E.I.C. Ms. Doc. ² Garden, Tables of Routes, 37, 88.

³ Beschreibung von Hindustan, i. 178.

LI.C. Ms. Doc.

BIJNOUR.

The area? is stated to be 1,904 square miles. The "Memoir on 78° 53'. district is level, and there are probably few places within it provinces, 169. more elevated than Kotdwara, on the northern boundary, where the surface rises towards the Himalays, and is 1,342 feet's above the level of the sea. Though in many places the surveyorsoil is light and sandy, there are some tracts of great fertility General's Map. in the west, where there is much kadir or rich marsh-land, along the east tank of the Ganges, and in the north, which forms part of the Terrai so neted for its montare, fertility, rank vegetation, and estilential atmosphere. We soil and climate are well suited to the growth of the supar-cane, the, produce of which is in much demand, and is core dered late inferior to that of the West Indies. Cotton is cultivated to considerable extent, as is also wheat for exportation, especially to the west. Some is consumed within the district, but the quantity is not great the principal food of the native population - consisting of maize, millet, and pulses. Under the existing revenue settle nent of the North-West Provinces, ad increase of the land assessment in this district can take place until the year 1866.4

The rivers are the Koh and the Ramgunga; oue ris ig in Gurwhal, the other in Kumaon, and, flowing across the net lern boundary, unite at the south eastern angle.

The amount of population, according to the returns of 1"485 5 Mem. Stat. N W. (in the accuracy of which the collector expresses his belief), is 620,546. Of this number, 225,049 are returned as Hudoo agricultural, and 130,515 as Hundoo non-agricultural; 44,843 as Mahomedans and others not Hindoo, agweltural, and 160,639 as persons rejecting the Hindoo prot asion, and nehagricultural. The villages are stated at 1,976, but few of these contain a sufficient collection of houses to entitle them in strict propriety of speech to the name of a town

The principal routes are-1. That from Moradabad, proceeding to Dehra in a direction from south-east to north-west, and crossing the Ganges by ferry at Asafgurh. 2 That into Kumaon, crossing the northern frontier by the pass of Kotdwara. 3. Another in the same direction, but about twenty nules farther to the eastward, which crosses the northern fron- , tier at a village called in our maps Kulsi Bayyid's Tomb.

Bijnour is part of the territory bearing the name of Rohil-

Statistics of N.W.

Act of Govt of India, viii. of 1846,

Provinces, 68, 169.

6 Forster, Journ. Bengal Eng. i. 115

⁷ Prinsep, Tables, 182.

9

I EIC Ms Doc Garden, Tables of Routes, 264

² Statistics of NW Provinces 69 1 EIC. Ms Doc.

² Garden, Tables of Routes, 114.

E.I C. Ms. Doe.

BIC. Ms Doc.

² Garden, T ables of Routes, 104

¹ E.I C Ms Doc.

² Garden, Tables of Routes, 32.

BIC. No Doc.

-Franklin, Geol. of Bundelkhand. Garden, Tables of Routes, 144.

cund. from the Rohilla Patans,⁶ who in the last century held sway ' re. In 1774 their power was broken by the defeat⁷ which they received from the British, and the country became subord. te to the nawaub of Oude. Finally, in 1802,7 it was ceded to the East-India Company by the ruler of Oude, and embodice with the British territories

BIJN: UR,1 the station of the civil authorities in the British district a Bynour, lieutense t-governaship of the North-West Provinces, is situate on it. oute from Miradubad to Mozuffurnugue, and \$1 value S.E of the latter town. The road in this part of the route is good in dry weather, and water and Distant N.W. from Calcutta 800 applies are abundant ades. The population is returned at 9,24) v habitants.² Lat. 29° 22 . Jong. 78° 11'.

BIJ MEE, in the territory of tiwalor, a village on the oute nom Caluer to the fort of the lor, 16 miles² E, of tter, 112 W of former Water is about ant, and supplies " iy be had after due as tice: Lat. 26° 13' ang 78° 24'.

BIJULLEE .- At au in the Bappert sate of Oodeypore, estant NE. from Oodeypere 101 miles Lab 25° 7', long. 75° 20'.

BIJOWLER, in the British district of A' ibabad, heutonsi, governorship of the North-West Prov - ., a village on the left bank of the Ganges, 774 miles! N W of Calcutta by is viver nute, 34 \$ E, of the city of A labulad by the same. L # 25° 18', long 62° 11'.

SIJOWLEE, in the British district of Fiswa, hentenantg vernorship of the North-West Prov and a village on the r ute from the cantonment of Etawa to Caipe. and 12 miles2 E. of the former. The road in this part of the route is good, the country level and cultivated. Lat 26° 41', long. 79° 13'.

BIKAIBI," in Writish territory of Singer and Nerbudda, "lieutenant-governor-hup of the North-West Provinces, a village on the route Loni Mirzapoor to Saugor, 235 miles S.W. of "As Res. with 42 former, 27 E. of Latter. Elevation? above the sea 1,263 feet. Lat. 27 53', long 79° 13'.

> BIKANPOOR, in the Bratsh district of Meerut, lieutenant-governorship of the North-West Provinces, a village on the route from Delhi to the town of Mcerut, and 19 miles 44

BIK.

NE, of the former. The road in this part of the route is Lat. 28° 45', long. 77° 31'. good .

BIKARAH, 1 in the British district of L'awa, lieuter int- 'EIC. Ms Doc. governorship of, the North-West Provinces a town on the route from Lucknow, in Oude, by Nanamow failet, to Etawa, and '3) miles² E of the latter Supplies nay 1. obtained in "Garden, Tables of Routes, 158. abundance here, but good water is a ther scar The road in the part of the route is good it country ' rule and well cultivated. Lat 26° 45' long 11 33'.

BIKEEAKEE SYN, in the British district of Kunnary EIC Ms Doc. heutenant-governorship of the North-West Pressures, a t á on the left bank of the Reingunga river, 2. miles N.V. of Almora. L.: 29° 42', lor g 79° 20'

BIKONII OBI in the British district of Dir - spore 1 - S EIC Ms. Boc. sidency of Bengal, a town on the right bank. the "in it river, 78 miles N. et Dinajeport, Lat. 26° 43', los 7 88' 36'

BIKRAMPOOL 1 the British district of Ikerbland, EIC M. Doc. to Kishnugur, 32 parts 8 of the former. Lat. 23 37', long. 88° 23'.

BIKUMPOOR, 1 in the Rajpoot state of Jessulinere, a bri 1 Bollesu, Your in in the sandy desert. . 5 miles N.E. of the town of Jessel mere. Rayware, va, 187. It has a wall of rul i e-stone twenty-five feet hi, h and : Mindred yards square, with very small bastance, and occupies he whole of an emine we in such a manner fast the flat summit is level with the to e-pair of the rampart, are the exterior acclivity of the en mence gives the defence a rather stiff setion On the north sast angle is a round tower of considerable height, extensively meriooking the surrounding country The are four guns moured in various parts of the fort, which garmsoned by a forte no exceeding 100 men, in the service of the rawul of Jessumere The place, though having a ration imposing appearance has little real strength, being complet by commanded by sand/ As at a short distance

At the south-east of t' - fort is a small town, containing about 220 houses, mhabin I principally by Brahmins, who . drive a thriving tratil: beta on Sindo On one side and Jessulmere and Bickanere on the other, and, employ 250 camels in conveying goods, for which they pay no duty. Two temples

bear evidence of the great antiquity of the place, their appearance indicating their age to be nearly twenty centuries. There are two wells, about 170 feet deep, yielding brackish water, and one large tank and 150 small pits of reservoirs for preserving rain-water. The surrounding country is proverbially sterile; but, according to native tradition, it was once fertilized by a river which ran by the town, and has now disappeared. This has stream is supposed by Bolleau² to have been either the Ga_i up or an a tern offset either of the Sutlej, the Ghara, or the Indus, the channels of which are well known to have at various times we defully deviated from their present courses. Population 965 Let. 27° U', long. 72° 16'.

.

٩.

BLLA REE, in the Priti h district of Moradabad, lieutenantgovernor-top of the North-West Provinces, a town on the oute from Coel to Moradabad, 14 miles 8. of the former. Lat. 23° 36', long: 78° 53'

BILARIMOW,¹ in the British district of Cawnpore, lieu--nant-govern uship of the North-West Produces, a village on the route from the cantonnent of Etawa to that of Cawnpore, and 39 miles² W of the letter. The road in this part of the rute is good, the country cultivated. [Lat. 26' 21', long. 7') 51'.

BILGY,¹ the principal place of a subdivision in the British district of North Canara, presidency of Malras, is situate on a stream a tributary of the river Tudri. The surrounding country is mountainous, being a rugged plateau formed by an cupansion of the glass, here of less elevation than in most 3 other parts. Contiguous to the town is a difficult part of the route from Canara to Mysore, and hence denominated the Passes of Bilgy.² The arcs of the tallook of Bilgy is 256 square miles,³ and the population, according to official return, 17,345, indicating a relative density of 67 to the square mile. The town of Bilgy is distant (direct) from Mangaloor, N., 105 miles; from Bombay, S.E., 340; from Baugaloor, N.W., 210, from Madras, W., 380. Lat. 14 23, long. 74° 52'.

BILHAWALLA, or BILLABAREE,¹ in the British distruct of Moradabad, lieutenant-governorship of the North-West, Provinces, a village on the route from the town of Moradabad to Almora, and 20 miles N. of the former. Heber,² who mentions it under the name of Belagary, observes, "I was

E.I.C. Ms. Dos.

² Boileau, 228.

1 E.L.C. Mr Doo.

² Garden, Tables [.] of Routes, 120.

E.I.C. Ms. Doc.

Wilks, Historbcai Sketches, H. 448. 3 Report on Medical Topography and Statistics of Malabar and Canara, Append. iii.

¹ E.1.O. Ms. Doc. Garden, Tables of Routes, 54.

⁸ Journ. in Upper India, i. 521,

8

pleased with the appearance of the houses, which, though very humble, were all in good repair, showed abundance of buffalces in their little courtyards, and were kept will a degree of cleanliness and smartness." The road in the part of the route is rather good, and passes through a level to rate country, with considerable cultivation. Lat. 29° 5', long 75° 55'.

BII HEKI, in the Brutsh district of Bar Alv, within the territory subject to the heutenant-generation of the North-West Provinces, a town on the route by the flurindeo Pass from Barelly to Petoragurh, and 43 miles S ef the latter In consequence of its position, it has some transit is ide, thom the interchange of the products of t. e mountans and Chinese Tartary for those of the plains It elevation accurs the sea is 740 feet. Lat. 28° 59', long. 8(~ 5'.

BILHOUR, or BILOUR.1-A considerable LWE, the prin- 1 EIC Me. Doc. cipal place of the pergunnah of the same name, the Bartish Warm India, 70, district of Cawnpore, lieutenant-governorship of the North-West Provinces, on the route from Cawnpore to Zattehgurh, and 312 miles N.W of the formers. The road in the part of the "Games, Tables route is in many places rather heavy. The tear contains a statutes of population of 5,045 * Lat. 26 .0', long. 80° 9'

BILLASPOOR in Sirhind, a village on the route from IRIC. Trigon. Suharanpoor to Subathog, and 33 miles A.W of the former place. It is a poor collection of mud-built is uses,2 though . Davidson, the principal place of a small district y ding in annual re- India 144. venue of 1,3001, which has later, eacher red to the East-India Company, in consequence of the failure of he to the ste Sikh proprietor, Distant N.W. from I aloi 12 991 L. il 8.8 " Garden, Tables Lat. 30° 20', long 77° 22'.

BILOWNAN, in the British district of Aliga. h, lieutenant- Garden's Routes, governorship of the North-West Provuces, a village on the route from Futtehgarh to Meerut, and 83 miles N.W. of the former. The road in this part of the route is good, the country open, with a sandy soil, but partially cul ivated. Lat. 27° 52', long '78° 32'.

BILLOWTEE, or BILOTHE in the British district of 1 BI.C. Ms. Doc. Muttra, heutenant-governorship of the North-West Provinces, a village on the route from Muttra cantonment to Delhu, and 17 miles2 N.W. of the former. The road is heavy in this part ,* Garden, Tables of Routes, 148. of the route, Lat. 27° 40', long. 77° 36'.

of Routes, 121. N W. Provinces. 120.

Surv.

of Routes, 46, 171, 954.

176.

47

BIL-BIN.

I E I C. Ma. Doc.

² Garden, Tables of Routes, 263

³ As Res avit 25 —Franklin, on the Geology of Bundeikhand,
⁴ Pranklin, at supra, 42.
E.I.C. Ms. Dos.

¹EIC. MS. Dus. ² Statistics of N W Provinsion, 88. ¹EIC Ms Dus.

⁹ Surv. or gastern India, 11 359, 861.

Lloyd and Gerard, " Tours in Himalaya, in 23.

E I.C. Ms. Doc.

1 E.I.C. Ms. Doc.

² Garden, Tables of Routes, 38. BILOHI, or B. WLEE, in the British district of Mirzapore, heutenant-goverflors: p of the North-West Provinces, a village on the route from Mirzapoor to the town of Rewa, and 48 nules? S.W. of the former. It is remarkable for a cascade of the Sanpaira, a small river, which, tumbing over the brow of the Kutra range, fulls nearly perpendicularly from a height of 398 fect³ in its course, to lischarge itself into the Adh, a tributary of the Bilund. Evation above the sea⁴ 1,128 feet Lat 24° 41', long. 82° 19'.

BILEAM, or BH GRAM, in the British district of Budaon, heutenant-governor-lup of the North-West Provinces, z town, the principal place ℓ the progunnah of the same rome, on the route from Fatte Such to Meerut, and 70 miles N W. of the former. Lat 27 50, long 78° 39'.

BLLS ...d. is the British d'strict of Budaon, has tenantgovernorship, it the North-West Provinces, a town on the route from Fut gradual Bioradabad, containing a population? of 5,208. Distant 1.3 index N W. of Budaon. Lat 2019, long 79? BLLWA, or BELAWA,' in the British district of Goruckpore, neutening governorship of the North-West Provinces, a small town, or rather solare, which formerly gale name to the pergunal's now called Shaliphanpoor. Buchanan? describes it as a small, roor place, with a petty fort, consisting of a ditch and of earth of rangart, with a strong hedge of thorny bamboos of the counterscarp. Distant S.E. of Goruckpore cantones a 20 miles. Lat. 20136, long, 83° 43'.

BIMC HUNUK, in B sah r, a halting-place on the southern declarity of the Yessoo Pass. It is situate amilet groves of pine, tak, and birch-trees, is a to-autiful sequestered glon, sheltered from the calling a. a is, and ending on the north-east in a bare, rocky, and steep to-autism. Elevation above the sea 11,950 feet Lat. 31° 20', long 75' 6'.

BIMLIPATNAM, in the British district of Vizagaputam, presidency of Madras, a town on the c ast of the Bay of Bengal, 16 miles N.E. of Vizagaputam. Lat. 17°52', long. 53° 30'.

BINDACHAL,¹ in the British district $\langle 4 \rangle$ Mirzapore, within the jurisdiction of the lieutenant-governorship of the North-West Provinces, a town on t'e route from Allahabad cantonment to that of Mirzapore, 53 nules' S E of the former, and eight W. of the latter. Supplies are abundant, and the road in this part of the route is good. The rown is situate on the right bank of the Ganges, 726 miles N.W. of Calcutta by water, or, taking the Sunderbund bassage, 903 miles; by land 456 Lat. 25° 10', lon/g S2° 30'.

BINDACHAL.1. A range of mountains in and adja- 1 EI.C. Ms. Doc. cent to Bundelcund, of the locality of which Franklin gives, As. Soc. 1 275the following description ;- " They commence at Kesogar, five Franklin, Mem. miles north of Se inda, on the Sindh river, and making a circuitous aweep by Narawar, Chandri, Hirapur, Bugthar, Ajeyghar, and Calinjara, they ccase near Barghar to beion 10 Bundelcund, and continue their course by Lindhavasini and Tara, until they approach the Ganges at S. Palahara, and again at Rajmahal." The appearance of the physical Bundels und, partially inclued by these barriers, is said to be highly proturesque, recembling a vast bay of the sea indentities the land, but bounded and restrained by the heights by which it is skirted. The effect is increased is the appearance of numerous isolated hills, capped with saud wine2 in herizontal strata, " Journal As Soc. isolated hills, capped with said some in in the of Bengal, 1842, laterally presenting precipitous scarps; and hence, in the p 897-Adam, instances of Adjy, with, Kalunger, Ragauli, and some others, Geology of convert-1 into strongholds or hill forts. The most elevated summit in this ray ge does not rise more than 2,000 feet aby ve " Frankling ut the sea. It is surrounded for the most part by an undulating " table-land, the streams draining which fall over the brow in cascades of consumable elevation. On the geological formation the authorities' do not appear entirely to councide; and, "At Res xvii. indeed, the subject seems to have been but superficially in Geol of Bundel-vestigated; but the upper formation is generally sands out, cound. Towards the south-east, the south, and south-west, the table- Bengal-Adam,

land is bounded by mountains rising above it to a moderatet see. height, and denominated the Panna range.

BINDIA NOWAGURH.-See NOWAGURH

1

BINDKEE KHAS. - The principal place of the pergunnal of 1 BI.C Ms Doe. the same name, in the British district of Futtehpoor, lieutenantgovernorship of the North-Western Provinces, a small town on Hindustan, i. 167. the route from Futtehpoor to Calpee, and 17 miles? N W of "Garden, Tables The surrounding country is level and cuitivated : of Routes, 81. the former.

on Bundelcund.

Bundelcund

supre, **5

^{*} The editor of the Transactions of the Royal Asiatic Society descr bes 1 'Transactions, ut this range as identical with " Vindhya," a denomination given to the great supra, 276, tropical zone of mountains running across India. ю

the road in this part of the route is good to the south-east, or towards Futtehpoor; bad to the north-west, towards Calpee. Lat. 26° 3', long. 80° 40'

BINDORE, in the British district of Dinajepore, presidency

of Bengal, a town on the route from Dinajepore to Purneah,

E I.C. Ms Doc.

B.I C. Ma Doc.

(30 miles N W. of the former. Let. 25° 43', long. 88° 10'. BINDOUR, in the British district of Futlebpoor, lieutenant-governorship of the North-West Provinces, a town on the left bank of the Jumrs, at the confluence of the small river kind, 17 miles W. of the town of Futtehpoor. Lat 25° 54', long. 80° 34'.

BINDRABAN,"" in the British district of Mutica, lieute-E.I.C Ms. Dos. ant-governorship of the North-West Provinces, a town beautifully situate on the right bank of the Jumns, and four miles E. of the route from Muttra to Delhi. The water of the river being held sacred by the Hindoos, numerous devotees visit it for the purpose of it al ablation, access being afforded to the stream by numerous fine ghass or flights of steps, constructed of red sone, brought from J. pore, nearly 150 miles distant. These ghats? extend for ne a' a mile slong the river, and are provided w th numerous dews in the, or fance, for the u on - nvenient p-rformance of rites by the devotees. The group plan of the principal temple is cruciform, resembling that of a Gothie church, but of no great Smensions. From its vaulted roof depend namerous idels, udely carved in wood, and the supporting pullars and walls are covered with coarse aculptures. Two other buildings, being cylindrical towers + rounded off at the toy, resemble in shape the celebrated black pagods of Juggermath and the temples of Bhobaneser,4 but are inferior in dimensions to those extraordinary structures There are a great number of other edifices connected with Unidoo mythology; and these become continually more numerous, as various rajahs, or other wea'thy persons, from time to time build ar I ledicate fanes of costly and elaborate workmanship to the seried objects of their superstitious reverence. Crowds ^a Heber, Journ. of pilg ans' from all parts of India frequent this town to offer in Indus, i. 579. their devotions, especially to Krishna, who, according to the

I Hist. Lit. and Rel. of the Hindoos, 1, 194.

* Vrindsvunu of Ward ;1 Vrindahan of Wilson.3 + They are represented in Dat tell.⁵ * As. Ros. avi. 94. * Oriental Scenery, 1795, H .- Hindoo Temples at Pondraband.

50

⁹ Forbes, Oriental Mem. il 418. x

⁸ Bacon, First Impressions, il. 349.

.4

4 Stirling, Ac- / count of Orisan As. Res. XV 807. Jacquemont, ili. 489.

BINDRABAN.

legend, 6 here slew the great serpent Kaliya Naga, which, 6 Paterson, on the lying across the Jumna, stopped its course and poisoned the Hindu Religion. water. Here also he spent has youthful years, sporting with As. Res. vill. 65. Bacon, il. 542. the Gopis or milkmaids,7 and playing8 on musical .nstruments. Ward, Hist. Lit. A tree is still pointed out, at the foot of which he sat, and Hindoos, 1. 194. among the branches of which the marks of his flute are said ? Id. ib. to be seen. In honour of the divinit", a festival is held " from⁹. Gods of Greece, the tenth day of the light half of Kuar (Septembor and Hely, and India, As Res 1, 250, October) to the day of the full moun, at Ba Jobran, where a ⁹ Wilson, Relstone platform or stage has been b. It for the calubition of the Hindus, As, Res. mimic dance, in a square near t' rever-side " liere also was a favourite resort of Rama, who conjuered! Ramana, the great 1 Bobles, Das alte tyrant of Lanka or Ceylon, with the aid of Lanuman, the Indian, 1.227. monkey-shaped dwinity, and his grotesque followers; and in recognition of these auxiliary services, the markeys* which crowd the luxuriant groves around the town are regularly fed and protected by the Brahmins reacipally from a fund provided from an encowment mad by the celebrated Mahratta chieftain Madhape Scindia. Car of those creatures was treated with peculiar attention, as its lamoness, caused by an accident I hurt, was considered a point of resen blance to their benefactor Madl me, who, in his flight from the battle of Paniput, was overtaken by an Aighan, who, with a battleaxs, gave him so severa a cut on the right ! nee," il . the was for " Malcola, Wem. life deprived of the use of the leg of that side . The u dul- of Centres India, gence shown to these troublesome anerals has made them so bold, that they sometimes pelt strangers within reach with stones, dirt, and pieces of sticks. In 1-98, two young carsiry officers of the Bengal army were thus 'ssailed ; one of them discharged a gun at the monkeys, an act which immediately brought upon them the whole body of fakeers, whose stock in trade was thus endangered, and where consequent violence was so alarming, that the officers were compelled to seek safety in fight. They rushed, however, but from one peril to another;

• Wilson' considers that myth narrated in the Reservants to revord + Remarks on the figuratively an historical event, of which he gives the following expla- Dionysiacs of foresters and mountaineers of Karnata, invaded the capital of the ravisher, took it, and killed Ravana in battle." Hanaman was the general of "Ward, Hist Sugriva.*

۰.

61

⁶ Jones, on the gious Sects of the xvi 94.

Lit. Rel. of . Hindoos, 1, 213.

BOL-BOM

produce in abundance and excellence the usual kinds of European vegetables, besides the common Indian fruits. Mangoes attain great perfection. Grapes, pue-apples, and strawbernes. also thrive well; and a few peaches have been grown, but not of good quality. No rank vegetation is permitted to spring up in the cantonment; the hed: - rows are annually cut down to a certific height the place is consequently open, and thus render d is a great measure free from the sources of noxious exhalations. It is one of the healthiest stations in the Deccan, and invitids resort to it from various places. The medical school formerly existing in this place was abolished in 1847,3 and a new school of medicine substituted at Hyderabad, in which are taught anatomy, chemistry, pharmacy, the practice of medicine and surgery.4 Elevation above the sea 1.890 feet. Distance from Hyderabad, N., 11 miles ; Secunderabad, N., six. Lat 17° 30', long 78° 31'.

³ India Mil. Disp. 29 March, 1848.

- ⁴ India Pol. Disp. 16 Aug. 1848.
- E.I C. Ms. Doc.

B I.C. Ms. Doc.

R.I.C. Ms. Doc.

E.I.C. Ms Doc.

JOLAVY, in the British lisk of North Canara, presidency of Madras, a town on the left bank of the Cauly Nuddy, 41 miles N of Honahwar Lat. 14° 53', long. 74° 22'.

IOLEPORRA, in the British district of Cut-ick, presideny of Lengal, s to u on the left bank of the Malanuddy rive 50 miles E of Cut. ck. Lat. 2¹² 24, long. 56° 40'.

BOL! MA, a town in the native store of Kashmere, or dominions of Golab Singh, distant N. from Jhelam 41 mdes. Lat. 83° 87. Long 73° 88'.

BOLL (HUR, in the British district of Proree, presidency of Beyed, a town 44 miles S.W. from Cuttach, 45 miles N.W. of Juggernaut.⁴ Lat. 20° 10', long. 85° 20'.

^a B(LONGO, or BORONGO ISLAND.—The most westerly of a group known by the name of the Broken Islands, lying at the entrance of the Arracan river. Between this island and Middle Bolongo there is good anchorage, sheltered from all winds but the south. The island is mountainous, woody, rugged, and without any appearance of inhabitants or cultivation: its centre is about lat. 20°, long. 03°.

¹E.I.C. Ms Dog. BOMLAY.¹—One of the three British presidencies of India, and so denominated from its principal place, the city of that name. Exclusive of the subordinate territories of native princes, over which the East-India Company exercises paramount political sway, and of Sinde, which, though recently

BOMBAY.

placed under the government of Bombay, may properly be regarded as a distinct territory, the tracts subject to the Bombay presudency form a narrow strip, of irregular outline, stretching for a considerable distance from north to south. This territory is bounded on the north by the possessions of the Guicowar and by Indore, belonging to the family of Holkar, on the east by part of the possessions of the Scindia family, by Indure, by the dominions of the Nizam, and by the territories subject to the presidency of Madras; on the south by the Madras territories, by the Portuguese possessions attached to (roa, and by Mysore; and on the west by the Arabian Sea, the Gulf of Cambav, and Guzerat. The most northern point, Ahmednuggur,* situate in Guzerat in the district of the Mybee Caunta, is in lat. 23° 34'; the most souther 1, in Lt. 14° 15'; the most eastern, near Tahkot, is in lat. 16°,28', long. 76° 32'; the most western, near Ray poor, in Guzerat, is in long. 71° 32'. - Its greatest length, in A brection nearly from south-cest to north-west, is about 660 liles; its greatest breadth, from Oolpar, in the district of Surat to a point near Boorhanpoor, on the Taptee, 240. The area of the cou try within the above limits which is directly subject to the British government, is 67,945 square miles : if the territories administered by or on behalf of native princes be included the area will be 124,233 square miles: † if Sinde be added the entire area will be 176,385.1 In proportion to its area, the Bombay territory has the advantage of an extensive seachest, reaching from south to north, from near Vingorla, adjoining the Goa contier, in lat. 15° 44', to Cambay, at the head of the

* This town must not be confounded with the city of A imedial gran capital of the collectorate of that name, situate between four and in degrees further to the south.

⁺ This extent of area comprises the dominions of the Guessian and his tributaries, which, though situate on the western side of India, have recently been ordered by the home authorities to be transferred to the political superintendence of the government of India.¹

1 Regu	lation Provinces			. 57,728	
Batte				10,222	
Sind				\$3,120	
Nati	ve States	• • •		56,820	
		٠	Ŧ	176,885	
		F 2			67

¹ India Pol Disp. 8 Jane, 1853 14 25 Oct 1853

BIN. .

³ Thorn, Memolr of War in India, 178.

⁴ Thorn, 179.

⁶ Bacon, if. 344. ⁶ ifi, 483, 484.

7 Statistics of N W. Provinces, 97.

⁶ Tieffenthales, (j Beschreibung von Hindustari, il. ¹⁷⁶ Garden, Takiar of Routes,

EIC. Ms. Doc.

B I.O Ms. Doc.

Moorer Punj. Bokh, I, 150.

1 11. 844.

for, urging the elephant on which they were mounted across the Jumna, they both³ were drowned * The British authorities very leniently visited this sacrifice of two valuable lives for a monkey, by mulcting the inhabitants of some of their lands 4 Not monkeys only, but peacocks, regarded as sacred, are very numerous, and are fed with graid raised on fields cultivated exclusively for that purpose; and even the fish in the Jumna are fed⁵ and protected from molestation. So much does Hindooism predominate here, that Jacquemont⁶ could not observe a mosque nor one European resident. The population of the town has been returned at 19,7767 inhabitants. It was sacked in 1757 by a detachment of 25,000 Affghan cavalry, sent by Ahmed Shah Dooranee, under the command of Jahan Khan, who put many of the inhabitants to the sword, burned many in their houses, drove off others ato slavery, and slaughtering? king, defiled the temples of the Hindoos with the blood of those animals, regarded sacred Distant NW. from Calcutta 823⁴ miles, S from by them. Delhi 92 Lat. 27° 31 long. 77° 45'.

BINEKA, in the Prossh territory of Saugor and Nerbudda, heutenant-governorship of the North-West Provinces, a town on the route from Saugor to Shahgurh, 20 miles N E. of the ormer. Lat. 24° 4', long 78° 55'.

BINJOLEE.—A town in the native state of Berar, or territory of the rajah of Nagpore, distant N.E. from Bustar 15 miles. Lat. 19° 18', long 82° 10'.

⁴ BINOA, a river in the Northern Punjab, rises near the southern bank of the Barce, and, flowing south-east for about fifty miles, falls into the Beas, east of Tirs, and opposite Kumla Gurh, in lat. 81° 45', long. 76° 33'. Like all the streams of the Himalaya, it varies greatly in volume, according to the season, being fordable in cold weather, but in the hot season, in consequence of the melting of the snow, becoming a deep and rapid stream. Where crossed by Moarcroft on skine, at the Goldon Ferry, it was sixty feet broad and eight feet deep.

* Bacon' observes, "The natives attribute this revenge to the monkeys themselves, who, with sticks and stones, are said to have driven the elephant before them." The statement of Major Thorn, given in the text, is far more trustworthy.

BIN-BIR.

BINSUR PEAK, in the British district of Kumaon, lieu- E.I.C. Me Doc. tenant-governorship of the North-West Provinces, a summit of the Sub-Himalaya, or range south of the main chain. Distant N.E. of Almorah nine miles) Elevation above the sea 7.969 feet. Lat 29° 42', long 79° 48'.

BIRAHNA, 1 in the British district of Aligurh, lieutenant- I ELC. Ms. Doc. governorship of the North-West Provinces, a village ou the . route from the cantonment of Aligurh to that of Muttra, and 12² miles N.E. of the latter. The road in this part of the ² Oarden, Tables route is heavy and bad for carriages; the country well cultivated, and studded with small villages Lat. 27° 84', long. 77° 54'.

BIRCHIGUNG, in the British district of Kumaon, heu- * E C Ms. Doc. tenant-governorship of the North-West Provinces, an elevated pass on the route from Almorah firt, by the course of the river Goree and Unta Dhura Pass, to South-Western Tibet, 114 miles² N E. of Almorah. It has over the skirts of two 2Garden, Tables great summits of the main range of the Himalaya, designated " Boutes, 55. in Webb's surver peaks Nos. 16 and 17, and having respectively the heights above the sea of 18,166 and of 19,225 feet. The elevation of the crest itself of the pass is estimated by " Journ. As Soc. Manson³ at 15 000 feet. He describes the conformation of 1842, p. the rock as cluvslate, tale, slate, and grey waske, and near N-ium and the Conta Dhoors the top of the pass a few blocks of quartz, all totally bare of Pass. vegetation. Lat. 30° 12', long. 80° 17'.

BIRIMDEO, in the British district of Kumaon, lieute- '#IC. Ms. Doc. nant-governorship of the North-West Provinces, a town on the --Trail, Stat. right bank of the river Kalee, 47 miles S.E. of Almora. Ex-vation above the sea 798² feet Distant N.W. from Calcutt by Bareilly, 842 miles. Lat. 29° 7', long. 80° 13'.

BIRJOO, in the British district of Kumaon, lieutenard governorship of the North-West Provinces, a village in the Bhotia subdivision of Juwahir, on the route to Hiundes, and 14 miles S. of the Juwahir Pass. It is situate on the left bank of the Goree, about a mile below 1's confluence with the Elevation above the sea 11,814 feet. Lat. 30° 23', Gunkha. long. 80° 12'.

BIRKOOTE, in the British district of Beerbhoom, presi- E.I C. Ms Doc. dency of Bengal, a town on the line of railway now under construction from Burdwan to Rajmahal 83 miles N. of the former. Lat. 24° 24', long. 87° 48'.

of h . 1805, 49.

Surv. of Kumaon Dollard, Med. Top of Kales Kumaon. Surveyor-Gen. Map.

E.I.C. Ms. Doc.

ÉBÍR.

E.I C Ms. Doc.

BIRMEE, in the British district of Ramgur, presidency of Bengal, a town on the left bank of the Barrachur river, 42 miles N.E of Hazareebagh. Lat. 24° 17', long, 86°.

E I.C. Ms. Doc.

Rajwara, 79, 207.

BIRMSIR .- A town in the Rajpoot state of Jessulmeer, distant N.W. from Jessulmeer 11 miles. Lat 27° 3', long. 70° 33'.

Boileau, Tour in BIRSILPOOR, in the Rajpoot state of Jessulmere, a small town on the route from Bahawulpoor to Bap, and distant 90 miles S.E. of the former. It has a fort situate on a small eminence, rising to the height of about twenty feet. It is about ninety yards square, with a wall thirty feet high, and four or five bastions in each face, but without ditch or faussebraie. The interior of the fort, crowded with houses, is entered by a gate at the north side, covered by a curtain. The whole is built of a calcareous stone common in the country. The town, situate at the smith and east faces of the fort, contains 400 houses, many shops, and eleven wells sixty feet deep, but with water so salt as to be scarcely usable; so that the inhabitants are generally supplied from reservoirs of fresh water on the north-west side of the town. A high sandhill, a mile south-west, completely commands the whole place On the top of it the emperor Humayun is said to have encamped nearly 400 years ago, but was a fused admission auto the fort. The place is of great antiquity, having been built, according to native report, in the second century of the Christian ers. The chief professing a nominal subjection to the faull of Jessulmere, in 1835 civilly recured Boileau, a British officer of engineers engaged on a massion in those regions, who complains sadly of ill-usage from a host of black insects which assailed him in his sleep. "In the morning, however, it turned out that these black gentry were a large leatherly kind of bug or tick, called jaice; and the places where they had bitten me, turned black, blue, and green, like severe bruises, one of the marks being two inches and a half long, and one inch and a quarter broad; but there was no pain attending those bites, nor any tendency to fester." Birsilpoor has a population of 2,005 persons 2 ,Lat. 28° 11', long 72° 20'.

² Boilean, 229.

E I.C. Ms. Dos. As. Res. zviü. 28 42-Pranklin, Geol. of Bundelkhand.

BIRSINGPOOR, in Bundelound, a town on the route by the Kuttra Pass and Rewa, from Mirzapoor to Lobarganow, 100 miles S.W. of Mirzapoor. It belongs to the rajah of Punnah. Elevation above the sea 1,064 feet. ; Lat. 24° 48', long. 81° 1'.

BIRSINGPOOK, in the British district of Cawnpore, heu- BI.C. Ms. Doc. tenant-governorship of the North-West Provinces, a town on the right bank of the river Rind, 17 miles S. of the cantonment of Cawnpore Lat. 26° 13, long. 80° 21'.

BISALA, in the Rajpoot state of Joudpore, a small town Boilean, Reywarra, on the route from Tokhurn to Balmer, and 16 miles N. of the -105, 188, 217. latter. It is situate at the base of a rocky miles of considerable height, stretching southward for about twenty miles. It has a small hill-fort, and contains above two hundred houses, supplied with water from wells. In the diately overlooking the The road in this part of the route is bil, lying over a country m some places rocky, in others sandy Lat. 25° 55', long. 71 23'.

BISAN UH,1 in the British district of AL, gurh, lieutenant. ' E.I.C. Ms. Doc. governorship of the North-West Provinces a village on the route from the city of Agra to Assighur canconment, and 25 miles2 N. of the former. The re- , this part of the route is "Garden, Tables excellent, and the country high v dinvated a.at. 27 29'. long. 78° 7'.

BISARO,1 in the British district of Alexphur, lieutenant- 'ELC Ma Doc. governorship of the North Wess Provinces, a village on the route from Meerut to Muttra, and 42 mines? N.E. of the latter. " Garden, Tables The road in this part of the " the is good, the country open, with a sandy soil, partially cult ared. Lat. 28° 1', long. 77' 57'.

BISAUT in the native start of Wirwhal, a village ou the #1C. Ms Don. western declivity of the mountain bounding the fertile valley bur of Banal on the eastern side. Lat. 3' 50', long. 78° 16'.

BISENTAUR, in the Peshawur descent of the Punjab, a of Jarma and town situated on the route from Jheli in to Rawal Pindee, 30 miles N.W. of the town of Jhelum. Lat 33° 24', long. 73° 20'.

BISEORA -- See BESSERAH.

. BISHENPORE, in the British Jistrict Bancoora, presi- BLC, Ms. Doc. dency of Bengal, a town on the route from Berhampore to Guide, 1841, vol. ii. Midnapore, 95 miles² S.W. of former, 48 N. of latter. It is gert and Garden, Tables a large town, and has a bazaar, and is situate on the right bank of Routes, 164. of the river Dalkisore, 20 miles S.E. of the town of Bancoora. Lat. 23° 4'. long. 87° 21'.

BISHWUB .-- A town in the native state of Hyderabad, or E.I.C. Ma Doc.

of Routes, 5.

of Routes, 286.

E I C. Trigon. An. Res. xiv 137 -H sigson, Surv. GARGER E.I.C. Ms. Doc.

Bengal and Agri

dominions of the Nizam, distant N.W. from Hyderabad 212 Lat./19° 59', long. 76° 51'. miles. BISKOHUR, in the British district of Goruckroor, lieute-

nant-governorship of the North-West Provinces, a town on the route from Goruckpoor to Buraech, 66 miles N.W. of the

E LC. Ms Doc.

B.I C. Ms Doc.

former. Lat. 27° 19', long. 82° 38'. BISNATH, in the British district of Durrung, presidency of Bengal, a town on the right bank of the Brahnapootra, on the route from Durrung to Luckimpoor. 70 miles N.E. of the Lat. 26° 47, long. 93° 10'. former.

BISOWLEE -A town in the British district of Budaon, within the territories subject to the heutenant-governership of the North-Western Provinces, 22 miles N.W. of Budson. Lat. 29° 18', long. 79°.

BIC. M. Do

of Routes, 76 Map annexed to GeoL of Bundelkhend. ⁸ Adam, ut supra, 398. . . ۲

411.

7 Ut supra, 76,

BISRAMGUNGE. in Bundelcand, a village in the native state of Punna, on the route from Banda to Jubbulpoor, 50 ³ Garden, Tables 1 miles² S. of the former, 181 N. of the latter. It is beautifully Journ As Soc., situates in a woodel yorge, through which the ascent com-Beng 1848, p. mences from the plum of Bundelcund to the plateau on the of Bundelcund. summit of the range styled by Franklin the Pann h Hills. "The path⁵ is cut through, or carried over, granite, $t \sim p$, and sandstone. At first, the ascent, though pretty steep, is not difficult, as there are few large stones, and no rock, rising from Soon, however, it becomes steeper and more the surface. obstructed; granite; traj. and sandstone masses presenting Voyages, 181, 410, themselves in succession.' When Jacquemont's passed in 1830, the road, or rather path, was very bad, and even dangerous, being scap-ely practicable for the light and lightlyladen vehicles of the country It was, however, subsequently Accord. / to Garden,7 "the Bisramgunge much improved. ghat or pass is about a mile and a half in kr, th; and in The first March, 1832, was reported to be in excellent repur ascent is about 300 yards in length; and from the baolee (well), which is situated about 600 yards below the top of the pass, the ascent is very steep. Corps marching this way will always require one day to pass their baggage up or down the ghat, and may halt at the encar pment above or below, according to the direction in which they may be moving." Lat. 24° 50', long. 80° 19'.

E.I C. Ms. Doc

BISSEE .- A town in the pative state of Berar, or territo-

BISSEMCUTTA' K .-- A town in the hill semindarry of BIG. Ms. Doc. Jevpoor, on the : th-east fronther of the president of Madras, distant N from Ryaguddah 23 mdes. Lat. 19 30', long 83° 35'.

BISSLY, 1 in the territory of Mysors, a small town on the BIC. Ms Doc. south-west fronties towards Coory, at sate in a pass through Seport on Med the Westum Ghats, on the route from Bang hor's to Man a of Mysore, 9 loor, 136 miles W of former, 60 E of latters Lat. 12° +, or, Polylong 73° 17' ta

BISS.) WIR, or BUSAWUR, in the ter dary of Bhut- 11 & Ms. Doc. pore, a town on the route from $A_{\rm L}$ a to Apric 7. 68 miles 2 W $^{-2}$ C ion, Tables of former, 1 3 E. of latter. Heber, who is it Peshawer, of stee, 1 des ribes? It is "very prettily substed on the side of a little " wim. 1. 618. rocky emity a e, with a ruinous palace on its a contit, and surrounded by tices, partly planted in regular types, partly scate tered, as in England, over a considerable extent of arable and The neighbouring country above is in deer pasture land and five prafew! such, though unowned, we une elested by the population, and are tame, as if domest sted. There is a bazaar, and ways and supplies are abundant. The transittrade st consider-ble,4 especially : cotto: * sent from Malwa *1 wor, 1 614. and Raipootan's ("stward, towards the Jouna" Lat. 27° 2', ٤ long. 77° 7

BISSOW LLT -- See BISULI

BISTH JULINI ER -See JULINDER DOAD ...

BISULI, or El WIEE - A town, in the north-east of Assimir, 1 171 the Punjah, and on one of the mathern ranges of the Ha .a. lays, situate on the river Baves, which is here about eighty yards wide . There is a large irregularly-built bazaar, but he place is distinguished for the huge palace of the ratah. regardet by Vigue as the finest building of the kind in the East, "exhibiting in its square surrets, open and embacticd parapets, projecting windows, Chinese-roofed balconies and moat-like tank in front," a striking likeness to the griat baronial mansions which in some parts (Europe remain as memorials of the feudal ages. Lat. 32° 23, long 75° 28'.

BISWAH, in the kingdom of Oude, a town on the route 'EIC. Ms. Doc. from Sectapoor to Sekrora, 20 miles² S.E. of the former, 60 ² Garden, Tables

val Tables,

of Routes, 811.

BIS-BLA.

8 il. Append. 36.

⁴ Beschreibung von Hindustan, L 180.

E.I.C. Ms. Doc.

¹ B.I C Ma. Doc. Tieffenthaler, Beschreibung von Hindustan, i. 119

³ Lumsden, Jon from Merut to: England, 6.

³ As Res. avi. If ---Wilson, on th Religious Sects of the Hindus,

⁴ Act of the Govt. of India, ix of 1859. ⁵ Statistics of N.W. Provinces, 120. N.W. of the latter, 45 N. of Lucknow. In the Ayeen Akbery⁸ it is stated to have a brick fort, and to yield an annual revenue of 88,641 rupees. Theffenthaler⁴ also mentions it as having a track fort. Lat. 27° 29', long. 81° 5'.

BISWUK, in the British district of Patna, presidency of Longal, a town on the route from Behar to Gayah, 20 miles W. of the former. Lat. 25° 8', long. 85° 18'.

BITHOOR¹ the principal place of the pergunnab of Bithoor. in the British district of Cawnpore, licut ant-governorship of North-West Provinces, is situate on the right bank of the Gange-, 12 miles N.W. of Cawnpore cantonment. It has numerous Hindoo temples,³ and several ghats or flights of steps, giving access to the sacred stream, to which the Brahmins and their followers frequently resort for the purpose of ritual ablution. Brahma is particularly reverenced here. "At the principal ghat," denominated Brahmavertta Ghat, he is said to have offer st an aswamedha^{*} on completing the act of creation. The pie of his slipper, left behind him on the occasion, and now fixed in one of the steps of the ghat, is still worshipped there; and on the full moon of Agrahavana (November - December), a very numerously stituted mela or meeting, that mixes prety with profit, is annually head at that place." Upon the death of Maharayah Bajee Row, in 1851, the jaghire, situate close to the town, which had been bestowed upon him during pleasure, lapsed to the government, and was subjected to the general regulations in force in Cavapore.4 The population of Bithoor is returned \$ 5,217. Lat. 26° 37', long, 80° 20'.

BITTER STREAM.--A torrent raing in the Sulieman range, lat. 31° 30', long. 60° 58', and flowing through Daman about forty miles, loses its if in the sands before reaching the Indus.

BLACK BOCK.—Situate a few miles off the shore of Arracan, and to the north of Cape Negrais. Lat. 16° 11', long. 94° 16'.

BLACKWOOD'S HARBOUR, on the coast of Coromandel, situate to the north of Point Pondy, and sheltered by the Armegon Shoal: "Between the inner edge of the shoal and the coast is a space from three to four miles wide, called Blackwood Harbour, with soundings from four and a half fathoms near the shore, to six or seven fathoms contiguous to the edge of the shoal."1 Lat. 14° 1', long. 80° 14'

BLIUVANUGIRI, in the British " rict of South Arcot, BLC. M. Doe. presidency of Madras, a town on the route from Tranqueliar to Varavandy, 32 miles N,W of the former. Lat. 11° 28', long. 79° 43'.

BLUE MOUNTAIN .--- A lofty peak rising to the height of 8,000 feet above the level of the sea, and forming part of the range of the Youmadoung Mountains. Lat. 22° 37', long 93° 10'.

BLUFF POINT -A bold headland on the coast of Amharst, one of the districts of the Tenasserim provinces. Lat. 15 47', long. 97° 45'.

BQAD 1-One of the Cuttack Mehals, in the British district | EIC. Ms. Doc. of Cuttack, under the political control of the government of Report upon the India. It became s' t ect to Br. tish suprer sey upon the con- Khonds, 36. quest of the provide in 1801. It is area in 1,877 square milest and its population has been estimated at 61,965 persons. The town is situate in the river Mihanuddy ' navigable for river "senkins, Report craft of considerable burthen from the set to this place, a dis- on Nagpore, 10. tance of 190 miles. It was for overly a more important place than at present, as there are numerous runned temples; but it is still the resident of a petty rajah, tributary to the British "Journ. As. Soc. Beng. 1859, p. 372 gove, ment, and is described as a large fereed village."4 Dis- -Kittoe, Journey tant from Cuttack, W., 100 m.les; Nagpure, E, 330; Calcutta, Unissa S.W. 285. Lat 29 53', long 84° 20'.

BOANUH, in the British district of Delhi, lightenant- FLC. Ms. Doc. governorship of the North-West Provinces, a town on the Western Jumna Canal, 17 miles N.W. of Delhi. Lat. 28° 48', long. 77° 5'.

BOBLENA .- A town of Bundlecund in the native state of B.I.C. Ms. Doc. Jhansi, distant SW from Jhansee 18 miles Lat. 25 15', long. 78° 33'.

BOBILEE .-- See DOBBILI.

BODEGAUM .- A town in the native state of Hyderabad, E.I.C. Ms. Doc. or dominions of the Nizam, distant N.E. from Ahmednuggur. 50 miles. Lat. 19° 20', long 75° 30'.

BODEN.-A town in the native state of Hyderabad, or ELC. Ms. Doc.

1 Horsburgh, i. 598.

through Forests of Reg i 68.

BOD-BOG.

dominious of the Nizam, distant N.W. from Hyderabad 100 Lat 18° 40', long. 77° 57'. unles.

E.IC Ms Doc.

BOD WUR, in the British district of Khandeish, presidency or Bombyy, a town on the route from Aurungabad to Boorhanpoor, 80 miles N.L. of the former Lat. 20° 51', long. 75° 59'.

E.I.C. Ms. Dec

I E.I C Ms. Doc. ² Garden, Tables of Routes, 170.

E.I C. Ms. Doc.

² Parliamentary Return, April, 1851,

³ Bengal and Agra Guide, 1842, vol 11. part 1 448.

4 Buchanan, Survey of Eastern India, ini. 378.

BODYNAIKENOUR, in the Brit sh district of Madura, presidency of Madras, a town 52 miles W. of Madura, 49 miles

S.W. J Dindigul. Lat. 10° 1', long. 77° 24'. BOEN, IIIE, in the British district Hooghly, under the presidency of Bengal, a town on the route² from Calcutta to Burdwan. It has a bazaar, and water may by obtained in abundance from a lasce tank. Distant from Calcutta, NW., - 5 miles, from Burisan, SE., 35 Lat. 23° 6', long. 85' 15'. BOGAREA, in the British district of Bhugulpore, presidency of Bengal, a town on the route from Burhampoor to Bhagulpore, 22 miles S, of the latter. Lat. 24° 54', long '6° 55'. BLC Me Doc. 1 BOGOORAH, or BOGRAH, I within the territory subject to the presidency of Bongal, a district named from its principal place It is bounded on the north by the British districts ¹ Disappore and Rungpore; on the east by the wver Konai, a branch of the Brahmage otra, separating it from the British district Mymensing, on the south by the British districts 'Mymensing and Pubna; on the south-west by the British district Rajoshaye, and on the west by the Eritish district It has between lat. 21' 36'-25° 19', long. 88° 45'-Dinajpore -- 89° 4 °, and has an area of 2,160 square miles.² It is traversed by annerous rivers, flowing from north to south, and indicating the general declivity of the surface in that direction. Of those, by far the greatest is the Konale, a vast offset of the brahmapoetra, touching on the district at its north-east angle, and holding 'a course very sinuous, but in general south, forming for fifty miles the eastern boundary towards Mymensing, into which district it finally passes It is stated to withdraw three-fourths of the volume of water contained in the channel of the Brahmapootra above the divarication, and to have a stream fully two rules in width. The Goggot, flowing from the British district Rungpore,4 crossing the north frontier of this district, continues its course generally south, and in some measure parallel to the Konsie, passes over the eastern frontier

60

BOGOORAH ~

into the district of Mymensing, and joins the Konaie. Its total length of course through true district is thirty miles. The Kurstees, a lar, a r ver flowing south from the joint borders of the British districts Dinajpore and Rungmoor, passes over the north frontier of time district, and holds . very sinuous a urse, generally south. for sixty miles, to its departure by the south frontier. In the runy season it is no iga of for craft of conaderable burthen, but its channel is subject to grea and sudden alterations, from the flatness of the surface and a uvial nature of the soil. The Jamuna, flowing southward from the British distr t Dinajpore, crosses the northern frontier of this district, and intinuing its course general' in the same dirdtion for about thirty-five miles, passes from the district over the southern boundary. It has a "get to clear stream of Buchanan, Surv considerable in pth Its water is considered is remarkably pire of Eastern India and wholeson " During the raunv season it is navigable for craft of consideral le burthen. The great river Attree, flowing from north to se "h, forms for twenty miles the western boutdary of this destrict, dividing it from the British district Dinajpore. There are many other watercourses, either flowing parallel to those just described, or diverging from them, and in the rainy season forming communications ! etween the principal streams, as during that season the country is hi many places extensively inuidated and overspread what reticulation of watercourses.

The climations is extremely hot before the rates set in, about the middle of Inne. They continue us at October, when the cool season commences, during which ways clothing and fires at morning and evening are indispensable to comfort

Bogoor.h is, throughout, a level alluvial tract, though con-* sidered to be slightly elevated in the west of the district, and in that quarter to be also more neglected, being overrun⁶ with ⁶ is ngal and Agra dense jungle. Those jungly tracts are infested by vast num- Guide, 1842, vol 1 Bers of wild bogs and other wild anima's, which destroy the adjucent crops, and thus extend the limits of devastation and depopulation. The wild buffalo, tiger, this or "huntingleopard," are not uncommon ; alligators in a st the deep streams and pools, and are dangerous and sostructive. Rice is the principal crop; the sugar-cane is also grown to considerable extent in the north-western quarter of the district Mulberry

Guide, 1842, vol ii.

R1

plantations are extensive, and the trees constitute a great ornament of the country, besides yielding the food of the silkworm, the produce of which, though coarse, is strong and durable, and finds a ready market, at remunerating prices. Hemp is cultivated on account of the narcotic and intoxicating qualities of its resincus sup. -Cetton is grown to some extent; indigo to a sull greater.

⁴ The population is officially stated at 900,000,⁷ of which number a large proportion are Mussulmans; though it is not easy to account for this in a region remote from the strongholds of Islam, and the routes by which it has been introduced into India.

The towns of the district—Bogoorah, Govindgunj, Nokila, Sbganj, Lalbazar, Sirpoor—are described under their resucctive mmes in the alphabetical arrangement.

The only route of importance is that from south-west to zorth-east, through the town of Bognorah to Dewangungo.

Numerous extensive, and in some instances massive, remains of antiquity are dispersed over the district, but no consistent traditions exist on the subject, and history appears silent respecting this region. The district was acquired in 1765 by the East-India Company, by virtue of the firman or grant⁸ from Shah Allum, of the dewanny of E-ngal, Behar, and Orissa.

BOGOORAH, or 30 GRAH,^{1,*} in the British district of the same name, a town on the route from Berhampoor to Jumalpoor, 129 . Mes.² N.E. of the former, and 54 S.W. of the latter 14 is altuate on the Kurattes, a large river, navigable for craft,³ during the rainy season, of the largest are employed in mland navigation. It has a bazaar, and supplies are abandant; but it is a place of no importance otherwise than so the seat of the civil establishment. Distant N.E. from Calcutta 247 miles.⁴ Lat. 24° 50′, long. 89° 22′.

BCGSADALLEE.—A town in the native state of Bhotan, distant N.W. from Behar 41 miles. Lat. 26° 32', long. 88° 53'. BOGWANGOLA,¹ in the British district Moorshedabad, presidency of Bengal, a tokin on the right bank of the Ganges,² the channel of which is here subject to such great and sudden changes as sometimes to sweep away the towns situate on its banks. From this circumstance, Bogwangola, though a thriving

? Parliamentary Return, April, 1851.

⁸ Treatles with the Country Powers, 133. ¹ E.I.C. Ms. Doc.

² Garden, Tables of Routes, 100.

⁸ Buchman, Surv. of Eastern. India, il. **606**.

ι,

⁴ Garden, Routes, Vi 100 E.I.C. Ms. Doc.

¹ E.I.O. Ms. Doc. Tieffenthaler, Beschreibung von Hindustan, i 538, ² As. Res. vil. 8— Colebrooke, on the Course of the Ganges through Bengal.

¹ Index to Map of Hindostan.

· Bogra of Rennell.

BOH-BOK.

place, and a great mart for grain, with which it supplies the ncighbouring town of Moorshedabad, has "more³ the appear.³ Heber, ut supra, ance of an encampment than a town." It has, however, a pleasing aspect, consisting of neat though humble cottages, with sides of matting, and "scattered⁴ very prettily over a ⁴ Heber, Narrat. large green common, fenced off from the river by a high grassy mound." Distance N, from Calcutts 120 mles. Lat. 24° 20', long. 88° 20'. BOHAN DEVI, in the native state of Gurwhal, a village As. Res xi. 468amidst the mountains near the south-western frontier. and Kaper, Surv. of between the Jumna and Bhagirathi, as the Ganges is call i in the upper part of its ourse. The village is so called from a temple dedicated to a deity named Bohan. Lat. 30° 30', king. 78° 18'. BOHANEEGUNJ, in the district of Ahladganj, territory I BLC. He Doe. of Oude, a tree 32 miles N.W. of Allahabad, 77 S W. of Oude. Butter 'estimates the population at 6,000, of whom " Topography of Outh, 119. a third are Mussulman. Lat. 25° 48', long 81° 31. BOHAURY, in the British district of Broach. presidency ELC. Ms. Doc. of Bounday, a town on the route from Sorat to Founsda, 86 miles SE of the former: Lat. 20° 56', 1 ; 73° 22'. BOHELLAH .- A town in the netion state of Berar, or LLC. Ma Doe. '40 miles. Lat 207 13, long 81° 9'. BOHROOPAH in the British distri " of Cultack, presi- E.I.C. Ma Doc. five miles S of the latter. Lat 20° 24', long 55' 53'. BOILCOUNTIA, in the British district of Kurnool, presi- L. C. Me. Doc. dency of Mairss, a town on the route from Kurnoel to Ongole, 48 min S.E. of the former Lat. 15° 24', long. 78° 40'. BOIRONEE, in the Bruish dustrict of Ganjam, presidency BLC. Ms. Doc. of Madras, a town situate 25 nules N.W. of Ganjam. Lat. 19° 35', long. 64° 50'. BOJAPOMAH .-- A town of Eastern India, situated in the territory inhabited by the Naga tribes, 60 miles N. from Muneepoor, 51 miles SE from Nowgong. 1.st. 25° 40', s long 93° 50'.

territory of the raid of Nagpore, that it W. from Konkeir

dency of Bengal a t wn on the joute from farian to Cuttack.

BOKER, BILUND, or BEYLUN. A river rising in the 18.1 C. Ms. Doc. British distact of Mirzapore, lieutenant-governorship of Agra,

BOK-BOL.

among the mountains of Gondwana, and about lat. 24° 40', long. 83° 20'. It takes a westerly course, and, passing from the frontier of the distruct of Mirrapure into that of Allahabad, falls into the river Tons (south-western), in lat 25° 2', long. 81° 53', after a total length of course of about 138 miles. It is the Belund of the surveyor-general's map; Bailan of Franklin;² Belun of Garden who mentions it as crossed in lat 24' 57', long. 82° 18', by tax wate from Allahabad to Jubbulpoor, by the Kutra Pasa.

BOK ERDHUN.—A town in the native state of Hyderabad, or dominions of the Nican, distant N E. from Aurungabat 42 miles. Lat 20^o 18^o, long 75^o 50^o.

BONOWET: in termtory of Reartpore, a valage on the route nom Agra to Mow, 52 miles² S.W. of former. Indifferent water may be had from we''s, and supplies may be collected from the surrounding ecutry. Lat. 27° 1', long. 779 30'.

BUKPYN CREEK.—An inlet I the sea on the coast of Mergin, ong of the Toursserin province. Its mouth is in lat. 11 17, long. 98° 50'.

B() h I: 1 WALI, in the British district of Allygurh, heute, nant-governorship of the North-West Provinces, a sillage on the route from the curse ment of \mathcal{F}_{i}^{B} ygurh to that of Delhi, and five nules¹ N W, of the former — The road in this part of the route 1 in many places heavy, and confined between sanddrifts, the country open, with a sandy soil, partially cultivated. Let 27° 56', long 78° 5'.

BOKT K.-A town in the native state of Hyderabad, or dominions of the Nizam, distant E from Naudair 23 miles. Lat. 13 12', long. 77° 45'.

BOLACOLE, in the British district of Pubna, presidency of Bengel, a town on the right bank of the river Konaie, 36 miles E of Pubna. Lat. 24° 6', long. 89° 45'.

BOLAN PASS,¹ in Beloochistan, on the great route from Northern Sinde, by Shikarpoor and Dadur, to Kandahar and Ghuzate. It is not so much a pass over a lofty range, as a continuous succession of ravines and gorges, commencing near Dadur, and first winding among the subordinate ridges stretching eastward from the Hala chain of mountains, the brow of which it finally cross-cuts, and thus gives access from the vast

² As Res. xvNI. Geol Map of Parts of Bundelcund, ³ Table of Routes, 84,

E.I.C. Ms Doc.

I E LC. Ma. Doc.

² Garden, Tables of Routes, **6**.

Garden, Tablesof Routes, 44.

E.I C. Ms. Doc.

E.I.C. Ms Doc.

I B.I C. Ms. Doc.

84

plain of Hindostan to the elevated and uneven tract extending from the Hindoo Koosh to the vicinity of the Indian Ocean. Its commencement on the eastern side, from the plain of Cutch Gundava, is about five miles west of Dadur, and in lat. 29° 30', long. 67° 35'; the elevation of the entrance being about 800 feet above the level of the sea, and that of its outlet at the western extremity, 5,793 feet " There is no descent on the " Journ As Soc western side, as the route opens on the Dacht-i-Boowlut, a Beng 1842, p. 54 plain as high as the top of the pass. The total . ength is Ther Mess. in between fifty-four an fifty-five miles, * the average ascent Houch Nart Exp. mety feet in the wale. The Bengal column of the Army of in Afr 48 the Indus in 1839 spent six days in marching through the Hough, 56 pass, entering it on the 16th, and leaving it on the fist of Its artillery,4 including eight-inch mortars, tyen v. 4 Hough, App. 78. March four-pounder howitzers, and eighteen-pounder guns, was convexed without any serious difficulty. The eminences bounding the pass have in gener il no gr at height above it, in most places not exceeding 500 hot, but at Beebee Nunce, "twenty-shi mics " Havelock, i 228 from the entrance. t y are very lofty The Tolan Pas, though very important a a military point of view. a forming the grea communication between Sude and K trasan, inferior is a common val interest to the the orbit, further norbit, Bornes, on the phrough which the Lohani Afghans, in their annual migro Derajut, 99 tions, conduct the man portion of the traffic bety on Hindor tan on the one point, and Afghanistan and Central Asia ca the other. The vessern extrematy and sighest point of the Bolan Pass is . 'at 29' 56', long 67' 6'.

BOLAPILLY, in the British district of C'. idapah, pre- FIC Ma. Doc. dency of Madras. a town 80 noles N. of Cuddapah, 61 E. d Kurned Lat 15 ky, long. 79'.

BOLARUM, 1 in the territory of the Nizam, a military can- 4 E.I.C. Ms. Doc. tonmer for the troops in the serice of that prince, a short . distance from the city of Hyderabad. It is situate on an eles , vated ground of granitic 2 formation, six or eight miles in circum- " Report on Med. ference, and having on its summit an open plain extending to Stamucs of N. the east of the cantonment. The lines can accommodate the Division of Ma. battalions of infantry, a risalah or troop of irregular horse, and 250 artillery. There is a well-constructed hospital in an airy situation, having accommodation for 150 patients. The gardens

* Outram erroneously states the length at seventy-five miles."

-Grif Bar and

dens Army, 121.

I Rough Notes,

28

BOL-BOM

produce in abundance and excellence the usual kinds of European vegetables, besides the common Indian fruits. Mangoes attain great perfection. Grapes, pine-apples, and strawberries. also thrive well; and a few peaches have been grown, but not of good quality. No rank vegetation is permitted to spring up in the cantonment; the hed, rows are annually cut down to a certain height the place is consequently open, and thus rendered is a great measure free from the sources of notious exhalations. It is one of the healthnest stations in the Deccan, and invalids resort to it from various places. The medical ³ India Mil. Disp. school formerly existing in this place was abolished in 1847,³ and a new school of medicine substituted at Hyderabad, in which are taught anatomy, chemistry, pharmacy, the practice of medicine and surgery.4 Elevation above the sea 1,890 feet. Distance fi im Hyderabad, N., 11 miles ; Secunderabad, N., six. Lat 17° 80', long. 78° 34'

29 March, 1848.

- ⁴ India Pol. Disp. 16 Aug. 1848.
- E.I C. Ms. Doc.

B.I.C. Ms. Doc.

E.I.C. Ms. Doc.

B.I.C. Ms Doc.

BOLAVY, in the British list of North Canara, presiderry of Madras, a town on the left bank of the Cauly Nuddy, 41 hiles N of Honshwar Lat. 14° 53', long 74° 22'.

IOLEPORRE, in the British Sestrics of Cuttack, presidenty of Lengal, a tomp on the left bank of the Mahanuddy rive 50 miles E of Cut. ck. Lat. 2 - 24, long. 86° 10'.

BOI 'MA, a town in the native st . e of Kashmere, or dominions of Giolab Singh, distant N. from Jhelam 41 miles. Lat. 33° \$7 . 😨 😿 73° 88'.

BOLL GHUR, in the British district of Puree, presidency of Beys 1, a town 41 miles S.W. from Cuttack, 45 miles N.W. of Juggernaut.' Lat. 20° 10', long. 85° 20'.

"B(LONGO, or BORONGO ISLAND .- The most westerly of a group known by the name of the Broken Islands, lying at the entrance of the Arracan river. Between this island and Middle Bolongo there is good anchorage, sheltered from all winds but the south The island is mountainous, woody, rugged, and without any appearance of inhabitants or cultivation: its centre is about lat. 20°, long 03°.

BOMLAY,1-One of the three British presidencies of 1 E.I C. Ms. Doc. India, and so denominated from its principal place, the city of that name. Exclusive of the subordinate territories of native princes, over which the East-India Company exercises paramount political away, and of Sinde, which, though recently

Вомвау.

placed under the government of Bombay, may properly be regarded as a distinct territory, the tracts subject to the Bombay presidency form a narrow strip, of irregular outline, stretching for a considerable distance from north to south, This territory is bounded on the north by the possessions of the Guicowar and by Indore, belonging to the family of Holkar; on the east by part of the possessions of the Scindia family, by Indore, by the dominions of the Nizam, and by the territories subject to the presidency of Madras; on the south by the Madros termories, by the Portuguese possessions attached to Gos, and by Mysore; and on the west by the Arabian Sea, the Gulf of Cambay, and Guzerat. The most northern point, Ahmednuggur,* situate in Guzerai in the district of the Mybee Caunta, is in lat. 23° 34'; the most souther 1, in bt. 14° 15'; the most eastern, near Tahkot, is in lat, 16°28', long 76°32 ; the most western, near Rat poor, in Guzerat, is in long. 71° 22'. - Its greatest length, in Aurection nearly from south-erst to north-west, is about 660 liles ; its greatest breadth. From Oolpar, in the district of Surat to a point near Boorhanpow, on the Taptee, 240. The area of the coursery within the above limits which is directly subject to the Britch government, is 67,945 square miles : if the territories administered by or on behalf of native princes be included the area will be 124,233 square miles: † if Sinde be added the entire area will be 176,385.1 In proportion to its area, the Bombay territory has the advantage of an extensive seachest, reaching from south to north, from near Vingorla, adjoining the Goa contier, in lat. 15° 44', to Cambay, at the head of the

* This town must not be confounded with the city of A kmednugger capital of the collectorate of that name, situate between four and a degrees further to the south.

+ This extent of area comprises the dominions of the Guicewar and ha tributaries, which, though atuate on the western side of India, have recently been ordered by the home authorities to be transferred to the political superintendence of the government of India.1

* Regulation Provinces

berimonence of the Boadimmont of Lumme.	1	• •	
Regulation Provinces	57,728	-	8 - 14
Battara			
Sinde			
Native States			

176.885 67 I india Pol Disp June, 1858 1 98 Oct 1853

F	2

BOMBAY.

² Horsburgh, East-India Directory, i 409, et seq.

³ Forbes, Oriental Memoirs, i. 119.

¹ Selections from Records, Rast-India House, iv. 140-Report of Mr. Elphinstone.

⁶ Elphnatone, Hist. of India i 423. ⁶ Seletison from Records, East-India House, ir., 1404-Report of Elphnatone,

⁷ Selections, at supra

gulf of the same name, in lat. 22° 16', a distance of 480 miles; in addition to which, along the western side of the Gulf of Cambay, 1 a seacoast of eighty nules. This large extent of coast is well supplied with havens," including Dewghur, Geriah, Jygurh, Bapur, Choul, Boml 17. Bassein, Damaun, Surat. Broach, and several others of less importance? The coast does not appear's be characterized by any very bold h solands, yet it is in general rocky, and soundings increase fast in depth on receding the short A continuation of that bold lofty 'range of mountairs known by the name of the Western Ghauts,3 hough that name is appropriated more peculiarly to the southin part of the range, the more northern being called by the planes the Siadri Mauntains, runs in some measure parallel fo the coast, and, on an average, about forty-live miles4, from if The long narrow tract thus inclosed between the mountins and the sea or sprises together with other proyinces the territory denominated the Two Comans, it e larger portfu of which, stretching outhwards from the city of Bombay and measuring about 230 miles, is a rugged district, traversal by sumerous small rivers, flowing from the mountains, and holding a short rapid course westward to the ses. The riverSovitree, however, which falls into the see at Bankote, in lat. S', long. 73° 5', is nangable from its mouth for thirty mile! . Mhar, within twenty-seven miles of the base of the Finalsbuleshwur range. This tract, at a comparatively recent perial was for the most part a wild, overrun with forest." Now, unid many rocky hils and ravines, there are 1 of a fews Kertin valleys and small plaina, producing fine crops, especially In a military point of view, the difficulty of the of the country increases towards the bulls, and which have many passes, none of them easy, and most of them impracticable for carriages. The table-land ext- dung east of this range is for a considerable space' rendered very strong by numerous spurs issuing fr m the range; among which are deep winding rugged valleys, often filled with thick jungle. About the latitude of Mahabukahwar, the brauches eastwards from the Ghauts are less frequent, and the country stretching out in the same direc-

¹ Commons' Report on Growth of Coston in India, 1848, Quest, 1845 * None of these, however, with the exception of that of Bombay, can be approached or quitted with safety during the prevalence of the southwest monscon.⁴

- 68

BOMBAY.

tion becomes more and more level till the neighbourhood of the Nızam's frontier, where it is an open plain. The extensive and well-defined range of the Ghauts duminishes in elevation as it stretches north, until it terminates about lat. 21° 20', long. 74° 30 m the brow forming the northern inclosing range of the valley of the Taptee In this northern section the overlying geological formation⁸ is the trau-rock, stretching easterly is Journ Roy. As as far as the Nizam's dominions, and southerly to the latit. de Soc 1885, No. 111. of Banrote, where it is met, westward of the Ghauts, h, s's Country from 11 'urated clay called late rite, and on the eastern side by the saudy Geol. Transacts. stone and limestors b is of the Southern Mahratta country. 2nd series, i. 158 Trup is also the superincumbent formation of the Sautpoors from Delbi to Mountains, bounding the valley of the Taplee on the nor h, and Nevrousi, Sumseparating it from the valley of the Nerbudda, of which the 35.10 mary of the Geol. of Southers India. Sautpoors range forms the southers boundary. The particent boundary of the valles of the Ne-budda is formed by the Vindhya range, dee copped by the trappean formation. Respecting the gecker of the remainder of the pressurney, or that lying about us Gulf of Cambay, comprising the rollectorates of Abmeiring, Surat, and Broach, there is renson to think that it is n'egether alluvial, not a rock" or e en a "Transacts. of vestige of a stone of any kind being visible. In that portion hay, in 541lving immediately were of the Gulf of Caubay is a consider. Stewart, Geol. able extent of dopr 20-4 surface, consisting of salt instal, wer- atrata between flowed during the - passoons, and resembling the Run of Cuth 1 yet many parts 2 of the districts adjacent to the Guif of Ca ship & Jacob, Report are among the most a rule in India. In one island of P win, a Evidence before in the Gulf of Cambay, are rainerous fassil bo. wis embedded Select Committee in conglomerate. A gites, 4 com lians, jaspers, and bloodstones mons, July, 1882, are found on the banks of the Norbudda, and exported in large quantities from Cambay to China." (The soil of the northern

parts abounds in soda, which is extracted for the manuface 208, 201, and ture of soap and of glass. The domains subject to this pro- 1837, pp 78, 79. ture of soap and of giass. The normaline subject by thus and Phys. Soc. of sidency may, with reference to physical geography, be thus and Phys. Soc. of Bombay, 1888. distributed :--- "

First. The Two Conceans, which extend from so, to Borth, of the Province, S8, 89. and are bounded on the west by the sen, and on the east by "Friend of India the Charles the "Journal, 1859, the Ghants, terminating in the valley of the Taptee and the p. se. spacious basan called Candeish.

Secondly. The country east of the Ghauts, elevated about

Poonah to Kittor.

Notes on the alwa and Guzerat. of House of Com-Pol. and Foreign. p 43. ⁹ Journ As. Soc. Beng 1856, pp. Gibson, Bketches of the Province of two thousand feet above the sea, sloping gradually to the castward, and containing the sources of the great rivers (bolavery and Krishna, and of their numerous tributaries, all flowing in the same general direction, and disemboguing in the Bay of Bengal.

Thirdly. The alluvial tract circumscribing the Gulf of Cambay, and deeply indented on its eastern side by the estuaries of the Nerbudda, the Taptee, and other rivers, all of which are described mader their respective names in the alphabetical arrangement

The clium at Bombay Island, and generally along the coast, is sultry, the average tempertime of the whole year being about 80°, and the lowest some under 70°. The gratest heat, however, falls considerably & 'ow that of many older parts of India, and seldom exceeds 1:00. The quantity of rate is for the most part very great; fiture year (1831) it amoun ad' at Bombay to 99 64 inches. Alice, M. Sever, . Munsiderably in excess. I the usual amount. To 1953 the 1 of 7 as only 50 78 ~ sinches; and the result of a series of observations, commencing with the former year and terminating with the latter, was to exhibit various fluctuations between the two extremes which have feen quoted. In some larar years, however, the fall seems to have been much greater than an average framed upon such data and even considerably beyond the highest amount in the abov series. A statement more rocen ly published gives the fall i or > year at Mahabuleehwar at 218 inches; at Rutnagherfe, 150; and at Tanna, 106 isches ." A statistical memoir, public ed some years ago, gives the average fall of rain at Bomboy at 80 mches.* In the low alluvial track in the north of the presidency, the heat, unterspered by the mitigating influence of the ocean, is sometimes dreadful,⁹ reaching 115° in the shade, causing frequent sunstrokes, and rendered more distreming by the quantity of sand borns along by every current of air.1 On the table-land east of the Ghauis droughts are not uncommon;² the moisture brought by the monsoons being precipitated into the Concans or on the mountains, and the lighter clouds driven by powerful south-west winds over the surface of the table-land, without descending in rain. Hence have resulted the famines to which this tract has been

** Soe article Broach.

⁶ Trans. Lit. Soc Bombay, 1. 8— Nicholls, on ⁴ Temperature of Island of Bombay.

⁷ Jourm As. Soc. Bengai, 1839, p. . 314—Everest, on Rain and Drought in Indua.

⁸ Bombay Times, Summary, Oct. 1351, p. 131, also id. for Sept. 1849.

⁹ Gibson, ut supra, 37.

¹ Bird, ut supra, 38 ² Heber, Narrat,

of Journ. H Sil

70

occasionally subject. In years favoured by an adequate fall of rain, the harvest is very abundant.

The zoology of this part of India appears to have received but little attention. A cur ous species of maneless Lons is found' in Guzerat, along the banks of the Saburnuttee, near " Capt. W. Smee, Ahmedabad: tigers and leopards are tumerous in various Boc. of London, parts, and very destructive. There are also wolves, hyanas, 1 165, et seq. jackals, wild swine, wild buffaloes, percupines, the ny igau (Antilope picta), monkeys, and other gaadrumanous an unde. Of birds there are the damingo, sarus or gigantic crane, the adjutant-bird, and many others of less importance. A recodiles, serpents, guanas, chambeons, wound in the Southern Concan. Among domestic animals the torse formerly held a high place. The horses of Kattywar shand: as celebraty of those of the Deccan, whence the zapple for mounting the vast cavalry establishments of the native spinces were obtained. The extinction of the ar Loral . I some of those princes, tog ther with the decline of others, and the establishment of general peace under the garamout i influence of the British government, have probably I ou he cause of the declension which has taken place in the quoter of the native horses, which are now of an inferior description . The East-In ha Company have made various efforts to re one their character, especially by the establishment, is the ; or 1827, of a stud at Alligavan; but the experiment kaving then carried on for some years at great expense, and without my advantage, it was ultimately abandoned, and the stal e- bushment abolished. The other "Mil. Disp. to domestic animals to be enumerated are buffalors, camele, time, 1842, swine, and sheep. . Series of experiments, extending over several years, were curried on by government, for the ingravement of this last description of animal, by the introduct on of the superior breeds of Europe and the Cape; .t with I tile effect.5 Wool, however, is one of the exports of Benbay. Bombay Rev. The ass is of a small, weak breed; but the wild animal of that 1949. species, which roams in desert tracks on the northers boundary of the presidency, is a fleet handsome creature.

The staple crops are rice, bajrs (Holcus spicatus), jowar (Holeus sorghum), barley, gram (Cicer, arietinum), kodroo, and some inferior grains.' Cotton of the indigenous species is extensively grown in various parts of the presidency. The 71

Transact. Zool.

Bombay, 28 Sept.

⁶ Statistical Papers rotating to India, 1868, p. 64.

7 Bombay Rev. Consultations, 1845-46.

8 Bombay Rev. Disp.16 July, 1845, 9 Sept. 1846 ;. 7 July, 1847; \$1 Jan. 1649; 9June, 1852

9 Bombay Rev. Cons. 1846.

1 Bombay Rev. Disp. 9 Sept. 1846. Id. 26 July, 1848 ² Id S June, 1846.

i. 20,

American varieties6 have been introduced with much advantage, especially in the collectorate of Dharwar and other parts of the Southern Mahratta country The Lative sugar-cane flourishes in some of the collectorates. In the zillah of Poonah the cultivation of the Mauritus canel has greatly diminished, the cause being attributed to the poverty of the Deccan soil north of the Krishna. Wheat is produced generally in the northern parts of the presidency, and is extensively cultivated in the provinces of Guzerat, where it may be seen even to the border of the sea. It is stated, however, to deteriorate during a sea-voyage, and to be unsuriante to the English market." Coffee floar bes in Belgaum, but for its successful culture neither the son nor climate of the Deccan north of that collectorate are well fitted The other products are chiefly tobacco, ml-plants, and indigo. Complete success has attended the introduction of the potato⁹ in the collectorates of Poona and Kairs. The chief markets for the root are Bombay, Poona, Dhoolia, Aurungabad, Jaulua, and Hingolee. Expemments for the cultivation and preparation for the English market, of flax' and the or rian tobacto,2 have proved unsuccessful. The gardens and orchards produce in great abundance guavas, tamarinds, mango ze,* anana, jaks, oranges, plantains, shaddocks, limes, citrons, pomegamates, and various other tropical fruits. 'The more elevated "arts east of the Ghauta: produce , Jaches, figs, Srapes, and apples The mulberry was some time since introduced in the devated tract about Poons, with a view to the production of sik, but the experiment has 3 Id. 9 Aug. 1848 altogsta or failed.

* To f llowing account of the mango y given by Forbes .'- "The mostly " ¹ Oriental Mem. useful, puntiful, and best fruit is the sange (Mangifera indica), which grows r madantiy all over Hindostan, even in the forests and hedgerows, on tres, equal m size to a large English law, but in appearance and foliage . more for subling the Spanish citistant. The valuable fruit varies in shape, colour, and flavour as much as apples do in England. The superior kinds are extremely delicious, and is the interior resemble the large yellow real of Venue heightessed by the flavour of the orange and anana, and so plentiful are mangoes in the hot scason, that during my residence in Guzerat they were sold in the public markets for one rupes the culsey, or 600 pounds in English weight for half a crown. They are a delicacy to the rich, and a autritious diet for the poor, who in the mango season require but little other sustemance."

Among the trees found in the Bombay territories are the teak, bombax, Agansonea dalbergia, Suritenia febrifuga, acacias of various kinds, especially the catechu, the Bassia latitob i or mhowa, bearing a vast profesion of flowers, the petals of visch, when dried, resemble rasir a appearance and taste, a ? are largely consumed as food as vell as for distillation, by which process a spirit is obtained which furnishes the most usual intoxicating beverage of the aatives There is also a great Palms, both the e coaprofusion of trees of he importance nut species and the pa myr. or that from which i' . . ap is drawn to be converted into as int vicating liquor, is such on the seashore, especially in the South Concan. The baniary tree or bur (Ficus inc ca) at ans a great size or the banks of the Nerbudda, at the north - exu-mity of the ter. 'ory and in the vicinity of the town's Broach, one of the species, the kubur bur, is considered to is the vastest production of the vegetable kingdom.

The importance of trees, in '9 far as they furnish at '4 of food, or timber for the var no purposes to which that which is applied, are too obvious to sive been gverhooked in any age, however low its rank in part of monimation. The induced advantages of those beautitu + cod actions of natur - have been ascertained and admitted sly a a period comparatively modern. Humboldt, and s brequatly other writers, I we shown that trees perform important functions in regard to he productive powers of the soland tim character of the character, as well in influencing the supply of one of the first and most indispensable necessaries of an mal existence,-water. In every place where trees have herd easly even extirpated, the upply of water has been reduced, the for dity of the soil has been diminished, and the character ft'. climate he determined. Their preservation is consequently a object deserving "Hention, not only on the ground of your direct utility, but as possessing perhaps even a strop or class on account of the indirect blessings of which they are the instrumente The authorities of India have not been insensible to these claims upon their notice. In March, 3 54, 4's Court of In retors authorized the unappropriated surplus of the annual grant of 5,000 rupees to the Agri-horticultural Society of Western India to be devoted to the plantation of useful wees in differ-

nt parts of the presidency." In June, 1845, a scheme was irawn up for carrying out the operation under the above anction. Two principal objects were embraced by the scheme : he first, that of planting useful treve along the various made roads and highway thoroughfares; the second, that of the formation of plautations in waste places around different villages, to be restricted in the first instance to the five collectorates of the Doccan; namely, Dharwar, Belgaum, Sholapore, Poona, and Ahmednuggur. The scheme having been approved by the government, and an annual outlay sanctioned to the extent of \$,000 rupees, operations were commenced in April. 1816. The five line source of for tree-planting was the mail road from Par all to Poons. a distance of seventy miles; and in the course of the serior screral thousand trees, consisting of various spe ics,-tamaruid, mango, babool, &c., were planted along the line. Simultaneou. with these proceedings, a circular was addressed by government to collectors, assistant collectors, and other authorities, containing instructions for the preservation and extension of tree-plantation generally throughout the country. The former object-preservation-was sought by endeavours to cherk the destructive practice of burning large foresttumber for the sake of charing crops of dry grain from the ground previously occupies by frees, and by prohibiting the felling of trees galculated to because it sful timber, on povernment lands. The latter object-est-nsion-it was hoped to advance by inducing the native sucordiante officers to take interest in the planting of trees on waste spots around the villages, and by offering small rewards to persons who might be able to show at the end of a specified period a certain number of thriving young trees of their one manting. A public notice was also issued, in which, after a suring the people of the interest taken by the government in the promotion of measures tending to their anchioration and comfort, rules were promulgated pointing out the svils arising from the scarcity of trees, and encouraging individuale, by the offer of rewards and other marks of public, approbation, to plant trees on their own lands. To these rules were appended the following lists of trees as best calculated to thrive in Alerent parts of the presidency.

Guzerat .-- Tamarind, babool, kirnee, bugool, mhowa, shewun,

yehela, pullus, tunnus, teak, sissoo, brab, mango, neem, bher, wur, peepul.

Concans. -- Kullum or kudum, 'alen, bondara, tamarind, mango, shewun, parul, wurus, yehela, kanta saeer, deodar, kheir, kokum, babool, jambool, phanas, teak, wowlee, naudrock, bhendy.

Deccan and South Mahratte Country.--Babool, white kheir, mango, wur, peepul, tamarud, yehida, jambool, neem, bher, nandrook.

Of valuable trees introduced into the government gardens at Hewra, on the great line of road from Bombay to Coloutta, the following may be specially noticed: mahogany, logwood, satinwood, blackwood, bt. Job.'s bread.

. - Besides roadside trees and wattered plantations, the Itembay territory possesses many wooded tracts of sufficient magn tude to be termed forests. The purpoint of the port of Bonday as a great naval depôt would make ally direct attention to such descriptions of tumber as much be beneficially employed in shipbuilding; and the tenses won of the forests within the presidency was formerly detant an object of importance, and officers were appointed for this duty by the local government, About the year 1824 the conservator's stablishment was broken up, probably in consequences of the discontinuance at Bombay of bunding line-of-'s-tle ships for the Crown. After the lapse of twenly years, however, the want of such an maitution became apparent; an establishment for the conservation and management of the forsts of the Bombay presidency was then organized, and Dr. Geboon superintendent of the Botanical Gardens, was in 1847 spinointed conservator of forests.

Manufactures, of which there were formerly some of importance, have generally jielded to the competition of the cheaper fabrics of Britain. Surat, long celebrated for its cotton goods, now produces scarcely any. Boorhanpoor⁴ has from the same cause lost the silk manufacture, which it formerly carried on to a considerable extent. Paper is made at Poona.⁵ The manufactures of the presidency may, however, be regarded as of slight importance in a commercial result of view, being restricted to such branches as are indispensable in each locality; and cotton and other raw materials being shipped for

Report from r'ect Comi of ouse of Lords, 330, p. 3374 Jacquemont, oyages, vi. 576.

Britain to be manufactured, and sent back for the use of those inhabiting the place where the article was raised.

From the extent of seacoast, and the communication afforded by the Taptee and Verbudda rivers, there is much facility of commercial intercourse between different parts of the territorics subject to the presidency. The trade with other parts of India, as well as with Great Britain and foreign countries, is also considerable. The practical anneles of export are cotton, wool, Cashmers si awls, opium from Maiwa, coffee, pepper, ivory, and gums The class in posts are piece-goods. thread, twist, and yarn (of all which the quantities imported from Great Britain are very large), metals, raw silk from China and the eastward, tes, wine, and beer. The value of the foreign export trade of Boulay has more than doubled in the ast twenty years, and port crunts to about 7,000,0002. stering. Several sources con. - ate to the supply of the governent revenue: among that the principal are the land assessit me' daties immexcise, and opium, passes or ment, cermits for the transit of the Jrag from Malwa to Bombay. The government reven in two all surress is returned for the vear 1851, at 4,430,7701

Consultable efforts have been made of late years by the government to improve the means of communication. The principal roads are-i. F on Bombay over the Bhore Ghaut in Proup, and thence diverging in various directions, to Satcara. Sholapore, Ahme dauggur, and Narrayengaum. 2 The Bombay and Agra road, traversing the presidency in a northcasted direction, and affording families for the exchange of the produce of Berar and the north in parts of the Deccan for that of the more western districts. 3. The route northward from Bohrany to Surat, Browh, and Baroda. 4. From the port of Vingoria, and Belgauni, in Dharwar, and continued thence to Hoodles, one of the great cotton marts of the Souther 1 Mahrota country; beyond which it joins the road anding to the port of Counta, in North Canara.

In furtherance of the comprehensive system of railways which has been projected for India, a line was some time since commenced from Bombay in a north-easterly direction, and is now open to Tanuah, a distance of about twenty miles. From

76

this town its construction is rapidly advancing to Shawpoor, via Calianee, whence it will be continued either along the coast by Surat, Baroda, and Neemuch, or by a nore easterly direction through Candeish and Malwa, to form a junction with the East-India railway from Cocutta in some part of its course through the North-Western Provinces * In either asse a branch India Financial from the main line will course if the great cotton-field of Berar with the port of Bombay Another branch, diverging at Tannah or its vicinity, will be carried in a south-easterly direc tion to Poorsh, with the inter on of effecting a junction with the line from Madras, proceding through Cuddapah and Bellary. Mordee Bay, now usindated by the sea, has been pointed out as the most eligible the for the terminus of the railway at Bombay. A project has been accordingly sanctioned for recovering this locality from the sa; and a portion of the space reclaimed is to be appropriated 1 the purposes of the railway ? ? Emancial Deep

the population of the south a part of the presidency of 1853. Bombay is principally Mahr ata and crassits generally of cultivators of the soil. The branches of the Chants, stretching out to the eastward from the main ringe south of the town of Sattara, are held by Ramosces," a hill trile of ore civilized and " selections from subdued than the Bheels. They dy not gat and further south East india House, than Colapore, or further case than Ber pair, and have no. 1826, 1- 140. - language but that of the Mahratta-, while they researche it dress and manners. In the South a Count the majorary of the population is Mahratta; that troff and a portion of one Ghauts and Deccan to the east of u, being the original and peculiar seat of the race.9 The north-eastern portion of the 914 145 Bombay dominions, comprising the vale part of the valley Mauratian 1.2. of the river Taptes, including the attention basin or valley of Candeish, is partly inhabited by the Breen, who are considered to be an eighth' of the whole population of that ' Graham, Sketch Though deeming them . ives, seconding to the dam what the mabiting the district. hight of their traditions, an aboriginal and Jis mot 1 well, Province of which once held the fairest parts of In ha," they now sutmist 2 Transacts. Roy. in sundry degrees of barbarism, from " # . wage" t of trings As Soc . part i. termed ' Nahals,' who exist perfectly wild among the moun- the Bhills. tains, subsisting chiefly on roots, fruits, and berrus ." to those supra, 3. of more plastic and better-constituted frames of mind and ,

Disp 17 Aug 1853.

But, Hist. of

Khandesh, 2.

body, many of whom have been organized into an efficient military force, perfectly available for local services, and the remainder reduced to the condition of tolerably orderly and useful subjects. Farther weet and north-west, in the collectorates of Broc. a. Ahmedabad, Swat, and Kaira, this aboriginal population is found intermingled with some other rude Gibson, ut supra, "tribes, denominated Coolies, Doo 1 . Chowdron, Dooblas, and Koonbies, besides Grasias," suni. still lower to barbarism the the original race, and Breamine As Jains, Bhoras, a pecuhas class of Messulmans; Musuler E. of other descriptions, generally deconded from Ar biage; Sindhians, Beloches, or Mekrama, Su the city of Bominy and its vicinity, besides the Brahminists and Musselwans constituting the bulk of the population, there are Christians' of the Romanist, Protestant, and Armenian persuasions; a considerable number of Parsees,

" For the superistend ness and good government of the , Bast-India Comp. ministers of the United staurch of England and Ireland," in the presklency of Bons' . . the Crown was empowered, under the add of \$ & 4 Wm. 4 e .\$5, to constitute the bishopric of . Bombsy, subject to the melesiastical jurisduction of the bishop of Caletta as mutropelan of India. The ecclesiastical establisbaurta if this providency consists of a "ishop," an arch (deach, who is also a staplain, seven chaplain, aclusive of the arch+.rcon, and sixteen assistant-chaptains, statumed in various pine of the produlency. The ecclesianical rindiction of the eishop of Bombay extends over all places under the control of the gove nor of Bombay and his political agents, including - Cutch, Sinde, and Aden. There are two ministers of the Church of Sortland at the presidency, arpointed and paid by the Erst Indisa Company under the provisions of the act of Parliament above noticed.

> Marthutal and Canarese are the two languages prevailing in the with and south-eastern parts of the presidency; Guzeratti at the northern: the Bheels, though differing in so many respects from the bulk of the population, have in general no distinctive language? Persian and Oordoo are

25, 31. ⁶ Forbes, ut supra, ii 247.

⁶ Jacob, Report on Katteewar, 20.

7 Journ As Soc. Beng. 1836, p 315, Trans, of Lat Soci Bombay, vol 1. 51 and some Jews.

9 Appendix to . * Report of Com Com, Indon Territories, Jur .. 1852, p 826.

1 Ms. Doc. of E.I.C. Lithographed Man. on Languages,

* Transacta Luy. As. Soc. 1 88--Malcoim, ut supra.

4 Id. 81.

* On this point Malcolm observes,! "An intelligent Bhill assured me that some of the Satpurn Bhills had a language peculiar to themselves. but I have doubts of the fact."

employed to some extent as the languages of business and Marwari,⁸ Portuguese, and Arabic, are also in ⁸ Bombay Calenof etiquette. use.

dar and Almanack. 1846, p. 150.

The government is vested in the gave mor and three councillors, styled "the Governor in Council of Bombay," subject, however, to the "superinter dence, di ec in, and control " of the Governor-General of India in Council.

Civil and criminal justice are both administered in the territories subject to the government of Bombay by the courts of the East-India Company, in addition to the Sapreme Court, n which the judges are appointed by the Crown. In the former class the functionaries are appointed by the local generation at, and the law administered is embound in the regulations of that government, and the legislative acts of the government of India; in the latter, the modes of processure are assimilated to those of the courts at Westminster. The jurisdiction of this court is, however, limited to the prostoncy town, except, in regard to British subjects.

The most convenient work of considering the details of area and population will be to follow the venue division into collectorates, which are as follows :---

€.

		Aream		
		Square Mil	ka Popul	ation.
	Burat	1,629	\$52,	634
	Broach		290	
	Ahmedabad	4,356	650,	
	Kaira	1,869	\$80,	
	Khandeish		, 778,	112
	Tannah, or Northern Concan		1 81P,	649 1
ą	Pounah	5,298	. 66 5,	J 9 6
	Ahmednuggur, including the			
	sub-collectorate of Nassick	-,	J ail,	585
	Sholapore		67:,	115
	Belgaum		. 1 ,02 5 ,	×62
	Dharwar		* 754,	385
	Rutnagherry, or South Concan		~ 6 55.	358
	Bombay Island, including Colaba	18	• H16,	119
	Kolaba Territory, now included	l		\$
	in Tannah	\$18	•	721
	Sattara		1,005,	
	Carried forward		67,915	10,021.305*
				79

. ·	Area in Square Mile	_ J	Population.	
Brought forward		67,945		10,021,805
Sinde - ! ·				
Shikarpore	6,126	,	350,401	
Hyderabad	30,000		6 .0,811	
Kurrachee	. 16,000		185,550	
د.	*	\$3,120		1,087,762
Native States in connection r	mik 🚬			•
the Bombay government.—				
* Barqda (Guncowar)	., 4,399		825,526	
Khyrpore (Sindaha	5,000		105,000	
*" attywar ,	. 19,850		1,469,900	
	. 8,445		500,000	
Sewant Warres . 1. A	. 800		120,000	
Cutch	6,764		500,536	
Mahratta jagh	3,775		419,025	
* Petty States to Guzeral.	16,617	,	1,030,933	2
		60,650		4,469,925
		180,715		15,578,992
111 · · · · · · · · · · · · · · · · · ·				

The average relative density of the population being eighty-

six to the square mile An argued marine force has long been maintained at this presidency. Such a presision being peculiarly called for by the necessity of being prepared to quell and overawe the native pirates, & well as pose of Arabia. The following table exhibits the naval force of the Fast-India Com any at Bombay, maintained at da antical cost of 24: 8111. The steamers employed in maintaining the semi-monthly communication between Rombay and Suez are described as packet-vessels. It may by hore stated, however, that the East-India Company are about to relinquich the duty of conveying the mails between Suez and India so soon as arrangements can be made for its transfer to other hands.

Name of Ship.		Description of Ship or Vessel.		
Aucklau		. •	Frigate.	
Queen			Ditto	
Semirámis			Ditto.	
Secostris	: * .		Ditto.	
Ferooz	•	-	Ditto.	

* The territory of the Guicowar is now under the political superintendence of the government of Indus; and a similar arrangement has been directed to be made in respect to the tributaries of that prince in Kattywar and other states. .

Name of Ship.	Description of Ship or Vessel.
Zenobia	Frigate.
Ajdaha .	Packet
Acbar .	Ditto.
Victoria	Ditto. 1
Berenic	Troop-vesser
Medusa	Iron steamer.
Snake .	Tender ,
Hastings	Receive
Chve .	Sloop
Fiphinstone	Ditto.
Euphrates	Bug.
Palinurus	Ditto.
Tigris	Brigant
Constance .	Schoone
Mahi	Il tto.
Margaret	Cutter
Nerbudda	Ditto.
MaldNa".	Surveying ender.
Cardiva	Ditto.
Bheema	"attemte
Pownah	Ditto
Comet .	Iron sites
Assyria	Ditt : *
Numrod .	Ditt.
Metcor	Date. 1
Planet	Ditto
Setell to	Ditto
No and	Ditto
Conqueror	Ditto
Meanor	Ditto
T 1	Datto
Jhelum	Ditto.
Chenaub	Ditto
Muotnee	Pendent-ressel
Euphrates	Li a vessol
Sutledge	Ditte.
Beeas	Ditto.
Ravee,	Ditto
Kedywarree	Wooden ditto
Dromedary	Ditto.
Nitocris	. Iron steamer
	. tron stokuller

The military force of the presidency consists of a regiment f artillery, comprising one brigade of horse and four battamis of foot, a corps of engineers, three regimes of native ght cavalry, two regiments of European infantre, twenty-* An augmentation of force being required in Indus, consequent upon sl

nine regiments of pative infantry, and a marine battalion. affording an aggregate (November, 1851) of something more than 34,000 regular troops . There are, besides, a regiment of Poona irregular horse, a Gazerat provincial battahon, the Guzerat urregular orse, Candersh Pheel corps, Kolapore local corps, Rajpootas field force, Sawuntwares I c.d corps, the lelooch battal are (two), the deinde irregular horse (two egiments), Cu 🖗 irregular horse, Southern Mahratta irregular torse, Butnagt wy Rangers, the usine veteran battalion, and wo police corp-, jurnishing an aggregate of nearly 18,000 men, he whole constituting a standing force of nearly 52,000. The forces of the Q own as the same period (November, 1851). placed under the sources of the military authorities in the presidency, were something above 6,0.0 making a grand total of military first in his East-Indis Company's service in this presidence (1994 and 1993). And a strong then serving within it, for a that 33,000 was . The principal divisions of the array ar as folless; the numbers are those of the date already mention d (Neyamber, 1851) :--

	Luropeau	Native.	Total,
Prosidence Garrison- Head-gearte , Bombay	· 678	3,264	3,942
Southern Jivision	1,899	8,117	9,516
Poona D vision-	8,736	10729	14,165
Head-qui ters Abmedabad	1,376 1,14	11,528	13,204 587
Aden tore Sinde Livision-	() 59	1,403	× 961
Head-quater, Kurraches Rajporta a field force	2,461 181	12,964 3,757	15, 1 25 8 938
Deduct Madias troops	19.50 4	52,637 3,504	63,141 8,711
Deduct local and police corps.	10,297 , 53	49,133 17,951	59,430 18,004
Total reinlar "moops, Crown and Company s	10,244	31,182	41,426

¹ India Mil Disp. 7 Sept. 1858. the annaxation of Pegu, another European regiment has been added to the infantry of this presidency.⁴

The government educational establishments are placed under the control of a Board of Education, which consists of certain members nominated by the government, and of three native gentlement, elected by the Elphinstone Institution. The educational institutions are divided into two principal classes the first congrises with the vermacing schools, in which elementary instruction is conveyed through the medium of the native languages; the second class embras 4 all those institutions in which the English tongue and the literature and sciences of Europe are imparted.

The following table exhibits the number of institutions, distinguishing the English seminaries from the vernacular, the amount of the government expenditure, as \mathbf{f} the number of teachers and pupils —

	Rink.	Kracia a	1 10.14
Evolish AND MIVED INSTRUCTION Elphinstone Instantions— College Schools (two) Branch schools (two) Grant Medical College Poonsh school Ahmednuggur school Surat school Ahmedabad school Ratnagherry school Dharwar school		0. 2 C H C O V P H C	+∵ 520 404 27 169 52 2,27 40 40 40 67 ~ 51 40
Poonab Sanscrit College VERNACULAR INSTRUCTION. No. of schools. Presidency		(3) 73 135 87 55	305 2,068 423 5 (159 2,2110 8 (2 3
Total	1,50,408	23.	11,994 13, ia)

The Elphinstone Institution was founded for the study of the English language, and the arts, sciences, and literature of Europe; and is supported partly by government, partly by private munificance — The immediate management of the institution is intrusted to a princepal, assisted by a connect — Its objects may be thus stated: primarily to impart such useful knowledge as more be suited to the various positions in hife which the pupils are likely to occupy, and secondarily, to afford to a portion of them academical in truction of a higher character. The strate Sanscrit College, which was established in 1821 for the preservation of the ancient literature of the country, has could be amalgamated with the Poona English school. The trut Medical College is also under the charge of the Board of 1 macation ω

The wonderful enveltemples, excavated in the rocks at Karli, Il jun diring Ellora, and some other places, indicate, from their Curactorities, that formerly the population and , rulers ... the growt of India were of the Buddhist persuasion 4 At the som wave out, however, of the Mussulman invasion, "Brahm "." mpears to have been universally prevalent, and the west 5 was flagrant idolatry of the Sivards of Somnath Patan sign down upon them, in the year 1024, the exterminating strack of Mahmood of Uhuzni. The Con. an appears to have for been conquered by the Mussulnians, under Mahomed Shah, the Balmanifiking of the Deccan, in the year 1470; fort; yaks having been spent in the obstinately-resisted conquest of that regged track, which, after all, remained but improverty subjugated. The tract more to the east and southeast? vovprisi g the present collectorates of Dharwar and Belgaund and the province of Sattara, was part of the Brahminical r alx of Buayanagar, whose resources in in expedition against we kipp of Beejapoor, in the early part of the sixteenth century, are described, with more than crient desaggeration by the manalis." of the Portuguese. This power was in 15657 destroyed by a work Wear of Mussulman hags of the Deccan; and the sisteriets " Lourgum, Dharwar, Colapore, and Sattara, incorporated with the stations of Beejapoor, the ruler of which was one of the unfederated princes. The more central part of the presidency, comprising the present collectorates of Ahmednuggur and Poona, was first invaded^s by the Mussul-

John Royal As. Sec vol. vi. No. xi: 204-Sykes, Notes on Ancient India

⁵ Perishta, il. 484. Elphinstone, Hist. of India, il 655.

(translation), i. 236. ⁷ Perishta, ill 130. Elphinstone, Hist. of India, il. 184.

⁶ Faria y Souza

8 Ferishta, j. 369.

man armies, by the command of Alla-ood-Deen Khiliy, the Patan monarch of Delhi, about the year 1303; and its conquest appears to have been completed? in 1319, by his immediate "Ferishia i. 389 successor Mobarik Khiljy. The general revolt of the Deccan 1 14 1. 497. against Mahomed I oghluk occurred in 1850, and t wards the Elphinstone, Hist of India, il, 65 close of the follow ag century (1490), up in the extinction of the Bahmany & Pasts, this tract was formed mid a Massulman state, under the den analy not Ahmeda 1 mr, 2 by Akmed, the * Perishts, ni, 189 founder of the Nizam Shahi dynasty. Suraleish, in the valley Fighnstone, Rist of India, il. of the Taptee, appears to have been first reduced under the 660 sway of the Mussulmans by Alla-ood-Deen & abou: the com- & Fernita, i. 379. mencement of the fourteenth century, and, after various viers- Biphinstone, it. situdes and struggles, i much into an independent state by Malik Raja 4 The remander of the territory of the Last-India + Riphinstone, il. Company under the presidency, or that portion lying about the Gulf of Can bay, formed part of the succent kingdom of Guzerat, which, invaded, overrun, and innin de this relinquished by Mahmood of Oburn in the saily part of the eleventh century, was conquered, in 1.2 17,5 by the troops w Alla-ood-D en. of + Periodia, i ser, Subsequent! to the general covolt of the Decan, it "". Delhi became the scene of snare's and bloodsted, mtil 1391, when it was formed into an independent, Mussulman state by Muzuffur Khan, a Rapoot converted to Islam. The islands of Bombay and Salvette formed part? of the daminions of Profinstone, it. Guzerat in 1429, and though temporarily just, ware? recovered 714 1 673. and retained to the time of the arrival of the PJ-Magnese in India at the close of the #f eenth century, The Courses appear to have commensed their comparcial and warders operations on the coast of this presidency about 1508 ""Diu & Gronotorical operations on the court of this prime unity south a set the south, and Abrigment of seems to have been their earliest permissions settle south and Abrigment of Fara 8 South by there, by leave of the native sovereig an they boilt a factory, Bogs, in his which was fortified 1 in 1534. Bombay was List whited to the Poststa, iii 507. Portuguese in 1509, when they took? A Marsaulinan ship; and "Paris y Bouza, it appears to have soin become one of their permaning posses- it i ars. sions, as in 1531 the Portuguese expedition destined against Gos rendezvouseds thereat. In 153 hahadur Shah, hung of f 14. 1, 847. Guzerat, ceded4 the island of Easter, "to the Portuguese in a id. i s78. perpetuity. (The first British establish sent within the builts of this presidency was made at Surat in 1601.*) In the latter

692

ŧ

Tumslat I. 198. ² id. 1. 146.

* According to Briggs, in a note 1 on his Chronological Abridgment of s. Perinta, ill. 626.

9 Charters gravt. d. to the E I.C (r (N 1001, p. 60))
1 Bruce, ii. 3 416, 429.
2 Id. 11, 492
2 Id. 11, 492
4 Id. 11, 404
4 Id. 11, 404
5 Aut.

4

⁶ Id. 11. 52.

5 Id 14 814.

* Id. ii. 536

3 Annals of the E I C. i. 163, 176,

part of the sixteenth century, the territories now subject to the presidency of Bombay were, in a great measure, reunited to the realm of Delhi, by the power of Akbar;⁵ but the resumption was not completed until 1637, under the reign of Slah Jehan.⁶ The Last-India Company in the mean time pushed its commercial conc rice in western India; ris affairs being under the manages st of a governor and estimil iding at Surat, and waves i's +Ection7 was styled "the Presidency of Sural." In 1601, the idead of Bouly was by the crown of Portugal cede 2 . Gal yown of Ergland, as part of the portion of the in' 'n Cash ale of Portagel on her marriage with Charles II. ; The Portugate, local authorities, however, for some time evaded the transfer, and at length but partially complied; and Charles, feither from vexation preserve worthis r motive, in 1669 granted⁹ the island to the Test-India Connany; but the ? ortuguese. 2 has continued to retain the islands of Salastte ald Karai ,a, long pur to al a course of annoy L. e and bostility highly provide Like to the Brilish settlement. In 1676,5 the English (rown granted to the East India Conjuny authority to establish a mint? at Burbay, and actual standing many adverse Monautyscep the prospent of it a utlement was supidly of the increase. / In 1683, "Imbay way liclared" by the Court of Directors the seat of the sesident is and also their principal station in the East Indreed in the surre car Captain Keignig the commander of the Wet-In". Company a military forces in the island, revolted and my liatory local authority of the East-India Com, any, studiamed cost of the Crown. The state of the settlement at this tune born testimony to the great efforts made for be inprovement by the East-Indua Companya, during the short time which had elapsed surg its , equisition. They " had strongle ' the large sum of 300,000% on fortifications and improvements, hid constructed an excellent by bour, to become the report of English trade. The gar ison' of Bombay consisted of 505 men, and the island was supported by its own reverue." Next year arrived the mandate of the Crows, that the island frould in forthwith restored to the Com, , who accordingly resumed possession ; Faris y Soulas. He does not however, specify any sutherity ; and Bruce2 states that the fattery at Surat was founded in 1612 by virtue of a firmoun from the emperor Jehanger.

. 85

but the precarious state of their affairs and the strength of the mutineers caused an unconditional pardon to be granted.. The intended change was now, in 1685, carried into effect,⁸ and the s Brace, II 583. seat of the presidential government transic red from Surat to Bombay. In the succeeding year, the president was declared Governor-Generel of India, and the est blishment at Sup.t reduced o an her w. The ambition of the sourceigns of Delhi had overche "a the Mussulman's stoms & the Deccan, which had been the bulwarks of the r faith resums the Brahminists in that part of India; and the Lyrains and intolerance of Auralizebe excited a spirit of regulation of a retaliation among the Mahratta Brahminists which, formented and directed by their notorious leader Sevai - ultimately overthrew the Mussulman sway, and in ats place ashal which no various Mahratta powers that have in turn a. - umbed beneach British supremacy During this struggle, trova the middle to the close of the seventeenth century, U - Mi raitas extended their dominion⁹ over nearly the whole of one trust governed by 9 new, Hust of the presidency of F. Jay; and the manage re of behalf of the Mahreitas t 141, East-India Compart: when g therefore the forester the prova- Eh thereone, Hist. bility of the ultimatic success of the Mainantas are being more immediately capage id their hostility, all migd the particular policy of faming Los ties with Sevajer and has an Listor & tuga 1 Don, Mat of meurring the enn is of Aurungzobe, whose Grees in 1688 in- Matrices, 1 284. vaded the island of . Tombay, and besore town, but f. on a prose if 641. after will drew, on the payacut of a tree theoney. The Fact that monarch, in consequence of the one in the T. T. S. S. who took several ships belonging to his disjects.

The extension of the dominions of the Fast-T dis Company on this side of Line was 13 g very slote, " herug an wet con Sned Porbes, ut supra, to Bancoote and Fort Viccorna, as juired in und from the Duff, Hist, of Mahrattas in exchange for Gherinh, to he island of Bundhay Mahrattas, il. 99.

* On one of those occasions. Khafi Khan, the nate I tetorate of the reign of Aurungzebe, "was sunt on a mission' from the vestoy of Guzerat to 1 Elphinstone, il. Bombay. He describes his reception as being conjuncted with great dignity \$19. and good order, and with a considerable dist. rof military power He negotiated with elderly gentleries in rich cluches, and although they sometimes laughed more heartily than became so grave an occasion, yet he seems to have been favourably impressed with the r souteness and intelligence."

of India.

of British Empire in India, if 160. Duff, Hist. of Mahrattas, il 274 Porbes, ut supra, 3 984 S Treaties with ~ 861. 6 Duff, ut supra, H 286. 7 14 300

- a Historica. Hid.
- " Id 1.2, 1.3.

* Duff, ut supra, ii 364.

* Doff, ut supra, ii. 870

Ut supra, L 333


BOMBAY.

ź

nd the factories of Surat, Broach, and Ahmedabad, until 1774. when the British authorities taking advantage of disputes * Thornton, Hist among the Mahrattas, captured * the islands of Salsette and Karanja, having stormed the fort of Tanna, the main defence of the former sland. Both were formally reded to the British Y fue i eaty concluded on the 6th March, 1775, with Ragoba, w to was rec mised by the Bonilay governat as Peishwa. Nativa Princes, The vir de it's treaty, Rugoba had be's supported with a force / 1,500 men of all arms, including 45% Europeans,6 and at Anass' . oattle nas fought, the result of which, though little decisive in 'ned to the British. The supreme government disappoper of the neaty had connection with Ragoba, and equited for agend to Poles to treat with the musterial par " "ishow the in "" " "tion of the Bombay " wernment The treaty of Pecrande, cenduded on the 1st March, 1776. was the rea . Rapple was now had to his fate. Peace was oncluded we this conducting the mainter at Poona conducting the repeasy suring the magnity of Malgrow Narrain, the infant That is, who with a continunous sat of Narrain Rao, one of we appear at Raraba, To this . By the British obtain 2" to 4-sion of the proguntigh and city of Bronch. In PHT. edit out France fit, anding, a ship be arging to that nation as the Change a stre of the Jossan, about thirty miles an the Bonibay and the terrenty of the Mahrattas, whose a war appressed so a versionally heating to the British, sur e no + derive in' determined to me dating" that the Ragola 14 power of frige sarly prosdenties of a ragainst his man he forth at Pours opposed to the In con interests. In 17.-, a fa m'consisting of 8,900 men,1 destined to act again . Sona, a Allespatched from "Pomizy", It entered the Decem brouge the Bolge Clint, and advanced to Tullyzaon, within Igucon miles of Poona. There o is encountered, Larassis, and near a surrounded by a Mahrutz face reputed to consult (150, Way sen, the British army b we " pa ne-struck, destroy a the Kyter part of their mores, the wathe heavy guns min a tank, and took? to highl, clos: mged by their active comies. The manage's of this wretched expedition concluded at Wargsum, about ten miles above the Bhore Ghat, a convention, by which, as the price of the release * According to Forbes,' the number exceeded 2,000

of the forces from their hepeless position, Salsette, the adjacent islands, and some other places, were to be ceded to the Mabrattas. These concessions acre deavowed by the governor of Bombay, and a correspondence of six batterious of infaniry, a proportionate derive of artillery, and some cavaler, vica had been despatched by the Bengal government, and partil under the comment A of Colonel Goddard continued its course from the vicinity of the Jumny across Worthern R. Hoston, " " morton, Hist to Surat In the commencement of the year 1780, Chinel In etsupra, in Goddard took Dubloy and Ahmedabid, while the portions of the British force maste acquisitions 12 (10) a ; " " In the close + 14 in 404, 416, of the same year, Bassen was the kent by all lard in person. 423, 484 That officer, in 1781, a banced on the mast to Poona to the foot of the Bhore likes, but Her prov _ sut appears to have been merely with a risk risting lation, and, beit 1 iousi attacked by the Marrattan 1 main of inations retreat to \$14. 142, 442, 445. Panwell, the port at which thops were sensitly unbarland for Bombay. But a matter being thru, of these brassing for Bombay. and indecisive oper " . . a greaty was, in 1954," Included ut Treakes with th Salby, on terms we evhat humiliating to the Ho Gah govern- Native Powers, ment, which engaged to abundon the interspect Ragoba, and surrendered Basse a south o acquisitions an Guarat, with the exception of Broach, which was subsequently made over to the evi-Mahrolta chie Selidia O. the forth end wand of Surat, 44 107, 44 in 1753 the British automatics of Bardbay ubtained from Givina Lao Girman & Fort of the tank Surat and she adjacent man mathematic fit. In an antering to the family is in sur a competeid ; Son for the relinquishment of their, chim. b see At the same time & Brn sh subadiary force as formed for the "support of the Juinger. whose authority was established ag wet his oppositive, at a few smart actions L. 1790, a tre my of offensive and defre per albert e against Tipp to Laltan hal been concluded that see the Tralish government, the Peishwa, and the NLAM; and the Peinawa was doo a party to the treaty of peace ancladed with Tippoo in 1702 ; In 1754, the young Peishwa, Baderow Nurran, died. To secure a continuance of his own power, Nana Furnavese (one of the Mahratta ministers) endeavoured to exclude the leg limate her, Bajee Rao, the son of Bagoba." But Nana's views were frustrated by Scindia, who arrived at Poons with a large force, and







BOYRAY.

placed Bajee Rao up in the vacant throne. Scindia's influence in became paramount at Poors and he soon annihilated the inde pendence of the Peishr & . . fernmart. In 7 92, a conter . took place between Scin. i. a d Haika. The Bis'iwa joine of ma the 25th Wething The Peilwa Add Jami, havin . previor of integrated to the Mitisle wai the sit his court 1. enters and a defe sive the use with the Company of See. 17 the lash of tust of Hyders had, what is here is cede telo wry for the south pares of a subliming forme. Shows over the the Mudantha readened by Lord Wellesley, and af on the & refuted in treaty was concluded by Bassein, by while the thing the fight to repair and it's Bas from Company to have a start of hart a start to that to feld-main Front Station Stratter with practice and all & a you for white to willing to the solution " 1 - 1 - 1 + + + Peacel ODS not a prove is the 2 aargo sie haittain ?" this for a c i had at 25, i a rupues, ' post del se estalle e fie and ty stille de a inn fe 🚛 🐨 👌 🕯 🚛 🕹 at ditional a nucl sum is 100,000 ropers suchal Level View charge being defraved bet ing to the brit filsges with a Ĵ, viel as i a nue to tan a wint. " - " our asic 30 er to be tegarded as hu in stort a (f. chei) of the in the the store of the store wing the mental actuale, it was - - - the was - - ment in all be added a 150 Southarf for & the F . 3 "ince we Bundal Mit. I during up to the in the include over to the Briand station of the sent a sometrial of he is Lions . We and b' at obded by the weaty of Bassein. It (orginity districts were used by Scindia, under a path of Serji & gengann, to the . Lies & goged in sid + 1 st 2. and by to particle spaty of Pours, a pratical i she of comprehending the Twy and terning whitewater, was in to the British. It the tree had Sur day in 180m, etc . could a s and " assolidary; former techos, the () , ceded to the Britisle various uns and show forming co parts of the e flocturates of Apmilabas pal Kaira, the island and harbour of Malwan,"" or Sindidre obtained by treaty from the shah of Kolupore, and is a f

Thorntonia of British And In India, IL

 Duff, ut supra, Jii 351.
 Treaties with Native Powers, 485. Duff, ut supra, iii. S51.
 Bd

year the fort of Vingorla, and he - in Gunarand, Bumbo, with year the fort of America, and the state of since summers, now their respective parts were such as all of since the regard of Treaties, at summers, 505. of Six unitwarres of 1815, and a ninder at Punden sur of Duff at supra, iii. Generadhue treated at the since and enverse ho sol, and the second sol of the British graves of the second sol of the second politicand a pretto and an a transfer of the pretto and a second and a second and a second and a second and a s , лајод 📓 y. In Thishwa, 19 K of เวยาอังเมง ร. โคร่, รศต. nmater, Tr ubure, the's congrand or the tod. Out a states against Fine appeared to the to the ashy the not it and in the the partie tart of the for 'nă Kakee and u folk 15 br 4 Leiv du State & m and per war in part of his Mo . 24 8 the THAM CH Bomban . The state We that I shart a 5O1u⊸ prese 📲 📜 " without 141.7 den b, T in 45 Bel 12 · tanning ool B NOR SHOW ST. '3. _? R. din this way 7 WK I the tam log stor. H. I. Nik bitr tiat and the second second excluser for his S.M. 1.4 gar n sat Same Stra r in sitanto: OL THE SUP DEST the Smit iesty 14117 70 Ab & Law St. h. + Ke + st fei ea the way the formed amp 3 i to ance span , the العن أجعو " I The state was shown the bardendy the state as the Batter and the state of the sta and the . White ad, prive the train fire as ince of the temp Accort fur to the state the state 🕴 ats 🖓 🔊 ANN ANTRA 578 · 5 * Al _ obsmmed I file ity," is no The state of the shirt think tourd is known A. A. Strang Sticky Strengton 1 iule for two setter H wi mishta, the set in Winzerst Unive the a right the Lay aga se in Lana.

To ; P Bouch, this ... w ' ward baiwark is continued Sea and strangthand by a wape or rad f stats The more worthern, which is joined a way interd of Bunbay by e causethe others primore spinish partied Tubbs, or Lighthouse T July Atalis Bar matter Old W. and I Land by a causes" + - - - Store 1 13 + ghe miter, staing tains, an this dutter ill r t is one ie. Here's Mont. 194. Th is the here islands, sew acons disas break were istending it sea by frin norshin at "C applicate A to Make to or you by the rales.

northward, rolle, alsebas alfabenas and at ach sone seture in the set of a corner letted by Von & th Travels in 7 24 Les Alagana in governa & raight ft . to the taken el be the block is the min we realth, 4 Bombay Publ Jahmet, Disp. 28 Aug 'e 88 -579- 150 a madeed, but 1848 % Id. 19 Oct. 184/ in A un, that 600 4.38 and be with a larmy a state party a 了承示。 36.0 has solve train . AL MUSICAL 🗛 . Accous 🎜 F - - mulity 19 1. . . . of the man j 🏹 🗰 na requiring the standard is an at the first is a tim he the Bertick are being to an orden. In Brusselt and to 14 his fell, which are being to blo spirit the respect of a looked of the gradient in the second and the between more I buyy the fact this was the a fit hats & of India er a sprift A. B. B. A. Cor ale serve ed. ¥Եა ∿ the view of view of the state is the distance of the distance of the state of the s Grad + Pull + My Ag watter 212 the first such as and parying chills a such subtract of the start 6 Horsha g'h Tranges of rock of is and the running write is tach , unit A it their es . thirt of all is model which are, only they but above Which the end the interior of the survive on a speed the second contraction of the second hid , The stores parts of the fel fid mys he she was a reason to the the the state of the second to the second to the second to the the second to the the second to the the second to the seco to a synamp, wheat, during to a cor ther wor the miny mor soon the houses try separates for fail out by water, som .

457

times for several months, Bowfar I-land in commig from seaward appears very w, me M. Har, Hill, toth y of middling height, in an ga standar ppearance of wing of httie towards the sea of a contract of the sea Among the en some white building a forer enset will spigned port if flag taff at the r intervente port on lift a it is a shed to the north as of Boundar ere a and a forer of the south not

" :. "Hill, fartlice in Vitis in a 1011 it a firgen if but Stera War I. S. aufer Cur t, ored w.A true at soft me nor not in production Su that is a state of the state " a er sa of 'ar sal vad, 1 283 a. Plisse "pendix s third applit of is cotimated at er a train in may armon of with I The "at a r committee bour is mi 3 able in hit me aparite miner for any t House of Combour is no we share where may a so timate the safeto and at the weiler would be find the safeto and the safeto at 11 MR, Oct. 1881, / at a state of the state rin. Dan to have york (ant but Or in all to a t y the sumate service gas the shanta turesque, ly th called b"

The buse sutnate of the souther concernity Chart strud: its for is 1. U Pots there red of the to , no are sig of ven fathoms * or china ar nuc 8ea. the art ... a the rises sufficient to prove at a prove of the second state of the seco To " Hobid Natrat. De of Journ 1 216 " ; connecting Attile of a gild Wi mail St. org. T and in the state the tide mean (7283) it. hore wen ismer for a mane harcenter mont Para M. .#

The state has a will a to Prosta man . Africa and to re non a La pe, the speak a reellend is is harbo a or Opm-bay and a facilities for groundstard is well as for our of the Bombay bue to wips it the line, on U. W. Sip. . . Reportion Set. frigates in boy the a a Reitish ray a ribit h sen h us Commole Jug 1832. months. The course of Big ay L . To be Tree have using a see Polincal. ships of any fore Sund and A first is, b twee is of forests of M. blast frame strate sources sumplies of

Ben.t. #83. n 947 Fron Tides

timber with every wind that blow Flax of good quality is also the productor of our a the prof : Indy ; it is calculated that " I win the way to be 'm' and a 's' renewed every welve yean . It's the built aff a anoing fourteen or filteen

· years my · head in a life to the iny, and we reconsidered as the start of the start of the start of the sector and eight a stas on In . Saut Mr and pust part for the tary. The W. = \$/e, a size . " dain in shipe its fore of the start is a shipe its fore of the start is the start is the start is the start in the start in the start is the st successes it dia we with y hom har " llore thendy the Locones, al Ant ; * Kun Ile , riges " . u so ' Na 'udda, have been we what the at for ler and the 's what a set

It ins been in the White " the Maralingne weily ab y4 We ask a in its comme will not the inc. will do the its "Rqualle" " bour a te ducture of noral accommondation, and s. attaction the warder of agnide ad relatively to Bu fort par 1 1 Malatin 24" " o' eld fa a vor fort in similar, 15. I buttoin extranty of the think and at 12 Wonder's Terre Used in Month to - after in circu to + By " Volencia, h 1/4 fortier I " hatt me of respectively or plately or rimar the the in a write that it was materly ? while thing the for whe to us an an ind closely there is for tally him of work it. I there and in a is a configuration to any friends must have server y explored. " Li formet the other in the esplan ', al come other mocau 'estar Tames " 's , how-esplan's late yers greet blued to the securit 's ten nace' Still rure recent, " areas the solution of the ball te 's 's gives quer'synt has con , the bit ments of derence, some et g them augest to an effented they are the en thek triely to be while to a ping maning a In the dispersion of the exectant to y sprow there is noved at a har z' - 2 lately made," and nice an animplated Nm & acts , djector , bette system at drosting has be a is to a de a devise for marie at as the presence with see ply of & Leisome water Among the res where a building the Comment House

3 Thomaton. GALDEN P DI Countries and to L. F., 419 . *

Appendit to " Report fruge / Select Colamba of House of Commone, 1 2 1892, vot z. fobucal and Foreign 30

Bomha . Disp 21 5 🚜 * 1845 Id 4 Tune, 1845. 14 20 . 4 101 14. 5 O. t. 14' 5 7 Bomba; Disp. 21 M. 1844. India Public Die? 21 Dec. 11. Friend of India, 1853, p. 390. ⁸ Bombay Pub Disp. 12 Jan, 1848 Id. 28 May. 1851.

extending along one side of a square planted with trees : it has a fine colonne h " and rantings the government old of a " Von Orlich, 1 88 saloon, and libr. The - is a large mid handway a general within the fort, 14 a Pr. storian place of worship; and a church has been " " y " on the sin of Coloba, " " Bumbey Eccles. there are consideral to a transformer and the worth-was Disp. 9 April, 1851. Id. 23 March, of the fort on the first is a so input of the in a so low, that dure, the name of the induced of the many places finder the and the erry minication being the fit of cut off. Fre Er. var int bit either than the Lawner in residences ber # the real production prethers and Berger & Government How , while the to the go of we etting gos went . ment respinces i the study on at Far Six has north of the fort, and another at Valabur Roins.

Lito any Evenum torns, Bombay has supervice searchy from the asual of the . . & very destructive conflagration twin ning is Colling bottom ing in the shop of the buy Pub marine for the lineworks "Converte of 190 horses work is don't and the loss of a provide water in sotion inco of rue en a bout 0,6 ", " et and the state of the of the state of the eres sendu g and the ine, amide write personal I agent, the for e at his dialost at the organized or attempts to sto, it the for r at his dialost at the engaged in attempts to sto, it is programs on the of rate. The mar he program in fire daty works abtumer . real First from 11+ " her up jesty " verin pre. L a the same not differ that then render adhed to be an a human. Some of the same adhed to be an a or of any acts is any tellberate data as a niteralis-regart of suparament a same death, which is an ad ordina v wonts to V Many, sons of the occan. "Aboring these could statistic way give the polic that of the lower flow of a house, the hupper y . of which is a way there w . deposited a number . A terrals of P' . at I ture it at diality along and to re , or that make actually brought to the outer futty, amounting to sa of t thousand ; onight v ight, while friester to of burning me " als were falling arour . . . -

Bombay is the stat of a caprean group whous and a contain tuted under latters pulsed in the for some powers

granted by act of Pull ment, and consisting of a chief just which is one pulsace of deep from the decision an appeal, subject to certain lind ations and condition of lies to the queen in council, The powers of this gand a fvery extensive, muster r on sir art, i filmer, consistons of the crusts of white, the ecclesiastic fan anal farts, "" the cliudication of cases chi holy oney. Angle is the a continue-tithis's, and such he pour we de Supror the -be the ret 16 % 17 Vict. 195, ret. 17 " 1050d, 4, 1 / 1 . w contentplate sorth things it in the world' have it's (as of India, the nature of thick contraction be ar the sted The chief court of the some by set led the Sudder Low Int it andtions are to hear app its fait to district where here of out the presidency, and the chercited a potentia tup + ris apover those courts Among the public stable when at I to as mey ba commutated, and antre of Commerce ul hPart of Bombay, " Drige 1) be and " which the child Ind, for sch is here may a due word mis her and Lother at the sch of vich of the Arts and Collean Server Bank : the proceed to verys Jank; several insure not composite; som 1 mbr stean-Tarig tion Company for Bonday (ra, r) (, the Loval Asiatio Softwy; the institute general libe, r, no Bombar Geographical Scoicty; tae Musical and I had Ecolegical Bonbey; the Americaltur interior Weiner a dia, and the Bombay Income The State of the ast the state of the cutions for the constitutes a set of ent and religious set as. Amusements of secisity mostly is fation, sport ter, are u och encourse day thopeans, with the is at as not prevented the for and of the port the profile of the & the same of gol, a the English of Schet A and the also indicates prevailed the subgence of a numberal tests so prevaled bone in the count of the ar ministration tution will be i at Lie til hours and the time of the state of the -One strange des fan estime "Interday : In the

The copulation, s cause is a variou with a second of to a frue if you journed it as index a diverse, in the later of the provident of the second of the seco

cluding the military al the floating population of the harbour, were as under the

1,203 Jains, Lingae + re L 6,936 Brahmins . Hindow , of othes . . Ye**s** 289,995 24 755 Muserlerros - Parse 🌂 1+4,698 Jens. Native Corr ice **4**8 Lado-L. tob. .33.77 It ! . Pringer ŏ,0⊧ 3 Pure Europea : Seedee, Negro 889 7,118 Other castes 566,11

The parsuits stad occupations of the v with gre of coa'rs various, and, as S & . her great cities, KS. . proportion whose avocations will not sustain without the Air without damage to them reputation. In 1848 'A dis mere and mose extraordinery system of plunder way to be and some of those en arned of it, brought to justice this starus was organized "it's is the precision the light be looked for in a P'an for property horful object where I and Conducted by mon habituation to his mess and Aux monda oted with its The number of seguns e meed it at are unted to นึ่งเริ่อ two or three how ed, and re operation, the . . u carried on without interrup 1 m, and alt to a with interrup 1 m, a before the disvery, wahout as [chen on the part of fast anyactio. la kivily but quietly transfaced from ous load to "hi - Then landed in the ord nary we statte in file cooling, is though ther and be lega to the to a state pre- by the the shore to have a state or marche set of personal and the to the substance and en a vor the gorop an Mana? (without any attempt at concealment - 145 th. Re- was the principal business of the gang, who, it were, it was bed red, & casion-

BOMBRA.

ally varied it by sugge ling and encours zing piracies, though they did not actively cogage in . hem, as I by participating in is a rolits of materies and burg tries Admitted in the town. It was feared, has I, that crimes of deeper tinge than those against property might be charged upon the gang. I ough this herd of 1' derers continued to exercise their craft for on the third of a century without drawing upon the selves the motion of the government, their existence and occupations worreth tor to mar not enrocial id with I in out whose silonce Ass secured by that fore for fing of conduct in Ind a manad for caste, or by a resort to have site a. These man very infeed said to an . A dreaded by those who know them and this part is the power of the government. The is the power as period as period and well or ganized. if hid a about the hor, su attacts what we der him. a cashier, and a numerous hay of inferior officers . A al and ashora. A regular sof of make mure key 1 with de most scrupped as see as or, and the dynakin of profits was made with the strictest jety. And body, up if for such surposes, could scared. L there the exist in any part of Europe for any inter party in a state be reg Ned as pretty outurn, that the * * he exercise May fifte sion of plunder in that quarter of the games do not some the business or appartion fueir un-lawful gaus with the precubin which marked the recodings of this hedy of marsuders (I's extrance allows a curious illustration of the recruiar means of Lucia. by sty as comnared with that found at here. * *, ... **

The teny ration of michaeles in proportion to the la hude, being de inches of

The a part of for very a noisered very in builty; but it has of how years given by imported, the proper of downs to the pupulation in a dimary scale in we closely a programting to that A! London.

Barlony is distant for Calorita, W., 1,040 miles; from Mar. J., N.W. 2005; John M. M., M., Ja, From F derauad, N. M., 40, Con The of A at S., 285; full Rows, N. W., 75. Lat. 20 57, Jang M. P.

BOMPEA A in the southwest monther of Bengal. It is bounded on the part is Bonie, on the south by Bheracole

³ Valentia, Travels, 11 197.

⁴ Friend of in a Journal, 1853, p. 166.

I E.I C. Ms. Doc.

and Pallers, on the eyet by Kounjur, and on the we the Sumbhulpore. It extends from has 21° 11' to 21° 38' and from long. 84° 11' to 85° 11'; is "a ty-formail . " kery b from easy to west, and thirty in breadth. The . is is 1,244 se are miles.2 2 Stat. of Native The val , the ray has been estimated at 10.0% spees per annum - The tribute is a linely 310 supers, but it is diminished in 200 rup - de 2 in consequence of the Raspore road passing throws, the take. The people - ۾ ' ٿ mated et " nit 56, T. "," are said to be an ages, and their & . " " entiraientary to be ac . tter 4 **}**

BOMETGUT.121, w the British district fifther a we BLO Ms. Doc. sidency of Bombay, a town five miles 27 Stre ro . from Coomta to Dharpar, 24 miles S. of the that Tat. 15° 6', long. 75' 3'.

BOM! VI in & Entish district of AL the With lieutens.at- 'BIC. Ms. Doc. governors, " of the North-West Frovinces, a Clage on the route Ly the Kutry Pass from Allahabe 117 72, and 118 miles? AL of the introduction of the 20 for Tables route 1 sting gaves in country level, we have a ki, and of the 2, and studded with small introduction of 10 for 34 BOMOREE, in Bundles 14, 5. he ray or principality of \$BLO. Ms. Boc.

Oorcha or Tel ree, a town on the state I'm Ages to Saugor, 180 m.les: R.l. of former, 93 No. and latter. It is stuate on a " Ger's Subject rising ground and ' arther pleisant place, 11 a ste ets being s As. Res 4, 28. wide and clean. down is an extension bil i note, i fined by Hunter, Marra a van a scial more is on bruch l' read who extremity of a Agra to Quient valler, receiving the way r of a strum . is a noble sheet of bles as feedlee. wat 'r, about four r des long ent two ride, deen and ei er, tions, 1 225. abounding with web, and very extensively real blo for the purposes of inigate a On ; rochy ride avalat king the lake n the matter to man by That. 25" f' Lag. the m wirday 79° 1.

BOMUL B. -A to in the Lauge state of Hyder- EIG. M. Doc. . 150 miles. Ind. 1' . W. 10 g. 80° 84'.

BONDSTYCH - A river rising in hr. 19 84 Back - 27, Bengal, and discharging its, " into the Ray of Angal in lat. India. 18° 21', long. 84° 12'.

BONHAT, in the Vilish district of Beert's om, presidency EIC. Me Dock н 2

States.

. urn, 1851. * E LO Me Dod.

of a Journe, from

BON-BOO

of Bengal, a town on the route of the railroad from Burdwan to Rajmah 3 (f m Bas S, of the latter. Lat. 24° 10', long. 87° 17'. ×¥, 87° 17'. BUNICI T .-- A town in the 1 cive state of C Amero, or E I C. Ms. Doc. her isines of Gholab Singh, distant N. i gig Nrif , mules. Lat. 34° ">". 19ng. 7 f° 51'. BCATE? -A raj under the obliged again for the south-west IEIC Ms D. It is bounded. Alt the with by Cheve Negpore, on 1.14 the east by Kennpur, and Sin, bucon or the war y Sumbhulpoor and sugpore, and by the rotta by Bor. " Its area is 1757 square fles, 5 To com is in lat _..... ⁹ Statistics of ng 85° 8'. Native States. The people are betweented to be savage, the the native "governi out back the revenue of the con she a computed by the British group it 3 000 rupeous The at al tribute is ³ Parliamentary . 22 Appees Tragathation is estimated as a no of 47,000.8 Return, 1851. I EIC Ms. Doc. BONY FF TT Strour, a marit of the ridge estimating from ite of teak of N. hur. It is an ounted by a small IC do seen and the remains of taune or held by the Cartana day of the curst of the ³ As Res xiv. \$31*-Harbooa/ and Berbert, Th & 120 f. (. Lat. 30" sty, 14" 157 19. BG 1 (HEYKEL) in Car Skiehna Dige: J. was af the Surv of Lines int BIC MA DOS Punjai, a town situated on a tor of the as in r. 45 ?3

miles S W. N the Lown of Labele Ant. 61 18 . again 90. TOUCHEAL, in Pussalit, a pass on the sile from hum-

poor to the Shatos' Wass. It is ter hi lest at 1 most northern limit of the forest on this decivity of the Himpig + Elevation whove the sea 11,300 feat / in to 31° 21', long , P 31. A

· Berar, or BOODACAON .- A Spara 3" the native Sas territion of the much of him par, distant N R. (" N, pore 90 miles. Lat 21 52' Long. 80 20".

BOODAWUL; ir BOORAWUL. - The i · · 's village and schestrated Levely in Conceptsh, pres and C. Bombay, formeriv belonging to a native chiet, distand " from Dhoolia 65 miles Lat. 27 (3', long. 75° 43',

HOODGOWALink, in the B-ilink territory of Sugar and Nerbude, her in styoner in of the orth-West Provinces, a town on the left isuk of the Weingunga river, 31 miles N E, of Seave & Lat. 22° 9', let g 50°,9'. 106

1 Bombay Pol Disp 9 Aug 1818.

BIC Ms. Doc.

Transact. Roy As Soc 1 \$44-Colebrooke, on Setles River. Lloyd and Gerard, Tours in Hima-

laya, ii 9

BIC. Me Cat.

300.

BOODHANUH in the British dictor of Me uffurnugar, 1 BIC. Ms Doc. Garden, Tables heutenant-governorship of the North- when it all is, a lown of Routes, 219. on the route iron & guoul . Marrie and Marines SE of the formere - is of or inders he size, as a bazaar, i d supplies Tranad in this part of the route is good the are abu. and well of Itivated. Population 5,550.2 Lo 2 Statistics of count N W. Provinces, 29° 16', Ion 7° 82 51 BOODUR HATTE TO TAUL LEL In the British & ' it Is to. Ms Doc. of Mynpource, 'an ' ant-g. " Morship of the North-West Lanvinces, a v Lage on the vorth way the city of Agra to the cantonme .* Maynpooree, and 80 min # 1 .1 th latter. The " Sarden, Tables of Routes, 15. road it. And part of the soute is laid under a er during the perie '-ul rains up to latter part of summing, and a' other times is "olrably goo, "lie country is le) and is for culturated. Lat. 3" the long. 78° 40'. cultivated Lat. 2. r, long. 78° 40'. BOODWHERPY -- A town in the nation - lite of Myson, MIC Ms Doe distant N E from Seilingra tan 86 miles. " Lat. 13° 9', long. -77° 49'. BOUDYHAUL - I In in to r ve state of Mysore, B. . Ms Doe. distant N. from Ser gipatasi 82 17 5 J. 13° 34, 1 sug. 35 # Do.s 76° 29′ 🧠 BOC ... MAH, F. the BH _ the let of same ... residecey Erc N. Doc. of Madrie, a town " salles we - In 1.00" Lat 19° 50', long 25071'. • BOOJ IN, 10 " ... Bailash Catrice of Kumaon Pentenant- BIL. Vs Doc. gov raorship of the North-Wer, Previnces, a ul e or the route from Almorst - Succoon ' L' wiles S.W of the former. 11. La. ?? X. at, ***A**.*.31′. ` COKAP. S, in the Latis , Latic of Bellary, press- Litt Me Doe of deny of Y Was town with a split bank ? S' Che nwut. . ru 198 8 B. of Belary, Jat 1: 17 Juny. 77° 53'. きょずせ BOCLET UDI, in the British district of Lin mon, BLC. Ms Doc. lieutenan. joverner op of the North-Were Covinces, a village on the rate h ... Askot, up the valler of the river K h. "" the Bears I's is, 'a'o Hint des or South Weste n Lyc' is situate amidst some very Ligh peaks of the main rate, winthe Himalaya, and on the right bank of the Lor Kale 27 miles N.E. of Askot, 12 miles S.W. of the Bune Pass. A forlong from the village the river is crossed by a gar bridge or sangha. 101

BOOLUNDSHUHUR. The elevation f the village above the sea cannot be much less

¹ L.I.C. Ms. Doc.

Recreations, II. 804.

S Cautley, R mort on the Ganges Canal, "Prolongation Down the Doah ? . p. pendix, F 4 Id. ut at yra, S. 4 Id. ut s + + 15, Append, ii 4.

3

than 11,000 fect, as Webb found that, five miles higher up the stream, at the ecolluence of the Kaleo and Kaleepani, the BOOLUNDSHUHUR.1-A British district - the lieutenent-governorsh p of the North-W at Provins led on the weth by the British district Tiverut, on *1, ener by the Prito districts Moradabel and Brok bu, the south by the British district Allygurk' and on the surgers and west by the British districts Goorgaon and Dell; and the jaghire of Bulubyurh. It, lies between Lt. 28° 3', -25° 4*' long. 77° 28' -78" "2"; is vity miles in notes from on a cast to northwest, and fift seven in br. With train north-east to sou n-nest. 11 • Amate 3 liable in possile , * extremes, er rather sharp * Tennent, Indian frost- are wit unknown us simer? The flor out to falling a few degrees below the fivera gio at, and wat fit going congeal 4 under shelter of a to a print of spring and the beginning of sum a when Iso and such as finds set in from Rappoortia and Southern a bind, the t inperiod of becomes very met. The surfact the com' y has a grand slope from north-nest to soull cart. as indicated by the statent of the slope of it's Jumra and Orne" w that directly and also of tiose of the Hindom and Ward Kali Nu dee the courses of which to between those two great rivers, and to some measure parallel to them. Accordingly, Furreed sugar and Lusan h, a little insend the northers y - 1 have the i spective eleva-Lons of 8343 and 8213 154 / there an of Roolandshubur, filteen miles scull of the next in frogine 24,4 Khoorja, ten miles farther 1 ath, 7.9: 1 > bed of the P 5 Kah D ddee, under the towy of Boolund is ". Two," and under Ki sorja, 75% 2 'Gee country, though rarackably level, las a gradual and ve gentle elevation about milwig between the Ganges and Juna, rising in that part into a slight ridge, along which the channel of the Llanges Canal is to hold its course. The intervent d line of the canal in the Boolundshahur of trict is ft - r. rth-west to south-east, and the slope of the channel per this are foot five inches, the gen ral slope of the country

> * Tenne 's states is a' 130°; but such engemously 'agh estimates of the amount of temperature are invariably much reduced by more correct observations.

> > 102

1 il. 877.

BOOLUNDSHUHUR.

being one foot and a half. As it is proposed that the canal shall be navigable from Cawnpare to a unkhul, note Hurdwar, " Report of a communication by water will be cetablished between the appointed to The Ganges itself us examine the Prointering of this district and the sea. naving de in the sea to Sukurtal, sixty miles above the card, o northe . Meer of this dist. ct; but the s is reason to con- "Ca ver on clude that the navigation above Campore will be Ant rist; Gauges Cause, 18. affected⁸ by he grow deministion of the volume of water, 12 Support, at consequence of the large quantity which must be drawn off supra 9 from the main war, m at Kunkhul, w supply the Grades Canal. The Jumns in make ble as high up as Karr as duing the scoutter, at rains; though fin and gur co of the great dring of its stream for the supply of the Ca. and Dolhi Canal # d that of Feroz Shah, the channel' no with head' lethe cately is sometized "Thornton, Rep almost dry. The Junne ist couches on this the ict or posite on the Settlement Delhi, in late 28° 40', long 77° 19', and flowing along its south- 14. western frontier fifty a 's, les. - it in lat 28° 5', long. 779 32'. The Grages vouches dista dista in 1: 25 39, long. 7: 16/ and family-forg-five and thong its north-eastern from ther, leaves it in lat. 28° 5, mig 28° 31'. The l'under arcs of the northern honver into this district in 1.4. 28° 34', lorg 77' 26', and taking through its north-western part a forthous course of about twenty m 12. . . a dis ction generally south-easterly, fact into the Jumpa on to left aide, in lat. 23" PS, long TP: # being nurgable? We rafts and boats of notder ito burget in a contex, " Prothroughout Boy undshuh: ... The Liss Kall Nuddee C. - . Gange Canal," Gange Canal," the northern frond at in .as 28° 357, long. 7° 5", and folds 19, 19. for fifty miles of the course, for the most part couth-easterly, to lat 28°6', 1447. Y8° 16', where it passes . ato the British distrut of Allygurhant is not 1! vigables in any purt of its course th sough B when souther. "This tract, during, is time that it was subject to 'ne or wataling power of the Mal attas, previously to its veser to the East-radia Co., Mary, had been reduced nuarly to the committee of a "sea"," such is transfer " Tennant, Indian Recreations, is. it, however, has been st a key improving. ' Cotton" appears to sol-sol. be the staph production is the sail, for examercial proposes, Beports and Documents in and might, it is a hered, become a rich source of p wit to the regard so the cultivator, menhant, and manufasturer. As in other parts of Manufacture of the Doab, the soil here produces in ligo, sugar, tobacco, wheat, Cotton Wood, Raw Silk, and barley, millet, and various kinds o Tu'se. Domestic quadru- Indigo, in India,

jert of the Ganges 7 Ca viey on Pro-

95.

BOOLUNDSHUHUR.

⁶ Tennant, ut supra, il. 370.

Act of the Gov. of India, viti. of 1846. peds are scarcely one hold the size of those in Bengal and Behar.⁶ Under the existing revenue settlement of the North-Wess Profinces, the demand fithe coverament on the lands of the district has been fixed for a know of years, and is not liable to be increased until 1859.⁶ φ

The population of the district is returned at B⁽⁻⁾(3. It expears, merginer, it as general factor of the people are Hindoo, the respective numbers being. standoos, 570,851; Mussulmans and others, 128,542. The agriceltural and nonagricultural classes are nearly equal in numbers is the return of the former amounting to 253,208; that of 1/2 is the return of the former amounting to 253,208; that of 1/2 is the return of the former amounting to 253,208; that of 1/2 is the return of the former amounting to 253,208; that of 1/2 is the return of the former amounting to 253,208; that of 1/2 is the return of the former amounting to 253,208; that of 1/2 is the observed; and the fact will be found to correspond with the publicity; for though the distinct contains no very large towas, the number of places emissing more than 1,000 is indiants is very conscience, and no fewer that 1,215 persons (nearly one-sixth of use entire population, (1,2) is the mains towns.

The following is a close second in the an	id Ti	llages in
the line at the	<i>a</i> .	*
Dies were than 1,000 States than 5,000 L		1,343
Dity were than 1,000 V less than 5,000 1.	^	104
Ditto mere the wood art, le . than 10 get		6*
Ditto more than 10,000 a sil less then 50,000		3†
and the second		-
Total .		1,156

Garden, Tab.es of Routes, 40. ¹ E I C. Ms. D Jc. ¹ Garden, 78. The principal rates are -1. From worth to not , between "foreat and Alighur. 2. From west to east," Loren Delhi and Barelly. 3. From north-west to with the between Delhi and Anopsi ir.

This listrict famed part of the territory acquired by Perron,

		n na 🖣	Inhabilants.
* Seeansh / Wry		· · ·	5,744
Anoopsiality men	••		. 8,947
Tehangeerabady	**		. 9,369
Sukarpore	•		. 9,538
· 1>bace	4	**	. 7,887
Jewar		3	- 6 ,835
+ Burrun' (Roolung-huhur)		**	. 12,049
Khoorjah			. 18,658
Secunderabad	<i>,</i>	₹ * * ₹ 1	14,843 104

a French adventurer in the service of Soindia, who, arriving in India in no higher capacit, then that of a common sailor, succeeded, by a series of to that intrigues, in obtaining the chief command under the Mahraita chief above named, .nd ultimatel i elevating himself to the rank of a petty sovereign. 1 in Franco-Mahratta state 1 > formed was marked by the sagations policy of the Marqu's Wi 'celey as an excrescence on the faces of India, to be extinated with the sast possible delevers of Lake was concred to regard its annihilation as a principly object. Perron, who so cuts to have been more anxious for sig preservation of his moveable property than of his dignit, w power, after a feeble attempt at resistance, abandoned both wis territory and his proops, and made his peace with the Brack government of The rictory Lam 1 by Lord Lake in the vict, ty of Dulhi over the fragmentary remains of the French L. . . gave the total blow to the ships ? lived state which had a going of and been cut down with, almost unparalleled repieter. The ter us was included, the consons made by to the to the family. Company, under the second a state the treat the t concluded 30th The water, 1803.

Some notice of the principal toying within this district, or, Seeaneb. Anooparative: Jehangeerabad, Shikarpore, I. buce, Burrun et Boolundstanur, Ehoorjah, stel Scunderabad, will be found in the proper, boostinder, the alphabetical arrangement.

BOOL ('NDSL' 'MUR) or BURRUN, the principal town of a perguinah is the British district of the said name, is attuate on the right back of the Kah Nuddi, there inseed in the dry scalar " " good ford, and during the raits by ferry. It has on the rold arons Baredly to Dolhi, and 40 miles ('E, of the latter. There is a breat here, and supplies are abits dant. The town is also called Unchugan, and others is a population of 12 (40%) inhabitants. Elevation being the 's a 784 feet. Distance N.W. from Calcutter is a miles. J.st. 28° 24', long. 77° 56'

Latter, Cantley, Report Ganges Canal, Set. H. app. H. 4,

BOOMIDAIRAH.—A inwn in the name state of the ar, B.L.C. Me. Doc. or territory of the rajah of Nagpore, distant **V** 4, from Bustur 46 m. 1 Lat. 19° 33'. long. 81° 25'.

BOONDILL.' in Rajpootana, a s.nall territory wined from ' E 10. Ms. Doc. its principal place, and under the political superintendence of

105

⁸ Journ. As. Soc. Bengal, 1883, p. 490 — Sutherland, on Area of Indian States. Princep, India Tables, ii. 187.

³ Bengaland (gra Guide, 1942, va', n, part 1 2.4. * Pol thug * 3 India, dated St Feb 1849.

⁵ Tod, Anna., ""
Rajasthan, ii. 459
Elliot, Supploment to Giossa., ",
883.
⁶ Tod, ut supra, ii. 672.
⁷ Broughton,
Letters from a Mahratta Camp,
165.

the Governor-General. It's bounded on the north by the stat. of Jeypore; on the eas by the state of Kotah; on the south ty isindia's dorns oney and on the west by the state of Underproor. It is eight are miles in length, and lifty in breadth. a. s. lies between lus. 24° 58' and 25° 55', 1 mg. 75° 23' and 76° Ar. The arcas 17, 2,291 square miles. A range of mountains, wring from north-east to south-west, divides it into two to a way is is of lovel expanse; that on the south-cast is us for the river Chumb is a that on the north-west w Art, the base of the mountains towards Aimere. The only river of importance ; by Chumbul, which first touches on the territory in lat. 25° 37 Mr = 75° 58', holds a course north-east for sixty miles, Loning 1 that distance the boundary holways this state and the of Kotah, and is navicable' during field as the real focusile rate burthen. The Moj or Nej, the rate focus he Oodeypore territory or Mewar, 12 42 , und in a dration north-east, through Boondee, to pa : up. y miles and falls into the ight hura on. This at . Mean of

A duraba. The sub-Market A normalist. The sub of a structure of provide the crops producate greater able the set is a structure of the crops producate greater able the set is a structure of the set of a some extent of late greater and the set is a structure of the set of the set

The climate is deemed unhealthy; fevers and rheumatism, c_1 is the limit of bronchial affections, are said as prevail in most par

5 Le sovereign, his feudatories, and the dominant portion of the people are Rajpoots⁵ of the Hara tribe; but the greater part of the pepulation, especially in the mountains, are Meenas,⁶ considered to be the indigenous n habitants. These are indefatigable freebooters, and when Scindia⁷ overran this

s o f i r

part of India in 1809, so incessantly harassed his army, that he found it necessary to march away, though no regular resistance was offered in the fic'd.

The military force at the disposal of . 'e, 'ncluding the troops of the feudal chiefe and the # 🕓 1 ree, amounts to te ta Boondee is The only fort of in-6.170 men. Nynwah. Bulwant Sing obtained posser on of in 1863 by Pot Disp. to bribery, and retained is for several wonth, should many daisless attempts wer made for its re luxion.

The revenue of loundee, there is o where, is in an improving state. 21 1822 the expendit we covered the recepts, and the state , w burthened by a Cobt. In 1884 the resources had, under without management, greatly improved, revenue had increasing xpenditure diminished, and a surplue accumulated mothe tri sury. The stir, w of recenue from land-assessment, tran tran tran trans to the provided to internet to internet

British Rajpootan ; . , the course r he for which rate r would to 229,100 Kg ۰,

There are serve any englishes to rough this territion; and north-west from we fare & Upendee, by Jhappore, and which, crossing the river I. Wass, leads to Nusserabad and Agmere . a little labour would shave i it into an excellent rock. There is a second pass through the bills, frequented by parties expose ing grain, as the like n is to Ajmere is someh hat diminishai by this route. A that, in a northern direction iv righ Dublana, leads to Tonk. The Lakheree Pass, redew & metorable by the universana." retreat of Morseau is the outlet to the east.

The principal towas-Boondee the capital, I. dargarly T nwah, Dublar , and Engari-are mentioned under their respontive names in the ale habetical arrangemeter.

The rajah of Boondee, by lineage of the Hara subdivision? * Tod, U. 448. of the Chauhan tribe of Rajpoots, originally ruled over the whole of Harnoti, so named* from its population. According s Billiot, Suppleto Tod, the city and state of imondee were founded in the year ment to Glossary, 1342, by Rao Dewa, m a site which he wrested from the indi- 4 460. genous Meenas, a great number of whom he ruthlessly put to the sword. In 1569, Rao Soorjun, the sovereign of Boondee,

indus, ut supra

* 8 * C., Ms. Doc.

5 Tod, it. 472. Perishta, ii, 233.

6 Tod, ii. 476.

helds the celebrated fortress of Ratimpoor for the rajah of Menar, and surrendered it to Akbar ou condition of receiving in extendine government, and a high command in the army of the Padshah ; The territory of shouldes was dismembered by Jehanger. the son a 1 successor of Akbar, who granted the portion conther st of the Chundul to Madhu Singh, the greatgrandson of Rao Scorjun, at a delie: 41 hics Rao of Kota," the cap sul of that tract ' Chulter Sal, the ruler of Boondee at the trans of the contest between Dara and turungzebe, esponses we cause of the former, and was slave in the battle of Samagiar. At the battle of Jajan, in 1'07," where Azim and Mostziim, the sons of Aust agreed, conten and for the succession, he Haras of Boondee supported the sure of the latter, and suc weded in placing him is the throng. A civil war gave occasion for calling set the Marattan, who there upon, in conformity with their our me har will se, estal she i an influence to their own advantage ad fracily to the detriment of the country over which it was exercised: to INCL, during the In sate, extrest of de # * f ree under Colonel Monson before Jolkar, the rath Poondes Mowed hunself a firm support + of the British transf * not only sping the retiring fore unmolested passage 5, or h his port. A, but aiding them to the extent of his al. "", and slus dowing on himself the dom united enmity of Holkar to which he was given up? by the pumil vimous policy of that period, it a Lishrattas taking rulitar, necupating of his cavita'. On be commencemer & i + 1817. 1 the Mabratia and Mudarre ware the ruler of Bandes caned forward? with alsering to furth a the British views, and at the cenclusion of peace was resuled by a remission of the tribute previously paid to Hollar, and which by the result of the war had fallen to the disposal of the British government.⁴ At the same fine the lands held by Holkar within the state of Boondee were restored ;* the fidelity on the rajah being thas tardily acknowledged. The tribute pand to Scindia was continued, but transferred to the British "Id. article v. " government." This tribute amounted to 80,000 rupees; but 40,000 of the sum was on account of two-thirds of the per-

7 Elphinstone, Hist. of India, it. 388. Tod. ii. 480. 8 Elphinstone, 14 Scott, Hist. of Deckan, il. 39.

9 Duff, Hist of Mahrattas, id 911. 1 Tod, il. .07.

² Id. ii. 501. #

³ Treaties with Native Powers-Treaty with Raja of Boondee, I. 850 4 Id. Treaty of Mundissoor, 1 621. ⁵ Id. Treaty of Boondee, 681.

1 Hist. of Mahrattas, iii. 267 ² Sketches of Pol. Relations, 87.

* According to Puff, the rajah of Boondee formed a treaty of alliance with the British government; but Sutherland distinctly affirms' the contrary ; and no such treaty is to be found.

108

gunnah of Patun, when was to have been recovered from The secovery was not, however effected, and the Scindia. claim of the Brit. h government to t thute was on this account reduced to one-lan the consemplated amount. By the treaty of Gwalior, in January, 1444, the management of Scinaris share of Patun was made mer to the British government? ' Pol Disp. to The treaty betwien Ploce in and the East-Lour Core any Oct 1845. was made in 1818; and in iddia to the shore-mentaned conditions, contairs the usual stypulation ວຣ frontatishing ວຣ protection in the sart of the Company, of acknowledge ent of supremies and submit als co-operation on the part of Boondee, and the fait > ance of a contingent force to be at

the disposal of the bad in trongly and repeatedly similer of substand, The rajal who bad in trongly and repeatedly similer of substand, his regard for British adding field in 1863, shout three years and the second after the conclusion (I'v Areal and we succeeded by las son, then about ele of you in the 4 muncil of regency, consisting of four prese of station and the ence, was named. but did not long un to its a work . It mother of the infant righ intum of a opini of that " the system would not work ; that fine. I shah gentleman might, conduct s'ate affairs in concert. Wat hat a matter never could " Upon this lady the exer will go powers of the regency was there-upon conferred, but it soon became, and har the chouse was an unfortunate or . The inter ste of the country weter neglected; the trainer of the young princes for the duties of his position was nuss sailed to, and the disconsister was even suspected of a storing to his stores, when the view of prolonging the period of h.r. own power. The ev influences of this woman were to some extent counteracted by an able and sincere minister, who extricated the state more a manuf financial difficult -- and by regularity of payment rendered the military force officient and contented . The useful life of this valuable state e evant firs, howe for, cut short by assersination. The youn, rajah had married a sister of the rajah of Joudpore, who was about twice his own age. Some points in the treatment of this lady gave offence to her fan is, and a hand of conspirators from Joudpore perpetrated the dark deed above related. Having accomplished their object, they fortified themselves in their house, and prepared for defence. There

India, dated 1

they were cannonaded from the hill-fort. A party of their friends outside the walls made demonstrations of an intention to relieve them, but took no effective steps for the purpose. Other parties from Joudpers were approaching; but two leaders of the conspiracy were approaching; but two leaders of the conspiracy were approaching; but two their escape, and publicly extended. A third met death in a less formal mode; and there distant a their met death in a less formal mode; and there distant an ercommander combared with the flammers and the system of the spot, probably states a war between Boondoe and Joudpore, which might readily have become graderal among the Rajpoot states.

1 E.I.C. Ms. Doc.

² Tod, Annals of Rajasthan, ii 607, 671. ³ As. Res. vi. 66 . —Hunter, Narrat. of Journey from Agra to Oujsin,

4 1. 669.

⁶ Pol. Disp. to India, dated 21 Feb. 1849--Captain Burton, Narrat. of the Boondee Principality. The capital of the paper with a plendid residence if is an automatic of the same in the star product of the same in the star of the part of the star " is an aggregate e stalao, each having the name of its founder; and yradia whole so well harmonics, and the charactor of the mellitectury is so uniform, that its breaks or fantasic appear cal, to another the peculicuty of the position, and serving during the services The Chuttermahl, or ringes of columns of serpentan." Indeed it seems generally admitted, that the rakes is well entitled to the distinction which it has acquired in La, rotana of un prysoled beauty; and though some structures have been erected is unitation of it, such as the Castle of Indarghur, none, it a said, can compete with the original. " As a fort use," its elevation would cause it to be formidable to a common enemy; but its circumvallations are too extensive, and the contiguous hills too elevated, to admit of its being long t-mable against modern tactics and artillery; further, it is not well supplied with water, which would prevent its standing a protracted siege. The garrison is composed of about 100 foreignes, detachments of the native militis, and Nagas, with abc...t forty guns of different calibre. A separate and inferior force occupies the castle, the command of which is hereditary in the family of the rajah Dhabaee 110

Kishen Ram." The town contains few edifices of any size or beauty; * but the two principal bazaars are of good width, clean, and occupated by many traders As Boond. a, however, has no pretensions to commente, it offers no inducement to merchants on a large style. A wall environs the town, the entrances to which are by dires several massive gates, which continue closed from same the survise. The population consists principally of nature Teras, at few leading Him loo foreigners, and a small proportion of Malouned, A And city police is under the satw J, who is assisted in a state, number of Nagas, a class of mendicants fortered in Boondes. and employed in constabulary duties. Distant direct from Kotab, N.W., "3 viles," Nusscorabad, SE. & Ajmers S.E., 95; Boudbay, N.F. 484; Agra, 3 W., 185; Det. S.W., 245. Lat. 25° 26', lon 55° 43'.

BOONDED KA GOTE town is the Rajpoot store BI.C. Ms. Doc. of Boondee, distant N. 1- 1 as 15 points. Lat. 25° 41, long. 75° 46'.

ng. 75° 46'. BOONEERE, in North at Afg. an the tract lying viewe, Seshmir, north-west of the In, and north an abool river, and Home of bearing the general Lune of the Eu uf af country. It is Ca oul, 17, 829 inclosed by the Indus of the muth-essit the Hindoo Koosh on 1886, pp 449-480 the north; on other sider by adountains presenting it from wur, and Memoir Suwat on the west, "rd on de south for m deal oud ry held b, os a by Court. the Khuttuk and Lasulzai triber, on the sever course of the si son Conolly. Kabool, river In its general maracter it i, rugged, bener Antes & Essonrye composed of a watcher of small valiency opening into one larger, through which flows the Bur the no, t a stream faller g into the Indus on 12 - nest side, a Uside below Torbela. The most fertile prise so sloug the course of this raver, and are cultivated with mena care, the soil on decl vities heing formed into terraces, rising the above the other. Some rice is produced, but the principal crep as millet. - It soncere has between lat. 34°-34° 40', long 72°-73°.

* Hamilton state ' iat "at the lower extremity stands the great ! Gazetteer, fl. temple dedicated to a rubna, cos and with groups in relieva, and close by, 268. the figure of a horse cut in stone, 264 still higher up, a stone elephant, as large as life, raised on a pedestal "

+ The Burrindoo river of Elph.astone is the Bonyr (Booneere) river of Walker's map.

Journ As Soc.

E I.C. Ms. Doc.

* BOONGUL .-- A town in the native state of Hyderabad, or dominions of the Nizam, distant S.W. from Hyderabad 31 miles, Lat. 16° 59', long. 78 17'.

E LC. Ms. Doc.

³ Garden, Tables of Routes, 15.

BOORAH, in the British district of Mynpooree, heutenantgovernorship of the North-West Provinces, a village on the route nom the city of Agra to the cast onment of Mynpoorce, and 34 miss² W. of the latter The :- d in this part of the route is good, the country to livated, and studded with small 1 at. 27° 7'. long. 7* 30'. 7¹³1~9968

MALLUNG .- 1 rose stilling in Moburbunge, or sor 'W Cuttac's mehalas in Lat. 22' 1, long. 86° 30', and, nowing in a south-easter of free tion, falls into the Bay of Bengal in lat 21° 28', long, 57 7. eight miles S.E. of the town of Sec. As BOC'11, in the British & Sy: of Midrover, presidency of Bengal, a town five noise fight the trunk shad from Mid-

E.I.C. Ms. Doc.

BIL MA Doc

2 Garden, 1a . ~ of Rontes, 14n 168

BIC Ma. (*) Gardin, 1.5of R sutes, i 4 Munu., Sket 115 in India, i. ¥ /

E I C. Trigon. Surv. Journ. As Soc. Beng 1833, p 106 -Culvin, on the Ancient Canals in the Delhi Territory Davidson Travels in Upper India, 1. 186. Mundy, Sketches, 1. 128. Lloyd, Journey to the Himalays, i. 278.

long. 57º 21 BOORAINEE, in Winds Sustrict of Chazeepoor, lieutenant-governorship to yis ... West Provinces, a town on the right bank of the C LASS. 6.0 101.82 N.W. of Calcutts by water, or 797 5 that a bround channel be taken. Lat. 25° 25', long 88" 30'

suppor to Cutenck, 40 mars Not go former Lat. 21° 50',

BO JABLEORE, in the British district of Mecrut, lieutenant-governorsty of the North-West. Provinces, a village on the route from Delhi to the town of Meernt and time miles S.W of the laster., The road in this part of the route is good. Lat. 28° 54', 1 mg 77° 42'-

BUOREAH, ' n. Subing, & town on the right bank of the canal or watercours) of Fully Shah. It is a small place, but there are appearances of us trying been one a large and populous city, the principal streets of which were paved with vitrified bricks set on edge.3 There is a fort in the town. besides five others in the unreduate neighbourhood, which is, fertile and well cultivated, estacially abounding in luxuriant and productive groves of mango-trees. . The population consists principally of Sikhs. It has a bazaar, and is of some importance on account of the ferry in the vicinity over the Jumma, by which the route proceeds from Ambala to Saha-112

BOO.

runpoor. The canal of Firoz, two and a La'f or three feet deep, is crossed by a ford. The territory of which this is the principal place, constitutes one of the protected Sikh states. It contains an area of 80 square miles, and a population of 11.920 persons. The town is distant NW. from Calcutta 1,005 miles. Lat 362 9', 1; 1g. 77° 25',

BOOREE DEHING - A river of Assa., and a cor-aderable feeder of the Brah : Boolra; it is an offset of the Noh Dihing, from which it erarges in lat. 27° 29', long 96 11', and flowing in a weste hy direction through Assam for 121 miles, during which comes it . clives several smaller rivers. falls into Brahmapos tra u, lif. "145', long. 94° 41'.

BOOREP LOHIT --- be he as of one of the two streams into which the Brahmapoora divides in its passage through the valley of Assam. It diverges from the main stream about lat. 21° 7', long. 94° 30' 24 flowing south-west for fifty-nine miles, rejoins it about 14 " 17 47", Eng 03° 422;

BOORHATH, in th Letter district of Sea bour, in Upper BIC Ms. Doc. Assam, presidency of Benzil, a town up the loft bank of the Disaug river, 43 milly B. of Seeby stat. Lat. 27° 9', long 11114, 95° 20'.

BOORHAUNTOOR ' in the territy of Gwallor, or IEAC the Doc. possessions of Sendir's fruily, a tywn might on the north or right side of the more Ta tee, the bucks of which are here bold, and rise sixty or a venty feet2 above the average height 2 Jan 10 mm, of the stream. It is surrounded by a weak rampart of brick. Von is vie 477. work, which is highest along the lotty bains of the river; and, seen from the south bank, the place in " 4 striking appearance, but the curtains, as well as the numer as small-towers intervening, are for 53 on a closer examination to be very ruinous, The ground wan of the rammart is a sculicircle, the diameter extending along the bank of the Taptee ; and halfway between the extremitive is signate a palace, built by Akbar, on a platform seventy feet above the rive, and supported towards it by a strong wall, along the face of which descend flights of steps

T

2

^{*} Burhanpur of the Urdu writers.' Prince 1. wn ; from Burhar "prince i Richardson, 286. or chief," and Pur, "town." It was, however, thus denominated by its Briggs's Index founder, Malik Nasir, king of Candelsh, in honour? of Shaik Burhan-uddin, ? Ferishts, iv 291. a reputed Musulman mint of Dowlatabad

BOORHAUNPOOR.

giving access to the water. This edifice is styled the Lal Kilah, or Bed Nort, from the colour of its bricks. Though much disputated, it still contains a ruinous mosque, balls embellish d with white marble, gardens or ple sourc-grounds, and other relics of imperial magnificence. A manuart, senarating 1 from the town, gave it the character of a fortress. The only other building worth noil; m the Japuaniasjit, or great mosque built by Aurage le. It is a spacious hall, divided longitudinally by fva rows, each of fourteen columns, without douse or capola, being covered by a fly roof, but ; having two minarets, about 100 feet high pass of Jale archi-The other mosquer which are very tectural excellence. numerous,⁸ are all small, and jll built. No and the dirg that the Brahminical population is numerous, they at a me employ, their rudely-sculptured idols thing plate, set trans, or is ill-built niches. Altogether the www has a wretched aspect, as most of the dwellings, originally either an unit of stone or constructed of wood and mud, are now mar: suns, the subahdar mforming Jacquamort that four-fitthe of them are up nhabited." A few of the w alther my hunter inve good and commodious housef, but if teak, professess decorated with carvings. The mast wealthy and may tust of the trading, community are the Borshs, a Mahomedan tr bo,4 descended! from the Hassannee, so 4 saded a the time of the crusades, The Borahs, with their tanning probably amount to about 5, 200 souls, inhabitan; a distinct ward, which they that up at night excluding all other persons, and they have I recular These are still here, now ipally in the bands of mos/lue. Borahs, considerable, manufactures of missions and silks, and brocades, for which the place was forme we. I . M.s. that in the time of Tavernier,5 about the year 1985, they were exported in great quantities to Persky Egypt, "Larkey, Russia, and Poland; but even at that time the place was much do-

Voyages, lil. 49.

* This account given by Jacquemont s. very all rept 'om that af Gazetteer, 1 200. Hamilton, who states' that it " is one of the largest and best-built cities in the Deckan, most of the beases being built of brick, and many three stories high, with neat facades fran od in wood." He adds a circumstance not mentioned by Jacquement : "Burhanpoor is abundantly supplied with water, brought from four miles' distance by squeducts, and distributed through every street."

Jacquemont, 478.

4 Malcolm.

112

Contral Inde

cayed. In 1849 this town was the sene of a desperate and sanguinary affray, which tack place bet seen the Mahomeda a and the Hindoos, upon the occash a -f one of the religious festivals of the latter.⁶

Boorhaunpoor is mentioned in the Ayeen Akber; us a arge ' il 65. city." Its governor was one of the greatest of the court of Delhi, and usually an unc s, a brother, or s ion of the Padshah. Previously to its subjugation by 1kbar, in 1500," it Perubia, iv was a place of much importance, eng the cap al of the sovereigns of Candeish, one of whom, Main' Nas.r, Jubiled is about A D. 1414.9 Hence the sovereigns of Carleis's are and in 291. often denominated 'ultars of Boorhaunpoor. I It was visited in I put, Hist of 1611 by Sir Ihuma: Ros, on his embassy to the Great Mogul; Mahratus, 1. 77. in 1685, und unthe reign of Aurungzebe, it was plutilered by hash, Hist of Gujara, 181. the troops of Sumbly cost the Mahratta leader under the cor government of Delhi by List Jah or Nizam-uk Julk, who were defeated⁸ the army brought against him by the Padsan's " Id i. 464. officer. It appears to have been a bregated by Madagee Scindia in his rapid course of aggrandizoment in the latter part + Thorn, Mem of of the eightcenth century, and was occupted in 1803 b-the war in India, 205. Brutish under Colone. Ste A noon,4 but was andtored in the same Dur, 11 24. year by the sixth article of the treaty of Serji Anjengaum.' Its "Treates with present assessment to the exchequer of Scindia is 45,000 r 4.000 "Further Papers r specing Graannually . Distant N.I. from Bombay 230 miles, S E. iroin Her, presented to Oojen 152, N.E. from Poona 250. Lat. 71º 18', long. 70' 20'. Patharient, April,

BOOROO, in the British district of Ahmedabad presidency B.I.C. Me. Doc. of Bombay, a town on the rot to from camba; to Pajkor, 22 miles N.W. of the Lorner. Lat 22° 24'. long. 72 19. (,

BOOSUN, in the jeghire of Jajhur, heutenant goverporship BIC. Me Doc. of the North West Frevenes, a village on the route from Dolla to Naral, and five arise E. of the latter Lat. 25° 2', long 76° 16'.

BOOTEA .-- A petty native state on the southwest frontier of the presidency of Bengal. Its centre is in lat. 21° 55', long. 82° 45'.

BOOZROOK .- A town in the native state of Hyderabad, E.I.C. Ms. Doc. or dominions of the Nizam, distant W from Hyderabad 122 miles. Lat. 17° 13', long. 76° 42'.

BOPALPUTNAM .- A town in the native state of Nag-' E.I C Ms Doe. 115 12

⁶ India Pol Disp. 13 Feb. 1850.

3 Duff, 1 888.

BOP-BOR.

poor, or territory of the rajah of Berar, distant S E from poor 150 miles. Lat. 18° 51 long 80° :10'.

E.I.C Ms. Doc.

BOPLEE, in the British is restory of Saugor and Nerk heuten, "governorship of the 2 orth-West Provinces, at 18 millier J.E. from Seuni, 63 miles N.E. of Nagpoor, 4 21° 54, ang, 79° 51'.

BOI AL-See BORES.

BOR 1.--A river $r \sin q$ in lat. 21° 8′, long. 74° q′, 44 northern extremity of the Syndree range of mountain's flowing theorem is the bank of the state of the southern of the southern of the bank, in lat. 1° 20′, long. 7 ¹

BOR: R3.-A tow r in the Rajpoot st r of Kishen distant 5.2 from Ajmour 30 miles. Lat. 20 . . long 71

BQR1 SAMBA -- A small rai within the periodic of the philical agent for the south-west fronter - It is bed on the north by Phooljee, on the sist and south by th !! states f Patna, and on the west by that of Kerrial. Its al point is in lat. 20° 55', long. 83° 10'. Its form is anguit very egular, being nearly oblong. Its area? is 622 is mile. The country is wild, and the people savage, even at theimeighbours. "Then visited '> the British agent, to ... and his relations lived in an almost inaccessible valley rul Bey forded refuge to many lawless plunderors. This compared the surrender of some rebel subjects of the ist Negrore, and the restoration of a number of cattle $\mathbf{x} \in \mathcal{A}$ them. On where ted table-land in this country the tas ture is said is be so moderate that the orange-tree greet The innual r renue of the country was estimated the 4,0.00 supees. The tribute, Lich is only 160 rup to regular" and. The population is estimated at ... at the BORL or BHORE -A town in one of the fire Muhratta jughires of the same name in political or en with the presidence of B mbay, distant S. from Poona ...

Lat. 18° 9', long. 13° 53'. 1

BORE E.—A role of Khandeish, rising in lat. 20° (* . 74° 18′, and flowing first east for fifty miles, and then t_A for t_A more, falls into the Taptee opposite the town of t in lat. 21° 14′, long. 75° 4′.

E.I.C. Ms. Doc. Statistics of Native States BOBEE, or BORAL-A petty district, the patrice, "Bheel chief, in the territory of Malwa, under these

E.I.C. Ms. Doc.

I E.I.C. Ms Dot

² Statistics of Native States.

⁸ Parliamentary Return, 1851. E.I.C. Ms. Doc.

BOR-BOT

superintendence of the Governor-General's agent at Indore. The revenue of t rajah amounts to 14,000 rupees, or 1,4001. per annum, and a small budy of infantry and avalry, consisting of about forty-five ten in the whole, is my stained in i D his service. The town of Grains in lat. 22° 80', Under 74° 44'. . **.** . . BOREE .- A town in the native state of Nagin d. On . C. E.I.C. Ms Doc. ritory of the rajah of Burar, distant N.W. from Marry 7 96 miles Lat. 22° 21', long 78° 23'. miles Lat. 22° 21', long 78° 23'. BOREE, in the British district of Tannah, presidency of ELC Ms. Doc. Bombay, a town on the route first Bombay to Pasaur 79 ec í miles N. of the former Lat 20° 6, long 72' 43'. 1 BOREGAUM .- A town in the native state of Angpoor, or E.I.C. Ms Doc. dominions of the rath of Berar, distant S.W. fr. a Narpoor °¢₽ 60 miles. Lat. 20' 4 . ing. 78° 21'-(0. BOREGAUM .- A warm in the native state of "antor or BIG Was Doe. lei Scindia's possessions, distant N.E. from Boothanpoor 21 mile tt | Lat 21° 35', long. 76° 30' 1 21 BORENAR, in the Jostish district of F andersh, presi- B.I C. Ms. Doc. (m) dency of Bombay, a trans on the rurk, bank of the Girna 1 ar, river, 42 miles E. of Dhoolia. Lat. 25 ; V, loug. 75° 25'. , mi BORI GUNDUK - The most porticerable feeder of the a Gunduck river. Rising on the northern is wof the great snowy ier range of the Himalayas, sbort 1s'. 25 18', long. 85° 50, it for flows in a south-westerly direction for hilly miles, do for the h callatter part of which it passes through a gorge in "Le Hi rain syas, and enters the territory of Nepal. which it traverses for Polity miles, and then takes the name of Trian Gunna. Irom weights point, turning south-west, it helds a course of seventy boy miles, and joins the Gunduck wear that town of Nayace . in w{ lat. 27° 30', long \$3° 5'. **00**G BARKHERI'S. - A town in the native state of Jours, in E.I.C. Ms. Dos. her Coural Indi , distant N.E. from Jours 30 miles. Lat. 23° 50', ctic long 75° 29'. mil BOSOMIOEE-MAH .--- A town on the south-eastern borderof Assam, inhabited by the Naga tribes, neuated 54 rules N.W. non of Muneepoor, and 79 miles S.E. of Nowgong. L.1 25° 29', th felong 93° 32'. nai BOTEH, in the British district of Poonah, presidenty of E.I.C. Ms. Doc. Bombay, a town on the right bank of the Moola river, 18 miles y of E. of Jooneer. Lat. 19° 16', long. 74° 10'. ohtic 117

BOU-BOW.

BOUME KEUNE .- A town of Peque, in the British dis-E.I C. Ms. Doc. trict of Bassein, presidency of Bengal, 1 the route from Cape Negrais to Sandoway, 60 miles N U of the former. Lat. 16° 52', long. 91° 30'.

BO.: NLEE -A town in the Rajpost state of Jeypoor, distand S.E. from Jeypoor 50 miles Lat 16° 20', long. 76° 21'.

BOLTI, or BOULEE, in Bundekand, in the territory of Rewa, a village near the route from Miraspoor to the town of Rewa, and 58 miles² S.W. of the former. It is remarkable for a very picturesque cascade, formed by a small river flowing come miles in ther north into the Chutenes, a tributary of the Ellund. The fall is 400 feet ' down a rock, the base of which s of sandst we of a gran colour, having there it a variegated or mostled \$ ratam, overlaid by a purple stratam, which becomes more and #., ... light-colour & so as to approach salmon-colour before reasing the surface. Revation4 above the sea 1,000 feet. Lat. 21º 41', long. 81° 51'.

BOVANIKUDAL, or BN i WANI, in the British district of Combatore, under the prew lency of Mades a town situate at the confluence of the rever. Bhawani and twavery. It has a ruinous fort² and two ver celebrated temples, one sacred to Siva, the other to Vishnu, built by the poligar of the place, who held it as a feudatory to the rajahs of Madura. Distance from the to ra of Coiniterers, N.E., 58 miles; Madras, S.W., 213. Lat. 11° 26', long. 77° 44'.

BOWAU, or BACOHA, in the British district of Futtehpore, lieutenant-governormup of the North-West provinces, a town on the santa from Lands to the town of Futtebrore, and 15 miles * S.W. of the latter. It has a bazaar, and is supplied with w her from wells and a tank. The goal in this part of the route in good; the country well cultivated, and studded with small viliges. Lat. 25° 52', long. 80° 40'.

BOWAL, in the British district of Daces, presidency of Bongal, a town on the route from Daeca to Jumalpoor, 18 miles N. of the former. Lat. 23° 57', long. 90° 80'.

BOWANA .- See BURANA.

POWANEEGUNJE in the British district of Rajeshaye, , presidency of Bengal, a town a the route from Rampore to Dinajepore, 20 miles N E of the former." Lat. 24° 35', long. 88° 50'.

E I.C. Ms Doc

1 E.I.C. Ms. Doc.

² Garden, Tables of Routes, 263.

³As. Res. zviii, 26 -Franklin, Geol. of Bundelkhand.

Franklin, of supra, 42.

BLC Ms Dug.

⁹ Buchanan, Journ from Madras, through Mysore, Canara, and Malaban 11 200.

1 E.I.C. Ms. Doc.

⁹ Garden, Tables of Routes, 29.

E.I.C Ms Doc.

E.I C. M. Doc.

BOW-BRA.

BOWANNEE, in the Reechna Dooab division of the Pun- E.I.C. Ms. Doc. jab, a town situated on the left bank of the Cheenaub river, 80 miles W. of the town of Lahore. Lat. 81° 37', long. 72° 50'

BOWARA, in the Eritish district of Tirhoot, presidency of EIC Ms Doc. Bengal, a town on the left bank of the river Balo in, 13 miles N.E. of Durbunga. 1 at. 26° 17', iong. 86° 10'.

BOWERGURIL in the British territory of Sauger and E.I.C. Ms Doc Nerbudda, lieutenant-governorship of the North-West Provinces, a town 33 miles S. of Hoshungabad, 30 miles N. of Battool. Lat. 22° 16', long. 77° 51'

BOWLEE -See BILL HI.

BOWNEE .- See BAONEE.

BOWPHUT in the Eritish district of Backergunge, p. D. E.I.C. Ms Doc. sidency of Bengal, & was on the rath bank of the funges, 20 miles S.E. of Back, suge. . Lat. 12° 23, long. Nº 38'.

BOWRA .--- See BHOWDA.

BOWRI, or BHUOREE, in the British district of Mozuf- E.I.C Ms Doc. furnugur, heutenant-governorship of the North-West Provinces. a village on the route from Kurnoul to Meerut, and 30 miles S.W. of the former. The road in this part of the route is good; the country woode? and well cultivated. I. 29° 24'. long 77° 26'.

BOWUR - A division of the native state of Jurwhal, situated in the north-west corner of that district discentre is about lat. 30° 55', long 78° 10'.

BRAHMAPOOTRA .- One of the remeipal revers of Hindostan, rising in Thibet, at the eastern extremity of the snowy range of the Himalayas, about lat. 28° 30', long 9. 20'. 'Faking a south-west rly direction for about sixty-three miles to the village of Soum of touches upon the Britsh province of Assam, whence fowing is a rection generally west for forty three miles, it for that c stance forms the boundary between the British terntory and Embet. It then enters Astam, and continuing # westerly cours, divides the province into two nearly equal portions, the listricts of Luckimpoor, Durrung, and the greater portion of Co ireop lying to the north, and those of Secopoor and Nowgong to the south. In this part of its course it is joined by Liany tributary streams. Among these may be noticed the Digaroo, a small river flowing from the north-east, and somewhat lower down two others,--the Dibong and the

1

119

BRAHMAPOOTRA.

Dihong. The last-mentioned river, which is known throu the greater part of its course as the Sanpoo, and which is remotest feeder of the Brahmspootra, rives on the north face of the Humalayas, in lat. 80° 25', long 82° 5', a fiw m to the castward of the sources of the Nutley and Indus. pursuing a course in a reverse direction, v inds its way three Thubet, and washes the borders of the territory of Li After a total course of about 1.000 miles, it turns sudden the south, and enters Assam at the north-eastern angle, w under the name of the Pihong it falls into the Brahn ap as above men oned. Abom the point of auction, the river for seventy-five notes to at 27° 10' long. Pt 30', where it di is two strates, the risthern de minated ? : Booree the southers learning the plane is the looks g Thee unite, after a systrate could so of he it at system on the Time mapoorra the as flowing for the istance of 211 is a which it prises the towns of Durrang and the w leaves the page nee of Assam near has town in . "A # Goalpara, the river, Leeping a south-westerly " . 1 . the district of the same name for about a # making a circ I round the western point of t' 4 tains, it for ir fifty miles the boundary later i the district of his grore on the west, and the district para and My. . . . mg on the east In lat. 25° 10', while , it throws off the disnais, and after a further course if in easterly direction of 130 miles, changes its name of the pootrs to that of fighus. Proceeding thence south k. fifty tash a it recovers a portion of the waters of 15 . by Konsie, Lungh the channel of the Dulasseree, and the miles low r down + receives + considerable portion G + reof the Ganges through the .', anel of Kirtynassa. TI is east for ninety miles, it has into the Ba, of Ben 1 A. three mouths; the Hattis river to the east, the Shi 1 the centre, and the Ganges to the west. The tot hit ; this river, from its source in the north-eastern l ti Himalayas to its discharge into the Bay of Ber wair 933 miles Its branches, together with those of bage intersect the territory of Bengal in such variety as mil to form a complete system of iniand na igation. BRAHMINY .-- A river rising in the distriction

E.I.O. Ms. Dos.

out lat. 23° 25', long 84° 13' Taking a south direction for Journ. As soc. 0 miles, and easterly for suity more, during which it flows Beng 1840, p. 694 rough the petty native states in Orissa to the western boun- on the Hodesum. ry of the British district of Cuttack, which it touches in siz-staring, Ac out lat. 20° 50', long 86°, and continuing its direction south- south of Orissa. st for about 110 miles, falls into the Bay of Bengel nevr int Palmyras, and in lat. 20° 43', long 87° 6'.

BREMAHDASUM, in the British district of Tinnevelly, BIC Ma Dog. esidency of Madras, a town 17 miles W from Tinnevelly, miles E. of Anjengo. Lat. 8° 45', long. 17" 30'.

BRITEOWRY .- - See BEUTEURA.

BROACH, a British collectorate spinit to the presidency Bombay, is bounded on the north by the My'ee mer and e Guicowar's territories, on the east by the Guicowar's and a Bajpeepla rajak's territories, and by Wusravee; on the ith by the Keem river, which suparates it from the Surat dectorate; and or the west by the Gulf of Can bay. Its igth from north to south is about fifty-seven used, and its eadth from east to west forty-one miles. It is between hit. ° 22'--22' 11', and long 72' 30'-73' 10', and cutains an a which is calculated at 1,319 square the s. I creach was Parliamentary merly a sub-collector ite, under the general s passindence the collector of Surat, but in 18432 it w a forward into a Bombay Rev. parate jurisdiction. It is divided into six Latr is and one 1846. abal; v z., Jumbooscer and Ahmode in 🐄 ort! Wagra in e centre ; Broach, Unklesur, and Hansots a the south ; and e Dehej mahal, The largest towns are those after which ' ch distrat is named, the principal on being Broach. The wn of Juniboseer is next in importance. Of the remaining was, that of Wagra is inferior both in size and in it, buildings. no avers intersect this collect rate; wa, the Nerbudda, run-w ng from east to v & from the hope pla territory, along the ills of the form of Preach, to the res and which is always nigable for beats of fifty tons burthen; and the Dhadur, ich runs in a it-mar direction, and englies itself in the sea Tunkarus Bunder.³ Wells are not numerous in Broach, the Bombay Rev. plogical formation being unfavorrable 6 their existence; but ks are numerous.

Ás Res. zv.

Return, 1851.

Disp. 1 July,

8 April, 1846-Statistical Report of Broach,

Consultatio

The two great classes of the sol in the district are the light wn and the black soil. The former prevails chiefly in the 121

BRÄHMAPOOTRA.

Dihong. The last-mentioned river, which is known through the greater part of its course as the Sanpoo, and which is the remotest feeder of the Brahmapootra, race on the northern face of the Himalayas, in lat. 80° 25', long 82° 5', a few miles to the eastward of the sources of the Natlej and Indus, and pursuing a course in a reverse direction, v inds its way through Thibet, and washes the borders of the territory of Lasta After a total course of about 1,000 miles, it turns suddenly to the south, and enters Assam at the north-castere ingle, where under the name of the Dihone it falls is to the Brahmapootra sa above were oned. Seem the point of seatton, the river usar for seventy-five notes to e. 27° 10', long. " 30' where it diverges , into two strakes, the rothern denominared ? Bource L h.t. the southers during the source of the tuburg. These sound unite, after a spirate course of bout singstve an a. The Drahmapootra the we flowing for the distance of the tak during which it passes the towns of Durrang and . . . v, finally leaves the page use of Assam near the town of a second 1. I rom Gealpara, the river, heeping a south-westerly down ' werses the district of the same name for about six . , when making a circuit round the western point of the U in Mountains, it for mor fifty miles the boundary between . British district of Sugpore on the west, and the district of Goalpara and Mys mung on the east In lat. 25° 10', lo , 14' 43', it throws off the Lonaie, and after a further course in . southeasterly direction of 130 acles, changes its name of 1 aboutpootra to that of Meghua. Proceeding thence south-west for fifty trache, it recovers a portion of the waters of the offset the Konsie, An angle the channel of the Dulasseree, and twenty a. miles low r down it receives a considerable portion of the water of the Ganges through the .'. anel of Kirtynassa. Then flowing east for ninety miles, it was into the Bay of Bengal through three mouths; the Hattis river to the east, the Shaba pore in the centre, and the Ganges to the west. The total length of this river, from its source in the north-eastern range of the Himalayas to its discharge into the Bay of Ber rd, measures 933 miles Its branches, together zish those of the Gauges. intersect the territory of Bengal in such variety of direction as to form a complete system of mond na igation,

E.I.C. Ms. Dot.

BRAHMINY.-- A river rising in the district of Palamow

about lat. 23° 25', long. 84° 13' Taking a south direction for Journ. As Soc. 240 miles, and easterly for sixty more, during which it flows Beng. 1840, p. 694 through the petty native states in Orissa to the western boun- on the Hodesum. dary of the British district of Cuttack, which it touches in \$17-Stirling, Acabout lat. 20° 50', long 86°, and continuing its direction south east for about 110 miles, falls into the Bay of Bengel pear Point Palmyras, and in lat. 20° 43', long. 87° 6'.

BREMAHDASUM, in the British district of Tinnevelly, BIC Ms. Dog. presidency of Madras, a town 17 miles W from Tinnevelly, 49 miles E. of Anjengo. Lat. 8° 45', long. '17' 30'.

BRITEOWRY .--- See BEUTEURA.

BROACH, a British collectorate suffect ' the residency of Bombay, is bounded on the north by the Mylee river and the Guicowar's territories; on the east by the Guicowar's and the Rappeepla rajah's territories, and by Westravee; on the south by the Keem river, which separates it from the Surat collectorate; and on the west by the Gulf of Canbay. Its length from north to south is about fifty-seven used and its breadth from east to west forty-one miles. It bes for ween lat. 21° 22'--22' 11', and long 72° 30'-73° 10', and contains an area which is calculated at 1,319 square St. 4.1 Jerasch was 1 Parliamentary formerly a sub-collectorate, under the general super standence of the collector of Suist, but in 1843" it was forwad into a Bombav Rev separate jurisdiction. It is divided into an listr is and one 1846. mabal, VA, Jumbooseer and Ahmode in "se wrth Wagra in the centre; Broach, Unklesur, and Han-ot- a the south; and the Dehej mahal, The largest towns are those after which ' each district is named, the principal on being Broach. The town of Jumbooseer is next in importance. Of the remaining towns, that of Wagra is inferior both in size and in it; buildings. Two avers intersect this collect rate; via, the Nerbudda, running from east to w. & from the Report is territory, along the walls of the town of Prouch, to the tos and which is always navigable for beats of fifty (one burthen; and the Dhadur, which runs in a failar direction, and ong ies salf in the sea at Tunkarin Bunder." Wells are not numerous in Broach, the Bombay Rev. geological formation being unfavourable 6 their existence; but Consultations, 8 April, 1846tanks are numerous.

Ás Res xv. count of Orissa.

Return, 1851.

Disp. 1 July,

The two great classes of the - 1.1 in the district are the light brown and the black soil. The former prevails chiefly in the

Statistical Report of Broach.

121

Jumbooseer district : it is superior in fertility to the black soil, but the cultivation is attended with much more trouble and expense . Very little cotton is grown upon it, in comparison with that raised upon the lands of the other class; its chief crops consisting of bajree and other grains, which are sown in the rains, and ripen in October and November. The black soil, which is that prevailing in by far the gnatest part of the collectorate (being estimated at upwarde of eighty-eight per cent. of the whole), has the appearance of such mould, and is free from stones of every description. The chief products are jowaree (Holcurge : juam) and cottor, whe former being the principal bood of the oultivators, and a only sold when their cutton grop is insidequate to meet i ve expenses. The principal crop of jowarce to sown in A. 1st und reaped in February. Faton is some in June, and the first , a king takes place in Elisti; the sorted picking succeds to shout fifteen days, and Ly whole ever is not cleared of the tie end of April. Fatinits value in the market, it we been A Primary object of cultivation in this collectorate, and a set would, it is used, by much increased if the cultivatory · . Is per-. I vest suarce to denote more attention to the picking a themselves a some prejudices in regard to the caring of it. The give rangent experiments' for improving the ultration of cotton in Brank are wated to have been unsucconful; the American⁸ series (See Vileans and Georgian) faving been found to legan ate in the course of a new season. Wheat is grown to some extent. In some parts of the district rice is cultivated; but is quality is coarse, except in the Hansole persumpels, when " by the aid of irrigation, in a few villages a very superior gra 1 is produced ; in other parts of the district the produce is dependent eathrely on the rains to br at it to Tobacco thrica (you the allurial grounds The maturity.

Prideaux, in Evidence before Parl. Com. or Growth of C- son in India, 1845, p. 10.

⁸ Bomoav Rev Disp 8 Dec 1043. Evidence b. J Commons' (1465mittee, 1848-Royle, Quest, 360. 9 Id. id. 8 Oct. 1844.

¹ Bombay Rev. Disp. 16 July. 1845. Id. 9 Sept. 1848. Id. 7 July, 1847. Id. 31 Jan. 1849. Id. 2 June, 1852.

difficulty of procuring manure prevents the cultivators from employing it to that extent which soil so continually under cultivation would necessarily require ; although by the rotation of crops, which is well understood, the ground recovers itsef in some degree from the exhausting action of the previous crop. Vegetables are principally grown in the lands overrounding towns and villages, and consist of brinjals, toors et, bendees, pumphics, sucumbers, onions, and chillies. The roots are garhe and turneric. The traits comprise the mango, tamarind, guava, and plants n, and a few melona. All appear in be very inferior, little pains being taken with their culture. The mango-topes abo. ad chiefly in the Jumbooseer pergunual, and in a few villar - of the Unklesur district. The general appearance of the construction is fine and open. The whole distruction indeed, may be regarded as the duits of the rivers Nerbudde and Myheo it produces Ver trees, and those chieff round the villages, except towards the north. The fields are indexed by hedges. The principal trees, berides the mange and temarina are the p-gal the baum; , and the babool; none of which are employed by the natives for addinary purposes, except the babool, which is worked in it in plements of by this way The woods which are used as timber for building purposes, are the kher, which is very valuable from its property of resisting the action of moisture, and is service the clustly for posts driven into the ground ; and the tanucharbich particles of the property of lanoewood.

The climate of Broach is considered as healthy as any part of Guzer it The rains are moderate . the average fall being thirty-three inches, while 'he quantity at Bomhays in com- summer Mem. puted at eighty. According to Colonel Williams, ut is so cold in the months of December, January, and February, that Fahrenheit's thermometer something fails to 40° us the open air at day break. From the beginning of March until the rains commence, there are hot winds from the north-east and east, but only occasionaly; perhaps once a tnight: during their prevalence the barometer will rise to 108 the house. From the middle of April the presailing wind is from the westward or southward.

of Brusch.

The number of villages are into to 429, and the total population of the zillah is returned at. 290,984.7 The number of 7 Census of 1861.

houses built of brick is calculated to be 11,433; the nur of those whose walls are composed of mud, at 52,006: have tiledroo's; but there are about 7,140 huts made of s and mats, with thatched roofs. For the sake of security agriculturists, who may be considered as forming the bulk of the inhabitants of this zillah, do not live in , requestered heuses, but in congregated assemblages, each having a separate quarter of the village. T 🕤 clust houses form an oblong square, wi ': a yard in the centre, ' the catile and caris of the cultivator rare kept ; and the eff to them is by s large gateway with strong 1 ors, while always closed at night. The population at se enurmay be divided into four classes traders, con a stors, (including laborirers), and the roots of Ben cars, J Byragees, and others who the osist on the real ty Alle (stition of the public.

The number of pinuity in the district) ted to 26,866, that of bully with 53, Kin 드 이 노도했다 general very fine. They are not hied on 11 7 the scarcity of fodder; but are purchased when you the Nasra and Be rola districts, their price wat a fire of to sixty rupe to Br pair. Few class appeal to us chie" stock enquesting of buffaloes, which are pr ĩ account of real of threes of the nalk, and probably their being a motor and y mimal. The sec mation of e of not restricted to my pr heular class or cases of mer + # the agriculturizes will be found the Brahmin, the I fight Coolee, the Bern, the Mar alman, and the Bheel, * had the 1 kmm! . The Banian sect seems to be the only 6 never institus husbandmin in its members are the sile and money-lenders in the sillages; and it is gen ray stood that they manage to about b by their exaction . f. which the sultivators may make.

The food cife inhebitants consists chicky is a vegetables the only persons who use flesh and the only persons who use flesh and the lower classes of the better classes subsist on the lower classes of the better classes subsist on the sold cakes of the better classes subsist on the sold cakes of the better classes subsist on the sold cakes of the better classes subsist on the lower classes of the better classes subsist on the lower classes of the better classes subsist on the lower classes of the better classes subsist on the sold cakes of the better classes subsist on the sold cakes of the better classes subsist on the lower classes of the better classes subsist on the sold cakes of the better classes subsist on the lower classes of the better classes of the b

use of rice is more limited, and that of bread made of jowaree flour more general than wheaten cakes. The poorer class of labourers (Bheels) generally hve on jowares cakes. The use of spirituous liquors is confined to the towns, where they are consumed by the Parsees, B's els, and the inferior classes of 'Hindoos: the agricultural por lation appears to be entirely free from the vice of drunkenness in so far as it is produced by intoxicating prink; but the use of optum is very general among them.' The expense of a cultivator's family, consisting of himself, wife, two children, is est risied in an ordinary season at from in //-six to fifty rupees [n' mnum ; but in a ir of scarcity if probably an cints to seventy five rupees. In lition to these expenses, the contingencies of a marriage or ith, or other matters connected with Sheur customs, will netimes raise the convel regendinge to about ... hundred)008 Stock also has to be a mished or renewed, such as a t, a pair of bulled, and ordinary agricultural implements. s cart will cost of at thirty five supres, a pair of bullocks ut sixty, and the rest six repees ; making a total of about undred rupees. To this must be added if a value of a house, ich is estimated, at about seventy-five minece - thus making total value of the stori of a cultivator 175 rupees. Ins use generally consists of three rooms ; one as i st of sittingon, used for general purposes; and for it the kitchen and eping-room, and contains the store of grain for the use of s family; in the third room the cattle and fodder are kept. e furniture soldom exceeds one or two bed-inds of jude ke, an earthen wasel in the shape of a cher, where the oking-pots and dishes are deprisited, and a few jar bout five t high, for storing grain. The amount of farming-stock of · most thriving village headmen may be estimated at about) rupees, comprising three pair of brillocks, a carle ad other plements. These headmen are almost all Indurus, and do t caltivate much land on their own account, but sol or it to der-tenants. The most substantial arong them are to be and in the Broach, Wagra, and Jumbooseer perguanaha: ur capital is said self a to exceed 5,000 rupecs. Two of se, however, who were in the employ of the government, re in 1844 reputed to possess property worth 30,000 rupees The houses of thus class are built of brick, comprise an

125

upper story, occupied for sleeping, and as private apartments for their females, and a lower, which is given up to receiving visitors, storing grain, cooking their food, and keeping their The better classes, such as bankers, traders, and cattle. government employées, differ is their mode of hving from the rural population chiefly in the use of richer food, as ghee, sugar, milk, rice, and wheat, dressed in different ways; and in their occupying more commodious houses. The price of labour varies, as might be expected, with the nature of the employment : carpentors, masona, and bric byers earr six annas (nine pence) artist; blacksmiths, four name (sis pence); common laboutors (mal.), two annas are sixples (about four pense); females, two aunus (three pence). The class of common labourers is composed of Muss mans, Koonbees, Boras, and Jahrattus, their mode of hy, The infe or to that of the cultivators, and they are much addicted to \$... se of spirituous liquors.

In regard to the means of communication 2^{-3} way be observed that "serve are no macadamized roads in the district, nor any main dal wherewith to construct them; yet so hade is the want of these felt, thus anyhere throughout the pression grad kept up. The first of the dust of, observes the collector, "favours a maximized of the dust of observes the collector, "favours a maximized for wheeled vehicles; and during nine months of the space the whole sullah is intersected with rough but practicable lines of communication, so perfect that i, would be difficult to downerse are concerned."

The is a small manufacture of leather in Broach, which is considered superior to that of the adjoining districts. Coarse native paper is made in the town of Unklesur; and these articles, with the fabrication of cotton cloths, so far as it has not been superseded by that of Britain, seem to form the whole of the manufactures of the sullah.

The state of education, with the exception of the large towns, where there are government schools, as well as several private ones, is very defective, scarrely any of the villages possess schools, and the village h admen for the most part an able to do little more than write their names. Few of their sons attend the schools: as soon as their age will permit ther to become useful, their parents employ them in the labours (

⁸ Report of the Collector, Des. 1849.

the field or in driving cattle, and thus deprive them of all means of mental cultive tion

.BROACH,1 * in the British collectorate of the same name, 'E.I.C. Ms. Doc. presidency of Bombay, is a large and ancient town, the principal place in the collectoral ... ind the seat of the civil establishment. It is situate on t'. north or right side of the river Nerbudda, about thirty miles from its mouth. The river is here a noble sheet of water,² two miles wide at ebb-tide, but ² Heber, Journ. shallow for the must part even at flood-tide when, however, " 100 there is a deep has intracate channel, almitting vessels" of " Hornburgh, considerable burthen. The state of the wine is such, how tory, i, 475. ever, as to prevent the town from the outer an extension port for large vessels,4 it appearing that it is at all times nave- Bombay Pub. gable only for boats of lifty ious parthen,"

Broach was for a erly starslung town, with a ls go por - Snombay Rev. Consult a April lation. Subsequently . conuncree and manus ctures fell 1846. away, and it because a poor and dilapidited place 6 More * Beber, ut supra. recent returns, ho over, show a considerable increase in its exports and imports, and indicate a revival of its former prosperity.7 Broach is situate on an elevated a und, supposed to Bombay Pub. be artificial reised about eighty feet above the level of the sea, 1842 on the banks of the river. The towr that is surrounded by s wall, which on the river face has land in repair, but on every other side is very to the Alapidated. Its contains about 3,341 houses, intratited by 1913 souls of different caston. The most substantial and spectrum of the "Juses are occupe 1 by the Muzmondars of the brach d'et day Hindoo bank, " and merchants, a few Philsers and Mahou whats. ""

11 suburbs ore extensive, and the number of the inhabitants is calculated to be shout 18,361. They whelly consist of shopkeepers, artisans of every kind, Dhobees, and fi hermen; and the houses are generally of an inthe order those in the town. The suburbs have a bazaar, and on the outskirts are the cotton-warehouses

The town of Broach was long famous for its manufacture of * The Bharoch of Tassin, and the Mhroch of the Oordoo and Persian

WRITER

↑ A recent official authority gives 8,933 as the number of houses in the nty and suburbs, and 81,55? as the total number of inhabitants an both ; the latter statement differing little from that in the text.

East-India Direc-

Pisp. 17 Aug. 1842.

cloth, consisting of fine dotees and doreeas, chequered cloths, table-cloths, &c. The weavers were capable of instating almost any pattern of south plaid. Coarse picce-goods were also made up in conside "able quot tities, and still continue to be produced; but the manufactu of the finer description of cloths has fallen off largely, in consequence of the importation of English goods. Many of the terms were Parsees, which class are known to have been localist in Breach for six centuries. The destruction of that brown of manufacture has greatly affected their numbers and presperity; b. those who remain, though most of them poor, retain their character for maastry. A few of the more opulent are suppowners and brokers. One remarkable vestige of the former commercial importance of Broach is a Later prying-ground, in which the members of the factory belonging & that nation were interred The tombs are yet in good preservation, and a inscriptions on them legible. They date back as far as 1'48, and come down to 1770.

Here is an hospital for animals, containing horses, dogs cats, monkeys, pricocks, as we los a vari in of insects. It is ostensibly attached by certain regionists, who derive a rook income from I wy devoted us the purpose Few theres an "Forbes, One as botter supplied with privise of than Broach." Mes. (a) kinds is excellent and cheap; terminno want if poultre the bazaars are well supplied with fruits and vegetables from the neighbouring villages; at i the Nerbudda affords a variety fish, exclusive of that brow, it is .y the fishing-boats from the sea. ' The carp in the rive " art / icommonly large, sometime weighing fifty pounds." One of the government Englis schools has been established in this, place. This town in thought,1 with some appearance of probability, to have been the Barmaza of Ptolemy and Arrian. After the subjugatic of Guzeret by the Mussulmans, and the subsequent formatia of the state of shat name, Bros.'s formed part of the new kin dom.² On its overthrow by Akhar, in 1583, this place becar included within the kingdom of Delhi, and was governed by petty nawaub. It was taken in 1685 by the Mahrattas." T nawaub held it subordinate to the Peishwa until 1772, when was captured⁴ by a British force under General Wedderbu who was killed in the assault. In 1783, it was by the tree 128

Mem. i. 484.

9 Id. ut supra.

¹ As. Res L 869-875-Wilford, Remarks on the City Tagara.

⁹ Ferishta, iv. 13. All Mohomed Khan, Hist. of Gujarat, trans-lated by Bird, ill. ⁹ Duff, Hist of Mahrattas, i. 835. ⁴ Id. il. 273. Forbes, Oriental Mem. i. 898

BRO-BUC.

of Poona ceded to Seindiah, in acknowledgment of certain services. It was storined in 1805 by a British force commanded by Cole al Woodington,5 and finally ceded to the 5 Thornton, Hist. manded by Coll 1 Woodington, and infully cell to the of British Empire East-India Company by Scindish, under the treaty of Serji of British Empire Maine Power. miles, S. from Ahmedabad 95, J+W. from Mhow 188, S W. from Delhi 1 v Mucr. 3'24 . Lat. 21° 42', long. 73° 2'.

BROANG, I in Eustilu, a village in the district of Koona- 'BIC Trigon. wur, is situate on the Wit bank of the Buspa, two miles 2 from ; Journ As Soc. its confluence with the Sutluy. It gives name to the Broang, Bung. 1842, p 368 or Burenda Pass, d tant about eight miles south; the Laur Journal of a vening tract being a wood principally of luxuriant plane-trees, horse-chestnuts, burches, and mododendrons.8 Bmang is 7,411 . Auguemost. feet above the sea Lat Slars', long 78° 11'.

BROKEN POINT .- A primment head and or the coast of Arracan, 90 mails NE, of Cape Negrais. Lat 17° 19', long 94° 35'. .

BRUMMAWARA, in the British district of South Canara, BIC M. Doc. presidency of Madros, a town on the route from Mangalar to Bednore, 40 miles N. of the former, 1 st. 13° 26', long 74° 49' 849' BUBEROO, n the Pfield district of Enda heutenant- s.r.c. No. Doc.

governorship of the North-Wout Provise Fy & lown 24 miles E of Banda, 72 niles W of Allshabad Lat. 25° 33', long. 80° 47'.

BUBOORA, I in the Bi Lah d's met of Mirze ; por, heuto- I BLO Ma Doc. tenant-governorship of the . Jorth West Provinces, a village on the right bank of the Ganges, nine inics2 . W. of the "Garden, Tables ity of Murzapoor, or higher up the stream. Instant 729 of Routes, 161. ules N.W. of Calcutts, 1; the river route. Lat. 25° 1.", .ong. 82° 26'.

. BUBREE - A town in the native state of Ocdy distant E.I.C. Me Does N.E from Lucknow 11 miles. Lat 27°, long. S1'.S'.

BUCHOWRA, in the Pritish district of Furrish bad, Garden, Tables of heutenant-governorship of the North-West Provinces, a village on the route from the cau's ment of Allygurh to that of Futtengurh, and 35 miles N W. of the latter. The road in this part of the route is deep, heavy, and bad for wheelyl care ages; the country level, cultivated in some parts, in others overrun with bush-jungle. Lat. 27° 30', long. 79° 11'.

x

--- (serard (Alr), Jour ney to Shipke.

Voyages, 1v. 494.

Boutes. 46.

129

BUC-BUD.

BIC Ms. Doc.

* Topography of Oudh, 116.

ELC My Doc.

(BUCHRAON,¹ in the district of Bainswara, territory Oude, a town 28 miles S.E. of Lucknow, 85 N.W. Allahabud. Butter estimates² the population at 5.000; whom only 100 are Mussulatans. Lat. 26° 28′, long 51° 7′. BUCKEA — A rivew using in lat. 27° 6′, k ag 57° 10′, c the northern face of that Sub-Hinalayas: it flows in a south erly direction for thirty-five "sile" through Much sance, district of Nepal, and for twenty miles forms the boundar between Nepal and the British district of Turboot, while latter district it traverses for fifty miles previous to its fat into the Bagmuttee river, in lat. 26°, long. 85° 50′.

BUCKRANEE.—A village in Sindy, $or -e^{i\theta}$ route for Schwan to Larkhana, and seven mices south of the inter plac. It is situate in the extensive island continue l by ween the Indus and its offset the Narra, being distant in mices for the left bank of the former, and about half i mile in a firm over the latter, known is the formy of Buckrance when the ferry to the ford opposite Tonia Hassem, is distance is about a mile and a half. The neighbourhood is found and well cult vated Lat. 27° 25', logal 35°, 12'.

BUDAON - A Denta's d search in the Rol, lear d division

I EIC Ms. Doc.

the lieutenant-governorship of the North-Western Province It is bounded on the north of the British district of Morad bad, on the worth-east by the British district of Bareilly; the mouth + s. by that of Shuly-hanpore of the south ! Furrackabad and Mynporce; and on the west is Allyghur as Bolu Linhur. It hes between lat. 27° 38'-28° 29', lor 78° 21'-79° 35', and contains an area of 2,868 muture mil-It is a low, level, and in general fertile tract, watered in . south-western part throughout its whole length by the Gangin its castern for some duration by the Ramgurga, and in t intermediate space by the Sarwulladar, or Sole, and t Muhawa. That portion of the district situate south-west the Gauges will perticipate in the benefits of navigation a irrigation to be derived from the branch² canal proposed to made from the Ganges Canal to the river Ganges above Fi ruckhabad. This district, though it has been for half a cents in the possession of the British government, having been ced by the vigner of Oude in 1801, and is, moreover, of easy aco from many important and much-frequented places, has attract 1:30

² Cautley, Report on the Ganges Canal, ii. sect. **3**. the attention of travellers less than almost any other part of It has been overlooked, in consequence of the Hindostan two most beaten routes between Bengal and the more remote north-western provinces passing one beyond the north-eastern, the other beyond the south-western boundary of the district, mitivated, and it has been Parts of it are still wild and found necessary to offer rewards for the destruction of wolves, 3 " India Jud Disp. which infest various localities. The average elevation of the country may be estimated from the fact, that the bed of the Ramgunga, at the town of Rampore, about (wenty-five miles north of the northern frontier, is 5464 feet above the sea; the bed of "EIC Ms Doc. the Lastern There river, below Khorja, near the western frontier, is 7523 feet, and probably no place within the district . . . Caulty, on much more elevited. a .'

The official returns show the population to amount to Perhamentary 825,712; of which mulber 557,797 are Hindoos and agricultural, 154 270. In doos non-agricu'tural; 57,344 Mahomedans and others, rot being Hindoos, agricultural; and 56,301 of those classes, an arrivatural. Hence it appears that more than six-seventhes? the whole are Hig No. . .

The following classificate a of the Rowns and villages in the district is also furnished by the official returns .- Number "Statistics of containing less than 1,10) Litabitants, 2,368; ditto more than 8. 1,000 and less than 5,000 112 Justo moore than 5,000 and less than 10,000, 2; + A.t. 2 + nore than 10,1630 and kes than 50,000, 3 + (mai, 2,485.

The pruce of routes or .L. From Furrucks. bad, in a I north resterly direction, to Subustain, where a route proceeds northerly to Moradabrd, and another north-west to Rardwar. 2. From Agus" to Barvilly, in a direction from south- " Garden, Tables west to north-east. 3. From All shurs cautonmen' to Moradebad, and in a direction nearly parallel to the last. 4. Nearly from cast to west, from Delhi to Bareilly.

Under the revenue settlement of the North-Western Provinces, the government demand on the lands of this district has been fixed for a term of years, and is not hable to be increased autil the year 1866.9

* Bileee, 5,206 inhabitants Oojhanee, 6,861 ditto

+ Budaou, 21,369 inhabitaute ; Khasg unge, 10,752 ditto ; Soro , 10,395 ditto.

14 Dec 1842

Osages Canal. Appendig. Return, 1351.

of Routes, 4

* Act or the Gevernment of India, No. vill. of 3840.

133

1 B.I C Ms. Doc.

* Statistics of N.W. Prov. 83.

E.I.C Ms. Dog

E.I.C. Ma. Doc.

E.I.C. Ms. Doc.

1 E.J.O. Ma. Doc.

² Garden, Tables of Routes, 237.

> ¹ E I C. Ms floc, E I.C. Trigod, Surv. ² Jacquemont, Voyage, iv. 128.

⁸ Id iv 67.

⁶ BUDAON.—A town giving name to a pergunnah and als i to a British district under the heutenant-governorship of th North-West Provinces. The population is not inconsiderable having, in 1848, been officially ascertained to amount to 21,369 i Lat. 28° 2', long. 79° 11'.

BUDDAPOODY, in the British district of Nellore, presdency of Madras, a town five miles E. of the route from Nello to Guntoor, 48 miles N. of the former. Lat. 15' 9', long. 8() BUDDAUM PUHAR.--A town in Mohurburge, one (the native states on the south-west frontier of Congal dista. S.W. from Miduapoor 76 miles. Lat. 22° 5', long. 3. 14',

BUDD/OR.—A town in the native stat) as P = -5 bod, a dominions of the Nizans, digitant N.E. from E. Serper 7.5 and l Lat. 21° 30', long. 75' 19'.

B³ DDUNPOOR,¹ in the British district of dotter = lietenned-governorship of the North-West Provided, a value ofthe route from the cantament of Meerut to that of dustand 25 miles² N. of the latter. The road in the part ofroute is rather good, the country open at <math>d which called Lat 27° 47', long, 77° FN.

BUDEEAR, a the nitive state of Gurwhal, a consider feeder of the Jumas, rises but the south-easter 2 declivit Ked or Karta, in let. S1°, long. 75° 17'. It holds a rap.d cov gen raly in a southily direction, through a fertile, well-d vaters, and pop it are validy the vegetation of which is rathe tropical than a minta noas chart for, though the elevate a great that five bules from the confluence with the Jumi bed of the Buddwar is 5,640 feat above the sea. The w tar. * nelosing the valley are covered with forests of mak, P rhe-dodendrons, alders, laurels, willows, acacian and he and enlivened with flocks of paroquits. The declivition a ranged in numerous terraces, which, though now wast overgrown with wood, bear evidence of former population industry.' The Budeear river or torrent, after a course of sighteen miles, falls into the Jumna on the right side, 30° 49', long 78° 19', and at an elevation of 4,000⁸ feet the sea. "he Budeear, at the confluence, is as wide " Jumna, but not so deep. Jacquement, at the begind May, found it to reach up to the knoe, and to be for though not without danger and difficulty.

BUDEENA, in the British district of Hyderabad, province BIC Ms. Doc. 'Scinde, a town 56 miles S.E. from Hyderabad, 57 N. of uckpat, in Scinde. Lat. 24° 39', long 68° 52'. BUDGE BUDGE, i in the British district known as the ific. Ms Doc. wenty-four Pergunnahs, lying - that the jurisdiction of the residency of Bengal, a town on the left hink of the Hooghly, id on the route in in Calcutta to Midnapore,² 12 miles S.W. * Garden, Tables f the former, 56 1 of the latter. The fort, formerly occupy- of Boutes, 179. ig an important sum here, as commanding the river, is now ompletely in runs. Lat 22° 28', long 88° Lat. BUDHAN + UTO when, in the British restrict of Kummon, B. J. Ms. Doc. ieutenant-governors' "> of the North-West Provinces, a nountain of the Sub-Himalaya, and forming part of the Jhagar range. Elevation above the sea 8.502 teet. Lat. 19° 28', long 79° 24'. BUDHAC RA, in the Rajpoot state of Jessulmeer. a village Bolleau, Tour in Raywara, 31, 196 in the route ' on the for a of Bikaneer to that of 'exsummer, nd loomler N.E of for latter. It is situate close to some ow rocky hills, and in a country having such fertility and sultivation as to yield considerable supplies? "We real in this part of the route is good. Last. 27° 24, long. 72° 27. BUDI .- See BOOLEE c price BUDLAPOOR, in the Brush district of Tannah, presidency E.I.C Ms. Doc. of Bombay, a town on the "oute from Tax in to Pounch, 20 miles E. of the former 1 & 19° 10', long. 73° 21' BUDL APOOR, In the Dot sh district of Joy vore, here Et.C Me Doc. tenant-governo-ship of the North-Western Prove. a. c town on the route from launpore contonment to that of all popour, in Oune, 17 miles N.W. of the former, 37 S.E. of the latter. Lat. 25 52', fong 82° 32'. BUDLEGOO . LE, in the British district of Bograh, E.I.C. Ms. Doc. presidency of Bongal, a town on the route from Dinagepoor to Pubna, 30 miles N.W. of Bograh. Lat. 24° 59, 10ng 88° 55'. BUDNAWUR1 in Malwa, in the raj or territory of Dhar, a IEIC Me Doc. town the principal place of a pergunnah of the same maine. It is surrounded by a mud wall in bad repair, and has a fort. In 1820 it contained: 734 houses and 2,654 inhalitants, and Malaoim, Map the pergunnah contained 7,735 houses and 31,119 inhabitants. Central India,

It had been usurped by Daulat Rao Scindia; but on occasion of " 484.

the pacification with him in 1817 the British government in-1.33

BUD.

sisted on its restoration to the rajah of Dhar. Dista ... from Mow 46 miles, S.W. from Oojein 36. L-t. 21 Di 75° 18'.

E I.C. Ms. Doos

⁹ Garden, Tables

of Routes, 180. E.I.C. Ms. Doc.

BUDOERCOOT, in the British district of Ganing dency of Madras, a town on the southern shore of 1,11 Lake, 14 miles N.E. of Ganjam. Las. 19° 31', long BUDOKHUR,1 or BEROKHERA, in the Britisht 1 E.I.C. Ms. Doc.

of Banda, lieutenant-governorship of the Nori'-West is a village on the route from the town of Banus to Real mles² S. of the former. Lat. 25° 21', long. 80' 26'.

BUDRA.-A river rising in Myss re about 1st 13" 75° 14'. Its course is at first easterly, is which di m flows for about thisty , les, to lat. 18° 15', long. 75' 32 ... northerly for forty-three more, to lat. 13° 41', long 75 . subsequently north-easterly for thirty-eight miles, a Traites with the Tum or Tungs, in lat. 14 Jong 75 1 total length of course lang 111 miles. I the char the united stream best the name of Tungs Ir ٩Ę Tumbudra.

1 Vigne, Lashmar, £ 198.

BUDRAWAR1 (" the stronghold of Budu a") -. -. the Northmu Punjab, on the southern slope of the J. near the jegi bank of the river Chenanb, and on one of it i The neighbraring country is beautiful, picture sque, le t well cultiva ed. It was formerly governed by an mos Raipoot rais', but is now subject to the Sikh chief of \$ There is a 'ir se and woll-supplied bar ar. The pop privable about 1000, of whom a considerable pol his man a state of shawis, employing about 25 | There is A lugo square fort, built of stone. It is ab ! het above the sea.² Lat. 33° S', long. 75° 45

BUDROL, or BOODRA, in Busenhir, peaced of a mountain proceeding in an easterly director from t range connecting Wartoo and the Chur. There is fort on its lochvity. This peak was one of the st the series of small triangles in the trigonometrical the Hinalaya. Elevation above the see 8,762 fe 31° 8', iong. 77° 45'.

⁹ Id. 203. E I.O. Trigon. Surv. As. Res. xic, \$92* - Hodgson and Herbert. Trigou. Survey of Himalaya.

E.I.C. Ms. Doc.

BUDUREA, in the British district of Budaon, la governorship of the North-West Provinces, a town

BUD-BUG.

route from Budaon to Allygurh, 26 miles S W. of the former. . Lat 27° 54', long. 78° 50'.

BUDVAIL, in the British district of Cuddapah, presidency B.I.C. Ms. Doc. of Madris, a town on the route from Cuddapah to Ongole, 24 miles N.E. of the former Lat. 14° 44', long. 79° 8'.

BUFFALO MOUNTAINS .- La the Amherst province of Tenasserim, the high we ridge of the sandstone range of hills running through the plain in a direction N.W to SSE, and attaining a height of 1,543 feet Their geological formation is sandstone, which "reposes ...on slate; and the sandstone is everywhere impregnated with more or less ironore, besides veins . " quartz, constituting part of the rock." i Heiters First They are about swenty miles from Divalue on.

BUGCHOUR --- See BUGUDYAB

BUGDOWDEE,' in the British district of Campore, heu- 'EIC. Ms. Doc. tenant-ges morship of the North-West Provinces, a village on i e raute from the cantonment of Cawapore to that af Fut engurh, and 11 miles? N.W of the former. The road in a Garden, Tables this part of the route is good in ' so dry season; Lat. 26° 34', of Routes, 120, long 50° 16'

BUGGAUR, in Sinde, is one of the two western branches ' Carless. Survey of the Indus, diverging a 'stile below Tatta, at the indus, of the Burnes Bokhare, delta, the Sata being the eastern branch. In 1699, when in \$4-209 visited by Hamilton," it was a very great struction, navigable as " New Acct. of the high as Laboreebunder, twenty miles from the mouth, for East Indies, 8vo. Edin. 1727, 1 114. vessels of 200 tons, but now, except due tof the no Lation, is a Kenned, Sinde has scarcely any stream, in consequence of an ank five or and Kassol, i 73. six feet above the level of the water of the move the channel at the place of di wication. Where wided by de British army during the seson of low water, in 1529, it was two feet and a half deep, and fifty yards wide : lower . own the channel was completely dry When the stream was greater, it parted int) four branches, entering the La by the Pistce, the Pintianee, the Josh, and the Richel months These have all become merely inlets of the sea, conta ning rait water, excepting during the inundation. The word Buggs .r signifies lestroyer, a name given in consequence of the elect of the aver on the h. ds through which it flowed. Its hain course is generally westerly, extending about eighty miles from the

Report. 1

BUD.

sisted on its restoration to the rajah of Dhar. Distanc from Mow 46 miles, S.W. from Oojein 36. Lut. 233. 75° 18',

E.I C. Ms. Doos

¹ E.I.C Ms Doc.

² Garden, Tables of Routes, 180. E.I.C. Ms. Doc.

BUDOERCOOT, in the British district of Ganjam dency of Madras, a town on the southern shore of the: Lake, 14 miles N.E. of Ganjam. La., 19° 31', long, 83 . BUDOKHUR,¹ or BEROKHERA, in the British of Banda, houtenant-governorship of the North-West Pri a village on the route from the town of Banda to Kews-

miles² S. of the former. Lat. 25° 21', long. 80 26'.

BUDRA .- A river rising in Myserre, about , t. 13° 15 ... 75° 14'. Its course is at first easterly, hind th direction flows for about these rokes, to lat. 13° 15', long 75' 32 - in northerly for forty-three more, to lat. 13° 41', long 75 of it subsequently north-easterly for thirty-eight in es. which Trites with the Tum or Tanga, in lat. 14 Ung 532 43 () total length of course living 111 miles. In in the conf i the united stream besy the name of a ga Bud a ٠*۴*, "mbudra.

BUDRAWAR1 ("the stronghold of Budu a' 1 Vigne, 1 ashrour, * ta i the Northmu Punjah, on the southern slope of the Him . near the ich bank of the river Chenand, and on one of its fers T' e neighbi aring country is beautiful, piete sque, fertile a It was formerly governed by an independent well cultivated. Rajpoot rais', but is now subject to the Sikh chief of Chi as There is a ree and well-supplied bas ar. The populat in privably alorg 4000, of whom a considerable portion m' Lan " in the brayof shawls, employing about 250 h + " There is a lugo square fort, built of stone. It is about 130 ket above the sea.2 Lat. 33° 8', long. 75° 45

> BUDROL, or BOODRA, in Busedir, a presed summer of a mountain proceeding in an easterly directure from the plat range contacting Wartoo and the Chur. There is a rule fort on its Jechvity. This peak was one of the station be the serie of small triangles in the trigonometrical surveyof the Hupplaya. Elevation above the set 8,702 feet. 31° 8', long. 77° 45'.

> BUDUREA, in the British district of Budaon, heuten 4governorship of the North-West Provinces, a town on in 184 .

™ Id 203.

Ł 196

E I.O. Trigon. Surv. As. Res. xiv, 882* -Hodgson and Herbert, Trigou, Survey of Himalays.

B.I.C. Ms. Doc.

route from Budaon to Allygurh, 26 miles S W of the former. Lat. 27° 54', long 78° 50'.

BUDVAIL, in the British district of Cuddapah, presidency ELC. Ms Doc. of Madras, a town on the route f. on Cuddapah to Ongole, 24 miles N.E. of the former Lat. 14° 44', long. 79° 8'.

BUFFALO MOUNTAINS .- In the Amherst province of Tenasserum, the highest ridge of the sandstone range of hills running through the plain in a direction NN.W. to SSE, and attaining a height of 1,543 feet Their geological formation is sandstone, which "reposes open slate; and the sandstone is everywhere impregnated with more or less ironore, besides veins of quartz, constituting part of the rock." I Helfer's First They are about seventy miles from Dialman.

BUGCHOUR .-- See BUHLDYAR'

BUGDOWDEE,' in the British district of Cawnpore, lieu- ' BIC. Ms Doc. tenant-gos morship of the North-West Provinces, a village on the route from the cantonment of Cawnpore to that as Fut engurb, and 11 miles2 N.W of the former. The road in a Garden, Tables this part of the route is good in ' ie dry seasons' Lat. 26° 34', of Boutes, 120, long 80° 16'

BUGGA1'R,1 in Sinde, is one of the two western branches 1 Carless. Survey of the Indus, diverging a 'stile below Tatta, at the bead of the Burner Bokhara, delta, the Sata being the eastern branch. In 1099, when in \$4-229 visited by Hamilton,2 it was a very great startin, navigable as 2 New Acct. of the high as Laboreebunder, inenty miles from the mouth, for East Indies, 800. Edin, 1727, 1 114. vessels of 200 tons; but now, except during the " Lation," is " Kenned Sinds sur feet above the level of the water i turner wross the channel at the place of di writesfron. Where miled by the British army during the # rson of low water, in 1829, it was two feet and a half deep, and fifty yards wide : lower down the channel was completely dry When the stream was greater, it parted int, four branche, entering the is by the Pistee, the Pintiance, the Joah, as I the Richel mouths. These have all become merely inlets of the sea, containing sait water, excepting during the inundation. The word Buggs .r signifies destroyer, a name given in consequence of the elect of the river on the la da through which i' flowed. Its main course is generally westerly, extending about eighty miles from the 135

Report, 1

BUG.

	place of divergence, in lat. 24° 40', long. 68° 1', to the Pittee
	mouth, in lat. 21° 42′, long. 67° 12′.
E.I.C. Ms. Doc.	BUGGELWARA A town in the native state of Bhopal,
	distant S.E. from Bhopal 60 miles. Lat. 22° 53', long.
	78° 15'.
E.I.C. Ms. Doc.	EUGGHOO CHEK, in the Beccina Dooab division of
	the Punjab, a town situaced on the route from Amritair to
	Wazeerabad, eight miles S.E. of the latter. Lat. 32° 23',
	long. 74° 2'.
E.I C. Ms. Doc.	BUGGREEA A town in the native state of Tulcheer, one
	of the Cuttack meh ('s, distant N.W. from Cuttack 90 miles.
	Lat. 21° 3', long. 84° 41'.
1 E I.C. Ma. Doc	BUGGUSRA,1 in this peninsula of Katty ar, province of
	Guzerat, a town in the vicinity of the Gir w wild highlands
	in the middle of the district of Kattywar. It + the principal
² Jacob, Report	place ² of a subdivision containing sixteen villages and a popu-
on Katteewar, 50.	lation estimated at 7,452, and paying the Guicewar an numual
	tribute of 3,115 rup. 28. Instance from Ahmedat M. S.W.,
	152 miles; Bayada, S.W., 160; Surat, W., 127, Bountay,
	N.W. 212. Lat. 21° 39', long. 70° 59'.
E I.C. Ms. Dos.	BUGHA -A town in the entire state of the leader of N,
	from Locknow 18 miles. Lat. 27° 5', long. N 37
	BUGHAT
E.I C. Ms. Doc.	BUGHRUH, in the Pritch district of Music crossful
	lieutenant-governorship of the North-West Provinces, a town
	on the coute from Meerut to Boorkee, 32 miles N. of the
*	former. Lat 22 28', long. 77° 40'.
LIC Ms, Doc.	BUGOLOH, in the British district of Goorgaon, heuter nant-go genorship of the North-West Provinces, a village on
20	the voute from Delhi-to Muttra, and 26 mil_32 S. of the
² Garden, Tables of Routes, 148.	former. The road in this part of the route is good. Lat
	28° 12', long. 77° 22'.
E.I C. Ms Doc.	BUCRAA town in the native state of Sirgoojah, on the
	south-art frontier of Bengal, distant N. from Sirgoojuh 5
	miles. Lot \$3° 50', long. 83° 20'.
	BUGE ALE.—See BIGBOULI.
E.I.C. Ms. Doc.	BUGRATTIN, or BUGGIHAR, in the British district
	Allyghur, licutenant-governorship of the Nor'i-West Pr
	vinces, a village on the route from the canton sent of Allygu
	to that of Etawa, and 24 miles S. of the former. The road
	136

this part of the route is good; the country open, with a sandy soil, level, and well cultivated. Lat. 27° 35', long 78° 15'.

BUGREE .-- See BAJABOW.

BUGROH, or BUGROO, in the Rapport state of Jeypoor, IBIC. Ms. Doc. a town with bazaar, on the route from Agra to Ajmere, 174 miles² S.W. of former, 65 N E. of latter. It is rather a ² Garden, Tables pretty place, surrounded by ps' a-groves. Lat. 26° 19', s Heber, Narrat.

long 75° 38'. . BUGUDYAR, or BUGDWAR,¹ in the British district of 'E.I.C. Ms. Doc. Kumaon, lieutenant-governorship of the North-West Provinces, an encamping-station at a sangha or spar-h ldge over the Bugdwar 'wrow, on the route vie the course of the Goree, by the Oonta Disora pass, from Ali srah fort to Hundes, or South-eastern I bet, 114 miles? S.E. of Almorah. Webb? * Carden, Tables describes it as " a small op m space, a hasing-place of the Pred-book, Bhoeteas," or Tartas rugratery merchants trading between No. iv. Kumson and Tibet. Abreast of this place the Goree tumbles in cataracts over huge masses of rock, as obset red by Easten :4 4 In Note to Man-"Near Boodur. c more properly Bugd sar, the fall of the Beng. 1842, No. Gores is treme mous, in some spots at the rate of not less than 182, p. 1176. 800 feet per nule." Elevation above the sea 8,028 feet.⁵ Lat.'s Webb, Field-80° 13, long. 80° 15'.

BUGUR .-- A town in the Rajpoot state of Stekawutce, ELC M. Doc. distant N E. from Jhoonjh 200 10 miles. Lat. 28 13', long. 75° 34. .

. BI GWA in Bundlevard, a town in the number state of BLC. Me. Doc. Bijawur, distant SW from Bijawur 21 miles. 1 at. 24 32', long 79° 12'.

BUGWAH, in the British district of Rungpow, presidency B.I.C. Ms Doc. of Bengal, a town on the right bank of the Brahrs pooling, on the route of on Rungpore to Goalpara, 30 miles E. of the former. Lat. 25° 40', long 89° 44'.

BUGWARA, in the British district of Suret, presidency of B.IC Ms. Doc. Bombay, a town on the route from Bombay to Surat, 50 miles 8. of the latter. Lat. 20° 25', long. 72° 59' . A

BUGWATPOOR, I in the British district in the British district in the British Budy in the site of Allahabad to BUGWATPOOR, I in the British district of Allahabad, I E.I.C. Ms Doc. on the route by Rujupor ferry from the city of Allahabad to that of Banda, and 11 miles? W. of the former. It has water "Garden, Tables from wells, and supplies may be obtained from the surrounding of Routes, 28.

13

of Journ. ii. 19.

book, No. iv.

country, which is level and well cultivated. The road | part of the route is bad. Lat. 25° 24', long. 81° 44' BUHADOORGURH, in the British district of M

lieutenant-governorship of the North-West Provinces, a

fortified town on the route from Gurmuktesar to Anops! and 10 miles S. of the former. Lat. 28° 41', long 78° 1; BUHADOORGURH, in the hill state of Hindoor,

in a lofty summit of the range stret bing in the Cu territory from north-west to south-cast, in the eastern 1

BUHADRA, in the Rejpost state of Jers 'incer, a

on the route from that we of Pukaneer to that of Jessi and 45 miles N E. of the latter. A mile south-west of British mission deputed to the western states of Rajp crossed in the middle of March the try bed of a reyards broad. Bahadre is in lat. 27° 6', long 71 38'.

BUHADOORGURA, See BAHALOOR ?* 4H.

Elevation above the sea 6 233 feet Lat. 3

E.I.C. Ms. Doc. Thorn, Mem of War in India. 446.

E.LC. Trigon. Surv.

Boilean, Tour in Rajwara, 196,

that state

long. 76° 56'.

E.I C. Ms. Doc.

² Garden, Tubles of Routes, 32

Routes, 54,

BUHADUEPOOR .- A town in the native size of 6* / or possessions of Scindla's fan 'ly, distant S. freat Gwalk miles. Let. 24° 19', long 73° B.I.C. Ms. Doc.

BUHAOWPOOR, or BHG WPOOR, in the Britis : trict of Oat. Spore, huutenant-governorship of the North a Provinces, g yillage - a the route from Allahabad to Etaw # 51 miles² 5 % of the latter. The road in this part a route is good, the country partially cultivated Lat. 24 1 long. 79 36':

BUL REE, 12 the British district of Moradshad,) Garden, Tables of nant-governorship of the North-West Provinces, s ville the rune from Moradabal to Almora, and 17 miles N.# former. The road in this part of the route is difficu wheeled carriages; the surrounding country is low,

E.I.C. Ms. Doc.

level, and partwill, cultivated. Lat. 29° 2', long. 75° 56'. BUHIREE, TBUHOREE, in the British distr Moradabad, lieutenant-governorship of the North-West vinces, a small town, with fort, on the route from Mors cantonment to Kasheepoor, 10 miles N. of the former. situate two miles east of the left bank of the small Dhundi, and a mile west of the right bank of the . both feeders of the Ramgunga. Lat. 28° 59', long. 78° ' 1.39

BUH.

BUHIRWA, 1 in the British district of Benares, lieutenant- 1 E.I.C. Ms. Doc. governorship of the North-West Provinces, a town on the route from Allahabad to the city of Benares, 59 miles² E. of ⁹ Garden, Tables the former, 15 W. of the latter. The goad in this part of the of Routes, 30. route is excellent; the country level, wooded, and cultivated. Lat. 25° 16', long. 82° 42'.

BUHLAPOOR, 1 in the British district of Boolundshuhury 1 K.I.C. Ms. Doc. lieutenant-governorship of the North-West Provinces, a village on the route from the cantonment of Aligurh t' at of Moradabad, and 12, miles² N.E. of the former. J'r road in this ² Garden, Tables part of the route is good; the country open, with a clayey soil partially caltivated. Lat. 28° 4/, long. 78° 11'.

BUHNDER 1 in the territory of Bhurtpoor, a village on VEIC Ms Doc. the route from Agra to the pity of Bhurtgoor, 30 miles² W. of ² Garden, Tables the former, 9 S.P. of the latter. It has & few shops, and we ber of Routes, 6. may be obtained from wells. Lat 27° 9', long. 77° 37'.

hUHOONAH .- A " lage in the British district of Hurriana, E.L.O. Ms. Doc. lieuten at-governorship of the North-West Provinces. Lat. 29° \$3', long. 75° 42'

BUHOBUNPOOR, in the British district of Moradabad, Garden, Tables of seutenant-governorship of the North-West Provinces, a village on the route from the town to Moradabad to Almora, and 22 miles N of the former. The road in this part of the route is bad for wheeled carriages, and passes over an open, low, level country, partially cultivated. Let. 29º 6', long 78' 68'.

BUHRAECH.1-The principal place of the district of that ' E.I.C. MS. Doc. name, in the territory of Ouds Tieffenthaler, desciding it about the year 1770, states² it to be "an ancient town of considers" Beschreibung able extent, of greater length than breadth, the houses bing in Hindustan, i. 184. built of mud and covered with thatch, except the mausoleums, mosques, and residences of the merchanis, which are of brick and lime-mortar" It is situate in a pleasant would d plain," on * R.I.C. Ms. Doc. the left bank of the Sarju* (eastern). The country extending towards the mountains on the right bank of the Sarju is level, ow, overrun with rank grass and reeds, interspersed with trees. North-east of the town is the tomb of Selar, a reputed Musulman saint, a Saryid, or one of the descendants of Al and

139 .

of Routes, 47.

Routes, 54.

^{*} The situation is erroneously stated in the Ayeen Akhery "-" Biratch ' in 42. a large city, delightfully situated amongst a number of gardens, upon he banks of the river Sy [Sai].*

BUII-BUJ.

Fatima, the daughter of the founder of Islam. Of Selar, 4 5. 185 Tieffenthaler relates,⁴ "that in the year 1000, he, by command of Mahmad * of Ghazni, made an inroad into this region, attacked the heathens, and was slain in battle. Wherefore his memory is honoured among the most renowned of the bloodstained champions of the faith, who, hke an envoy of Muhammad, was the first that penetrated sword in hand into this part of India." In May there is a great concourse of pilgrims to bi bomb, the small town close to which is, in honour of the dece. sed, called Great Bubraech, while the principal ^{\$} 1i 42. town is called Little Buhraech. In the Aycen Akberys mention is made of this tomb, and of the pilgrimages to it. ⁶ Gazetteer, i. 136. Hamilton⁶ mentions that a Patan chief of encient lineage bears the title of khan of Bubraech. The principal town of Dahraech is 65 miles N.W. of Faizabad, 675 N.W of Calcutta by Lucknow, 65 N E of Lucknow. Lat. 27' 31', long. 81° 83′. E I.C. M. Dos.

BUHREABAD - The principal place of the purgue shof, the same name, in the battish district of Ghazepore, Lautenant-governorship of all Nor.)-West Provenses, a town on the use the west frontier towards Azimgarh, 20 mics N.W. of Glassepore cantonment. Lat. 25° 43', long 83 45'.

E.I.C. Ms. Doc.

BUHUL, in the British district of Hurrisn's heutenantgovernorship of the North-W Jt Provinces, a town in lat. 28't '. long, 75° 35'.

BUHURIABAD, in the British district of Chazeepoor, Incidenant-governorship of the North-West Provinces, a town 30 miles N.W. of Glazeepoor, 38 miles E. of Jonapoor. Lat., 25° 40', long. 82° 20'.

BUJANA,-See BIANA.

EF.IEE.-See BHUJEE.

E.I.C. Ms. Doc.

¹ E.I.C. Ms. Doc.

BUJHERA, in the British district of Shahjehanpoor, lieutonant-governorship of the North-West Provinces, a town six miles W. of the route from Shahjehanpoor to Bareilly, 24 miles N.W. of the former. Lat. 25° 3', long 79° 37'.

BUJJAUNA,¹ in the peninsuls of Kattywar, province of Guzerat, a town in the subdivison of Jhalawur or Rajcote. 1 is situate on the southern border of the Runn, or great Sat

* Ferishta, however, does not appear to montion the circumstance in h account of the reign of Mahmud

BUJ-BUK.

marsh, and is the principal place of a subdivision containing twenty-six villages,² and a population estimated at 9,320. The ² Jacob, Report chief of Bujjauna³ is b descent of the Jat tribe, but the on katteewar, 44. family has for some generations conformed to "Jam He pays to Itinerary of an annual tribute of 8,\$15 rupees* to the British government. Distance from Ahmedabad, W., 55 miles. Lat 23° 3', long. 71° 43'.

BUJRUNGURH, in the territory of Gwalier, or posses- I BLC Ms. Doc. sions of Scindia's family, a town on the route i m Goonah to Mow, 11 miles' > of the former. It was for nerly a place of "Garden, Tables greater importants than at present, having been the strong- of Routes, 180. hold of Jai Singh," rajah of Raghwagarh, the redoubted eneury "Malcolm, Cenof Doulut Rao Soundia. In A.D. 1816 Bujrung'irh was taken trai India, 1. 475. by Baptaste, 4 an officer of Doulut Rao Scindid. It is by some " Jurden, ut denominated Ja magar Bujrungurh 5 Kat. 21° 34', long. walker, Six-sheet 77° 15.

L JKERAH,1 in the territory of Onde, a village on the IBIO. Ms Doc. routs for m Lucknow to Shahjehanpoo , 30 miles? 8. of the Tmaant, Indian latter. The surroughing country has a undulating surface, Best allons, il. and is rather well wooded, with a thudy soil, only partially Heter Journ in cultivated, and of rather pleasing appearance after the rains. Indee, 419 but in the dry season dusty and dismal. Lat 27° 27', long. 80° 3'.

BUKEYWAR, in the Britkel district of Etaver, & atendet- I EI " Ma Doe. governorship of the North-West Provinces, a forth the Jaci mont iii. route tre . Calper to the contonment of Etawa, uni 14 miles? " Garlen, Tables SE. of the latter Sup ... as and water are abundant here The of Routes, 32. road in this part of the route is had, the country level and cultivated ~ Lat ~ 40', long. 79° 15'.

BUKHOREL, in the British district of Tirhoot, presidency ELC. Me. Doc. of Bengal, a town 30 miles N.W. of Durbunga, 22 miles N.E. of Mozufferpoor. Lat. 26° 25', long. 85' 3''.

BUKKUR - A town of the Punjaub, 17 he Sinde Sagur BIC. Ma. Doc. Dooab, situated on a watercourse running paralies with the Indus, 19 miles S E. of the town of Dera Ismael Khes. Population 5,00 Lat. 31° 35', long 71° 1'.

BUKKUR, in Sinde, a celebrated fortress on an island in on the Indus, in the Indus, between the towns of Rorea on the eastern, and App. to Burnes' Sukkur on the western bank.¹ The eastern channel, dividing it Burnes, Bokh in.

* According to Clane, 1 5,000 rupees. 141 Western India, 51.

Map of India : Allen, Lond 1849.

¹ Wood, in Rep. < 1 Ut supra, 51,

BUJ-BUK.

marsh, and is the principal place of a subdivision containing twenty-six villages,² and a pop. lation estimated at 9,320. The ² Jacob, Report chief of Bujjauna³ is b descent of the Jat tribe, but the on Kattewar, 44. family has for some generations conformed to " lam He pays to Itinerary of an annual tribute of 8,\$15 rupees* to the British government. Distance from Ahmedabad, W., 55 miles. Lat. 23° 3', long. 71° 43'.

BUJBUNGURH, in the territory of Gwalicr, or posses- ' B.I.C M. Doc. sions of Scindu's family, a town on the route i m Goonah to Mow, 11 miles² ~ of the former. It was for nerly a place of "Garden, Tables greater importation than at present, having been the strong- of Routes, 180. hold of Jai Singh," rajah of Raghwagarh, the redoubted enemy "Malcolm, Cenof Doulut Rao Soundia. In A.D. 1816 Bujrung irh was taken trai India, 1. 475. by Baptaste,4 an officer of Doulut Rao Scindid. It is by some " Jurden, ut denormated Ja magar Bujrungurh 5 Kat. 21° 34', long. Walker, Sursheet 77° 13.

L IKERAH, in the territory of Oude, a village on the IBIO. Ms. Doc. routs for m Lucknow to Shahjehanpoo , 30 miles? S. of the Tmoant, Indian latter. The surroughing country has a undulating surface, Revisions, it. and is rather well wooded, with a trady soil, only partially Heber Journ in cultivated, and of rather pleasing appearance after the rains. Ind., 419 but in the dry season dusty and dismal. Lat 27° 27', long. 80 8'. 4

BUKEYWAR, in the British district of Etavse, & a tenant- I El . Me. Doc. governorship of the North-West Provinces, a forth the Jacq mont iii. route in a Calper to the contonment of Etawa, and Is miles? " Garden, Tables SE. of the latter Sup ... as and water are abundant here. The of Routes, 32. road in the part of the route is had, the coun'sy level and cultivated & Lat ...º 40', iong. 79º 15'.

BULHOREL, in the British district of Tirhoot, presulency E.C. Me. Doc. of Bengal, a town 30 miles N.W. of Durbunga, 22 miles N.E. of Mozufferpoor. Lat. 26° 25', long. 85' 8"'. "

BUKKUR - A town of the Punjaub, in he Sinde Sagur BIC. Ma. Doc. Doosb, situated on a watercourse running paralies with the Indus, 19 miles S E. of the town of Dera Ismael Khua. Population 5,00 Lat. 31° 35', long 71° 1'.

BUKKUR, in Sinde, a celebrated fortress on an island ir on the Indus, in the Indus, between the towns of Rores on the eastern, and Pers. Narr. 345. Sukkur on the western bank. I The eastern channel, dividir g it Barnes, Bokhi ii.

> According to Clane, 5,000 rupees. ٢, 141

Western India, 51.

Map of India : Ailen, Lond. 1849.

1 Wood, in Rep. 78, 270

¹ Ut supra, 51.

Meeanee, and the consequent annexation of Sinde to the British dominions. Lat. 27° 39', long. 68° 56'. BUKLAHUR.-A town in the native state of Nepaul, E.I.C. Ms. Doc. distant W from Khatmandoo 47 miles. Lat. 27° 38', long. 84° 31' BUKLANA .- A village in the British district Hurriana, E.I.C. Ms Docheutenant-governor-hip of the North-West Provinces. Lat. 29° 8', long. 76° 13

BUKOLEE, or BUTULI, in the hill state of Bussahir, a 1 Mundy, Sketches in India, fort on the right bank of the. Pabur, situate on a lofty rock 1 270. prominently standing out from a mountain rising behind it. Elevation above the sea 5,607 feet.² Lat. 31° 13°, long. * EIC Trigon. 77° 51

¹ BUKRA, in the British district of Gornekpoor, heutenantgovernorship of the North-West Provinces, a town four miles N. of the route from Patna to Goruckpore, 20 miles E. of the latter. Lat 26° 37', long. 8?° 43'.

BULAHRA,1 in the Rajpoot territory of Shekhawutee, a 'E.I.C. Ms. Doc. town with a fort, and a place of some importance before the establishment of British supremacy. The fort² is of masonry, ² Boileau, four in sixty yards lor and thirty broad, with very high bastions, and a fausse-braie of masonry, with a narrow but deep ditch. Being a stronghold of freebooters, it was dismantled by the British in 1835 / Distance S.W. from Delhi 140 miles. Ld 27° 53', 'or 15'.

BULA YELN, in the Bunnoo division of the Punjab, Stern BIC. Ma Doc. situated on the route Com Peshawur to Ghuznes, 103 miles S.W. of the former . Lat. 33° 14', long 70° 11'. ***** }

BULBUDDURPOOR, in the British district of Fronce, BI.C. Ms. Doc. presidency of Bengal, a town on the south-eastern shore of the Chika Lake, 25 miles S.W. of Juggurpaut Lat. 19º 40', long. 85° 32'. ្រុះ

BULBUDDURPOOR, i. the British district of Pooree, EIC. Ms Doc. presidency of Bengal, a town 19 miles N.W. from Juggurnaut, 39 miles S. W. c. Cuttack. Jat 19° 59', long. 85° 40'.

BULCHA -A pass over a high ridge,² extending learly ELC. Me. Doc. east and west; and appearing to be the last or must northern Beng. 1848, No. of the ridges forming the mountainous tract which estends 184, pp. 96, 97northwards or north-eastwards from the main range of the the Bulena and Himalaya, and beyond which the plans, or more properly the Passes,

² Journ. As. Soc.

148

Rejwara.

rugged table-land of Tibet, stretch in the direction of Central in-Asia; the view northward from the summit of this pass being yer thus described by Weller.3-"Instead of a plain which I had be 5 Ut supra, 97. expected to see, the country [of Tibet] is formed of alternate low 2 ... hills and table-lands, with a range of higher hills well sprinkled with snow in the distance, running north-west to south-east." No vegetation was visible. Though at the period of this travel ler's visit (the beginning of June) the weather was mild, this was represented to be unusual, and the wind and cold were stated to be for the most part dreadful. Bulchs is situat within the Chinese frontier, and about eight nilles north of thparallel range of Conta Dhura, within the British frontier The road from Almorah fort, in Kumaon, by the Juwahi vall-v to Tibet, lies over the Oonta Dhura and Bulcha passes Bulchs is distant⁴ 164 miles N. of Almorah 4 Garden, Tables Lat 20'38 of Routes, 55. loar, 80° 14'. BIC Ms Doc. BULCHEEA GHAT, in the British district of Kumao lieutenani-governorship of the North-West Provinces, a ferr over the river Kaice (eastern), forming a communication between the territory of the Last-India Company and that Its locality is P of the cantonment of Champaw Nepal. 12 miles, S.E. of that of Petorahgarh 19: Lat 20° 21', lob i £6" 10'. 1 i I B I.C. Ms. Dor. BULD' O MUNDIT,1 in the British district of Muthlieutonant-governorship of the North-West Provinces, a tor on the route from the cantonment of Mutt is to Mynpool and 12 miles S.E. of the former.² It has a bazaer, and s ² Garden, Tabies of Routes, 267. plies and water are abundant. The road in this part of #1 route is rather good, the country open and partially cui Lat. 27° 25', long. 77° 54'. ٩ (vated. BULKOONREA, in the British district of Goruckpel E.I.C. Ms. Doc. lieutenant-governorship of the North-West Provinces, a tea 43 nules N.E. of Goruckpoor, St miles I.W. of Bettish. J. 26° 57', long. 84° 1', E.I.C. Ms. Doc. BULLARY, in the British district of South Canars, pridency of Madras, a town on the route from Mangaloren Mercara, 40 miles S E. of the former. Lat. 12° 40', long. 75°! E.I.C.'Ms. Doc. BULLEA, in the British destrict of Purneah, presidence Bengal, a town a mile from the left bank of the Gonkor ra 23 miles S.E. of Purneah. Lat. 25° 34', long. 87° 52'.

BULLEEA, in the Puttsh district of Bareilly, heutenant- governorship of the North-West Provinces, a town on the route from Budaon to Barelly, 12 miles S. of the latter. Lat. . 28° 13', long. 79° 26'	E.I.C. Ms. Doc.
BULLIAH, ¹ in the British district of Ghazeepore, heute- nant-governorship of the North-Western Provinces, a town, the principal place of the pergunnah of the same name, situate on the left bank of the Ganges, on the route from Chazeepore	
cantonment to Chuprah, 42 miles ² E. of the former 40 W. of ithe latter. It is situate on the river Kutchur, a branch of the Tons, traversed by ferry during the rains, and at other seasons by a bridge of bosts Supplies and water are abundant here, and the road in this part of the route is good. Distant	
N.W. of Calcutta by water 5.52 miles, ⁸ or by the Sunderbund passage 730. Lat. 25° 41', long. 84° 12'.	-arden, ut supra, 161.
BULLIAH, in the British district of Ramgurh, presidency of Bengal, a town four p des E. of the route from Hazareebagh to Midnapoor, 15 miles & of the former. Lat. 23° 49', long. 55° 20'.	
BULLINGEE, in the British district of Sirgooja, presidency of Bengal, a village site to minong the mountains of Gondwara, close to the northern frontier, towards the British distribution Mirzapoor. Distant S. of the city of Mirzapore 9° miles, N.W. of Calcutta by Hazareebagh 355. Lat: 23° 53', 10 - j. \$2° 52'.	
BULLOAH.—A British district in the presidency of Beu (gal, comprising, '- addition to its area on the mainland, several very considerable islands, lying at the mouth of the Megna river. It is situate between lat. 22° 21'—23° 23', long 90° 35'—91° 41'; is eighty miles in length from north-	
west to south-east, and sixty in breadth The area of the dis- trict is included in that of Tipperah. Population 600,000.1 BULLOAH, in the Brush district of the same name, presi- dency of Bengal, a town on the left bank of the Hattia river,	Return, April, 1651. B L.C. Ms. Doc.
160 miles E. of Calcutta. Lat. 22° 53', long. 90° 56'. BULLOOA, in the British district of Benares, lieutenant-	I E.I C. Ma Doc.
 governorship of the North-West Provinces, a village on the left bank of the Ganges, 653 mile.² N.W. of Calcutta by water, or 830 if the Sunderbund channel be taken. Lat. 25° 26', , ong. 83° 10'. 	² Garden, Tubles

E I C. Ms. Duc.	BULLOORGEE A town in the native state of Hyderabad,
	or dominions of the Nizam, distant W. from Hyderabad 143
•	miles. Lat. 17° 19', long. 70° 22'.
ÉIC Ms. Doc.	BULODAA town of Phooljer, me of the native states on
r	the south-west frontier of Bengal, distant W. from Sumbulpoor
	71 miles. Lat. 21° 11', long. 82° 56'.
E I C. Ms. Doc	BULOGEREE, in the British dutrict of Goalpara, presi-
	dency of, Dengal, a town 26 miles S.W. of Goalpars, 77 miles
	E. of Rungpore. Lat. 25° 47', long. 90° 29'.
E I C. Ms. Doc.	BULPHAEE A town of north-eastern India, in the native
	state of Bhotan, distant N. from Gawhatty 75 miles. Lat.
	27° 10', long. 91° 26'.
E.I C Ms. Doc.	BULRAMPOOR A town in the native state of Nepal,
	distant W. from Khatmandoo 200 miles. Lat. 28° 10', long
	82° 9′.
I E.I C. Ms Doc.	BULRAMPOOR, ^{1 *} in the kingdom of Oude, near the
2 1	northern frontier towards Neps! . It is situate on the river
² Treffenthaler,	Raptee, in a pleasant plain, and is of consulerable ² size, with
Beschreibung von Hindustan, 1 186.	mud-built houses covered with thatch. Ou the north of the
1111 duscan, 1 100.	town is a forty the residence of the governor. There is a noble,
	view of Dhawalagiri, or the White Mountain of the Himalayas,
	probably the most elevated summit of the surface of the globe.
	is situate on one of the most-frequented routes from Lucknow
	to Nepal, and in spring and summer great numbers of traders
	descend from the mountains, bringing the products of Tibet to.
	exchange for the wares of Hundustan. Distant 89 miles N.E.
	from Lucknow. Lat. 27° 21', long. 82° 15'.
E I C. Ms, Doc.	BULRAMPORE, in the British district of Midnapore,
	presidency of Bengal, a town on the right bank of the Coossy
	river, 30 miles N.W. of Midnapoor. Lat. 22° 40', long
4	87° 2′.
E.I.C. Ms. Doc.	BULRUMMER A town in the native state of Bombra
,	on the south-west frontier of Bengal, distant E. from Sumbul
	poor 19 miles., Lat. 21° 30', long. 84° 19'.
¹ E.I.O. Ms. Doc.	BULSAR, ¹ in the British district of Surat, and within th
	territory subject to the presidency of Bombay, a town on th
	estuary of the small river of the same name. The estuary i
Wilson, Sanserit	* Town of Balarama. Balarama is regarded in Hindu mythology'
Dict. 600,	the brother of Krishna, and eighth avatar, or incarnation of Vishnu.
	148

obstructed by a bar' covered by a depth of two or three feet "Horsburgh, Eastat low water. As the water rises eighteen feet at spring India Directory, 1, 471. tides, it then can receive assels of considerable burthen; at low water, the depth in the river is from seven to nine feet. Outside the bar, and about half a mile from it, there is a rocky bank with six feet on it at low water, inside which, and between the two, there are twelve or thirteen of water, with soft ground. Though the town is ill situated on rugged, rocky ground, and " Transacts of close to insalvbrious swamps, it is a thriving piece, laving Soc of Bonton, manufactures of cloths and considerable commercy in salt, 144-Gibson, grain, and sugar. The population is 7,000, many of whom are weavers and sailors, some cultivators. Distance from Bombay, N. 113 miles; Surat, S., 40. Lat. 20° 36', long. 72° 55'.

BULSUN.1-A small hill state between the Sutley and the 'EIC M. Doc Conse, und r the supersistendence of the political agent for the Guide, 1841, Dis-Sutley states. It is bounded on the north by Komhay, in, # 204 Kothkaee, and the post; 'andabip' of Goond, on the east by Relations, 11a, ?condur; on the south and south-west by Sirmour; and on 114. he west by Keonthul It extends from lat. 30° 57' to 31° 7', ong 77° 26' to 77° 39', is about twelve miles in length from outh-east to north-west, and eight in breadth at the opposite ngles. The area is surty-four square miles. The population s estimated at about 5,000, and the anyieral revenue at about 1001.; out of vhich a tribute of 1081 is paid to the British" overnment. The rana has about 500 armed retainers. Part of Burrowlee, originally a portion of this small state, was retained ly the East-India Company. after its conquest from the Foorkhas, for the use of the military cantonment at Subathoo; but the greater portion of Burrowlee was conferred? on the Poi. Relations. ajah of Hindoor and his hours, in perpetuity, under a sunnud ut supra, 142. lated 20th November, 1815, in lieu of the fort of Malown, etained as a post for British troops.

BULTHAR, in the British district, of Sarun, presidency BIC. Ms. Doc. of Bengal, a town 19 miles N. of Bet-ah, 81 miles N.E. of Foruckpoor. Lat 27°, long. 84° 4".

BULTI, or BULTISTAN.1-A small state, north of the 'Ritter, Rrdalley of Cashmere, forming part, of the dominions of Gholab ii, 640. lingh, and bearing also the name of Little Tibet, by which . refix it is distinguished from Middle Tibet or Ladakh, and Great Tibet or Southern Tartary, Bulti is also sometimes

Sketch of Guzerat

De Cruz. Pol

⁸ Elph. Acc. of Caubul, 66. Jour. As. 806. 1835, p. 593-Wade, Notes relative to Iskardoh. Burnes, Bokh. 11. 910. ³ Moorer. Panj. Bokh. 1. 958.

4 Vigne, Kashmir, il. 249.

⁸ Wade, 593. Vigne, ii. 266.

⁶ Vigne, 11. 207.

7 Wade, 599.

called Iskardoh, from the name of its capital. It is bounded on the north by Chinese Tartary, from which it is separated by the Mustag or Mooz-Taugh² (icy mountains), and the Karakorum Mountains prolongations, of the Hindoo Koosh to the eastward. On the east it has Ladakh or Middle Tibet;⁸ on the south Deotsuh and other elevated and desert tracts, which separate it from Cashmere; on the west, Ghilght, Yessen, and Astor, small independent states. Its limits have varied with circumstances, and at no time have they been well defined, but as the result of the safest estimate of them. Bulti may be stated to lie between 1st 34° 30'-36°, long. 75'-77°. Its greatest length, which is about 170 miles, is from which east to north-west, its breadth not more than fifty oreixty. Its superficial extent is about 8,0004 square miles. It consists principally of a valley, having an average elevation of from 6,000 to 7, PO feet above the zea, and through the lowest part of which the Indus flows in a north-sectorly direction. It is inclosed by enormous mountains, rugged, barn, and nearly inaccessible, which rise above it to the height of 6,000 or 8,000 feet, except where the Indus rushes with vast rejudity from the south-east, and makes its way to the north-west, pre viously to its turning towards the lower coupt , north c Attock, From the Valley of the Indus numerous gorges an ravines furrow the inclosing mountains, serving as the channel of streams folding the main river, and form passes, by which access is gained to the neighbourng countries. Geologically the formation of the mountains is generally of gneiss, that the low ground along the banks of the Indus of chingle a sand, mixed with a little alluviat "mould, requiring freque in lyation from the streams to render it productive, as rescarcely ever falls there;5 and in consequence, the atmosphere is very clear and the. But though rain is almost unknown snow falls, and like to the depth of from one to two feet. The cold in the elevated parts is intense in winter; on the hig and unrheltered table-land of Deotsub, it at that season totally precludes the existence of animal life. The heat in the lower parts in summer is considerable, the thermomet ranging from 70° to 90° in the shade at noon. The ancesto of Ahmed Shah, the late rajah, are said to have ruled he uninterruptedly for fourteen generations;⁷ but, ten or twe 144

years ago,8 Iskardoh and the other strongholds of Bulti were . * vigne, il 374. eseized by the present ruler of Cashmere.

BUL-TUL, or KANTAL, 1 in Kashmir, a pass over the range 1 Vigne, Kashmir, of mountains inclosing that valley on the north-east. It forms Quarterly Oriental the water-summit between Kashmir and Little Thibet, as from Mag 1825, p 104 its northern declivity the Duras river flows nerthward to the vels beyond the Indus, and from its southern flows southward a feeder of the mall river Sinde, a tributary of the Jailum. Its elevation above the level of the sea is 10,500 feet. It is also called the Shur-p-La, generally pronounced Zoj-i-La; 2 and in old maps 2 Moorer Punj. this summit bears the name Kantal, signifying " hits bill." Lat 34° 14', long. 75° 33'.

BULUBGURH, or BALLAMGARH, 1 * is the principal . I.I.C. Ms. Doc. place of a ja thire of the same name, called also I urreedabad, War in India, 175. which is politically under the heutenant-governorship of the North-West Provinces. This town is situate on the route rom Delhi to Muttre. at ?9 miles? S. of the former city. "Garden, Tables The surrounding country is well cultivated, and has a pleasing ppearance; the road sides being planted with trees. The Jacquesnont, own, though not al built, is small and crowded; "with in 487. harrow streets,4 tall houses, many temples, and a sufficient 'Heber, Journ. sumber of Brahminy balls to show the pure Hindge descent of the ruler." The place of the rajah is recall, but very feat, and is arranged around a small court, while a marble fountainin the middle, and an open arched hall. The whole place is surrounded by a high brick wall, with mud bastions and a deep ditch. The rajah is of the Jaut tribe. Alis jaghte extends twenty-six miles along the right bank of the Jumna, between lat. 28° 13'-28° 33', long. 77° 17'-77° 36'. It is bounded on the north-west by Delhi; on the north-east and east by Foo-Jundshuhur; on the south and south-west by Goorgaon. The

, area is 190 square miles. Estimating the population at the SELC Ma. Roc. average of the adjacent district Goorgaon (300 to the square Statisticsof Native mile), its amount will be 57,000. At the period of the British entrance into Delhi, this jaghire appears to have been held "D'Cruz, Pol. by two nersons in wintue of the offices of foundar of the Relations of NW. by two persons, in virtue of the offices of foundar of the provinces, 76-79. environs of the imperial city, and killadar of the fort of Bulubgurh. One of them was expelled in 1804, by Sir David Ochterlony; the other, named Bahadour Singh, was established in

11. 395 Hımalaya.

Bokh. i1, 95,

of Routes, 147.

in India, i 578.

* Spearfort; from Ballan, "spear," and Gurh, "fort."

possession of the jaghire and fort, as well as the office of foujdar of the environs of Delhi. Some obscurity seems to attach to another grant, subsequently made to the same party, to, cover the expense of a police establishment on the road? between Delbi and Pulwul; but in 1827 this grant was resumed, the magistrate of Delhi undertaking the duties for the discharge of which it was bestowed; and the rajah of Bulabgurh now holds his jaghire on the sole condition of maintaining the road-police within the limits of his juris. diction, namely, from Boorea-ka-pool to Mooza Phuthalla, between Sikree and Pulwul, on the high Muttra road. It appears to have been intended⁷ to assign this district to the chief in perpetuity; but no sunnud was ever prepared. Not withstanding this omission, the jaghire has been allowed to descend on the usual principles of inheritance, the son suc ceeding the father, except in one instance, where the chief dying in unfancy, the possession passed to his uncle. On th death of this chief, in 1829, his infant son succeeded, an during his long minority the district, through contention an mismanagement, fell into confusion. Ultraately the inter forence of the British government was sought, and after modified system had been tried and had failed, the minime w taken under British management. The young cliedaw, ha ever, having attained majority, remonstrated against th arrangement, and the territory was given up to him. 'T méasure of independence rightfully belonging to the chief not by any means clearly defined, but the British governme has never interfered in civil or criminal affairs, except in t instance above mentioned. The revenue of the state is e stat of Native mated at 1,60,0008 ruppes, and the annual disbursement 1 30,000 rupces. The chief maintains a small force, cons ing of 100 cavalry and 850 infantry.

States.

7 E.I.C. Mr. Doc.

E I.C Ms. Doc. Garden, Tables of Routes, 88.

B.I C. Trig. Surv. Preser, Tour in Himalays, 156.

The town of Bulubgurh is in lat. 28° 20, long. 77° 23'.

BUMROWLEE, in the British district of Bareilly town on the route from Unreilly to Sectapore, and 36 m S.E. of the former. It has a bazaar and market. The in this part of the route is good; the country open, and tially cultivated. Lat. 28° 12', long. 80°.

BUMTA, a village in the Cis-Sutlej state of Poondu tributary of Keontnul, under British protection, is situat 159

the route from Chepal to Deohra, and about six miles N. of the former. Here was formerly a fort, with a strong rampart and towers, on a situation commanding the vale below, but itself commanded by a hill above it At the time of Fraser's visit it was in ruins, having been burned some time before; but the rajah was busy in building a residence for himself, and a Hundoo temple embellished with sculptures. Lat. 21° 1'. long. 77° 40'.

BUMUNGA, in the British district of Kumaon, lieutenant- R.I.C. Me. Doe governorship of the North-Western Provinces, a village two miles W. of the right bank of the Kalee (eastern), 13 SE of Champawut cantonment Lat. 29° 14', long. 80° 18'.

BUNATE, or BHINAY, in the British district of Ajmere, IEIC. Ms. Doc. lieutenant-governorship of the North-West Provinces, a fortress, with a village at its base, on the route from Nusseerabad p Boondee, 20 miles 8 of former, 70 N.W. of latter. Jts fte is picturesque² on the summit of an isolated steep, craggy ² Tod, Annals of aill, covered with cactus. Here resides a chief or pet sy raith Basastnan, 1 785. of the Rahtore tribe of Rajpoots, who, according to a high Voyages, vi. 405. uthority,3 owes allegiance to the rajal of Joudpore, as well as " Tod, at supra. to the British. The place is styled by, Heber⁴ a good-sized 4 Narrat of town, containing two very elegant little temples. The pergunnah of which it is the principal place contains ninety-three fillages and a population of 27,310 per ons.5 Lat 26° 3', 1 long. 74~ ..0'.

. BUNAL, in the native state of Gurilal, a valley extend. EIC Ma Doc. ing between seven and eight miles, in a direction nearly from surve. N.W. to S.E., between lat. 30° 49'-31°, and long. 78° 9'- AF Res XVI 196 78° 14'. The north-western end is closed by a rocky moun- of Jumna. tain, on the derlivity of which rises the Bunal stream, that waters the valley and fails into the Jumna. Several villages are scattered over the sides of the inclosing mounthing, and wood, water, and grain are abundant,

BUNASS (Eastern),-A river of Rewah, in Bundlecund, 82° 2', and, flowing in a north-waterly directive through Rewah for seventy miles, falls into the Sone, in lat. 24° 14', long. 81° 33', near the town of Rampoor.

BUNASS (Western),1* a river of Western India, rises² in ³ Tod, Travels in

* Banas of Briggs's Index

I EIC Ms Doc. Western India, 25.

151

Journ. il. 37, 38.

⁵ Irvine, Top of Ajmeer, 40, 41

EIC Trigon. -Hodgy m, Surv.

the Aravulli Mountains, on the common confines of the terr tories of Oodeypoor and Godwar, in Joudpore, about fort miles north-west of the city of Ooleypoor, and in lat. 24° 58 long. 73° 20'. It takes a south-west direction, and after course of about 180 miles, is lost in the Runn of Cutch, in le 23° 40', long. 71° 15', terminating in several intricate⁸ at small channels, " The British cantonment of Deesa is situs on its left bank.

⁸ Journ. Boy. As. Soc. No 1, p. 41-Macmurde, on the River Indus.

E.I.C. Me. Doc.

¹ Jacquemont, Voyage, iv. 118.

E I.C. Ms Doc.

E.I C. Ms. Doc.

E.I C. Ms. Doc.

⁴ Garden, Tables of Routes, 182, 261.

³ Jenkins, Report on Nagpore, 7. E.I.C. Ms. Docs

1 E.I.C. Ms. Doc.

BUNRASSA.-A town in the native state of Oude, dist S from Lacknow 115 miles. Lat. 28° 30', long. 81° 7'. BUNCHANEGAON, in the native state of Gurwhal village in the left bank of the Budeear, a feeder of the Jun It is situate in a firtile expanse, rising with gentle acclivity "ic side of a mountain. Elevation above the sea 6,034 fe Ent :)" 12, long. 78° 19'.

BUNCHAREE, in the British district of Goorgaon, I tenant-givernorship of the North-West Provinces, a village the oute from Hansee to Musira, and 34 miles N.W. of latter." Lat 27° 56', long. 77° 25'.

BUNCHUOLA, FOLT, in the British district of Kum lie denant-governorship of the North-West Provinces, a * on the left bank of the Gaomutee river, 17 miles N. of Alt 2 5 Lat. 29° 50', long. 79° 50'.

BUNDA.-A town in the native state of Hydersband driver us of the Nikim, distant S.E. from Kuladgeo 75 1:4 Lat 75° 20', long. 76° 12'.

BUNDARA, in the native state of Nagpore, or terrif a the rajah of Berar, a town on the route from Midnapore" city of Nagpore, 612 miles² W. of former, 34 E. of lath a has a barug; and being situate on the right bank of the Waingunga, water is abundant. Elevation above the . t feet.8 Lat. 21° 11', long. 79° 41'.

BUNDARREE .-- A town in the native state of Pu a medy, one of the Cuttack mehals, distant N W. from Bit poor, in Ganjam, 61 miles. Lat. 19° 39', long. 83° 59'.

BUNDELCUND,1* or the Bundels country, is an exte tract, bounded on the west and north-west by Gwall. the north-east by the Jumna, dividing it from the Bril

* Bundelkhand of Tassin , from the word signifying "Bund h and Khand, "region." *

1 B.I.C. Ms. Doc.

tricts Etawah, Cawnpore, Futtehpoor, and Allahabad, in the Doab : on the east by Bhagelkhand, or territory of Rewa ; and on the south by the Barrish territory of Saugor and Nerbudda. It lies between lat. 23 52'-26° 26', long. 77° 53'-81° 39'; is 200 miles in length from south-east to north-west, 155 in breadth in the direction of the opposite angles; and has, according to a highly-respectable authority an area of 23,817 square miles.² More rec. n: statements, however, represent the ²Trans of Roy. area as only 18,099 square miles.⁸ The north-east part is Franklin, Mem. generally a plain, in rany places much cut up by ravines, "statis of Native cause 1 by torrenus" during the periodical rains. This plain States and British extends mong the right bank of the Jumna, which is generally steeman. bold and high, though not usually rocky. The breach h of the Rambles and Recollections, level tract is very variable, being in the northern part al out 1 sis thirty miles, and becoming contracted by a curved boundary Jocquemont, Voyages, iii 442. towards the south, until the hills at the south-eastern extremity Dividson, Travels, i 190. , close down nearly to the right bank of the Jumna. The plain " Journ As. Soc. is diversified by nills of remarkable character. They rise⁶ Bengal, 1842, abruptly from a common level, suggesting the idea of rocky Geology of islands rearing then selves out of the sea. Their , ef ral for Jacquemont, at is pyramidal, and their general composition, gran (hills there are several series and notwiths, anding their appare 394. cent regularity, a connection may be traced All the series appear to diverge from the apex of the plum expanding "like the sticks of a fan." The plain comprehend: a consider has portion of the whole tract. The motific vus are class by Franklin⁷ mto three ranges. The outermost, or that most to " Ut supra, 275. the north-east, and which is also the least elevated, he styles also As Res. while the Bindyachal or Binds hal Mountains. This range he con- Bundelkund. aders to have is no place an elevation exceeding 2,000 feet bove the sea. It commences near Seundah, on the river undh, and in lat. 26° 14', long. 78 50'; proceeds⁸ south-west * Franklin, ut o Narwar, lat. 25° 39', long 77° 52'; thence south-east to lat 4º 12', and thence north-east to Ajegarh, lat. 24° 53', long. 0° 20', and Kalleenjur, in the same vicinity ; and farther east Barghar, lat. 25° 10', long. 81° 36'. This is on the eastern diontier of Bundelcund, and here the Bindyachal range hasses beyond its boundary. The plateau by which it is surcounted appears to average ten or twelve miles in width. "the base or lower parts of the range art of formations con-

p 894-Adam. Bundlecund Of the + supra, li 442.

supra, 275.

J Jacquemont,
 iii. 418, 420, 431, 435.
 Adam, ut supra,
 894, 395.
 As. Res. xvii. 33
 — Franklin, ut supra.
 Sleeman, i. 173,
 191, 925, 267.
 As Res. xvii. 45
 — Appendux to
 Franklun, on Geol.
 of Bundékkund.

2 Id. 1d,

³ As. Res. xviii. 102, 118—Franklin, on Diamond Mines of Panna. Journ. As. Soc. Beng 1642, p 398 —Adam, ut supra.

⁴ As. Res. xvii. 45—Append to Frankin, Geol cf Bundelcund. ⁶ Frankin, Map annexed to Geol of Bundelkhund —As Res. xviii. Journ. As Soc Beng. 1842, pp. 408, 409—Adam, ut supra.

⁶ Malcolm, Index to Map of Maiwa, 408.

sidered by geologists to be primary : such as granite9 and svenite, overlaid commonly by sandstone, but in many places by trap and some other formations regarded up of volcanic origin. Its average elevation above the sea, between the Tara Pass and the Kutra Pass, is about 520 feet.¹ The second range, styled the Punna Range, rises to the south of the plateau. of that just described. The summit is a platform slightly undulated, with a breadth of about ten miles, and having an average elevation above the sea, between the Kuttra Pass and Lohargaon, of 1.050 feet, and between Lohargaon and the foot of the hills near Patteriya, of about 1,200 feet,² gradually accerding. Where deep ravines allow examination of the formations,³ an enormously thick bed of candstone is found overlying primary rock, and which is itself in some places overhid by rocks of volcanic origin. South-west of this last mance, and separated from it by the valley or elongated basin of Lohsegaon, is the third, or Bandair range, the platform on which is more extensive than that on either of the others, as it has an average breadth of from fifteen to twenty nules, wit i an elevation averaging about 1.700 for t4 above the 100, and 1.8 are of its undulations amounting to 200 The Bandair Fast, 's generally of sandsterne," interious of with fer ruginous gravel. The extensive basin of Laborrar, wter vening between these ranges, is of lias investone." As slready intimated, the out or limit of the hilly tract, where if bounds the plain, is marked by the occurrence of abrupt isolated hills, generall, of granitic base, surmounted by sand stone and krap, and from their steep and nearly inaccessible scarps, forming, as in the instances of Kalleenjur or Callinger Aleguch, and some others, sites of strongholds which hav often subled the mountaineers of Bundelcund maccessfully t ses at defiance the great states of India. From the hills nume rues streams flow towards the Jumna. The Sinch, having it source⁶ near Sironj, in Malwa, and for some distance flowin northerly, touches on Bundelcand at its south-west corner, 1 lat. 25° 16', long. 77° 53', and turning north-east for about 15 miles to its junction with the Junna, in lat. 26° 26', lon 79° 16', forms generally the boundary between this tract at the territory of Gwalior; though the sinuous and intrica outline in various places deviates from the river's course. 1 154

some measure parallel to this, but on an average fifteen or twenty miles to the east, flows its tributary, the small river Pohooj, which joins the greater stream on the right side, five miles above its mouth, after a course of 120 miles. Nearly parallel to these, but about thirty or forty miles more eastward, is the course of the Betwa, a large river flowing from the Gwalior territory, and falling into the Jumna after a course through the province of 190 miles. The Dhasas, the principal tributary of the last-mentioned river, falling into it on the right side, flows from south to north, having a similar course, of 150 miles. Below this confluence sixty miles, and on the same side, is that of another feeder of the Betwa, the small river Berma, flowing like the rest northwards. Stall fs ther sastward is the Cane, a great river rising on the southern rontier, flowing from south to north, and failing into the Jumna after a course of about 230 miles. ' Two of its principal ributaries, the Oormul and Chandrawal, fall into it on the left ide. Still farther to the eastward are the Baghin and Paisuni, lowing from south-west to north-east, and 🛣 Large g themelves into the Jumna. The Tons rises in the south-cost part of this tract, and, flowing in a north-easterly dube ion for sixty niles, passes into the territory of Rewa. . The Jumna, first bouching on this tract at its northern extremity, in lat. 26° 26'. long. 79° '6', forms its north-eastern boundary to lat. 25° 18', long. 81° 38', a distance of 250 railes, through the whole of which it is at all seasons navigable.7 No other river of this 7 Report of tract is navigable, except the Cane, and that but as far up's Special Com. of from the Jamna as Banda, sixty miles, and only during the Cautley, Report rainy season. Many of those rivers descend from the elevated table-lands in cascades of great height, but usually of no great Bacon, First Imgolume of water. Such is the fall of the Tons from the second, 421. or Panna range, to the lowest, or that of Bindachal, by a cascated is 807 of 200 feet ;⁹ that of Bilohi, 398 feet ;¹ and that of Bouti, 400.2.⁴ Transacts. Roy. As. Soc. 1, 274-

Notwithstanding the numerous streams which traverse the Franklin, ut country, the great depth of the channels in the plains and the supra so as Res will. thirsty nature of the soil among the hills render irrigation 27-Franklin, on highly important; and to supply means for it, a great number of curd. juls or small lakes have been constructed, with extraordinary 14. 20. cost, labour, and perseverance, by embanying the lower extremities of valleys, and thus accumulating the water of the

Ganges Canal, 9. on Ganges Canal, sect. 12. 18. pressions, 11, 391~ Davidson, Travels, As, Soc. i. 274-Geol. of Bundel³ Transacts. Roy. As. Soc. — Franklin, ut supra, 1, 274.

4 Journ. As Soc. Beng. 1842, pp. 399-401. Jacquemont, Voyages, 111. 809, 409. Transacts. Rov. As Soc. 1 277-Franklin, Mom. on Bundelcund. Pogson, Hist, of Boondelas, 169 ⁵ As Res. xviii. 103, 118-On Diamond Mines of Panna Davieson, Travels, i 188. 7 Journ. As. Soc. Beng 1842, p 895 -Adam, Geol. of Bundelcund 8 Id. 492 ⁹ Prinsep, Trans. In India, il. 108. Fitzclarence, Journ. 56. 1 Buchanan, Surv. of Eastern India, i 324. * Transacts. Roy. As. Soc. 1. 276-Franklia, ut SUDTS. Jacquemont, Voyages, iii. 410. 426, 436 ³ Ironside, in Miscell Tracts, p 96, in As. Ann. Reg v 1803. 4 Pogson, Hist of Boondelas, 129. 1 273. ⁸ Mundy, Sketches, il. 125, 198 . Sleeman, Rambles and Recollections, 1, 817, ⁶ Mundy, li 140. ³ Davidson, 1 241. ⁹ Spry, 11 267. ⁹ Id. 1. 266, 272. I Jacquemont, iii. 485.

streams flowing through them.⁸ That of Burwa-Sagur is two and a half miles long and two broad; and many others are of equal or greater dimensions.

The mineral resources of this tract appear to be considerable, though very imperfectly developed. Punna contains diamonds,⁴* and contiguous are inexhaustible deposits of ironore; while farther to the north-east, towards Kalleenjer, Franklin⁵ considered that he had found indications of coal.

The climate is saltry in the plains. Calpee, notwithstanding its stra-tropical latitude, has been represented as one of the hottest" places in India; and the heat at Banda is also stated to be very great.⁷ That by the natives the climate is not found in-alubrious, is indicated by their healthy appearance :8 but Euro peaus are frequently affected severely, and even fatally, by agui and other complaints resulting from malaria. Portions of the western part, between the Betwa and Sudh, are represented to be "notoriously unhealthy;"⁹ and there, in 1817, th British army under the marquis of Hastings experienced th ravages of cher m to a most frightful extent. There seem howevey great aversity in regard to the salubrity of particula spots, not e plainable by any known laws. The British car tonments of Keita have been abandoned on account of the fatal air; but the elevated fortresses of Ajegurh and Callinge have been found uncomentary if healthy, I though such situation are usually these bout India the seats of deadly mataria.

Jacquemont, Voyages, iii. 410, 26. 439 ³ Ironside, ia Miscell Tracts, Reg v 1803. ⁴ Pogeon, Hust of here, but the most useful growths are the bamboo and acau Boondela, 129. Boondela, 129. autison, Travets, catchu, yielding an ample supply of the valuable petringe ¹ 273. ⁸ Now in commerce as terra Japonica.

> The extravivo preserves of the native chiefs harbour graquantities of game⁵ and wild animals, comprising the lai antelope or nylgau (Antilope picta), the smaller antelope, i spotted deer, the hare, the elk,⁶ the wild hog,⁷ the tigileopard, hyæna, wolf, fox, jackal, and the polecat. Apes, mikeys,⁹ and armadilloes are innumerable. Peafowl¹ about

* Spry states! that the quoises also are obtained from the rocks at Punna; but his inquiries appear to have been cursory and superficial.

¹ Modern India, 1, 387.

cerywhere in a half-domesticated state, being never molested. he bustard² attains a very great size., There are partridges, ³ Mundy, 11. 120. tails, rock-pigeons, green pigeons, snipe, teal, and various ands of prey.

The soul of the plains is generally black,⁸ and is believed to ³ Spry, 11. 207. s composed of the disintegrated volcanic formations4 observ- 4 Journ. As. Soc. ble in the neighbouring high land, mingled with decayed vege- Beng 1842, p 401 Under proper cultivation it is very productive, Transacts Roy. ible matter specially of cotton, which is raised in great quantities, and Franklin, ut supra. ent from Calpee and Chila Tara Ghat by the Jumna to the ower provinces. Recent experiments, conducted by the goernment with the view of encouraging the growth of American otton in this province, have not proved successful.⁵ The * Evidence before ther principal crops are sugar-cane, indigo, asl, ack (Morin-1a 1848-Growth of ultiflora and tinctoria); cultivated for its red dye, joi ar Cotton in India, Holcus sorghum), bajra (Holcus spicatus), various sorts of sillet and pulse The mahua (Bassia latifolia) is extensively rown for its pulpy petals, which when ripe recemble raisins⁶ ⁶ Davidson, 1, 211. a appearance and flavour, and are an important settele of diet. rielding also by distillation a spirit much consumer by the latives. Agriculture appears to be in about the same state as n most parts of India; and land susceptible of cultivation yet lies waste / Manufactures are few and insignificant. A coarse colton doth, dyed red with the extract of the ach plant, is made in many places, as is also a coarse sort of sacking, much used as wrappers for merchandise. Calpee is not A for sugarcandy and for paper; and at Jhansi carpets are manufactured to some extent.

The principal towns of Bundelcund-Calpee, Banda, Jhansi, Duttea, Oorcha, Jaloon, Chstarpoor, Mahoba, Tehari-are 'noticed under their respective names in the alphabetical arrangement

The principal routes are-1 East to west, from Aliahabad ' to Nusserabad, through Banda. 2. North-east to south-west, from Futtehpore, through Banda, to Saugor. 3. North to south, from Cawnpoor, through Hummerpore and Banda, to Jubbulpore 4. North-east to south-west, from Cawnpoor, through Calpee and Jhansi, to Goona. 5. South-east to northwest, from Banda to Gwalior. 6. North-west to south-east, from Agra to Saugor.

As. Soc. 1 278-

the Aravulli Mountains, on the common confines of the terr tories of Oodeypoor and Godwar, in Joudpore, about fort miles north-west of the city of Ooleypoor, and in lat. 21° 584 long. 73° 20'. It takes a south-west direction, and after course of about 180 miles, is lost in the Runn of Cutch, in la 23° 40', lorg. 71° 15', terminating in several intricate³ at small channels. The British cantonment of Deesa is situs on its left bank.

BUNBASSA.—A town in the native state of Oude, distant S. from Lucknow 115 miles. Lat. 28° 30', long. 81° 7'. BUNCHANEGAON, in the native state of Gurwhal, village a the left bank of the Budeear, a feeder of the Jumi It is situate to a fortile expanse, rising with gentle acclivity the bille of a mountain. Elevation above the sea 6,034 fee

² Journ. Roy. As. Soc. No. 1, p. 41-Macmurde, on the River Indus.

E.I.C. Ms Doc.

¹ Jacquemont, Voyage, iv. 118.

B I.C. Ms. Doc.

E.I C. Ms. Doc.

lattel.' Lat 27° 56', long. 74° 25'. BUNCHUOLA, FOLT, in the British district of Kums lindenant-governorship of the North-West Provinces, a tt on the left bank of the Gaomutee river, 17 miles N. of Almi-Lat. 29° 50', long. 79° 50'.

BUNCHAREE, in the British district of Goorgaon, hill

tenani-g wernorship of the North-West Provinces, a village the soute from Hansee to Musira, and 34 miles N.W. of

Lat. V 3º 12, long. 78º 19'.

BUNDA. A town in the native state of Hyderabad nd or new mes of the Nizim, distant S.E. from Kuladges 75 mm. Lat 715° 20', long. 76° 12'.

BUNDARA,¹ in the native state of Nagpore, or territor is the rajah of Berar, a town on the route from Midnapore to it pity of Nagpore, 612 miles² W. of former, 24 E of latter 13 has a barsht; and being situate on the right bank of the 5 ri Waingunga, water is abundant. Elevation abov. the set 2 feet.³ Lat. 21° 11', long. 79° 41'.

BUNDARREE.—A town in the native state of Purls and medy, one of the Cuttack mehals, distant N.W. from Ber 14 poor, in Ganjam, 61 miles. Lat. 19° 39', long. 83° 59'.

BUNDELCUND,^{1*} or the Bundela country, is an extend tract, bounded on the west and north-west by Gwalion, the north-east by the Jumna, dividing it from the British

* Bundelkhand of Tassin ; from the word signifying "Bundels and Khand, "region." *

E I C. Ms. Doc.

BI.C. Ms. Doc.

² Garden, Tables of Routes, 132, 261.

³ Jenkins, Report on Nagpore, 7. E.I.C. Ms. Docs

1 E L.C. Ms. Doc.

: tricts Etawah, Cawnpore, Futtehpoor, and Allahabad, in the (Doab ; on the east by Bhagelkhand, or territory of Rews ; and t on the south by the Bounsh territory of Saugor and Nerbudda. 1 It lies between lat. 23 52'-26° 26', long. 77° 53'-81° 39'; is 200 miles in length from south-east to north-west, 155 in preadth in the direction of the opposite angles; and has, s according to a highly-respectable authority. an area of 23,817 gquare miles.² More rec n: statements, however, represent the ²Trans. of Roy. area as only 18,099 square miles.⁸ The north-east part is Frankin, Mem. generally a plain, in many places much cut up by ravines, on Bundeikhand. caus. I by torresus duy ng the periodical rains. This plain States and British extends arring the right has & of the Jumna, which is generally Seeman, bold and high, though I & usually rocky. The bread h of the Rambles and Recollections, level tract is very variable, being in the northern part out 1 sid thirty nules, and becoming contracted by a curved boundary Voyages, iii 442. towards the south, until the hills at the south-eastern extremity Davidson, Travels, , plose down nearly to the right bank of the Jumna. The plan Journ As Soa 's diversified by hills of remarkable character. They rise Bengul, 1842, bruptly from a common level, suggesting the idea of re-ky Geology of slands rearing then welves out of the sea. Their set ral for s pyramidal, and their general composition, gran to alls there are several several and notwithstanding their appar ent irregularity, a connection may be traced. All the series uppear to diverge hom the apex of the plun, expanding "like he sticks of a fau" The plain comprehend: a consider has portion of the whole tract. The modifiers are classe by Franklin' into three ranges. The outermost, or that most to "Ut supra, 275, the north-east, and which is also the least elevated, he styles also As Res avial he Bindyachal or Binds thal Mountains. This range he con- Bundelkund. nders to have in no place an elevation exceeding 2,000 feel above the sea. It commences near Seundah, on the river Sindh, and in lat. 26° 14', long. 78 50'; proceeds⁸ south-west * Frankin, ut to Narwar, lat. 25° 39', long 77° 52'; thence south-east to lat supra, 275. 24° 12', and 'thence north-east to Ajegarh, lat. 24° 53', long. 80° 20', and Kalleenjur, in the same vicinity ; and farther east to Barghar, lat. 25° 10', long. 81° 36'. This is on the eastern frontier of Bundelcund, and here the Bindyachal range passes beyond its boundary. The platetu by which it is surmounted appears to average ten or twelve miles in width. The base or lower parts of the range art of formations con-

p 894-Adam. Bendlecund. Jacquemont, ut Of the supra, hi 442. Adapa, ut supra, 394.

Jäequemont,
 ii. 417, 428, 431, 435.
 Adamo, ut supra,
 394, 305.
 As. Res. xviii. 33
 — Frankiln, ut supra.
 Sleeman, 1. 173,
 101, 925, 267.
 As. Res. xviii. 45
 — Appendiz to Prankiln, on Geol.
 of Bundelkund.

2 Id. id,

³ As Res xviii. 102, 118—Franklin, on Damond Mines of Panna. Journ. As 600. Beng. 1842, p 898 —Adam, ut supra.

⁴ As. Res. xviii. 46—Append to Prankin, Neol of Bundelcund ⁶ Frankin, Map annesse to Geol. of Bundelkhund —As. Res. xviii. Journ. As. Soo. Beng. 1842, pp. 408, 409—Adam, ut supra.

⁶ Malcolm, Index to Map of Malwa, 408.

sidered by geologists to be primary; such as granite⁹ an us svenite, overlaid commonly by sandstone, but in many place in by trap and some other formations regarded a of volcani L origin. Its average elevation above the sea, between the Ta ... Pass and the Kutra Pass, is about 520 feet. The second. range, styled the Punna Range, rises to the south of \$ plateau of that just described. The summit is a platfor slight'y undulated, with a breadth of about ten miles, at a ¹, using an average elevation above the sea, between the Kutt (Pass and Lohargaon; of 1,050 feet, and Letween Lohar, and and the foot of the hills near Patteriya, of about 1,200 for gradually accending. Where deep ravines allow examinati of the firmations,³ an enormously thick bed of sandstone . found overlying "primary rock, and which is itself in some places of solution by rocks of volcanic origin. South-west of hist, range, and separated from it by the valley or elongat basin of Lohagaon, is the third, or Bandair range, the pl form on which is more extensive than that on either of the others, as it has an average breadth of from fifteen to two nules, wit an domation averaging about 1.700 feet4 above . on, and ... some of its undulations amount is to 2,000 Bandair read, 's generally of sendetme." intermand with The extensive basin of Lehar wy, it i ruginous gravel. vening between these ranges, is of lias how stone." . ; already intimated, the out a limit of the hilly tract, where bounds the plain, is marked by the occurrence of abia isolated hills, generall, of granitic base, surmounted by alstone and Arap, and from their steep and nearly inaccess scarps, forming, as in the instances of Kalleenjur or Callin r Ajegach, and some others, sites of strongholds which i's often suched the mountaineers of Bundelcund successfully est at defiance the great states of India. From the hills me ro: s streams flow towards the Jumna. The Sinch, havin : source⁶ near Sironi, in Malwa, and for some distance flo a northerly,' touches on Bundelcund at its south-west corner lat. 25° 16', long. 77° 53', and turning north-east for abou i miles to its junction with the Junna, in lat. 26° 26', k 79° 16', forms generally the boundary between this trad : the territory of Gwalior: though the sinuous and int ! outline in various places deviates from the river's course i 154

some measure parallel to this, but on an average fifteen or twenty miles to the east, flows its tributary, the small river ' Pohooj, which joins the greater stream on the right side, five (miles above its mouth, after a course of 120 miles. Nearly parallel to these, but about thirty or forty miles more eastward, is the course of the Betwa, a large river flowing from the Gwalior territory, and falling into the Jumna after a course through the province of 190 miles. The Dhasar, the principal tributary of the last-mentioned river, falling into it on the ight side, flows from south to north, having a similar course, of 150 miles. Below this confluence sixty miles, and on the same side, is that of another feeder of the Betwa, the small v river Berma, flowing like the rest northwards. Stall fa ther estward is the Cane, a great river rising on the bouthean Frontier, flowing from south to north, and failing into the Jumna after a course of about 230 miles. Two of its principal tributances, the Oormul and Chandrawal, fall into it on the left pide Still farther to the eastward are the Baghin and Paisuni, flowing from south-west to north-east, and 💉 Largie ; themselves into the Jumna. The Tons rises in the youth-cost part of this tract, and, flowing in a north-easterly dires ion for sixty miles, passes into the territory of Rews. . The Jumna, first , touching on this tract at its northern extremity. in lat. 26° 26'. long. 79° '6', forms its north-eastern beundary to lat. 25° 18', long. 81° 38', a distance of 250 Julies, through the whole of I which it is at all seasons navigable.7 No other river of this " Report of 1 tract is navigable, except the Cane, and that but as far np⁸ Special Com. of Ganges Canal, 9. from the Jamna as Banda, sixty miles, and only during the Cautley, Report rainy season. Many of those rivers descend from the elevated seet. ii. 18. table-lands in cascades of great height, but usually of ro great Bacon, First Impressions, il. 391volume of water. Such is the fall of the Tons from the second, 421. or Panna range, to the lowest, or that of Bindachal, by a cascane i sor. of 200 feet;⁹ that of Bilohi, 398 feet;¹ and that of Bouti, 400.^{2, 8} Transacts. Roy. Notwithstanding the numerous streams which traverse the Franklin, ut acountry, the great depth of the channels in the plains and the supra thirsty nature of the soil among the hills render irrigation 27-Franklin, on Geol. of Bundel-, highly important; and to supply means for it, a great number of cuid. jhils or small lakes have been constructed, with extraordinary 3 1d, 20. cost, labour, and perseverance, by embanying the lower extrehmitics of valleys, and thus accumulating the water of the

on Ganges Canal, Davidson, Travels, As. Soc 1. 274-

¹⁵⁵

BUN.

Pouell, at Capsah, near the left bank of the river Cane, where the Mahrattas had drawn together about 12,000 men. Shamshir Bahadur ultimately submitted, on condition of receiving an annual pension of 400,000 rupees for himself and family. Further military operations have, however, from time to time been found necessary to establish firmly the British power in Bundelcund. In 1809, in consequence of the refractory cou-Pogeon, Hist or duct of the rajah of Ajegarh, that fortress was besieged 1 by a British force, and evacuated by the enemy after having been battered for a few hours. In 1812, the possessor of the celebrated hill-fort of Callinger having set the British authorities at defiance, his stronghold was invested² by a British force which suffered a severe repulse in an attempt to storm; bu the place was surrendered a few days afterwards. In 1817 th Peishwa, by the treaty of Pouna, ceded³ to the East-Indi Company all his rights, interasts, and pretensions, feuda territorial, or pecuniary, in the province of Bundelcund. Th power thus transferred has been exercised with strict regard ! the just claims of those interested in the rare br, and th British possessions remain stadled with a varie g of petu, dependencies, whose rights are rigidig tespected. To this is probably to be attributed the percent of state of the country under the pres ; act soment. Wis the exception of the brief and unsuccessful revolt of the j. ... redur of Clargaon, in 1811, Bundeleund has of late years been is tranquil as an part of British India.

> A valuable series of drawings of the cave-temp les of Callinger, together with a memoir illustrative of the antiquines of Sanchi, near Bhilsa, have been recently prepared by Lucat. Maucy, portions of which have been published by the Amatic Society of Bengal.4

BUNDIPUR, or BUNDURPUR, on Cashmere, a village at the commencement of the route to Iskardoh over the range bounding the valley of Calimere on the north. Close to it two considerable streams flow into the Wulur Lake from the north. The water of the lake formerly reached to the village but at present is a mile distant, in consequence of its outled the river Jhelum, continually deepening its bed. Bundurps is in lat. 84° 25′, long. 74° 49′.

I E.I.C. Ms. Doc.

⁴ India Pol. Disp. 13 Feb. 1850. India Pub. Disp. 25 Sept. 1850. Id. 15 June, 1858. Vigne, Kaşhmir, fi. 198.

² Id. 189-147.

Bundelas, 196.

* Treaties with Native Powers, ut supra, 414

BUNDOEL or BUNDOOREE.1 in the British district (364

BUN.

Allahabad, lieutenant-governorship of the North-West Pro- vinces, a village on the route, by Rajapoor ferry, from the can- tonment of Allahabad to Banda, and 27 miles ² W. of the former. I The road in this part of the route is good, the country well i milivated. Lat. 25° 26', long. 81° 28'.	
BUNDWA, ¹ in the British district of Futtehpoor, lieute- ant-governorship of the North-West Provinces, a village near	
he left bank of the Jumna, on the route from Banda to the hown of Futtehpore, and 20 miles ² S.W. of the latter. The oad in this part of the route is good, the country partially sultivated. Lat. 25° 50', long. 80° 38'.	of Routes, 29.
BUNDY ATLACOOR, in the British listrict of Kurnool, oresidency of Madras, a town whree miles E. of the routo from Cuddapah to Kurnool, 35 miles S.E of the latter. Lat. 15° 35', kong. 78° 34'.	
BUNEHUR.—A town in the native state of Bhoral, d stant E. from Bhopal 28 miles. Lat. 23° 10', long 77° 50'.	
BUNEEPARA. in the British district of Cawnpore, heute- nant-governorship of the North-West Provinces, a town on the oute from Hummernor to My apooree, and 70 rules S.E. of the latter. Lat. 29 - 2. 10 g 80° 57'.	E I.C. Mş Doc.
BUNGALA 121 - ' town in the native state of Cash- mere, or dominus of G) "ab Singh, distant N. from Sirinagur 42 miles. Lat. 31° 4.',	E 1,C Ms. Doc.
i BUNGANAPILLYA jaghire or feudal p-assession in the British dustries of Cuddapab, presidency of Madras, ex- tending from 1.1. 15° 2' to 15° 29', and from long. 78° 8' to 78° 27', and containing an area of about 100 square miles. When visited by Dr Heyne in 1808, it belonged to a feudal	
which of the NHAM. ⁴ In 1843 it was derived necessary to invest a British agent x ⁻¹ h ⁻¹ he administration ² of civil and criminal justice and police, and the superintendence of revenue matters in this jaghire; but in 1848, the authority of the British agent was withdrawn, and the possession restored ³ to the jaghiredar.	103. ² Act of Govt. of India, x. of 1943.
BUNGBOA short tributary of the Teesta, using about lat. 27° 21', long. 88° 51', and flowing south-west for twenty-	

one miles, separating the territory of PAotan from that of Sikkim, falls into the Teesta near the town of Burmiok, in lat. 27° 10', long. 88° 86'.

les

oq.

48.

BUNGEET.—A small river rising in lat. 27° 11', long. 88°,3', on the eastern face of a spur of the Himalayas, uniting the Sub-Himalaya with the great snowy range. It flows in an easterly direction for about forty miles, separating the native state of Sikhim from the British territory of Darjeeling, and falls into the Teesta river in lat. 27° 4', long. 88° 35'.

E.I.C. Ms. Doc.

E.I.C. Ms Doc.

E.I.C. Ms Doc E.I.C. Trig Surv. As. Res. Xiv 134 — Hodgson, Surv. of Jumna and Ganges. Skinner, Excursions in India, 1. 202. Garden, Tables of Routes, 108.

1 E.I.C. Ms. Doc.

² Lloyd, Journ to Himalaya, i. 152. Gerard, Koonswur, Tuble iii. No. 22, at end of volume.

B.I.C. Ms. Doc.

E.I.C. Ms. Doc.

BUNGONG, in the British district of Choto Nagpoor, presidency of Bengal, a town on the route from Lohaduzga to Odeipoor, 51 miles S.W. of the former. Lat. 23° 3', long. 84° 3'.

BUNIHAR.—A town in the native state of Cashmere, or dominions of Gholab Singh, distant W. from Sirinagur 39 miles. Lat. 34° 7', long. 74 22'.

BUNKOULEE, in Gurwhil, is situate on the declivity of a mountain near the right bank of the Jur a, and 3,000 feet above the bed of the river. It contains about a score of houses and 150 inhabitants. Lat. 30° 45', long. 78° 8'.

LUNNEE-See CLICH

BUNNEE, in the Brane district of Bhuttiana, lieutenant governorship of the Nor 5 55st Provinces, a village on the route from Hansi to Bhutus of and 23 miles E. of the latter It is a poor place, being scantily supplied even with water The road to the east is generally good, though in a fac place sandy; to the west it is heavy and windy. Lat 29°31', long, 74°38

BUNNEE CHOWKHE,¹ on the eastern boundary of Keor thul, a haltwg-place with a wood on house for the accom and tion of travillers, on the route from Simila to Korgurh, and I miles E of the former post. Elevation ab we the sea 8,10 feet.² I at. 31° 5′, long. 77° 22′.

BUNNOO.—A fertile plain, south-west of the Kala or Se Range, in the Parajaub. It is well watered by the river Kuru and produces abundant crops of wheat, ree, barley, maize, a other grain, sugar-cane, tobacco, and ganger. Its centre is let. 32° 40′, long. 70° 30′.

EUNC/WL, in the British district of Tirbook, presidency Bengal, a town 22 miles NAV, of Durbunga, 20 miles N.E. Mozufferpoor. Lat. 26°21', long. 85° 41'.

BUNSHEEAREE, in the British district of Dinajep presidency of Beng.; a town two miles from the west baul the river Tangon, 22 miles S.W. of Dinajepore. Lat. 25° long. 88° 21'.

BUN-BUR

BUNSI RIVER. - An offset of the Brahmapootra, diverging from that river about lat. 24° 52', long 80° 53'. It flows in a south-easterly direction through the British district of Mymunsing for sixty miles : subsequently dividing the district of Dacca from that of Deccan Jelalpore for eighteen miles, it falls into the Dulaseree in lat. 23° 52', long. 90° 11'.

BUNTWALLA, in the British district of South Canara, '+ IC Ms Doc. presidency of Madras, a town the principal place of the sublivision of the same name. It is situate² on the north or right " Sochanne, bank of the river Naitravutty, a considerable stream, descending Jumey from from the Western Ghats, and falling Into the Arabian Sea, or Mreore, Malabar, North Indian Ocean, eighteen miles below the town of Mangalore. Though shall, Buntwalla appears to be Splace of sonsiderable tr de. During the war with Tippoo Sultan, it suffered much from the raish of Coorg, who destroyed about wo hundred houses, and led one-half of the population into motivity. Distance from Mangalore, E., 14 miles; Bomhar, 3.E. 445; Bangalore, W., 172; Madras, W. 355. Lat. 12° 53', long. 75° 6'

and Canara, in

BUNU & in the British district of Muzufurn gur, heute- E.I.C Ms. Doc. ant-governorship A the North-West Provinces, a town on the rough from Partey 1 to Subarunpoer, 25 miles E. of the former. Lat. 29° 2° lop r. 77° 27'.

BUNYAWALA -- See BAMANWALA.

BIO, in the Br Joa district of Behar, press lency of Bengal, ELC. Ms. Duc. town 19 mil", 3 . / Behar, 38 miles N.E. of Osyah. Lat. 24° 56', long, «* 86'.

BURADES: 5 or BURADIL .--- A station on the route from EIC. Ms. Doc. Chittagong to Akyab. It is situate near the shore, and about 20 miles N. of Tek Naaf. Lat. 21° 2', long. 92° 15'.

BURAECH .- A town in the native state of Oude, distant B.I.C. Ms. Doc. N.E from Lucknow 63 miles. Lat. 27° 34', long. 81° 40'.

BURAEE .- A town in the Rajpoot state of Shekawuttee, B.I.C. Ms. Dec. distant S.E. f. om Jhoonjhnoo 25 miles. Lat 27° 51', long. 75° 51'.

BURAGAON,1 in the British district of Jounpore, lieu- " B.I C. Ms. Doc. tenant-governorship of the North-West Provinces, a village on

the route from Azimgurh to Sultanpoor, in Oute, 36 miles' Garden, Tables W. of the former, 42 S.E. of the latter. Lat. 26° 1', long. of Boutes, 60. 82° 42'.

E I.C. Ms. Doc.

BURAGAON, in the British district Shahjahanpoor, licutenant-governoration of the North-West Provinces, presidency of Bengal, a town, the principal place of the pergunnah of the same name, in lat. 28° 3', long. 80° 8".

BURAGAON, in the British district of Allygurh, lieutenant-governorship of the North-West Provinces, a village on the route, by Khasgunj, from Futtehgurh to Meerut, and 86 miles¹ N.W. of the former. It has a few shops. Water is obtained from wells, and from the Nim Nuddi, a small river flowing about half a mile to the west; but supplies must be collected from the surrounding country. The road in this part of the route is good; the country open and level, with a sandy soil, only partially cultivated. Lat. 27° 53', long. 78° 30'.

BURAGAUM.-A town in the native state of Uvalior, or possessions of Scindia, distant N.E. from O. jein 52 miles. Let. 23° 45', long. 78° 20'.

BURAGONG,¹ in the British district of (thereepoor, lieutenant-governorship of the North-West Provinces, a town on the right of the route from Ghazeepoor cantonment to Chupra 34 miles² E. of the former, 48 W. of the latter. It is situat on the right bank of the Tons (porth-castern), her called the Surjoo, and traversed by the route by means of ferry durin the rains, and ford at other sensons. Supplies and whiter an al undant; and the road in this part of the route is good Lat. 25° 46', long. 84° 3'.

BURAGONG, in Bundlecund, a town in the native statt of Tehree, distant S.E. from Tehree 13 miles. Lat. 24° 357 long. 79° 6'...

BURAHA.--A town in the native state of Oude, distant S. from Luckdoy 56 miles. Lat. 26° 3', long. 81° 10'.

BURAL, in the British district of Mozuffurnugur, lieux nant-governor hip of the North-West Provinces, a village nor the southern boundary towards Merut. Lat. 29° 15', lon, 17° 25'.

BURAMEE, or BRAMEE, in the Rajpoot state of Jos pore, a village on the route from Nueseerabad to Deesa, 4 139 miles S W. of the former. The road in this part of 1 route is firm and good, and passes through a generally lo and gravelly country, partially cultivated. Lat. 25° 22', kr

¹ Garden, Tables of Routes, 175.

E.I.C. Ms. Doc.

¹ E I.C. Ms. Doc Bengal and Agra Guide, 1841, vol. U. part i. 355.

⁸ Garden, Tables of Routes, 179.

E.I.C. Ma. Doc.

E.I.C. Ms. Doc.

E.L.C. Ms. Doc.

Garden, Tables of Routes, 296.

BURANA, in the jaghire of Jujhur, lieutenant-governor- Garden, Tables p of the North-West Provinces, a small town on the route of Regites, 197. m Hansi to Neemuch, and 61 miles S. of the former. The ter, which is brackish, is obtained from wells. The road in s part of the route is good. • Lat. 28° 21', long. 76° 17'. BURAPOORA, in the British district of Binour, heute- BLO Ms. Doc. it-governorship of the North-West Provinces, a town on route from Bijnour to Sireenagur, 26 miles N.E. of the mer. Lat. 29°,31', long. 78° 38'. 1 BURA PUHARA,¹ in the territory of Gwalior, a town on 'E.I.C. Ms. Doc. e: route by Jhansi, from Calpee to Goona cantonment, 158 # les² S.W. of former, 35 N.E. of latter. Water is abun- "Garden, Tables Lat. of Routes, 113. it from : small stream; and supplies may be had. 1 '4', lorg. 77º 54'. . . * * * BUEA , in the British district of Cawnpore, lieutenant- BIC. M. Doc. vernorship of the North-West Provinces, a, town 12 nules . of the right bank of the Gauges. Lat. 20 33', long. ₹°10'. I BURALEE, 1 in the British district of Etawah, heutenant. 1 L.C. Ms. Doc. gvernorship of the North-West Provinces, a village on the a ite from the cantonment of Etawah to Calpee, and eight les? S.R. of the for The road in this part of the route & Garden, 'saves good, the country : ""! and cultivated. Lat. 26° 44', long. of Routes. ĕ 11'. BULARYA, in the British district of Tirboat, presidency BLC. Ms. Doc. I Bengal, a town on the right bank of the Coosy river, 56 4 illes N.W. of Purneah. Lat. 26° £1', long. 87° 11'. 1'BURASOO, in the British district of Boolundshuhur, lieusmant-governorship of the North-West Provinces, a town on , he route from Khasganj to Meerut, and 58 miles! S. of the 'Garden, Tables fatter. The road in this part of the route is rether good for of Routes, 176. 'arriages; the country open, and partially cultivated. Lat. 28° 15', long. 78° 6'. • N BURASS,1 in the British district of Panepul; lieutenant- 1 E.I.C. Ms. Doc. governorship of the North-West Provinces, a town on the ponte from Kurnal to Kythul, 111 miles W. of the former. d It has a population of 30,056 2 Lat. 29° 45', long 76° 49'. N.W. Prov. 28. BURDA, or JAITWAR, 1 in the peninsula of "Kattywar, 1 E.I.C. Ma. Doc. 1 province of Guzerat, a division bounded on the north and north-east by the district of Hallar; on the east by that of 160

BUR.

² Trans. of Lit. Soc. of Bombay, i. 269 -- Mac war.

Soruth; on the south-west by the Arabian Sea. It lies between lat. 21° 11'-21° 57', long. 69° 30'-70° 7'. There is no officia return of the area, but 570 square miles may be regarded as : probable approximation to the fact. The seacoast extends is a direction from north-west to south-east for sixty-three mile and in that distance comprehends the ports Meednee, at th north-western extremity,² on the estuary of the Boortoo; Poo bunder, twenty miles south-east of it; and Nurvee Bunder, st further south-east, and sixteen miles from the last-mention port. It is in general a well-watered tract, but the water in some places brackish. The river Boorto flows for son miles alon is northern frontier; and the Bhade., the large in the ... will of Kattywar, having for some distar formed its with-western boundary, subsequently enters | district and fulls into the sea at Nurvee Bunder. Burds if general a level district, with hight soil intermixed w road Wood is rather starce: iron-ore is obtained in rock- and smolted + 1 some extent. The district belong the chief denominated the Rana of Poorbunder, from ³ Chupe, Appendia, residing at that towa he is of the Jaitwa³ true of Rajpo Western India, 54. Besides the threa scaports mentioned above, the district (tains 103 villages; * and the population is estimated at 46, The rana is subcrdinate to the Guicowar, to whom, accord to a recent statement, he pays an annual tribute of 8, rupees. To the British government he pays a tribute

E.I.C. Ms. Doc.

E.I.C. Ms. Doc.

to Mnerary of

4 Jacob, Report

on Kuttivar, 65.

BURDAPOOR .- A town in the native state of Hyd abad, or six unions of the Nizam, distant N.W. from Hyd abad 166 wales. Lat. 18° 39', long 76° 33'. 1

22,890 tapres; and that government receives in addition share of the custom daties of Poorbunder, amounting 26,001 rupses, ceded to the East-India Company in 18 9 tl a mainterance of a small military force at that place.

BURDHEE.1-A town it, the native state of Rewah, site on an abropt eminence on she right or south bank of the r Sone, at the confluence of the Goput. The district of w this town is the principal place formerly constituted a por of the territory of the rajah of Singrowly, a tributary of ⁹ India Pol. Disp. rajah of Lowah, by whom he was dispossessed² of the ne western portion of his dominions. Distant E. from Rewa miles. Lat. 24° 32', Long. 82° 29'.

12 March, 1840.

BURDWAN.

IURDWAN.1-A district under the presidency of Bengal, 1 As. Res. zii.ted from its principal place. It is bounded on the north Account of Burdthe British district of Beerbhoom; on the north-east and wan. I by the British district Nuddea; on the south by the ish districts of Hoogly and Midnapore, on the west by British district Bancoorah. It lies between lat. 22° 52'-40', long. 87° 21'-88° 23'; is about seventy miles in th from north-east to south-west, and sixty, in breadth. 1 area is 2,224° square miles. It is a level district, little "ERC. Me Doc. sited above the sea, though in the western part there are Possessions, . s slight eminences overrun with jungle, and containing i h kus ur or ferruginous concrete.8 The dist is abounds 3 Jacquemont, vivers, as well as in corrents and transient v. i recourses. ! Hadren flowing from the west, touches ou the district in 1 23° 35', long. 87° 36'; holds a course easthrly and imms north boundary between Burdwan and the Br. Shattrict Heerbhoom for forty-five miles, to the confluence with the I ggruttee at Cutwa, in lat. 23° 40', long. 88° 9'. The Bhagistee, the most westerly branch of any importance, parting 'i the Gauges, touches on the district $f \in \mathcal{V}$ s confluence of Hadgee at Cutwa and taking a direction south-easterly for ty-five miles, forms the boundary between this district and British district or Nuddea, to its configure with the hinghee, 1 lat 23° 25', long. 88° 22', below thich point the it d stream, bearing the name of the Houghly, holds a direca sutherly, and for eventy miles farther, still for sing the and ~ between the district above mentioned, until m 1 23' 12', long. 88° 24', it passes away from Burdwan. The moudah, flowing from the British district of Bancoora's - theches on this district in lat. 23° 21', long. 87° 32', and for teen miles forma' the south-western boundary towards Ban-1 ora, to lat. 22' 15', long 87° 38', at which point it enters) as district, through which it he ds a course southeasterly of by miles, passing by the town of Burdwan, and in lat. 2° 56', king. 87° 59', crossing the southern from der into the bitish district of Hooghly. The Dalkisson o flows for twelve ules in a lirection south-easterly, across the south-west corner f the district. The Hadgee and Damoods are navigable 4 Journ. As. Soc. uring the periodical rains of autumn, and serve as channels -Homfray, on

Statis of British

Voyages, ni. 207.

i or the conveyance of coal, iron, and other bulky or heavy Coal-fields of

BURDWAN,

⁵ Prinsep, Steam Nevigation in British India, 48.

^b Bengal and Agra Guide, 1842, vol. il. part 1. p. 414.

7 Id 145.

⁸ Bayley, ut supra, 551. ⁹ Jacquemont, Voyages, id. 207.

¹ Friend of India Journal, 1853, p. 531;

 ⁹ E.I.C. Ms. Doc. Statis of Rritish Possessions.
 ³ Bayley, ut supra, 551. goods, to Calentta.' The Bhaggruttee and Hooghly are navigable⁵ at all times. The smaller watercourses and torrents are numerous; and as most of the streams of this district are subject to be greatly swollen in the periodical rains, the country suffers sometimes from dreadful inundations, " the water⁸ rushing down as from a sluice, in a body from one to three or four feet, in perpendicular height." In 1823 a dreadful and general inundation took place, and in many places quite changed the aspect of the country, obliterating fine villages, tanks, and other useful monuments of industry, and converting a scene of rich cuscration into a sandy waste. Such frightful clamities are not of uncommon recurrence, notwithstanding that hunds or embankments are mainta med in various playes, to the total extent of 308 miles." The chinate, though very sultry, mring the hot season, is considered not insalubrioas, and the town of Burdwan enjoys a peculiarly high reputation in this respect. As the district is densely peopled and highly cultivated. There are few wild annuals. Bears and wolves are the more economy, but the number is inconsider. able leopards are sometimes, though but raiser, met while This is one of the most productive⁶ parts of India, yielding fine and plentiful crops of rice,⁹ sugar, potaties, indigo, olseeds, tobacco, cotton, and some others of less importance. The refining of sugar is one of the most important objects of manufacture, being conducted extensively, and with considerable skill, A large propertion of the iron and coal sent lown " Calcutte under the name of Burdwan, is not raised here, but in the adjoining district of West Bardwan or Bancoorah, and principally at Raneegunje, in the south-west of the lastmentioned district. This real, though incomparably cheeper, is stated to be less suitable to steam purposes than English coal.¹ The other wares exported are coarse e. its, hides, horns lac, and timber. The district contains singly ar small per gunnahs or subdivisions. The principal place, Burdwan, and the other towas. Cutwa and Culna, are described under their respective names in the alphabetical arrangement.

The population is stated to be $1,854,152,^2$ which, compare with the area, gives the large proportion of 880 to the squar mile. The Musculman³ population may be about a sixth (the whole. Many of the natives possess considerable income

. BURDWAN.

he principal among them is the titular rajah of Burdwan. ie present rajah is the adopted son of his predecessor, who ed a few years ago; a morose miser and very rich, having an mual income of 130.0001. and a vast sum accumulated by msell and his ancestors; of which boarded wealth he took e most extraordinary care. Soon after his decease, a preader to the raj of Burdwan presented himself, in the person Aluk Shah, professing to be Pertaub Chund, the rightful jah, who died fourteen years before: Aluk Shah applied for sistance to some of the neighbouring native chiefs, and, fusing to disband his followers, was arrested as a disturber the peace, and sentenced to imprisonment * The present + Indus Legis. ah, who succeeded to the title upon attaining his r rit; 1840, in several instances has manifested a better pirit an his predecessor, by bestowing liberal dentions for useful blic objects. A gift of 25,000 rupees, made a out the year 43, was applied, under the souction of the government, partly the extension of a branch of the medical college, and the mainder to the foundation of scholarships in the Amilio ellege, called the Rajah of Burdwan's Scholarships. A prod us sum of 12,000 rupees, contributed partly by the rajah d partly by other persons, was devoted to the establishment a school at Burdwan.5

The great military route, denominated the Great Trunk oad from Calcutta to Benares and the North-Western Proaces, proceed through this district, passing through the wn of Burdwan, the old line through Bancoora traverses e south-western corner of the district. There is also a route on north to south, from Cutwa to Hooghly, along the right uk of the Bhaggruttee; and another from north-east to uth-west, from Perhampore, in Moors' Ledabad, to Midnapur, rough the town of Burdwan; and another from no.th-west to uth-east, from zeroree, in the British district Beerbhoom, to e town of Buruwan. The district is bisected by the railway w under construction from Calcutta to Rajonahal, and intercted also by the branch line, proceeding from the vicinity of irdwan to the collieries at Raneegunge. The tract comised within this district-was acquired by the East-India mpany, under treaty with Meer Cossim, in 1760,6 and con- Grants from the med by the emperor Shah Alum in 1765.

Dusy 25 March, 3 44

⁵ Bengal Pub Disp. 28 March, 1849.

6 Treaties and Country Powers. p iii.

1 E.I.C. Ms. Doc.

⁹ Gaiden, Tables of Routes, 170. ⁹ Voyages, iii. 259.

4 Id 18. 267.

As Res xi 558 bathing. wan.

⁶ Bengal and Agra Guide, 1842, vol ii. part i. 420. 1 E.I C. Trigon.

Surv.

² Journ. As. Soc. Beng, 1837-Hutton, Journ. of Tour to the Burenda Pass, 901. ⁸ Lloyd and Gerard, Journ. to Himalaya, i. 242.

BURDWAN,¹ the principal place of the British district of the same name, under the presidency of Bengal, is situate on the left bank of the river Damooda, and on the route from Calcutta to Benares, nearly 74 miles² N.W. of the former about 346 S.E. of the latter. Jacquemont describes⁸ it as consisting of an assemblage of crowded suburbs, of wretched huts, with walls of mun, and covered with thatch, having no temples of striking aspect, and few handsome houses. The ; residence of the titular rajah is a great collection of buildings of various sizes and colours, without symmetry or regularity, and surrounded by extensive gardens in equally bad teste. Contiguo . . , the town is an as 'li ial piece of water of great extent its area being estimated4 at thirty a vs. The earth c cavited from it has been formed into a caus way surrounding it, and an e asmented porch gives access to the water, which is r ach frequented, by the natives for the purpose of The population⁵ of the town and inturbs was found -Bayley, Statist, 1814 to occupy 9,805 houses. Of this wurdwr, 7,651 were when innabited by Histors, and 2,154 by Mussulmans; and sheaverage ratio of inmates to dwellings being at ded at elevel to two, the number of inhabitants appears to here then been Here is located the civil establishment of the dis-53.927. trict, consisting of the ordinary European functionaries and One of the government English schools has native assistante been established in the town: there is also here an English school under the direction of the Church Missionary Societ). Lat. 23° 12', long. 87° 55'. **1** 3

BURENDA, or BROANG PASS,¹ in Bussahir, across th most southern range of the Himalay, which has a directio from east-south-east to west-north-west It is reached fro the south by travelling up the course of the Pabar river near to its source.² The latter and most elevated part of the road up a snowy⁸ slope, so steep that a slip causes the bafflow traviller to slide downwards several hundr d feet. The crest of the pass is in a narrow glen, bounded by two peaked eminences; that on the west about 800 feet above the road that on the east about 1.000. The intervening pass itself is about fifty paces wide, strewn with shattered rocks which have scaled from its sides. Lloyd, who ascended the western peak ad from it a vast and magnificent prospect, extending north

and eastward to the mountains of Chinese Tartary; south | Chur Mountains, and others overlooking the plain of The view from the pass itself is restricted, as the istan. inds and interrupts it on the south side, and on the it is limited⁴ by the range rising beyond the river Buspa, 4 Jacquement, Travellers in these elevated stance of about ten miles. s, in addition to their other sufferings, are afflicted with Ity of breathing, fulness of the head, pains in the eyes irs, headache, and want of sleep. These symptoms have, anuch probability, been attributed to the great rarefaction () air, though the natives suppose them to result from the " Lloyd, Journ. | prisonous offluvia of _1 herb, which, according to them, 242; 1. 88. 11 in such localities. Elevation above the #. 15,095*8 Gerard, Kunswar, Table in. at the - I at 81° 23', long 78° 12'. JRENG.-A valley of Cashmere, extending # JIRCON . Moorer Punj. 1 south-east to north-west, between lat. 33. in + 33° 30', Bokh 11 247 Its upper extremity reaches nearly to ii. 190 75° 10'-75° 26' 1 ummit of the Snowy Panjal meuntain, bounding Cashmere 1, 541 ac east; and the route by the Mirbul Pass, over their a, proceeds up the talley, which is drained by the rive The whole of the valley appears (as Vigne expresse eng boneycombed by caves and subterraneous water-channels, . in consequence abounds in springs of great volume and ce. Of these the principal are the intermitting fountain of adibreri, and the vast spring of Echibul, which last is pposed to be the efflux of the engulied water of the Bureng her.

BURENG LIVEL, 10 Cushmere, flowing through a valley Viene L 359. I the same name, is formed by the jungtion of two at eams, one aving its source in a large spring that the summit of the Furdwun Pass, and flowing southwards ; the othe roung on the restern declivity of the Snowy Paujal, and flowing Forth-west. Ifter their junction, a great part of the water sucks suddenly y an opening in the rocky bed of the stream; the rost is saved by means of a canal, and conveyed north-westward toward Islamabad, beyond which, in lat. 33° 42', long 75° 14', it joins the Lidur river, forming one of the principal feeders of the Jhelum. The length of the course of the Bureng is about forty miles.

* 15,175, according to Jacquemont.*

Voyage, iv. 425.

to Himálaya, l. end of volume.

Vigne, Kashmir.

¹ Voyage, iv. 425.

E.I.C. Ms. Doc.

 Garden, Tables of Routes, 170.
 Voyages, iii. 259.

4 ld 18i. 261.

⁵ As Res xil 558 bathing. —Bayley, Statust. Account of B: * 1814 wan.

⁶ Bengal and Agra Guide, 1842, vol. ii. part 1, 420. ¹ E I C. Trigon. Surv.

BURDWAN,¹ the principal place of the British district of the same name, under the presidency of Bengal, is situate on the left bank of the river Damooda, and on the route from Calcutta to Benares, nearly 74 miles² N.W. of the f max, about 346 SE. of the latter. Jacquemont describes' a as consisting of an assemblage of crowded suburbs, of wretched huts, with walls of mua, and covered with thatch, having no temples of striking aspect, and few handsome houses. The residence of the titular rajah is a great collection of buildings of various sizes and colours, without symmetry or regularity. and surrounded by extensive gardens in equally bad toste. Cut tiguo " +, the town is an all d tal piece of water of suit extent its area being estimated4 at thirty a se. The each c cavited from it has been formed into a can a way surround ing it, and an anamented porch gives access to the water, which is r ach frequented, by the natives for the purpose of The population⁵ of the town and knurbs was found 1 1814 to occupy 9,805 houses. Of this worder, 7,651 were , yen inabited by His loos, and 2,154 by Mussulmans; and enceaverage ratio of inmates to dwellings being stated at eleven to two, the number of inhabitants appears to he te then been 53.927. Here is located the civil establishment of the district, consisting of the ordinary European functionaries and One of the government English schools had native assistants been established in the town: there is also here an English school under the direction of the Church Missionary Squety. Lat. 23° 12', long. 87° 55'.

BURENDA, or BROANG PASS,1 in Bussahur, across th most southern range of the Himala. , which has a directio from east-south-east to west-north-west It is reached from the south by travelling up the course of the Pabur river near to its source.² The latter and most elevated part of the road up a snowy⁸ slope, so steep that a slip causes the baff The cre traveller to slide downwards several hundr d feet. of the pass is in a narrow glen, bound d by two peak eminences; that on the west about 800 feet above the rol that on the east about 1,000. The intervening pass itself about fifty paces wide, strewn with shattered rocks which h scaled from its sides. Lloyd, who ascended the western pe had from it a vast and magnificent prospect, extending nor

d eastward to the mountains of Chinese Tartary; south Chur Mountains, and others overlooking the plain of The view from the pass itself is restricted, as the ihan. inds and interrupts it on the south side, and on the • \$, is limited⁴ by the range rising beyond the river Buspa, 4 Jacquemont, Travellers in these elevated • i tance of about ten miles. . if in addition to their other sufferings, are afflicted with * a ty of breathing, fulness of the head, pains in the eyes rs, headache, and want of sleep. These symptoms have, i hich probability, been attributed to the great rarefaction 'sir, though the natives suppose them to result from the " Lloyd, Journ. to Himilaya, i. to un such localities. Elevation above the pro 15,095*6 General, Kunswar, 1 .I at. 81° 23', long 78° 12'. ² | RENG.-A valley of Cashmere, extending a direction . moorer Punj. F-" south-east to north-west, between lat. 32? 1, 1-13° 30'; Bokh. il \$47 Its upper extremity reaches nearly to 11. 190 1 75° 10'-75° 26'. 14. ummit of the Snowy Panjal mevutain, bounding Cashmere 1, 541 buy pe east; and the route by the Mirbul Pass, over thru 27.1, proceeds up the valley, which is drained by the rive" eng . The whole of the valley appears (as Vigno expresse " honeycombed by caves and subterraneous weter-channe's . in consequence abounds in springs of great volume and , 28. Of these the principal are the intermitting fountain of -I adubreri, and the vast spring of Echibul, which last is sposed to be the efflux of the engulied water of the Bureng ér. BURENG LIVES, in Ca. imere, flowing torough a valley Vigne & 330.

the same name, is formed by the jungs' n of two stateams, one aving its source in a large spring has the s. punit of the " Furdwun Pass, and flowing southwards ; the othe sign on the restern declivity of the Snowy Panjal, and flowing Forth-west. After their junction, a great part of the water suiks enddenly by an opening in the rocky bed of the stream; the rest is saved by means of a canal, and conveyed north-westward toward Islamabad, beyond which, in lat. 33° 42', long 75° 14', it joins the Lidur river, forming one of the principal feeders of the Jhelum. The length of the course of the Burong is about forty miles.

* 15,175, according to Jacquemont."

Voyage, iv. 425.

end of volume.

Vigne, Kashmir,

1 Voyage, iv. 425.

BUR.

	BUR.
E.I.C. Ma. Doc.	BURGATCHEE, in the British district of Rajeshere, b dency of Bengal, a town on the route from Remot
	Dinajepore, 16 miles N.W. of the former. Lat. 21 27, 88° 22'.
E.I.C. Ms. Doc.	BURGAUM, in the British district of Candeish, press
	of Bombay, a town on the left bank of the Gurna river, 49
E I.C. Ms. Doc.	E. of Malligaum. Lat. 20° 40', long. 75° 12'. BURGHAUT.—A town of Bombra, one of the native st
	on the south-west frontier of Bengal, under the poli
	superintendence of the government of India, distant E.
,	Sumbulpoor 38 miles, Lat. 21°, 39', long. 84° 36'.
E I C. Ms. Doc.	BURGOONDAA town in the native state of lador territory of (Iolkar, distant S. from Indure 10 calls
	22° 26', lon ? ? ~ 49'.
E.I C. Ms Duc.	BT & GOV A town in the native state of Sirgoojah, on
<u>,</u>	south-west frontier of Bengal, distant 8. from Surgoout
	miles. Lat. 22° 54', 'ong. 83° 12'.
E I.C. Ms. Doc.	BURGOWA, in the district of Burdhee, is the native
	: Ruwa, presidency of Bengal, a town among the port
	68 S. of Mirzapoor, 400 W. of Calcutta by Harareebach.
_	"24° 10', long 82° 30'.
PE.I C. Ma Loc.	BURGUDDA,1 in the British district of Mirzapo",
	tenant-governorship of the North-West Provinces, a village
² Garden, Tables of Routes, 169.	the left bank of the Ganges, 771 miles ² N.W. of Calcutt
	the river route, 37 miles S.E. of the city of Alluhabad by same. Lat. 25° 16', 1cug. 82° 12'.
E I.C. Ms Doc.	BURGUDOOAA. town in the native state of Or
	distant N.T. from Oude 55 miles Jat. 27° 27', long. 82°
E.I.C. Ms. Doc	BURGUR, in the British district of Palamow, presidence
	Bengal, a town on the right bank of the river Kunher, 30 m
F.I.C Ms. Doc.	S.W. of Palamow. Lat. 23° 33', long. 85' 35'. BURGUR, in the British district of Sumbulpoor, on
Ed.C M. Doc.	south-west frontier of Bengal, a town on the route f
	Sumbulpore to Nagpore, 22 miles S.W. of the former.
	21° 20', long. 83° 40'.
¹ E I C. Ms. Doc.	BURGURH. A small raj within the country sup
8 Pinilation of	tended by the political agent for the south-west frontien Bengal. Its centre is in lat. 21° 53', long. 83° 5': its a
² Statistics of Native States.	is 399 square miles. The effect of a rebellion some years
	176

is to render the country a desert; but it was expected to prove under the rajah of Ryegurh, the south-western part of hose raj it adjoins, and by whom it is now held. Its annual lue has been estimated at about 10,000 rupees, The tribute The population is a timated at about 18,000.3 * Parliamentary 320 rupees. urgurh, the principal place, is in lat. 22° 1', long. \$3° 9'. BURHAMPORE 1 * in the British district of Moorshed- 1 E.I.C. Ms. Doc. ad, under the heutenant-governorship of the Lower Pronces of Bengal, a town situate on the left bank of the river hagruttee, a great offset of the Ganges, and on the route om Calcutta to Moorshedabad. The surrounding country is revolutions of level alluvial soil, yielding a very luxuriant and most tropical growth of timber and herbaceous vegetation. he depressed and moist site, however, reasoned it extremely ahealthy,², and the prevalence of dreadful : A ' y wi , pain- Roberts, Scenes illy brought to view by the extent and crowden state of the Madostan, 4. 80, uropean burial-groundt. Among the endencic diseases, chora especially pretailed. . Hence the station was regarded with "est apprehension and dislike" by the se consigned to it by the sei gai Mil. tigencies if the civil or military service. Latterly, how over, 100. mitary measures have been introduced with so high a de give 14 9 Acril, 1851. I success, that the climate of the station, so f r from pr Jug aneful to the troops now located there, it reported to be scond to none in Bengal for salubrity.4 Nature and set 414.2 sue, ave combined to give this place an exterior within y re perts ttractive. Stably houses arise in conventant spots in the s Roberts at eighbourhood, for the accommodation of these whose residence supre, 84 artakes of the character of permanence, and the station n air of granceur and reportance. This place 's the seat of he civil establishment, consisting of the usus? European and ative functionaries The want of a well-conducted public eminary in this town has long been felt;; and a project is on lot to establish a college of the same character as those of Lishnaghur and Hooghly. The military canto . nts com- Priored of India mand the notice of the traveller. "The guare, quare, a source, 1858, spacious quadrangle, inclosing an excellent parade-ground, is 7 Roberts, at particularly striking;" and the quarters of the European officers Bacon, First Im-

* Burhampoor of Rennell ; Berhampoor of Hamilton.

+ George Thomes, the military adventurer who made himself master of 1 Memoirs of the province of Hurmana, 18 interred here."

177

Retarn, 1851.

pressions, 1, 247.

Thomas, 243,

are handsome edifices, built of brick, and stuccoed, and forming ranges of considerable extent. In the arrangements of the Bengal army, this place is included within the presidery division, and usually is occupied by a body of infantry at ! . detail of artillery. Distance N. from Calcutta by land 113 miles, by water 161; from Moorshedabad, S., five miles. Lat. 24° 5', long. 88° 17'.

EURHAMPOOREE.-- A town in the native state of Ecrar.

BURHIAH, in the kingdom of Oude, a village on the route

or territories of the rajah of Nagpore, distant S.E. from

from Sectapoor cantonment to that of Shaliehanpoor, 45 noles?

NW if the former 17 E. of the latter. It has water from wells, and supplies may be obtained after due notice. The surrounding country is level, and in general grassy, with partial

BURHIN, or BURHUL, in the British district of Gorack-

2 pore, lieutenant-governorship of the North-West Provinces, a town on the route from Atlengurh to Garuckyare cantonment,

Nagpore 60 miles. Lat. 20° 39', long. 79° 55'.

cultivation. Lat. 27° 50', long. 80° 14'.

E.I.C. Ms. Doc.

3 B.I C. Ms. Doe.

² Garden, Tables of Routes, 312.

BIC. Ms Doc.

"Garden, 1944 32 miles" N.E. of the foreger, 33 S.L. of the latt: " It has of Routes, 50. bazaar, and is situate on the left bank of the Gogra, nere a great

E.I.C. Ms. Doc.

E.I.C. Ma Doc.

26° 15', long. 83° 34'. BURHUD.-A town in the native size of Gwahor, or possessions of Scadia, distant N.E. from Gwalioe 31 miles Lat. 26° 28', long 78° 40'.

river running in one channel, and crossed by ferry. Lat

BURKAGURE, n the British district of Cho's Nagpoor, presidency of Bergal, a town on the route from Distarcebagh to Midnapoor, 46 miles S. of the former. "Lat, 23° 20', long-85° 19'.

BURKAIR, in the territory of Gravitor, or possessions of Scindia, a village on the route from try na to Mow, 28 miles? 8.W. of former, 157 N.Z. of latter. Water is abundant here, and supplier may be obtaine . Lat. 24° 17', long. 77° 9'.

BURKELL .- A town in the native state of Bors Samba, on the south-wes- frontier of Bengal, distant S.W. from Sumbulpoor 75 miles. Lat. 21°, long. 82° 59'.

BURKOT, in Gurhwal, a village on a ridge overhanging a torrent, which about two miles to the north-west falls into the Jumns on the left side. The scenery is of very great beauty. Skinner, 178

1 E.I.C. Ms. Doc. ² Garden, Tables of Routes, 180.

E.I.C. Ms. Doc.

E I.C. Ms. Doc. E I.C. Trigon. Surv. Jacquement. Voyage, 1v 64.

states that he visited nearly all the celebrated prospects skinner, Excurrope, considers them surpassed by those of this sequestered sions in Indus, . The rajah of Tirhee has a palace here, but in a style much As. Res Mil. 178 ariance with the noble character of the scenery. Lat. to Source of 17', long. 78° 17'.

URKUTUH, i. the British district of Muzuffurnugar, R.I.C. Ms. Doc. enant-governorship of the North-West Provinces, a villago or Routes, 219 he joute from Kurnoul to Meerut, and 47 miles S.E. of former. The road in this part of the route is good, the try wooded and well cultivated. Lat. 29° 15', long. B2'.

URLUHJUT, or BURLAH, in the Britsh district of ETG. Me Doc a furnugar, heutenant-governorshig of the Norta-West .nces, a village on the route from Kurnoul to Meerut, and nles S M. of the former. The road in this part of the route od, the country wooled and well cultivated. Lat. 23225', . 77° 25'.

UBMAH.1-An independent Lingdom, situate bet ween 'B.I.C. Me. Doc. ern II dia and China Previous to the year 1825 the mese dupire was one of considerable extent and import ; but, stripped sizes that period of some of its riches inces by the results of war, its territory now falls within moderate knuis and its power has become proport ately arcumscribed. It is bounded on the north by Assault Thilet, from which it is separated by the Himalayas; on east by Clina; on the south by to repeatly-acquired British province of Pegu, and on the wear in maintain ranges dividing it from Arra an, Tipperan, and Ast. neepore. If extends from lat. 19° 24 to 28° 15', and 2000 long. 93° 2' to 100° 40', measuring \$10 rilles in length from north to south, and 420 in its group out breadth; and con sine an area of 96,000 square miles . Little more than a vague guess can be made of the number of the inhibitants. According to Mr. Crawfurd's estimate of twenty-ivo2 to the sqr we mile, the " crawfurd, Empopulation would scarcely exceed 2,000,000, it appears to be bassy to Ava, 486. chiefly concentrated on the banks of the Irawa ldy, where the principal towns are built.

Jumna.

Garden, Tabl

Conden, Tailes,

The general alope of the surface of the country is to the south, as indicated by the des ent of its rivers. The Irawaddy, deriving its source from the sawy range of the Himalayas, in

x 2

hat. 28° 5', long. 97° 58', and flowing in a direction for the ; part due south, nearly bisects the Burmese territory, 1 crosses into the British district of Pegu at some destance a the town of Prome. In its course it flows by the tow . Ummerapoora, and a few miles below passes the city of From this point it bends to the westward, and upon result strunginal direction, it receives on the right side its great flucut the Khyendwen, flowing also from the north. The' remaining river of any magnitude is the Salwein, which had origin in the same range of mountains as the Iras addvin flowing in a direction parallel to that river, but more to eastward, enters the British territory in nearly the same tude, after a course of equal length. The physial aspe the territory from its southern frontier to the lat and of a capital is characterized by unevenness and general eleval and reyond this, to its parthern hmit, it is depoindly m tainous. The plains, howe or, and more especially the vs near the rivers, are remarkably fruitful. The principal, ducts⁸ are wheat, rice, su rai-cane, tobacco, indigo, and col Tea is cultivated on the hills by the mountain tribes. 1 ticulture is almost wholly neglected among the Buru Green vegetables form a considerable portion of their + but these for the most part are collected from the for and marshes, and are not the result of cultivition. The sea are regular; and although the heat which immediately preo the rains be intense, it is of brief duration. Of the get salubrity of the climate, the best underce perhaps is and in the vigour and activity of the natives.

Our requaintance with the fores' productions of Burmanot proportioned to 'he importance' of the subject. And them teak holds a distinguished place'; and the tracts coy by this timber are unqua tionably the most extensive of in India. The mimory extecha, a tree rising to the beigh thirty or forty feet, is wakely disseminated, and yields the s known as the catecha, or terra Japonica. Burmah, as might be expected from its mountainous racter, abounds in mineral wealth. Gold is discovered in beds of streams descending from the Himalayas.' Silver-m are wrought in one place in the eastern territory of Lao.

³ Symes, Embasey, 448.

are wrought in one place in the eastern territory of Lao, the inferior minerals, —iron, tin, lead, antimony, and others,-

met with in abun lance, more particularly on the eastern frouher towards China. Quarries of statuary marble are worked in he neighbourhood of Ummerapoora. Traces of coal have been discovered on the banks of the Iraw addy, in the vicinity of the petroleum-wells of Renan-gyaong. Precious stones, consisting of the sapphire and ruby species, abound; and so highly are they esteemed, that the ownership of the mines appears to constitute the chief glory of the sovereign. When Colonel Burney was the resident in Ava, official communications were addressed to him under the authority of the "Founder of the great golden city of precious stones, the possessor of mines of gold, silver, rubies, amber, and noble serpentine."⁴

In a country much of which still Pemains to be brought Burmah, 471. under the dominion of man; wild animals may be expected to be numerous. The most remarkable are the elepha., t, rhinoceros, tiger, spotted topard, and several species of w", cat. It is worthy of notice, that while the feline species abounds, none of the canine family, so frequent in the neighbouring country of Hindostan, are, so far as we are requainted, to be met with in Burmah." According to Crawfurd, "there are neither wolves, jachals, foxes, nor hysenss; and this zoological feature is said to evtend to all the countries of tropical Asia lying east of Bengel.'s Of domestic quadrupeds, the chief a Grawfurd, at are the ox, buffa'r, and 'torse. The latter rarely exceeds evera, 456. thrteen hands in fueight ; his chief use is for the saddle, being rarely evolved for draught of as a beast of burthers The camel is unknown.

That so rude a people should have made little progress in the useful arts, can excite no surplise. The manufacturies of the country are restricted a articles required for homo-consumption, and few find their v .y to foleign markets. Cotton and silk goods are worked at Ummerapoora and Ava, as are also coarse species of pottery and built of; and if to these be added gold and silver graments of rov's fabrication, the list of Burmese manufactures may be considered as nearly complete.

Passing to the religion of the country, it may be noticed that the Burmese, though Hindoos, are not Brahmins, but Bhuddusts . Their government is d. q one, and their laws? like their religion, are Hundoo,

A degree of uncertainty hangs over the precise period of the 7 1b. 304.

4 Mason, on Productions of

- As Res. vi 163 -Buchanan on Religion and Lit.

arrival of the British in Burmah. It seems, however, to have been of early date, as at the commencement of the seventeenth century certain agents of the East-India Company were included in the general es dision of Europeans from Ave. The edict of banishment did not, however, extend to the prohibition of commercial relations, its object being simply the deportation from the country of foreign residents; and trade continued to be carried on as usual by British ships with the principal ports of Burmah. In 1687 the British took possessiou of the island of Negraia, situate at the mouth of the western branch of the Irawaddy. Hitherto British intercourse with Burmah was purely of a commercial character; and such continued to be the case for seventy years later. Towards the close of this interval, a civil war had broken out between the Burmess and the Peguers, which in 1~52 terminated in favour of the latter; but their yoke was of brief duration, and the Burmese, under their chief Alompra, succeeded in recovering their pointcal independence. Alompra a success according to cotemporary authority, was promited through the covert assistance of the British factory at the entrance of the Irawaddy; and the sel sequent cession of I grais to the British, together with the trant of a piece of land at Bassein for the purposes of a factory, affurd plausible grounds for accrediting the runder. . From the date of Alompra's triumph over the Pegnera, wery enterprise of the Burmese, for the space of more than will a century, aprilars to have been crowned with success. Sum, feit the forms of their arms in 1766. Formilable invasions of their territory by the Chinese in the three following years were tramphantly repulsed. Arracan merged into the empire in 1783. Ten years lairs they extorted freid the bian se the cession of the whole coast of Tenasserine, a. & the hmits of the empire were aibsequently extended by ne annexation of Munneepore and Assam. ٤¥ 45.4

About the year \$754, a party of Mugh robbers from Arracan taking refuge in the adjourne British province of Chittagong, a military force was sent by the Businese across the frontier, in pursuit of the fugitives, w hout my reference to the British government. A detachment under General Erskine forthwith proceeded to Chittagong, to repel the irruption into the British 182

erritories; and upon an amicable arrangement between the seneral and the Burmese commander, the troops of the latter vere withdrawn. On the retirement of the aggressors, the igitive robbers were secured by the Birtish authorities, tried, ound guilty, and delivered over to the Burmese. The act was stributed by the latter to timility. It was followed up, on he part of the British, by successive missions, in the 's pe of obtaining political and commercial advantages; but in each instance the British reprisentative expenenced funnil atmg weglect or studied insult, and no beneficial, results ensued.

In 1811 a Mugh chief, named Khynberring, who, it appears, ad fled into Chutagong upon the subjugation of his country by the Burmese, collected a number of followers, and invaded Arracan, with the intention of expelling the Burmese from hat province. He was joined on his arrival by several of his countrymen, who readily seized an opportunity to avenge hemselves upon their conquerors for the tyranny and oppresyou which they had experienced from them. Success for a short time attended their efforts. They were, however, in the and completely defined, and compelled again to seek refuge in Chittagong. The gruption the Burmese believed to have been instigated and supported by the British. In order to remove the suspicion, another mission was determined on, and Captain Canning was deputed to Ava to short on lanation. The embasey, like those which had precoded it. vis exposed to insult and danger; and having experimental much perturbelious treatment from the authorities as Languon, sas consciled to return without reaching its destination. Khynberring, still continued at large, and the refusal to deliver up the c'ast and his associates to the Burmese, incersed the latter, and was the means. of aggravating the unfriendly relations between the people and the British. At length a formal de maid was preferred by the Burmese rajah of Ramree for the surrender of the Mugh fugitives. A reply was addressed to the Burmess sovereign, based upon the principle resintained by the British government, of refusing to deliver up those who had sought its protection. In a few months a second letter was received, demanding the cession of the elephant-grounds of Ramoo, topother with Chittagong, Moorshedabad, and Dacca, stated to be Burmese dependencies; and the demand was accompanied by a threat

to commence hostilities, if the claim were not complied with. An answer was returned to the Burmese sovereign, to the effect that the Governor-General regarded the letter as an unauthorized act on the part of the rajah of Ramree, and trusted that such an urwarranted proceeding would receive the punicht ent it merited. - This communication remained would ed, and thus matters Asted. At this period Assam because the scene of civil discussion; and the Burmese, interfering on behalf of one of the car idates for power, succeeded in placing him on the throne. It was not intended, however, that he should permanently occupy this posit on, and he was shortly after deposed by Lis former apporters, who set up one of their own chiefs in his place. The Burmese dus became neighbours to the British on the nothern as well as on the southern frontier; and availing themselves of their favourable position, committed several acts of aggression on villages within the British territory., Upon explanation and satisfaction for these outlages being demanded, the Burinese government affirmed that the villages had been attacked by mistake. But aggression w.a., not restricted to the territoria the Burmese had been grant ally encouching on the frontier of Chiltagong, and hed claime I jungles which were frequented by British elephant-hunters : any of whom had been detained on the pretence that they were trespassing on Lurmese territory. Among other instances of outrage and treachery practised by this nation, was an assar's upon a Mugh boat proceeding to the island of Shahpooree, laden with rice; the crew of which were killed. It was considered necessary, in consequence, slightly to increase the guard on the island. Its withdrawal, and the surrender of the island, were wrthwith demanded by the governor of Agrican; and the requisition being followed up by the despatch of 1,000 troops under the rajah of Ramree, the place was attacked and captured on the 21th September, 1823, three of the thirteen men who composed the guard stationed on the island being killed. It was at the same time intimated, it's my attempt on the part of the British to retake the, i.d. ad would be resented by attacking the cities of Moorshedabad and Dacca. The island was, notwithstanding, shortly again occupied by the British; and upon the occur-

mce of further acts of encroachments and outrage by the urmese, the British government, in February, 1824, declared ar. In March e 'arge force, which had been despatched from ie presidencies of Bengal and Madras, reached the Burmese minions, under the command of Sir Archibald Campbell. his officer commenced operations or the Rangoon river, and ok possession of the town of that name on the 12th May. e afterwards attacked and a duced the principal forts at the touth of the Irawaddy. In January of the following year a Free of 11,000 men was assembled in Chittagong, under the mmand of General Morrison. Its first object was to be the duction of the povince of Arracan; after which it was tended to form a junction with the army of Sir Archibald smpbell on the Irawaudy. One of these objects was a comished by the capture of the capital, and the occupation of e entire province of Arracan; but the junction with the an army was frustrated by the impracticability of crossing e Yoomadoung Mountains, the Aerg route being then un-10wn to the British. In the early part of May the rains set , and with them commons d a season of sickness, privation, id distress. Let er and dysentery finke out to an alarming stent, and many, both afficers and men, who had escaped the word of the enemy, were struck down by durase. At kauth he maladies which had afflicted the troops became universal, nd it was evident that the only chears of preventing the whole force from fall ug a sacrifer to the climate was to withlraw it from the pectulerous induence so which it was subpected. A few divisions were readily transferred to more alubrious situations on the islands of Cheduba, Ramiree, and Sandoway, and the remainder of the troops were recalled to Calcutta.

In the mean time Sir Archibald Campbell, who had been twice disappointed in the hope of bringing affairs to an amicable and satisfactory termination, was prosecuting the war with vigour. He had taken possession of Prome. Mellore had been carried by force; and several brilliant and successful exploits were achieved under circumstances of $g \approx$ difficulty and discouragement. The Burmese proved by no means contemptible enemies; it was only when beaten at every point that they became alarmed for the safety of their capital, which

the British army was rapidly approaching; and under the influence of this feeling they at length consented to terms of peace. A treaty was concluded at Yandaboo on the 26th of February, 1826, in which, among other stipulations, it was provided that the coast of Tenasserim, together with the produce of Arracan, and its dependencies to islands of Rampo, Choduba, and Sandoway, which find, been conquered by the British, should be retained by them; that the barry of Ara should renounce all clauns upon the principality of Ara and the adjoining states of Cachar, Jyntea, and Munnee; ore, and that an accredited minister from each nation should reside if the court of the other.

Amicable relations being thus restored betaken the two sountries, a British resident was deputed to the Court of Ay. No indisposition appears to have been manifed it on the part of the Burmese to the maintenance of these in ally arrangements during the reign of the king by whom the treaty be been ratified; but in 1837 this potentate was deposed, and his brother, Prince Therawaddi, usurped the taceae. The in monarch evinced great repugnance to the residence of a British officer at his court ; and is deference to the reval prejudice, for British minister obtained the permission of his government's "...nuve to Bargoon. But the change of locality effected a a' fation in the unfrier lly conduce of the king, and it we mately determined altogether to withdraw the Britis r . . Jone, from Burmah. This took place in 1840. Tuel. were later, intelligence reached Cal. Are that the commander of two British vessels Lad been exposed to certain unwarrant able and oppressive acts by order of the governor of Rangem and Comr . dore Laubert was deputed to the place to denan Thoy reparation for the injuries which had been sustained. Burm - o suthorities met the requisition by a refusal of compensation, accompanied by marked indignities towards the British officers; whereupon Commodore Lambert placed the principal ports in a state of blockade, and returned to Calcutta. There was now little room for hesitation in choosing the course which the British government ought to pursue. The question. was, whether it should abandon its subjects and acknowledge its inability to protect thom, or seek redress by force of arms! and there can be no doubt that it decided rightly in preferring 198

1. latter branch of the alternative. It was determined, howr, not to have recourse to war except in the last resort, and y when all other means for the peaceable arrangement of sting differences had been tried and failed. Accordingly, the i matum of the British government was formally laid before l governor of Rango-n, in which compliance with three cont one was declared indispensal le to the preservation of peace if transmission of an apology for the insult offered to the f tish officers acting under Commodore Lambert; prompt giment of the sum of 950l. as compensation to the comdiders of the two British vessels whose rights had been a laged; and the reception of a British agent under the : visicias of the existing treaty. These terms being rejected, 7 was declared. This took place in 1852, and ho want of of rgy was evinced in its effective prosecution. Early in April 4 roban fell an easy conquest. The storming of Rangoon, ich occurred a few days later, afforded a better opportunity the display of British valour; but its capture was not without considerable low both of officers and men. Assein was the next in such a in of the Burmese towns d ich fell to the arms of the Britsh, and with Rangoon and : artaban constituted an excellent base for future operations. o ome followed, falling into the hands of the British almost shout subjecting the 1 to the necessity of an effort. The by of Pegu, previously taken and abandoped, was a second ne occupied, and with more permanent success A deamined attempt on the part of the Barmese was made to scover it once more ; but'it was met by the officer in command Major Hul, of the Madras fusiliers) with a paron of decision nd skill which eached him to maintain it, acugh "ader great lifficulties, until relief arrived. The haver portion of the Burmese tarritories was new actually in the hands of the British, and the formal annexation of the conquest was announced in the following proclamation :---

"The court of Ava having refused to make amends for the injuries and insults which British subjects had suffered at the hands of its servants, the Governor-General of India in Council resolved to exact reparation by force of arms.

. "The forts and cities upon the coast were forthwith attacked and captured; the Burman forces have been dispersed

wherever they have been met; and the province of Γ_{ega} .ef in the occupation of British troops.

"The just and moderate demands of the governme of India have been rejected by the king; the antice of or in that has been afforded him for repairing the i any dis w done, has been disregarded; and the konely submatice on, at alone could have been effectuate to prove at the discrembe dis of his kingdom, is still withheld.

"Wherefore, in compensation for the past, and for security in the future, the Governor-General in Count is a resolved, and hereby proclaims, that the province of Paris now, and shall be henceforth, a portion of the British territion in the East.

"Such Burman troops as may still remain with in the painted shall be driven out; civil government shall munedus be established; and officers shall be appointed to administ the affairs of the several districts.

"The Governor-General in Council hereby calls on the field babitants of Fegu to submit themselves to the authorit modito confide securely in the protection of the British govern size whose power they have seen to be irresistible, and whore the solumarised by justice and beneficence.

" the Governor-General in Souncil, having exacts that the reparation he deems sufficient, derive no further conque in Burmah, and is willing to consent that hey drive should be.

But if the king of Ava shall full to renew his f with relations of friendship with the Britsel, government, and for shall recklessly seek to dispute it: with provening of a province it has now declared to be its ewn, it e Govern General in Council will again put for the two power had diand will visit with full retribution as prosecons which if my be persusted in, must of necessity if so the total subversation to the Burman state, and to the cuit and excle of the kin talhis race."

The ruler of Ata declined acceding to any formal \$ (1, and though professing to abstain from active hostilities are generally believed that the continued irruptions of the Bu eto into the British territory, and their barbarous treatmetof the inhabitants, receive the countenance and support a line majesty.

URMIOK .-- A town in the native state of Sikhim, distant B.I.C. Ms. Doc. I from Darjeeling 19 miles. Lat. 27° 10', long. 88° 34'. ; URNAH 1-A small river rising in the British district of 1 E.I.C. Ms. Doc. t habad, about 13 miles E. of the city of that name, and Bengal and Agra it. 25° 23', long 82° 8'. It takes a north-easterly course ii. part i. 369, 370. I agh the district for about twenty-five miles, when, turning ch-east, it for fifty miles forms the boundary between the x licts of Mirzapore and Jounpore; continuing its course in a same direction, it enters the district of Benares, through is the it flows for thirty miles, passing the cantonment² of ² Garden, Tables " Routes, 30. I foul, and alw.g the north side of the city of Benares, and " [into the Ganges on the left side, in lat. 25° 18', long. 83° 7'; total length of course being about 105 miles. During the r jodical rains it 18 navigables for boats of considerable ' Nongal and Agra Guide, ut mapra, . . t bage. 170. URNAH, in the British district of Furruckabad, lieute- BI.C. Me. Doc. t governorship of the North-West Provinces, a town on the al ; bank of the Kaley Nuddee, 33 miles W. of Furruckabad. 'Tt. 27° 26', long 79° 2'. BURNAWA, in the British district of Meerut, lieutenant- E.IC. Ms. Doc. reprint fernorship of Agra, presidency of Bengal, a town, the principlace of the pergunnah of the same name, on the right bank the Hinden. Lat. 29° 7', long. 77° 29'. BURNUGGUR, 1 in Guzerat, or territory of the Guicowar, 'E.I.C. N. Doc. town 52 miles N. of the city of Ahmedabad. It has ...onscrable trade, conducted principally by wealthy Brai mins, of Frans. of Med. - hom many² reside here. Lat. "3° 48, Bomber, i 52-Population 12,000. 7 mg 72° 88'. "Gibson, Sketch BUROL .- A town in the native state of G willior, or pos- RIC. Me. Doc. " pssions of Scindia's family, distant N. fron. Oojein 40 miles. - Lat. 23° 44', long. 75 49' BURODA, 1 in the 3 1 - strict of the North-West Pro- 1 E.I.C. Ms. Doc. spinces, a village on the rot struct the city of Agra to Jeypore, ", and 11 miles" . V. of the further. The road in this part of the "Garden, Tables route is good, the country highly cultivated. Lat. 27° 8', of Routes, 1. long. 77° 55'. BUROOA, in the British district of Moradabad, lieute- E.I.C. Ms. Doc. ¹ nant-governorship of the North-West Provinces, a village on ' the route from Almora to the town of Moradabad, and 59 * miles N. of the latter. It is situate on the Dubha river, at 1:00

the northern frontier of the district, towards Kumaon 1 29° 21', long. 79° 12'. BUROONL 1, in the Rajpoot state of Joudpore, a vill Boileau, Rajwara, 147, 219, 228, on the route from the town of Joudpore to that of Aimi and 59 miles N.E. of the former. It contains 350 hour supplied with good water from a tank and four webs, and situate in an open grassy country: population 1,615 road in this part of the route is indifferent. Lat. 26°: ۰, long. 74° 4'. BAROREE, or BUROWA, 1 in the territory of Owahow B.I.O. Ms. Das. nessessions of Scindia's family, a town one wile to the W right of the route from the fort of Gwalior to Sugar; # malps² S. of former, 175 NeW, of latter. Lot 26° 8, k ⁹ Garden, Tubles of Routes, 23. 18° 10'. F.LC. Mr. Doc. BUROS,¹ in the British district of Matri lieutent -11 gevernorship of the North-West Provinces. • village n l et route from the city of Agra to for wourh, and 15 miles. 3 ² Garden, Tables of Rouses, S. the former. The road in this part of the r ate is goods is country well cultivated. Lat 27° 20', long. 75 6'. E I.O. Ms. Doc. BUROTA,¹ in Gurhwal, a village on the right bank of E.J.C. Trigon. Bhagirathi, as the Ganges is called in the enjoy r part of the Surv. course. It is situate eighty feet² above the struch, in a ct in 2 As. Res. zi 472 Raper, Surv. of try cultivated to a considerable extent, especially for oplin the Ganges, Lat. 30° 36', long. 78° 23'. BUROTI.-See BANMOWTEE. BU ROULUH, in the British district of Goorgaon, he is BIC Maind nant vernorship of the North-Well Provinces, a village u _wute from Delhi to Muttre, and #5 miles² S. of # ² Garden, Tables of Routes, 149. またり former. The road in this part of the inte is good. 28° 5', long. 77° 25'. BUROUN,1 in the British d sure t of Furruckabad, 1 1-* E.I.C. Ms. Doc. t-mant-governorship of the North-Wast Provinces, a villag # the route from the cantonment of Aligurh to that of Ful ## ² Garden, Tables gurh, and eight miles² N.W. of the latter. It has water \$ 95 c of Routes, 40. wells; but supplies for troops must be collected from ad neighbourhood. The road in this part of the route is h tr and bad for carts; the country open and partially cultur vi. Lat. 27° 25', long. 79° 80'. BUROUR, or BURHOUL,¹ in the territory of Out 4 I B.I.C. Ms. Doc. ² Garden, Tables village on the route from Bareilly to Sectapoor, 71 a ma of Routes, 88, 284. 190

of the former, 34 NW. of the latter. Water is plentiful is and supplies are procurable. The road in this part of) joute is rather good, the country open and cultivated. i 27° 50', long. 80° 24'. WROUR, or BUROURAH, in the British district of Garden, Tables of Routes, 5. tilly, heutenant-governorship of the North-West Proc. is, a village on the route from the city of Agra to Bareilly, 1 17 miles S.W. of the latter. It is situate in a level, fertile, i watered, as d well-cultivated country. Lat. 28° 12', long. : io. ł × " UROUT,1 in the British district of Allahabad, lieutenaut. ' LIC. Ms. Doc. vi morship of the North-West Provinces, a village on the . i from the city of Allahabad to Benares, and 28 miles2 " Garden, Tables if the former. The road in this part of the route is excel- of Koutes, 30. e in dry weather, but much cut up in rains ; the country, Travels in India, is the is level and low, being then swampy.4 Lat. 25° 21', "Tieffenthaler, 4 r 82° 15'. BUROUTH, in the British district of B'cerut, lieutenant. I E.L.C. Ms. Doc. s ernorship of the North-West Provinces, a town the prin-- al place of the pergunnah of the same name. It contains a " vulation of 12,350" Lat. 29° 6', long. 77° 20'. J BUROUTUR, in the British district of Paneeput, lienter EIC. Ms Dec. t-governorship of the North-West Provinces, a village on Garden, Twine p route from the sty of Delhi to Kurnoul, and 20 miles Bar, Cabut and W. of the former. There is a good encamping-ground and ster is obtainable from wells ; but supplies are scanty !! Lat. , 1 5 54', long 77° 8'. BUROWLA, in the British district of Boolundshulans sutenant-governe ship of the North-West Provuces, a town in the route from Khasganj to Meerut, and 64 miles! S.E. of 'Garden, Tables the latter The road is this part of the route is good for car. of Routes, 176. ages; the country open, a i partially cultivated. Lat 25° 11', bng. 78° 10'. BUR PANEE A river rising in lat 25° 46', long. 92°, in Kyrim, one of the Cossya states. It flows in a north-easterly t direction for maty miles, principally through the British territory of Jynteah, shortly after leaving which, it wans northwest, and flows for twenty ailes to its junction, near Laha, . with the Kullung river, a considerable offset of the Brahy mapootra.

Beschreibung ve Hardåstan, 1. 171.

2 Statistics of N W Prov 55. the Panysta 6

191 .

E.I C. Ms. Doc.	BURPETA, in the British district of Commun. 14
	Assam, presidency of Bengal, a town 12 miles S E of F u
	in Bhotan, 40 miles W of Growhatty. Lat. 26° 18', ing! E
E.I C. Ms. Doc.	BURPOONA, or BURREYPOORA, in the Bir Ha i
	of Etawa, heutenant-governorship of Agra, a war the i
	cipal place of the pergunnah of the same name int 4 ;
	long. 78° 58'.
E.I.C. Ms. Dos.	BURPOORA, in the jaghire of Ratupoc, lievel ;
	governorship of the North-West Provinces, a town
	north-eastern route from the city of Rangesor to Nugur
	nine miles N. of the former. Lat. 28° 55', "up 7 " 5'.
B.I C Ms. Doc.	BUBRABOOM, in the British district of the same
	presidency of Bengal, a town 48 miles W. / Bancoq
	rules N.W. of Midnapoor. Lat. 23° 4', lout 56' 24'.
E.I.C Ms. Doc.	BURRA CHACHUR, in Sinde, a threat village
Date An Dom	the route from Hyderabad to Schwan, and 62 miles
	of the former place. It has hege mo ne, in ho
	which are numerous tombs. The road is gow, there is
	for encampment, and an abundant supply of ester The
	is situate in a well-cultivated country, on a t at water
	discharging itself into the Indus a mile to the cut.
	26' 10', long. 68° 6'.
	BURRABOOM.—See BARRABHOOM.
7. E.I.C Ma Doc.	BURRAGAON, in the Bruish dust-let of Arma, he at
ALTO ALL DOG	s remorship of the North-West Provinces, a town on the
	and of the Jumna, 42 miles S.L. of the c.ty of Agan.
*	'0' 59', long 78° 42'.
	-LULRA GURRAWARRA, in the Istish territi
	Saugor and Nerbadds, 1. utenant-governet sup of the P
•	West Provinces, a town 76 miles W. (f. abbulpoor, 71
	E. of Hoosungabad. Lat 22° 75', long 7e 50'.
* E.I.C. Ms. Doc.	BURRA LAMBA, in the Rapour state of Jeypour, *
³ Oarden, Tables	on the route from Nusserabad to G valuer, 29 miles
of Routes, 297.	former, 212 W of latter. It is of ~onsiderable size, :
	surrounded by a mud wall and d tch. Lat. 26° 20', m.
×	5.º 14. · ·
Journ, As. Soc.	BURRANA river in Sinde, which takes its rive the
1840, p. 910- De la Hoste, Rep.	Keeltar Mountains, in lat. 25° 56', long. 67° 45', and, 14
on Western Sinds. B.I.C. Ms. Doc.	south-easterly course of sixty-five miles, fulls into the dun
	Lat. 25° 14', long. 68° 21', -In the upper part of its cot # 1
	192 💱

ς.

alled the Dhurwal. For a mile before its confluence with . Indus it has a large body of ~ i'er JURRAPUDDA .--- A town is the native state of Mohur- ELC. Ms. Doc. sige, one of the Cuttack mehals, under the political superimdence of the government of India, distant N.W. from • asore 35 miles. Lat. 21° 59', long. 86° 48' UBREE MUTIANA, in the British district of Shalip- Garden, Tables of Routes, 84. is poor, heutenant-governorship of the North-West Provinces, Murdy, Sketches H hall town on the route from Bireilly to the cantonment of in India H.SI. d tehgurh, and 38 miles S E. of the former. It has a bazaar, . water and supplies for forces may be obtained in abuike. The road in this part of the route is good; the count open, level, and well cult rated. Lat. 27° 53', long. 1'45'. 1 "BURRE . POORUH .- See BUBPOORA BURRISOL, in the Bright district of Backergu *je, press- R LC. Ms. Doc. : icy of Bengal, a town situate on the right bark of a large uset of the Ganges, with which it also communicates by ans of a channel called the Chitagong Passage, distant I miles N. . f. Backergunje, 82 miles S.E. of Jessore. It is is seat of the civil establishment of the district, which, in D1, was removed to this place from the town of Backerinie Lat. 22 41', long. 90° 23' .. BURROD .- A town in its Rappoot state of Kotah, distant EIC. No. Doe. E. from Kotah 40 viles. Lat. 25° 21', long 76° 28' 1 BURROUNDA .--- Sec BEROUNDA. BURSANA, in the Brush district of Muttra, Louter - 2 EIC. M. Doc. a bvernorship of the North-West Previnces, a town on the " bute by way of Kosy from Delhi to Decg, and 14 miles N of i he latter. Lat 27° 34, lorg 77° 26', BURSANKER, in the raj of Burrounda, in Brandslound, a' I E.I.C. Me. Doc. * that or pass on the route from Banda to Rews, 43 miles2 * Garden, Tables SE of the former, 63 N W. of the latter 21.0 route here of Rontes, 80. * passes from the plains of lundelcund to the ristenu or the a summit of the hills s and by Franklin the Bindachs Rang ?. : Lat 24° 56', lon z 80° 36'. 1 BURSER or BURSAK, in the British district of Allygurh, A lieutenant-governorship of the North-West Provinces, a village f on the route from the city of Agra to Allygurh cantonment, and 20 miles 1 S. of the latter. The road in this part of the of Ro. 193 0

BUR

route is good, the country well cultivated. Lat. 27° 40', long 78° 8'.

BURSOOAH, in the British district Budaon, lieutenantgovernorship of the North-West Provinces, a village on the route from the city of Agra to Bareilly, and 41 miles S.W. of The road in this part of the route is good; the the latter. country partially cultivated, but in some places overrun with jungle. Lat. 28° 4', long 79° 5'.

1 E.I.C. Ms. Doc.

ł,

Garden, Tables of Routes, 5.

2 Survey of Eastern India, ii. \$64. 2

BURUJ.¹ in the British district of Goruckpore, lieutenantgovernorship of the North-West Provinces, a small town near the bouth-eastern frontier towards the British district of Sarun According to Buchanan,² it contains 200 houses, an amount which would assign it a population of 1,200 persons. Distant S.K. from Goruckpore cantonment 40 miles Lat. 26° 16'. long. 83° 43'.

EIC. Ma. Doc.

E.I.C. Ms. Luc.

1 Pol Disp. 10 India, dated 4 Aug. 1841.

UURWALLA, in the British district of Ahmenabad, presidency of Bombay, a town on the lift bank of the Oolowtee river, 79 miles S.W. of Ahmedslad. Lat. ?' 12, long. 71° 50'.

BURWALLA, in the British district of Harreaua, lieutenant-governorship of the North-West Provinces a town the r in 'pal place of the pergranah of the same new a, L. tant N. A Hansee 20 miles. Lat. 29° 22', long. 75° 57'.

EURWANEE,1 in the province of Nimer, territory of Malwa, a hilly district, the patrimony of a Bheel chief. Poliu ally it is under the superinten sonce of the Governoruneral's agent at Indore. This tract extends along the left. or south bank of the river Nerbudda, and is situate within the Sautpoora range of mountains. It her between lat. 21° 41' and 22° 9', long. 74° 29' and 75° 22'. Its length from east to west may be computed ut sixty miles, and its breadth from north to south at thirty. . Its area is about 1,380 square miles. The country abrunds in fine timber: it is well watered by mountain streems; but, notwithstanding this advantage, is only realially cultivated. The principality pays no tribute, and there are but few dependent thakoors or feudatories within its limits. The population is scanty. A small force (not exceeding seventy-five men, infantry and cavalry) is kept uf by the rajah, and the revenues of the country are estimated al 30,000 rupees, or 3,0007. per annum.² The chief town, which

2 E.I C. Ms. Doc. Statistics of Native States.

bears the same name with the district, is situate two miles from the south or left bank of the Nerbudda. It is surrounded by a double wall,³ with a ditch to the outer one. Lat. 22° 5', ³ Malcolm, long. 75°.

BURWANNUGUR, in the British district of Choia Nag- EIC. Ms. Doc. poor, presidency of Bengal a town on the route from Odeipoor to Lohadugga, 36 miles S.W of the latter Lat 23° 9', long 84° 19'.

BURWAY .- A town in the native state of Gwalior, or EIC M. Doc. possessions of Scindia's family, distan' S.E. from Mhow 39 miles. Lat 22 '13, long. 76° 7'

BURWUR SAGAR,1* in Bundelein i, a own with IFIC M. Doc. bazaar on the route from Bande > Gwahor, 12, m 1082 W of Ble and Recolformer, 83 % H of latter It is stuate at the base of a long lervons, 1 287. and high 1 sige of rocks, on the extremity of which is a p ?- of Routes, 74. turesque oly fort" overlooking the town. East of this is a jhil or small lake, about two noles long and one and a half statches, n 111. wide. In the middle are two rocky wood ' isless of st kingly 10.36. picturesque appearance. This piece of stater . Corned by closing up the lower gorge of an extensive valley by a mound of masonry setty feet broad and a nule in longth, having several ghats or hights of steps to the water s edge It abounds vith fine fish,⁴ and a stream which flows from it extensively diffuses 4.1 effentituler, the benefits of irrigation Lat 25° 23', log 78° 'S'

BUSAI, or BUSSYE in the British dir et of Agra, hev- EIC Ms Doc. tenant-governorship of the North-West Provinces, a or your the route from Agra to Etawah, 40 miles I of the former Bussai has a population of 12,754 Lat. 27° 5', long. 78° 9'.

BUSALEE, in t^{\prime} Peshawur division of the Punjab, a ELC Ms Doc. town situated on the out from Wa cerabad to Rusul Pind, 16 miles 8 of the latter I t 3° 27', have 75' e'

BUSADO .-- A town in the Rappoot 3 ... ; Shekawutee, EIC Ms Doc. distant N W. from Jhoong noo 22 miles Lar _s° 14', long. 75° 11'.

"BUSEE, in the British district of Boolundshuhur, heutes EIC Ms. Doc. mant-governorship of the North-West Provinces, a town on

Central India, 11 485.

² G irden, Tables

3 Mundy,

Beccireibung von Hindustan, i. 158.

of Journey from Area to Oujem.

^{*** **} So called from a revulet named the Barwa, which runs past it, and As. Res. vi. 23 in subankment is made to form a very large pond at the back of the fort -Hunter, Narrat of castle."

the right bank of the Ganges, E. of Delhi 60 miles. Lat 28° 36', long. 78° 15'.

E I Q. Ms. Doc.

BUSEENAGUR.—A town in the district of Singboom 44 the south-west frontier of Bengal, distant N.W. from Charles 40 miles. Let. 22° 49', long. 85° 11'.

E.I.C Ms. Doc.

¹ E.I.C. Ma. Doc.

² Garden, Tables of Routes, 50.

¹ E I C. Trigon. Surv. Gerard, Koonawar, 81. Lloyd and Gerard, Tonrs 13 Himakaya B AI. Transarta R.w. As Suc. 5 Str.

Gerara, map or Koonawar.

⁹ Id. id.

BUSHEY, in the British territory of Saugor and Nerbuilda, heutenant-governorship of the North-West Provinces, a town on the right bank of the Johila river, 37 miles S.E. of Subagpoor. Lat. 22° 55', long. 81° 47'.

BUSKARLE,¹ in the territory of Oude, a town on the route frow Azımgurh to Faizabad, 34 miles² N.W. of the former, 52 S.E of the latter. Lat. 26° 25', long. 82° 45'.

BUSPA,1 a river in Koonaw ur, and a feeder of the Suflej, rises in Tartary, on the north-east declivity of the other runge of the Himskeya, in about lat. 31° 13', long. 78° 1: It 18 a f at stream, running smoothly dow . a romantic valler, bounded on the south-west by the outer range of the Hunalava, and on the north-sist by the huge Rubbing ran m. According to native tradition, this valley was to everly a lake; and present appearances render the statement probable. The channel of the river is wide, and the stream forms many islands of sand, and pebbles, overgrown with barberries and willow. The level ² - pa e of the valley is frequently almost a mile wide, and is leautifully laid out in fields, and diversified with groves of apricot, peach, and walnut trees. The mountains indoxing it on the north-cast and south-west are very abrupt, and for the most part formed of a bare rock. At Chethool bridge, about eighteen miles from the source, and where the elevation of the bed2 of the river is 11,275 feet above the eca, its width is sixty-six feet; at some bridges lower down, the width is found sevenly-seven to eighty-three feet. It recented numerous feeders on both the right and left side, and after a course of about forty-five miles in a north-westerly direction, fulls inte the Sutlej in lat. 31° 29', long. 73' 15', at an elevation of 5,94 feet' above the level of the sen. The valley of the Buspa i productive in grain and pulse. The vine, though successfull cultivated in parts farther north, does not bring its fruit ! maturity in this valley, in consequence of its position withit the limits of the periodical rains.

BUSSAHIR, in Northern India, a considerable hill stat ;

bounded on the north by the British district of Noiti, on the east by Chinese Tartary; on the south by Gurwhal, and on the west and south-west by various districts of the a 'incent hill states It is about ninety-five indes in length from north-east to southrest, and fifty-fivenules to breadth from south-east to north-west, has an area of about 3,000 square miles," and is situate between 1810. Trized 'at 30° 56'-32° 5', and long. 77° 34'-78° 52'. It is one of he most mountaincus and elevated countries in the world. Nirt, on the left bank of the Sutlej, 18 - 3087 feet, 2 Raien, on and Res av. 488 . the left bank of the Pabar, 4,932 fee" above the sea and -Gerard, on Climate of Subathu the foil bains of the reservery situat s at the points v here and Kokgerh. the rivers cross the frontier, are the lovest positions in the assi-Hodgson territory, most parts being from 7,000 to 12,000 host above and Herbert, Trigon Burey the sea. 7 be country, with resport to the very irregular slove of Himalays of its surface, has, in regard to its dra igo system, i wo gr it work. natural divisions,-that of the Sutley, and that of the Palar and Roopin, with they respective feeders. The Satlej flowing eastward from Claness Tartary, crosses the frontier in lat. 81° 50', long. 78° 41', at an elevation of the fact above the + 1d hounawar sea, and holds its ay generally south-westward through the territory for about unety, miles, to the frontier of Ka-doo, m lat. 31° 30', long 77° 45'. It they, before quitting the terntory of Busshur, sweeps along the north-western fronther in the same direction for about fifteen miles, to the vicinity of Nirt, in lat. 31 21 long 77° 36'. Thus the average fall of this vast torrest in this part of its course is above suit feet in the mile. Along the left or south-eastern ande of the Sutley, numerous val. ys give passage to its feeders generally flowing from source to calternes in a direction from southwast to The vallays on the north-western side have a north-west. similar direction; and the surrants which drain them, flowing from north-west to som hernet, discharge themselves into the It these last, the Lee6 or Spiti, 6 Lloyd and Sutley on the right side. draining the citensive viny of it sants name, is the print. Gerard, Tours in Humaleya, if. 147, cipal. 7 * This portion of Busshir, which, throu fout, with # As Bes. xv. 870 little exception, is merely a number of tremendous clasms -Herbert, on the amidst vast rocky mountains, swept by the Sutley and its sutlej.

* Herbert' states it to be of nearly equal size with the Suth j, Hutton, 1 Id R. 2 Journ. As. Soc. * Herbert' states it to be of nearly square months, when the streams of Beng. 1839, p. 947 that it is superior, except during the winter months, when the streams of Beng. 1839, p. 947

Surv

4 Gerard, Koona-

Map.

Kunawur.

 Journⁱ As Soc.
 Beng. 1839, p. 903
 Hutton, Journ.
 of a Tour through Kunswur.

⁹ E.I C. Trigon. Surv.

tributary torrents, is called Koonawur, and has, from its sublime scenery, its strongly-marked geological features, and the singular character of its population, excited and received to the very large extent the attention of travellers and of topol graphers. One⁸ of these describes the tract as a "stury and rugged mountain glen of unusual grandeur, with a broad and rapid forrent roaring and foaming as it rushes importantial along the bottom, over the fragments of rock which everywhere strew its bed; causing its waters to curl and rise in wave: which hurl the white spray on high, and give to the surface ... the stream the appearance of a ruffled sea. Sroad and ferti valley there is none, but in its place are frowning hills, risit high on either side from the alor's edge, clothed, ad the scar my, with tufts of a ssana should; while no a theorem 13. scene an air of stern and bold mag milcence, which . . . tf: to impress the traveller with an idea that some vast and un than usual beent has won the means of stemping in mat scape with anwoated grandene The banks and bed of ! 3 river are tookly strewed with rolled and waterword fragmet an of every size, from the public to the mass of mary pounds " weight, and seemingly brought down from great stances, a many of them evidently belong to formations which do a occur in these lower parts. Boulders of quarts, of C.1 um hornblande, and mica-slate, porphyritic gneiss, sienite, 1 sandstones, are heaped together in condusion along the tire to · course, whilst here sud there above the stream are vast bad f the same roll's stones subedded in easy z. . & bris." " ? ? district of Dussow, is un-west of Fionawur, , tends along a le" hank of the Sutley, and from at to the creats of the Hi lays, and of the Meral ka-Kaula, stretting in a south-west } . direction from that great range Though not without a " fertile valleys and slopes admitting cultivation, it is in gen at . very mountainous and rocky, the surface declining wit a steepness sofurtimes approaching the perpendicular, " In the height of betweet 17,000 and 18,000 feet," to the fa bank of the river, having an elevation of between 2,000 day 4,000 feet. The upper region is in many parts clothed th dense forests of oaks, rhododendrons, pines, and birth it few narrow, level, and fertile strips along the river prod \$4

BUSSAHIR.

xuriant vegetation' of intertropical character. The third ' Journ. As. Soc. eat natural division of Bus shir is Choara, or the valley of Beng 1859, p. 908 e Pabur, probably the most fortile" and best-cultivated tract to Kunawur. 9 Id 1849, p 364 the hill states. It a boux ed on the north-west by the --Geraid (Alex) oral-ka-Kanda, on the north by t e outer range of the Southat from inaliya: and on the east by the Changshill range ids in the lower parts produce two on ps year y, and both in degree of luxuriance and excellence no there surpassed. Lice the most important object of cultivation; but there are also undant crops of millet, wheat, barley, buckwheat, pulse, and culent vegetables. All are watered, with little cost or labour, r numerous rills flowing spontaneously down the sides of the countains, and falling into the Pabur The aspect of the r atry is returning and stried, from the soft and beaut fill senery of the lower parts of the var to the prevoltence muntanes covered with perennial snows.

The whole surface of Bulgahir, a wer lerful mass of mounains, deep villeys, er mous chill, and reakbourd glen. down shich thundering torrents shoot their course, has a general ise from the southern frontier to the Lorth ra ; close to which re situate some of the highest mountains in the world. About wenty-five miles north of the southern fratter,3 and about SELC M. Doc. lat. 31° 25', a . dge, 5" .. rally denominated the Outer H calaya, BIC. Trigon. rises over the left bank of the Sutlej, a al stretching is a direction a little south . . east, joins the mountains in the north, of stretches the alcostia-Kanda in a south-westerly is stion : and about have miles forther east, the Change " innge. parting from the and rid son the south side, run thy in a south-westerly direction ; the intervening spaces forming the fertile district of Chosri On the wata and north-east. the Outer Himalay+ descends with rat us steep declivity to the valley of the Busps, in Koonswur The highe ; pout of this range is at the eastern frontier, where a reak " oner the source 4 As Res. xiv. of the Buspa, and situate in lat 81° ; 8', long. 78' 36 aas the 320*-Hodgson great elevation of 21,178 feet above the sea, as . sertained Trigon Surv. of by the great trigonometrical survey of the Himala, as. The Himalaya, positions of several other peaks have been ascertained in the course of the same operations, and in many mstances the elevations. These are-

The Shipke.

BUSSAHIR.

	Lat.		Long.		Elivition.
1.	31° 14'	•• •••	79° 28'		19,481
2.	31° 1 7 ′	•• ••	78° 26'	• ••	19,512
3.	'.1° 16′	•• ••	78° 27'		19 51 2
4.	31° 19′		78° 22'		19,614
5.	31° 23'		78 6'	<i></i>	17,4_5
6	31° 23'		78° ,4'	•• ••• •	17,2°.1
7.	31° 24'		782 8'		17,307
8.	31° 25'	.	77° 58′		17,174
9.	31° 27'	···· ·· · <i>···</i> ·	77° 58'	, <i></i>	16,952
10.	81° 2 6'		77° 58'		17,011

This range is crossed by several passes, the po-tip of many so I the elevations of several of which, 'indocen ascerain i

÷		Lat. 2	Long	-1 4 / 30.
⁵ Gerard, Koons- war, 47	1. Sugla, ⁵ or Burr Kundi	1 13	78° 29′	18()
6 Id. 16.	2 Kanha" .	31° 15' L.	' 75° 25'	11 +7
⁷ 1d: 45.	a Su (st	JJ 16	78° 20′	. 16-11 ₁ -
· .	4. Bis. ga7		78° 21′ .	1
	5. 1 vabia?		78° 20′	16 મનું
	6. Bargh?		75° 19′ .	, 11 , 40 ₁ -
	7 Nultan?		-2° 13′ .	. L 11, .
	. & R. 10	31° 2	78° 10'	1 1-
8 ld 44.	& Gausuls	31° 21′ .	75° 8'	.14
	19. Niorung ⁸	31° 22′	78° 10' .	1. 5
⁹ Id. 43.	11. Gunas"	31° 2% .	78° ⊭	
	12. Burenda ⁹	372 24	. 78°	1.71
4 Id. 43.	13. Yusu ¹	31° 24′ .	78° 🐇	1-33
	14. Sundral	31° 24′	78° 2'	66
⁹ Id. 41.	15. Shatul ²	,31° 25′	77° 58'	. 55

A comp rise, of the latitudes and hungitudes in table with these in the preceding one will show the elevatic of the peaks, which respectively rise over the passes. The internee between the clarge nearest to each pass on the north. We that nearest the south side, is generally from eighteen + thenty miles. The transport of goods is effected by the lab stather

* This pass is two or three miles north-east of the peak I by us the preceding table, according to comparison of the respective state at Genard, and of Hodgson and Hertert.

BUSSATUR

Beyer i this range the "Gerard, Koonaman being, sheep,⁸ goats, or gularity, but aface of the course rises with great 1'us, · . Ruldung summerally to the northern frontier. it, rising on the nor of the valley of the Buspa, is ab ve 1,000 feet high; the "orkyool, on the north a stern frontier, above 22,000; and some ranges still further north are constured by Gerard to have an elevat of from 27,000 to + 1d 6, 141. 1000 feet. The use to the northward in the general surface This, the valley of the country extends beyond Bussah. 10 Spits, near the north-west frontier, 1 considered by Gerards and Res aven.) have an elevation of 17,000 feet; a d at a short distance some valey. est of that limit ha found Chamon is Lake, the greatest epression of the soil in that vicinity 15,0(*) feet, and the Ineral level of the country 16.000 het above the sea. 5 14 271. leibert, to whose unweared investig on and observations. well as to those of his follow-labour moderson, the world is plebted for so large a pyction of information respects ; the limalayan regions, gives the following description of Jussahir and of the opter ninous trade -" The tract limited ry the boundaries just particularized unit be described as altorether mountainor . A few in music and level spots, hardly to be called . I eys, are to bo format; but neither is their number or extent such as to render a qualification of this description necessor, In rugedness of feature it & the not yield, probably, to any country in the « old; and such is the firegular and confised appearance which the endless r blacations of its mount unit or is to sent, if at it is with collectly. the unpractised observer can persuad biniself the withing like order or regularity cap b deduced out of such a scening No continuous chain of elevation a can be distinguished chaos on a first and cursory view, ro gre + valleys, no table-lands, nothing, m.f. et, " lend a che to the development of the mountain-masks The aspect, from whatever 1 what the country be viewed, is that of an assemblage of elevated peaks irregularly and co fusedly heaped to ther. Here the snowy chain, though defined to a certain degree by a phenomenon so singular on a first view to the anhalitant of the plane country. loses on a nearer approach .11 character of continuity and regularity and appears under the same confused and irregular aspect which the lower elevations are observed to bear. In-201

wur, 47.

DSSA HTR

stead of a succession of paral' I and e vity of u south-east- to north-west, and rive ; out that regular array and reasing elevation, till. a ; in the farthest distance by the a soil - the only one continuous range of any extert of 1 12 curved line, which bends round the tra-1 - Indag north-east angle, with a north-west-org d. **3**0, V 1 gradually alters to a such-easterly one i HUU'. angle, and latterly due muth, just before it i Am Il : country. This range forms one of the bound. Alt the of the Sutley, which beads round the court of this its concavity are contained the numerous sont The G the several feeders of which are separated by **L**t ىلى بە ramification."7

 ⁷ Jours. As Sos. Beng. 1842, No. 128*, Ev. Xvi.— Herbert, Report of the Maneralogical Survey of the Jinnaisys Mountales.
 ⁶ As. Res. siv. 323*.
 ⁹ Horbert, ut supra, zh.-zivi..*

I Herbert, in Journ. As Soc. Beng. ut supra, xlv.

² Herbert, ut supra, lvi.

³ Journ. As Soc.
Reng. 1841, p. 204
—Hutton, Geol.
Report on
Kunawur.
⁴ As. Res. xviil.
276—Observations on the Spiti
Valley.

The most noticeable " is the galley & prevalence of gnues, where or mountain 1 8 near the south western conduct, to Shipke, on et ilon the boundary of C mese Tarters." It i ⊛he ⊥ ordinary character, come ong for the heart í qu felspar, and mica. The hispar is in general w at so times grey; the quartz is most on monit wh fal s transparent, but 'cocasis 'ly grey; the roca -🖥 հես varying from adver-while to a deep brown-e-l grai occurs in the form of numerous veme inter the **€** *10 for nation.

At Wongtoo,' in the valley of the Sutley at 4 3,49 Lat culity, are some specimens which a w be regained in usit nek, between granite at - seis The forma'i hert estent and importance to gues a no micaceous 4 m ropp wai apparently, from Louisid the pross, 2 and b I de, many instances well law nated and suited for rog ¶ Ho blendes is a frequent on commant of the gness at , build The rocks at the north 2 by may of the formation. Koonawur are of secondary formation, and in m + ha abound in organic romains. Gerard,4 in troing of he gi ridg which bounds Bussehir in that direction, and "This magnificent boundary is of secondary format 4" f this is understood rocks of stratified limestone, inters will alternating with argulaceous slate, masses of hard a dk u None of the primit Men and a coaly-looking substance. 1 3 3

7.7

BUSSAILIR:

must with in the upper course of the Spiti" Gerard there woll whole mountains of a reight exceeder 17,000 feet, in ed entirely of shelin Huttons sures in view of the Ut supra, 215. s wet in the following aords -- "From this - tht sketch it be seen that the georgical series from K gurh 1/2 120 t abourhood of Soongrum, in Kunawur, is that of the a pary class, whilst then a to the head of the pits valley we - Inf with slight interrupts a the transition, or ' s est secondary hes, containing fossil es .viæ of marine mollusea" again remont 6 found on the north-past fro tier immense 4 Vinge, iv. siz. \$15 es of fussiliferous rock, containing beleng des, pectorites. sepecially an monitor forming ninety-nine hundredths of whole. The mountains of Lussahu, though for the most to consisting of formations usually the n-t highly metalrous, have hitherto proved but a barren find for the Letalgist. Gold is found in the sands I the rullej and of its ders: it is extracted by washing, and in more places by the of mercury; and thrigh the quant'y hill in obtained in y one part has not been consider. 'w, the great extent of eam throughout which it may be at with might perhaps, ader proper man mement, render is a somewhat important? 7 Preser, Tour in pect of indre ar. It is generally found suff used in . Date As Res. win, 330 inticles, through a it a heavy Lin & san ! where in greater or Mineral Producas quantity is probably combine " with the lead-ore, which as tions of the raser informs , is generally and " Respecting corper, Gerard, Koona-Lerbert states." "There are no f considerations which com- war 155. ine to prove that the mer in tract extending from the "Ut supro, 836. Jutley to the Bramahpootre 1. , or in copper." Direct and satisfactory tes i w to the removes derived by the entires from miner il storie, is affor let by the statement of Gerar 1,1 + Lloyd and that the tribute paid by 1.000av r 13 the government of Gerard, is es. Bussahir is partly hquidated in lead and copper. Very extensive and r.c. deposits of copper-ore have been discovered in . Koonawer, at on elevation of sout 13,000 feet above the sea. A situation by elevated is in some respects highly favourable for successful working : it affords facilities for the construction of adits for drainage and transport, and the intense west in winter might perhaps be made an efficient agent in breaking up the masses of rock, and freeing the ore Iron is very abundant, both in the form of ironstone and in numerous and

0 278.

BUSSAHIR.

² Lloyd and Gerard, Tours in Himslays, it 294. extensive loads of the better-defined ores. These ores are extensively extracted and reduce in the pergunnah of Nawa,⁴ and at the ullage of Speed, both near too south-west frontier. The ore appears to be of the sort called in England "specular iron," on has the appearance if showing metallic particles, lake mice interspersed through conditions. The mines are in the form of adits and guideness some of which extend half a mile into the mountain, "I that to perpendicular chafts. The ore is at once reduced the tate of wrought iron withou previous conting, by mean of the reduct of oak or pine. The of Sheet' is considered the facts, being much valued for making sabres, knows, and hatco is. The graph as extracted from the mine, yields from thirty to the part of the weight of these are found to be waste in the concest, beduction."

¹ Lloyd ard Gerard, Tour in Himnieya, i 208,

² Journ As Soc. Beng. 1841, p 85 3 ---Drummond, on the Mineral Rosources of Northern Affghanistan.

* The iron district of Bu - r is subside at an elevation of between 7,000 and 8,000 fest above ' , show the upper feeders of the row Giri, and amety miles above a sound where the continuous stream of the tour and Jumma seaves the n mains be the plain. "In the northest provinces of Hudostan," obser . Drh ond,2 " we have the richest net ires, namely, the magnetic, a 1 also the liferent war the of the right write, such as the specular, is a hears to, de. ; and these will yield from rity to sixt, five, or penhar a chart or cent, of non-ge ... ich is all it favour of the saving of fuel at gen as it pomy." The stand deposite and the circumstances favour as to the a being duly was to have much - saged the attention of press dimen with a Industria an Exitana. The an hor just quoted relates as (fortes & conversation on this subje & which he held with an ironmaster hi Ulyant in "During by inspection of there works [Uleerston] some y + rs ag . I was closely questioned by me of the iron masters as to the the people of or ability as fron-weak in the It - way a monutains ; for eas apow I and asked about the nature of the or and if a sufficient sure of the wat to be had; if water as a moving power was abungues, becour thep; and if water-carrige and preservable. To which I report that aroungst different-survey wof rick ore tin red hemail s, the same he had at his works, existed also in that quin cer that of wood was to the high on the spot for the proposity of catting the wood and proparing it, as the forests were interthinable , the the or was about throupenes or fourpenes a day; stres of cu alds a turn 1; any machine y shounds , and water-carriage was w thin & tangabl distance of the base of the mountains ; that the disad vantages at prose were owing to the want of proper commercial reads from the mines to H plaus, which, nevertheless, might we made by following the course of th principal rivers, as indeed had been done partially in one case, for the sal of pilgrims. I then rallied him about the anxiety he seemed to evince 204



The climate varies from the nearly interview 1.3 character 3 Journ. As Soc of hat of the bank of the Sutley at Rampoor, 8,2th fect al we Hutton, Journ. the sea, and near the southern frontier, to th . of regions of a Trup through uitradden by human fort, and rising above the mit of per. Lloyd and Gerard, most genial climate is that I the laya, n. 800 nitual congelation. Gooara district, or the valley of the Pabur, having an elevathe varying upwards from about 4.800 feet.* and when is 4 Id 1897, p discribed as a beautiful and fertile tract⁴ "The bottom of the valley," observe there is here from 5 000 to 5,500 Pass feet above the level of the sea, but being shut in the side Voyage, iv 438.

the matter, and seved him is he wanted of my sunning of opposition to ii 289. him so far off as India, at a moreover, 1,000 mates in the int#or; to which he replied, 'Why, so tell you the truth, we send out a quantity of iron to India."" The same author 1'. ntions, in illustration of the incentives at present to the prose about of such works in the Southern Himalayas, that when he left thete gion in 1838, thirteen suspension widges of wrought from had been are of in a province about ing with pon-manes and inexhaustible forestry with incience to which a celebrated mining engineer made the followin, emai ' It strikes me, that 1 an 1 mwork is begun in the Himals is, uo in be afforded o India at a late lower than the present to a great degree, as lat the same time afford a large profit per ton " The transport the of the sign for a longer over the river Kali is go amo, ated to eget pounds ste ling por in - T . general chara of findian iron + gro .; supera to that f up other shed, in "Evidence" ofore the "Printed by order It has been stated, and paraps est. mons in East-India Produc.," of the House of Select Committee of the Mouse of en tried by a large proportion of 21, 1840, pp. 327 - that steel made from adian ire h the manufacturers _t Sherold, and a the quality prepared by the process lately adopted has b a sted - them superior to any stee' soat has been ever brought to and and consequence sold at a vice of ual to that obtain a for the real of de fion he finest Steere com Besides this capability of ecirc to 'te thics steel, idian i n is U ł also applicable ... every purposh the fine I iron is required, such els and for the firse engineering as the manufacture of wire, of n-1 purposes, so that the lowest value . e put on it is double that if the finest English iron. 'I his sup orit -cems parti ... o result from a second and original superiority in the ne . part'y from its being reduced, not from an earthy ore luse that sed on Britsin, but from ore consisting of little but pure from and gases, or a small proportion of carbon; and partly from the fuel employed being charcial, instead of sulphurous coal or coke, which is represented as greatly deteriorating the quality in the English process.

* The bed of the Fabur, at the Raien Sungo, or wooden bridge, a few miles above the southern frontier, has an elevation of 4,932 feet.¹

Beng, 1839, p 902 Kunawur. Tours in Hima-

927-Hutton. Ten to Burenda Jacouemont. 5 Lloyd and Gerard, ut supra

Commons, July

1 As Res xiv. 335*-Hodgson and Herbert, Trigon, Survey of Himalaya.

BUSSAHIB.

by the lofty Himalaya, and on the other by elevated mot its station is favourable for the maturity of the low-: "Mills. Lace constitutes the chief food of the inhality "" puplico much exceeds the consum it on ? In the and must sheltered parts there are is a crops in jsuc annualy. Bussal is is surpet to the presideal stins de uge 11 ndostan in the latter part of aminer, the r if extent ag a short distan, a north of " uter or most se range of the Ednalaya. The salles the Pospa, ab 31° 23. A their Whit is that . rest, a the parts bird being & ming the rainy so ion . Calma men 'y by a id showers. The rains at the warhe Indu-Congetie rad however fleavier than cas A the flains of fundosta. falls south of this range, a sa lies due up the * ster mot the dept of from one to three te but to the north o mountails, and in their immediate e writy, a 'ies to f'e of four d five feet.⁸ In more elevated and v othern pa depth of snow is much less, note ' unding the greated thog, t at the rarefied and fry attain here have in sold small a dea stity of moistare. To I mit of the veriodice is the exclusive boundar of the maturity of the grape r pens beand their influence'e in at so great in level 9,000 feet As in the sour actu part of Bu-. . these are heavier than even in Lindostan, to the among a th trary, and 14 parts bordering on the table lat 1 of Tarta air is at one season characterized by mulity' reater the of the most seorching parts of the part cours. In O and later in the year, when the winds blow with the g we nee, woodwork shrinks and warps and leather and duri up as if held to a fir. Equity marked in the of the body " upon re to the baid winds, where is minutes class if a surface to collarse and become us whis vegetation appears i. In that by to struggle i their effects. Gerard found tracts exposed to the a "s most desolate and dreary aspect, not a single too, \$

⁶ Gerard, Koonawur, 62.

7 As. Res. xv. 475—Gerard (Patrick) on the Climate of Kotgerh.

⁸ Gerard, Koonawur, 61.

9 14. 71

1 Id. 69

⁹ Lloyd and Gerard, Tours in Himalays, ii. 159.

 Journ As, Soc. Bengal, 1842, xvi. — Report on Mineral Surv. of Himalaya.
 Voyage, iv. 489. The Indo-Gangetic range of Herbert.¹

f Jacquesnont² draws a very durnal picture of the clinute of the station of Simls at the time of his visit to that vicinity. ⁽¹⁾ months of July and Acquest the sun was never visible, and the kg that no object more than ten yards distant could be seen.

I reen grass, was distinguishable for near thirty miles the find being covered with a very prickly plant, which g. why i mbled furze" in its we hered state. This shrub was alere t lick, seeming as if burnt, and the leaves were so much parched 1 m the arid winds of Tartary, that the might be ground to wder by rubbing them between the 1...nds."3 Those winds 3 Journ As. Boc. generally violent as hurt anes, rendering it difficult for the Bengal, 1842, p. ; weller to keep his feet. The uniform reports of the inha- Journ Shipke. i ants represent the year as continual sunshine, except during s arch and April, when there are a f r showers, and a few , unds hing about the highest mountains, but a her a fall of a n4 or show is almost unknown. There is sive cold and andity "Gerard, at supra, a the most elevator summils cause this snow to be there so Bi Llord and Gerard. ht, loose, and pow a by, that is in continually swept like amoke Tours m Himsa rough the air by the Sumpostuous winds. It a Emit of per-I fual congelation 1. Busiahir appears to ascend as we proceed i rthwards. Thus Corord⁵ considers that he has reasons for ³J 6. Genard, in a actuding that the regional snow-line on the most southerly Lioy tand Generation indo-Gangetic range of the Hinalayas, is about 16,000+ lara, i. S19. i it above the sea; and hough he elsewhere says,6 "It appliars out supra, 1 siz, L at the isothermal buts are positively of the same level in the imalaya (Indo-Ga , tic) and Tartatio mountains;" this is ", variance not on's with the duect evidence of Alexander prard, 1 an even tures, but al a with he own statements,

* Parhapi the long, is centribed by Moorcroft."

h 🖡 "Two days' obse 🕆 tion establishes the fact of snow-showers in the 20" and dele of summing, as the height of 15, 30 feet; and as it actually drifted in and ambly lower, we may fix this '15,000 feet; but the saw does if it find a rest up place, except f the 'wy unk-hal circumstant and # ply at 16,000 feet sprinkles the ma - autom."

+] + Gerard e . I not get y autorate information as to the up or limit furse on the (the Tartaric) adde, but he reckoned 1, "fully 17,000 feet." I Lloyd and a de adds . The utmoss limit of tr s on the other far go of H relays is Gerard, ut subra, 18,000 feet, while here, the lowe der ernen of the soil for many miles I meach add of the pass is far more the with out such is the constitution " of this extraordinary country, that the Tartar toads his cattle, and enjoys " the comforts of his fireude (not that of the climate), at heights which, inder the equator itself, are consigned to the rest of eternal mow." * " Ut supra, ii. Again, a little more to the north-east of the locality just described, and at 118, 119. " an elevation of 15,786 feet, "is the margin of the table-land; and how wonderful to behold, no rocky points now predominate. The soil is of a " reddish gravel, and swells into gentle slopes, thickly covered with farse,

lava, H. 141

Lloy tand Gerard's

1 Travela, 1 204,

11, 112.

that the " eternal snow [summer line] here [in Bussahir] recodes to nearly 20,500 feet, be a exposure;" and that a few miles farther up " the side rise to about 16,000 feet, and are entirely by resting at 20,000 feet upon southern as wels, a 7 As. Res. zvili. hollows, not greatly lower on shaded + + - " at 267, 268-Gerard that "the perennial snows rest bey 20,00 (J. G.), Observations on the Spiti Valley. very much resembling the Scotch Hig? lands, with furze in p a There were yals, horses, and cattle presturing uson the entit \overline{q} ³ Gerard , Map of and close to this, and at the height of 16,222 f et,3 the ut 1 11 Koonawur. on for one mile and a quarter upon a find for a surger doe crossing a visulat with a swampy bed and by of a past gertly upon gravel studded wir mountes. ⁴ Lloyd and Gerard, ut supra, , * Reasoning a prior might le. ' to the us stumos 1.36 11, 121, 199. observations, that an extensive and elevated table ai would have a keyaer mean temperature the family 9 E sions, but at the same elevation, and at the same d. ŧ 1.178 as the more widely-extended region. The direct extremely hot at great elevations, insomuch that - 1 ¹ Voyage, iv. 298, strates on the ground on the lofty table-1-nd of Tana 1. at 1 10,600 or 16,000 feet, to becourse hot in sunshine as to be 2 As. Res. pvlii. able by the hand; at an elevation of 18, 40 feet, to and ? h 254. + face of the sun so oppressive that he wa, obliged to wrap and elsewhere observes, -"It waterarcely be cred ning of September, upon the sorthern slope of the have tion of 15,500 feet, a thermom ster esting upon the . as 6 ⁹ Id, 251 while the temperature of the air was 55°;" in the L dle t an elevation of 14,500 feet, the sun's rays absorbes in the a temperature of 130°; and st an elevation of 10,0.4 ms, the in his pocket reached 105°. In eradusion, he sierves - W we find the same mys oppropriate; and, my to rear to print 20004 of minab ants and \$1 2 satir a 48 ser when we + off 1 74 with Jus circ. "stance," 3 This is he lowe as gras of greatest dens v x wes it a "spasty both for y and and heat of the sur * "AV , so that all soud bodies are surrous 1 iel warm med'um, auf air being a bad cond stor of cal i. Abe k from substances previously heater. As great alcoutions, on the attenuated air has little capacity for caloric and on the wit # the solar beams, there is nothing to impart heat to solid bods at consequence of the tenuity of the atmosphere, radiate rapi been received. Thus, in the absence of the sun's influence, # * agency must be nearly reduced to the radiation of heat from 4 face of the ground, and consequently must, octeris paribus, be greater from extended than narrow areas. These counde account for the fact stated by Gerard," "that the marginal W 4 Ut supra, 254. 201

BUSSAHIR.

· or pating the anomalously great elevation of the snow-nne m venorth of Bussahir, it should be borne in mind that the i hade there is more than half a degree higher than at the : + b-Gangetio range

reme productions of the earth in Bussahir very from the Instropical charge, ... those on the banks of the Satlej at thopoor, where ba bees and some of the trops a fruits 'As Res av 481 i ve, to that of the organing vegetation on the borders of Chimate of Suba-Petual snow. The very rapid elevation of the surface of the Sub-Himalaya and Himalaya greatly circumscrubes this tion of the terretory, which is stated by Dr. Royle² to * Royle Botany of minate at the her, '1' of between four thousand and five Himalaya, 15 a jusand feet above the sea. That sets tife botanist observes . n proportion as we accend these mountains, the plants of " lia disappear, and we are delighted at find. • the permase 's humber and variety of those belonging to Eu opean genera. h first we see only a few straggling, towards the plains, which main more temperate threate would be their foourite res rt; a d it is not until we have attained a considerable elevation. × , having apparently lost all traces of tropical vegetation. enter a forest of pines or oaks, and lofty rhododend.ons, ere none but European force are recognisable." The ands of abose zones a e necessarily in some degree arbiary, and much varied by the contour of the surface, the 4 leater or less Listance from the plains, and the aspect in - sgard to the sun ; so that "frequently a straight line, running stong the summit of the ridge, may be seen dividing the luxu-" ant, arboreous, and shrubby veget tion of the northern, face from the brown, barren, and great a saring of the st ubern lope "3 This diff snoe is gene all a tributed to the gisater epth of earth by the northern face, ut more probably results 4 om its receivin - ti sun's rays in a more inclines direction, a ad with less notice. Tropical genera, and those allied to bein, are found in the rainy season at heights greater than "light seem indicated by the position of the isothermal bounds, then a moderate and uniform degree of evaporation, in a soist, mild, and equable atmosphere, is avourable to such now, which, upon the ades of Chimboraze occurs at 15,700 feet, is scarcely

-Gerard, on the

3 Royle, ut supra

[&]quot;"ermanent in Thibet at 19,000, and upon the sor" aspect has no well-"lefined boundary at 21,000 feet."

BUSSAIIIR.

vegetation 4 Such genera are, for the most part, those which 4 Royle, ut supra, have annual stems and perennial roots, secure in the eart's m winter. The arboreous vegetation corresponds closely with Koonawur, Table that of temperate climates. According to Gerard,⁵ the ban (Quercus incana) flourishes upon elevations from 5,760 to 8,010 feet. Of the burans (Rhododendron arboreum), Dr Royle says, "When in flower, in Mareb and April, with every branchlet to minated with a bunch of large crosson flowers. a forms one of the most magnificent objects in nature" d. flourishes between the elevations of 5,000 and 8,000 (it) The native whabitants eat its blossoms, which are also former into a sweetheat by the European visitors. The chir pla (longifolia)⁵ 'as an extensive range, fourish, g from 2 500 t 7.200 feet above the sea.7 The kuel time (excelsa), remark able for its drooping branches, when we is by some travelles called "the sceping fir," has but a parrow range in point elevation, occupying the tract situate between 7,000 and 8,51 fest above the sea.* The kelon or deodar (colrus deodara) which attains a great stature, and a girth of themy feet? at vewards, is considered the most relebrated Him e you speck It is found at elevations varying from 6,400 + 12,000 fee 小下前00 前 The Abies pundrow, a magnificent tree, extended to the highest limit of the forcet, or about 12,60 in 1 ri pine (Pinas neoza, or Pinus genadiana),³ ya ling edi seeds, forming in some places an important article of ft . . , flourishes from between 5,000 and 6,000 first to betw 134 10,000 and 11,000.3 The upper limit of the Lan gue is 4 the elevated, extending to above 12,000 for 14 The khatron 1 " or (Alues khutrow, Roylos) appears, with the exception of us (birch, the hardest forest-tree, occupying an elecation of 12 M. feet 6 The granth of the birth comment is at the elevant for 10,600, and censes at that of 12,800 \$ -t. Junipers and the with at an elevation of 12,000,7 and occessionally of 13,000 Nr Some species of oak flourish at a great here'st. the mo the from 7,000 to 5,000 feet ;8 tiv 1 read, from 8,000 to 9,000 the The maple also has 4 khursoo, from 9,00%) to 12,00%). habitat-from 10,000 to 11,000 feet.9 The hore-chestnul #mences at 6,000, and terminates at about 10,000 fect; a the " Gerard indeed states the highest limit of this pine on the a bern face of the Himalaya at 10,754 feet, but notes the boundary as us a 53

⁶ Royle, 849.

8.

p. xx.

7 General, Kuonawur, Table vi. XXII.

8 Rayle, 350. Hugel, Kaschmir, fv. 62 9 Royle, \$50. Gerard, Konnawar, Tablevi anti. 1 Royle, 851.

2 Id. 360. Gerard, Koonawur, Table vi. xxii.

⁸ Id. Table vi. xxiy, 4 Id xxv. ⁸ p. 853.

⁶ Gerard, xxiii,

Royle, 23,

⁹ Gerard, xx.

9 Id. xxi. , "

1 Koonawur, zzi

yew1 has nearly the same limits. The currant commences at 1 Gerard, sxii. between 8,000 and 9,000 feet, and the raspberry about the same elevation; the gooseberry much higher, between 11,000 and 12,000 feet 2 the fruit, which is red, small, and extremely " Id xxiv. distasteful, is not eaten by the nativis who plant the shrub merely to make 4 ice... The mountain-ash and sweetbrier grow at elevations between 10,000 and 12,000 feet 3 The sid ib. grape attains great excellence in Koonawur,4 on the banks of 4 Lloyd and the Sutlej, at an elevation of about 8 100 feet, and does not Gerard, Tours in Himalaya, H. 270 ripen beyond Khab," at an elevation of 9,310." The poplar, * As Res xv 870 willow, 6 rose, cytisus, 6 and some kinds of ash, are found at an -Herbert, I of the Sutley elevation of 12,000 feet. The elm7 flourishes on the Chang- 6 Jacquemont, shiel range, at the el vation probably of from 7,000 to 10,000 i Royle, 21 feet. The enormous () ght of the highest limit of vegetation in the north of Busses of appears altogether without parallel in any other part of the a sid. Wheat and barley are cultivated at the height of 13,000 feet; and mosses, and a plant with a leaf resembling sage, were observed by Gerard at above 17,000.8 * Koonswur, Ap-Dr. Royle points out the remarkable fact of one of the bamboo tribe, used in the hills for the same purpose as the bamboo of the plains, being found at elevations of from 7,500 to 10,000 feet but its annual stems are beaten down by the falls of snow, which at the same time have the effect of protecting its perennul roots from the trost This, however, is not a bambusa. but nearly allied to a chusquea 9 Dr. Royle considers the walnut, 9 14 28 peach, pomegranate. apricot, pear, cherry, raspberry, and mulberry indigenous to the region; Hatton' adds the quince. Hazel- ' Journ As Soc. nuts abound. Apples are produced, of great size, and of fine Trip to Burenda flavour. Apacots" are cultivated a great quantities. They a c of "ass" "uerard, Koonatwo kinds one of a yellow colour, with a bitter kernel, yielding wir, 72. a fine fragrant on, used for lamps; the other of a rosy colour, with a sweet's rnel, like an almond Those fruits are very hardy, thriving at the elevation of 11,000 feet. They are dried on the housetops in the sun, and in that state resemble prunes, and form a consulerable article of subsistence. Dr. Royle,3 " UI SUITA, 124 writing before Moorcroft's Travels had appeared, hoped to see the slopes of the Himalaya covered, and the edges of the

-Herbert, Level

pendix, 11v

* Gerard says, "At Numgers, in lat. 31°, 48', long 78°, 42', 9,212 feet shove the sea, the grapes end, and none grew farther to the east, nor 'Koenawur, Ap-

pendix, xwy

211

terraced flats surrounded with plantations of the tea-plant Moorcroft, however, in the course of his inquiries respectif the tea-trade of Lad.kh, ascertained that a vegetable produused as tea is imported largely into that district from Bussel where it grows most abundantly on the banks of the Suth and near Lipi, in the valley of the Pejur⁴ Both the black of a green sorts are gathered, dried, and rolled, in initiation of the Chinese teas About eight thousand pounds weight are an nually⁵ brought to Le, the capital of Ladakh, where, however it is not so much esteemed as the Chinese tea, with which it mixed by the poorer people. Moorcroft^{*} adds, "It was the opinion of Mohsin Ah, a thousand challer in tea to a larg to extent, that the teas of Bassehir differed from the coarter teap of China only in the mode of preventing them for the market

The animals known in this country are now to be noticed. The existence of the hon is, with probability, considered by Dr Royle more than doubtful † The tiger is not altogether unknown in the Himalayas, as, whilst Mundy was at Sinde' one was shot there; but that traveller adds, "We never heard of another tiger in the hills,"⁶ and Fraser,⁷ whose range was so extensive through those rugged regions, remarks, "The existence of the true tiger: is at least doubtful." Leopards a are in some y sees numerous, as are leopard-cate (Febre ben galensis). G ward⁹ mentions an animal which be calls "s

* He drank freely of that ites, and found no inconventes from its used Were not the ordence of that intelligent traveller so explicit and decisive, of the silence of the Gerards, Herbert, and Jacque mont on the pant, might have varianted the apprehensics of some matake

+ In regard to the assertion of Ogilby, ""it is certain that the hon, called Baug by the I: hans, accends the western halfs to a very considerable elevation,"-- Dr. Rovie observes, "I frequently made inquiries on this subject, and could never lears anything positive on the subject, nor had any of the numerous sportsmen to whom I spoke on the subject, ever seen a hon or its skin obte ord from within the Hundavas."

[‡] Dr Royle, with proper caution, observes, ⁵ The tiger, leopard, and others of the feline tribe, travel upwards a considerable height in search is of prey." In another place he remarks,³ "The tiger is mentioned by Mr Hodgson as extending his wanderings to the neighbourhood of mow." Ogilby³ goes much farther "The tiger and leopard are well known to inhabit every part of the Himalayas, even to the him of perpetual congelation." He, however, gives no authority for this sweeping assortion.

⁴ Moarcroft, Punj. Bokhars, i. 852, 859.

⁶ i. 354.

⁶ Mundy, Sketches in India, 1, 240 ⁷ Tour u. Hunslaya, 350 ⁶ Journ As, Soc Beng 1887, p. 1-24 ---Hutton, Trip to Burenda Pass. Mundy, 1, 230, Ogilby, in Royle, Iav ⁹ hounawur, 74.

¹ Memoir of the Mammalogy of the Himalaya, annexed to Bot of Himalaya, lxiv.

² Royle, ibid.

¹ Bot. Himalaya, 20,

⁹ Id 41.

⁸ In Memoir annexed to Bot.-Himalaya, Izv.

213

kind of panther or tiger-cat, that carries off sheep and goats;" but does not so describe it as to render the scientific character determinable. There are bears,⁹ both black and white, hyænas,¹, ⁹Koonswur, 74. lackals, hill foxes (Canis vulpes montana). Gerard² mentions ² Koonawur, 74. "animals about the size of a dog, named chungkoo and mangsa; the former are white, and the latter red. They go in packs, hunt deer, and chase flocks." They appear to be of the same species as those animals called welves by Moorcroft,3 and de- 3 2019. Bokhara, scribed by him as "of a reddish colour, with long black bodies 1. 20. and bushy tails." and which, according to ative report, hunt in packs, and kill elephants. They are probably the huansu of Hodgson,⁴ who assigns as their *kalitat* the whole of the Sub- ⁴ As. Res zviit ii. Himalayan ranges, from the Sutley on the west to the Brah- of the wild Dog of mapootra on the east. According to Ogilby,5 "the berria, or the Hunalaya. wolf of India, never ascende the hills " The langue or heruman monkey⁶ (Semnop, thecus entellus), frequents the lower ⁶ Hatton, ut woods and valleys, as does its congener the bundur (Simia Rivie, 19. rhesus). The porcupine is not un smmon, taking refuge from the seventy of winter in subter-an rus retreats.7 There 7 Royle, 20. are wild hogs,⁸ wild sheep⁹ or bharals, antelopes, wild guats,⁹ Preser, 350. ⁹ Hotton, ut supra juraos or stags, I kuchers* or barking doer (Cervus rutwa), kas- 835, 837, turas' or musk-deer, pikas or marmots, Ayin 7 . suiriels, various Boyis, 20. musteline and source quadrupeds, and heres There are also probably otters Hudgson² states that seven species are * Quoted by found in the Himalayas. Kiangs,³ or animals which observers Oguby, in Royle, seem unable to determine whether they must resemble the * Moorcroft, II. 81. horse, the ass, or the mule, on sometimes met with on the north-west frontier, though in all probability they lo not habitually frequent the territory of Bussahir. The domestic animals are horses, kine, yaks (Bos grunnens), goats, sheep, asses, mules, dogs, and cats. Shoep are much used as beasts of burthen, and found very serviceable, carrying each a burthen of twenty pounds + weight + over the most difficult tracks, * Lloyd and

* "The kucker, or barking deer, so called from his voice, which resembles the short single bark of a dog, makes himself neard every night in the neighbourhood of the houses. He is a curious animal, with two long sharp tusks protruding from the upper faw.""

+ Hutton,' in the following passage would seem rather to exaggerate the powers of the sheep as a beast of burthen :- "Several flocks of sheep 912-Journ. of a and goats passed our encampment during the day. on their way from Trip through 213-5

1 Mundy, 1 289.

Gerard, Tours in Himalaya, di. 238.

1 Mundy, 1 239. 1 Journ, As Soc. Koonawur.

⁵ Gerard, Koonawur, 73.

⁶ Royle, 21, 24, Ixxvii. Journ. As Soc. Bengal, 1887, pp. 920-932. Hutton, Trip to Burenda Pass. 7 Journ. As. Soc. Bengal, 1839, p. 902 - Hutton, Trip through Kunawur Gerard, Kunawur, 75 ⁶ Royle, ut supra. ⁹ Fraser, 356. 1 Journ. As Soc. Bengal, 1887, p. 982-Hutton.

² Id. ib.

⁸ Id 927-95#

⁴ Tour in Himalayas, 857.

1 Mundy, i, 239.

so as to keep pace with an active and unburthened man. The dogs are a large and very ferocious breed, covered with blac; wool, nearly as fine as that of the shawl-goat.

Eagles* are numerous, but their zoological character dot not appear to have been determined. Vultures⁶ are ver common. Hawks suited for falconry? frequent many part / and when captured bear a high price; the female eight or nit. pounds sterling, the male five or six. There are kites,7 ravens red-legged crows, parrots, and minas. Roylo enumerate "different species of Himalayan pheasants, so celebrated B the beauty and spleadour of their plumage." Uf other gali naceous birds, the jungle fowl-the stock of our dimestic fow is very common; the bhair or Ladakh partridg the planat of which resembles that of the ptarraigan in surnaur, is winter found on the verge of the encows, but its la inte at oth it times are not known. The chicor! and the "black partridge. abound in cultivated parts. There are woodcocks and woodcore snipes.² Here our knowledge of the ornithology of Bussahlt appears to close. Hutton's³ researches have as rtained to ' existence of the swallow-tailed butterfly, of another butters * resembling the Papilio podaliring, the tortoiseshal butter in the painted law, and other varieties. Of readles Frase is observes: "We remarked that the country profiled very fil ٠, snakes; we saw yuly two in the course of car travels, a

Rampore to the second parts of Koonawur; e.ch animal was laden we flour, which is carried in small bags thrown across these backs, and of find there by a crupper and band across the chest, with another under t beily, answering the purpose of a girth. Each carries, according to show, the, from an active twenty see re (from twelve to forty pounds) in weight and they form the which beasts of burthen throughout the country, travhing ten and there emilts daily with ease and eafsty over rocky parwhere mules and horses could not obtain a footing."

* About Sinda, "eaglest are very numerous, building their cyries in rocky and maccessib's peaks, and during the day sailing with steady we along the valleys in cearch of prey. They are the condor of the Himalay though by all account infurior in size to him of the Andes. The f week of my stay at Sim.'s I was very notive in pursuit of these tigors of air, and succeeded in shooting a very fine one, measuring from top to of wing eight feet five inches. The back and wings were of deep brow whilst the breast and thighs were covered with a thick, soft, yellow down."

214

BUŠNAHIR.

those did not seem to be of a visionous nature. There were lizards, toads, and frogs, as in other part - but it did not appear that the reptue branch of natural listor, would experience any considerable addition from one knowledge of this country" Gerard, however, saw several & takes in Koonawur, and s. . 6 5 Koonawur, 76. very like the cobra di capello, the natives, probably from superstitious motives, never kill them.

In the less-elevated regions, such as Dussow and Chooa a, the stan lard crop is upland rice 6 Wheat and barley are cul- 6 Journ As. Soc. tivated as greater elevations than any other grain : the height 928-Hutton, to what the cultivation extends has been already mentioned. Trip to Burenda The first-named of these grains appears to yield great returns Govan' says, "The returns of will at. sudeed, are word in V Edinburgh many villages generally to equal, and sten to exceed, those No iv 1825, p. from many of the best wheat lands in the plains of the upper 280-Goven, Geogr of Hims-["winces." The corn is trodden out by oven driven round in laya. a circular inclosure Tobacco, poppy pulse, oil-see ... buck, wheat, bathoo (a species of amaranth),* omons, games and a few other esculent vegetables are also out wated. The Gorards introduced the potato," which is now extensively cultivated for "Goard Koonaexportation to the plain Of some artules there are tao suc- Hutton, ut supra, cessive crops in the year, one reaped in June, the other late in 902 autumn; and the succession is so qui ' that the reap or and the ploughman are often at work together in the same field. In Koonawur, beyond the limit of the periodi al rams, the vine is an important object of rurn' economy, the graves being sometimes consumed when free , sometimes drive 54 the sun for future use, and sometimes converted into will or spirits. The great productiveness of the time in these parts is proved by the extraordinary cheapness of both misins and form grapes; the former being sold at the rate of from thirty to Sara pounds for a rupee" (about two shillings), the latter at ' an easty to " Gerard, Koonaseventy pounds for the same sum Inere are eighter a different wur 32. kinds : some are rich and luscious; some, when near ted and 110 71. ill supplied with water, pr duce small berries with t stones,

Bengal, 1897, p.

waz, 65,

^{*} Dr. Royle' observes, that " everal of the amaraptacea, his so many 1 Bot of Himaof the chenopodess, though without tasts, are, on account of the inucila- inya, 891. ginous nature of their leaves, used as vegetable potherbs, and e 'availed in India."

somewhat resembling the currants of Europe. The people a in: very heral with their grapes, freely presenting them to a visitors. Apricots, dried, are also used for food.

The country is admirably as ited for bees; and the manag ment adopted might perhaps be advantageously followed # more civilized countries. "A hollow tree, or sometimes a earthen pot, is built into the wall, with apertures externally, 1 which the bees enter and go out. There is a valve in the centre; and the internal end of the hive, which opens with the house, can be closed or opened at pleasure by variou contrivances, as a door or clay bottom. When the combs as full, and they wish to take the honey, they nerely make considerable noise at the inter al extremity of the hive, which drives out the insects; they then close the valve, open the interior, and take the honey unmok sted. They then close a up again; the bees return to their rifled hive, and recomment. the labour of replenishing it. The honey, when firsh, is ver finc."² It is, however, always adulterated with coarse sugt before it is conveyed to the plains. The natives scarcely know the use of wax, which is generally thrown away ^b

The only manufacture of importance in Bussahr is that convoluent cloths, in which the people are considered to excel the inhabitants of the other hill states.⁴ The principal set of this branch of industry is Rampoor,⁵ where are manufactured puck minas or cloths of pushin, the fine Tartarian wool, blankets and shawls. There also, and in other pasts of, the country, are woven napped woollens, fine webs for commerbuseds and scarfs and strong black woollen cloths for trousers. The yarn is spun by hand, and woven by passing each turn of the warj through the worf by hand. Iron is raised and smelled on the south side of 'ae Indo-Gangetic range, but the smiths are indifferent workmen.⁶

The inhabitants, especially the Koonawuries, are of a com mercial turn, trading with the plains, on the couth; on the north, with Chinese Tartary and Ladakh. There are two marts,—Rampoor and Kanum, in Koonawur; at the former three fairs are held every year, which are attended by people from Mundi, Sukit, Kulu, Koonawur, Ladakh, Chinese Tartary and the plains. One takes place in the beginning of May another in the beginning of October, and the third abou

9 Praser, 361

³ Gerard, Koonawur, 76

4 Praser, 273.

⁴ Journ As Soc. Pengal, 1839, p. 1934 – Hutton, 'Trip to Kanawar.

⁶ Getard, Koonawur, 85,

Christmas.7 At the last is held a muster of the population 'Lloyd and able to bear arms. Little money circulates⁸ at these fairs, the bargains being generally made by barter The plains supply sugar, cotton fubrics, silks, tani ed leather, spices, drugs, and 904-Hutton, dye-stuffs, iron and brass utensils,⁹ indigo, some opium, and Trip to Kunawur. tobacco; Chinese Tartary and Ladakh, borax, culinary salt, Hutton, ut supra. gold, silver, saffron, tea, mu k, Chinese silks and cotton fabrics, shawls, pushm or shawl-weyl, biangi or fine sheep's wool, and felts; Bussahir, grain, dried fruits, edible pine-seeds, opium, tobacco, bang (a narcotic preparation from hemp), turmeric, honey, butter, blankets, fine woollens, grain, ghee or clarified butter, sheep, gosts, and mountain ponies.

The houses in the lower districts are usually built of stone, and well roofed with slate.1 * worne tim 's with shingles ; in the I Fraser, 800. higher and northern they are sometimes overlaid with layers of birch bark, covered with a compact coat of mud. They are often neatly whitewashed with pulverized mica mixed with clav.

Fraser draws a very gloomy picture of the character of the population of the lower or southern part of Eussahir at the time of its liberation from the Goorkha yok. "They are revengeful and treasherous, deficient in all good qualities, abandoned in morals, and vicious in their habits. As a proof of the savage indifference with which they look on the life of another, and on the act of shedding human blood, it is said that mere wan's ress or a joke will induce the crime of putting a fellow-creature to death, merely for the satisfaction of seeing the blood flow, and of marking the last struggles of their victim; and some facts, which came under our observation, of a tantamount nature, give too much reason for L theving the assertion to be founded in truth Female chastity is here quite unknown; and murder, robbery, and outrage of every kind are here regarded with indifference.". The more frightful of these traits of character are said to be no longer observable; and there can be no doubt that some application has resulted from British influence. European travelle is have repeatedly, either singly or in small and defenceless parties, traversed the

Gerard, Tours in Himalaya, ii 313. 8 Journ, As. Soc. Bengal, 1899, p.

217

^{*} Fraser' observes, of the slating of the sujah's residence at Rampoor, 1 p. 259. "I never saw the best slating at home produce anything like so good an effect.*

² Lloyd and Gerard, Tours in Himalaya, H. 81.

¹ p. 268.

4 p 214

⁵ Fraser, 264.

⁶ Jacquemont, iv. 207.

7 Gerard, Koona wur, 84. Fraser, 205.

BUSSAHIR.

wildest parts of the country without molestation. Something, indeed, is to be attributed to the prestige of the European name ; but Gerard, a veteran in adventurous travels, says of those persons whon he employed, "they looked not unlike banditti, which, indeed, they formerly were; but we knew well that they could be trusted;"5 and they were found invariably trustworthy. The people had the good sense to appreciate the advantages of their liberation from Goorkha tyranny; and such is the testimony of Fraser,⁸ who passed the severe judgment on their character just quoted. "They hall the success and coming of the British as a revolution in the world, as the dawn of their civil happiness. The people think that they will become good, free, and happy,' as by inspiration; that it is the necessary result of the Br. hy waver and govern a ent." "I'rom the rajah to the peasant, there was not one why did not talk thus with confidence and enthus asm, and uniformly concluded with saying, 'Now we shall ! ve and improve, a d be raised from beasts to men." In physical character they form s transition-step from the Hindor of the plains southwards, to the vast Mongdian family farther north. "All the inhabitants of this region." observes Fraser,4 " as well as those near the plains, are this loos; their feat free for the most pur, although gradually altered by mie climate as we leave the low country and also perhaps by country customs, and possibly by the re maining mixture of an ancient indigenous race, still retain traces that point to the chief original stock in the plains." The inhabitants of Koonawur, north of the Lado-Gangetic range, are sometimes of strongly-marked I ongolian features; and travellers agnes in representing them as hardy, brave, persovering, hones, frank, and hospitable. "This yes and robbers are unknown and a person's word may be implicitly relied upon in anything regarding money matters. They have not the least distruct or suspicion." The mulabidants of that dis trict, of all the bighlanders, cifered the only serious resistance to the warlike Gronklias, whom they defeated in battle,⁵ and baffled by destroying the bridges and manning the fastnesses so that the invading general was glad to make a convention and consent to receive in annual tribute of about 7501, o condition of abstaining from entering the district.7 They the secured the safety of the ruling family, who had taken refuj 218

with them Gerard, speaking of the Tartar or Mongolian population on the northern frontier, says, " They are muscular, well made, and tall. I saw few under five feet ten, and many were six feet or ore Their strong it' letic forms were remarkably contrast. I with the pully, diminutive figures of my attendants, sever 1 of whom were inhabitants of the plains; their countenance is ruddy, and they have small oblong eyes, high cheek-bones, thin cycbrows, and very few have either moustaches or bea is, which they admire mach."8 Of their " Genard, Koonamoral character has report is highly favourably. "Cheating, lying, and threw g are unknown; and they may be trusted They have the nicest notions of houesty of with anything. any people on the face of the earth." He elsewhere states, "Id 103 that " the Tartars of spiti were the linest fellows he over met Gerard Lours m with "

The dross² of the natives south of the Inde-Ganger e range * Freer, 205. generally consists of a tunic of coarse woollen, with lack e skirts covering the body amply and warmly, stort coarse trous rs, a waist-cloth, and a confortable black bonnet. The higher order wear the Hindostan + costume, to which they add the Sikh The dress of the women differs little from that of the turban. men, except that the shirts of the tunic are longer." Their hair is drawn to the back of the head and platted into a large tail as thick as the arm, and reaching down to the hams. If the natural growth do not suffice for such a display, black wool is worked in to supply the deficiency, to the utter d sregard of cleanliness, respect us which the natives, with all their good qualities, are unbant by indifferent. The dress c. the more northern' mountaineer is a frock of warte blanket, often twice folded, reaching to the knees, and having sleeves; a pair of trousers and girdle of the same, a cap of black blanket, and shoes having the upper part of woollen and the sole of leather. The Bussahir fenseles are fond of loading then selves with trinkets; wearing the watk depending from the cartilage of the nose, earings, heavy circlets of brass, pewter, or more precious metals round the ancles; bangles or bramelets of similar materials; numerous rings on the toes and fingers, and round the neck, and on the breast a probe on of glass beads and trinkets, of every description of metal without their means. The bridegroom purchases the bride from her father, the price

war, 103

Himul oa, h. 251

³ p. 206.

 Jacquement, iv. 247 Lloyd and Gerard, ii 225. ⁵ Fraser, 207.

6 iv 247.

? Id 408.

8 Fraser, 349.

B Id. DIA.

varying according to the station and means of the parties ; the customary charge to a peasant or small landholder being from one to two pounds. Frases 8 gives the poverty of the population as the cause of yolyandry, so universal in this country. "The difficulty of raising this sum, and the alleged expense of maintaining women, may in par' account for, if it cannot excuse a most disgusting usage which is universal over the country Three or four or more brothers marry and cohabit with onwoman, who is the wife of all. They are unable to raise th requisite sum individually, and thus club their store and bu this one common spouse." The surplus female population le unmarried from this abopinable system, in the Lorthern part of the country, take referre in the Lamaic converts, becoming anis or nuns;4 in the seathern part they are trequently without ceremony sold to the best big ters, who cour by them to the plains and there dispose of them as slaves." According to Jacquemont, polyandry is no prevalent in A "onaw ur that no" man, except among the most wealthy, has a wife exclusively to humself.⁶ He inquired frequently how the offering of the woman living in polyandry was affiliated, and was invariably auswered that she never made a mistake⁷ in that respect Jealousy, he was assured, was unknown. Indeed, a feeling necessarily in lying some deages of attachment, could scarcely find place under circumstances which must annihiliate every feeling which in the intercourse of the sexes raises man abov the level of the brute creation. This secured spot on th character of the people must tend greatly to lower the effect c the panegyrical estimates of their morals which have bee quoted.

Gutre is very common in the country : the swellings of attaining an enormous size, and rendering the sufferers, (pecially women, most revolting objects. The cause of prevalence is bet as obscure as cleawhere; but it is consider hereditary.8 In early age its removed is often successful effected by the Lnife," an operation which obviously must quire very considerable surgical skill.

The rajah⁹ and upper classes in the southern part Rajpoots ; the other principal classes are Brahmins, Kunne

* The introduction of iodine, known to be a specific in discussing glandular tumours, would be a great boon to those mountainsers.

220

BUSSAHIE.

d Coolies, or Chumars; but notwithstanding their Hindoo gin and partial observances of Brahminism, the diet of all very induscriminate, consisting of wild i. r and other game, sep, goats, and every sort of fish or fice' except that of the w, which is strictly prohibited in all parts of the territory of issahir.¹ The people indulgs in spirituous liquors, and in ¹ Preser, 217. oking tobacco; and t's northern mountaineers are rerkably fond of tee, wh. shey drink flavoured with salt and tter. They buin their dead on the summits of hills, commorating the rite by raising a pile of stone on the spot. fore the British conquests in the hills, human sacrifices to » goddess? Kalee, and the practice of barning the hang with " As her sur. s corpses of the dead, were not aucor. Jon, out (at love i vi and Herior, instance related by Fraser") the horrible cruelty was not Trigon. Surv. of petrated exclusively on the gentler and more hel, ess sex. Lloyd and Gerard, says, "At the destinent the late rajab of B assahir, twenty- 1, 802 u persons of both seases burnt themselves along with his ly: of these twelve were females, including three rances wful convorts of the reah); one or two of his walk is and first chobedar (mact-bearer) were also among the number." e religion of the more southern mountaineers is a corrupt ahminism." They worship, wider innumerable names, the * praser, 215, of Hindoo deities, as Siva, Gaussa, and Kalee; but have an mite variety of deities of their own, to whom they erect unes and altars on the hill-tops. In proceeding northwards, Brahminism is found to give way to Lamaic Ruddhism, which is the exclusive faith in the northern part." Acauding to " Gerard, Kooma-Gerard, " there ar no fewer than five dustinct tongues spoken . in and in Koonawur."* In Hungrung, the most northern district, Genard, it 281. the language is Tibetan.

Bussahir is governed by a rajah of Rajpoot extraction " which " Preser, 217. origin is also claimed by all the men of rank He holds the dignity by virtue of a grant from the East-Indus Company, made on the expulsion of the Goorkhas in 1815, and dated the 6th of November" in that year. The late rajah died in 1850. De Cruz, Pol. An arrangement was then made by the British governments the British Governments for the administration of the country during the young rajah's verament and Native States, 114.

* Herbert' gives a vocabulary of Kunawari, and another of what he 'As Res. sv. 417. calls Tartar words, probably meaning Tibetan ; and a maiderable sumlarity may be traced between them.

Jacquemont, iv.

Himalaya.

Wat. 155.

BUSSAHIR,

4 June, 1851.

India Pol Disp. minority, differing in some degree from the ordinary form of government, which consisted of three heralitary ministers of equal rank, having subordinate to them a number of local " Ut supra, 907. I magistrates. Hut on? states that " there is no standing army, or any regular soldiery, since the Uritish government extended its protection to Bussshir, and even before that time it resembled a half-armed nob, rather than a multar force, having no uniform, and cacle man being armed accord ing to circumstances; some with matchlocks, some with sword and others, who possessed neither, arming themselves wr sticks and branches of trees." A considerable proports bear bows and arrows. The force which Bussahir broug for very in 1815, to ral in the expulsion of the Goorkh amounied to about 3,009 men; of whom probably 1,000 had matchlocks.

The tribute from Bussahir to the Goorkha o wrament equal to 8,00%.; that at present paid to the E. * Ind & Comp is 1,5001.† The revenue enjoyed by the rajah prid famoup in kind, and consisting of agricultural product, met blankets, and other coarso manufactures, is ex. pated 150,000l. a year. The population is computer at 150,00 an amount probably rather above than below the reality. territory is divided into twenty-two pergenuals or test The three great divisions iato which the country is describ have already been adverted to :-- I assow, on the deci in the south-we a sloping down to the left bank of the St Chooarn, or. b e valley of the Pabur; and Koonawur, by m the largest, and extending over the norther part. The prind places of Bussalir-Rampoor the capit 1, Sungunm and Kan both in Kooya sur-are noticed in the alphabetical arrangem

telations,

* Great uncertainty seems to exist as to the actual military strong this country. By De Cruz, I the number of the armed retainers of the of Busshir is stated at 15,000 ; which would not seem disproporti with the amount of population there, estimated at 150,000 persons. amount, however, seems somewhat large for an area of 8,000 square formed almost entirely by a maze of mountairs, for the most part claimably barren, either for want of soil, or through the inclemency climate. There is such nity for stating the amount of military force : 300 infantry, but perhaps this may be an error for 8,000.

it-India tteer, i. 802

† It is erromonaly stated in Hamilton' at 1,500 rupees, perhap typographical error.

* B.I.C. M. Doc. Statistics of

* Fraser, S.L.

Native State A ** ** * 1 et. 110-

²²²

BUS.

The ruling family or mally held the district of Dussow nly; but one of the cliefs having extended his power over he adjacent country, styled the whole Busenhir," in bonour of " Lloyd and Deots or local divinity of that name. Gu the expulsion of he Goorkhas in 1925, the East-India Company conferred the erntory, as at press it constituted, on Mohender Jungh, the eigning chief, though his hightunacy was questioned. On the ecasion of the grant, the hakoors? of Koteghur and Koomharsain were dismen.' red from the state, and declared dely pendent on the East-Ladia Company, who, spreaver, reserved the forts of Ramghur. Suludan, Wartoo, Bagee, and Kurangool, as convenient indusry posts, together with the percunnahs of Raden and Sundoch, on the loft bank of the Patur river. By existing arrangements, the rajah is baind to cooperate in military afters and to supply labourer for making, roada

BUSSANA .- A village in the British district foil tuk, hear, BIC. V. Doc. enant-governorship of the North-West Provinces. Lat. 28° 53', lorg. 76° 26'.

BUSSEAH, in the Lintish district of Chota Vagpoor, Jus- B.I.C. Ms. Doc. sidency of Sengal, & town on the left bank of the river Cocl. 40 miles S. of Lohadugga. Lat 22° 51', long. 61° 54'.

BUSSEAN, in Subind, a swall town on the route from thic. He been Ferozpoor to Simila, and 70 m.les2 S.E of the former place." Gaidea, Tables It is abundantly a with water from walls. The sur of Routes, 288. rounding country is generally an open waste, with occasion, patches of cultivation. The road in this part of the routers good. This place '- longs to the British La. 30° 38', 1/1g. 75° 33'.

BUSSEE -A town in the Lappoot state of Shekawattee, bis Me. Doc. distant S.E. from Jhoonghnoo 31 miles. Lt. 27° 58, long. 76° 1'.

BUSSEE, in Sirhind, a small town near the base of the trigon. Sub-Himalaya It has a fort, which " conjusts of a large square, with lofty towers at the angles; the whole) aut fully built of a very small hard brick." It blongs ite a Sikh "Mundy, surdar, and is usually garrisoned by twenty or thirty men. Sketches, i. 131. Distance N.W. from Calcutta, by way of Mearut and Saharun- " Garden, Tables poor, 1,075 miles.3 Lat. 30° 35', long. '76° 55'. / .

of Routes, 174,

BUSSERHAT, in the British district of Barriet, presi- EIC. Me. Doc.

Gerard, 11 301

7 D'(p Pol. Selata i 114.

dency . Bengal, a village, with police station, near the southern frouter, towards the Sunderhunds. Distance from Calcutts, by Baraset, 40 miles. Lat 22° 40', long. 88° 54'.

Garden, Tables' of Routes, 45.

B.I.C. Ms. Doc. Garden, Tables

of Routes, \$85.

DUSNEXE, in the British district of Mutbra, lieutenantgovernors up of the North-West Provinces, a village on the route from the cantonment of Allygurh to that of Etawah, and 40 muts S.E. of the former. The surrounding country is rean, with a clayey soil, rather well cultivated. Lat. 27° 20', long. 78° 26'.

^b BUSSO IBA, or BYSOOMUH, in the British district Mozuffurningur, lieutenant-governorship of the North-West Provinces, a village on the route from the town of Meerut to that of Bijlian, and 22 miles NE of the form of Meerut to that of Bijlian, and 22 miles NE of the form of Meerut to that of Bijlian, and 22 miles NE of the form of Meerut to that of Bijlian, and 22 miles NE of the form of Meerut to that of Bijlian, and 22 miles NE of the form of Meerut to that of Bijlian, and 22 miles NE of the form of Meerut to that of Bijlian, and 22 miles NE of the form of Meerut to that of Bijlian and States a

E I C. M. Dog.

E.I.C. Ms. Do.

BIC Ma Dive

² As Res. vii. 114 —Blunt, Narrat. of Journey from Chunargurh to Yertnagoodum. BUSSUADAR, or DOOLOO.-A'town in the native state of Nepal, direct S.W. from Jemlah 36 miles. Lat. 23° 59, long. 81° 13

'BUSSU' 4'OOR, in the British district den a insted the Twenty-four lergunnahs, under the president. of Bengal, 1 town, with a police-station. Distance from Calcatta, S., 3(miles. Lat. 22' 10', long. 88' 27'.

BUSTAR, of JUGDULAPUOR, in the territory of Nag your, a town hear the eastern fronti-, towards the Britis brutory of Orises, on the river Index vby, the led of suit at that place is very rocky," and the stream at no time i. rd '.h The " fort is ministed in a peninsula, formed by the a pring of the river; and I deep ditch having been daracross the na row seck of land, it is considered a strong situation; but the niny season the river overflows its banks, and forms very estensive lake on all sides." The zemindar or landhold of Bustr, who improperly called rajah, has an extensi territory containing forty-eight pergunnahs or subdivisions t but the country, which is hilly, though well watered and fortile, is in a stile of unreclaimed nature, in consequence of the extreme barbyism of its scanty population, who in man it parts wander through the dense forests and jungles, feeding or \$ roots, berries, ins. its, reptiles, and such game as their rud b contrivances make them to obtain. They are besides treacherous and spguinary race, murdering any traveller 224

whom they can overcome, and in some instances sacrificing them to their hyrable wals. Some amelioration in their characters and hatter has, however, of late been effected by the Brinjarrice, or wandering traders, who, taking from them lac, iron-ore, and other produce of their wilds, in exchange for sugar and salt, have given them a taste for these luxuries, which has been progressively on the increase Before they had acquired a relish for these articles, scarce: any one dared venture amongst them; and this circumstance has done more to bring them to order than all the force of the Mahratta arms. The rajah, thoug' often refractory, has been ostensibly tributary to the rajah of Nagpoor, and assessed nominally at 10,000⁸ rupter annually, but as this sum could never be s Jenkins 249. actually r.s sed, the British anthorities, after they had undertaken the temporary management of the revenues of Nagpore, in 1818, reduced the amount to 5,000 rupees annual.v. Bustar is also called Jugdulpoor. Distance from Nagpoor city, S E., 225 miles Masulipatam, N., 220; Madres, N. 440. Lat. 19° 13', ic .g. 81° 58'.

BUSIEE, in the British district of Goruckpore, Leutenant- 'BIC Me. Doc. governorship of the North-West Provinces, the principal place of the pergunnah of the same name, on the route from Goruckpoor cantonment to Lucknow, 43° miles W. of the former, " Gardon, Tables Buchan 24,8 who viewed at forty years a Burvey of 123 E. of the lattago, gives a melan nov exeription of its state at that time :- Eastern India, "Basti contains about 5.0 houses, and is surrounded by a ditch and bamboo hedge about half a mile square. In this area are several emits spaces, and the rajah's mud castle takes up a considerable para = ; so that the houses are much crowded, and the whole is more sorry than any place of the size in the district, and the people seem in the most abject state of poverty." It has at present a bazaar, and is well supplied with good water. The road in this part of the route is indifferent.4 + Garden, ut Distant N.E. from Aliahabad 110 miles, N. from Benares 105. supra. Lat. 26° 49', long 82° 44'.

BUSWA .- A town in the Rajpoot state of Jeypoor distant B.I.C. Ms. Doc. N.E. from Jeypoor 50 miles. Lat 27° 7', long. 76° 10'.

- BUSWAR, or BUSSOHUR, in the British district of 1 E.I.C. Ms. Doc. Allahabad, heutenant-governorship of the North-West Provinces, a village on the route by Rajapoor ferry from the can-

ia. 890

BUS-BUT

² Garden, Tables of Routes, 28 tonment of Allahabad to Banda, 23 moles² W. of the former. It has water from wells, and supplier may be obtained from the surroun ling country, which is level and well entitivated. The road in the part of the route is bad. Lat $25^{\circ} 23'$, long 81 32'.

BUSWL: THUGGUR -A town in the native state of

BUTCHI.R ISLAND.—A less island is the harbour of Bond up, situate between the town of Bombay and the island of a phasta. It has recently been selected as the site of a

Hyderabad, or dominaons of the Nir im, distant S.E. from Jaul-

nah 91 miles Lat. 19° 20', long. 77° 14'.

Indian navy 1 Lat. 18° 56', long 72° 58'.

E I.C. Ms. Doc.

¹ Bombay Navine Disp 26 March, 1851. E.I.C. Ms. Doc.

BUJCE ITHULLY.—A town in the notice as y of Missore, under the control and management of the go (second of the line), distant N.E. from Sermgapatam 110 miles. (a), 33' 31', 1 v g. 77° 56'.

scale i for t whing gunnery to the men and officers of the

BUT(HOW. - A town in the state of the h, territory of Bonibay, distant L from Sorij 44 miles. 1 at 23° 20, long. 70° 23'.

BUTHULPOOR FORT, in t¹ British district of Gurhwal, 1 en chant-governorship of t - North-West Provinces, a t wh on the front Bighour - Screenuggur, 50 miles N.E of the former, Lat. 29 kG, key 75–49.

CUTORA, in Blugge, a place is a the left bank of the Suthey, at the confinence of a small to σ r of that river. Elevant tion above the per 2,281 feet. Tat. 31 15', long 77° 21'. 24

BUTROWLIE, in the Britch district of "impoorie," heutenant-governmeship of the North-West Provinces, a village i on the route from the city of Agra to the cantonment of Myne poorie, and 10 miles W of the latter. The roud in this part of the route is in many places laid under water during the, periodical range in the latter part of summer; at other times it is tolerable : the country is level, and partially cultivated. Lat 27° 13', long. 73° 57'.

BUTSURA, in the British district of Sarun, presidency () Bengal, a town on the left bank of the river Gunduk, 36 mile. N.W. of Bettinh. Lat. 27° 7', long. 84° 9'.

BUTTATOA, or BHUTTA THOWA, in Sirhind, a villa on the route from Loudians to Ferozpore, and 14 miles W. of the

BIC Tris Serv As Res sv 4 4 --Herbert, (', --se and Levels of Sath-j

Garden, Tab're of Routes, 15.

B.I C. Ms. Doc.

E.I C. Ms. Doc. Garden, Tables of Routes, 173, 225.

226

RIC Ms Des.

E.I.C. Ms Dor.

former town. It is situate two/miles from the left bank of the Sutlej, in an open country, frell supplied with water, but scantily cultivated. The ros in this part of the route is tolerably good, being practicalle for guns and carriages D18tant N.W. from Calcutta '1,116 _ ler Lat 30° 56', long 75° 41'.

BUTTEEGUAM -A town in the name state of Berar, or BIC Ms. Doc. dominions of the rajah of Nagpore, distant N from Jeypoor, m Orissa, 20 miles. \ Lat 15° 20' long. 82° 20'

BUTTELLY A town in the native state of Jey poor, on EIC Ms. Doc. the south-west frontier of Ben al, distant S E from Ry aguddah 29 miles. Lat. 19\, long. 83° 52'

BUTWA -- A river rising u Nepal, in lat. 26° 42', loug. 87° 45', on the southern slope of the Sub-Hime!, and flowing in a southerry direction through Nepal for twenty miles, and the British district of Purneah for fifty-four miles, it falls into the Mahananda siver, a tributary of the Ganges, in lat 25 *** long. 87° 50'.

BUX in * s town in the British district of Shahabad, presidency of Bengal, situate in the right bank of the Ganges. It is a large town, and has everal handsome mosques. a large and neat bazaar, and some respectable European Jungalows The fort is still in good order and strong enough to resist any native force. It is a , "small square, with a high rampart ! lieber, Journal, cased with turf, four caculas bestions, a deep and wide ditch. a good glacis, and a sort of lower fort, extending to and commanding the river." The view from the summet is very fine.

Buxar is remark the in Indian history for having been the scene of the victory generic here by Sir Hector Munro over the allied forces of Meer Costim and the vizier of Oude. Munro arrived at Buxar from Patna on the 22nd October, 1764, and found the enemy intrenched before the village, with the Ganges on their left. He immediately encamped for the night beyond range of the enemy's guns. The next morning about eight o'clock, the enemy were found advancing; preparations were then made to receive them, and a general action ensued, which

· Baksar of Richardson; Bakserah of the transators' of Baber; Survey of Vagsar of Buchanan, Buxar generally of the British writers. 4 According to Heber, Buchanan seems to speak slightingly of the town, and represents the fortress as of little importance

1 p. 283. Mem. 409. Eastern India 1 417. 4 Rennell, Index to Map of Hindoostan.

227

L 253.

BUX-BYA.

lasted about three hours, and ended in the defeat of the enemy, who retreated leisurely, blowing up several tumbrils and magazines of powder as they proceeded. Upon an attempt being made by the British to pursue them, the vizier ordered a bridge of boats which had been constructed over a stream two imles from the field of battle to be destroyed before his rear heppassed over, so that 2,000 were drowned or lost. By this sacrifice, however, the remainder of his army was preserved, as the Laglish could continue the pursuit no farther. The British force amounted to 7,072 m-n, consisting of 857 Europeans, 5,297 separs, and 918 native cavalry; also a train of artillery and twenty field-pieces. The energy's force was estimated by some at 60,000, by others at only 40,000. Of these 2,000 were left dead on the field and as many more perished in the nullah : they also lost 133 peces of cannon. The British los

	was not inconsiderable, smounting to 847.
² Buchanan, L 417	The population, some years, since, was estimated at 3,000
³ Garden Tables	Distance from Dinapore, W., 70 miles;* Benares, N L., 62
of Routes, 166.	Calcutta, N.W., by Harawebagh and Sasseram, 388; by th
	river, 566. (Jat 25° 32', long. 84'3'.
E.I.C. Me Do.	BUXA DWARA town i, the native state of Bhota
	distint N. from Coosh Behar 36 Lifes, - Lat. 26°-48', lor
	89° 31′.
EIC Mi Dor	FIXEE, in the British district of Silbet, presidency
	By ral, a town on the left bank of the Barak river, 22 mi
	S.W of Silhet. Lat. 24' 37', kng. 31' 41'.
E.I.C Ms. Doc.	BI XEEPOOR, in the British district of Nuddea, pr
	dency of Bengal, a town on the left bank of the Jelling
	30 miles N. of Kis augur. Lat. 23° 50', lot 7. 88° 30.
EIC. Ma Doc.	BUXEEPORT in the British district of Jessore, president
	of Bengal, a town on the right bank of the Koomar river, 4
	miles N.W of Jeenero. Lat. 23° 47', long. 88° 58'.
1 E.I C Ms. Doc.	BUXWAHO, ¹ in Bundelcund, in the territory of Punna a
² Garden, Tables of Routes, 116.	a town on the route from Calpee to Jubbulpore, 159 miles ² t _i
10001ca, 110.	of the former. It has a bazaar, and supplies and water \$
	abundant. Lat. 1.4" 15', long. 79° 20'.
EIC Me. Doc.	BYANG, in the British district of Balasore, presidency is
	Bengal, a town five miles S.E. of the route from Balasore h
	Cuttack, 48 miles S.W. of the former. Lat 20° 55', lo p

86° 39'.

228

BYA-BYG.

BYANGKHOLA -A town in the native state of Nepal, E.I.C. Ms Doc. fistant N.W. from Khatmandoo 150 miles. Lat. 28° 39', long. 13° 9'.

BYAR RIVER rises in the British district of Tirboot, in at. 26° S', long. 85° 1', through which it flows in a south-easterly lirection for eighty miles. Crossing from that district into that if Mongheer, which it traverses for the distance of twenty-five tailes, it falls into the Ganges in lat. 25° 20', long. 86° 6' BYDESSUE, or BIDISSUE.-A town in the British dis- I EI.C M. Doc. trict of Pooree, or southern d. uion of Cuttack, presidency of Bengal. It is situate at the foot of a steep mountain, at the top of which is a plain, to which, before the occupation of the district by the British, the inhibitants were wont to retire with their effects upod any alarm? Distant 32 miles W. of 2 As here 1 63. Cuttack. 'Lat. 20° 224, long. 85' 364.

BYDOOR, in the British district of North Canara, presi- E.I.C. Ms. Doc. dency of Madras, a town on the route from Mangalore to the port of Coon p.a, 70 miles N of the former. Lat. 13° 52', long 74° 41'. .

BYE DERU, in the Bares Doub division of the Punjab, a B.I.C. Ms. Doc. fown situated on the left bank of the river Ravee, 39 miles 8.W. of the town of I shore. Let. 31° 10', long 73° 45'.

BYETURNEE - . river of Crissa, inconsiderable in size, 'As Rev. av 185but sacred in the Hindoo mythe logy, more especially at its Stilling, Account source, near Lohadu 75, in lat 23 29', long. 84 55'. After a Journ As Soc. course of about two sundred and seventy-five miles, it crosses 614. the western boundary of the British district o. Cuttack, in lat 21° 8', long 86° 1J', and communicating with the Mahanuddee and Brahmunee, Hows through that district for seventy miles, for the last ten of which it assumes the name of the Dhumrah river, when it falls into the Bay of B ngal, 11 + 1. 20° 49', long. 87° 2'.

ŝ

BYETURNEE -A town in Kenrjur, one of the petty E.I.C. Ms Doc. states on the south-west frontier of Bengul, distant W. from Balasore 90 miles Lat. 21° 35', long 35° 39'

BYGHOOL, or BHAGUL!-A river ris & g at the southern 1 BIC. Ms Doc. base of the Sub-Himalaya, in lat. 29° 5', long. 79° 45', in the British district of Pilleebheet, lieutenant-governorship of Agra, presidency of Bengal. It holds a southerly course of 130 miles, and falls into the Western Ramgunga, on the left side, in lat.

Beng 1889, p.

2.0

27° 43', long 79° 40'. The route from Bareilly² to Pilleebheet i Garden, Tables of Routes, 86. crosses it by ford eighteen miles north-east of the former. At certain periods of the year the stream is dammed up, to throw the water over the adjacent cultivated grounds, and must then be crossed by ferry.

> BYGONBAREE, in the British district of Mymunsing, presidency of Bengal, a town on the right bank of the river Brahmapootra, 19 miles S.E. of Jumalpore. Lat. 24° 47', long. 90° 18'.

> BYJOOA, in the British district of Sarun, presidency of Bengal, a town on the left bank of the Gunduck, 11 miles S.W. of Bettiab. Lat. 2(, 40', long. 84' 26'.

BYLA .--- See BAILA.

BYNSONT, or BHYSONDAIL, in Bundelcund, a petty jaghire, containing an area of eight square miles, the patri mony of a Boondela Rappoot chief. The population is abou 2.000.

This jagbeer, comprising twelve villages, set divided i 1817 between the original jaghiredar and the widow of Bher Jee Chobey. The first grant from the East-India Compartook place in 1812, and the decd of partition is duted in 1817, The estate is now held by the son of Chowbey Son I Kishors and is estimated to yield 9,000 rapees, or pool. per amoun. A for a of about 158 men is maintained by the jag' iredat Bynsont, the chief town is in lat. 25° 17', long. 80° 53'.

BYNSROLE.-. A town in the Rappost state of Kotah distant S.W. from Kotah 22 miles. Lat \$4° 49', long. 75° 37 BYNSHORE - BANARORR.

PYRAGPOOR . in the British district of Allahabad, lies tonaut-governorship of the North-West Provinces, a village ¢ the route, by the K gpoor ferry, from the cantonment of All habad to Banda, and 24 miles² W. of the former. The ros in this part of the route is rather bad, the country level as well cultivated.³ Lat. 25° 25', long. 81° 22'.

BYRAM GHAT,' in the kingdom of Oude, a ferry-stati on the right bank of the river Ghogra, and abreast of the to of Nawaub-Gunj, situate on the left bank, on the route fr

* Town of the Bairagi; from Bairagi, a religious ascetic, and I " town,"

Relations, 49, 965, Pel. Disp. to India, dated 18 Aug 1884.

E.I C. Ma. Doc.

¹ E.I.C. Ms. Doc

Garden, Tables of Routes, 28.

³ Archer, Tours in India, il 99. E.I.C. Ms. Doc.

230

E.I.C. Ms Doc.

E.I.C. Ms. Doc.

De Cruz, Pol. 267.

Lucknow to Sekrora, 19 miles² N.E of the former, 37 S.W. Garden, Tables bf the latter of Routes, 233. Lat. 27° 8', long. 81° 28'. BYRAMNUGUR, in the British district of Boolundshuhur, · ieutenant-governorship of the North-West Provinces, a village) in the route from Allvgurh cantonment to Moradabad, and 15 miles! N of the former. The road in this part of the route 1 Garden, Tables of Routes, 47. is good; the country open and partially cultivated. Lat. 28° 7', long. 78° 13'. BYRAMPORE, in the British district of Jessore, presi- EIC Ms Doc. dency of Bengal, a town on the southern boundary of the district, 40 miles S. of Jessore Lat. 22° 37', long. 89° 20'. BYRAN DROOG .- A town in the native state of Mysore, E.I.C Ms. Doc. distant N E. from Seringapatam 56 miles. Lat. 13° C', long. 77° 13'. BYRA'I -A town in the Rapport state of Jeypoor, distant and Ms Doc. N.E from Jeypoor 41 miles. Lat. 27° 27', long 75° 14'. BYREE -A town in the Rupoot state of Jeypora, distant BIC. Ms Doc. S E. from Jeypoor 50 miles. Lat. 26° 17', long 76° 14' BYRIAH -See BLIBEA. BYROD, in the R upoot territory of Alwur, a small town Garden, Tables on the route from D in to M ow, and 32 miles S W. of the Routes, 145. former. It is signate at the southern extremity of a ridge of hills, among which the road winds to the N.E., and is in con-. . sequence rough and much cut up with ravines. There is a bazaar in the town, and water is obtainable from wells. Lat. 27° 55', long. 76° 27'. BYRONDA, in Malwa, a town in the native state of E.I.S. Ms Doc. Bhopal, distant S Com Bhopal 40 miles. Lat 22; 40', long 77° 15'. BYRUMPOOR, in the Fritish district of Allahabad, hou- I EIC. Ma. Doc. tenant-governorship of the North-West Provinces, a village on the route by the Rajapoor ferry from Allahabad to Banda, and 43 miles2 W of the former city . The road in this part of the 2 Garden, Tables route is bad and winding, the country well cultivated. Lat. of Routes, 28. 25° 21', long. 81° 12'. BYSAH .- A town in the native state of Hyderabad, or ELC Me Doc. dominions of the Nirth, distant, N. from Hyderabad 128 miles. Lat 19° 7', long 78° 1'. BYZAPOOR .- A town in the native state of Hyderabad, R.I.C. Ms. Doc.

· ·BYZ-CAC.

or dominions of the Nizam, distant W. from Aurungabad 40 miles. Lat 19° 56', long. 74° 47'.

BYZIVATH, in Kamaon, a village with a Hindoo temple of considerable celebrity, in a valley about twenty-two miles north of Almora. The neighbourhood is wooded, though not densely, and from some unascertained cause extremely unhealthy; in consequence of which the country, though fertile, is only partially cultivated: Byznath is situate on the left bank of the Gaomuttee, which lower down joins the Surjoo, a principal feeder of the Kales. Elevation above the sea 3,800 feet. Lat. 29° 54', long 70° 39'.

C.

CABEGHERRY, in the British district of Nellore, presidency of Madras, a town 50 miles S.W. from Ongole, 35 miles N.W. of Nellore: Lat. 14° 53' iong. 79° 46'.

CABOSSA, in the Margini Archipelago, "a moderately' high island, having a small islaw or rock near it or the north side." It is one of the first of Social cluster wet with on approaching Margui from the north-west. Lat. 157 48', long. 97 58'.

CACHAR -A Dillak district of Lastern India, presidency of Bengal, bounded on the neth by the Nowgong division of Assam; on the east by Toola Rain Senaputice's territory and Munneepoor; on the such by independent Tipperah; and on the west by Jyrtea and Sillet. It extends from lat. 24 13 to 25° 50', and For: long. 82° 24' to 93' 28', and is 110 miles in length from north to south, and sixty-five in breadth. district is traversed by a navigable river, the Barak, I flowin; in a westerly direction, and receiving in its course the Jur and other tributaries. Tigers infest tue plains 'o a seriou extent,2 and large rewards are offered by government for the destruction. The principal crops are coffice and sugar." Larg tracts are covered by the mulberry. A revised revenue settle ment was made in 1843, when the amount of the government assessment was fixed for three successive periods of five yes each; in the last of which (commencing in April, 1853) it w

E.I.C. Trigon. Surv. E.I.C. Ms. Doc. Journ. As Soc. Beng. 1842, xxxvii.— Herbert, Trigon. Surv. of Himalaya.

R.I.C. Ms. Doc.

¹ Horsburgh, Directory, ii, 33.

India Poi Disp. 3 Dec. 1834.

⁹ Bengal Rev. Disp. 25 April, 1851.
Bengal Public, 14 May, 1851.
⁹ India Rev Disp. 11 Oct. 1887.

232

it to exceed 58,157 rupees per annum.4 Cachar is what is Bengal Rev. med a non-regulation district; but the functionaries api inted to its islitical superintendence act under the contail

the Adawlut c urts and Revenue Board, exercised in cuia mity with instructions from the government of B ngal. Upon the death of Kishen Chunder, in 1813, his brother, 1845, ajah Govind Chunder, succeeded to the chief power in ichar. Susequiatly the province became the arena of conntion between the princes of the ne, abouring principality 'Munneepoor,6 one of whom, Gumbeer Sit gh, obtaining the 'Thornton, Hut. cendancy, expel', the reigning prince Cachar was afterards invaded by . . Burmese, who in their turn were exfiled Ly the British, when the legitimate rajah, Govina hunder, was restored, and his country placed under British totection. This took place in 18247 Govind Chunder's Trease with athority was, however, resisted in the northern part of the gra. rovince by Tools Ram Seensputtee; and with a view to the peedy pacification of his dominions, the rajah was in lucid to usign to that individual the many tracts of which he was lready in possession. In 1830 (+ vind Chunder was assasinsted; and there being no . sceno ints, either lineal or dopted, Cachar, with the except on, f Tools Rand's territory. apsed to the British, who conferr & a portion upon the rajah of Munneepore,8 and unreved the remainder to their own "Indu Pol Dup. Jominions. \$ "

CADAVAUD, or CARW & R 1 is the British district of I E.L.C. Ma Doe. North Canarr, presidency of Mission's "round city on the south side of the estuary 2 of the Car Naddy. " a very wide a Buchanan, and deep inlet of this sea. The passes into it is intricate, Journ from Mabut at the height of the tule contains (wenty " o feet water." u. 178. Outside the river's mouth is Carwar I ay, a mistead sheltered by islets, called by our sailors" Oy ar Rocks, but by Bossburgh, the natives Coormagor, and having depths ioun four to seven inde Directory, fathoms. At the south side of the bay the air ter is best, and the bottom is of soft mud; and running frees that part is a small but safe cove, with a bottom of soft raid, where Indiamen used formerly to careen. This town was once an important place of commerce, where the East-India Company "Bruce, Annals had a factory in the year 1663,⁴ from which a contribution⁵ Company, 8, 143. was levied in the year 1665 by Sevajee, the renowned founder Mahrunas, 1. 201. 238 1

Disp. 4 Feb. 1846.

Act of the Gov. of Indus, vi. of

of India, v. 10.

Nauve Princes,

3 Dec 1834.

erms to Malabar,

1. 508.

CAK-CAL.

of the Mabratta sway. During the time that it was subject to Hyder Ali and his son Tippoo, it progressively fell is to it present runnous state. Distance direct from Goa, SE, 5 miles; in m Bombay, S.E., 295; from Bangalore, N.W, 26 Lat. 14° 50′, long. 74 15′.

- E.I.C. MS. DOC. CAKAJ. --- A town in the native state of Odeipoor, on the south-west frontier of Bengal, distant N.E. from Odeipoor 1 miles. Lat. 22° 58', long. 83° 49'.
- E.I.C. Ms Doc. CAKSA, in the British district of Bancoorah, presidency Bengal, a town situate on the line of railway from Calcul to Rancegunje, 26 miles S.E. of the let r Lat. 23° f Jong 87° 30'.
- Walker, New Map CALAHANDY.-One of the hill zemudaries belong India. CALAHANDY.-One of the hill zemudaries belong to a Khoond rajah, bounded on the nort'-west by the p state of Patna, on the south-west frontier of Bengal; on east by that of Boad, the inder andent hill tribes of Cutt and by the petty hill state of Lypoor, which also bounds if the south-test; and on the west by Berar and Kernall lies between it. 19° 3'-20° \$0', and long. 82° 49'-83° i is 105 miles in length from worth to south, and forty-si breadth
- F.I C Ms. Doc

E.I C. Ms Doc.

¹ Medical Topog

2 Sims, Survey of

Calcutta, 9.

of Calcutta, 88.

79' 47'. CALCAUD, in the British district of Tinnevelly, presid of Madras, a town 13 miles 8 W. from Tinnevelly, 40 E. of Trivandrum Lat. 8' 22, long. 77' 20.

CALASTRY, in the Tratian district of North Arcot, p

dency of Madras, a town on the right bank of the river and another the river and the r

CALCUTTA.—The principal place of the presidency of gal, and the metropelie of Branch India. It is situate o left bank of the river Hoog'y, a branch of the Ganges, reg by Hindoos as the continuation of the sacred stream, is distant by the river a course about a hundred miles from sea.¹ Its extent along the river bank from north to see about four miles and a half, and its breadth from the the Gircular Road measures about a mile and a half, the site, which comprises an area of nearly eight square being inclosed between the river and the line of the trenchment known as the Mahratta Ditch. This circumva now almost obliterated, was intended as a defence again 224

cursions of the Mahrattas, and was commenced in 1742. It sued from the river on the north, and proceeding in au sterly course for the distance of half a mile, curved to the uth-cost, in which direction it was carried for about three iles and a half when, taking a south-westerly direction, it as designed again to communicate with the river, and thus stirely to invest the city on the land side. The section of te ditch at the south-western and e was, however, never comleted. Bestend the Mahratta D teh, running parallel with ie present Circular Road, the endous of Calcutta are studd d ith numerous suburbs, the mit upal of which are Chitpore, n the north Nunderbagh, Belen Sunlah, Sealdah, Entally, and lallygum, on the east and sou b-east; and Bhowandepore Ulipore, and Kidderr we, on the south. On the opposite side if the river he the valages of Sceepore, Howrah, and Sulkes, iontaining the salt-go also or way houses of the government ind several extensive manufactories, but depending for their prosperity chiefly upon their dock and ship-buo ling estaa blishments.

1. The approach to Calcutta by the ever first the sea is marked by a series of elegant moneous at Garden deach, surbounded by Livis with descend to the waters edge. Off this point anchorage is afforded to the magniau at steamers plying between the and Calcutta, by means of which the semi-monthly con in Aation with Escope is carried on A little to the nort of Garden Less h are situal ; the government dockyards, show these, the canal designated Tolly's Nullah form. a part on with the rater. To thes subceeds the arsenal, and still bight oup is Fort William. From this point the appearance of Csicutta becomes grand and maposing.3 s Alexander, Heber, writing tharty juars ago, describes the scene from the India, 52 fort as striking, " larging on the left the lingly, with its forest of masts an ils seen through the storas of a double row of trees. On the right is the distinct car d Chowringhee, lately a mere scattered suburb, but now alme A as closely built as, and very little less extensive than Calcuta. In front is the Esplanade, containing the Town Hall, the Government House, and many handsome private dwellings, the whole so like some parts of Petersburg that it was hardly possible to . fancy myself anywhere else" Above the Laplanade, on the

river-bank, is Chandpaul Ghaut, the principal Landing-principal the city : and from this point a noble strand extends northwards, clong which are many fine buildings, including the Custom-house, the New Mint, and other government officed Many glouts, or landing-places, communicate with various parts of the town, and finally the Circular Canal bounds the metropolis at its northern extremity, and separates it from the suburb of Chitpore. A line intersecting the city eastward froi Bebee Ross Ghaut, on the river-bank, to the Upper Circula Road, may be regarded as the boundary between the native an the European divisions, the northern portion including th area appropriated to the native population, and the souther comprehending the space occupied by the European cos munity. One point of difference, how ever, observable in th two localities is, that a considerable part of the Europes division is inhabited by "natives, chiefly Mussulmans and th lower castes of Hindoos, while very few Christians have the abode in the native quarter."4 In this last-mentioned divisit the streets, a no most oriental towns, are narrow, though f houses of the v-atthier classes are lofty. Some few are bu in the form of a kollow square, with an area of from fifty to bundred feet way, which, when lighted at on the occasi of festivals, has a handsome appearance. The other divisi is European in character and appearance, as well as in por lation. It has is city and its court end, the one intersect by several noble streets, and the other adorned with the p dences of government functionaries and opulent merchan In this latter quarter which is called Chowringhee, the hou! are constructed in the Greeian style of building, ornamen with spacious versidahe; and from their imposing exteri Calcutta has not up sually been dignified by the appellation " the City of Palaces." Between Chowringhet and the r an extensive space intervenes, designated the L-i lanade, which is situate Fort William. This fort is stated to sure every other in India in strength and regularity Its for octagonal, five of its sides being landward, and three fat the river. Its foundations were laid by Clive, who comment the works soon after the battle of Plassey; and its compledates from the year 1773. The fort mounts 619 guns. Or to its brackish character, the water of the river is gene

⁴ Bengal and Agra Guide, 1841, vol. i. part ul. 38

Į

hfit for general use, and the liver dependence for a wholesome upply of this necessary of his rests upon artificial tanks, which stain their stores from the periodical rans The number of nese reservoirs, public and private, which have been conructed in various parts of the city, amounts to 1,043 5 Fifteen I them are public tanks. The largest and best of this class situate in Tank Square, and is repletionshed from the river using the freshes, in the month of September, when the water i sweet to the sea. the majority of the real ander are filled The supply required for watering the uring the rains. treets, and other purposes, is rau d from the river by means f a steam-engine Attempts have been made from time to ime, to obtain water by boring through the strata in search If subterianean springs, but not a were reach us at a depth of Bengal Mil. 181 feet; and at this point the boring operations terminated. No accurate census of the pupulation apperts to have been aken until the year 1550. Various -stimutes were made 687. rom time to time, differing widdle from a th other, and bearng in no instance even a tolerable sporos matica to the truth. According to the census of May, 1850, taken by order of the shief magistrate, the population is as follo rr :---

5	Sim	ı, 8	urvey,
ui	t sur	ra,	26.

Disp. 22 March, 1848. Journ. As Soc Beng 1840, p.

Europeans .	• •		6,233
Eurasians	· · · · ·		i.615
Americans		۰. ۲	v92
Chinese	· •• •		847
Asiatics	•• ••• ••	•• •	15,842
Handoos	•••••		274,335
. Mahomedau	•••••••	· ···	110,919
4		, s	413 18.2

The number of residences amounts to 62,5:15; consisting of 5,950 one-storied houses, 6,438 of two stories, 721 of three, ten of four, and one of five stories; and 49,115 huts. Among the public buildings are the Government House, erected by the Marquis Wellesley in 1804, at a cost of 130,0007.; the Town Hall on the Esplanade, bu.'t in the Doric style of architecture ; the Supreme Court of Julicature; the Madrissa and Hindoo colleges; La Martinière, an institution in which twenty boys

* Progeny of white fathers and native mothers.

\$

river-bank, is Chandpaul Ghaut, the princ pal landing-plac # the city : and from this point a noble strand extends no in wards, slong which are many fine buildings, including a Custom-house, the New Mint, and other government off a Many glouts, or landing-places, communicate with var 1 parts of the town, and finally the Circular Canal bounds i metropolis at its northern extremity, and separates it from r suburb of Chitpore. A line intersecting the city eastward t i Bebee Ross Ghaut, on the river-bank, to the Upper Cire Road, may be regarded s. the boundary between the native the European divisions, the nuthern portion including area appropriated to the native population, and the sout comprehending the space or miled by the Luroyean . munity. One point of difference, Low over, observable in two localities is, that a considerable part of the Europ division is inhabited by "natives, chiefly Massulmans age lower castes of Hindoos, while very few Christians have abode in the native quarter."4 In this last-mentioned div i the streets, a .r most oriental towns, are narrow, thoug' houses of the vealthier classes are lofty. Some few are (in the form of a kollow square, with an area of from fifty i way, which, when lighted up on the oce 1 hundred feet of festivals, has a handsome appearance. The other di i is European in there we and appearance, as well as in t lation. It has us cuy and its court end, the one interest by several noble structs, and the other adorm I with the dences of government functionaries and opvient merc': In this latter quarter which is called Chowringhee, the b are constructed in the Greekan style of building, ornam! with spacious versidahs; and from their imposing exi Calcutta has not us sually been dignified by the appellat: "the City of Palaces," Between Chowringhet and the an extensive space intervenes, designated the I's lanace which is situate Fort William. This fort is stated to s every other in India in strength and regularity Jis fe octagonal, five of its sides being landward, and three the river. Its foundations were laid by Clive, who comm the works soon after the battle of Plassey; and its com dates from the year 1773. The fort mounts 619 guns. to its brackish character, the water of the river is ge 236

⁴ Bengal and Agra Guide, 1841, vol. i. part iti. 38

nfit for general use, and the clivef dependence for a wholesome apply of this necessary of his rests upon artificial tanks, which btain their stores from the periodical rans. The number of tese reservoirs, public and private, which have been conpructed in various parts of the city, amounts to 1,043 5 Fifteen & Sims, Survey, I them are public tanks. The largest and best of this class i situate in Tank Square, and is replenished from the river uring the freshes, in the month of September, when the water i sweet to the sea. the majority of the real ander are filled The supply required for watering the aring the rains. treets, and other purposes, is ran d from t'e river by means f a steam-engine. Attempta have been made, from time to ime, to obtain water by boring through the strata in search af subterranean springs, but non-s were reache uf at a depth of 181 feet, and at this point the boring operations terminated. No accurate census of the p. pulation appers to have been Beng 1840, p. aken until the year 1550 Various estimates were made 687. rom time to time, differing widdly from a m other and bearand a province of a tolerable suprovement of the truth. r According to the census of May, 1850, taken by order of the

* chief magistrate, the population is as follo ** :---

Europeans						6,233
Eurasians •						. 1.615
Americans					1	s9 2
Chinese .			• ••		,	847
Asiatica			•••			. 5,842
Hupdous						1.1,335
Mahomedau	••	•-	• •		<i></i>	110,919
•					-	
					. *	413.182
					· ·	

ut supra, 26.

⁶ Bongal Mil. Disp. 22 March, 1842.

The number of residences amounts to 62,563; consisting of 5,950 one-storied houses, 6,438 of two storses, 721 of three, ten of four, and one of five stories; and 49,445 huts. Among the public buildings are the Government House, erected by the Marquis Wellesley in 1804, at a cost of 130,0007.; the Town Hall on the Esplanade, built in the Doric style of architecture ; the Supreme Court of Jalicature; the Madrissa and Hindoo colleges; La Martinière, an institution in which twenty boys

* Progeny of white fathers and native mothers.

and thirty girls are educated from funds bequeathed by Ger a Claude Martin, originally a common soldier in the French a iv but subsequently a major-general in the East-India Comps service; Metcalfe Hall, erected by subscription, as a pil. testimonial of the estimation in which the character of b late Lord Metcalfe was held by the population of Calcus the Ochterlany Manument, raised in honour of Sir I i Ochterlony, and designed in the Saracenie style, to mark h friendly feeling which the general always show d towards h followers of the Prophet. At the south-west angle of the is a ghat, erected to perpetuate the memory of James Pru one of the most enument men of his age; and at a supri i tance from it is the monament commemorative of the net i of Maharajpore and Punniar, constructed flom the cast captured on those fields 7 There are also the rooms of Asiatic Society, au instruction founded in 1744 of Sir Wi Jones; St. Faul's Calaedral, recently erected, through exertions and manificence of Rishop Wilson, aided by grant of 15,000L fi ma the East-India Company, the Sil church in Tank Square; Writers' Buildings in the same loce and the theatre in Park Street, Chowringhee. In Calcutt i also located the Bank of Bengal, the Union Bank, and I Bengal Chamber of Commerce. On the opposite side of over, and facing Gorden Reach, 24 Bishop's College, situa (the north of fe Botanical Gaidens! This institution funded for the purpose of instrucing native youther others in the doct-me and discipline of Christianity, in ord their becoming preachers, catechists, and schoolmasters, 11 the Society for the Propagation of the Caspel in Foreign 11

The Hindoos have 167 buildings devoted to their relight the Mahomedans 74. There is also a Chinese temple. (1) religious denominations, helding a faith and practising wolmore or less pure, have also places of assemblage. The have a synagogue; there is one Greek and one Armichurch, three Baptist chapels, and two belonging to Ind 1 dents not Baptists; while the adherents to the Chur (Rome have five. Of the places of worship connected with national churches, the Church of England has eight, the sblished Church of Scotland one, and firs Free Church clatter country one.

7 Calcutta Rev_&

⁸ Ind**iá** Eccles, Disp. 26 Oct. 1842.

Among the charitable institutions are St. James' Schools, stituted by Bishop Middleton; the European Female Orphan ylum, established for the education of female European phans; the Benevolent Institution, designed for the instrucin of indigent Christian children; the Free School and burch; the Church Missionzav Almshouses; the Leper ylum; and the General Assembly's Institution.

About three miles below Calcutta are situate the Botanical ardens, occupying the north-wist bank of the Hoogly at larden Reach. These gardens were established in the latter art of the last century, for the purpose of improving the ptanical, roductions of India, and promoting the interchange f plants with other countries

The highest spring-ude in the Looghly at Calcutta, Letween he 1st November, 1844, and the 30th November, 1847 appears have occurred on the 28th August. 1847, when it rose twenty : free feet and a quarter above the silt of the entrance-dock at fidderpore. Under the influence of storms and hur manes, the ide in the Hoogly has occasional great'y exceeded its ordiary level An instauce occurred con the 20th and 21st May, \$33, when the embank.rents of the river were destroyed, and reat devastation ensued In the beginning of March the ver is at its lowest; and the freshes are at their height in eptember, when the tides are scarcely visible, and the riverfater is sweet to the sea. Should there be any fundation for he suspicion that the channel of the Hooghly ; gradually pling up, and will ultimately crase to be navigable, it has been suggested that the river Mutwal, flowing about twentyive miles more to the et and, is well calculated to supply its slace, and might be connered with Calcutta by a ship-canal r railway.9

The most elevated part of Calcutta is in Clive Street, where pp 406-486. t is thirty feet above the scalevel at low water.

Immediately opposite Clive Street and the Custom-house, but n the opposite bank of the river, and in the suburb of Howrah. s the terminus of the Eas. India Railway. At this point the width of the river barely exceeds that of the Thanes at Waterloo Bridge, and a forry has been found to suffice for the maintenance of the more limited communication which has hitherto subsisted between the city and its western suburbs. But a different state

239

⁹ Friend of India Journal, 1858,

CALCUTTA,

of things is about to epring up. A section of the raw twenty-two miles in length, between Howrah and Band m passing through Scrampore, Hooghly, and Chmsura, is i eve of completion, and will probably be opened previc the close of the present year (1853). Upon this event de place, a stream of population will be daily pouring into C while another will be seeking egress from the city; an tedious mode of crossing the river will be then indisper Railways and a ferry are not links of the same chain latter will doubtless give way, and its place be shortly of by a substantial bridge thrown over the river in the indivicinity of the terminus.

A company has been formed for the purpose of **p** is the chief cities of India with gas. Calcutta is to be the est point for its operations; and it may be confidently expect a very brief period will be permitted to elapse before the s defactive system of lighting the city with eil-lamps is \$ superceded.³

The mean temperature at Calcutta is about 66° in . a 69° in February, 80° in March. 55° in April and May a June, 81° in July, 82° in August and September, 79 in 74° in November, and 66° in Preember.² The annu b rain during six years, commenting with 1530, average for methes.⁸

15.1552 an act was passed, authorizing an ascess the owners of houses and landed proprietors, and due a appointment of commissioners, to be elected by the rest to apply the proceeds in cleansing, improving, and call the town.

Calcutta owes its origin to Governor Charnock, who tr # the Company's factory from the town of Hoogly to the # side of the river. In 170° certain villages, occupyin! whereon Calcutta now stands, where assigned to the Col recognition of a present made by them to Azim, a son of zebe. They were forthwith fortified, and the new B tlement, in compliment to the them to build king of received the name of Fort William. Calcutta was the one of the villages transferred; and hence the appe which the capital of British India has ance been kno humble was its origin in the last year of the seventeent

¹ Friend of India Journal, 1853, p. 362

- 1

² Topography of Calcutta, 73.

⁸ Top ut norm, 98

CALICUT.

is the commencement of the succeeding century, it was the ice whence strangers from a far-distant country gave law to a ge part of India, and half a century more brought the entire untry under their control. For a long period no one expected th a result, and circumstances gave little promise of it In 53, Sooraj-oo-Dewlah, the then soubabdar or nawaub of ngal, whose haved of the English was extreme, having ptured the Enclish factory at Cossimbazar, proceeded to ack Calcutta, which, little prepared for such an assau't, and andoned by some who ought to have been foremost in its Tence, yielded after two days' slege. The Company's sernts of course became prisoners of war, and were treated th a degree of barbarity hardly to be expected from such a ler as was the soubahdar of Bengil It will be unn-cessary give details; the horrors of the Black-hole have ob aned a ace in Indian history, which will not allow of their being rgotten. Vengeance, however, followed from Madra- though mewhat tardily. Clive had just strived there from England. d on him happily devolved the duty of commanding the force spatched for the recovery of Calcutta, it being no less happily ded by a squadron under the command of Admiral Watson, alcutta was retaken, and peace with the soubabdar restored. he disputes between the English and French, however, caused he renewal of war not long after, and the well-b: swn battle f Plassy terminated in a manner fail to the hopes of the oubahdar. From this time the English continued to increase n power and influence. In 1765 the emperor of Delhi conerred upon the East-India Company the dewateny of the three rovinces of Bengal, Behar, and Orissa. The duties of dewanny onsisting in the collection and management of the revenues, he gift of the dewanny was subcturtially the gift of the proinces. Thus did this part of India become absolutely British. nd in this manuer originated that mighty empire which in less han ninety years has been matured into that which it is now een to be. Calcutta is in lat. 22° 34', long 88° 25'.

A CALICUT, in the Br ish district of Malabar, a seaport win * It is situate on the open beach, there being neither Buchanan, Narr. ver nor haven, and ship annat anchor in the open sea; large of a Journey from 3

* Colicodu of Buchanan,

Madras, through Mysore, Canara, and Malabar, ii. 474.

241

itu

2

R

CALICUT.

1 Horsburgh, East-India Directory, i 512 Journ. Roy. As. Soc 11 Sto-Edye, on the Seaports of Malabar

Bartolomeo,
Voyage to the East-Indies, 143.
Faria y Sousa (translation), i, 45.

4 Id. 1, 156.

5 Id i 194.

⁶ Forbes, Orh atal Memoirs, 1 804

⁷ Buchanan, Narr of a Journ from Madres, through Mysore, Canara, and Malabar, ii. 474

ones two or three miles from land, in five or six fathoms' w smaller ones within a rocky bank abreast of the town, he s. on it three fathoms water. Formerly a place of great mportance, few vestiges of its grandeur remain. The succe me of the Tamuri rajah or zamorin, who ence lived here in 1 st splendour, are no longer independent princes, but stipendi wa of the East-India Company. The haven, said in have be on a capacious,* has been filled up by finited sand. It as visited by Varco de Gama in 1498, being the first pla i India touched at a either by him or any other European regator. * It then contained many stately buildings, especie as Brahminical temple, not inferior to the greatest mousste in In 1510, the Portuguese, commanded by i not Pottugal. queriue, landed, burned the town, and plund red4 the piece of the zamorin, who, however, nulying his followers, put un to flight, and made them sail away, having suffered heavy \$3.

In 1518 the zamorin concluded a proce with the F the guess, and permitted them to build' a fort, or rath r a lot as factory here. In 1616 the English East-India Company falished⁴ a factory at Calmut. Forbes, who visited the pla ky 1772, speaks of it as offering "very little to interest a fuveller, being chiefly composed of low huts, shaded by coce was trees, on a sandy shore. In this amplement situation," he it times, "the English, French, Danes, and Portuguess, and "heir respective factories, where they hoisted their nat ar fags."

According to native tradition and accounts, a principle Cheruman, having divided Malabar among the succious the present chieftains, had nothing remaining to act to Tamuri, from whom descended the chief whom the Pt guese found in possess on. Therewoon he gave that persuits his sword, "with all the turnivery" in which a cock crowith a small temple here could be leard. This formed the or he dominions of the Tamuri, and was called Coheeda, or the Cock-crowing."

Notwithstanding this scanty domain, the Tamuri raj hu zamorin became by far the most powerful chieftam of 142 bar; and the family enjoyed great prosperity until the Neurean invasion of the country, in 1766, when the individual who was zamorin at that juncture, having endeavoured to the re-

CALICUT.

iate Hyder Ali by submission, but finding, subsequently, it no reliance could be placed on that unprincipled advener, barricaded his house, fired it, and perished in the nes " Calicut having with other parts of Malabar cast off "Wilks, Historical 1) yoke of Hydor, was, in 1773.9 reconquered by the Myso- o Id U. 158. m ruler, whose forces were, however, in 1782, driven out by British.1 Tippoo Sultan retook the place in 175'., and 114. is 404, 406. i lated the inhamatents with a studied and detestable cours, as described by Rartolomeo," who was then in the vicinity :-- "voyinge to the He was preceded by \$0,000 barbar ans, who butchered every East-Indies, 141. rson who came in their way, and by his heavy cannon, under e command of General Lally, at the head of a requient of sillery "Thon followed Tippoo Sultan himself, riding on an (ophant, and behand marched another corps, consuling of (1000 men also. The munner in which he behaved to the · habitants of Calicut was horrid A great part of them, both ale and female, were hung: He first tied up the mothers, id their responded the children from their necks. The cruel rant caused several Christians and heathens to be brought and made fist to the feet of his elephants, which I bre then obliged to drag them about till their limbs fell in eces from their bodies" Such of the men as were not immeately massacred, whether Brahminists or Christians, were " rably subjected to the initiatory rite of Mahomedanism, or best had the option of submitting thereto or being hanged. the foreign merchants and factors were expelled, and with the e w of attorly running it, the cocoanut-trees and sandal-trees is the adjoining country were cut down, and the pepper-vines : brn up by the roots. The city was almost completely demoi shed, and most of the materials taken to Nellura,⁸ six miles Buchanan, ii. to the south-eastward, where they were used to build a fort 474. ind town called by Tippoo Sultan, Furruckabad, or Fortunate Wilks, Historical "Town, "a fancy," says Colonel Wilks, "which afterwards nearly proved fical to his troops, by leaving them the choice of a ruin or an unfinished work as points of retreat and rendezvous." In the latter part of 1790, the Mysorean force having been concentrated in the neighbourhood of Calicut, was attacked by a British detachment commanded by Colonel Hartley,5 and totally defeated; Tippoo's general was made 5 1d. 111. 109, 110. prisoner with 900 of his men, and 1,500 more laid down their 248

Sketches, i 475.

Sketches, iii, 8,

arms at the "fortunate town," whither they had been pursued by the conquerors. Under the treaty concluded in 1792. which deprived Tippoo of half his dominions, Calicut fell to the share of the East-India Company, and was formally not reporated with the British dominions. After this event the scattered survivors of the population returned and rebuilt the ... dwellings; and Bachanan, at the time f his visit in 1: W, tornd the number of houses considerable, and the prosper 'y and population rapidly on the increase. Distance from Box Day S.E., 566 miles; Mar adore, S.E., 130; Cannanore, S R. 50, Cochin, N.W, 96; Bangalore, S.W., 170; Madran, S.W , 335. Lat. 11° 15', long. 75° 50'.

CALIMERE POINT -A headland, Ground the southeastern extremity of the British district of Tr (re " It is low, and covered with coconnut-trees "1 . Dis int 50 miles S. of Tranquebar. Lat. 10° 17', long. 79° 56'.

CALLIAN DROUG, in the British Letrict of Bollary presidency of Madras, a town six miles W of the route from Madras to Bollary, 41 miles S. of the latter Lat. 11 34 long. 77° 9'.

CALLIANEE, in the British district of Tananh, pres' mey f Bomb y, a town situate on the luse of the Gres Ind an Peninst & Talway, distant 28 miles N F. of Bombay. Lat 19 14, long. 73° 12'.

CALLIAUD, in the British district of Malabar, presidency of Madras, a town on the route from Canuanore to Seringapatam, 20 miles N.E. of the former. Lat. 12" 1', long. \$ 59 40.

E.I C. Ms Dog.

CALLINGER-See KALLIENJVE. CALLWA, in the Braush disoriet of Kurnool, presidency of Madras, a town 19 miles S.E. of Kurnool. 90 miles N.W of Cudday ah. Lat. 15° 9%, long. 78° 16'.

CALP INNEE, in the British district of Rungpore, pressdency of Bengal, a town on the left bank of the Guggot river, 30 miles N W. of Rungpore. Lat. 26° 1', long. 59°.

CALPEL¹* the principal place of the pergunnah of the, * Kalpi of Tassin; Kalpi of the Oordoo .authorities ,' Calpy of Rennell ;* |

Kalpi of Bird, Calpi of Elphinstone, Calpee generally of the British authorities. ⁸ Hust of Goojerat, 85. ⁴ Hust. of India, I. 618. ³ Heber, Journ. L 582.

244

EIC Ms. Doc.

¹ Horsburgh, Directory, i, 587.

EIC. Ms. Doc.

LIC NA De.

E.I C. Ms. Doc.

¹ E.I.C. Ms. Doc.

¹ Busawun Lal, Mem. of Ameen Khan, translated by Prinsep, 807. ² Mem of Map of Hindoostan, 180.

CALPEE.

me name, a town on the right batk of the Jumna The funnel of the river is here a mile and a half wide ,2 but during 2 Garden, Tables e dry season the width of the stream, which then flows of Routes, 110. ider the right bank, is only half a mile, the remainder of the id being a heavy sand. The town, situate among sugged vines,⁸ is in general meanly built, the houses being ... willy of ⁸ Bacon, First ud, though some of a better kind are of kunkur or caloajous conglom rate 4 A small fort is intuate betw in the + Davidson, ver and town, above which its clevation is about fi v feet 5 Traves, 1 176 he site of the fort is naturally strong, having on sh sides in 450. recipitous ravines, but the works at weak and ill-c atrived nd could not resist a serious attack So slight is the opinion ntertained by the natives of the sireneth of the place, that a 1825, a zemiletar in the vicinity, are ing his tenants and abourers to the number of about 500 nach, attempted to take t,6 in the hope of carrying off a considerable treasure* there, 6 Heber, Journ elonging to the British authorities. The attempt was how- Jacquemont. wer, defeated, will the loss of a few hr a on the side pi the int 450 Davidson Travels, issailants, and the zemi dan taker prisoner. Calper was for 1. 179. nerly a more contribute place than at privent, and had a mint; now its principal business is the receipt of the cotton 7 Tieffenthaler, bf Bundlecund, to be t. ansmitte . by ti - Jumna to the lower Hinduston, 1. 187 provinces. Efforts have not been wanter gos, the part of the government to extend the cultur ion of the American species of cotton to this part of Ind a, but the experiments were un w-"reasful.8 Paper" is manufactured here, and the relining of " Royle, in , sugar carried on to such forfer on, that the natives boast, Evidence before with some reason, that it is the finest in the world, and so on Growth of pure, 1 as to resemble the damond in appearance. It is, how- 1848, p 27 , ever, too high-priced to be in general demand The tempera- Trans. of Roy. ture of the atmosphere during the hot winds in the early part | Davidson, i. 176. of summer is very great, + probably in consequence of the

Ітргезьюня, п.

Cotton in India. As Soc. i 278

* According to Jacquemont, 700,0001 # 800,0001, lodged there for the 1 iii. 450. purchase of cotton on account of the East India Company.

⁺ According to Davidson, i in the latter end of June, at Calpee, "at ' Travels, i. 188. half an hour after sunset, the mercury mood at 150° in the open air." This is an extraordinary statement Such heat must destroy all cold-blooded animals, and perhaps all animal life. Fither the thermometer must have been erroneously graduated, or there must have been some maccuracy in observing its intimations; unless the statement be vitilated by a derical or . typographical error.

CAL-CAM.

stagnation of air in the deep, narrow ravines, and the power radiation from the calcareous rocks inclosing them.

population in 1848,³ as ascertained by actual caumera 1 amounted to 18,714.

Calpee is recorded' to have been founded by Basde 1 Vasudova, who reigned at Cambay 4 from the year 330 to 1 The Mussulmans took it in 1196, under the conduct of Inddin Albak, the viceroy of Muhammud, the sovereig Ghor; and in 1527 it passed, by surrender, from the 1 (demasty of Delhi to Baber." On the dissolution of the en 1 of Delhi, consequent on the invasion of Ahmed Shah Doo in 1761, it appears to have been in the hands of the Mahrt | from whom, in 1778, it was taken? by the Bruish, but to quortly reinquished 1 + them. It was transferred to the India Company in 15 2 by the Peishwa, under the tre Bassoin :9 but Mana Cowind Rao, the jaghiredar of Jalour possessed the place, assuming an ettetude hostile to the I government, Calpee was resieved on the 1th December, and, after a few hours resistance, yielded. By subs engagement? in 2 w06, Nana Geviad Rao surrendered al on Cupee to the East India Company. Distance SE Agra 130 miles, S.W. from Cawapore 46, N.W. from . bad 153, N.W. C m Calcutta 647. Lat. 26° 7, loag. 78 CILPER-Sou Kurpe.

CALVENTUILA INLANDS, off the coast of A consist of two divisions. "The north-west group' is conof seven black rocks, of d flores t forms and magnitude of them resembles an old church with a mutilated author is much larger at the top than it is near the base on which it stands; the south-castern division outtwo high rocky islands, covered with trees and bushes. Sentre of these groups is about lat. 16° 53', long. 94° 2

CAMAPURAM.--A town in the native state of rore, in political connection with the presidency of distant N. from Quilon 30 miles. Lat. R² 18', long. 7's CAMBAY.¹*--An ancient city, the capital of a an pact territory in the province of Guzerat, compa between the rivers Myhee and Saburmutty on the

 Shakespear, Mem. on Statistics of N W. Prov.
 128.
 Perishta, I. p lxxvii
 Pinxvii
 Prinsep, India Tables, il. 125.

 Mem 845. Price, Chronological Retrospect, ill 691.
 Franklin, ut supra, 906.
 Duff, Hist. of Mahrattas, ik. 883.

* Treaties with Native Powers p. ix.

9 D'Cruz, Pol. Relations, 215.

l Horsburgh, Directory, ii, 15,

E.I C. Ms. Doc.

E.I.C. Ms. Doc.

¹ History of between t Gujarat, translated by Bird, 114. * Khamb ³ Mem. of Map of of Rennell,³ Hindoortan, 85.

* Khambat of Tasam ; Khambayai of Ali Mohammed Khan of Bennell,² CAMBAY.

, st, and bounded by the British collectorate of Kaira on the . sth, and the Gulf of Cambay on the south. The district tends from lat. 22° 9' to 22° 41', and from long. 72' 20' to i? 5', and contains an area of about 500 square miles. The pulation is 37,000. It is under the political superintendence a the government of Bombay. The city is situate at the and of the gulf of the same name, on the north or right side of the estuary of the river Myhee, here having from two to , ur fathoms water,2 and a tide so rapid, that if a vessel take 2 Horeburgh, e ground, it must incritably overset. This decayed city "is East-india in tory, 1 477. 1 sw only three nules in corcumference," surrounded by a brick " Forbes, Oriental , all perforated for musketry, flanked with fifty-two pregular Mem. i 318. ; wers, without fosse or explanade; the works are out of repair, ad the cannon of the towers of little consequence" It is . tuste on an eminence of inconsiderable elevation at 1 uneven arface, and is in many places the scene of poverty and desolaion, presenting a succession of aninhabited streets, falling) assques, and mouldering palaces. A vast quantity of grought i tones and relics of marble are scattered about the place, I ftesting its former weath and magnificer . As the mounsins whence these muss have been hewn are very distant, the parge of transporting them must have been immense. Forperly all the streets were fortified, and defended by gates, a ew of which still exist in some of the principal streets. Swarms of monkeys, squir els, doves, and parrits occupy the trees and roofs of the houses, the first-named anong these antruders freely indulging their basitual propensity to mischief; but the whole are unmolested by the inhabitants. The palace of the nawaub is in good repair, but built in a style of arc' itecture little attractive to the eye of aste The Jumna Mossed, or principal mosque, a handsome building, was former y a Brahminical temple, and was converted to its present purpose when the Mussulmans stujugated Guzerat. "It forms" a square of 210 + Forbes, 1, 819. feet; a successon of domes of different dimensions, supported by pillars, compose a grand colonnade round the interior area." It was once paved with white purble, which has been gremoved, and replaced with stone. In the town is a curious Jain temple, and beneath it another, which is subterranean, and contains a much-revered image of Parswanath, the pringipal defied coryphæus of the Jains. In the suburbs "are 247

East-India Direc-

CAMBAY.

5 Forbes, i. 320.

some large mausoleums and Mahomedan combs,⁵ in the form of octagon and circular temples, many in a beautiful style of architecture." The grandest was erected to the memory of an emment Mogul, who died of hunger during a grievous famme which almost depopulated this part of the country. The inscription records, that during this frightful dearth the deceased offered a measure of pearls for an equal quantity 'f grain, but being unal-le to procure it, he perished from want.

Cambay vas formerly a place of great trade, und Tieffenthaler in 1751 reckened seventy ver els at anchor here.⁶ It was long celebrated for its manufactures of chantz, silk, and gold stuffs, but when the place was visited by Forbes, the weavers were few and poor, and no merchants or traders of consequence, except the English brokers, were to be found there. Its decline is attributed partly to the oppression of the newauls, and partly to the fact of access to it by water having become more difficult. It, however, still has some celebrity7 for agates, cornelians, and onyxes, which are wrought into ; great variety of ornaments. The best agates and cor. nelians are found in pecul ar strata, about thirty feet below the surface, in a small tract amon : the Rajpeepla hills, on the bank They are not met with in any other part of the Nerbudda. of Guarat, and are generally cut and polished in Cambay. The following account of the processes to which they are subjected is given by a writer of the latter part of the last century :8--" On being taken from their native be they are exposed to the heat of the sun for .wo years (the longer they remain in that situation, the brighter and deeper will be the colour of the stone); fire is sometimes substituted for the solar ray, but with less effect, as the stones frequently crack, and seldom acquire a brilliant lustre. After having undergoue this process they are boiled for two days, and sent to the manufacturers at Cambay. The agates are of different hues: those generally called cornelians are black, white, and red, in shades from the palest yellow to the deepest scarlet." Cambay is a very ancient place, and has had a variety of names at different periods. "Its last transition⁹ was to Cambayet or Khumbayati," the origin of which name is ascribed to a tradition too trivial to be mentioned. After the erection of the Mussulman kingdom of Guzerat,¹ at the close of the fourteenth century, it became the principal

⁶ Beschreibung von Hindustan, ni. 275.

 Tod, Travels 'n Western India, 249.
 Bombay Public
 Disp. 3 Nov. 1862.

^B Porbes, 1 823,

⁹ Tod, 247

¹ Ferishta, iv. 2.

CAMBAY.

sice of the surrounding district. Early in the sixteenth centy it appears to have been a remarkably well-built city, in a i tile country, filled with merchants of all nations, and with manufacturers like those of Flanders² esent nawaub of Cambay is a descendant of Momin Khan, 8 Hist. of India, 427. resent nawaub of Cambay is a ucoordination of Cambay in 1746, ³ Clune, Itinerary of Western Indie, * d who, about ten years afterwards, seized upon Ahmedsbad, Append. 47. om who h. however, after sustaining a long siege, he was_ pelled by the Mahrattas. That marauding nation established Cambay, as in various other places, their claim to chouth. his tribute seens to have been a subject of dispute between e Guicowar and the Peishwa, the latter of whom, Lowever, acceeded in appropriating it; but by the treaty of Bassein it as ceded to the East-India Company. "Se Company are also atitled to half the customs-dutics of 1'm port. The revenue f the newsub is estimated at 3,00,000 (mpany's ruppes, or 0,0001. The Company's tribute was rated in the schedule nnexed to the treaty at 60,000 rupees, or 6,000%, and their hare of the customs realized in 1825 34,000 rupees, or 3,409k The military establishment⁴ of the nawaub consists of 1,700 + EIC, Ms. Doc. peons and horsemen, who are a ployed indiscriminately in Statutics of sevenue, police, and miscellancous dutus; a few pieces of ordnance complete the return of military strength.

The city of Cambay is distant from Bombay, N, 230 miles; from Ahmedabad, S., 52; from Mhow, W, 202. Let 22' 18'. : long. 72° 39'.

CAMBAY, GULF OF, extends between lat. 21°-22°10', long. + E.I.C. Ms. Doc. 71° 50'-72° 40', having a length from north to south of about eighty miles, and a breadth, on an average, of twenty-five It is shallow, and abounds in shoals and sand banks." Numerous and "Forbes, Oriental considerable viven flow into it. Of those, the Saburnuttee, run- Mem. 1. 318. ning in 7 BC in-westerly direction from the Aravulli Mountains. enters the sulf at its head, in lat 22° 10', long, 72° 23'; the Myhee, flow. 1g from the same range, and having a direction south-westerly, enters the gulf in nearly the same latitude as the former river, but more to the east.' Lower down, and also . on the east ade, in lat. 21° 33', the gulf receives the great river Nerbudda; still lower down, on the same side, in lat. 21° 3'. the Taptee ; and on the west side the less considerable streams of the Gooma, Oolowtee, Gelya, and Setroonjee, flowing from 240

The * Elphinstone,

Native States.

CAM-CAN.

⁸ Horsburgh, 1, 475, Kattywar. The tides, which are very high, rising upwards (thirty feet,³ rush in with great rapidity, causing much dange to shipping; and this hazard is greatly increased by the co tinually shifting shoals, caused by the frequent inundations (the rivers. It is, however, an important inlet, being the chain nel by which the abundant and valuable produce of centra Guzerat, and the districts of Ahmedabad and Broach, exported.

CAMBOOP.—A British district, one of the divisions of Lowe Assam. It lies between lat. $25^{\circ} 47'-26^{\circ} 39'$, long. $90^{\circ} 40' 92^{\circ} 10'$; is mnety-two miles in length from east to west, an fifty two in breach; and contains an area¹ of 2,788 squar miles, with a population of 300,000. Limestone has bee recently found in the Banska Dooar, within this district. The discovery is regarded as important, and experimental measur for testing its quality are in progress, under the authority and the government the second seco

GAMUIA P MB, in the British district of Cuddapah, presidency of Madras, a tiven on the right bank of the river Parnar, 13 miles N.W. of Cuddapah. Lat. 14° 36', long. 78' 4'

CANACON.—A town in the Portuguese territory of Goal on the route from (-o., to Honahwar, 82 miles S.E. of the former. Lat. 15° 2', ang. 74° 2°.

CANARA, a Brush district under the presidency of Madras, is a tract of territory of some length, but of incon sider blo breadth.' The name applied to this country i unknown to the natives, and is considered to be a European con uption² of Carnata, the name of one of the ancient Hindo kingdoms of the Deccan. The district now denominated Canara is bounded on the north by the Portuguese territor of ploa and the Bombay presidency; 4 the cast by the Bom bay presidency, the territory of the rajah of Lysore, and the British district of Coorg; on the south by Cong and the British district of Malabar; and on the west by the Indian Ocean and the territory of Goa. It lies between lat 12° 11'-15° 30', long. 74° 9'-75° 44', and has an area of 7,720* square miles. It is popularly divided into North and South Canara ; and for the purpose of description it may be convenient to adhere to the division.

¹ Parliamentar**y** Return, April, 1851.

⁹ Bangai Public Disp. 18 Oct. 1854 E.I.C. Ms. Dr

LIC Ma Doe

² Buchanan, Journey from Madras, in 103. Wilks, Historical Sketches, I. 8

⁸ Parliamentary Return, April, 1851.

EIC. Ms Doc.

NORTH CANARA MAY be regarded as that part of the district

CANARA.

ıg between lat. 13° 35' - 15° 30', long. 74° 9' - 75° 10'. i > seacoast of North Canara h is scarcely any sinuosities, and , hundred miles in length but within its whole extent there shardly a landlocked or toterably safe station for square-There are, however, numerous creeks and « zed vessels. * its; as that of Condapore in the southern part, that of (ore or Honahwar to the ner), that of Murji or Mirjan » I farther north, and that of Cadavaud at the northern fronir. These inlets receive numerous streams, flowing down as . rents from the Ghauts, where we monsoon rains fall with. digious violence. On entering the low country lying tween the Ghauts and the coast, their courses become slow, mouil, and affected by the tides. Of those streams the mostasiderable are the Gurget, falling into the inlet of Condare; the Sheravutty, into that of Onois or Honahwar; the jodry, into that of Mirjan; the Gan as My, discirboguing felf a new miles more to the north ; and the Kauly Nuddy. Il ng into the Bay of Karwar. The sheet at a ster forming the tuary or backwater of Mirji or Mirjan, by shice the Toodry is us to the sea, is represented a real the of being formed 4 Mena of Lieut.to a useful harbour. The bas at the state is flanked by Col Lawe, Chief 1 wo bold headlands, upon which are for nt superim re of stone. 1845. farmshing material on the spot for the constructions of a sear sall, at a comparatively small expense. The scientific maniner im whose authority the above particulars are stated, thus conaludes his note on the subject .- " This river' [the Tudri], from 5 Mem. at supra. its great expanse uside, and the large places on its eastern bank, possesses all the requisites for a valuable haven, where patimars and small vessels might take refuge and lie in safety through the south-west monsoon, and on the shores of which the valuable products and cotton from the country above, and the neighbouring ghats, might be stored up ready for exportation." A more recent inspection by the collector of the dis-. trut and Captain F. Cotton, of the engineers, seems to have impressed the observers with even more favourable opinions. The advantages of the place are thus enumerated by those gentlemen : "" It presents a large natural harbour, forming the " Letter from mouth of a considerable river, which runs down from the Coll of Canara, Western Ghats, and is navigable for about fifteen or twenty Contro Control miles, as far as a place mined Oopenputton. Its entrance, teo, Bombay, 9 March, 1847. 251

which is protected by high hills on each side, has a depth of water over the bar, which, as far as could be judged by two measurements, is about stateen or seventeen feet at high tale and may be increased during the spring tides to about nincteen or twenty feet. The depth inside the harbour is much greater, being about twenty-five feet, and in some places more and this so close to the shore, that vessels of a large are might lie so near as to be laden from the bank without the use of boats at all; and there is ample room for almost ary number of vessels to the in deep water. Captain Cotter seems to consider that it presents greater natural advantage as a port than any one on this coast between Bombay and Cochin.

The lands along the courses of the streams, and those of the plain country in general, where water may be obtained by dig ging to the double of a long we feet, are well suited for cultivation. The rice-hands' esting the staple on p, generally produce pulse during the course of the sugar-cane is also cultivated though to no great extent; the black-pepper vine? thrive us the wooded valleys of it. Ghat., and the botelnut is also m object of culture. The climate of the lowlands is considered unhealt'y, producing intermitty as and other fevers.

Until lately, North Camara could scarcely be said to possess any road at all; but since Coonga has become a place of some importance for the ships est of cotton, attention habeen drawn to the improvement of the means of communication with the country inland. A road from Dharwar b Sirey was formed some time since; but this affording but imperfect accommodation, runther has lately been constructed opening a direct communi-stion for the entire distance betwee Dharwar and Coomta.⁴

opening a direct communation ⁹ India Pub, Dap. ⁸ Sept. 1847. ⁸ EIC. Ms. Dec. SOUTH ('ARABA' is the 12° 11'-13' 89' long 71' 4'

SOUTH ('ANABA' is the portion lying between la 12° 11'-13' 39', long. 74' 45'-75° 42'. It has the advantag of a seacoast of upwards of a hundred miles in length, wil numerous inlets available for fishing-boats, and one seapor Mangalore, now accessible only to vessels of small burthen, by capable of being improved so as to admit ships of large draugl

¹ Mem. ut supra.

* Col. Laws, in September, 1839, found the depth of water on the b only about ten feet.

² Buchanan, -Journey through Mysore, tanara, and Matat r, iii, 136-162 ⁸ Id. 15

· 252

CANARA.

ing the seashore the country is generally low and level, yet : without hills, but which are i no great elevation, consistof sand, gravel, and clay. The low grounds, if carefully civated, are copable of producing in perfection, and in greater adance that the population of the district can consume, "i, cocoanut-palms, sugar-cane and pulse of various kinds. mayward traverse this maritume tract, and terminate in estu-* is affected by the tide The mel est mee-lands extend along i banks of those waters, the productiveness of the soil being L ch furthered by the facilities for irrigation. The eastern to I north-eastern parts are the main hilly, compress the instern and south-wearing decivities of the Ghauts, junus which project to with a fire miles of the sea. The hilly a intry is but little a supted for the growth of gread, but "Bur man, in ich of it is covered with forests of the ", "yld in a go, and ", "" Im. These parts are in ested with tike . There is great divers if it the clases of the population, of uch the Brahminists are supposed to be the most numerous. ie Jains, who have ne ; vanished from many other parts of , idia, are here still here rous The res ive is composed of " stives professing Chris county, d scendants of those converted

"If the Portuguese, and of course of the Romas" in reh, and - Jussulmans and a few Jews. The ewere formerly many slaves · y birth, adscripti glober, and con- dered as a sort of live-stock * 1 d. in 100, 101. aseparable from the soil. Or . lose oppressed beings the mincipal were the Corars, why like the Helpts of Lacoura. were the descendants of those who once possessed and ruled the country. Brush India, however, by a recent act of its government, has a brugated slavery4 throughout every part of 4 Act of the Gove. of India, v. of its widely-spread dominions. 1848.

The means of transit in South Canara are not great. There are two routes from the Mysore territory to Mangalore, both passing through Buntwalls, the one by Ballaria Droog, the other by Mercara. Both these routos are connected with Bangalore, and thence with Arcot and Madras; but the former proceeds from Bangalore by Chunraipatam; the latter more to the southward by Seringapatam.

The entire population of the two tracts constituting the district is officially returned at 1,056,333 * The government * Census of 1852.

253

CANARA.

⁶ Madras Rev Disp. 22 Aug. 1849.

assessment, though on the whole moderate, is said to h unequally distributed, and a new survey is in contemplation

The early 'vistory of the country known as Canara is observed and the atlempt to trace it would be neither useful nor int resting. Soon after the middle of the last century, it fell int the hands of the adve turer Hyder Ah; and on the fall his son Tippoo, in 1795, it passed to the East-India Company

In the year 1837 serious disturbances broke out in your Canara. The chief seats of the incurrection were the distinct of Poottoer and Umrsoolea, a portion of the possessions the rajah of Coorg, which being situated below the Glaud and i ' shited by a people more nearly alled to the population of Canara than to that of Court was Istached from Cost after its conjuct by the Privish and annexed to the Cana collectorate. The revolt was herd + by a person named Posts Buswapah, who, ander the name of Callianciah Sawmy, pri tended to be the returnentative of the late rengning family t Coorg. He chain a; however, M support from the inhah tants of Coorg proper, who, on Tue contrary, afforded the services with the utm st zcal and activity towards the represion of the rebuildon. In the two districts below the Ghaul the result was his different; there the insurrection appears (have been nearly universal, and the whole of the headmen ar government officers are la licrage to have been involved in f but it was sufficient to drive to to what the loss of easty ment a detachment which had marched from Mangalore to Poottor > to act against them. The rebel force ventured to make a attack upon Mangalore, and though unsuccessful, they we able to deal w by fire the public buildings and a portion : the town. For want of sufficient means of carriage, the troop despatched from Bombay to quell the insurrection, were anab to advance into the interior of Canara so rapidly as wo have been resirable; and the larger portion of the labo devolved upon the Coorg Dewan and his followers. Throug their exertions the rebellion was repressed, and the person the pretender secured; and as a mark of the approbation wi which the zeal, activity, and courage of the virtors were a garded by the government, the whole of the treasure rect tured from the insurgents was made over to them as pri-

treasure amounted to 31,924 rupees; and upon the "rnment order for its distribution being communicated to . Joorgs, they with one accord declined receiving it, on the Ind that its acceptance would subject them to the impu-.; n of having been influenced by mercenary motives; an iple of high feeling, rare ever where, and most rare in The disaffection of the inhabitants of the newly-() h. inched districts has been ascribed to the novelty of the cira stances in which J*; foun' themselves physed, they i ng been subjected i hewhat suddenly and prematurely t system of fiscal and gadicial administration to whether renever been accustomed, and ther country we what 4 ally incorporated with a district long under the Company's · lations.7

"he principal towns. vi 'in North Vie ara, Condapoor, Madras Pol Disp. 1 cull, Honahwar, Cox ana, Mujan, Unko'a Sedashevagurh ; 28 June, 1841 1d. 28 June, 1843 1 South Canara, Mangure, Buntwalla, Oodapee, Barkoor, s rkull, and Jamalabad, and noticed under their names in the " habetical arrangement "

JANARAC, 1 in the British district of Fooree, or southern 1 E 16. Ms. Doc. t ision of Cuttack, provelency of Bengal, a Low on the northstern coast of the Bay of Bougal, in Marpart called the issa Coast.² The land here is rather love havi .; a level and ² Horsburkh. 2 tren aspect, with a strep thirdy beach, which may be ap- tory, i. as, 607 I bached to within one and s at . nle by large ships-

Twe or six miles wouth from Canarac are the remains " of " As. Res IV. 326to celebrated temp of the sun, popularly denominated by Cuttark. ' ie Britisk, the Blacs Pagoda. It's jagmohan ar vestibule is ac only part of the building which remains in tolerable preervation. 776 great tower has been shattered by some extrardinary convulsion, other earthquake or thunderstorm, but a part has been left standing, about T20 feet high, which, viewed it a distance from sea, has the appearance of a ship under sail. The ground-plan of the jagmohan is a square of saxty feet, the walls being also sixty feet in height, so that the interior is a regular cube. The walls in some parts are twenty feet thick, and support a pyramidal roof of stones, which overhang each other like inverted stairs, until they approach near enough to support nine huge iron bars from twelve to eighteen feet long. and nearly one foot square, laid scross, on which rests a pyra-

7 India Pol. Dap 31 May, 1898

East-India Direc-

829-Surling, on

are sculptured mythological figures, and representations of nymphs and celestial choristers, dancing and playing on musical instruments, and some in the most obscene⁴ attitude

There are besides innumerable representations of irration

animals, principally lions, transpling on elephants or prostrihuman beings. Some of the blocks of stone measure fifth or sixteen feet in length, six or eight feet in breadth, and tw or three in thickness. On each of the four faces of this buling is a fine rectangular doorway, $h_{1,2,+}^{1,2,+}$ twenty feet high aieight feet wide; the architecture and posts of which are inducated -chlorite, sculptured elasorately and tastefully in arabesques, filinge, flowers, and induces of men, mythologic beings, and various irrational creatures. The general mater of the body of the bullding is red grante, though there also much black basalt, from which is probably derived t popular name of the building. The total area of the why establishment was a equare of .50 yards, inclosed by a w

⁴ Bacon, First Impressions, I. 184.

⁶ Ayeen Akbery, ii. 18.

B.I C. Ms. Doc.

E I C. Ms. Doc.

77° 28'.

CANCOOPA.-A town in the active state of Mys distant N. from Seringapotam 150 mJus. Lat. 14 33', k 76° 22'.

150 cubits high and nusteen cubits thick." This extraordun

structure will, however, probably soon be quite demolished, the rajah of Koorda 1 as lately, been employing workmen pull down the finget scoredure. And remove them to embell

Canaras are dedicated as the sur, under the title of Chur Suraj Birinji Narayan. Distar (1997) m Foorce, N.W., 19 mil Cuttack, S., 43; Celentta, S.W., 235. Lat. 19°54, long 86°;

CANCANHULLY .- A town in the native state of Myse

the temple of Juggermuch at Pooree.

distant E. from Seringup tam 48 miles.

CANDEISH.—A British collectorate of the presidence Bombay. It is bounded on the north by the Akraunee gunnah, the native state of Burwanee, and by Holkar's to tory; on the east by a detached portion of Scindar's dominis and one of the recently sequence rated districts of the Niz

¹ Ut supra, 332. ² Journ. As. Soc. Beng. 1838, p. 681 --Journ. of a Tour in Orissa.

256 .

These edifices

Lat. 12, 33', lo 1

^{*} According to Stirling ; but according to Kittee, " a reddish si found in the neighbourhood, which appears to be a kind of mottled br with a great proportion of quarts and hthomarye."

, to south by the Nizam's dominons and the Ahmednuggur listorate; and on the west by various petty states, forming outhern portion of Guz mai It extends from lat 20° 10' ".º 58', and from long 73 37' to 76° 20', its greatest length seast to west is 175 mile its extreme bre dth from north The area is e. fur de 1 at 9,311 square m.los.1 uth 128 is district was combined which that of Aumednuggur will 1851. when it was detached as, formed into a separate subh.2 "India Jud Diep. l'a great valley or 1 have basin, traversed by the Taptee, ing from east to week, and flanked on the north side ighout its whole execut by the Sautpogra range, on the h by the range on which are the fort of Chandors and the at of Adjunta; and on " + Jouth-west by the cross sun of . Syndree range, or Will have thaves On the south-east the . iding surface is buy sight'y, devated, einking gradually as more depressed territory of the tailey of Barar, in the (inions of the Nizana. The geological formation of those res, as well as of the isolated hills bapersed over the osed basin, is voleged , principally trap," interspersed with "Jacquemont. That part of the Ghau's bounding the basin on er doid. south-west is remarkably charactrized by the peculiar anes of the trappean for nation The Le phis known as the Lyadree Hills, which separate Condersh from the district 4 Tense to Geol. I'd the Gungleree. 1". + at a very extra whre iy aspect, us d i low Beries, prd a singular specimen es 1 tuntustie shapes which rocks Journey man The trap formation essence. They rive tha certain height a continuous range, s arked at intervals by the strata of uch they are composed; a distinct horizontal line runs along e whole, and the various masses that from the individual hills. ing above " is line as, from a base, at corse distance from ch other, attain the lifeight of a \$ r hundred feet more. prersed by other horizontal line wistill more clevated points. ome of the heights terminate, after one or more such stages, in level table-land; others rise still there, but on a reduced

sale, so as to leave unoccupied a part of the subjacent table : nd this succession is several times r. peated, till the moun-

he ranges north and south-west of the basin are nearly equal. iveraging from 1,000 to 1,800 feet. The numerous isolated rocks scattered over the valley are headly torminated above by

am ends in an insulated columnar mass."

¹ Parl amentary Return, April, 17 Jan. 1849

Voyages, 11 597.

The heights of

a flat surface, in many instances surmound of a hill-fort, my as that of Assecrahur, or Thalnair. The lower part of Cander is in general fertile, the soil consisting principally of a m mould of z Park reddish-brown colour, formed, apparently, (the most par, of the disintegration of the trappean row There is, indeed, a considerable portion of sand, as well as ha unkindly soil mixed with gravel; yet the better descripted Much of the rultivable tract is now cour prodominate. *- jungle ; but the former prosperity of the province is attes Ly numerous remains of tanks and build ags. In its exist condition, the collectorate presents the matures of a provi partially recovered from a state of depopulation; the vilia being scattered and small, and the soltivated lands bearing a very small proportion to the suffire area. The scantnes the population, and the remains of former magnificence a grandeur in decayed and ruined mansions, demantica town and dilapidated walls, scread an is described le air of descripti over the face of the coantry The district, moreover, r fested by beasts of prey. Among them tigers' abound it extraordinary degree. Amidst the hills and coverts whi these animals find shelter, they can rarely be attackel w success, except with the and if elephants. An establishme is accordingly monitained by programment for their extirputi and private efforts for their unisuction are stimulated by ! offer of rewards. By means of these two systems no less th seventy-three tiges? were destroyed in Candeish in 1845.

The inhabitants are principally Muhrattas, described ab thirty years ago " as peaceable and inoffensive,7 but tir helploss, unenterprising, and suck under the oppression the multiplied calculties to which they were so long expose A pertion of the population was at the same time represes as bold and restless, from which the predatory forces Still 📭 Jeswunt Rao Holkar were formerly recruited. restless and less removed from barbarsm were the Bhee tribe of plunderers supposed to have been the alorigine Guzerat and the adjac at quirk rs of Hindostan, and who been recognised from remote ages as a distinct people⁸ earliest notice of the race occurs in the celebrated Hu poem of the Mahabhurat. In the Mahomedan history of M and Guzerat, they are described as a nation inhabiting 258

5 Report of Cotomons' Committee, 1819, on Growth of Cotton in India, Quest. 1645.

Bombay Pub. Disp. 18 Oct. 1847.

7 Elphinstone, Report on Country conquered from Peishwa, In Rev Selections, Iv. 148.

Graham, Historical Sketch of the Bheel Tribes. 8.

98 and hilly districts of Meywar and Oodipoor; and the int records of Candeish edvert to the residence of the tribe it portion of the prove e which lies north of the Taptee.

sy settlements are strik in the same localities; and in sy sish the Bheels are eccuated to form one-eighth of the set population of the province

; firing the struggle testerson the Mahomedans and the is altattas, the excesses of the Bheels cose to a great height; s a would appear that Candeish was in a flourishing conhit a up to the year 1796, when Bajee Rao succeeded, on the

a of Nana Furnavese to the free exercise of authority as . 4 iwa. The decline of fais rich province is to be d. tod from I rear 1802, when it was ravaged by Holkar's army. This : , was followed by Li + famine of 1803, and its ruin was Fu equently consumptated by the rapacity and misgovernt of the Peishwa's officers A portion of the population sit idoned the plains; organized bands of robbers started up i wery direction; the surrounding country was laid waste; to on the occupation of the province by the British governit, in 1818, anarchy a d oppression bad reached a fearful The first measures taken I the British government . tht. * s to stop supplies of tood, with were chiefly drawn from " "plains; to cut off any particle of Bleels who attempted to i as forth for plunder; and to make vigorous stracks on the juts wut in the hills to which the chiefs has estured. During If second year of Bripst. administration, many of the Bheel defs were taken, but these by in were in most cases sureded by others equally powerful tid ferocious; and beyond e immediate influence of the British troops there was little votection for he and property in Candeish. Proclamations ere issued to the effect that former wines would be forgettee. id that in future those Bheels who returned to the plane hould be fed at the expense of the village; but the amnesty ns unbeed) or rejected, and tone returned. Successive seasures were then resorted to, some conceived in a mild, thers in a harsher spirit ; but all proved alike unsuccessful. At ength, in 1825, it was determined to adopt a conciliatory line of policy, and to make a more systematic effort for the restoration of the peace of the province. Candcish was divided into three agencies, and allotted to the jurisduction of as many

officers. The duties prescribed to them were, to retain watchful superintendence over the range committed to the charge, and to limit military or wations to the pursuit of area bands among the hills; to ameliorate the condition of the cople, an I while endeavouring to inspire them with confiden in the government, to encourage the r attention towards ; dustrious pursuits; to redress . * uplants, and to act as ad trators when the parties mutually ag and to shade by the award. The Bheels were registered, and waste lands we allotted to all who were willing to form themselves, and certain restrictions, into colours. Rewards, consisting grants of reit-free land, of anicals, and of implements husbandry, were bestowed for men orious conduct in aid ng (police, or for markable industry in gulmation; and the he of villages were also to be encouraged, by the presentation honomary dreases, to assist in prophoting the objects of gove ment, by forwarding to the agents correct returns of all Bheels within their range; of the mode by which they i sisted; and of the subquacy or deficients of the provi allotted by the state for their maintenance. At the same ti a m. Stury corps was rame a, into which were dry Cheed the m unruh spirits, who disd. ned aty occupation but that of art "So men received five rupees per mensem, while in addition rupee as batta when on outpost duty. Clothary was furnish by government, and smood with fusils, the hoy was drilled hght infantry. ...

As might have been inticipated, however, front difficul were experienced in the ling to reaccable pursuits a wild predatory population; 'n' verecoming their aversion to laband is eradinating their propensitions is to plunder and debauch. The the state and trickery, viewed with respicion the syster liberality and forburance observed by the British governanand not unnaturally, with references to their past experiapprehended treachery. A steady adherence to good fault the part of the government, in all its transactions, by dep satisfied the people of the ground'essness of their fears, established the conviction that their rulers not only possethe means of restraining their excesses, but also entertau strong desire to promote their benefit and welfare. The su

see exertions gradually became manifest, numbers of the havaling themselves of the proffered terms, and settling

ly in different localities; while, from the more flery and = lent being periodically draughted to the new corps, the r colonies were allowed to romain in peace and quietude. The close of the ye = 1826 upwards of three hundred the had been established in regular use

is the mean time the likerl corps had been kept steadily at At the commencement of the second season of their ce, the first opportunity was afturied for testing their The village of Boorwarree had been pline and courage sked and plundered and emissaries from the gang engaged he work were going about among the hills to collect the iffected, when a sumi detachment of the Bheel corps red at sunset near the scene of their operations. Captain i ram," who commanded this small force, arrived, after a + ous night's march on the eminence to which the gang had red, when he was a moduately assailed by showers of arrows . stones. A jeuadar and many of the recruits were wounded , s the men fought on stradily, and the energy was eventually Iven from the commanding position. Fahguer, however, th the night-march, and med tosed to subject his followers the severe exertion challowing the gang from hill to hill, 3 treat was feigned by Captain Outpam, and the enemy by is ruse drawn dow, into the open plane. Liere they were ; farged and disperse i at the point of the baronet, the plunder the village was recovered anima and other property were i ptured; the michaling chief, way many of his followers, filled; and the game charely dispused. The subsequent reeption of the corps in the cause of Mallignom, by the 23rd grment Bombay Native Infant by was enjurinity calculated to conciliate their fe lings and secure their attachment. Mon " I high casts visited, and presented them with betelnut, to the so small amazement of the guests. The regiment was complimented by the government on this manifestation of good At the close of the monsoon of 1827, the corps was feeling reviewed by the brigadar of the district, whose high commendation of their shill and steady performance of intricate manœuvres was announed in general orders

* Now Colonel Outram, and filling the office of resident at Baroda.

Such were the results of the conciliatory and enlightened system pursued by the government. "Roads," says Capture Graham,⁹ " formerly hazardous for armed parties, are traversed in safety at all hours by single unarred passengers; the formidable has of crimes has dwindled down to the report of a few petty thefts; and the Bheels, from success, have become members of civil society, dail, rising . , repectability, and becoming useful and obedient subjects of the state." As an illustration! of the degree to which consiste and the sense of security provailed, it is related by the same authority, that in a village near the tautnoors range a notty front had been committed by a few boys, who cauried of the cooking-utensils from two houses. The parell and the inhabitance who suffered were asked how it happened that the analytic had been taken without awakening them, and the unswerses " That since the government settlement had been made, rate in the vill ge ever thought of fastening up their houses at might, considering tl · selves in perfect security."

The total amount of the population of Can (2) a is computed at 7: 8,112, which affords . ighty-three to the equare mile. who, andce the former governments, course of the higher Γ_{L} cha . " Live almost universally sunk into margur bance. There codwood means no longer enable, them to a antalia the parade which formerly procured them respect. With regard to the middle classes, comprising the hereditary officers, merchants and others, fue prosperity or depression of its men bers varies according to individual character and industry. The lower classes are generally in a poor, though approving condition. There are several dispricts, moreover, in which the existing condition of the pultivator is more prosperous. The cotton districts and the well-watered taluoka of Baglan a peopled by a thriving class of ryots.

The reveaue survey, now in progress throughout the presidency of Bombay, was extended to Cardeish in 1852. From some misapprehension as to the intentions of government, its introduction was opposed in this distant, and serious riots ensued; but a proclamation of the governor of Bombay, explanatory of the character of the measure, and pointing out the favourable results which were to be anticipated from its completion, led to the restoration of tranquility.³ A portion.

³ Friend of India Journal, 1853, P. 9.

² Cens is of 1851.

⁹ Ut supra, 11.

¹ Graham, ut supra, 19,

:67

the district has been exempted from the operation of the zulations 4

The paucity of primeval monuments in Candeish appears to . icate that its occupation and settlement was, like that of c (Concan, much later than the neighbouring flacts; and in brdance with this view, we find Abul Fazl mentions that ' brmerly this country was desolate," except that a few peci le * Ayeen Akbery, sabited Asseergurh, which was their place of worship, and led Asoothana." I's adds, "The air of this soobah as hightful, and the amor is very temperate. Jowaree (Holcus rghun) as the groat thefly cultivated here; and in several aces they have three crops of it in the year . Their esculent ants are remarkably facer their rice is excellent; and they we great plenty of flor its and fruits, together with betelaf in abundance."

The starle productions at present are cotton, wheat, the ammon prains of the autry, with a small proportion of idigo. Experiments have been used with the view of introucing the American species' of secton; but the espabilities "Bombey Bev. I the soil in this respect have not yet been sufficiently tested. Basp 6 Nov. 1850. the cotton, and indigs find their way to B mby - through merchante, who buy them up in the province. Tay wheat is exported principally to Forhamisure and Berar, where it is much prived on account of ins exectionce ; the returns from the latter place being made in ghee, common cloths, and cattle.

A circumstance which can scarcely fail to attr of the attention of the traveller in this district, is the frequent intersection of his route by sx' bent cart-roads.7 Candensh in a remarkable '7 Report of Mr. degree enjoys the advantage of cart-traffic. Independently ~ Bell, Collector of the great arteries which traverse the province from the Chan- 1844. dore to the Satpoora range, from Valligaum to the confines of the Daung, on the line to Surat, and from Malligaum and Dhoolia to Sowda and Asseerghur, many districts enjoy the advantage of a passable and often an excellent cart-road from village to village, throughout their entire extent. This solvantage is the fruit of the criamitous visitation to which Candeish was some time since errosed; the government having interposed to alleviate the distress caused through extreme droughts. by employing the people in the construction and improvement of roads. That portion of the main Bonibay and Agra road

Act of Govi. of India, xi. of 1846.

Candelsh, 15 Nov.

263

which traverses this collectorate is in exallent order: from Malligaum to Surat is in tolerable condition, thoug extent of traffic on it has not been considered sufficien in warrant any great outlay in its constant repair. The from Malligum and Dhoolia to Sowdah, leading to At 1 ghur and the Berar provinces, which has been marked our an cleared, is a good fair-weather road, though heavy a ter ... rain. The traffic and travelling on the cart-roads w con it The collectorate abound- and during the fair season. 1 cattle; and carts of an improved construction, for i both of goods and travellers, are as geared use Tr 1 t duction of these, like the improvement of the road that the work of government. Horses and carels a e rathe experimental sheep-farms established by governme different parts of the territory subject to the presider 1 Bombay, with a view to the improvement, 41.3 native b and the production of wool ϵ f superior ci #/seter, a a ϵ 1 thus province; but it sharn I the fate of the sent, on the r 4 appearing unsatisfactory, and in 1847 was al slished.³

Bombay Rev. Disp. 13 Sept. 1848.

The villages for the most part are small and uninclosed I one or two of the larger towns some very ekgant and exp houses have of late been built by native bankers and the : cipal cotton-merchants, but generally the houses are bit mud, covered in with the common flat tile of the cot j Those of the poorer portion contain two apartm pits, or 1 \$ one large one wich a slight central partition, on one sl i which the family make their habitation, and or the other cattle. The wealthier ryots have their houses built in a M (with a count in the centre, one half of which is used fo family, and the other for the cattle, household goods, and \$ 5. cultural implements. In the poorer villages, wattle and div mud value inclose, and a sloping thatched roof surmounts it room, twelve or fifteen feet long and ten first broad, ** 4 forms the dwelling of the inhabitants.

Education has made little advance in this collect to a Among the old aristocracy of the country, learning if 1 despised as a thing pertaining to the office of their Breath dependants, and they have no desire to improve the mill of their youth. In the report of the Board of Education for the year 1845, this province is represented as remaining to the

dition in which it was found twenty years ago, with only schools; and that, from the little progress education had le in Candensh, it might, in the language of the French pats, be termed the dark part of the presidency. From sequent annual reports, it appears that nine government a hacular schools, containing 475 pupils, now exist within the r wince.⁹ The Eheel school at Kirkoormoonda has also been ⁹ Educational Benert 1851.

• own open to the inhabitants of that town.¹

The earliest mention of Candeish in authentic history in ribably that b Ten- its, who states² that in the year 1370 a ust part of a was grapted in jaghure by Feroze Toghluk, g Isha' c I'elhi, to Midik Raja, an adventurer, whose power i rapidly gr v, that in a few years he had an ermy of 12,000 1 res, and how contributions extensively in Astra and Rajþ þtana. Mullik dying in 1399, was succeeded by his son + allik Nusseer Khai, who by a vile and sanguinary stratagem³ * quired the strong hill-fort Assterphur; but his ambition 4 ducing him to entry on unde takings above his strength, his fairs were brought to utter ruin, and in 1437 he died brokenarted. He was succeeded by his son Meeran Adil Khan. the sat on the throne till 1441, when he was assassinated by is son. Meeran Moobarik Khan then succeeded, and he dying 1 1457, the throne passed to his con Adil Khan, under who e ule Candeish is said to hat attained its greatest prosperity. of this there are hany monuments, and among them the remains of the cuadel and of several magnater the places in Borehaunpent survive. Candeish was, however, obliged to yield tribute to Mahmund Shah, of Guzerat. Adul Khan died in 1503, and was succeeded by his younger brother, Daud Khan; who dying in 1510, his son Ghizing Khan was placed upon the throne, but fell by poison after a rogn of only two days. The direct line of the family failing, a relative, named Alam Khan, was raised to the throne, but displaced by a rival, Adul Khan, the grandson of Nusseer Khan, who was supported by his maternal grandfather, the king of Guzerat. Adil Khan died in 1520. To him succeeded his son Meeran Mahomed, who, on the throre of Guzerat becoming vacant, was raised to it by the chief people of that state, but died in 1535, not long after his elevation, and was followed on the throne of Candeish by his brother Meeran Moobarik, who was, however, excluded

 ⁹ Educational Report, 1851-69, p. 77.
 ¹ Bombay Pol.
 Disp. 4 May, 1863,
 ² 1v. 283.

⁵ Ferishin, iv. AVi, 200.

CAN.

from the throne of Guzerat. In his reign, the forces of Aklar, emperor of Delhi, expelled Baz Bahadur, king of Malwa, from that country, and pursuing the fugitive into Candeish, sacked the great and wealthy town of Borehaunpoor, but were soon after attacked and routed with great slaughter by Moobank, who died in 1566, after a prosperous rough of thirty-two years. He was succeeded by his son Meeran Mahamed Khan, who died in 1576, after a perilous and troub-J reign. His death made way for his brother, Raja Ali; th + prince joining his forces with those of Murad Marzas con of Akbar, was in 1596 killed in battle waged against the hirg of 1 mednuggur Цıs son Bahadar Khan filled his place until, defying the power of Akbar, he was besieged by the forces of the expense in Asserghur, and after a long blockade, being as ed to surrender, was in 1599 sent prisoner to the fortress of 'iwalior, and his kingdom, under the denomination of Dandis,* reduced into the form of a province of the reals, of Delhi. Shar Jehan in 1634 niade a new arrangements adding some districts to Candeish, and constituting the whole a soobah or prover such f his empiry During the fierce contests for power and 's non betweet the families of Holler and Scindia," at the live of the eighteenth and the commencement of the , we t century, Candeish, as already intimated, was reduced nearly to the state of a desert by the predatory' troops of Jeswant Kao Holkar; an" on the final overthrow of the "eishwa in 1818, it was annes . to the British dominions.

⁴ Ayeen AM wy, H. 57. Wilks, Historical Sketches of South of India, 1 217. ⁵ Duff, Hist, of Mahrattan, i. il.

6 Id. Hi 900, 924. Malcoim, Central India, a 225 Fithmeture, Roperton 3 reltrat con pared from the Paishwa, 141. 7 Duff, Hi, 208

E I.C. Ms. Doc.

¹ E I.C Ms. Doc. As. Res xviii, 45 —Franklin, on Geol. of Bundelkund. Transacts. Roy. As Soc. 1. 273— Franklin, Mem. on Bundelcund. CANDETANA: A town in the native state of Mysore; under the administration and control of the government of ndia, distant N.W from Seringapatam 101 miles. Lat. 13° 23, ong. 75° 33.

CANE,¹⁰ a river of Bundelcund, rises among the hills on the southerr frontier, towards the Saugor e. I Nerbudda territory, et an elevation of 1,700 feet above the sea, and in lat-23° 54', long, 80° 13'. It first takes a no the easterly course, and at Pipereah Ghaut, in lat. 24° (15', long, 80° 23', about thirty-five miles from its source, it forms a curract falling over the northern brow of the Bandair range. It then takes a westerly direction, and, flowing parallel to the base of the range, receives in succession the Putna and the Sonar, joining it on

• Kane of Garden.

266

CAN

1 left side; the Meerhausser, on the right side; and still er down the Oormel and the Chundrawul, on the left side. . course is generally northerly, including to the east; and 1 ir running 230 miles, it falls into the Jumna on the right 's), at Chilatara, in lat. 25° 47', long. 80° 3... It has numerous ids, and in some places cataracts ;2 ... ci ording to Jacquemont, 3 . Journ. As. Soc. H is not less than 300 feet high; and altogether, " the bed of Berg 1843, p. 407 -Aarm, on Geol. river is too rocky for all the efforts of art or labour ever to of Buwdiecund. ider it navigable.4 It is well stocked with a great variety of 4 Franklin, at 11, and the pebbles which are found in its bed are so ex-supra, 278. isitely beautiful as to be in great request for ornaments." ey are, however, mer '- water-rolled fragments' of basalt. " Jacquemont, ' lough the river cannot be rendered navigable at a seasons, all craft of little draught⁶ proceed in the runy seawin from * Franktin, at e Jumna as far up as the town of Banda, a distance of thirtye miles. The water of this river is by the natives coundered wholesome." CANISTERS, the name given to three islands of the Mergui rehipelago, lying in the course of vessels approaching the 1 Hordurgh, " arbour of Mer, a from Calcutta. The Great Canister, the rgest of the three, is in lat. 12° 56', long 95 19'. CANKJARA, in the British district of Gostfara, presidency K.I. Me, Doc of Bengal, a towa 15 miles from the right or northern bank of he river Brahm upotra, 29 miles N.W. of Upalpara. Lat. 16° 23', long, 90 17 ' CANNANO"LA" in the British district of Malabar, press I EIC. Ms. Doc. dency of Mahas, a seaport town and British military canton-- ment, situate on the north shore of a small bay," open to the "Horeburgh,

south, but sheltered on the west, or towards th. Ar. bian Sea, sory, 1. 510. by a bluff headland running nor's and south, and summounted by a fort and some other buildings, which reader it easily distinguishable at sca. Ships may anchor absent of the fort in five or five and shalf fathoms water; but a close approach is dangerous, as the water shoals, with rocky bottom, on which some fine ships have been wrecked. It is a populous place, Thornton, Hist. but very irregularly built; yet has many good houses, especially of British Empire that of the Moplai or Muscelman family, proprietors of the

* Kananur of Tassin , Kananur of Briggs's Index ; Canaanore' generally of Joura, from Medre through of the British authors. Its proper native name is Kauura."

Vojager ili. 442.

supra, 274.

1 Spry, Modern Inuta, 1. 139.

Directory, 11, S2.

in India, 1, 554, Rennelli Index to Buchshan, Narr. Mysoue, fi. 558.

267

CANNANORE.

⁴ Madres Rev. Disp. 2t Oct. 1853. ⁵ Forbes, Örmatal Mem. 1, 199.

6 Report in Mer., Topor pay and String of Mainha 2 7 Mat as hall biep 21 i D. 1949 Matsh, Mil, Rem H at S.

⁶ Bartolomec, Voyage to the East Indica, 144. ⁹ Buchanas, Narr of Journ from Madras, through Mysore, that a min Astrony Mathematical Second Mathematical Second

³ Id. in. 110

town.' This residence is described by Buchanan³ as large, and one of the best native houses which he had seen. The pos sessions of the Moplai proprietor of Cannanore are confined to the town and a small tract about two miles round it on ever For these possessions an annual rent of 14,000 ruped side. is paid to the East-India Company. Some of the Laccador islands are also subject to this family; yet so scanty withal a their revenue, that they are compelled to reort to commerce and carry in trade with Arabia, Bengal, Sumatra, and some other places; the customs of Cananore are, however, all received by the East-India Company. A proposal has been recently made to the Beebee for the transfer to the Brins government of the Laccadive islands, in a substation of pecuniary equivalent.4 It is a port of considerable trade, principally in pepper, grain, timber, and commuts , vast quanti ties of the last of which are exported to the countries northwards where none are produced. The soil and c'-mate in the vicinity are peculiarly favourable to the growth of this species of pair which is so abundant that the whole country in every direction appears covered with forests⁶ of st. The Electric cantonnet is stuate close to the seashore, and to the meth-west faces the fort, which, since its acquisition by it > F -- India Com pan has been improved and strengthened accz to reguli rule) of fortification. The cantonment has "moracks for] European regiment and two native regiments, so i a regimen of have not artillery, with an extensive and well-arranged hospital. There is a jail here. Cannanore is a place of great antiquate, a but the present Moplai family sequired it # 1 comparatively late period, by purchase⁹ from the Dutch, wh had wrosed it from the Portuguese. Or the invasion of Malabar by Lydor Ali, in the year 1768, he found read submission' and aid from Ali Raja, the Moplai chief (CLASSANCE In the year 1784, in the var ways To poo Sultar it was garrisoned by the British; but on the conclusion of th treaty of Mangalore, was given² up to the Moplai family. 1 soon fell into the hands of Tippoo Sultan; and in the yes 1791, having been besieged³ by a British force under Gener Abercromby, it was, after a prief resistance, unconditional surrendered ; since which time it has been the principal Brits station in Malabar. Distance from Mangalore, S.E., 79 miles 264

3 in 554.

pay, S.E., 615; Cochin, N.W., 148; Bangy'ore, S W., 168; As, S.W., 345 Lat 11° 52', long 75° 26'. MNOUJ .- See KUNNOUJ INTALBAREE - A town in the native state of Chotan, BLC. Ms. Doc. t at N. from Rungpore 63 miles. Lat. 26° 36', long 89° 9'. IP ISLAND.1-A small island, or rather rock, situate + EI.C. Ms. Doc. 1) it a mile ' from the island of Ramrie (coast of Arracan), 2 Horsburgh, hich co. 1 has been discovered. The rock is constituted Directory, it 9. ly of sandsione, and runs up to a peak The coal is found " , he seaward point of the rock, and barr ly above high-water 1 1.3 It has never been work, J. Lat. 19° 23, long 93° 32'. 3 Journ As Soc AP .- An island "forming the west ende of the Tavoy Beng 1841, p. 145. r's entry ce. It is moderately high, bluff, covered with is, and may be easily known by the cap, a small round 1 by islet, bearing from it W. by S. about 13 miles "1 Lat. 'Horsburgh, 32', long. 95° 13' 1 JAPTAINGUNJ,' or KAPTANGUNJ, in the British 'ELC. Ms. Doc. direct of Goruckporn, herdenant-governorship of the Northset Provinces, a + wu withe route from the cantonment of I sruckpore to Both and 22 miles2 N.E. of the former, 60 W. of "Garden, Tables 14 latter. According to Buchanan's' description of it at the starter, in. 852. · he of his survey. forty years ago, it " contains about 250 suses, or rather huts, but some of them are tile, - and for its 'se it carries c a good deal of trade." Water and supplies to abundant, the surrounding country being vil cultivated. the road in this part of the route is good. Distant N.W. from " Junapore 115 miles. Lat. 26° 56', long. 83° 42' 4, CAPTAINGL NJ,1 or KUPTAIN GUNI, in the British + B.I.C. Ms. Doc. listrict of Goruckpore, lieutenant-governorship of the North-

West Provinces, a small town on the reute from the cantonment of Gorucky ore to Lucknow, 55 miles? W. of the former. 2 Garden, Tables Buchanan⁸ desci_"s it as having "only twent the shops." of Routes, 197. Supplies may be obtained in abundance. The read in this part Eastern India, of the route is in general very good, though in some places rather sandy. Lat 26° 46', long. 82° 84.

CAPTAINGUNJ,1* or KUPTAINGUNJ, in the British ' E.L.C. Me. Boc. district of Azimgurh, lieutenant-governorship of the North-

· Captain-market, according to Buchanan ; from the English word Cap. tain, and Gang, "market." This curious combination of English and Buchanan, Sanskrit is also the name of a town' in the British district of Goruckpore. Eastern Ind 260

Derectory, II. 29.

ii, 877,

Eastern India,

² Garden, Tables of Routes, 58.

E I.C. Ms. Doc.

CARAGOLA, in the British district of Purneal, presidency of Bengal, a town on the left bank of the river Ganges. 30 miles S. of Purneah. Lat. 25° 20', lon_ 87° 25'.

CARANGOOLY,¹ in the British dustrict of Chingleput

CARIHULLY .- A town in the native state of Mysore under the administration and control of the government of India, distant E. from Seringapatam 56 p dos. Lat. 12-26,

CARNATIC,1* a division of Souther & India.

presidency of Madras, a town on the route from Madras w Trichinopoly, 49 miles S.W. of the former. It was taken by surprise by a British force under Captain Davis, in 1780'

West Provinces, a town on the route from the town of Azimgurh to that of Secrora, in Oude, and 12 miles² N.W. of

CARAMNASSA.—See KUBUMNASSA

CARANJA ISLE .--- See KABANGA.

Lat. 12° 32', long. 79° 57'.

CARLEE.-See KARLEE.

long. 77° 33'.

the former. Lat. 26° 12', long. 83° 4'.

1 E.I.C. Ms Doc.

² Life of Sir T. Munro, i. 32.

B.I.C. Ms. Doc.

I E.I.C. Ms Doc. Elphinstone. Hist. of India.

were probably at no time very cocurately. ... ined book iv. ch il. to Rennell, it anciently comprised all that part of the penosula which lies south of the Gundlacama river, and of the rus Tumbulra, from the coast of Coromandel es-tward, to the Western Ghants on the opposite coast. comprise the present territory of Mysore, Poeluocottah, and the British districts of Bellary, Cuddapah, Nellore, Chingleput North and South Arcot, Salem, Coimbatoor, Trichinopoly, Made to, Tanjore, and Tinnivelly. According to Wilks, the ancient name of the Carpotic was Canara; and the " Canara language is only found within a district bounded by a line beginning near the town of Beder, about sixty miles north west of Hyder bad, waving south-east by the town of Adom thence by Amar sore and Nundidroog, along the Eastern Ghauts, to the 1 to of Gujjelhutty; thence by the chasm o the Western Hills between the towns of Coimbatoor, Palatchi

² Mill, Hist. of India, ili. 83.

¹ Mem of Map of Hindoostan, CREEVIL

* Karnatak of Briggs's Index ; Carnatic of Rennall.1

and Palgaut, northwards, along the skirts of the Western Ghauts, to the source of the Kistna; and thence castward to

Beder."² The tract thus defined, appears in the first instance

Its hmits

According

These hunts would

CAROOR.

cave been comprised within the boundaries of the Hindoo gdom of Carnata or B guingar. Upon the subversion of monarchy, its terr try was partitioned between the Ma-. iedan kingdoms of bacapore and Golconda, as I upon the anexation of these realms to the empire of Dalhi, in the reign : Lurungzobe, the whole of the Carnatic merged into the + bah of the D ccan By Hamilton the Carbatic is said to commence at the south atter of Guntoor, and to extend to Cape Comorin, and this ter ascribes to it an average breadth of only seventy-five By Hamilton a'so, it is divided into the Southern, the es. entral, and the Northern Carnatic. The first name is by then signed to the country south of the river Coleroon which enprises the native state of Poodoocottah and the Brush stricts of Tinney dr. Madura, part of Thichmopoly, and 'njore. To the Unital Carnatic he assigns the country tween the Colerois and the Pennar raters, comprising the ger portion of the district of Trichinopoly, and the districts North and South Ar .t. Chingleput, and a section of Nel to. The Northera Camatic he limits by the river Pennar i one extremity, and signatoor on the other sincluding within the remaind or of Nollore. Modern custoia seems to incline ther to Hami on's view of the limits of ". . (arnatic, which iay be understood to extend from lat 8° 10 's lat. 16' and fom the sea on the east to lorg 77° 20' on the west. , This country was the theatre in which, during the "ast e

ury, the Free a and English governments contended the nastery in Inc. The notorious Mahomed A. Lore '101 . of Nabob of the Carnatic; but in 1801 that title been merely non. I in his successive, the British go a nm 1 obtaining an actual power, of which indeed it had he genercised the charf porture.

CAROOL, 1 in the British district of Count itor, press- 1 EIC. Ms. Doc. dency of Madras, a town situate on the lest or north bank of the river Ambrawutty, and on a gentle rising ground, neur Buchavan, which are the rube of a considerable fort, containing a large Madras, through temple.² It is the principal place of a tallook or subdivision and Malabar, H. containing seventy-nine villages,³ with a population of 200. ³ Report on Med. 70,887. Distance from Calcut, E, 160 Dilles; Mangalore, Topography and S.E., 256; Bombay, S.E., 655; Ootacamund, S.E., 100; Serin-Statustics of Combatore, 48,

CAR-CAS.

gapatam, S.E., 140; Bangalore, S., 140; Madras, S.W., 210 Lat. 10° 58', long 78° 9'.

E.I.C. Ms. Doc.

CARBAREE, in the British district of Tirhoot, presidency of Bengal, a town on the route from Durbunga to Purnuch 32 miles E. of the former. Lat. 26° 7', long. 86° 29'.

CARRICAL.—See KABICAL.

E.I.C. Ms. Doc.

¹ Statistics of

Native States.

CABUNAPALE, * on the seacoast of the territory of Travancore, a small town at the northern extremity of a extensive inlet communicating with the Indian Ocean. Distance from Cochin city, S.E., 60 miles. Lat. 9° 16', long 75° 28'.

CARWAR.-See CADAVAUD.

CASHMERE.-The name now given to the externo tree of country in Northern India, constituting the dominuous of Gholab Singh. It is bounded on the north by the Karakorum Mountains, separating it from Thibet, which also forms its eastern frontier; on the south by the Britan districts of Spin and Lahoul, and by the Punjaub; and on the west by the Punjaub and the Huzareh country. It extends from lat 17 to lat. 36°, and from long. 73° 20' '> 79° 40 15 , reme length from east to west being 350 aules, and the be adth about 270. The area is about 25,000 square news ar i the population has been estimated at 750.004 With ite " mits are included the valley of Cashmera, t o provinces d J.4. 7, Bull or Iskardoh, Ladakh, Chamba and where of les conjugatence. The more important among them form the sub- of separate articles, which will be found under the respective names. The remainder of this notice will be re-'rented to a description of Cashmere proper.

The valley of Cashmere is a tract inclosed by k Ay mout tains, having in the centre a level expanse, and in all other parts a very uneven set face, formed by numerous religes and gorges, extending from the plain to the surrounding high lands. If is himits be considered as determined by the culminating ridge of the 'orthous range of mountains which of every side inclose it, Cashmers will be found to be 120 mile long, from the Snowy Panjal on the south-east, to the Durawu ridge in the north'; and sixty-five miles broad, from the Ful-Panjal on the south, to Shesha Nag at the north-east. The

¹ East-India Directory, i. 514,

* Karnikaipalli of Tassin ; Carunapale of Horsburgh.

CASHMERE:

rficial extent is about 4,500 square miles, or a little less four-fifths of the size of Yorkshire. The shape of the ne is irregular, but has a remote resemblance to an oval. tract thus defined lies between lat. 33° 15'-34° 35', long. 10'-75° 40'. Hugel + estimates the plain forming the #1. 159. om of the valley to be seventy-five miles long and forty s broad, having a superficial extent of about 2,000 square 8. . he general aspect of Cashmere is simply and easily comlended, it being a basin bounded on e ery side by Lifty intains, in the inclusing range of which are several depres-. s. called popularly passes, as they afford means of commustion between the valley and the adjacent countries. In I middle is the extensive alluvial tract, intersected by the I dum and its nur crous tributaries, which flow down from 1 mountains, and are fed by the abundant snow and rains ing in those elevated regions. All these streams find their r by the sole channel of the Jhelum through the Baranula is, to the plain of the Punjab, in their course to the ocean, It the exception of way summit south of Bultul Pass, the ration of the inclusion range fulls far short of that attained the summits of the Himalaya or wit the Uiodoo Koosh lus, the elevation of the Pir Panjal, boarding the valley on e south-west, as I probably the bighest of the Cashmirian immits, is stored by IIugel* to be above 15,000 fee. * On +11, 180 to north-castern side of the valley, the nighest summit pears to be , at of Paramuk, having an Axation of 13,000 let & The Par jals, or mountains forming the range which vigne, 8, 151, acloses Cashmere, appear, with little exception, to be of gneous or , u, and " balaatic, their usual formation being a . Desutiful any gdaloidal ; rap." " Vigue found rocks of this cha- \$ 14 1. 275 racter on the summit of almost all the passes, except that of Duras, which is three days' journey beyond the limits of the valley, and on the creat of which six' - o-curs." In the north- 6 14. 19. west, in the vicinity of Baramula, " the bare cl if of achistoze rock rue perpendicularly to the haght of fa a 500 wi 1,000 fuet."7 There are several basaltic eminences of small ele- 7 14 1, 278. vation scattered over the bottom of the valley. Such a physical conformation cannot fail to suggest the notion that this

* Huigel elsewhere states the elevation at 14,092 (ii, 155)."

^{97.4}

CASHMERE.

singular region was once the crater of a vast volcano; such was the first impression of Vigne,⁸ on viewing from commanding eminence the valley in its whole extent. " The are," he observes, " many elevated points of view from wh this extraordinary hollow gave me, at first sight, an idea of having been originally formed by the falling in of an exhaus volcanic region." It seems, however, at one tune to h formed the bottom of the ocean, as there are in many ply great beds of lumestone containing organic remains princip marine.9 Gypsum occurs in the north-west of this red Vigne, i. 276. Primary formations appear of very rare occurrence; err blocks of granite are senttered over the slopes of the Harar Mountain, on the north-et st. and in the Baramula Pass : this formation has nowhere been observed is eity! Voia quartz, however, so usually accompanying a vistoze format have been observed of large dimensions. The subterrane disturbance, of the past sensity of which the results have a just briefly traced, a planues to the present time. In Ji 1828, the city of fishmere was shaken by an earthqu which destroyed about 1,230 houses and 1,000 persons.2 earth in several places opened and discharged fitted w water from the clefts, and masses of rock rolled from! mountains amidst reveated explosions. For above two mon every day, from 104 2: 200 shocks were felt, each accompat by a splosion. I eleterious gases appear to h ve been en cated on that occasion, as the circura then broke out caused very dreadful fatality." Abul Fizel,4 describing country above two conturies before, mentions the inquent earthquakes. In his time the houses were framed of tim ! as a precaution against destruction by the shocks and same precaution is still observed. Some years ago, at Subor near the north-western extremity of the valley, the gro became so hot, that the sand was fused, and sppears i seemed to indicate that a volcanic cruption was about to 11 place Moorcroft 6 observes, " Indications of volcanic as | are not unfrequent; hot springs are numerous; at partic | seasons the ground in various places is sensibly hotter t the atmosphere, and earthquakes are of common occurren (Vigne supposes that the great calcareous deposits have 1 raised to their present position, from the bed of the ocean

8 1 285.

1 Id. 1 278.

* Id. i 284.

⁹ Id. 1 288 4 Ayeen Akbery, ii. 153,

⁸ Vigne, L 280, ⁶ Punj Bokh, ii, 109.

274

upheaving of volcanic masses from beneath. Pebbly conierate, sandstone, and clay, in many places, extensively spread the mountain-slopes.7

might be expected from the rare occurrence of primary 100. figtions in Cashmere, its mineralogy is not rich. Iron-ore, sever, abounds,8 and Vigne9 says, " Veins of lead, copper, * Moorer ii 102 I as I was informed, also of silver, and even of gold, are to 244. • wn to exist in the long grass-covered , hills in the neigh- * 1 387. . hood ; but the ir a alone is worked." Such a statement is The iron-ore is found in the southvague to be relied or. ern extremity of the valley, embedded in limestone, I near if von Hugel, bbad. Lead-ore was found in the same vicinity by Jacque. " 844 it and has been worked since 1833. Hügel found copper-1 : but the mines ar . not worked. He informs us, that neither I nor silver has by found, nor do the streams bear d wn I dust, as in the noighbouring countries. Plumbago abounds he Pir Panjal mountain.2' Sulphureous springs are nume- * 14 is 245. a but the mineral has newhere been found we solid state," * 14 b. i the country is supplied with it from the Pumab. Excellent estone exists in inexhaustible quantities in many places: as kinds of it are a five black marble.

The number of any passes into Cashmere over these mounthe is very variously stated; by Abul Fazel⁴ at twenty-six, "Ayeen Akbery, bishta⁵ at three, Ephinstone⁶ at seven. Mügel⁷ mentions + Hust av 440 Pive, and adds that the four following of these are practicable Acc of Caubal. all times of the year : J. The Nabog, on the eastern frontier ; 1 16. 171. the Banihal, on the southern frontier ; 3. the Baramula Pass. a huthwards, or Punch Pass, on the western frontier; 4. Barahis Pass, westward, or Dub Pass, on the same frontier.

fixnes enumerates twenty, and adds, that " an active moun- "i. 149 ancer could enter the valley in many places besides the egular passes" Eleven of these passes are said to be proacable for horses. There is no carriage-way into the valley, but the Mogul emperors frequently brought elephants by the Pir Panjal Pass, or that through which the Bunber road lies These huge animals, being wonderfully sure-footed and capable of making their way in difficult places." were used to convey the Bernler, Vayfemales of the household. The Sikhs invaded the valley ares, it. 266 through the Baramula Pass, and took with them a six-pounder, 1 vigne, is 181. slung on poles and borne by thirty-two men at a time. That

7 Vigne, i. 280 Moorcroft, in

No. er, H 168.

CASHMERE,

European skill and perseverance could make these passes practicable for artillery, cannot be doubted. When the Mogulewy enables of the visited Cashmere in 1587, he appointed seven in deleter or chieftains, as hereditary wardens, one for each of the pass considered to be the most important,² and allotted to each revenue, from lands and villages, proportioned to the support of an armed force deemed requisite to defined the part count ted to his care. The descendants of these moleks r tann to titles, but their revenues and powers are now little more time nominal.

The grandeur and splendour of Cashmiran scenery resul from the sublimity of the huge inclosing mountains the pi turesque beauty of the various gorges, extending t m t level alluvial plain to the passes over the crest of the aclosi range; the numerous lakes and fine streams, render 1 of more striking by cataracts; the luxuriance and varie'y of t forest-trees, and the rich and multiform v relation of t lower grounds. The attractiveness of the seere y, the mil ness of the climate, and the fertility of the son make Bernie conclude that it was actually the site of the given of Ede and Abul Fazel describes it "as a garden in personal prings Jacquemout, on the contrary, expresses hims if co a ta gitt very di paraging language. "The appearance of the indust mountaine (he observes) is grand, rather than beautif. , pr senting a striking outline and nothing more, as hat wh done nothing to embellish the interior; so that it is a grau frame without a picture, and totally devoid of the p. turesq charms of the Alps," but Vigne, who was infinit ly bitt acquainted with the scenery, and untainted by affectation; untiring in its praise. Whilst Jacquemont accuses M wrej too h sh embellishment, " according to the practice of lyt usual among the gentlemen of Parnassus," Vigne7 thous that the departure from truth on the score of ornament W far less wide than might have been expected from a perusal, 1 Mr. Moore's poem."* Though Hügel donies that the why valley was originally a great lake dried by a vast and mp efflux of its contents through the Baramula gorge, he show

* Those who have had occasion to direct their researches to the subject on which Moore's oriental fluctions turn, have found that his information both extensive, and in general accurate.

F. Von Hugel, in 167.

³ Voyages, n. 27. ⁴ Ayean Akbery, ii. 153

⁶ Correspond 11 90

⁶ ii 74, 7 ii. 62

276

CASHMERE.

there was once a completable expanse of water, which has speared in consequence of the cavity which it occupied g silted up 8 The conner ces throughout the valley, except * Kaschmir, ii. s connected with the great' inclosing range, are few and nsiderable. Accordang to Vigne, Huri Purbut rises 250 . above the City Lake * Tukt-1-Saliman, at no great dis- * Vigne, il. 85. "ie from it, rises to the height of 450. The hill of Shupe- 1 id. ii 42. At the earth-east. in stremity, to 350 feet; Aha Thung, 2 Id. 1. 287. he north-cast, 3:03 There is no other eminence of any # 14. L 147. As the city of Cashmere is situate on the Jhelum, · · ortance "ch is panyable both upwards and downwards from it, the " when at that place biav be taken as the average elevation . He valley, which may be set down at betware 5,500 and `0+) feet *

the three principal lakes of Cashmere are on a level with the aslung and communicate with it. They are all on the right a orth-eastern such of the river, and in the following order (wn the course of the stream. 'The City I.ke," generally . I then Hugel, led emphatically I'al, " the Lake," is close to the city on Vene, 11. 89. 's north-east, and communicates with the river Jheluia by a Moorer, in 119. annel, about two nules in leagth, the lake itself being six iles long and fo broad. The Manasa Bul, the most beauful lake in Cashe ere, is a mile and a half long, three-quarters 'Is mile wide, and in general very deep. The Great, or Wulter , inke, is about twenty nules + long and nine wide, and is merely i shallow expansion of the river Jhelum. Between the City and Manasa lakes, on the right side of the river, are two small takes, the Opun and Wushura.6 There are several small * vigne, ii. 147. mountain-lakes, or torns as they would be called by a North Briton; as Nandan Sar and Kosah Nag in the south, Shesha , Nag in the east, Gunga Bul in the north-east, and a few others

* Hugel states the elevation of the valley, as determined by the ther. ' Journ As Soc. monuter, at 5,818 feet; he states it elsewhere at 6,800 feet.] Jarque. Berg, 1886, p 185. mont," at 5,850. Humboldt, in his hypsometrical map accompanying Asis 80, 65. Centrale, at 910 toises, or 5,733 feet. Vigne," at 5,000 feet.

+ The editor of Moorci oft (ii, 111) states that Hugel gives the length of this lake at thirty miles, quoting, no doubt, from a communication published in Jour As Soc. Beng, 1856, p. 186. But the baron, in his later

and (as may be presumed) more correct work on Cashinere, status the * Kaschmir, ii. 198, dimensions as given above in the text. × . 223

180.

8 194

\$ 1 958

CASHMERE.

not worth notice. The water-system of the valley is very simple, consisting of several tributaries, all discharging them. selves into the Jhelum, by which their aggregate contents are conveyed through the Baramula Pass to the low country of the They are the Breng or Bureng, Sandren, Lidur, Punjab. Sinde, Rembeara, Chanz, Lolab; besides a great number of small streams too inconsiderable for separate notice. No country more perfectly enjoys the advantages of extensive irrigation without the inconvenience of attending general periodical mundations. 1 i.

In consequence of the great elavation of Cashmerc, the cold of winter is considerable, being on an aver ge more screre than in the British Jsles, and this in a latitude lower that that of Sicily. Snew asually begins to fall early in December" Night frosts set in as early as the middle of November, and by the end of that month the frees are stripped of their leaves, and all and il vegetation is cut off. . A thick have on repreads the whole valley, and the lakes and rivers send up clouds of vapour. Every movement of men or beasts rules great quantities of dust, and the haze becomes so great, that even at midday, and under a cloudless sky, no object can be seen at a mile's distance. This marky state of the air extends for above 200 for above the level of the valley; and there who ascend beyond that height see the enowy mountains of a darling whitchess, and the sun shining clearly in a cloudless sky, whilst the low country lies hidden in dim obscurity. The first full of snow restores the clearness of the air. Though snow lies # the average depth of two feet from the early part of Decembe to the middle of March, the cold in general is a few degree only below the freezing-point. The Jhelum is selden cor pletely frozen over, though ice invariably covers the surface (Th the lakes to a considerable distance from the banks. snow begins to disappear in March "The end of March an reginning of April are distinguished by the popular term (dirty apring or mud season; and these appellations, in regain to the mire of the surface and the rapid succession of gusts wind and hail, with short gleams of sunshine, are well d served." Up to the beginning of June much rain fal though Cashmere is beyond the influence of the periodic monsoon, which so extensively deluges parts of Asia.9 Duri

⁶ F Von Hugel, ñ. 196. Moorer. Punj. Bokh H. 107. Vigne, ii. 89. 1

7 P. Von Hugels il 196

⁸ Moorer, li, 108.

9 P. Von Hugel, ii 195.

278

April which Moorcroft passed in Cashmere there were only so days of sunshme, and in the following May scarcely a passed without a shower After a prolonged residence in very and climate of Muddle Tibet, he, on entering Cashse, found reason, from the contrast, to complain of the pidity of the atmosphere, and considered it more favourable 1 ni. 107. regetable than to un nal life.1 Hugel,2 on the contrary, ² in. 197, siders the air dry, and supports his opinion by reference to facts, that mosses and lichens are rare, and that a decayed e is not to be found throughout the valley. This, dryness the air he stoributes to the lightness of the soil, which i kly absorbs the raw and melted snow, though the volume water derived from these sources is sometimes so considerle as to cause the Juelum to rise thirty feet. "The air of shnere is in general remarkable for stillness. According to agel,3 "the wind is meser violent; the extensive surface of an use s Wulur Lake is at no time ruffled by a wave, and a boat using over its mirror like surface leaves a trace extending for les, until lost on the distant bank.", This statement, hower, must be received with considerable quelification, as, cording to Vigne," "the surface of the Wulur Lake, like . n. 15a. ery other lake surrounded by mountains, is liable to the tion of sudden and for ous hurricanes, shat sweep over it it's such extractionary violence that no boatman can be inand to face it." * A gust of this kind, encountered by him, we the surface of the lake one sheet of foam, like that of ir sea under the influence of a white squall. In the passes, w wind is in general very violent, the cold air of the adjacent evated tracts rushing in to supply the place of that which scends from the low and warm parts of the valley. In conequence of the general stillness of the air, the heat appears such greater to the feeling this it is escertained to be by the sermometer. Jacquement describes his sufferings from ting ause as excessive, and he found no relief by immersion in the eighbouring lake, as the water gave no sensation of coolness.5, 5 Corresp. 8. 141. Is remarks, however, that such high temperature is of rather nusual occurrence in Cashmere, and was felt so distressing nd injurious by the natives, that they had recourse to reli-

* See also, with reference to gusts of wind in the spring, the quotation rom Moorcroft, supra.

gious processions and supplications to implore a remain a it from heaven. The hottest season is from the middle of Jul to the middle of August, during which time the thus must in the shade at noon ranges from SO° to 85°. In June, Il average height of the thermometer at noon is alout 75 Cashmere has this great advantage respecting chase, the any depression of temperature can be obtained by a v a few hours in ascent of the mountains. Mearcroft⁶ timate that the climate is unwholesome; and Vigne states Hour nothing can be more deliciously soft than the air of rul'e yet in many places it is affected by a makua fice ang a water." Yet Jacquemont⁶ expresses his surprise at the extremely rare occurrence of intermittents, similar , mit causes which elsewhere invariably produce m. an ilid styles the climate of Cashmore one of the L and ledthe in the world ? The remarkable fecundity! e the Cashmirians may perhaps be regarded as a 1 cm of th Bolubrity of the climate.

The zoology of Cashifiere does not appear to rich. in a both brown and black, are very numerous.² i brown ba is between six and seven feet long, and, there is a ry forms able animal, does not molest man unless prevent stracke when his onset is most ferocious. The black w, that much smaller, is far more dangerous. They are and at pa ticular seasons to descend from the mountains and rul th fruit-trees. The wold is rare. Vigne mentions the byars of h doubts its existence. A panther, or sort of leopard, et -----colour with small black spots, is common in the s The other beasts of prey are the jackal, for, other ,;•**00** or ichneumony and stoat. A large and fine variety of sty occurs wild in the more retired valleys, and son tres severe weather great hards out strom the neighbour is will and commit great have in the culto and crounds. Т guzelle, ibex, wild goat, musk-deer, and some other species deer frequent the wilder parts. There are no hares' in Cop mere. Birds of prej are numerous. The bulbul, or nigh ingale of Cashmere, is a distinct species from the genuine o of Europe, and greatly inferior in note, but amusing, * account, of its bold, familiar habits, taking greedily the for offered to it, and expressing its gratification by warbling.

⁶ 11, 108, ⁷ 11, 88,

Voyage, 322

⁹ iı 197. ¹ Forster, lı 25.

⁹ P Von Hugel, ii. 292. Vigne, li 16

⁸ P, Von Hugel, li 293 Vigue, ll. 17.

resembling the thrush in size and shape, enlivens the . with its beautiful plamage and full melodious song. le are a vast number and much variety of the smaller kinds rds. To this last circumstance must be attributed the ity of insects for which Cashmere is remarkable.⁴ The 4 Vigne, ii 299. the butterfly of Cadamere, introduced by Byron into one . is most beautifu' similes, may be regarded as called into a ence by the imagination of the poet, as Hugel found no stfly peculiar to the valley.⁵ Bees abound, and are skil-...s if 299. managed, so as to yield very fine honey. Though of ior size, Hugel⁶ represents the horse as strong, lively, of 6 II. ssr. • t bottom, and very tractable. It is represented as amusing see one of them mounted by a native, dash at a gallop across allow river, over the bed of which, covered with k ose i es, no other horse could venture but with the greatest a ion. Hügel has known these hardy creatures carry each ngit o. 800 pounds during the course of a day nearly forty s ac. cas the elevated pass of Pir Pinjal he churate, in its effect on versitation, is described by i quemont? as wonderful y res. I ing that of Lombardy, and 7 Corresp il 80. w consequently are not surprised at finding its flora bearing a " mg affinity to that of Europe." Of the charactersof the veget & Royle, Botany 1 jon, an accomplished naturalist, Dr. Boyle, remarks, that of the Himalaya, the is "so great an extension of the herbaceous parts as well is is the flowers of plants, that many of them rival in luxuri-. be those of tropical climates" Of trees, the dusdar, or i imalayan codar, merita astice Its hots lical range extends om 7,000 to 12,000 feet above the level of the sea, and in its ost congenial locality attains a great heavit and a circumferace of above tharty feet.9 So durable is its timber, that some 9 Id at supra. sed in the building of one of the wooden bridges over the Hur s. H. 245. belum was found little decayed, after exposure to the weather or above 400 years 1 The forests of Cashmere also contain 1 Moorer. 11, 152. he Pinus longifolia, and two other species of pine, a species of ir, one of yew, and one of juniper. 1 The chunar (Platanus arientalie) is also considered an exotic, but is probably nowhere found more abundant or luxuriant than in Cashmere. By order of the Mogul emperors, a grove, composed of chunars and poplars, was planted in every Cashminian village; and. these, now arrived at their full growth, are among the greatest

ornaments of the valley. Most of these are ascribed to the philanthropic governor of Cashmere, Ali Mirdhan Khan, who exercised his office under Shah Jehan from 1642 to 1657. 80 tastefully have they been disposed, that, according to Hugel, a judicious landscape-gardener could scarcely wish one to ba added or removed throughout the whole valley. Iligel does "In Vigne, ii. 458. not mention the oak. Dr. Royle" states, on the authority of Falconer, "that few, if any, oaks descend on the northern side of the Pir Panjal into the valley." The maple, willow and white thorn are common. Birch and alder trees approach the limit of perpetrial congelation; and as their tranks and branches are weighed down Ly deep snow for the greater part of the year, they never recode more than dive feet from the surface of the steep declivities of the mountains, though then total length is generally thirty feet or more. The birch a more hardy than the alder, and extends to a grant relevation Junipers and rhododendroas grow on the southains at the elevation of 11,000 feet. There is also a pecies of Laphae and several of barberry ; The of these last bear clasters of blue bernes the size of a small plum, and of a sweet and pleasant tasta Roses, both wild and cultivated, grow in vast profession, besides syringa, jasmine, ivy, and a species of surfax. High a bound and well-informed botanist, considers Cushmere w person to all other countries in the abundance and excellence of its fruits. Those which attain maturity are the apple, pea peach, apricot, plum, almond, pomegranate, mulberry, walnu Neither orange, Lamou, R hazel-nut, pistachio, wid melon. any other species of citrus arrives at maturity, thou - man attempts have been made to introduce them, as the cold : winter proves invariably fatal to them. No mentiou 's max by travellers of fig or olive trees in Cashmere. Luce is the principal crop, and the staple article of diet in Cashwere. is cultivated with great skill and corresponding success, consequence of the fertility of the soil, the facility of irrigatio and the warmith of the summer. The returns are from thir to forty fold, and in favourable seasons sometimes as high fifty or sixty.8 (The other sorts of grain cultivated are whe barley, millet, maize; but in consequence of the scanty rains 'summer, the produce is both precarious and small, being off only twofold. Gram and other kinds of pulse, buckwhe

⁸ F. Von Hugel, fi. 272. Moorer, ii. 185.

amaranth are also extensively cultivated. The climate; and disposition of the surface in Cashmere, appear well d for bringing the grape to maturity; but as the manage-- neither of the vine nor of its produce is well understood . the wine made is very poor.4 Though mulberry-trees . Moorer. E. 151. , ind, and the chmate well suits the silkworm, very httle . is produced. no most celebrated manufacture of Cashmere is that of The wool used for this purpose is of two kinds: one la. 1 d pashm shal (or shawl-wool), and obtained f. m the tame ; the other the flocce of the wild goat, wild sheep, and other ., pals, named asali t .* In all instances it is a fine down, ring close to the skin under the common sat, and is found only on the animals just mentioned, but also on the yak or 1 iting ox, and on the dog of the intensely cold and and tracts i ibet.5 The grover part is supposed to be produced in Chan & Viges, ii, 124. a, a tract in the west of Thety and is in the first instance at Rodokh, a fort near the frontier towards Ladakh, o ch it a conveyed on the backs of sheep, there usually emred as beasts of burd.n. . It is purchased by the Cashmiriars at re, the chief place of Ladakh, and carried thence to Cashwe, either on man's shoulders or on the backs of horses, I we is also some brought by Mogula from Pamir, or from the thity of Yarki nd. " There is much division of labour in this . Moorer. 11. 166. I nufficture: one artisan designs the patterns; another dospines the quarty and quantity of the thread required for . wuting them, a third amortions and arranges the warp and oof (the former of which is generally of sub.) for the border. hree weavers are employed on an embroidered shawl of an durary pattern, for three months; but a very rich pair will scupy a shop for eighteen months. Of late years the annual alue of the stawl-manufacture of Cashmere has been declinig, the decay of this branch of trade being attributable to several auses. In Hundostan British officers have to a great extent aperseded the class of natives with whom this sort of manuacture was in chief demand. The reduced prosperity of the Ottoman and Persian nations has also greatly contracted the

* Such is the account of Moorcroft, who must be allowed to be the 1 il. 166. highest authority on the subject. Bernier is censured by Hugel' for all, 305, calling the wool touz; but his criticism seems erroneous.

supply to those quarters. In Europe the taste for these of articles is on the wane, and generally throughout the w shawls of British manufacture are displacing those of ('ashr Gun and pistol barrels are fabricated of great beauty excellence, and of various kinds-plain, twisted, or dama The iron employed in the manufacture is that brought Bajour, in the Eusufzai country, and, though loaded with purities, in consequence of the rude mode of smel . ; proc in the first instance, it is sold in Cashmere' for three time price of that raised in the valley or the neighbor if a tains, and by suitable processes is rendered a mater 1 of purity, tenacity, and strength.* The Cashmirians rank's a excellent leather for saddlery. Moorcroft* des min a "strong, solid, leavy, and pliable, without any day if crack: some of the pieces had been in use e phism or the years, and were none the worse for constant wear " The of Cashmero is the finest ma: afactured in In. a, its sup f consisting in its great smoothness and whiter w. The 280 oil, or celebrated attan of rosus, made in Cashuer, is consi superior to any other; a orcumstance not + in mising, f sording to Hugel,¹ the flower is here produces of surpr A large quantity of roses fragrance as well as beauty. twice distilled is allowed to run off into an oper e wil, i over-night in a cool running stream, and in t m the of is found floating on the surface in moute w which are taken off very cal fully by means of a bla + 4 sword-hly. When cost it is of a dark green colour, and a as resin, not becoming liquid at a traperature below t boiling water. Between 500 and 600 pounds weight of are required to produce one ounce of the attar.

The greater part of the population are Mahometans of the Sunis, or those considered the orthodox class, are more numerous than the Shias, or votaries of Ali.

The Cashmirians probably excel all other branches a great Indian nation in physical qualities. Vigne² do the men as of "broad Herculean build and manly feat Moorcroft regards the aboriginal race as in general tall symmetrical proportions, and adds, that amongst the pea

* The ingenious process by which those admirable fire-arms are i given very fully and satisfactorily by Moorcroft.⁴

7 Jour. As. Soc. 1841, p. 83---Drummond, on Min. Resources of Afg.

⁸ il. 214.

⁹ Jacquemont, Voyage, 204. F. Von Hugei, 329. Moorer H. 217.

¹ ii \$29.

° 11. 141.

¹ ii. 105

o be found figures of robust and muscular make, such as " have served for models of the Farnesso, Hercules." 3 3 il 128. vistone4 and Forster⁶ also bear evidence to their athletic "Acc. of Caubul, nely-proportioned conformation. The porters in the s Jour. Beng, Ind. is of Hugel carried each a burden of above a hundred ii. 24. s, besides his bed, cooking atonsils, and provisions for or ten days; and one of them, without complaining, id over the Pir Panjal a load considered too heavy for a Porster expresses himself rather disparagingly re- "F Von Hugel, ng the heauty of the females; but Vigne and Hugel⁷ II 428 sent them as having full-formed symmetrical tigures, being t brunettes in complexion, with regular suit beautiful res, blooming cheeks, fine white teeth, and large, clear, These attractions make them in great request in o eves. - , unjab and adjacent parts of Hindostan, where they are ently found as dancing-gids or inmates of the harem. : have generally aquilme noses, and bear so strong a replanes to the Jews, as to induce Bernier to maintain them () a sprung from the last tribes of Israel. ively, ingeniais, withy, and good-humoured,8 the Cashinira- 8 Moorer, il. 128. "+ are much addicted to the never-failing vices of slaves, lying I trickery, and he identically devoted to amusement and is are Moorerait, engaged against them in a course of Promor, 11 28. mercial rivalry, shows no mercy in delineating their moral * ites :- "In character, the Cashmirian is selfish, superthous, ignorant, so, ple, intriguing, dishonest, and false : he is great ingenuity as a mechanic, and a decided genius for " anufactures and commerce; but his transactions are always inducted in a fraudulent spirit, equalled only by the effroi tery ith which he faces detection '1 Hugel' describes them as 1 Moorer. ii. 128. J mal, dishonest, and dreadfully addicted to sexual immorality, · as duseases resulting from which nowhere appear in more " umerous or appalling forms." Among their most estimable · jualities is their remarkable aversion to shedding blood; and ince crimes of violence are almost unknown.³ Though at a * F Von Hugel, remote period of their history not devoid of martial qualities, a 14 420. , long course of oppression seems to have so broken their spirit,

² 11, 481-483.

^{*} This, however, seems hardly reconcilable with the testimony borne · by this author, as well as others, to the strength and beauty of the ¹ Cashmirians,

that they never entertain the notion of throwing off the fore yoke which so frightfully afflicts them. The dress of both sexes is very simple, consisting of a k

Moorer, fl. 181.

⁵ P Von Hugel,
ii. 897.
Vigne, I. 817.

loose wrapper and trousers, the former of woollen cloth.⁴ cold weather both seres carry a small wicker basket, contain an iron or earthenware vessel, about five inches in diamet holding lighted charcoal. This contrivance, which is callou *kangris* is carried within the dress, and at plied to such 1 s of the body as require to be warner. Very sever burns. sometimes caused by this practice, and invariaby the si suffers a discoloration which never can be effect. In 1 weather the whole female population repair twices day to t nearest water, and placing on their heads their simple costat in the form of a rude turban, bathe, without the alight covering or precaution, before all who may happens to be view.⁶

⁶ F Von Hugel, A View.⁶ il, 399.

7 Id. IL 858.

⁶ F Von Hugel, 1/ 213.

9 Acc. of Caubul, 507. I F. Von Hugel, 1 231, 858 Ayeen Akbery, 11. 155. Adelung, Mithridat 1. 198 Porster, Journ. Bengal Eng il 95, Vigne, Kashmir, 1. 808; 11 480. Journ. As Soc. 1841, p 1088-Edgworth, on Cashmiri Language.

The population of the valley is calculated at 18" 14 Potl exceed 200,000 persons," to which number it has " ---- a thu years reduced from 800,000 by the awful de 1411.......... In, 18" + 1'read earthquake, pestilence, and famine. earthquake destroyed 1,200 persons, and was 1, 7 month followed by the cholers, by which 100,000 product in t course of forty days. In 1853 an unseasonable in the set i # 208 caused the failure of four-fifths of the rice-cror were covered with the corpses of those who penslud if wa in attempting to emigrate. Parents frequently sold a hild ! a rupce, to prolong existence for two or three days; moth killed and devoured their own offspring. Pestilence follows and from these successive calamities resulted the almost une The population of t ampled depopulation stated above. capital, Serinagur, which was estimated by Elphinstone? from 150,000 to 200,000, is now not more than 40,000.1 D other towns, besides the capital, are Islamabad, Shupeye Pampur, Sopur, Bijbahar, Baramula, Shahbad.

The Lunguage of Cashmere is a dialect of Sanscrit,² and written in the Devanagari character. It contains a large a mixture of Persian, in which the records and correspondent of government are written. The pronunciation of the Casi mirians is remarkably broad, coarse, and uncouth; and the Sikh commanders cause those who wish to enlist to pronounce

in words, as a means of ascertaining whether the proposed its be Cashmirians, as these are rejected.

shmere abounds in monuments of a peculiar style, geneadicating very remote antiquity, and clearly referable to od previous to the Mahometan invasion. Nearly all have reduced to obscure and shapeless ruins; and the work of s fition is generally ascribed to a native of the valley, a cal convert from Brahminism to Islam, who was born 1350, and in 1396 returned home with an order, as it id, from Tamerlane^a to dost-oy all the temp les which, " P. Von Hugel, ghout Cashmere, were dedicated to the worship of idols. ical and perseverance are recorded by the huge blocks of I le which m many places still attest the size and massive i of the edifices which he is alleged to have destroyed; and ; semory is famous among Massuhuans, under the name of · ndur Budh Shikan, or Alexander the Iconoclast: but the fligh Tamerianc was never master of Cashmere appears to w doubt on the stury of his commission and achievements. w buildings at the south-eastern extremuy of the valley ped the general destruction, by whomsvever perpetrated; they have suffered so much from earthquakes, and from removal of materials to be caployed in other erections. i only one remains in sufficient perfection to give an quate impression of fie early architecture of Cashmere. s ruin, called Korau Pandau by Hugel,4 the Temple of Kaschmir, h." stund by Vigne,⁵ Khana Panduwa by Moorcroft,⁶ and ⁴⁶⁹. higher by Jacquemont,' is situate two miles north-east of Punj. Bokh. II. 1 amabad, on an ominence rising from the surface of a Kary- Novage, v. 248. th, or elevated table-land of alluvial earth, and which, in the · esent depopulation of Cashmere, is nearly uninhabited. The eat size of the blocks of hard black marble, from six to nine et in length, the excellence of the cement, and general masveness of the proportions, wight seem calculated to have cured this edifice from the partial ruin to which it has been sduced, probably by earthquakes. The intelligent and wellformed travellers just referred to, ogree that no building ever xcited in them a stronger sometion of the sublime-in this astance unconnected with size, as the structure is not of very arge dimensions. Of all orders of architecture known in Europe, it appears most to resemble the Tuscan, with perhaps

some admixture of the heavy Saxon. It is briefly sketched Vigne in the following words :--- "At present all that remain of the Pandu Koru, or Temple of Martund, consists of a c tral and rectangular building, surrounded by a court, or gu rangle, and rectangular colonnade, facing inwards. The len of the outer side of the wall, which is blank, is about nin yards; that of the front is about fifty-six. The remains three gateways opening into the court are now standing "There are twenty pillars of the colonnade along the man the wall now remaining out of more than double that num The height of the shaft of each pillar is six feet, of the cap twenty inches, and of the base two feet."8 The leight of inclosing wall is about fifteen foct, the thickness s r. In middle of this court is the temple, about sixty far long. t wide, and forty high. It is prohable that it was a merly m higher, as there are indications of its having been surmout by a pyramidal roof of stone, the solid fragments of which now scattered over the ground, where they were probe thrown by an earthquake. Of the era an a bjust of] building there, is no certain knowledge; son a consider S Buddhist, some of Hindon wight, Hugel s. P. start to k been intended for en huning the Linga.

The early history of Casamere, which hes r . . . within province of the oriental antiquarian than the ... is of, present work has be a drawn from darkness, and un thod by the varied learning and cultivated judgment of Profe Wilson. - Still there + which uncertainty regarding it until reign of Shums-ud-De., * ho ascended the throne in 1315, introduced Mahometanism. In 1586 the country was quered by the Mogul emperor Akbar, and became an inta part of his vast empire.¹ In 1752² it was subjugated by Afghan Ahmed Shah, the founder of the Durani e pire, remained under Afghan sway until 1819," when it was quered by the Sikhs. From that time it was ruled governor appointed by the maharajah of the Punjaub the year 1815. An unprovoked aggression on the B. territory by the Sikh army, in the month of Decemb that year, led to hostils operations, which resulted in the pation by the British of Lähore, where a treaty was concl under which the hill-country between the Beas and the I 263

* Vigne, i. \$86.

9 Perishta, fv. 45). Ayeen Akberr, 11. 187. Perindia, iv. 530. ³ Elpb. Hist. of India, 451

* F. Von Hugel, 1. 151.

CAS-CAU.

thing the province of Cashmere, was ceded to them as minification for the expenses of the war. The larger por-• : If this territorial cession was at once transferred, in indent possession,4 to its present ruler, Gholab Singh, in 4 Treatles with Native Powers ... leration of a pecuniary equivalent. By the terms of the Allen's Indian , by Gholab Singh acknowledges the supremacy of the Mail, May, 1846, p. 303. ch government, and binds himself to assist them with • 13, under vertain contingencies; in return, he is to be in defending himself from his enemies. According to 51 sturns of 1848, the military force maintained by the ruler ٩., 1 (shmere consisted of 1,200 artillery, 1,972 cavalry, and " . B infantry, exclusive of an irregular force furnished by 2 studal chiefs; but an intimation had been received by the . th government of his intention, at a fitting opportunity, *) fect a reduction in the streagth of his army. ASIMABAD, in the British district of Ghazeepoor, lieu- BLC. Ms. Doc. ult-governorship of the North-West Provinces, a town on " oute from Ghazeepoor to Goruckpoor, 15 miles N. of the · : er Law 26 ' 45', long. 83° 43'. AS33 WARUM PETTA, in the British district of North BIC Ms. Doc. "1st, presidency of Madias, a town five miles N. of the " fored line of railroad from Macros to Menil, 10 miles N.E. '! he latter. Lat. 13° 10', long. 79° 41'. Ł : IASSEAHGOW .-- A town in the native slate of Nepal, B.I.C. Ms Doc. 4 ant N. from Jerulah 25 miles. Lat 29° 46, long. 81° 49'. · JASSERGURJE, in the Britisu Listrict of Mymunsing, E.I.C. Ms. Doc. f sidency of Bengul, a town on the jeft bank of the Brah-1 pootra, 25 miles S.E. of Jumalpor; Lat. 24° 47', long. 1 26'. CATCHOOA, in the British district knows as the EIG. Ma. Doc. fonderbunds, presia acy of Bengal, a town on the route from ckergunjo to Jessore, 32 miles W. of the former. Lat. f° 87', long. 89° 52'. CATMANDHOO .- See KHATMANDOO. CATTYWAR .-- See KATTYWAB. -CAUDWIN .-- A town in the native state of Nagpore, or, E.I.C. Ms. Doc. ominions of the rajah of Berar, distant N.W. from Bustur 8 miles. Lat. 19° 24', long. 81° 36'. CAULY NUDDY .- A river of Western India, rising in at. 15° 33', long. 74° 47', in Belgaum, twenty miles north-west 2 π 289

from the town of Dharwar, and flowing southerly for elevel miles, through the collectorate of Belgaum, and fifty mile through that of North Canara, it turns west, in which direction it flows for thirty miles, and falls into the Indian Oceanear the town of Sedashevaghur, in lat. 14° 51', low 74° 11'.

E.I C. Ms. Doc.

CAUSERGODE, in the British distric⁺ of South Canar presidency of Madras, a town on the route from Mangalore Cannanore, 26 miles S.E. of the former. Lat. 12 30', lon 75° 3'.

1 E.I.C. Ms. Doc.

² Life of Sir T. Muaro, i. 311. ¹ E.I C. Ms. Doc. ² Medical Topog. and Statistics of Coorg. 4. CAUVERIPURAM,¹ in the 14 ish district of Command presidency of Madras, a town on the right b.nk of t Canvery, 50 miles N.E. of Coimbatoor. Lat. 11 51', los 77° 48'. The pass of Cauveringaram, which is thery miles length, winding through two lofty ranges of multime, w traversed in 1799 by the sign chiment under Colonel Read the march to Seringapatam.²

CAUVERY, 1 a river of Southern India, rises ... the Brit district of Coorg,² in lat, 12° 25', long, 75° 31', a 1 taking easterly direction for thirty-three miles, turne north-call eight miles, at which poin; it touches on the territory Mysore, and for twenty not forms its boundary town Coorg. still flowing north-easterly. It then 'n' > Mysq through which it flows in a direction generally wath-easter for ninety five rilles, to Tullacaud, from whence, its cow being first north-easterly; and subsequently easterly, it becon the bounding line betw on the flysore territory and that the British district Coimbatore for forty miles, when finally leaves Mysore. Taking a direct in south-east for fol seven miles, it then makes its way, at the pass of Caveripun through the range of the Eastern Ghata, and continues to he course generally southerly for forty-seven miles, to Yirodu, wh it turns south-east. It subsequently turns east, and afte further course of ninety miles to the vicinity of Trichinop divides into several streams, embracing a delta seventy m in length from the spex to the sea, and having a base of eig miles. The most considerable branch is the Coleroon, course of which is the furthest to the north. The lengt the Coleroon is ninety-two miles, and the length of co from the source of the parent river, in Coorg, to the mout

CAUVERY.

4 the Coleroon enters the sea, is 472 miles. The branch · . . . continues to bear the name of the Cauvery is of inferior itude, much of its volume of water being drawn off's to "Madras Journal • te the neighbouring lands. The principal tributaries of Science, ul. 310. t - lauvery are the Hennavutty, flowing from the north-west, ... pining it on the left side close to Kistnarajpoor; the man-Teert, which, flowing from the south-west, joins it t di eight mikes lower down, but on the opposite or right 1) the Cubbany, a considerable stream, also flowing from " 11 outh-west, and joining it on the right side, in lat 12° 14', 75° 58'; the Shim . a, flowing from the north, and joining i the left ade, in lac 32° 20', long. 77' 18'; the Arkavati, " , ng also from the north, and joining it on the left side, in lat. 16', long. 77° 30'; the Bhowani, descending from the Neil- Backie, Obser-: rv group, flowing east, and falling into it on the right side, Neigherries, 13. a t. 11° 25', long. 77° 45'; the Nove. river, running a course e ly parallel to that last mentioned, and joining the Cauvery the right side, in lat. 11° 4', long 78 , the Ambrawutty, " th, flowing north-sist, falls into the Cauvery on the right , in lat. 10° 55', 1 mg 78° 15'. There are many others of. 1 is portance, and which, though large an 1 rapid during the H 1800n rains, are at other trees totally er nearly devoid of ir. Such is the sense with the Cauvery steelf in the low (mtry during March, April, and part of May , but, replenished the south-west monsoon, the volume of were early in July pomes considerable, and in August the inundation is great. the course of the Cauvery is over an extensive and generally seren surface of granitic rocks, with scarcely any woods or ngle on its backs. It consequendly brings down no vege-. ble allavium, but a rich clay, rendering the plains of Tanjore ie most fertile portion of the south of India' During the 'As Res. zvini. sundation, the river is navigables through the low country for "Journ. As. Soc. raft. Those in use are represented to be " circular baskets," Beng. 1832, p 253. Madras Journal, rom nine to fourteen feet in diameter, covered with buffalo in sis. eather." In these cotton, sandal-wood, saltpetre, and other wares, are brought down the river; and as the violence of the current precludes their upward navigation, they are taken to pieces, the basket-work abandoned, and the leather taken back on men's heads. The Cauvery passes from the table-land of "Wilks, Histori-Mysore to the low country by two falls;⁸ the upper, or that of i. 41. 201

rations on the

cal Sketches,

v 2 /

Zooka, at 460. During the periodical inundations, the vash

body of water and enormous falls, combined with the sublime

scenery adjacent, render these cataracts inferior to none m

grandeur. Various public works connected with the Cauvery have of late years been undertaken by the government

expenditure¹ estimated at 50,0001, was sanctioned in 1811, for

completing certain annicuts or dams thrown across the river, to

collect the waters for purposes of irrigation; and a sum of between 2.0001. and 3.0001. at a later period was assigned to the construction of a bridge² over the river at Frazeret,

being on the main line of communication between Bangulore

presidency of Madras, a town situate on the state from Madras to Arcot, and in the midst of a fertile district, athficially irrigated by means of one of the most magnificent tanks in the south of India, 11 miles E. of the latter Lat. 12°51,

CAUVERYPAUK, in the Brit, sh district of North Arcot.

and the western coast.

9 Trans. of Roy. As Soc. fir. 306-Lushington, Introductory Note to Account of the Island and Bridge of Sivasamudram.

¹ Madras Rev. Disp 2 June, 1841.

⁹ India Judicial Disp 16 April, 1845.

E.I C. Ms. Doc.

BIC Ms. Doc.

I EIC Ms Dog.

long. 79° 33'. · CAUZEE, in the British district of Silhet, presidency of Bengal, a town on the couth or 1-2t bank of the Soomuh river, 10 nules W of Silhet. Lat. 7 v 24, long. 91° 42.

12.45

CIWNPORE,1 under the housenant-governorship of the North-West Provinces, a Bratish district named from its principal town. It is optically within the limits of the Doab, extending from the Jumps to the Gauges, the latter river forming its north-eastern boundary, and dividing it from the territory of Oude; the former, the south-western boundary, · separating it from the British districts of Humcerpoor and On the Calpee, and from the Bundela state of Bownee. north-west it is bounded by the British districts Elawal and Furruckhabad, on the south-east by the British district Futtehpore. Cawnpore lies between lat. 25° 55' and 27°, long 79° 34'--80° 37'; is seventy-five miles in length from north to south, and sixty-five in breadth; and has an area of 2,337 square miles. The population in 1848, as ascertained by actual enumeration, was 993,031.2 ·

² Statistics of N.W. Prov. 109. ⁸ Report, 1842. ¹ Trevels through Mysore, Canara, and Malabar, ii. 167, 170.

The country is represented; by Mr. Rose * to have suffered. before or after the cession, from mal-administration and dis-

* Buchanan, "however, estimates the falls as much less.

An

nesty, by which the rights of small proprietors have in many tances been destroyed. It has also suffered severely from amitous seasons. So recently as the year 1837, it expenced a most severe visitation of famine, from the effects of gch it is but now recovering. In October, 1838, a survey a commenced by Lneutenant Abbott, and completed in stober, 1839. This was the basis of a new settlement of the venue; the next step in the arrangement being a revisal of estimates relating to the classification of soils and to irrition, which were found in very many instances to be incorct. The operation, in conformity with the instructions of e Sudder Board of Revenue, was three conducted: the fields quiring revision were first marked off, and they an establishent commensurate with the labour to be performed enterineL Every pergunnah was divided into fifteen or twenty ortions, each containing from five to twenty estates, accordig to the size of the mehals (hamlets), and a distinct officer as appointed to each portion. The pergunnah was also discibuted into iour or six larger divisions, each of which was atrusted to a canoongo, peishkar, or officer holding a pernasent appointment, who was held accountable for the correct. aess of the subordinate dicers employed with n his circle. The teheldar, a natue revenue officer, who was for the time relieved from all other duties, was held responsible for the whole, and finally the result was tested by the European collector and deputy collector. In this manner the work of revision was completed in four months, and it was believed that the rapidity of operation and the minuteness of supervision were effectual in readering impracticable the exercise of corruption to any considerable extent. It now remained only to act upon the information obtained by a revision of the assessment; and in executing this delicate task the following were taken as the chief points for consideration and the main grounds of decision. First, the previously existing revenue rates ; secondly, the regularity of the collections ; thirdly, the means employed in realizing the demand, and the condition of the people as affected by the realization of the revenue. The result of the inquiry, conducted with reference to these principles, was a reduction of the government claim on the land : but this may be expected to be compensated by the regularity

It seems that the native officers had a distoof payment. sition to increase the assessment upon villages where the m. habitants were industrious and peaceable, presuming on the exertions to make the best of their land, and on their regulation nance to resist the domands of government; and it is thu meritorious class of cultivators who will be essentially benefited by the new assessment. The settlement was made for Some other improvements were at the same thirty years. period introduced, among the more important of which as regulations of rentals proportioned to the new revenue real an alteration of the times for paying the instalments of the nue, so as to make then fall when the cultivator has prome to carry to market, thus relieving him from the neversity of borrowing at exorbitant interest; and the establishe at s. permanent record of holdings and liabilities.

The greater part of this district lies on the scarcely penel tible slope,4 extending westward or south-westward, from the slightly elevated cross of the Doab; and consequently the Urrund or Bhind, and the Kurun or Singur, the only stream of much importance, flow towards the Jumna, and a timski discharge themselves into it. The Esuns flows in a direction bei north-west to . . (harst twenty miles, through the Lath eastern and e of the astrict. The Pandoo traders & the who district in the same direction, and falls into the Gauges at th south-eastern Forner. In addition to the means a forded ! the Esun, the Jamna, and the Ganges (11) of which are na gable in their course through this district), a farth r chant of water-carriage will soon be opened in the prolons ution the Ganges Canal, which leaves that river on the right mar, at K KFal, about two miles below Hurdwar, and, proceeding do the Doab, is intended to rejoin the main stream at Cawnpo Besides the inclination of the surface of the country towar the Jumna, a general slope from north-west to south-east indicated by the direction of the courses of the two gr rivers in that direction. As the projected line of the prok gation of the Ganges Canal has for the most part been 1 down along the highest tract of the district, with the view more easily and efficiently dispensing the advantages of irri tion, notice of the elevation of certain spots along its cou Thus, at will point out that of the surface in general.

⁴ Cautley, on Prolongation of Ganges Canal, 2.

⁵ Ross, Report on Settlement of Cawnpore, S.

⁵ Report of Committee on Gauges Canal, 9.

b-western frontier, and in lat. 26° 47,' long. 79° 46', the ution of the surface of the country above the sea is 648 " that of the bed of the canal 644, and bix miles lower " Cauttey, on Proa, or more to the south-east, the respective elevations are longation of Ganges Cased, The length of the part of the canal which passes App. ii. 4; vi. 16. and 637. igh the district is about sixty miles, and as the descent is foot two inches in the mile, the elevation of the lower or and Rep H. sec. -h-castern frontier will appear 1: be about 578 feet. The 16. . be here referred to have scarcely any irregularity of surface, country appearing to the eye a complete level.9 The north- . Lord Valentia,

ern part of the district, or that towards the Ganges, "is by Travels, i. 20% the most productive: the water a there within fifteen or | Rose, Settlement nty feet of the surface, and irrigation is abundant; but as we of the District of . ide from the Gange's ald approach the Jumna, the distance of water (from the surface) increases, until we find it in Bhogpoor lying so low as sixty and severy set. Here few or no Is are to be seen, and the produce is entirely dependent on rain." For this deficiency, which offer has hid to severe i line, and, in consequence, to an incal ulable, mount of 1 man misery, a remedy will be afforded by the extension of () Ganges Canal.

Jacquemont' thus downibes the count y :-- "A tast alluvial "Toyages, ul. 453. face stretching between the Jumns and the Cing is, and from sty to 120 feet above their streams at low weter." He conaues : " Probably not many ages have elapsed since it was occaionally inundated by the solstitial rains. Its territory svery: ertile and completely cultivated, little land being left to nature acept where cut up by ravines There are a great number of mall fields inclosed by low walls of mud rising from the edge of a ditch. Groves of mangoes, tamarinds, and mimmas are scattered over the country, but not a banyan (Ficus indica), and scarcely even a pippul (I cus religiosa). Here and there are small mosques in ruins, with tombs adjoining, and overshadowed by poor date-trees Such are the imments of the scenery, diversified indeed, but so intermingled, that all their combinations are observable within narrow limits. The country is monotonous in the extreme." Rice is scarcely cultivated, s von Orlich, though some may be observed about the cantonment of Cawnpore, in the valley of the Esun, and a few other places, the alimentary crops being chiefly wheat,4 barley, maize, pulse, oil- + Id. Ib.

Cawnpore, 4.

Travels in India,

⁶ Tennant, Indian Recreations, il. 359 ⁶ Rose, Settlement of Cawnpore, 5. ⁷ Tennant, ut', supra, 361.

⁸ Statistics of Cawnpore, 18.

⁹ Bengal Sep. Rev. Disp 22 March, and 28 July, 1897. 1 Jacquemout, iii 459. ² Rose, ut supra, 5. Rep. Sel. Comm. House of Commons, on East-India Produce, 569. Reports on Culture of Cotton in India, 417 ^a Royle, lilustrations of Botany of the Himalaya Mountains, 96.

 Royle, ut supra, 287
 Tennant, lodian
 Recreations, il. 5, 867.
 1. \$28.

۴

seeds, sugar, and potatoes. Millet is cultivated, not so much for its grain, which is small and meagre, as on account of its straw, which is ten feet long⁶ and an inch in circumference Sugar-cane⁶ and maize thrive luxuriantly, growing to the height" of eight or ten feet, and grow so closely as to exclude the light of the sun. Indigo, considered indigenous in this tract, and found wild in great luxuriance and of fine quality, u cultivated, but to no great extent; more land being new cropped for seed, which is exported, than for preparing the dye." The poppy, which has been but recently introduced thrives well, and its culture is likely to contribute to the prosperity of the district.9 Safficwer1 (Carthamus unchanas) is also extensively cultivated for dying sottons a rese-colour. The cotto -plant thrives well, and is an important? crop. An excellent judges on this subject says, "The cotton-plants which I saw in many proces from Agra to Allahabad second more prolific than any which I have seen elsewhere. Not withstanding the careless cultivation, the cotton in the capsules was more alandant, and the S war larger and more runierous, the I had seen wither higher up or lower down the courtry. The climate also I conceive well suited to them, notwithstanding the great heat of the months of Ager, May, and June, as the plans grow well ud attain maturity during the rainy months, which terminate just whom the drying up of the soil and the dryres and cles use of the atmosphere are most necessary to check the voges as vigour, and determine the secretions towards the formal " of fruit and the perfecting of the seed." The soil and c' who are well suited for producing fine totacco, which is equically cultivated in the vicinity of Kannauj Tennant, with wrote at the close of the last century, and when Compore had not long been a military station, says, "Agriculture, in the vicinity of Cawnevere, has profited by the stimulus of an European market and high prices. Not only Indian corn, but gram (Cicer anetinum), barley, and whea are cultivated to an extent equal to the demand. Turnipi cabbages, and European vegetables are at this season in grea abundance, not only in the gardens of officers, but in th fields cultivated by the natives. Grapes, peaches, with a prefusion of fruit, have been long since supplied by the European culture of the grape in India requires care, and appears to European* extraction."

nder the existing revenue settlement of the North-West vinces, the lands of this district are not hable to any ased assessment on the part of government until the 1870.6

he principal exception to the fortility of the district is in 1846. ricinity of the cantonment of (awnpore, where the soil is any places sandy.7 The hot winds provail in spring and 7 Roberts, i. 36, Bir's part of summer, and are districting to the senses, as Lord Valentia. as injurious to health." * From⁹ the middle of October 1 204. he middle of June 1: 19 is seldom a surgin the wer of rain. Travels in India, ground becomes par led to a cinder, and al' vegetation, " Tennant, 1. 824.

pt on the wateraelds, is destriged. The tread of ses, camela, and builocks, loosens each day a certain quan-"' of dust on the surface, which the hot + inds, beginning ularly to blow in the afternoon, I ise ist the air in the n of a thick cloud, which not only lides the sun, but enve-🗥 's the whole station in midnight darkne.s 🐫 Even in midviter the heat is very groat in the dayting, by after sunset " stere cold succeeds, a piercing wind success of r the plain, at the thermometer' falls below the freating pant. These + Roberts i. 48. soid changes are very trying to the Markin constitution; even is inferior animals of European origin ; w not proof a minst per efforts During the periodical rains which suce of the It wind, continuing through the latter part of summe ; and so early part of autumn, fevers and agua occur: yet the limate is, in point of general salubrity, considered not below he average.

Formerly life and property were by no means safe in this listrict. Thugs, bands of professional murderers, organized or the purpose of killing and plundering incautious travellers. or others whom they could curcumvent, were used to harbour

* This is, however, erroneral, a. Baber ! mentions that he procured very 1 Men. 423. fine grapes, in 1529, at Agra. "I had out a few vine-plants in the garden of Hesht Behisht, which I found had produced very fine grapes. Sheikh Huren also sent me a basket of grapes, which were very excellent. I was truly delighted with having produced such excellent melons and grapes in Hindostan,"

4 Act of Govt. of India, viii, of

² As. Res. zhi. 290—Sherwood, on Phánsigáre.

³ Montgomery, Statistical Report of Cawnpore, 30; also Append. vin, p. lzhi. in great numbers in the western part, "where they vertices a standard structure of the standard structure of the standard structure profession of the structure process of the structure process of the structure of the structure process of the str

Schools in this district are rather numerous. In! 4 there were 540, 1a which 4,619 pupils received some if a of instruction. The schelars were exclusively males in in one of the missionary schools, called the Native! 6 Orphan Asylum, which contained fifty girls, who exist tained as well as educated. The schools are classed as It -Arabic, Hinles, Sansarit, and Fagiish, and it was est, that through their means, about seven per cont, of the 100 of males between the ages of seven and fourteen as such knowledge as was countraticated in them. It was that within a few yours isan ediately preceding that 10 the report was framed, the d size for instruction hading This is attributed to the genural encours ment and education by government, as well as to a supply of vernacular bo y, from the same quarter.

In facilities of communication this district has many Besides" those afforded by the groat rivers, it pd tages. others in a number of excellent roads. . The great true connects ig the North of Ind's with the capital, passed pletely ecross the district : it is metalled and kept in add repair. From the city of Cawnpore to Calpee, there is a metalled road, completed about five years since Besides the district is intersected in every direction by cont roads, annually repaired at the close of the wine While prevail, the roads are in some places flooded, and conset for a time impassable. To remedy this, budges are gr constructed as funds are available; the whole manage the roats (with the exception of the great trunk road vested in a committee composed of Europeans and I The great trunk road is under The charge of an of engineers.

⁴ Ferishta, i. 178, 179. Tod, Annals of Rajasthan, il. 10. Elphinstone, Hist. of India, i. 619. Bird, Hist. of Gujerat, 81, 82. Mem. 401.

The tract comprised within this district was, in 119 dued⁴ by the Mahomedans, under Shahabudda Gho 1529, Baber subdued and added it to his dominions; 1540, it was the scene of the arduous struggles of 1

you with the Patan chief Sher Khan, by the event 5 of Price, Mahomthe former was expelled from the sovereignty of Delhi, 750, 783. passed over to his rival. In the dismemberment of the , in the eightees th century, it came into the hands of · Jung Nawaub⁶ of Oude. By the treaty of Fyzabad, ⁶ Elphinstone, ded 1775, between the East-India Company and Asuf- Hist. of India, 1, ded 1775, between the East-India Company and Asuf- 11, ded. whah, the then nawsub of Oude, the former stipulated to r a regular brigs le for the defence of the latter, and Malcolm, Pol. pore was selected as the southon of this force. Subse- 1. 100, 101. ly, in 1501, the subsidy - pulated by the nawaub for the tenance of the auxiliary Butish force was commuted by the m of the provinces of the S athern Doab and some others ; a virtue of this treaty " the tract comprised in the present " repers respectct of Cawnpore was embailed with #le territory of the ing the Government of the India Company.

IWNPORE,1 * the principal place of the district of the 'ELC. Ms. Dog. (name, is situate in the pergunnah or sublivision of mau. The site is on the right bank of the Gausses, stated

'on Orlich 2 to be 1 4.2 500 yards wide in the second when "Travels in India, distream is lowest; when and len by the period and rains, in " latter part of sun wer, it was found to be shout a miles " Lord Valentia, we, and very rapid; st on that conashed the river was see A sually low, in consectance of the small quantity of rain wich had fallen that when. The city covers a sreat of 690 . Monigomery, es, contain, about 11,000 houses of all descriptions, and lie. rly 39,000 inhabitaria. The population of the cantonints amounts to 49,975; making a total of 1.38,756, exclusive the military.6 The commerce at the ghat or lands g-place s statistics of busy and importanty he Ganges being navigable downwards N.W. Prov. 120. the sea, a distance of above 1,0006 miles, and upwards to 6 Oarden, Tables picertal, a distance of 300. The scene is vividly desca had by 7 Cautes, Report kinner : 7- " Every description of vessel that can be imagined on Prolongation ras collected along the bank. S the pinnace, which, with its 19. three masts and neat riggin z. might have passed for a ship; Breursions ;

* Kanhpur of Tassan and of Butler , from Kanh, "a name? of Krishna," of the Ganges and Pur, "town,"-Knehna's town. Tod' pours forth a flood of abstruse accompanying Topog. of Aud'h. learning on the mythological lore respecting Krishna, under his denomina- 3 Annals of Rajas tion of Kanya Kan, or Kanh. Hamilton⁴ erroneously supposes the than, i 621-561. original name of the town Khanpur (Lord's town), and the mistake has Dict. been followed by others

medan Hust, lii.

Nawaub Vizier, zz.

Travels, L 185,

of Ganges Canal,

² Map of Valley · Gazetteer, in v.

Cauppoor, i. 375.

budgerows-the clumsiest of all clumsy things-with this sterns several times higher than their bows; and bank a ugly enough, but lightly, skimming along like guiltis, en pared with the heavy craft about them; the drifting I usts i which the country boats appear to be when at a distan with their native crews straining every nerve upon their a mits, and cheering themselves with a wild and not un . quently a sweet song; panchways shooting swiftly down i stream, with one person only on board, who sits at the h ; steering with his right hand, rowing with his funt, and in a left hand holding his pipe. A ferry-bost constantly p'y across the stream adds to the variety of the scene, by motley collection of passengers, traveliers, merchants, i faquirs, camels, buliccks, and borses, all crowded toget The vessels fast-med to the shore are so closely packed, t they appeared to be one mass, and, from their thatched reand low entrances, might easi y pass for a floating village This communication by water is monthed to extensively for t conveyance of troops, though as tedious before the introdu tion of steam, that three marths and fifteen days were allowed for the passage from Calcutta, and the charge of conveying European regiment was estimated at 46,000 rupees. It his been estendated, that the rassage might be made, with a greater comfort, in less than one fourth of the time, by il employment of steam. The commerce of Campore mu gain a gr at increase, on the completion of the havigable can projected to proceed! from it up the middle of the Doub, at rejoin the river on the right side, two miles below Hurdwar.

The 1 mediate environs of the place, though on a samplain, broken occasionally into ravines, are so much embe hashed by art as to have considerable picturesque beauty "On the right bank of the Ganges, many hundred bungalow the barracks of the troops, and the baraars, extend in a sem circle for nearly five nules, which imparts to the whole striking and splendid appearance." ³ • The bungalows, 0

* Hamilton, however, says, "The external aspect of this important station is most and, dreary, and repulave ;" and Bacon's" opinion equally unfayourable. "The cantonment is sometered over mix or seve miles of country, and appears to have been gradually increased without method, or any regard to convenience. It is a succession of narrow dust,

⁹ Prusep, Steam Navigation in British India, 46.

¹ (itley, on Protongation of Ganges Canal, 20,

² Roberts, 1. 36,

⁸ Von Orlich, il. 85.

Gazetteer, in v.

i 875.

* First Impres-

of the officers and residents, are large and commodious, ough either tiled or thatched, and individually, perhaps, itly, have, upon the whole, a striking and pleasing ance amidst their compounds, or inclusures, which are y handsomely planted. These compounds or gardens, fixed with forest-trees, give the place a very luxuriant cance 4 during the season favourable to verdure.

ise gardens' are considered some of the finest in India, " Spry, Modern I moduce in abundance, and of excellent quality, most India, i. 201. lean vegetables, proces, peaches, mangoes, shaddocks, tins, melons, oranges, limes, guavas, custard-apples. " In antres of the cant motients, and on the highest ground, * Roberts, i. 40. wo stone buildings of very imposing exterior, the Assemsoms, and the thestre " These have of course been built e voluntary charge of the European population ; but there , no church at the time of Miss Roberts's visit. . dozen as ago. About that period a sum of 5,000 represervas ted in aid of a revole subscription, to supply the defiity of a church, and a piece of ground allotted for its erec-14.7 In the cold season horse-rates are held in an extensive 7 India Rocles. we of open ground to the north-west of the contonneats. " (native town is is built" and dirty; yet has a pleying ap- " Roberts, i. 41. " fance as seen from a thout. The bazaars are well supplied the wares of L. rope, China, and India; the jewellers are isidered excellent anikmen, and the place of velebrated for " manufacture of leather," and of the articles fabricated from " Montgomery, 'at material. But her's meat, poultry, fish, and ve retables, Bengal Mil Disp. e abundant and excellent, and game abounds ; i'e feathered 30 Mar, 1849. nds consisting cively of quals, suipes, an Wild ducks. taring the bot winds 1 ortolans come in such great flights, 1 Thorn, Mem. of sat fifty or sixty will drop at a single shot. '. In midwinter Warts India, 355. he cold at night is sufficient to freeze2 water exposed to the * spry, Modern smosphere in shallow carthen pans. The ice thus formed is India, 1. 19. arefully collected and stored in an ice-house, and the quantity

guilties or lanes, between the mud walls which enclose the gardens of the officers' bungalows, and possesses no picturesque points or pleasing scenery, except a few good groups of buildings and huts on the water's edge." It has been deemed proper to present to the reader the different views under which the place is contemplated by different reporters ; but the account in the text is perhaps most to be relied on."

4 Roberts, 1. 39.

Disp. 2 July, 1889.

Von Orlich, D. 85.

obtained suffices throughout the year for the supply or European families. In the dry season the friable natz : the soil causes the dust to be a very serious annevance, cially during the exercising of troops. Bacon.⁸ describe military review, observes, " Arriving upon the ground after the evolutions had commenced, the only evidence I of the military operations going forward was in the tramp of horses, the rattling of accoutrements, and the discharge artillery; not one single man or horse of the shale mu array did I behold until after the disp're and then a li breeze springing up, by great good-fortune, carnel off huge white curtain of dust which had hitherto hung ever : scene." These exercises take place on an extensive piece open ground adjoining the town, and on which, in the or part of the year, corresponding to the n. dwinter of mc northern clunes, the infantry of the cattonnent encar "Regular streets and squares of cany stretch over immense tract: each regiment is provided with its bazaar; the rear and far deyond the lines, the almost innumeral camp-tollowers, of every description, form their bivouac The artillery encamp on another piece of ground, beyond so ravines. The cantonments are six miles long by about hall mile broad, and contain as sreat of upwards of ten squar miles. These in themselves form a town, having a populi tion⁵ of about 50,000, exclusive of the military and Europea gentry. There is accommodation for 7,000 troops. \mathbf{T} climate free not appear to be complained for by the residents " Journ. in India, as they assured Heber," " that, during the raine, it was a very desirable site fron; that the cold months were remarkably dry and bracir ;; and that the hot winds were not worse than in most other parts of the Doab." It is said to be inferior in salubrity to Meerut to which place it has been determined to remove the head-quarters of the artillery ⁹ The sportsman can amuse himself with the pursuit of wild hogs, hares, foxes, jackals, wolves abounding in the neighbourhood. The lastmentioned beasts are so bold as occasionally to enter[®] the

³ First Impressions, i. 321.

4 Roberts, 1. 47.

⁸ Montgomery, 118

1. 866

7 Bengal Mil. Disp. 11 July, 1884 8 1d. 26 Oct 1853.

9 Roberts, 1. 45. Thorn, 853.

1 t. 55. * Topography of Oudh, 5.

^{*} Miss Roberts ! mentions tigers "in the islands of the Ganges, or anud the deep jungles of its opposite above ;" and Butler? "the tall grass and jhaw jungle which cover the high kankar bank of the river, and which give shelter to numerous deer, wild hogs, and tigers."

CEYLON

1d compounds, and carry away children. The deadly capello, or hooded suake,* sometimes finds its way es, and lurks among the furniture. Heber' remarks, ' Journ in Jodia, Fere are many handsome t esques, and the view of the in the course gives quite the idea of a city;" and On the whole, it is in many respects one of the most, i ble towns which I have seen in Northern India; but · [merely : overn origin, it has no fine ancient buildings 1 The European architecture is confined to works of ' i necessary only, and marked by the greatest simplicity ; r places of its size can be named where there is so ely nothi g to see." The importance of this place is, · altogether of rectat data; and resulting from its selec-A D. 1777, as a Lilliary & can't mment by the British " firs _ It does not appear to be mentioned by Baber in ' rrate e of univary operations in the Doab, and it is " over in the Ayeen Akbery; The first notice of it is is that by Rennell." The elevation above the sea is pro- * Menn of Map + about 580 feet. The distance N.W. from Calcutta is of Hindostan. "I miles by land, 9544 by warer; by the Sunderbund pas- Allas, No. z. " Garden, Tables 1,131.5 Frat Delhi i" us distant, S.H., 266 miles; from of Routes, 188. "inow, S.W' 53, from agra, S.E, 178; from Calpee, 11 102.

~ , 50 Lat 26° 29', long. 80° 25'.-

EYLON.-... Lurge and fertile island lying at the entrance the Bay of Berral, and separated from the continent of ' is by the Gulf of Manaar and Palk Strait. In strictness ' - loes not fall within the compass of this work, which is in-

- Spry' relates that one of those horrible peptiles, which was killed in a Moders India, * ; house at Camppore, was far fest Sur inches is he , wh, and that, on 1, 204. serving its death-wound, it " gave a kind roar!"
- · # Spry states that the part of the country was ceded to the East-India ompany, after the britle of Buxar, fought 23rd October, 1764 ; but by se fourth article of the treaty' of Allala had (16th August, 1765), Korah, 1 Treaties and
- " s which Cownpore is sutnated, was .eded to Shah Alum of Dalhr; and his Grants from the Country Powers absequent transference of it to the Mahratias, being considered a for to the E I.C. 144. feature, the territory was in 1273, 12 'n. preaty of Benares, given to the Nawaud, and confirmed by the trang or 1775. Campore was selected, in 1777, as the station" of the regular brigade which the East-India Company * Malcolm, Pol, stipulated to maintain for the defence of Onde. The territory was subse. Hist of India, quently, by the treaty of November, 1801, ceded to the East-India 1 101. Company.

i. 366, **367.**

CEYLON.

tended to embrace only continental India, with such ocappendages as are under the government of the Fast's Company. Ceylon is not under that government, by subject to the colonial department of the British admini tion; an arrangement strongly opposed by that great Is statesman the Marquis Wellesley, when it was first made. would, however, be scarcely justifiable to pass this magnif colony without notice, although the notice must it is wird brief and superficial. The extreme Fightin of the Islan about 270 miles; its breadth varies greatly, but to average about 100 miles. It lies between lat. 5° 56' and 9° 46', I 79° 36'-81" 55'. From its tropical situation, the heat wi be presumed to be great; but its invalue covaries moder this circumstance, and the temperature is the less oppres than that of some parts of India. Along the seacoast extreme range of the thermometer is said to be from 68° ad the medium between 75° and 80°. In the mountainous p the vicissitudes are greater; as they are also in regard to fall of rain, which, how ever, throughout the island is very ga and has been estimated at three times that of Ungland consequence of this, Or land has a fresh and green appearing more especially on the western coast, where it exhibits beautiful contrast to the parched plains of the furnatic. I south-west monsoon usually prevails from the e. I of April the beginning of November; the north-east fro : Aurember March. . This latter, however, is found to vary in durition different parts of the island. The soil appears to be formed Pure quartz sand the decomposition of quartz and felspar. the soil of the famous cinnamon-gar lens, in which that pla so eminently flourishes. It success, however, only in the parts where the climate is most moist, rain falling every da where the climate is dry and sultry, no cinnamon-trees a Bésides this valuable spice, the island produces coff found. of excellent quality, hemp in great abundance, the cocoanu tree, with its yield of oil, arrack, and coir; various kinds of fi wood much used in cabinet-work, betelnut, tobacco, and tropic fruits in great abundance. The elephant is here at the head the animal creation; happily many beasts of prey, common India, are unknown.' Snakes abound; only a few of them a venomous; but among these are to be reckoned some of th

CEYLON

leadly. 'The mineral wealth of Ceylon is not great; but cious stones it has long been famed. The beauty of the ion-groves and their fragrance (though this is said to the veg tible opulence of the island in respects, the softness of the climate in most parts, and its in from the vicissitudes of the rough north, have somea obtained for Ceylon the name of the garden of the world ! bt many , cars since a writer in Brackiesod's Magazine, stood to be Professor Wilson, seriously argued that it was · eat of Parace a case earliest abode of our first parents. ould be observed, however, that in point of salubrity the al presents marked differences.

e majority of the people are Buddhists, and the tooth of tha, in their eyest a most precious relic, has given rise to t ite disturbance. There are many Malomedans, and a large " prtion profess Christianity, though if may be doubled ther all such are well instructed in his tenets

he early history of Ceylon is mixed up with the mythological " which distinguishes that of other eastern nations, and " sh, destitute of the beauty which pervades that of Greece " Rome, is not less repulsive than despicable. The Portu-- so arrived here early in the sixtically contary. In the pwing they a resucceeded by the Dutch, who contrived to fiel their predicessors; but the permanent acquisitions of ise nations were restricted to the maritime parts of Ceylon aring the war wiginaling in the French Revolution, the utch settlements fell to the British, in whose possession they ive ever since remained. The centre of the island im oruied by the native kingdom of Candy. With that kingdom he British, in 1803, became embroiled; but the war was proluctive of neither is nour nor * 2/4 stage to either party engaged n it. It was most unsatisfactorily terminated by what has ... been termed "a tacit sampension of hostilities." r. A number ! Cordiner, of British prisoners had been massacred in cold blood ; Lut all Description of effort to obtain either refress or vengeance was discontinued. In 1815, however, the British , worument suddenly saw reason to change its course. A force despatched against the Candian. dominions took possession of them almost without resistance. the movement being aided by the unpopularity of the ruling monarch with his subjects. Some disturbances a few years

afterwards were very readily suppressed, as were dilet a more recent, occurring during the government of Vi u Torrington.

E.I.C. Ms. Doc.

CHACHLA.-A town in the native state of that political connection with the presidency of Boular, c. N.W. from Bhooj 31 miles. Lat. 23° 36', long. 69 _6.

It has a geo- bacaar, and of

CHACHOW RA, in Gwalior, or the processions of S d E.I C. Ma. Doc. a town on the rate from Goonah to Mhow, 40 unless 5. ² Garden, Tables of Routes, 180. former, 145 N.E. of latter.

is abundant from wells. In the early part of the prosent tury it was taken by Baptiste, one of I alut has See a generals, and since that time has fallen auto grant () Lat. 24' 1J. Lorg. 77°. CHACIER .- A, town in the native stac of Bahawu >

in political connection with the governme t of Ind. 1 ting S.W. from Bahawulpoor 81 miles. st. 28° 53% 1 70° 31'.

. CILACITYE, in the territory of Rews, or Baghelet village on the direct route from Mursepore to the d a mines of Panra, and 71 miles W. of the former. It markable for a cascade of 202 fect.² formad by the Bd stream which, three of four miles farther d wa. falls int Tons. Elevation above the sea 990 feet 3, Let 47, 1 81º 21'. ---\$

CILACKI, in the British district of Mong wr, presi of Bengal, a town on the route from Morgheer i Randy 52 miles 8. of the former. Lat. 24° 35', long 40 20'. . *

CIALAIN, in the Rajpoot state of Jessulus re, a villa the route from the town of Bikaneer to that of Jessulment The inhabitants are not 62 miles N.E. of the latter. marauders, making frequent forsys to carry off cattle other plunder. It contains 100 houses, supplied with from five wells 180 feet deep. Lat. 27° 13', long 71° 53'

CHAHIR,¹ in Sirhind a village on the route from Ha It is a Loodiana, and 68 miles N. of the former town. in a country slightly undulated in low sandy swells, a some places overspread with jungle, but in general cult The road in this part of the route is good. Distance. from Calcutta 1,044 miles.³ Lat. 30° 2', long. 75° 59'.

² Malcolm, Index to Map of Malwa,

23 B.I.C. Ms. Doc.

B.I C. Ms. Doc.

² As. Res. zviti. 27- Pranklin, os Geol. of Bundelkund. * Id 49.

LLO. Ms. Doc.

Boileau, Tour in Rajwara, 31, 90.

I ET C. Ms. Doc.

* Garden, Tables of Routes, 149, 172, 196.

CHAH-MAH.-A town in the British territory of A

ed by the Naga tribes, distant 90 miles S.E. from	
ng. Lat. 25° 34', long. 93° 52'.	
HIBASSA, in the British district Singhbhoom, presi-	B.I C. Ms. Doc.
of Bengal, a town the seat of the civil establishment,	
obably the only place in the district to which the name	
n can with propriety be applied. There is a jail; and	
s lso is stationed a detachment of the Bamgurh light	
y and some local horse. Distant S. from Hazarıbagh	
lles. Lat 22° 30, long. 85° 45'.	
AIL, in the Braush district of Allahabad, lieutenant-	B.I C. Ms. Doc.
storship of the North-West Provinces, a town 13 miles	
the city of Allababad. It is situate in the pergunnah	
- division of Allah. 1 id, which from it is sometimes called	
Chail. Lat 25° 25', long. 81° 43'.	
AKKIA -wer of the Punjaub, rising in lat. 82º 15',	
76° 5', and falling into the Beas in 'lat. 31° 43', long.	
8'.	
(IAKSOO) in the Rajpoot state of Javagre, a town on	LIC. Ms Doc.
route from Agra to Nueseerabad, 5 W miles S.W., of	² Garden, Tables
ver, 80 E. of latter . It is of considerable size, has a	of Routes, 20.
ar, and supplies and water, are abundant Lat. 26' 36',	
· . 76°.	
HALA, in the British district of Sudiya, in Assam, pre-	E I.C. Ms Doc.
hey of Ber zal, a town four miles from the left bank of the	
i Brahmapootra, 40 miles E. of Sudiya. Lat. 27° 48',	
g. 96° 22′.	
CHALAD 35 20,1 in Bussahir, a torrent of the district of	BI.C. Me. Doc.
onawur. It vises in Chinese Tartary, about 161, 32°, and	
er a north-west course of between twenty and thirty miles.	
Is not the La cariver of Spiti, on the left side, in lat. 32° 2',	
pg. 75' 39', at at elevation? of about 10,600 feet above the	Gerard, Koona-
S. ADDIL INFOM WILLOW BLOWD IF MOULTE CLASSING TO THE	WOLLSA
B	Gerard Tours in
hich is there a rapid, violent mountain-torrent.	Himalaya, 11 174.
CHALAIN MEW, in Burmah, an old town on the route	
rout between Unewn, in Burnish, is Aeng in America	
Lround it are the remains of a loity brick wall at some site	
my rect migh. I his town is said to have been built at an	
1,500 years ago. It was almost destroyed by fire during the	
inst war with the burmese. It contained 10,000 inhabitants.	
x 2 807	

I Lieut. Trant, in Journ. As. Soc Bengal, 1842, p 1138 E I.C. Ms Doc Append. Wilson, Burmese War, p. 3XX.

Vigne, Kashmir, f. 153.

²]. 282.

B.I.C. Ms. Doc.

As Res xviil, 971 — Gerard, Obs on Spiti Valley Trebeck, in Munrer, ii 51 and is the capital of the district of Chalain. The cust, around is fertile, and highly cultivated, chiefly with $r_{\rm R} = 1$, t 20° 34', long. 94° 82'

CHAMBA 1—A town in the southern division of the kind dom of Cashmere, or dominions of Gholab Singh, attake among the southern mountains of the Humalaya, on the mar Ravee, at the foot of a lofty peak covered with snow its situation is very picturesque and beautiful. The member of houses is estimated at 1,000. They and built of word, and ranged about a retrangular open space 500 yar's long and eighty broad. Chilaba is the residence of the rath of the neighbournas country. The population is produce about 5,000. It appears to have decayed since the time of Forster, who calls it Jumbo, and describes it as "z mart of the rath this is the principal place is one of the product and this is the principal place is one of the produce transby the British to Cholat Singh in 1846. Its area is 4,500 square miles. Lat of the town 32° 29', long 78 10'.

CHAMORERIL .- A lake in Ladokh, in the a valual tableland of Rupshu, situate between the valley of the Sully and that of the Indus, called by Trebeck, Tsumauren It is 15,000 feet above the level of the sea, and issurrounded by mountains, which rise in some places 5,000 ton above the surface of the water. The general breadth is show two nules and a half; the length, which is in a direction from neet's to south, is about fifteen nules; the circumference about forty. The water is brackish, of a blue colour, and Trobeck & peer tures it deep. He also states, but apparently rather maily, that it contains no fish. Though far above the limit laid down by theorists for perpetual, congelation in this latitude, it remains unfrozen during the summer months, according to the testimony of Gerard, who explored it in the end of September Though receiving several considerable streams, it has no efficient, the water being carried off by evaporation, a process which is here found in operation more actively than in the most burning tropical regions. Lat. 32° 55', long. 78° 15'.

CHA.

MPAMUTTEE. - A river rising on the southern slope Freat snowy range of the Hundayas, in lat 27° 58', 1º 5', it flows in a cutier y direction for 120 miles i the native tate of Shotan, and twenty-five miles the British district of Goalpara, and falls into the ' pootra ou its north or right bank, in lat. 26° 11', long.

MPANETA in the British d strit of Ajmore, heute- EIC. Ms. Doc. mernorsh : ? . o North-West Provinces, a town on . . . to Kishengurh, 40 miles S of the ite from C. Lat 26, 58'.

AMPANEE "I .- A hill fort of Chizerat, surgiv on an 'BLC Ms. Doc. d rock? of the height. The fultifications "Inclose a ' Hober, Journ, ' about this quarters of a mile in langth and three fur- " framets of in breadth, and within the inclosing are two furts, an Lit Soc of Bomand a lowy The upper a tig minder but stonger, Miles, on the , according is in notions of the watters, impropriate It Chapameer. and a famous Hindgo' temple, deductor to the female ity Kall. The lower fort is also very different of a cess. in all respects a post matural streage, rol contains . > curious Hand to monuments of remo s sut query. There

no other bullings within the fort but a mail gateway. in martments for a commanding officer; so they then tears to be no accommodation for a strong surrate and ren Captam Miles visited the place in 1812, the force holding idid not exter \$ 800 men. At the base of the mountain is a for strage ar town, containing about 2,000 inhabitants; but rerywhere a paid amidst the dense jungle now infested with gers and other wild animals, are the remains of temples, fine ouses, good tasks and mosques. Previously to the invasion if this part of India by the Mussulman-, Champaneer was acld by a Chouhan succession of Rajpoot rajahe, the last of whom, stated⁴ to have 60,000 followers, was, after a blockade * Pensina, iv. 66. of twelve years, obliged to surrender to Mahmood, king of Guzerat, who reigned from 1459 to 1:11.5 This event took + Prinseep, Tables, place in 1484, and from the capture of this fort and that of ". Hist. of Joonagarh, according to popular tradition, Mahmood received Gumant, 312. the surname of Bigarrah; "the number two" in the Guzerat 7 1d. 202.

* Champaner of Tassin ; Champaner of Briggs's Index ; Champanir of 1 Hist of Guzarat. Ah Muhammad.1

809

translated by Bird, 141.

ÇHA.

* Ferishta, ti. 78; and iv. 128 Alı Muhammad Khan, Hist. of Guzarat, translated by Bird, 248. Miles, ut supra, 144, 145.

9 Miles, ut supra, 145. Duff, Hist. of Mahrattas, lii. 245. 1 Treaties with Native Powers, art. vi. 528.

⁹ Garden, Tables of Routes, 244.

E.I.C. Ms. Doc.

1 EI C. Ms. Doc. E.I C. Trigon. Surv. ² McCleiland. Inquiries in m Province of Kemaon, 47. ⁸ Id. 49.

-Traill, Statistical Sketch of Kamaon.

language being called bi, and the name of a fort garrah" kings of Guzerat retained Champaneer until 1534, where Humayon, emperor of Dethi, in person surprised the fort at ascending the precipitous rock by means of great iron spike is driven into its face, and opening the gate, admitted⁸ the man ir Lody of his troops advancing to storm. On the dismer hat berment of the empire of Delhi, in the latter part of taking e hieenth century, it was seized by the Mahrattas, and ult in mately fell into the hands of Mac are. Scindia; but was entry neglected by his successor, Dowlut Rao & ndia, that on in Et detachment under the command of Colone' Woodington **B** was subsequently, with unaccountable facility, restored in 189 # to Dowlut Rao Scilidia, by the treaty of + yee Amenjann in It is also called Pawangarh,* from its expanses the will be in consequence of its elevation. Distant N., 70 Bombay 250 B miles; E. of Mbow, via Dhar, -Bhopawar - & Buroda,2 21d 4 Lat. 22° 30', lois: 73 80'

CHAMPAPORE A town in the Brituh du - t of Bograh, a presidency of Tangri, 16 miles E.W. of Bograh Lut. 24° 43', 1 leog. 89° 9'.

SOMALPAWUR, or KALEE KEMSON, a the British : districts of Kumaon, lientenant-governorship of the North ! T. st Provinces, a town near the south-eastern extremity 1.7 district. Its kite is partly granite, partly meiss rock which latter having become disintegrated in many places, he given way, and caused the destruction of the meater part of the buildings, though it a ruins show them to have been sut stantially built of compact granite. It had been in realist ages the residence of an opulent zemindar, or landed proprieto As. Res avi 149 who succeeded in forming a small state,4 of which it became the capital. One of his successors removed the gover mee to Almora; but as it is the entrepôt of the trade of Tutar by the Pharma ghat, to Belhary, in the district of Bareilly, still has a bazaar The ancient palace of the rajab is now heap of ruins; but the fort, built on granite, partly remain and is the residence of the native collector of the revenue fi the eastern districts of Kumson. Amidst the ruins of the rajah's palace is a fountain, and near to it some temples

· Pawangan, or fort of Pawan.

e on a level area a hundred feet square, hewn in the They are each polygonal, twenty feet in diameter, rock. urmounted by an inched dome, all being constructed of te, with good +1 te and elabor...te workmanship, and are dered to be of very great antiquity, as some apparently I runs in the vicinity are in many places overgrown with " Meclelland, at is of aged oak * There are at present sixty-one houses in "Trail, ut supra, 51. decayed town, and of these forty-six are shops. Though 149. evation above provide considerable, it is surrounded by h higher groud a, a that it has in a valley, which, during rainy season, : . A water tor a considerable time; and to the locality 1- sry unhealthy at that season. On that 7 Dollard, Med. ant, the canton ac at which was formerly at this place has "topog. of Ka abolished, and the troops removed to Lohughat, six miles her north. Instation above the sea 5,467 feet.8 Distance As. Res. mil. "W. from Calcut A, by Lucknow and Pillibut, 858 miles. Lat.

. ' 20', long. 80' b'.

(HAMTANG -A town in the native state of Nepal, E.I.C. Ms. Doc. ant E. from Khatmandoo 100 miles.' Lat. 27° 50'; long ° 53'.

CHANAYAPALI'M, in the Britis district of Nellore, EIC. Ms Does esidency of Madras, a town on the route from Nellore to ingole, 36 miles N. of the former. Lat. 14° 50', long, 80° 6'. · CHANCE ISLAND a-One of the most southern islands of he Mergui Archipelago. , "It has a high peak,' that miny be ' Bomburgh, seen ten or two it i leagues off," and may be considered as one Ducciory, il. 48, of the Alse group. Lat. 9° 24', long vo° 1'.

. CHAN it , "a the British district of Carelly, heutenant- Garden, Tables governorship of the North-West Provinces, a village on the route from Baselly to Petoragarh, and 70 miles N.E. of the former. It is well supplied with water The road in this part of the route is good, the country overing with grassy jungle. Lat. 29°, long. 80° 5'.

· CHANDAIL,' in the territory of the rajuh of Nagpore, a ' B.I C Ms Doc. town on the south-western fronting, towards the territory of Mahrattas, iii, 474. the Nizam, and situated on the left bank of the river Erace, near its junction with the Wurda² It is of considerable "Jenkina Report extent, the walls being six miles round. Their direction is in Magnore, 107, 107 frequently broken, and the are surmounted by a high parapet; of Operations of so that an effectual enfilade is impracticable. They are built of ssz. 321 ,

Topog. of Kales

307.

of Rutes, 87

the British Army,

cut stone, are from fifteen to twenty feet high, and fin with round towers, large enough for the heaviest grand 1 place is advantageously circumstanced with respect to wa being situate between two small streams, the Erace and J putti, which meet at the southern quarter of the town, and the north is a deep and extensive tank, and beyond it a hills commanding the place, at the distance of about 100 ya Between those hills and the fort is a thick wood, rendering access difficult on that side. On there face of the form quarter, and separated from it by the riter Jorpett, is extensive suburb, having many the standard with 1 houses; and opposite the south-east angle, and discut t fr it 750 yards, are other hills Within the place, a ' cq distant from the north and south faces, but a aver the easter than the western wall, is a citatiol; and the rest of the later consists of straggling streets, detached houses, and plant tion Chauda 35-distant from the city of Nagpere, S., 55 mile Hyderabad, N. 18; Madras, N., 480; Bori E, 45 Lat. 19° 57', 1mg. 79° 23'...

E.I.C. Ms. Doc.

1 E.I.C. Ms. Doc.

² Garden, Tables of Routes, 237. CHANDAN, mi the British district of Ehausan of Frederic of Bengal, a town 43 nules S.W. of Elas and the miles S.W. of Elas and the miles S.W. of Elas and the miles S.W. of Hazarenbagh. Lat. 24° 39', long vi 41'.

CHANDAOS,⁴ is the British district of Allygen, outenan governorship of the North-West Provinces, a town the princip place of the pergunnah of the same name. It is not the roud from Muttra to Meerut, and 46 miles² N. of the former. It he a bazaar and a market, and is abundantly supplied with wate The road in this part of the route is good; the country open with a samdy soil, partially cultivated. Lat. 28° 5, long 77° 55 CHANDEORA.—See CHANDSIRA.

I E.I.C. Ms. Doc.

⁹ Jacquemont, Voyages, 1. 176. CHANDERA.—See CHANDSIEL. CHANDERI.—See CHANDSIEL. CHANDERI.—See CHANDSIEL. CHANDERNAGOI: d.1—A French settlement, with small adjoining terratesy, on the right bank of the new Hoogly, and surrounded by the terratory of the british dis trict of Hoogly, presidency of Bengal. It is delightfull situate in the extremity of a recess of a beautiful reach 4 the river, the bank of which on this side is considerably mor elevated² than on that opposite. It has an air of ruined great ness; its fine quay, and well-built streets opening on if

being now overgrown with grass, and nearly devoid of his

the ancient residence of the governor is in ruins, the t chief officer occupying a less assuming residence. ing the French town is the native one; a collection of id humble dwellinge buddled together, among which are Brahmimcal temples, having in front ghats, or flights of giving access, for the purpose, of ritual ablution, to the 1 of this most revered branch of the Ganges.

. Hourly here had formerly sufficient depth of water to the navigation? of ships of the hne." The French esta-, "Thornton, Hist. pent h + couf ster in 1840 of four4 juridical or police in India, 1 221. & chaplain, two military of cers, and Bongal and Agra is, a merical of. s of council of management.

- is petty territory consists of 2,330 acres, and contains 13 for 1841, vol. villages, as well as the town. The authorities at Chanigore are subject to the juried ction of the governor, who es at Pondicherry, and to whom is confided the general rament of the French, possessions in India.5 The total "14 m sepa
- ilation is estimated at 32,670; of whem 218 are Europeans, 435 of mixed descint; the rest if up azed native lineage a consideration of the Wyener derived by the British · ernment from the consumption of salts or Chandernage of Berral Rev. annual payment is made 23 and local French artha t lies; Int * annual paymonth is allow of a real Paris by the British and 14. 1 April, 1840. * 1 under an agreenment? executed in Paris by the British and 14. 1 April, 1840. ench authorities, the limits of this settlement have been at Nov. 1850. fined, whereby soldry a stalles which retarded the cou- " w April 1853. ruction of a portion of the Calcutta Ralway have been 4. moved.

| Chanderre gore appears to have been in the occupation of U french as carly as 1700, the year in which Calcutta first be une British settlement. Two years is er, while the metropolis of British India continued in a state of comparative institut. cance, the French settlement, under the folluence of Dupleix, had attauned a high degree of opulence and splendour, and which it retained until its captures by Clive in 1757. France . Hodges, Travels

- 5 -1 -. "Fow naval engagements," says Sir John Malcolm, spiaking of the 1 Life of Clive, capture of Chandernagore in 1757, "Lave excited more admiration ; and i 192. even at the present day, when the over is so much better known, the success with which the largest vessels of this fleet were navigated to Chandernagere, and laid alongside the batteries of that settlement, is a subject of wonder."

Guide, 1842, vol. n part 11, 10.

437.

in India, 48,

recovered Chandernagore, with the rest of her factories India, under the treaty with England of 1763. It was as be taken by the British in 1793, upon the breaking out of republican war, --- d finally restored to its present possessor the general poses of 1816. Distance from Calcutta, N.1 miles. Lat. 22° 50', long. 88°.23'.

CHANDEBPOOR .- One of the districts in Bei a, or h dominions of the rajah of Nagpore. Its centre is about 20° 10', long. 79° 40'.

E.I C. Ms. Doc.

I E.I.C. Ms. Doc.

As. Res vi 26-Hunter, Narr. of Journ. from Agra to Oujein.

3 Journ As Suc. Beng. 1838, p. 548.

4 Lieffenthaler, Beschreibung von Hindustan, I. 351.

8 Bengal and / wa Guide, 1848 ~ 1 1 part i. 387.

⁶ Proceeds. of Horticult: Soc. Ind. 1849, p. 977. Journ. As Soc. Beng. 1849, pp. 811-816. ⁷ Id. 1842, pp. 1191-1197. Id. 1848, p. 319. 9 Bengal and Agra Guide, ut supra, \$87.

I Mem. of Ameer Khan, 32.

CHANDGURH .- A town in the native state of Gual is or possessions of Scindia's family, distant frish i our Indore miles. Lat. 22° 16', long. 76° 40'.

CHANDHAIREE.1* in the territory of Cartior, or p # sions of Scindia's family, a town in Malwa, m a hilly jungly tract, yet with a considerable quantity of fertile grout It is at present much decover, in consequence of Mahra oppression, the desolations of war, and the de aution of manufactures, undersold by the cheaper fibras of Entai but the extents and number of its ruins, a whiteeta excellence displayed in them, indicate its spleasant and i portance in former ages, when, according to the Ayeen Albe it contained " fourte w thousand stone, houses, tirce hunde and eighty-four mark is, three hundred and sixty paravanser gation by the Mahratten, it had greatly fallen sway,4 and the latter part of the last century retained sourcely any pt sperity but that resulting from its cotton-manufacture. The fubric, called muhmoodic, and highly esteemed by the wealth nut les of India, on sevount of its lightness, plubility, # softwas, owes its permar qualities with to the excellen row materials, imported fror: the banks of the riv Yerbudda, under the denominations of Nurma cottons as Mhalie cotton,7 and partly to the extreme care and labor employed in spinning the thread, the first qualities of what are represented to be so fine as to be nearly invisible; "and is stated⁸ that a skein, placed loosely in a saucer of water might have been drunk unknown to the person swallowing it Such thread being sold for three times its weight in silver,

* Chanderi of Tassin ; Chundery of Briggs's Index ; Chandered 41 Busawun Lal. Ŋ.

314

СПА.

woven from it is ten times dearer than the finest , and is consequently fast becoming displaced from the The fort of Chandhauree consists of a strong by it rt of sandstone, flanked by circular towers, and situate high hill, and was formerly considered unpregnable.¹ I Journ As Soc. of forty years ago it was taken by blockade, by Baptiste, 1 Beng 1888, pp. I Scindia's generals. Among many remains of former siess is a pass, cut through a solid rock 100 feet high; · Is an inscription stating that the lofty gate of Goomtee Keroli, near ', tank, was made in 1301, by order of usuddir, sovered, of Delhi. During the period of the endence of Mal.s, it was a place of great importance; · ts chief, a fourt ory of Mahmood Khilji, the king, having ted, was besieged" by that prince in Chandhairee, which * Perishts, iv. 204. mdered after a siege of eight months. Rana Sanka, the idable Rajpoot wiversary of Baber, had wrested Chand-1 se from Ibrah " the Patan sortreign of Delhi, about the Baber, Mem. ~ 1526, and gave :1 in feudal grant to one of his followers. er, in 1529 covering the place, vowed to wage a holy war inst it; and enter it by escalade, the Rajpoots, after 4 14, 877. "forming their fearful rite of juliar, by the massacre of all " ir women and children, rushed nakou and desperately on the assulmans, until they were slain to a vin. As already menmed, Baptista, Scindia's general, abtui the your 3316, tooks . Further Papers handhairee from the Boondela chief wht Abat time held it concerning Gwalith the surv undir 2, fat itory, it, he fer Dishraita Sway, Parliament, April, 1844, p. 86, ecame a haunt of freelk sters, very troublesome to the neighouring tracts under British rule cr prejection; and on the conclusion of the treaty of 1844, it was, among other lands, assigned⁶ for the maintynance of the increased Gwa for contin- * Treaties with gent, comman led by British officers.' Distant S. of Cwalnu See fort 105 miles, S. of Agra 170, S. of Delhi 280y S.W. of Further Papers, Calpee 140. Lat. 24° 41', long 78° 12'.

CHANDIAH -A town in the native state of Rewah, or B.I C. MS. Doc. province of Baghelcund, distant S.W. from Rewah 72 miles. Lat. 23° 39', long. 80° 47'.

CHANDINA KOLLI, in the Damaun division of the R.I.C. Ms. Doc. Punjab, a town situated on the right bank of the river Indus, 32 miles S. of the town of Dera Ismael Khan. Lat. 31° 20'. long. 70° 49'.

376.

Lt supra, 94.

CHA.

CHANDIPOOR,¹ in the district of Aldemau, territor

Oude, a fort situate on the right bank of the river that

40 miles² S.E. T Faizabad, 115 E. of Lucknow. Lat 25

I E.I.C. Ms. Doc.

² Butter, Topog. of Oudh, 120.

¹ Burnes, Bokh. ili. 270. Correspondence on Sinde, 488. long. 82° 45'. CHANDKOH,¹ in Sinde, a district stretching rives right bank of the Indus, between at. 26° 40'-27° 20,1 long. 67° 25'-68°. It is intersected by the Naria, t' e g western offset of the Indus, and several other watercourses is level, and extensively flooded during the season of u dation. From the latter circumstance, and the nature of soil (a rich mud deposited by the river), it has a fertiscarcely anywhere exceeded. Under the Talpoor dynasty belonged to the Hyderabad ameers, and yielded a considers proportion of their relevance. It is called Chandbach from be principally held by the Belooche tribe of that name. Potting who montions it under the natures of Chandooke estimates revenue derived from it by the ameers at 100,000'. per anni

but there can be little doubt that this is an exaggration

CHANDKOWTA, in the British district of Sholpor, presidency of Bombay, a town 52 miles 8. of holapor, miles 8. of Beejapour. Lat 10° 56' long. 76° 11'. CHANDNA.-- 1 77' 6 fu the Palpoot state of Joudpa

82 miles S. V. from In spore, and 80 miles N E from Dee

CHANINUG is in the British district of Morudab

heutenant-govenneishin of the North-West Provinces, s vills on the route from the town of, Moradabad to Moerus, and miles W. of the former. The road in this part of the route indufferent; the country flat, open, and particly cultural

Lat. 25° 11', long, 72',47,

² Belooch. \$57.

E I C. Ms. Doc.

E I.C. Ms. Doc.

Garden, Tables of Routes, 236.

B.I C. Ms. Dur

Lat 28° 52', long. 78° 27'. CHANDODE, in Guzerat, a town situate on the rig bank of the river Nerbudda. Though inconsiderable in 138 it possesses comparative importance, from the panenty of tow in the wild part of the country in which it is situated. Di tance from, Baroda, S.E., 30 miles. Lat. 21° 58', lon 73° 30'.

¹ B.I.C. Ms. Doe. ⁸ Garden, Tables of Routes, 243.

CHANDORE,¹* in the British district of Ahmednuggu presidency of Bombay, a town on the route from Mhow to the local capital, 215 miles ² S.W. of the former, 148 N E. of the

^{*} Chandaur of Tassin.

CHA.

it is a flourishing place, and contains a population of Holkar holds the patelship of the town, and 000 the family appear to have formerly resided here, in a ent building called the Rung Muhall, erected by the centre of the town." The fort is situate on a Bombay Educaaccessible summit of one of the hills of the Chandore tion Report, 1845, and commanding an important ghat or passage on the + Duff, Hist. of om Candeish to Bombay. Its natural strength is thus Mabrattas, i. 9. Transacts. of Geol. i d by the British commander Wallace, to whom it sur- Soc. 2nd series, d by all prints in commander wander, to whole it black in 1804 :-- " The hill on which it stands, or rather Journ, from Delhi forms the fort is naturally the strongest I ever saw, to Bombay. nite inaccessible everywhere but at 'be gateway, where East-India Affairs, is fortified by art, and "where it is by no means weak. D santed to is but one entrance of any kind." Restored by the mone, printed uent capitulations with Holkar, it was, in 1818, sur-'ed' to a detachment sont against it by Sir Thomas & Prinsep, Trans. (), in pursuance of its cession by Holkar, under the sixth in India, il. 215. of the treaty of Mundisors 6 Distance from Hyderabad, "Treatice with 1, 350 miles; from Nagpore, W., 330, Lat. 20° 20', long. p. ixxvi. 4'. . IANDPOOR, in the British district of Bijnour, lieute- 'BIC. Ms Doc.

-governorship of the North-West Provides, a town on Bir. oute from Mcradabad to Mozufferung ,ur, and 42 miles Garden, Tables 7 of the former place. It is of confinerable size, having a ulation² of 11,491 persons, and situate m an open and statistics of , tial'y-cultivated country; and my plies and water are proble. The road in this part of the route is sandy and lavy for v'soled carriages. Distant NW. from Calcutta 'O mile's. Laf 29° 8', long, 78° 20'.

CHANDPOUR, in Malwa, a town in the native state of EIQ. Ms. Doc. hopal, distant E. from Bhopal 43 miles Lat. 23° 24', long. 8° 4'.

CHANDPOOR .- A town in the native state of Berar, E.I.C. Ms. Doc. or territory of Nagpore, distant N.E. from Nagpore 51 miles. Lat. 21° 31, long 79° 50'.

'CHANDPOOR,' in the British tenn, ory of Saugor and 'E.I.C. Ms. Doc. Nerbudda, heutenant-governorship of the North-West Provinces, a town on the route from Saugor to Jubulpoor, 20 miles S.E. of former, 65 N.W. of latter Elevation above the 43-Franklin, sea 1,575 2 feet. Lat. 23° 36', long 79° 3'.

1806 p. 251.

Native Princes,

of Routes, 264.

N.W. Prov 69.

Geol. of Bundelkhand.

¹ E.I.C. Ms. Doc.

² As. Res. xiv. 322—Hodgson and Herbert, Trigon. Surv. of Himalaya.

B.I.C. Ms. Doc.

⁹ Garden, Tables of Routes, 25. Further Papers respecting Gwallor, presented to Parhament, April, 1844, p. 138.

Garden, Tables of Routes, 64.

EIC Ms. Doc.

Boileau, Rajwara, 111, 217.

R I.C. Ms. Doe.

Boileau, Tour m Rajwara, 38, 197. Lat. 23° 37', long. 72° 4'. CHANDUN, in the Rajpoot state of Jessulmere, a ' * Moon-town; from Chand, "moon," and Pur "town."

CHANDSUMA .-- A town in the province of Guren

territories of the Guicowar, distant S. from Deesa 45 1

CHANDPOOR,¹ in Sirmoor, a peak in the γ between the Giree and Tons rivers, and about four γ the right bank of the latter. It is surmounted by Hindoo temple, which was a station of the largetriangles in the trigonometrical survey of the H Elevation above the sea 8,561² feet. Lat. 36 4 77° 43'.

CHANDPOOR,¹* in the territory of Gwr. or, : nions of Scindia, a small town or village on the : Gwalior fort to Saugor, 38 miles² S.E. of former, 16. a latter. It is situate on the left bank of the river Superhas here a channel "about 200 yards wide, and sharty ar of stream in dry season forty yards, and from one id it to two feet deep; banks steep and cut into deep mu Lat. 25° 51′, long. 78°:27′.

CHANDPOOR, or CHUNDUNPOOR, as the Buts trict of Furruckabad, lieutenant-governors! If the N West Provinces, a village on the route from R. all) coment to that of Futtehgurh, and six miles N.E of the The road in this part of Gas route is good; the country's fertile, and well cultivated. Lat. 27° 27', long. 79' 42'

CHANDPORE, A town in the British dist t of B.4 presidency of Bengal, 32 miles N.W. of Bullon: Lat 2 long. 90° 39'.

CHANDRA RIVER .- 960, CHENAUB.

CHANDRAGIRI .--- See Chundergebery.

CHA.

the town of Bikaneer to that of Jessulmeer, f of the latter. It contains sixty bouses, six : The road in this part of the route is rather grassy uncultivated constry. Let. 26° 59', , in Malwa, a town in the native state of E.I.C. Ms. Doc. N.W from Bhopal 26 nules. Lat. 23° 32', OPE,1 in the British district of Kumson, lieu- 1 EIC. Ms. Doc. up of the North-West Provinces, a vilage a the route from Almora to Petoragarh, eight he former. Supplies may by procured from . Garden, Tables g country. There is encampi, g-ground near " Houles, 54. he left bank of the small river dawnl, fordable Lat. 29° 89', long. 79° 48'. -A town in the native scate of Cashmere, or EIC. M. Doe. 4 domisions, 75 miles \$. from Screensgun and rom J 1100. Lat. 33° 1', 1 wig. 75° 18'. "AH, in the British district of South Arcot, BIC. M. Doc. ladras, a town 53 m. las S.W. of Arcot. 61 miles . Lat 12º 19', long. 78º 31'. * in Bussaluk a collection of four hamlets in 1 the left bank of the Lee, or rever of Spiti. It n diaval plain, or rather on the level bottom of a which & stream ! with its course and falls into ac culti able ground, which Jacquemont' states to ' voyage, iv. ssr. ensive than almost any other seen by him in the egions, is partitioned into a number of small fields of commented stone. This cultivated level is s e.e.y side by arid mountains, on which no living In some part it is edged by cliffs of such , Ut supre, ii 173. seen. it, according to the strong language of Gerard, " Gerard, Koona-"s guildy at the sight." "I'l ; crops are wheat, barley, No. 106. t, turnips, pulse, which attain maturity; as, notwith- + As Res. xv 389 the elevation of 10,076 fee!s + above the sea, the Seniel. ² Lioyd and art makes a most unaccountable statement respecting the dis. Gerard, Tours in Himalays, il 171ween this place and Nako :- "From Nako to Chang was a Koonswur Map. of 105 miles." Gerard' states the distance to be nine miles, and I Journ. As. Soc. id down in his map. Beng 1839, p 942 to down in an angle of the set of

ţ

14

o

weather in summer is sultry, the thermometer then reaching 80°: The population is Tartarian, professing Lamais - Lat. 81° 58', long. 78° 88'.

CHANGREZHING, in Bussahir, a hamlet of Konstaur, near the north-eastern frontier, dividing that district from Chinese Tartary, is situate three miles east of the left bank of the Lee, or river of Spiti. It forms the remotest l not to be attempts of Europeans to penetrate into Chin > Taraig at s this direction, as the Chinese repulation of the law. country to the gestward vigilantly and effectually intervel if prevent their progress. Close to this place Henri's wa stopped by these people, who, however, showed a mild and hospitable dig seition, insisting on his receiving some grut and a fat shell, as makes of their good-will, and would recover no money in return. This hamlet is inhabited in summer only by some peasants' from the new boaring ulage of Change The climate⁸ is very variable, as Hacton, in the models of June, found the thermometer as lov as 35° at daybrest Elevation above the sea 12,500 feet * Lat. S?" 3', log is W.

CHANGSHEEL, or CHASHIL, in Busshir a lof y ndge of mountains, proceeding in a wouth-westerly we can from the Himalayan range, forming the southern boundary of Koonawur. Its creat forms the dividing hm: between the waters of the Pabur to the west and those of the Rupin to the east. It stretches about twenty miles, between Lit. 80° 50'-31° 20', long. 77° 55'-78° 12', and is traversed by numerous passes, having elevations of between 13,000 and 14:000 fee above the sea.

CHANIRGHUR, If in the arministy of Oude, a small tow on the route from Alla, ball to Lucknow, 24 miles² N.W. the former, 104 S.E. of for latter. It has a bazar, is we provided with water, and supplies may be had in abundance a due notice to the Oude authorities. The road is rather goo

report of the climate, as he found the thermometer at 35° at sunrise on the 12th of June. At the time of his visit in 1838, the soil had become wort out by a succession of crops without manue; and failure of produce, and depopulation, had been the consequence.

n. As. Soc. 1889, p. 945 * According to Gerard ; Hutton' states it at 12,040.

+ Zedkpur of the surveyor-general's map.

¹ Jacquemont, Voyage, iv 340.⁴ ² Lloyd and Gerard, Tours in Himalaya, ii 178.

³ Journ. As. Soc. Beng, 1889, p. 945 —Journ of a Trip through Kanawur.

E.I.C. Trigon. . Surs. Lloyd and Gerard, Tours in Himalaya, 1. 2205 il. 18.

1 E.I.C. Ms. Doc.

^{\$} Garden, Tables of Routes, 37,

¹ Ut supra, i. 175.

⁹ Journ. As. Soc. Beng. 1839, p. 945 —Journ of a Trip through Kunawur.

1	
Lucknow, or to the north-west; very bad towards	
ad, or to the south-east. Lat. 25° 40', long. 81° 35'.	
NMUHUN.—See CHOMOOA.	
NPOORA town in the native state of Nepal,	E.I.C. Ms. Doc
S from Khatmandoo 109 miles. I. 1 26° 52', long.	۲
b How Russmandoo 100 miles. 1	
100P.)OR, in the British district of Budaon, heutenant-	Garden, Tables
orship of the North-West Provinces, willige on the	of Routes, 47.
from Allygurh to Moradabad, and 87 miles N. of the	
. It is situate near the left bank of the Ganges, in a	
vel country, partial'y cultiveted. The oad in this part	
) route is bad Lat. 25' 30', long 78° 2.	
AORAS, ¹ in British Gurhwal, a villars on a feeder of	EIO. Trigon.
ons, and distrant about six miles from the right tonk of	Surv.
iver. It was a secondary station in the great trigono-	² As Res xiv.
cal survey of the Himalaya. Elevation above the sea	834*-Hodgson and Herbert,
feet * Lat. 8 2, loug 1 1'.	Trigon Survey
LAPADONE A river of Tt basserim, rising in lat 13° 45',	of Himalays.
95° 10', and forming generally in a south-westerly direc-	
for forty miles, talls into the Bay of Bengal in lat. 15° 33',	•
. 79° 49′.	
HAPANER, in the Britich Gentery of Saugor and Ner-	E.I.C Ms. Doc.
da, a town in the right bank of the river Nerthdia, 30	
es S.W. of Hochungabad. Lat. 22° 33', long. 77° 20'.	
JHAPEIRA A town in the active siste of Rajzurh,	R.I.C. Ma. Doc.
tant N W. from Nursinguil 44 miles. Lat. 23° 58', long	
2 29'.	
CHAPORA, in the T read of Cos, a town	-
1 the seacoast, 12 miles " 1 of 't as Lat. 15° 36', long.	-
8° 49'.	
CHAPRA.—See CHRISKOT.	
CHARAMAEE, in Bussahir, # lake near the summit of the	
Burenda Pass, in lat. 31° 23', long. 78° 11', and at an elevation	¹ Gerard, Koona-
of 13,539 feet. ¹ It gives rise to the river Pabur, whose stream	wur, Table lii. No 54, at the end
"immediately" precipitates itself over 'a ledge of rock in a	of vol.
curve of a bundred feet, and is instantly buried in the snows	² Lloyd and Gerard, Tours in
pilod along its rugged course for a mile, when it reappears,	Himaleya, i. 250.
gliding in crystalline brightness under arching vaults of snow.	Journ Roy. As. Soc. i 347
shame in a young or nidre is a magning had a	Colebrooke, Re-
Above the lake, upon a ridge, is a massive bed of snow, at least	marks on the . River Setlej,
, 321	- -

e,

CHA.

eighty feet in thickness, which topples over, and will erectain fall into it."

CHARCHUT.-See CHARSHUT.

E.I.C. Ms. Doc.

CHARCOI LEE.—A town in the British de treet Backergunje, presidency of Bengal, 23 miles SW Backergunje Lat. 22° 28', long. 90°.

CHAREE.—A town in the native state of Bhotar, do the N.E. from Darjoeling 78 miles. Lat. 27° 39', long. 80 20 CHARGAON, in the British territory of Saugor and budda, lieutenant-governorship of the North-West Foods a town 80 miles S.W. of Jubbulpore, 76 miles E of Heshull abad. Lat. 22° 40', long. 78° 56'.

CHARRATTA, in the Punjab, a small town in the Derg r about 12 miles W. of the Indus, and mys miles W. of DJ Ghazee Khan. It hes in a low country intersected by caula fi the Indus, and has two wells the support of a dir when of t sources fail. Population abov 1,000. Lat 35 3 long 70° 4 5 CHARSHUT .-- A small district of Jarceguh Rapports, in \$ 4 north-western part of the province of Guzerst. It hes tween lat. 23° 45' and 24°, and long. 71°, 20' and 71° 25', and 4 bounded on the north by Soorgaum, on the ensite Baubier, 4 4 the south by Warye, and sa the west by the heas It is about twelve miles long and ten broad. The country is put and open a the soil sandy and saine, producing but poor crops, and the of the common grains The Palee road passs through aduring the months of Nove district. The cold **T** > In April, May, 4 ber, December, January - 27 ruary. June, the heat is excessed or the result in July, August, September are general, ry lip .

Charshut pays a spire in the mail to Radbunpore. T population amounts to about 2,600. It depends for protect on the British government. Its connection with that gover ment commenced on the expulsion of the numerous hordes plunderers from Guzerst in 1819; and subsequently, u 18, an agreement was signed between the parties. The policy a gerved towards Charshut is that of non-interference with internal affairs, the protecting government exercising cont over the external relations only of the protected territor. The district is divided among four chiefs.

¹ Lloyd and Gerard, Tours in Himalays, il, 71.

CHARUNG PASS,1 in Bussahir, traverses a mountain .

E L.C. Ms. Doc.

B I.C. Ms. Doc.

R.I.C. Ms. Doc.

E.I C Ms. Doc.

rict of Koonawur. The ridge is a prolongation of the immit of Ruldung, and rises between the valley of the Its passage, by Gerard, aver and that of the Tidung. eginning of July, appears to have been one of the most rous, perilous; and arduous exploits anywhere recorded. · departed from Shulpees, in the valley of the Busps, the highest limit of vegetation, and the levation of feet, he held his way sometimes amidst fragments, · and precipices of gneiss, sometimes through 1 < 40 or It, d snow, in which the lower limbs sank to the thighs. ched to where, "about 2 the height of 16,300 feet, there " Lloyd and aced the perps tual snow in continuous be 's; the next "rs." le was also on a gentle acclivity over the snow, which ay to the depth of two feet; and lastly we ascended the It was scarcely half a mile, but it alope to the para when the set of a set stered. The angle was 37 P, of loost stones, gravel, and which the rain had soaked and mixel together, so as to ' moving laborrous and miserable; and it was so nearly · cticalle, that although I spread myself on all fours, ting my Lands into the snow to hold by it, I only suched rest by noc-and then under great exhaustion." The er and horror of the scene were heightened by the inant fall of great massing rock. one of which, of immense , bounded down the steep att w stew for the travellers. he crest of the pass the short of the barometer gave . and fingers, as if amaigs'n, F. snowed heavily all the -y, and the traveller describes his gay rings as dreadful. "1 mally' thought at every siep I w wid leave a fost in the "Genered, at suppra, ow; my hands had passed through the stages of torpu and sezing several times, and that feaction of returning warmth hich you know is worse than the contact of solid ice." On the inth-west side of the pass the rock wis granite or gneiss, but arther on resembled blue limestone, with white veins ; but it hid not effervesce in muriatio acid 4 The snow on the side of 4 Lloyd and the pass was in banks of enormous thickness, and of a red- it 74. dish colour, and in some places contained deep-blue lakes, with banks of solid snow, and, in all probability, their bottoms crusted with perpetual ice. The crest of the pass has an

⁵ Lloyd and Gerard, Tours in Himalaya, ii. 74. Id. ii. 174. elevation of 17,348 feet⁵ above the sea. Lat. 31° :::, 78° 35'.

CHARUNG LAMA, m. Bussahir, a pass on the eastern boundary of Koonawur, and on the route ther C to Changrezhing, being about six miles from each. The formations in the vicinity are limestone and clay-slate, bu crest of the pass itself consists of pebbles, imbedded in and bearing marks of the action of water, though V. b the Solid or Leegthe marest-river, is 3,000 feet below it. pass is at the elevation of .12.600 next* above the sea. . 32° 1', long. 75° 55'.

R.I.C. Ms. Doc.

¹ Getard, Koonawur Map. Lloyd and Gerard, Tours in Himalaya, ii. 18. ³ E I C Trig Surv. ¹ E.J.C. Ms. Doc.

* Garden, Tables of Routes, 166.

1 E.I.C. Ms. Doc.

⁹ Garden, Tables of Routes, 47.

R.I.C. Ms. Doc.

¹ E I C. Ms. Doc, E.I.C. Ms. Doc, CHARWAH.-A town in the native state of Gualia possessions . Scindia, Listant S.E. from Indue 80 1 Lat. 22° 2', long. 76° 56'.

CHASHIL PASS,³ in Bussahir, duer the Changshil Change, has an elevation of 12,870 feet.³ Lat. 31° 13', 78° 3'.

CHASS,¹ in the British district of Pachete, president Benga^{*}, 1 small town or village on the route from Bankoo Hitza (Fagh, 71 miles^{*} N.W. of former, 67⁻⁴ L of latter has a -bazear, and water and supplied are abundant. 23° 34', long. 86° 12'.

CHATARI,¹ in the British district of Anyguin, heuted governorship of the North-West Provinces, a small town the route frence the cantonment of Allygurh to that of Mo bad, and 12 miles² N.E. if the former. It is supplied water from wells; has a bazaar, and is surrounded by a wall and ditch. The road in this part of the route is good country open, with a clayer, soil, partially cutinated 28° 6', long. 53' 13'.

CHATMAY.---A village situate on the sencest of Arr About two miles from the shore are the small islands (North Round Island and Rocky Island, three miles di from each other.¹ Lat. 18° 50′, long. 94° 10′.

CHATNA.-A town in the native state of Nepal, di N.E. from Khatmandoo 30 miles. 1 Lat. 27° 58', long. 85°

* According to Gerard's map of Koonawur, however, 13,007 fee

TNA .- A town in the British district of Pachete, pres B.I.C. Me. Doc. of Bengal, eight miles NW. of Bancoora. Lat. long. 87°. TOOR, in the British district of Tinnev Hy, presidency ELC No. Doc. ras, a town on the route from Tinnevery to Madura, vs N. of the former. Lat. 9° 21', long. 77 .TRO .-- A town in the native state of Cashmere, or ELC Ms. Doc. ins of Gholab Singh, 89 miles W. from Sirmagur, and is N E. from flawul Find. Lat. 34°, long. 73° 30' ATTUR, in the British district of Fingurh. pres.dency BI.C. Ms. Doc. igal, a town on the right bank of the Lis moodal river, les S.E. of Ramgurh, Lat. 23° 39', long. 15° 36'. ATTWYE, o' CH. TWA,' " in the British district of 'EIC. Me. Doc. ar, presidency of L'airas, a town on af, aland or strip d extending for twenty-seven miles, uk. ay from south-15 north-west, between lat. 10° 9'-10° 32', long. 76° 6'-" 7", with a breadth varying from two to four miles ! It is - ghout a level plain, and likely to become a tract of great ity, owing to the construction of main ordered to be vn across the stream in the vicinity of the town, with the , of collising a supply of water for the purposet of irriga-.; 2 they w. t. bordering on the water, and liable to be * Madras Rev. Disp. 15 Dec. flowed by it, being cultivated for rise, the other parts for 1852 manut-trees. Wrested from the Portuguese by the Dutch. tras in 1776 taken⁴ from the latter by Hyder Ah, and ceded * Wilks, Historithe British, under the paonica. 1on 6, 1792, by the on Tippoo in 33, : Itan. Distance from Cochin. 1 . W., 41 mil-1- Calicut, S.E. '1; Madras, S.W., 340. Lat. 16, 32', long. 75 6' CHATCH in the British district of Mutara, lieutenant. 1 BIC. Ma. Doc. overnorship of the Natura V est Provinces, a small town on the oute from the contonment of Muttra to Delhi, and 21 miles? " Garden, Tables V.W. of the former. Harbies a large fortress," of fine exterior Jacquemon, ill. appearance, but in the interior exhibiting nothing, but decay, 484.

There is a bazaar in the town, and water is abundant. The road in this part of the route is rather good. Lat. 27° 43', • long. 77° 34'. × 2 CHAUNDOO, in the Reechna Docab division of the Puny BLO. Ms. Doc.

jab, a town aituated on the left bank of the river Chenaub, 50

* Chetuwayu of Tassan ; Chitwa and Shetuwai of Buchanan,

825

1 Buchanap, Narrat of Journ. from Madras, through Mysore, Canara, and Maiabar, il. 303.

CHA-CHE.

miles S.W. of the town of Ramnegurh. Lat. 31° 55', 1977 72° 59'.

CHAUNG LAMA .--- Soo Chougea Pass.

¹ E I.C. Ma. Doc. Fitzer, Ence, Narriere, 92. ² Garden, Tables of Routes, 211. CHAWPARRAH,¹ in the British district of Sale and Nerbudda, a town on the route from Jubulpoor to Mappio 67 miles² S. of former, 89 N. of latter. It is situate on the north or left bank of the Wyne-Ganga, here passed by ford Supplies are abundant, though the surrounding country is not and rugged. Lat. 22° 24', long. 79° 40'.

CHAWU PATA, in the British territory of Sauger and Nerbudda, heutenant-governorship of the North-West key vinces, a to an on the right bank of the Nerbudda rue.

E I.C. Ms. Doc.

B.I.C. Ms. Doc.

miles S.W. of Dumoh. Lat. 23° 3', long. 79° 1' CHAYANAPOOR.—A town in the native state of New distant S.E. from Khatmandoo 50 miles. Lat. 27° 24, lon 85° 59'.

CHAYANPOOR.--A town the chief place of a detrict d the same name; the native state of Nepaul. distant E from Khatmandoo 115 protes. Lat. 27° 20', long. 87° 3'.

CHEAMA.—A village situate on the were bask of the Tavey river. Several pagodas are strewed a data its neighbourhood's one in particular, called Nak'hauter data line demands stention. It is considered the neatest in Tavoy, and is situate on a high eminence, which commands a fine view of the town and surrows ling country: 132 steps head to its summit. At the entry we are two monstrous hors, ¹ eighteen feet high, constructed of modul. The betel-vine is cultivated here to some ement.

CHEBOO, in the British district of Bandah, a town 56t miles E of the town of Bandah, 48 W. of Allah has Lat' 25° 18', long 81° 11'.

CHEDING, CHADON, or SADING.—A village standing on a headland on the seacoast of Mergui, in lat. 11° 23', long 98° 45'. It has only been established of late years, and owce its origin to Convinsioner Millingy, who induced a Mulay chief with his followers to settle here, for the purpose of populating and cultivating the country. It contained in 1837 fifty houses and 200 inhabitants.¹ The country in its vicinity was much overgrown with jungle and wood, and required much clearance before it would be available for agricultural purpose. It

¹ Captain Low, Journ. Roy. As. Soc. v. 151.

E.I.C. Ms. Doc.

¹ Lloyd, in Journ. As. Soc. Beng. 1886, p. 1081.

par the village.

DOO.-A statim on the top of the Youmadoung ins, on the road from Ramree to Burmah by the Talak tant N E. from Aeng 50 miles. Lat. 20° 30', long.

1 DUBA.-Au island situate to the west of the coast of - 1, and south-vest of the island of Ramree. It was y called Lnum. When the Burmers took the province - can, its name, from what reason does not appear, was to Mekawuddee, and it is now known b . that at the this article . Cheduba constitutes part of the district Bengal Public ree, and is supordinate to the jurisdiction of its func- 1842. • s ~ 1t hes between lat. 18° 40'-18° 56', long 93° 81' O'. It is about twenty miles from north to south, and · en from east to west, and contains an area of shout uare miles Its shape is pentangular. The cast is uch broken by sumerous rocks and roofs, rendering it nsafe for the navigation of large " The physical · of the interior is irregular, consisting of hill and dale, s ' some parts this meedingly picturesque. In the northern I of the iskuid in hills rise to a height varying is a fifty () feet, and are covered for the most part with jungle, it the south shey reach a greater cievation ; and the loftiest er is 1,400 fect

lere are few villages in the interiand sing mostly situate · the shore. a · roumstance no doubt arising from the tworeason of . being there cooler, and wind quently more sibrious, and viso from affording by reportunity for " curing fish, -on important article of find among the mhacants. The climate of Cheduba is considered more avourable I in that of Arracan; being an island, it has the advantage of e cool sea-bree.es and it is, moreover, generally free from e mists which prevail on the continent. The eastern quarter i the island is the least healthy, being less exposed to the sea, nd the air being in some new mre contaminated by that from . he mainland. The general character of its soil² is rich and ³ Journ. As. Soc. productive. It consists of a clay, mixed more or less with Beng. 1841, p. 353 vegetable mould: in some parts of the island a fine sand is Pemberton, Reintermixed with it, but the base is always clay. Rice, stobacco, pert on Fastern Frontier, 04. 327

Disp 30 Nov. Journ As. Soc. Beng. 1841, p. 350

CHEDUBA.

4 Journ, As. Soc. ut supra, 353.

⁵ Journ. As. Soc. Beng. 1841, p. \$56.

6 Id. 433, et seq.

7 Report of Committee on Coal and Minerals, 42,

•

⁹ Journ. As. Soc. ut supra, 369.

9 Id. 869.

cotton, sugar-cane, pepper, hemp, and indigo, are among the productions of the island; but the first-mentioned is the part produce, being of excellent quality, and grown as well u valleys as in the fertile plains, which ext.ad round the hills within a short distance of the beach.4 It is trodden much buffaloes, and the husking is performed by a wooden mil, pa in motion by two men, which it is said will clean about the maunds? in a day. Hemp and indigo are cultivated 'at more limited extent, as is also tobacco, which, however, a excellent quality.4 The geology is said to afford some cur, instances for study. There are many appearances of tokai action having taken place, and about a century ago there will a severe earthquake. For a short time it was very violent, b expended its fury more on the sea than on kild. America occurrence tracts of land are stated to have ris a fion the st and to have enlarged the limits of the island Along the coast are situate pur From earthy cones, from whose samme are emitted my faut g sf. The mineral productions of the t sist in small quantities. Specimens of island are various copper, iron, and in more have been found; but the principal mineral production as petroleum." The mode of collecting it us remarkande. The spot where it is known so exist being fired upon, a space of abor "twenty yards square u dug to a depth of two feet, while becomes filled with with short time the surface of the pool is covered with oil of greenish colour, which is skimmed off with bank is and put into pots. In the dry season the water disappears, and the opportunity is then taken of turning up the soil, which by this means yields a increased quantity of the name. The of possesses a strong, pungert smell, and is a useful ingr dient m the composition of paint, as it possesses the property of pre-Trees serving timber from insects, especially the white ant do not abound : those which exist are limited for the most part One to the hill tracts, where they attain considerable size. species, called the woodoil-tree, is highly prized, not so much for its timber as for its oil, which is procured by an incision in the body of the tree. . It is used for burning, and also for making a varnish, which is of excellent quality. The gambogtree exists in the island, but the valuable property of its gum

*** The weight of the mannd is about 80 lbs.

CHE.

appear to be known to the natives, who take no o collect it.1 There is considerable variety in the 'Journ As. Soc. 8, and the products are generally fine. The plantain,² Beng. 1841, p. 864. lango, lime, and orange are among them. The trade, (1 is imagined, is not extensive, the only articles exported đ and rice. The amount of the latter is pretty conà , and many vessels from the western shores of Bengal, idoway, Ramree, and even Bassem, return laden with ... do of merchandise. The extent of the population of e d has not been ascertained, but it probably amounts 9,000.3 The inhabitants are of the Mugh pensuusion. * Journ. As Soc. ut supra, 351. 3 quist and "peaceably inclined, simple, cheerful, conand possess many good traits of character. Their , and habits so closely resemble their continental neigh-'nat it will be needless again to notice them. An € ., will be found under the article "Arracan." Its history , comprised under that of Amacan . will that province it o the possession of the Burne.o u the latter part of 't century, and with it, in 1824,4 wis relieved from Bur- 4 Wilson, Buroppressors, by its occupation by the English. mene War. 'EEAPUT, in Sinde, a small town between Hyderabad Correspondence " hyerpoor, and 50 miles S. of the latter place. It is taut as forming, with the configuous town of Dingee, a anding post in the communication of Khyerpoor and . im-libur with the part of the desert adjoining this last Cheenput . in lat. 26° 55', long. 68° 20'. . 4 ٠. HEEARAH .--- A town in the British History of Midna- B.I C. Ms. Dec. :, presidency of Beigal 21 miles S.W. of Midiaspore. 1 22° 15', long. 87° 6'. 44 MEE' HAWUTNEE, in the Bares Docab division of the B.I.C. Ms Doc. I njab, a town situated on the left bank of the Ravee river. " miles N.E. of the town of Mooltan. Lat. 30° 30' long 18 39'. CHEEHUN, in the British district of Tannah, presidency ...I.C. No. Doc. Bombay, a town on the seacoast, 63 miles N. of Bombay, nt. 19° 53', long. 72° 43'. CHEEKLEE, in the British district of Surat, presidency of B.I.C. Ms Doc. Bombay; a town 34 miles S.E. from Surst; 120 miles N. of Bombay. Lat. 20° 42', long. 73° 6'. 2.11 CHEELA, in the Bajpoot state of Joudpore, a village on of Routes, Sol.

on Sinde. 498.

•	the route from Jessulmore, via Nagor, to Nusseerstad me
	184 miles N.W. of the latter. It is supplied with good wate
	from three wells, 300 feet deep. The surrounding wert t
	open and barren. The road to the eastward is in so
	hard and stony; to the westward it is very sandy. Lat
	long. 72° 35'.
E.I C. Ms. Doc.	CHEEMPA.—A town in the native state of Bhotun, deim
E-1 C. Ms. Doos	N.B. from Darjeeling 80 miles. Lat 27° 36', long 89° 26.
E.I.C. Ms. Doc.	CHEEMULGA, in the British district of Sholapor,
	-sidency of Bombay, a town on the left bank of the Ka
~	river, 30 miles & of Beejapoor. Lat. 16 ⁴ 22', long 75' 64
E.I.C. Ms Doc.	CHEERAEEDOONGORREE, in the British territor,
	Saugor and Nerbudda, lieutenant-governorship of the North
	West Provinces, a town 58 miles S.E. of Jubbulpore, 58 mil
	N.E. of Seudy, Lat. 22° 25' long 80° 28'
E.I.C. Ms. Doc.	CHEERAK ten is in the native state of Cutch, pros
	dency of Bombing ar and N. W. from Bhon 27 miles. La
	23° 30', long 4. 25'
E.I.C. Ms Dot	CIEER' PORE A A Serie the native state of Cut
	presidency of Echbay, dista M' I. from Bhooi 58 miles. La
	23° 25′, long. 70° 36′.
E.I.C. Ms. Doc.	CILEERUNG A town in the nati se state of Blotan, due
	tant E. from Darjeeling 100 miles. Lat. 26° 57, long 89 5
E.I.C. Ms. Doc.	CHEETAPOORA fown in the native state of Unde
	miles N. from Lucknow, and 69 miles E. from Fet ysurh La
	27° 35′, long. 80° 45′.
E.I.C. Ms. Doc.	CH SI UT, in the peninsula of Kattywar, Trovince
4	Guzent town situate on the Tobi. & stream tributer 19 (19)
•	river is senice. Distance from Ahm - ob d. S.W., 1 (1980)
	Barode ; W., 136; Surat, N.W., L 2; Bombay, NW, 220,
	Lat. 218 44/ long. 719 14/.
	CHENERUT in the British district of Allyourh lieutenant.
	governorship of the North-Wast Provinces, a village on
	route from 'Allyghur' cantonment to Moradabad.
Garden, Tables	miles N.E. of the former. The road in this part of the
of Routes, 47.	is good; the country open, with a clayey soil, partially cuit-
	vated. Lat. 27° 58', long, 78° 9'.
E.I.C. Ms. Doc.	CHELLOOR, in the British district of Rajahmundy. pre-
	sidency of Madras's town on the route from Raishmund
	Coringa, 19 miles E. of the former. Lat. 16°, 50', long. 82° 3'.
	Source and the first of the sources, show to to the sources and

.

ng. 330

CHE.

' LUMBRUM, ' in the British district of South Arcot, 'BIC. Ms. Doc. y of Madras, a considerable town on the seacoast, on " from Tranquebar to Arcot, 29 miles N. of the former. btured by the British in 1760, during the war in the ; and in 1781, during the war with Hyder Ali, it was Ŀ ² Thornton, Hist. sfully attacked by Sir Eyre Coote ' Lat. 11° 25', long. Ł of India, i. 840, ii. 257. 1 I.IRA -A town in the native state of Bombra, on the E.I.C. Ms. Doc. 12 est frontier of Bengal, 25 miles E. from Sumbulpore, illes N.W. from Bembra. Lat. 21° 30', long. 84° 25'. * 11 NAUB.-A river in the Punjab, and generally consie largest of the five by which that country is traversed. " ft.1 who ascended, as he conjectured, to within thirty " Puni. Bokh. fits source, supposes it to rise about lat 82° 48', long in Lahoul, south of Ludakh, or Middle Tibet. The 4 must be ver; elevated, as the river holds its course ie . the Ritanka Pasy which i \$8,000 feet high. The ۰. in which it proceeds is, scorring to Vere,2 a small * Kashmir, i. 164. ι. illed Chandra-Bhaga, or i'w Ca. den of the Moon, and apper part of its course the ris * is called the Chandra. " di, lat. 32° 35', long. 77°, it is jouned by the Surajbhagha, wim of less magnitude, row ring from the north, and forward the river is ke as n'by the name of the Chenaub . hab, and sometimes & Mendra-Bhaga. The length of "heams con" ibuting to its formation varies from forty ' in the ta tof the Surajbhagha, to eighty-five in that . Chandra. Liagha. * After their confluence, Montcroft³ * 1. 105. I the stream about 200 feet broad, with a full steady . mt. It takes a north-west course of about 130 miles to daway 'A lat. 33° 19', long. 75° 47', and there rec. which the ruwurdwin, or Sinund, a' considerable tributary from the th. Vigne⁴ calculates the height of Kishtawar at 5,000 11 203 i; and consequently, the Chenaub must have decoinded 900 feet in less than 200 miles, or at the rate of above forty it in the mile. At Kishtawar, Vignes found the Chenaub 41, 208. wing in a deep rocky channel, twenty-five yards wide. The. ver thence proceeds south-west, by a very tortuous course, arough a rugged country, to Riasi, a distance of about ninety ailes, where it leaves the mountains, and flows into the lower ground of the Punjab. It is here about 200 yards wide, deep

CHENAUB.

⁹ Kaschmir, ili. 147 8 Elph. Acc. of Caubul, 660.

i. 217.

⁹ Burnes, Bokh. 1. 46. ~

¹ Narr. Exp. in Afg. 352.

⁹ Exp. Alex. vi. e. 4, 5 ^{\$} in. 127,

⁴ Burnes, iii, 125,

⁵ Id. iii. 98.

e vigne, Kashmir, and tranquil, yet rapid. At Aknur, about fifty miles (, down, it becomes navigable, at least for timber-rafts, which ye despatched from it down the Punjab. It continues a set of westerly course to Vazeerabad, about seventy miles i . down, in lat. 32° 26', long. 74° 10', where Von Hugel is the stream unfordatile, and half a mile wide.* Maconus measured is there in the month of July, when nearly at the fullest, and found it one mile three furlongs and twenty perches wide, with a depth of fourteen feet, and a current running five miles an hour. From this point it holds a roule west course for about thirty miles, to Ramnuggur,⁹ where, in the middle of February, and consequently the low season. 4 was found 300 yards wide, and with a d upth of nine feet when greatest; the current running a mile and a half an har, Hough states inst the privable near this place in the season; but there is a superior to a nestion this statement. It then pursues a - 10 act or rie ar about 150 miles, to its con-the confluent of the work Jaurnes, 8 who visited at at and summer, while the same smally highest, found it free from violence a danger The total length of the carse of the river to tuis wint is the GO5 miles. Bel w the confluence with the Jhelum, the Lienaub flows south-west for about fifty miles, to its confluence with the Rave, a much smaller river,⁴ which joins it in lat. 30° 36', loi 3. 71° 50's through three mouths, close to each other. The Chanab was here, at the end of June, the season of the greatest height of water, three-quarters of a mile wide, and above twelve feet deep. From this place it continues its course st ath-nest for 110 miles, to the confluence of the Ghara, in lat. "9° 21', hog 71° 4'. At the intervening ferry opposite Moultan, Burnes found it 1,000 yards' wide at midsummer, the season of greatest inundation, The meeting of the Chenaub and Gharas is very tranquil: the water of the former is red, that of the latter pale ; and these respective colours may be distant guished for some miles downwards in the united stream, the red on the right or western, the pale on the left or eastern side. The total length of course from the source to this con-

* Vigne (i. 238), in his cursory style, says between 200 and 300 yards.

There the united stream is called about 765 miles. 1 (five rivers), a name which it bears to its fall into . The ancient name of Chenaub⁶ is admitted un- ⁶ Rennell, 89. bly to have been Acesines. .DRAVADAH .- A town in the native state of E.I.C. Ma. Doc. d, or dominions of the Nizam, distant S.W. from + 1 ad 14 miles. Lat. 19° 40', long. 75° 17'. 4 GBANG .-- A town of Eastern India, in the native BI.C. Ms. Doc. Muneepoor, distant N.W. from Muneepoor 26 miles. ",J', long. 93° 42'. UGOOR .- A town in the native state of Bhotan, dis- E.I.C. Ms. Doc. ' rom Goalps 80 miles. Lat. 27° 18', long. 90° 31'. INAPUTAN, or CHINAPATAM, 1* in the ter- 1 ELC. Ms. Doc. · Mysore, ... npen town, having adjacent a handsome rt.2 The town has some musculetures, especially of Buchanan, d of steel wire for the strings on a far instruments. Journey from Madras, through to is much estoeined, a is at o h. at ts of India. Mysore, Canara, and Malabar, putten is a stant N.E. from Seringar . 38 miles, 1. 53, 147. ° 40', long 77° 16'. " INNOOR, in the British with it on the Lapah, pre it- B.I.C. Ms. Doc. of Madrie, a town on the my store Suddapah to (abad, five miles N. of the start in 14° 83', long. ť. در ENNUMPULLY, in the Bilie's district of Bellary, E.I.C. Ms. Doc. pncy of Madras, a town 48 miles E. of Bellary, 48 miles " of Kurnool. Lat. 15° 19', long. 77°, 40'. (IEPAL, in the Cis-Sutlej hill state of Jeohul, a fort on a ELC Ms. Doc. 1 of land projecting from the south-easter is declivity of a El.C. Tragon. - atain extending from the Chour to the Wartoo peak. It Fraser, Tour to a source figure, with a tower at each of three corners, and in the middle a small court about twenty feet square. As , er must be brought from a pool on the hill-side, about , sket-shot distance, and the fort is commanded even by smallr as from the neighbouring heights, it could make but slight fence against an attack, and accordingly was surrendered to ; . e British by the Ghoorka garmon almost immediately after ; ing invested by the irregular troops in the service of the ast-India Company, aided by the mountaineers of Joobul. _at. 30° 57', long. 77° 39'.

* Channapatna of Tassin.

833

Journey from

Himalaya, 149,

¹ As. Res. v. 4— Duncan, Remarks on Malabar.

² Wilks, Historical Sketches, 11. 23.

E.I C. Ms. Doc.

E.I C. Ms Doc.

E.I C. Ms. Doc.

 E I.C. Trigon.
 Burv.
 Journ. As. Soc.
 Bengal, 1837, p.
 925 - Hutton,
 Journ. of a Trip to the Burenda Pass.
 Gerard, Koonawur, Table ill No.
 4I, at end of vol.
 I E I.C. Trigon.
 Surv.

³ Jacquemont, iv. 206.

As. Res. xv. 309
 —Herbert, on
 Levels of Setlej.

CHERACUL, a town in the British district of M_{cl} by presidency of Madras. The rajah of this district, form cr^{1} a powerful chief, was a scion of the Kolastri family, cr^{1} of those among whom Cheruman Permal, the achiever cl^{1} of the independence of Malabar, divided the country. The country was in 1789 dreadfully devastated by Tippoo Sultan, and the rajah dreading to be forcibly circumcised by the order of that bigoted tyrant, met death² by inducing one of his followers to shoot him through the head. The town is two miles from the seacoast, and three miles N. of Cannanore Lat. 11° 55', long 75° 25'.

CHERAJOLEE, in the British district of Durrung, in Assam, presidency of Bengal, a town or \$ 7 route from Durrung to Bishnath, 29 miles N.E. of Lat., mg Lat. 26° 40', long. 94° 77'.

CHELAND, in the British destrict of Sarun, presidency of Bengal, a town on the left be a of the 'war Gauges, 16 miles N.W. of Dinapa: r. Las 25' 42', long. 84' 53.

CHERCHAN. () OR.—A nown in the intrestate of Berar, or the interp of the rajah of Nagpore, distant SF from Nagpr rs 100 miles. Lat. 20° 40', long. 80° 39'.

CLUP (AON,¹ in Bassion, a village on the right back of the Pabur, immediately below the confluence of the Andrytce. The vicinity is fertile, "e" cultivated, and celebrated for producing abundant crop A Arice,² so fine that it is reserved for the use of the rajah of Bussahir. Elevation above the sez 5,985 feet.³. Let. 31° 13', Jong. 77° 56'.

CHERT UN,¹ called also THOLANG, in Kornawar, a district of Bussahir, is a small stown near the right bank of the Sutluj, and on a small stream flowing into it. There are between fifty and sixty families, living in substantial houses, covered with roofs of tempered clay² overlying layers of birch bark, supported on horizontal beams. Here are several temples, dedicated to various divinities. One of those buildings is in a handsome style, and embellished³ with a gilt spire. The rajah of Bussahir resided here when the Goorkhas had possession of the rest of his territory. Opposite to this place, and on the right side of the Sutluj, was fought an action between the Koonawaris and Goorkhas, in which the latter were defeated, and subsequently stipulated not to enter Koona-

ong as an annual tribute of 7001. was paid. Elevation Llosd and ie sea 7,300 feet 4 Lat. 31° 31', long 78° 7'

RPELCHERRY, in the British district of Malabar, E.I.C. Ma. Dec. icy of Madras, a town 28 miles E. of Ponany, 43 miles i loimbatore Lat. 10° 53', long. 76° 23'.

ITEROWN, 1 in Sirmoor, a summit of the mountains ' E.I.C. Ms. Doe. the Tors and Giree, and about two miles from the k of the latter It is surmounted by a Hindoo temple, as a station of the series of small triangles during the salt -- Hedreon metrical survey of the Himalaya. Elevation above the and Herbert, 18 fort.² Lat. 30° 50', long. 77° 24'.

TKOOL, in Anerabir, a village situate in the upper ' Lieved and ity of the vall , of the Buspa, and on the right bank of Gerard, Tours in Himaleys, i. 69. er of that we ... the road to it up the yailey, or from rth-west, has : A cle acclivity through a donse Grest of ies, which, however, dwindle in size as the group i rises, length given save to biordies. Curth pol is the residence hma or Tiberan pricel, who subjects by writing and ng sacred texts and ejaculations for 110 ; (aying-mills of illagers. Those singular instauments of superstation , it of druces or hollow cylinders, each set up horizonia ly 1 iron axle. Inside the wheel are deposited the acrolls i hed with prayers or pious exclainations, and the act of · tion consists in making the much" e revolve,2 and its con. 2 Gerard, Koonaa whirl about, either by the han? by wind, or by water. Ithand is at the elevation of 11,480 feet's above the sea. "Id Map. . 31° 20', long. 78° 31'.

HITPOLL, in the British district of Coinsbatuer, presi- E.IC Me. Doc. ' cy of Madras, a town on the route from Darapooram to iachy, 11 miles W. of the former. Lat. 10° 43', long. • 26'

CHETTAPORE, in the Errich district of Ganjam, pre- E.I.C. Me. Doc. lency of Madras, a town on the route from Berhampoor to anjam, four miles S.W. of the latter. Lat. 19° 22', long. 5° 8'.

CHETTULWANO .--- A town in the Rajpoot state of E.I.C. Ms. Doc. Joudpore, distant S.W. from Joudpore 140 miles. Lat. 24° 53', long 71° 87'.

CHETTYPOLLIAM, in the British district of Coimbatoor, BI.C. Ms. Doc. presidency of Madras, a town on the route from Combatoor to

Gerard, Tours in Himalaya, il 279.

a As Res xiv. Trigou, Survey of Himalava.

wur, 127.

CHE-CHI.

Dindigul, nine miles S.E. of the former. Lat. 16 55', no 77° 7'.

E.I.O. Ms. Doc.

E.l.C. Ms. Doc.

CHEWLEEA, in the British territory of Saugor and Y er budda, lieutenant-governorship of the North-West Prove es a town on the route from Jubbulpore to Sumsulpoor, 22 i le S. of the former. Lat. 22° 50', long. 80° 10'.

CHEYLAR, in the British province of Scinde, press " cy of Bombay, a town on the routs from Ocmerkole to , 1 30 29 miles S.E. of the former. Lat. 25°, long 70°.

CHICACOLE,1 * in the British district of Canjam, *** 1 E.I.C. Ms Doc. dency of Madras, a town with a mulitary or convent \$ left or north bank of the river Naglau. ec.² The town it i in an irregular straggling manner, With a wow croked at . which, in rais, v meather are overflowel t . Insiderable 1 4 Weits er ministerous, bist their supply is machish, except is from or y used by the European population. The rest is people draw water for almentary purposes from the it where it may at all times be obtained. North of the id an old ruinous mud fort, the walls of abir, though int q places broken down, may s' 3 be traced, as well as the i the line of which is indicate by a series chattant 1 Within this inclosure are the barracks, hospital, magi stores, and also the residences of the commanding offices adjutant, and the meder! officer. The jail, a strong buil & is situate on the bank 'i the river, about half a nik from) military establishment. The only manufactures of any if portance in the town are in cotton, either in coarse fubries in fine muslin, which is of very superior texture, r. and in great demand throughout the country The min saries of life are in great abundance and cheap, but the 1 . of the population live on the small grain called ragges (E sine corocana), which is very plentiful, and low-priced. air is in general salubrious ; but towards the close of the y ; after the monsoon, pestilential exhalations produce agues, 1 severe fevers. Population about 50,000. Distance from V gapatam, N.E., 58 miles; Masulipatam, N.E. 233; Mad , N.E., 435; Ganjam, S.W., 110; Calcutta, S.W., 415. 1. 18° 18', long. 83° 58'.

E.I.C. Ms. Doc. Mem. on Map of Hindoostan, Index. CHICHACOTTA .-- A town in the native state of Bhot , * Cicacole of Rennell.1.

3.16

² Report on Med. Topography and Statistics of Northern Division of Madras Army, 72.

3.E. from Darjeeling 81 miles. Lat. 26° 32', long.

HEROULY, in Sirhind, a town, the principal place meeted Seik state of the same name, on the route from pore to Subathoo, and 27 miles1 N.W. of the former 1 Garden, Tables It is situate in an open, level, well-oultivated country, arrounded by a mud wall. There is a bazaar; " water " Statistical plies are abundant; and the road in this part of the to India, 20. good. Distant N.W. from Calcutta 981 miles. The tate of Chicherouly contains an area of sixty-three niles, with a population of 9,387. Lat. 30° 15', long. CHERRY, is the British district of Palamow, presi- B.LO. Ms. Dos. of Bengal, a town on the rouse from Palmow to Chai-10 miles S. of the former, 75. 25° 24', long. 84' 12 ' CHOLEE, in the Builish tert tory of Saugor and Ner- E.f.C. Me Doc. i lieutenant-governor hip of the North-West Provinces, 22 miles N.W of Laitool, 50 miles 8. of Hoshungabad. 2° 1', long 77° 40': · ICKA MALLINHULLY .- A town in the native state E.I.C Me. Doc. 1 sore, under the administration and control of the governof India, distant N. from Cuttel Droog 21 miles. Lat. ' 2', long: 76' 34'. ٦ %a ÷ IICKLEE .- A petty native state in Western India, Bombay Pol. r the superintendence of the agent for the Bheel chiefs Disp 15 May, andersh, presidency of Bombay. ; The young chief was · for education to the government college at Poona. His juct and attention to study were as first commendable, but subsequently became refractory and inattentive, and finally conded.ª Chicklee, the principal 14 co, is in lat. 22° 19', * 1d. 9 Jan. 1862. ' g 74° 41'. CHICKLEE - A town in the native state of Hyderabad, RIC Me. Doc. dominions of the Nizam, distant N.E. from Jaulnah 42 iles. Lat 20° 19', long. 76° 20'.

CHICKMOOGLOOB .- A town in the native state of B.I.C. Me. Doc. Iveore, under the administration and control of the governcent of India, distant N.W. from Seringapatam 88 miles. Lat. 13° 19', long 75° 51'. \mathbf{v}

CHICKNAIGHULLY, or CHICA NAYAKANA HULLI,1 in the territory of Mysore, a town² of consi- Madras, through, 337

of Routes, \$13.

Papers relating

Id. 10 Aug. 1858.

BIC. Ms. Doc. ² Buchanan &ce. 11. 47.

In the outer town a wide street runs all round, and manner. on both hands sends off short lanes to the outer and inner walls. The houses are stated to be very mean and ruinous, and they do not nearly occupy the space within the walls. Distant from Bangalore, NW., 73 miles; from Seringapatam, N., 69. Lat 13° 25', long. 76° 41'. CHICKROWLEE.-See CHICHEBOULY. CHIKIGURH -A town of Malwa, in the native state of Bhopal, distant E from Bhopal 48 miles 78° 8'. CHIKULDIE .- A town of Malwa, in the native state of Bhopal, distant S. from 1 ... , val 33 miles. Lat 22° 47', long. 77° 20'.

angles.

E I.C. Ms Doc. CHIKULWAHUL, in the British distr t of Candersh, presidency of Bombay, a town on the route Nassick to Dhoolia, 22 miles S.W. of the latter. Lat 20° . 74° 36'. CHILACULLNERP-A town in the state of E.I.C. Ms. Doc.

Mysore, under the administration and conti de government of India, distant N.E. from Bangalore 5 nles. Lat. 13° 38', long. 78° 8'.

CHILBULA, in the British distance of A ... ibad, lieutenant-governorship of the North-West Provinces, & village on the route by the Kutra Pass, from Allahabad to Reva, and 36 miles² S.E. of the former city. The road in this ; art of the route is rather good; the country level, well cultivated, and studded with small villages. Lat. 25° 10', long 82° 11'.

CHILKA .- An . stensive lake dividing the British district of Ganjam, in the Madras presidency, from that of Pooree, in the presidency of Bengal. It is forty-two miles in length from north-east to south-west, and fifteen in breadth,¹ and bounded towards the east and south by a narrow strip of sand, and on the north-west by the mountains which extend from the Mahanuddy to the Godavery: it receives the waters of one branch of the Mahanuddy, and communicates with the sea by a very narrow and deep outlet, in lat. 19° 42', long. 85° 40'. The lake is studded with several islands, and its waters are salt and shallow.

¹ Survey Map of

District Pooree.

I E.I.C ME. Doc.

² Garden, Tables of Routes, 34.

E.I.C. Ms Doc.

E I.C. Ms. Doc.

CHI.

In the centre is a square citadel fortified in the same

derable size. The ground-plan is square, and the place is strongly fortified with mud walls, having cavaliers at the

338

at. 23° 5', long.

CHI.

CHILKALURPADU, in the British district of Guntoor, E.I.C. Ms. Doc. presidency of Madras, a town 23 miles S.W. of Guntoor, 41 miles N. of Ongole. Lat. 16° 6', long. 80° 13'.

CHILKANA,1 in the British district of Suharunpoor, 'BIC Ms. Doc. lieutenant-governorship of the North-West Provinces, a small EIC. Trigon ruinous town on the route from Suharunpoor to Sidowra,² and Garden, Tables 10 miles N.W. of the former town. The surrounding country ² Davidson, is level, open, and slightly cultivated; and the road in this Travels in Upper India, 1. 135 part of the route is good. Distant N.W from Calcutta 1,000 Lat. 30° 5', long. 77° 32'. miles.

CHILKAUREF, in Guzerat, a town in the petty native EIC. M. Doc. state of Saunte, in the division of Rewa Caunta, presidency of Bombay. Distance from Ahmedabad, N.E., 97 nules. Lat. 23° 20', long 74° 2'

CHILKEEA, in the British C. stiet of Moradal 11, lieu- IFIC Ms. Doc. tenant-governorship of the North-West Provinces, a place of considerable trade on the northern frontier, towards Kumaon, situate in the Dikkake Pass, or gorge by which the river Kosila flows to the glain. Heber? describes it, at the time of 2 Journey through his visit, in the beginning of December, as a wretched assemblage of cottages, half-buried in high grass; and adds, "The first appearance of the inhabitants of Chilkea was not prepossessing. They had the same yellow skins; the same dull, yet fierce look; the same ragged and scanty clothing; the same swords and shield, as those in the other parts of these inhospitable plans "However, in the spring-time, intervening between the opening of the mountain-passes and the unhealthy season, it becomes a busy mart for the trade between Chinese Tartary and Kumpon on one side, and Hindostan on the other. In summer the air is so pestilential that it is then entirely Elevation above the sea 1,076 feet. Lat. 29° 21', abandoned. long 79° 10'.

CHILKORE, in the British district of Bhagulpore, presi- E.I.C. Ms. Doc. dency of Bengal, a town on the route from Bhagulpore to Calcutta, 14 miles S. of the former. Lat 25°, long 86° 57'.

CHILLAHTARA,¹ in the British district of Banda, lieu- ¹ E.I.C. Ms. Doc. tenant-governorship of the North-West Provinces, a small town on the route from the town of Futtehpore to that of Banda, and 22 miles² N.W. of the latter. It is situate on the ² Garden, Tables right bank of the Jumma, which here has a bed three-quarters of Routes, 29.

z 2

of a mile wide, part only of which is occupied in the dry season by the stream running under the right bank. The river is crossed here by ferry, the ghaut or passage to which on the right side is through a deep ravue, the river-bank on that side being steep and high. Though a small place, much business is done here in shipping cotton,³ which is largely grown in the neighbouring districts, and conveyed down the river to the lower provinces. The river Cane empties itself into the Jumna on the right side, immediately above the town Its water is considered unwholesome by the natives, who take much trouble to obtain their supply from the Jumna above the confluence. Distant N.W from Allahab at 105 nules,⁴ from Calcutta 600 Lat, 25° 47', long, 80° 36'.

CHILLAKAR, in the British district of N. love presidency of Madrus, a town on the route from Madrus to Nellow 21 miles S W. of the latter. Lat. 14' 3', long. 49 55'.

CHILLERA, or CHULERA, in the Γ district of Boolundshuhur, lientenant-governorship of the North-West Provinces, a vallage on the route from the economent of Allyghur to that of Delhi, and 12 miles¹ S. If the latter The roat in this part of the route is in general good, though in some places sandy and heavy: the country is level, open, and partially cultivated. Lat 28° 34', long 77 Γ

CHILLIANWALLA, in the Jetch Dooab de sion of the Punjaub, a village situate five miles from the left bunk of the river Jhelum. The place has acquire celebrity hom a sanguinary battle which took place it re chills 13th January, 1849, between a British force under Lord Gough and flearer of the Sikhs. On both s des the greatest determination and most heroic bravery were displayed; on both sides the loss was frightfully severe; and though the British remained in possession of the field, the victory was dearly purchased. The annals of Indian warfare do not record a fiercer or more arduous conflict. An obelisk erected here, by order of government, preserves the memory of those who fell in the Sutlej and Punjaub campaigns. Chillianwalla is 85 miles N W. of Lahore. Lat. 32° 40', long. 73° 39'.

E.I.C. MS. DOC. CHILLOO CHUNGEE, in the Peshawar division of the Punjab, a town situated on the route from Jhelum to Attock,

³ Spry, Modern India, 1 139.

⁴ Garden, ut supra, 29

EIC Ms. Doc.

¹ Garden, Tables of Routes, 44.

Bengal Mil. Disp. 12 Oct. 1853. ht miles W. of the town of Rawul Pind. Lat. 23° 40', ıg. 72° 54'.

CHILMAREE, in the British district of Rungpoor, presi- BIC. Ms. Doc. ney of Bengal, a to 36 miles S E of the town of Rungpoor. or Eastern India, is situate on the 1.31 t or west bank of the Brahmapootra, 111. 463. nidst luxuriant groves and fine gardens, but it is an ill-built lace, containing no "uilding of any upro tance The number f houses is about they; and if the reading received average of be admitted, the population may be nmates to result stimated at about 2 cm). Lat 25 25', long. 89° 46'.

CHIMAD I in (') what, a village on the right bank of the Bhageerette as the thinges is called in the upper part of its It is situal and a fertile tract, cultivated principally course. for the growth of t comm-poppy ' Elevation above the sea the Ganges. 2.942 feet 2 Lat 5 P 34', long. 78° 23'.

CHIMARY, 12 20 - British district of Ahmedabad, presi- EIC. Ms. Doc. dency of Boubay a to n on the route from Decsa to Rajkots. 40 miles N W. of A - Alabad. Lat. 23° 19', long. 72' 4'.

CHIMMAPO(1) - A town in the native state of Hydera- E.I.C. Ms. Doc. bad, or do inion. from Hyderabad 1 'ong 80° 18'. 116 miles Lat. 17

CHIMCOR. - ' what in the native state of Berar, or terri- EIC. Ms Doc. tory of the rajah of Nagpore, distart S. from Nagpore 49 miles. Lat. 20° 30', long 5 + 29'.

CHINA BULL'...', the name given to one of the rivers forming the dollar the Irswady: it falls into the Bay of Bengal .a lat. 14 111. long. 96° 10'.

CHINALGA' :. in Sirmoor, a village on a picturesque site, Fraser, Tours in on the summit : a rock overhanging a feeder of the river Himalaya, 103. Here, in 1814, an irregular force in the service of the Julal. East-India Company was defeated by the Goorkhas in the war with that power. Lat. 30° 42', long. 77° 16'.

CHIN AMMAPETTA, in the British district of Masulipa- E.I.C. Ms. Doc. tam, presidency of Madras, a town 29 miles N. of Ellore, 60 miles W. of Rajahmundry. Lat 17° 3', long. 80' 57'.

CHINAT CHOKEE, in the territory of Oude, a village on 'E.I.C. Ms. Doc. the route from Goruckpoor cantonment to Lucknow, seven miles² E. of the latter. Provisions and water are good and ² Garden, Tables abundant, but firewood scanty and dear. The road in this of Routes, 188.

Buchanan, Survey

1 As. Res xi 472-Raper, Survey of ² Jacquemont, Voyage, 1v. 52.

part of the route is heavy, sandy, and bad. Lat 26° 53, long. 81° 2'.

E I.C. Ms Doc.

E.I.C. Ms Doc.

· IEIC Ms. Doc.

² Garden, Tables of Routes, 192, 193.

³ Report on Med. Topography and Statistics of Northern Division of Madras Army, 149.

⁴ Jenkins, Report on Nagpore, 5 Vigne, Kashmir, 1 192. Forster, Jour. Beng. i. 344. CHINCHLEE, in the British district of Belgaum, presdency of Bombuy, a town on the right bank of the riser Kıstnah, 52 miles N E. of Belgaum. Lat. 16° 34', long 71° 57'

CHINDGOOR.—A town in the native state of Hyderalid, or dominions of the Nizam, distant N E from Hyderalid 150 miles. Lat. 18° 33', long. 80° 26'

CHINDWARA,¹* in the territory of Nagpore, or dominions of the rajah of Berar, a town on the route² from Saugorto the city of Nagpoor, 82 miles S of the former, 147 N. of the latter. It is situate in the mountainous tract caled Deogur, above the Ghais, "on an elevated³ table-land, having an opin space of ground fee from jungle, on the summit of about few and a half miles in circumference " In con equine of its considerable elevation, its climate is one of the most agreeable and salubrious in India; and from this advanta. it has many visitors in search of health or recreation. It w a. section for a detachment of the auxiliary contingent of th oh of Nagpore, previously to the reduction of that force in 1.30, and t has still a bazaar and some stragglug bungalow-• lodge for the accommodation of vellers. It is the promable al place of the subah of Deogur above the Ghats. Elevate above the sea 2,100 feet.⁴ Let. 22° 3', long. 78° 58'.

CHINEANE, in the Northern Punjab, on the scalem slope of the Himalaya. It is situate of the Tauiran, which, about fifty miles lower down, falls into the Chenaub + 'hy rane is a place of considerable size, is neatly built, and has a place still belonging to the deposed rajah of the town and durat, though his possessions have been seized by Gholab Sing the present ruler of Cachinere. As its elevation is considerable, it commands a noble view southwards over several mountainranges, and beyond them across the vast plain of the Punjab Chineane is in lat. 33° 5', long. 75° 22'.

CHINEEALEE —See CHIMALI.

E I.C. Ms. Doc.

¹ E.I.C. Ms Doc.

CHINEPOOR —A town in the native state of Bhopal, distant S.E. from Bhopal 52 miles. Lat 20° 3', long 78° 12'

CHINGLEPUT.¹—A British district within the limits of the presidency of Madras, named from its principal place. It Sindwara of Tassin. CHINGLEPUT.

d on the north by the British district of Nellore; on by the Bay of Bengal; on the south by the British f South Arcot; and on the north-west and west by sh district of North Arcot. It hes between lat. 1d 14°, long. 29° 35'-80° 25'. Locally situate within , is a small tract containing the city of Madras and ion of territory within its municipal jurisdiction, exabout eight miles from north to south along the seaith an average breadth of four, and having an area of quare miles Exclusive of this area, the district of put contains, according to official return, 2,993 square In propation to its area, the extent of seacoast is * Madras Census, re'le, l'ung about 120 miles. It commences at the 1851. of the small liver of Alemparva, in lat. 12° 15', long. Horsburgh, Eastand as a due then starly due north to lat 14°, long. Indua Directory, , the point where the channel of the extensive inlet of communicates with the Bay of Bengal. About sevennles to the north of the river of Aleniparva is the of the "alar, the most considerable river of the diset terpald of receiving any but small coasting craft, sequare this should as and a bar which obstructs its Sad - and other places on this JPN are of very ice It and dungerous access, in consequence of numerous and shoals on which a tremendous suif beats 4 "Along 'Horsburgh, i. have extended coast on this side of the peninsula, to I over, the country boots are peculiarly constructed for ig through the surf: being built without timbers, with planks sawel together, they bend to its force, and are easily repaired " Yet in unsettled weather even these t encount - the surf without inevitable destruction; and ing frequer ing the great commercial town of Madras has olter, but must anchor in a road open to all winds except from the westward, and exposed to a heavy sea. North adras the coast continues equally dangerous, being beset r as its northern extremity by the extensive shoal of at. The surface of the district is in general low and yet in some places diversified by isolated hills, and in s by ranges, one of the most remarkable of which latter ry rugged,' and is situate inland, or westward of the town 5 Id 1 592. dras, and thence denominated by the British the Sadras 343

5th edit. 1. 592.

593.

CHINGLEPUT.

⁶ Map annexed to Report on Medical Topography and Statistics of Presidency Division of Madras Army. ⁷ As. Res. x 383 --Lambton, Account of Trigonometrical Operations in the Pennsula.

⁸ Medical Topography of Madras, Centre Division, 67.

⁹ Madras Rev. Disp. 31 Dec. 1847.

¹ Buchanan, Narr. of Journey from Madras, through Mysore, Canara, and Malabar, 1 24. Heyne, Tracts on India, Statistical Fragments on the Carnatic, 11.

² Madras Journal of Literature and Science, iii. 82— Wight, on the Land-winds of Coromandel. Hills. There are no eminences within the district deserva the name of mountains, the more considerable elevation be a probably that of Walajahabad, stated to be 300 feet⁶ above the sea, and Perumbak, stated to be 272.7 Besides these, there are the Palaveram, the Shivarum, the Tripasor, the Karangulhila, and St. Thomas's Mount. The only considerable river is the Palar, which, rising near Jurgumcotta, in Mysore, holds a course first south-eastward, subsequently eastward, through the British districts of Salem and North Arcot, and entering the district on its western frontier, in lat. 12° 52', long. 79° 3%, continues its easterly course through it for about sixty-thm miles, to its fall into the Bay of Lengal, about four miles soul of Sadras, and in lat 12° 28', long. 86' 13'. Though haves large body of water during the rainy seasons, it is in new parts without any during the der season There are Par other streams, or rather torrester of less may tude, be a several lakes; amongst which the most considera are thad Ennor and Sadras. There are also many large ... ks The is, however, a deficiency of water throughout a eat maif the district; and from that circumstance, al o defic 1 fertility of the soil, cultivation is much circu is much, the being under it only about 72,000 cawnies, or to 000 erect out of the total area. The cocoanut-palm, and t palmyrau toddy palm, are very abundant and productive, : I the mgated and cultivated soil produces gram, oil-seeds, 5 tel, frag and vegetables for the Madras market. The permanent revenue settlement was introduced into Chinglep, in 1802, The climate during the dry season is characteriz . by great heat,¹ the thermometer having been known to reach 115° m the shade. In the vicinity of the sea it is, however, considerably mitigated by the refreshing sea-breeze. January and February are cool and pleasant, and constitute the most healthy time of the year, the wind blowing from the north-est or east, and the mean temperature being 76°. In March, April, and the early part of May, the south wind prevails, and is considered very unwholesome; the temperature is high, the mean being 85°. As May advances, very violent gales occur, with heavy rain; and to this inclement weather succeed the hot,² dry westerly winds, blowing from the parched, heated gorges of the Eastern Ghats, and popularly styled the land-

of Coromandel. These prevail during June and July, ean temperature of which months is 88° or 90°. In st and September the weather is close, oppressive, and r, the sea-breeze being uncertain, and the winds generally and variable, with frequent calms; heavy rains, accomd by thunder and lightning, occurring from time to time. ng October, November, and December, the north-east soon prevails, bringing with it heavy thin the average fall hich during those mouths is thirty inches the total average ual 1 . It being about firly inches. The po, u'ation, 3 exclusive 3 Madras Consus, that of the city of Madeas, is returned at 582,162. The pority ce Brahmonsts, the residue being Hussumans, with few C ristians. The principal employment of the inhatants is ag icultur, the only articles of i nufacture being arso clein and party, neither of which however, is yet uried on to any sourable extent. The latter has lately second en ourage and a from government.4

Madras, Chu 1 1 et, Conjeveram, Sadras, Walajahabad, 1849. 'allavaram, and ther of the principal towns, are described India Judicial, ender their respenses in the alphab tical arrangement.

The chi + rot - + are-1. From east to west, from Madras, through Arout, a bangalore. 2. From north-east to southwest, from Massus to the town of Chargleput. 3. From north to s ath from Madras to Caddalore. 1 From south to north, fin Madras to Nellore.

CIIIN (: LEPUT.1-The principal place * of the British dis- 'E.I.C. MS. Doc. trict of the same name, within the presidency of Madras. The fort of Clangleput 19 situate at the newtown extremity of a valley' upwards of a mile broad, and is bounded on the * Report on Med. eastern and grea er part of the northern faces by a tank or Tonography and Statistics of artificial lake, two miles long and one broad, from which the Centre Division ditch is supplied with nater. The fort is 400 yards in length from north to south, and 280 in breadth from east to west, and is divided into two parts by a rampart and ditch. The eastern part is considerably elevated, and forms what is called the inner fort. The entire western face, and part of the northern, are bounded by rice-fields, irrigated from the lake, the water of which is retained by an embankment 1,000 yards in length.

* The city of Madras, though locally situate within the district of Chingleput, has a separate jurisdiction.

1850 51.

4 Madras Judicial Disp. 30 May, 18 July, 1949.

of Madras, 69.

On the top of this bank runs the high road leading from Madras southward. The town of Chingleput consists of one long street, and is half a mile to the south-east of the fort, equidistant from which, in a different direction, is another town, or collection of dwellings, called Nullam. The river Palar, flowing to the south-west, affords the means of drainage, and during the greater part of the year an abundant supply of water, but during the dry season the latter totally ceases; even the tank is nearly exhausted, and the decayed weeds and slime in its bed taint the air with offensive and pestiferous exhals. The public buildings of the district are within the tions. rampart of the fort, and consist of the court of pastice, the jail, place of arms and hospital. The civil establishment comprises a judge, a collector, and magistrate, and an adequate number of officials, European and native. A detachment, consisting generally of two companies of native infantry, stationed here, live in huts on high grounds about a quarter of a mile to the south. Notwithstanding the malaria cause I by the tank. it is in general considered a remarkably healthy place There is a manufacture of pottery here, which in 1845 attracted the attention, of government, with a view to its improvement." for the purpose of prosecuting experiments with this object, a grant of 2,000 rupees per annum for two years was made. Distance from Tanjore, N., 145 miles; Cudl. ore, N., 65; Bangalore, E., 162; Arcot, E., 45, Madras, S.W., 36. Lat.

³ Madras Judicial Disp. 30 May, 1849. India Jud Disp. 18 July, 1849.

E.I.C. Ms. Doc.

12° 41′, long 80° 2′.

¹ Lloyd and Gerard, Tours in Himalaya, ii. 270. Jacquemont, Voyage, iv. 210. Journ. As Soc. Beng. 1839, p 923 --Hutton, Trip in Kunawur. CHINGONG, in Bundelcund, a town in the native state of Jhansee, 19 miles N.F from Jhansee, and 60 miles S E. from Gwalior. Lat. 25° 34', long. 78° 54'.

CHINI, in Bussabir, a village of the district of Koonawur, about a mile from the right bank of the Sutluj It is situate in a slight depression on the southern slope of a lofty mountain, down which numerous rills flow, and, watering the soil, discharge themselves into the Sutluj, which runs about 1,500 feet below the village. The intervening space is covered in the season with thriving crops and vineyards, loaded with a profusion of large and finely-flavoured grapes. The vines are trained over, horizontal lattices, so as to form arbours, which in vintage-time afford delightful shelter from the fierce rays of the sun, and a rich and beautiful show of heavy 346

bunches of grap.'s. Each vineyard is guarded by several large and fierce dogs, with woolly fleeces, trained for the purpose, and which keep watch all night with their masters, who maintain a perpetual shouting, to deter the bears from plundering. The grapes are dried in large quantities, and form a favourite food of the people. There are two sorts of liquors derived from them; one vinous, and resembling raisin-wine; the other, spirituous, is called rakh, and is very strong. Poplar-trees are cultivated about all the villages, and grow to a large size; their leaves being the principal winter fodder for cattle. The cattle are generally a hybrid breed, between the yak and common kine, than which they are stronger and hardier, with longer and thicker hair, great horns, and large bushy tails. They are invariably black, and less wild than the yak. Chini is a considerable village, considered with seven or eight others of less extent, and was the favourite residence of Lord Dalhousie, * Friend of India the Governor-General of India, during his sojourn in the hills.² r 8,770 feet.³ Lat. 31° 31′, long. 78° 19′. ³ Jacquemont, 1v. Elevation above :

CHINNA II' KRY - A river rising in the Mysore territory, in lat. 14° 10', long. 76° 25', about four miles S.W. of the town of Chittel Droog. It flows in a north-easterly direction through Mosore and die British district of Bellary, and falls into the Hugry a Leder of the Toongabudra, in lat. 14° 56', long. 77° 7'

CHINNA SALEM, in the British district of South Arcot, E.I.C. Mo. Doc. presidency of Midcas, a town on the route from Salem to Cuddalore, 50 miles E. of the former. Lat. 11° 39', long. 78° 56'.

CHINNOOR,' 10 Hydrabad, or territory of the Nizam, a 'B.I.C. Ms. Doc. town² belonging to the rajah of Palensha, a feudal holder of ² As Res. vn. 144 an extensive tract on both banks of the river Godavery, in the of Route from vicinity of the confluence of the Pranheeta. Distance from Chunargurh to Hydrabad, N.E., 136 miles, Madras, N, 410. Lat. 18° 55'. long. 79° 47'.

CHINRAIAN DROOG -A town in the native state of E.I.C. Ms. Doc. Mysore, distant N. from Bangalore 50 miles. Lat. 13° 36', long. 77° 16'.

CHINRAIPATAM,¹ in the territory of Mysore, a town * Buchanan, situate on the side of an extensive tank. It has a fort,² well Journey through Mysore, Canara, built of stone and lime, and a temple dedicated to Vishnu. and Malabar.

Journal, 1853, р 53.

Yertnagoodum.

1 E I.C.Ms. Doc.

CHI.

There is here a weekly fair, but no trade of moment. Is tance from Seringapatam, N.W., 38 miles. Lat. 12° 51', loc

¹ E I.C. Ms. Doc.

² Hodges, Travels in India, 42.

⁹ Rennell, Mem of Map of Hindostan, 59. 4 Cal. Rev. iv. 514.

76° 27'. CHINSURA 1-A town with a small annexed territor, a the right bank of the river Hooghly, formerly belonging tou Dutch, and a place of considerable trade.² It was among its cessions on the continent of India made by the king of the Netherlands in 1824, in exchange for the British possessors on the island of Sumatra, and is now included within the British district of Hoeghly, presidency of Bengal It u described by Rennell,3 about seventy years ago, as a very Lt. and pretty large town; and by another authority,4 as require at the period in question three-quarters of an hour to with round it. Its site is said to be better than that of Calence and it is considered one of the healthress places in the love provinces of Bengal. The government has established bere a extensive military depôt for Europeans, with magnifus bairacks and an immense hospital. Within the town is the government educational establishment, denominated the Hooghly College; and in the vicinity is the field where Colonel Forde, under the order of Clive, defeated the Dath troops in 1759. Forde had applied to Clive for written away rity to commence the attack. Clive was playing . ' carde when he received the note, and without quitting his s it, write m pencil,-" Dear Forde, fight them impediately, a ! I will was you the order of council to-morrow" Distance from Calcuta N., 20 miles. Lat. 22° 53', long. 88° 23'.

- -CHINTACOONTA, in the British district of Cuddapat, E.I.C. Ms. Doc. presidency of Madras, a town on the route from Cuddapah w Bellary, 36 miles N.W. of the former. Lat. 14° 42', bug 78° 24'.
- E.I C. Ms. Doc. CHINTALAPOODY, in the British district of Masulpatam, presidency of Madras, a town on the route from Eller to Kummummett, 23 miles N of the former. Lat 17 4, long 81° 5'.
- E.I C. Ms. Doc. CHINTAMUN, in the British district of Dinajcpoor, presidency of Bengal, a town on the route from Dinajepoor to Bograh, 21 miles S.E of the former Lat. 25° 22', long 88° 56'.
- E I.C. Ms. Doc CHINTAPILLY, in the British district of Guntoor, pres-. الله

of Madras, a town on the right bank of the Kistnah, les NW. of Guntoor. Lat 16° 43', long. 80° 11'. INTOLI.-A town in the native states of Hyderabad, ELC. Ms. Doc. minions of the Nizam, distant N. from Moodgul 49 Lat. 16° 42', long. 76° 32'. [INTOMNIPETT - A town in the native state of B.I.C. Ms Doc. re, under the administration and control of the governof India, distant NE from Bangalore 43 miles. Lat. 3', long 78° 6'. HOMOK.-A town in the native state of Cashmere, or ELC. Ms. Doc. mons of Gholab Singh, 88 miles SW from Sirinagur, 28 miles N E from Jhelum. Lat. 33° 20', long. 73° 50'. HIPLOON, in the British district of Rutnagherry, pre- BIC. Ms. Doc. ney of Bombay, a tewn on the soute from Kolapoor to ibay, 103 miles S.E of the latter. Lat. 17° 30', long. 36'HIPURATILLE, in the British district of Vizagapatam, E.I.C. Ms Doc. idency of status, a town on the north-west coast of the of Bengal, 13 miles S.W. of Vizagapatam. Lat. 17° 34', r 83° 10'. HIRGONC, or CHURGAON, in Bundelcund, a small 'EIC.'Ms. Doc. n on the route from Calpee to Goonah, 81 miles² S.W. of ² Garden, Tables istar r, and 124 N E. of the latter. Supplies and water of Routes, 112. abundant. It was formerly the principal place of a jaghire, ated, in 1832,' to comprise twenty-five square miles, and to " D'Cruz, Pol. Relations, 44. tain ten villages, with a population of 3,800 souls, and to d a revenue of 25,000 rupees." It was subject to a money ment of 7,500 rupees to the state of Jhansi. In 1841, the hiredar beau contumacious; 4 his followers committed 4 1a 45 redations, a d on remonstrance, he assuned such an attile of defiance, that military operations were commenced unst his fort of Churgaon, which he had the temerity to end. In April in that year, the place was invested⁵ by a SAS. Journ July ce amounting to about 2,000 men. The garrison assembled and Aug 1841, pp. 202, 498 the jaghiredar was conjectured by the Brstish commander have amounted to 4,000 : native report made their numbers ich greater. After cannonading the fort for two days, it s determined to attack a position without the wall, where enemy had thrown up a stockade for the protection, as it bsequently appeared, of some wells. On the approach of the 349

CHI.

British detachment, they were received by a vigorous discharge of matchlocks, seconded by rockets and firepots. Ultimately a hand-to-hand contest decided the fate of the stockade, which was carried, though not without considerable loss Prenarations were made for establishing a breaching-battery on the captured position. These were nearly completed, when it was ascertained that the enemy had evacuated the fort, of which the British forthwith took possession. The fugitive jaghuedar lost his life in the following year, having, whilst marauding fallen in with some British troops. His jaghire was condscated, and transferred⁶ to the British district of Jaloun The revenue is now estimated at from 40,000 rupees to 50,000 rupees, subject to the annual payment to Jhansı of 7,500 rupees. Lat. 25° 34′, long. 78° 53′.

CHIRING, in the British district of Gurw al, lieutenant governorship of the North-West Provinces, a viriage with small fort, formerly held by the Goorkas, at the southern base of a ridge of the Himalaya. It is situate on the right bank of the Pindur, a considerable feeder of the Aluknunda, 40 m² N.W. of Almorah fort, 39 E of Streenuggur Lat 30° long. 79° 28'.

CHIRKANWAN, in the British district of Behar, predency of Bengal, a town 23 miles W. of Gayah, 19 mile N.W. of Sherghotty. Lat. 24° 49', long. 84° 41'.

CHIRKAREE,¹ in Bundelcund, a town the principal plaof a small native state of the same name, on the route from Gwalior to Banda, 41 miles² S.W. of the latter. It is ratiolarge, and occupies a picturesque³ site at the base of a loft rocky hill, surmounted by a fort accessible only by a fight e^{-1} steps cut in the rock, but of such size, and of so gentles acclivity, that they are practicable for elephants. The fort w however, commanded by two elevations at no great distance Below the town is a fine lake⁴ swarming with fish. The rajterritory of Chirkaree is estimated⁵ to "comprise 880^{*} squa

* This estimate includes the areas of the four outlying provinces Chirkaree, whose respective centres are in the following localities --

1st.	Lat.	24° 17'	-	3rd.	\mathbf{Lat}	24°	52'.
	Long.	79° 35'	,		Long.	79°	22'.
2nd.	Lat.	24 ° 22	,	4th.	Lat.	2 5°	10′
	Long	79° 10	<i>'</i> .		Long.	80°	15'
	-						350

6 D'Cruz, 45

EIC Me Doc.

E.I.C. Ms. Doc.

E.I.C. Ms. Doc.

² Garden, Tables of Routes, 74. ³ Mundy, Sketches, il. 122, 123.

⁴ Davidson, Travels, i. 26. ⁵ D'Cruz, Pol. Relations, 19.

les, and to contain 259 villages, with a population of 81,000 uls." The estimated annual revenue is 460,830 rupees.⁶ ⁶ E.I.C. M. Doc. ie rajah pays to the East-India Company an annual tribute Native States. '9,484 rupees, and maintains a force of 300 cavalry, thirty tillery, and 1,000 infantry. The Peishwa having by the eaty of Bassein,⁷ in 1803, ceded to the East-India Company 7 Treatnes with is sovereign claims over a portion of Bundelcund, within Calcutta, 1845, thich Chirkaree was comprised, the British government con- i 404. irmed in the raj Bikramajit, who then occupied it in right of ais descent from Chutt real, the founder of Boondela independence. Bikramajit died in 1834, and was succeeded by his illegitimate grandson Ruttun Singh, whose claim was recognised by the British authorities. The succession was disputed by Dewan Khait Sungh, the representative of a junior branch of the reagning family; * and his claim appears to have been well founded.⁸ His pretensions were, however, satisfied by a ⁸ Pol Disp. to grant in the first instance of 1,000 rupees per mensem, and India, dated 24 April, 1840 subsequently, in 184? by the raj of Jeitpore, + which was then bestowed on him the family is Hindoo, and clauss Rajpoot descent The practice of suttee has been abblished in The 'own of Chirkaree is in lat. 25° 24', long. Chirkaree. 79° 49'

CHIRRA POONJEE, in Eastern India, a town situate on the Cossya Hills, in lat. 25° 14', long. 91° 45'. It was formerly the site of a British sanatarium, which, after due experiments, proving unsuccessful, was abolished in 1834.1 The 'India Pol. Disp. station has an elevation of 4,200 feet² above the level of the sea. ¹⁹ Oct 1836. Its average temperature throughout the year is stated to be Beng. 1884, p. 25. twelve degrees of 1 hrenheit below that of the plains of Bengal, while during the hot months the difference increases to twenty degrees.

Beef and pork are produced on the hills, but grain of all kinds must be conveyed thither from the plains. The native fruits, including the orange and the pine-apple, are excellent and abundant. Coal exists in all parts of the hills, of superior quality and in profuse abundance The mines have been

Statistics of

1 India Pol. Disp. \$0 Oct, 1850. ¹ Id. 31 July, 1850.

^{*} Collateral succession is admitted by the British government in the states of Bundelcund 1

⁺ Khait Singh died in 1850, and there being no legitimate heir, the raj of Jeitpore lapsed¹ to the British government.

³ Bengal Marine Disp. 22 Oct 1845.

⁵ Journal, ut supra, 25.

1 E.I.C. Ms. Doc.

² Statistics of N.W. Prov. 51. E.I.C. Ms. Doc.

transferred³ by the government to lessees, who, how would appear to have exhibited no great amount of enterna " Id. 9 June, 1847. in the speculation." Iron-ore is equally abundant, and it is lieved that "works might be established in those hills form manufacture of iron and steel on a very extensive scale,"'a. under a favourable combination of circumstances.

> CHIRTAOL.¹ in the British district of Muzuffum w lieutenant-governorship of the North-West Provinces, a tr the chief place of the pergunnah of the same name, will population of 5,111.² Lat. 29° 33', long. 77° 39'.

> CHIRWAKKUM, in the British district of South Ar; presidency of Madras, a town on the route from Triching " to Arcot, 52 miles N. of the former. Lat. 11° 32', here 79° 3'.

CHIT, in the British distric of Agra, lieutenant. ver.

ship of the North-West Provinces, a town 17 miles SW a

Garden, Tables of Routes, 88.

the city of Agra. Lat. 26° 59', long 77° 54'. CHITEA, in the British district of Bareilly, lieutenatgovernorship of the North-West Provinces, a village on the route from Bateilly to Sectapore, and 37 miles SE of Lformer. The road in this part of the route is good; the mater open and level, in some parts cultivated, in others overrunt jungle. Lat. 28° 11', long. 80° 1',

CHITIALLA .-- A town in the native side of Hyderald

or dominions of the Nizam, distant SE. from Hyderabad &

Lat. 16° 38', long 79° 30'.

E.I.C Ms. Doc.

Garden, Tables of Routes, 50.

E.I.C. Ms. Doc.

miles.

CHITMAPOOR, in the British district of Mynpoone, lieutenant-governorship of the North-West Provinces, a vilke on the route from the cantonment of Allygurh to that of Mynpooree, and 20 miles N.W. of the latter. The road a this part of the route is rather good; the country is flat, open and but partially cultivated. Lat. 27° 24, long. 78° 52'.

CHITOR, in the territory of Cochin, a town the principal place of a subdivision of the country of the same name, distant from the city of Cochin, N.E., 62 miles. Lat. 10° 43', low. 76° 48'.

CHITRACOOTAM.-A town in the hill zemindarry of Joy-E.I.C. Ms. Doc. poor, in Orissa, under the political superintendence of the government of Madras, distant 25 miles S. from Jeypoor, and 80 miles N.W. from Vizianagrum. Lat. 18° 40', long 82° 24'

E.I.C. Ms. Doc.

CHITRAKOTE, or CHATARKOT,⁴ in the British district ¹ E.I.C. Ms Doc. f Banda, lieutenant-governorship of the North-West Proinces, a town on the river Paisuni, 50 miles S.E. of the town Though latterly scarcely noticed by any writer, it f Banda. 3 described by Tieffenthaler,² between seventy and eighty years ² Beschreibung go, as the resort of all India, being the residence of Rama 1. 176. nd his wife Sita, after they had left Ayodha.³ It is crowded with ³ Transacts Roy. emples and shrines of Rama and his brother Lakshmana. As. Soc. i 280the clear river Passuni bere expands into a small shallow lake, on Bundelkhand. nclosed by a bord or of matomry, having numerous ghats or lights of stairs, to give votaries access to the water, ablution n which is deemed to absolve from offences. Lat. 25° 12', ong. 80° 47'.

CHITRIYA .--- A 'own 16 the native state of Nepal, distant E.I.C. Ms Doc. E. from Khatmandoo 101 miles. Lat. 27° 32', long. 86° 56'.

CHITTA,1 in the British district of Jaunsar, lieutenant- 1 EIC Ms Doc. covernorship of the North-West Provinces, a village in the hilly tract on the right of the Juana, and four miles west of Skinner² describes it as situate in a most delight- ² Excursions in that river. ful country, and having to the north a sublime view of the The traveller states: - "We dol not long keep Himalaya. possession of so magnificent a prospect [of the Himalayas], but lost it in our passage through a thick and beautiful wood of pines, interspersed with the ri-bast and most various fruittrees. We seemed to have entered in enchanted garden, where the produce of Ib tope and Asia, muleed of every quarter of the world, was blended together. Apples, pears, and pomegranates; plantains, figs, and apprects; limes and citrons, walnut and mulberry trees, grew in the greatest quantity, and with the most luxurious huc" Chitiasis in lat. 30' 37', long 78° 2'.

CHITTAGONG .- One of the districts within the presidency of Bengal, bounded on the north by independent Tipperah; on the east by the Youmadoung range of mountains, separating it from Burmah; on the south by Arracan; and on the west by the Bay of Bengal.: It extends from lat. 20° 45' to 23° 25', and from long. $91^{\circ} 32'$ to 93° ; its length from north to south is 185 miles, and its extreme breadth 100; containing an area (irrespective of the elevated and woody tract on the eastern frontier, inhabited only by hill tribes) of 2,7171 square miles. I Survey Map of The mountainous tract is a portion of the great chain which, Chuttagong, 353 2 A

E.I C. Trigon.

India, 1 245, 246.

The outline of the seacoast, running from north-west to south-east, commences in lat. 22° 52', long. 91' 30', where the waters of the Brahmapootra are discharged into the Bay of Bengal. From this point it stratches south-east for fifty miles, to the mouth of the Kurrumfelee, or Chittagong river, three miles beyond which is the math of the Sungoo river. Continuing thence for ten miles, it passes eastward of Kootubdeea and Mascal islands, the first being low and woody, and the latter having some elevation- ³ South of these the coast-line proceeds to its termination of the entrance of the Naaf river, in latitude 20° 43', long. 92 23', its total length being 149 miles

CHITTAGONG. running from Assam southwards, extends to Cape Negrais, and attains in the Blue Mountain, on the frontier of Chittagong, an elevation of upwards of 8,000 feet above the level of the

sea² Its inhabitants are wild tribes, who have never submitted

to any government. It sends forth several rivers, the most

important of which is the Kurrumfoolce, which, taking a westerly direction, passes the town of Chittagong, or Islamabad, and

discharges itself into the Bay of Bengal.

Elephants abound in the (-) sts of Chittagong, and large numbers are annually caught f'- is use of government.⁴ The mode of catching them consistent surrounding a herd of these animals by a numerous body of bunters, and a barricade of trees being formed, with the adder on of a treach, a number of tame elephants are sept into the mode are, which is called a keddah, and the wild elephants are secured by ropes attached to the tame ones

In Arracan and some other districts, government claims the monopoly of catching the wild elephant, but doubts are entertained whether this right extends to the forests of Chittagong¹

Of agricultural products rice is the staple article; the other crops are sugar-cane, hemp, cats, tobacco, mustard, and betch nut. The total population of the district is returned at 1,000,000.

Towards the close of the sevent enth century, this distric was wrested from the rajah of Arracan by Aurungzebe⁶ an added to the imperial dominions. It was ceded to the Ea-t India Company by the nabob of Bengal in 1760, and confirme to them by the grant of Shah Alum, emperor of Delhi, in 176:

² Pemberton, Report on Eastern Fronticr, 3.

³ Horsburgh, East-India Directory, 11. S.

⁴ Bengal Mil. Disp. 7 March, 1845.

Id 18 April, 1852

⁶ Elph. Hist. of India, 553, Previous to the Burmese war of 1824, its cession was demanded by the king of Ava, on the ground of its being an ancient dependency of Arracan, then a portion of the Burmeso dominions.

CHITTAGONG, or ISLAMABAD.*-The principal place of the British district of the same name, situate on the river of the same name, about seven nules 1 from its mouth. It was 1 Horsburgh, formerly a place of considerable trade, and noted for its shipbuilding establishments. This, however, is no longer the case. Rice, the great article of export, is now sought in the ports of Arracan, where it is obtained at a cheaper rate; and large vessels have cease I to be built in its marine-yard, Moulmein having supplanted it in that respect.

A succession of - hall round hills, planted with coffee, peppervines, and ban boos, and summounted by the villas of the English residents, give to the surrounding country an interesting and romantic appearance. The climate is not considered healthy. Owing to the great extent of uncleared land, and the influence of the neighbouring mountains, continual fogs prevail during the rainy and the winter season, engendering ague and asthma; but during the hot months the air is cooler than that of Calcutta.² Lat. 22 20', long. 91° 54'.

CHITTAIR. A river rising within the presidency of Madras, in lat. 14°, long 78° 45', and, flowing in a north-easterly direction for seventy-five miles, through the British district of Cuddapah, falls into the Pennar in lat. 14° 26', loug. 79° 13'.

CHITTAPET. ... the British district of South Arcot, presi- E.I.C. Ms Doc. dency of Madras, a town on the route from Arcot to Cuddalore, 30 miles S. of the former. Lat. 12³⁰, long. 79° 25'.

CHITTAVAIL, in the British district of Cuddapah, presi- E.I.C. Ms. Doc. dency of Madras, a town situate 40 miles S.E. from Cuddapah, 46 miles S W. of Nellore. Lat. 14° 10', long. 79° 24'.

CHITTLEDROOG.1-A town with a fort, on the summit ' E.I.C. Ms. Doc. of one of a circular range of hills, inclosing a basin or plain ten miles² in length and four in breadth. The range is ² Buchanan, covered with small stunted trees and jungle. Chittledroog was Madras, through formerly a place of some strength, having made an obstinate, Mysore, Canara, and Malabar, though ineffectual resistance, to the power of Hyder Ali, by m. sso.

* The new name conferred upon the town when captured by Aurungzebe

East-India Direotory, in 5.

² Heber, Journal in India, i. 142.

2 1 2

CHITTOOR.

Sketches, n. 188.

4 Buchanan, ifi, \$40.

5 As Reg. 1809, p. 119,

' E.I C. Ms. Doc.

² Report on Med. Topography and Statistics of Centre Division of Madras Army, 46, 47.

^I Gazetteer, i. 407.

³ Wolks, Historical whom it was taken³ in 1779. The neighbouring country dry, yet very unhealthy, probably in consequence of theu quality of the water, which, moreover, is scarce in the dist: though the town has an abundant supply. The town, $* \mathfrak{p}_{+}^{\perp}$ is situate in the plain, at the foot of the rock on which their is built, is of considerable size, and so strongly fortified Hyder Ali as to be impregnable⁴ to native attack. Their was used by Tippoo as a state prison, in which, among mu, other captives, native and British, General Matthews was incu-A mutiny took place in 1809 among the Brux cerated. troops stationed in this place. Seizing the public treasure they deserted the post intrusted to their care, and marched s the direction of Seringapatam, to join the disaffected garia of that place, but were intercepted and completely routed by a detachment under Colonel Gib¹.⁵ Chittledroog is t¹* principal place of a division of the some name. Distant fue Seringapatam, N., 128 miles; Langature, N.W., 120; Bellay, S., 70; Mangalore, N.E., 141; Madras, N.W., 275. (Lt. 14° 14', long. 76° 27'.

CHITTOOR, in the British strict of Arest (northern division), presidency of Madras, a town with a fort, stute on the south side of the river Punn, a feeder of the Palar. The river during the monsoon² rains 15 to 1 bundred vards in which and then several tanks are replenished from it; but in the dy season the stream shrinks to a small regulet. The banks and

* The following is from Hamilton "-" Scarvely elevated above the pettah (town) is the lower fort, a separate inclosure, containing the former polygars' palace, now occupied by the British commandant; a reservoir, supplied from a magnificent tank above, with a perpetual trans of fine water, which it distributes to all parts of the town; a well, w bowly, and other ancient structures, besides the bungalows of the officen We ascend the droog (fort) from hence, under six successive gateways # different heights, and traversing an endless labyrinth of fortifications, all of solid masonry, winding irregularly up from rock to rock to the summit, guarding every accessible point, and forming inclosure within inclosure, in the usual style of the fortified rocks in the south of India, of which Chittledroog is probably the most elaborate specimen extant. The ascent is parily by steps, and partly by almost superficial notches cut in the steep and smooth surface of the rock, and scaled with great difficulty. The more exposed points are crowned with batteries, and the fort contains two beautiful tanks of water, various temples and other Hindu structures, and a deep magazine well sunk in the rock."

CHITTOR.

bed are in places slimy, as are the tanks, on the drying up of the water; offensive exhalations consequently arise from them, causing fevers, ague, dysentery, and other diseases. The fort is surrounded by a ditch, which is in a bad state; closely adjacent are other stagnant and offensive ditches, and ricefields extend up to the fort and town, the former of which is extremely dirty. It will be seen, therefore, that the sources of malaria are abundant, and especially when stimulated by such a degree of heat as sometimes prevails at Chittoor. The thermometer has occasionally been observed to reach 140° when exposed to the direct rays of the sun : the annual range in the shade, however, is from 56° to 100°. This place is the seat of a judicial establishment; and there is a jail, which appears to be well constructed and commodious. This station is within the centre division of the Madras army. Elevation above the sea 1,100 feet. Distance from Bangalore, E., 104 miles; Vellore, N., 20; Arcot, N.W., 28; Cuddalore, N.W., 112; Madras, W., 80. Lat. 13° 12′, long. 79° 9′.

CHITTOR, or CHITTORGURH, 1* in Rajpootana, in ! E.I.C. Ms. Doc. territory of Oodespoor or Mewar, an ancient town with fortress, formerly of great importance, but now much decayed. The site "is constitute constitute distance, by the ² Heber, Narrat.high rock on which the fortress stands, and which, from its scarped sides and the buildings scattered along its crest, sufficiently denotes its nature." The town is situate on the river Biruch or Beris, here traversed³ by a fine bridge of nine arches. ³ Heber, il. 57. that in the middle being semicircular, having four Gothic arches Jacquemont, Voyages, vi. 407. at each side. The rock on which the fortress is situate is completely isolated, and is three miles two furlongs in its greatest length,4 which is from SW. to N.E.; the greatest breadth 4 Tod, Annals of being about twelve hundred yards. The height above the base is estimated at about three hundred feet,⁵ though at the ⁵ Jacquemont, northern extremity it attains the height of four hundred. The sloping ground at its base is covered with woods, infested by tigers and other wild beasts. At the south-eastern extremity. the rock narrows to a point fortified by a huge bastion. The rock is scarped all round, to the depth of eighty⁶ or a hundred ⁶ Heber, ii. 58. feet from the foot of the rampart, a rather rude defence, 2 History of

* Chitor of Tassin, Chitoor of Briggs's Index; Chitur of the translators of Baber;¹ Chitore of Ali Mohammed Khan; Cheitore of Rennell.³ 357

of Journ. 11. 57.

Rajasthan, 11. 757.

v1. 407.

1 Mem 314, 337. Guzarat, translated by Bird, 109. ³ Mem of Map of Hindoostan, 158.

CHITTOR.

having semicylindrical bastions. The approach to the fortress is by a zigzag way, of very easy slope, and passing under seven gateways, the last or uppermost being very lofty, and of great architectural excellence. Within the inclosure of the fortress are several antique buildings; one of which, called Nolakha Bindar, is a small inner citadel, with massy and lofty walls and towers; another, a palace of the rana, is a plain building, but spacious, and in good taste, its crenated battlements having a fine effect. There are also two vast temples,7 dedicated to Krishna. Near those temples are two tanks or reservoirs, cath one hundred and twenty-five feet long, fifty wide, and fifty deep, constructed of large blocks of stone. On the crest of the hill is a large temple, dedicated to the destroying powers, having 8 Heber, n 60. the trident of Siva⁸ erected before the entrance The style of architecture is good, and the masonry excelent. The most remarkable building is the Kheerut Khumb, or Pillar of Victory, erected in 1439,9 to commemorate a victory gained over the combined armies of Malwa and Guzerat by Rana Khumbo, who reigned in Mewar from 1418 to 1468. It stands on a terrace forty-two feet square; is on hundred and twenty-two feet in height, and each of the four fires is, at the base, thirtyfive Teet in length. There are nine stories, and on the summit The whole is one mass of the most elaborate sculpa cupola. ture, executed in white marble, and representing various subjects of Hindoo mythology. About the centre of the hilltop 18 a curious Jain pillar, built in 896. According to native report, there are eighty-four cisterns within the fortress, but when Heber visited the place, in an unusually dry season, but twelve retained water. One of those is fed by a perennul spring At the south-western extremity of the hill on which the fort is built, but quite detached from it, is a small hill which would completely cover¹ an attacking force on that side from the fire of the garrison; and in this part the hill is easiest of access. Chittor was taken in 1303,² by Alauddin, the Patan monarch of Delhi, who, however, subsequently granted³ it to the nephew of the former ruler, on condition of his payment of tribute, and furnishing an armed contingent of 5,000 horse and 10,000 foot. Bahadur Shah, king of Guzerat, took it m 1533,4 but was soon after expelled by Humayon Padshah of Delhi, who reinstated⁵ the Rajpoot prince. It was taken by 358

7 Tod, n 760.

⁹ Prinsep, India Tables, n 109.

¹ Malcolm, Index to Map of Malwa, 80. ² Ferishta, i. 353.

³ Id. i. 863.

4 Id. i 76. Tod, Annals of Rajasthan, 1. 311. 5 Id 1. 313.

Akbar in 1567; the Rajpoots, when they considered 6 Tod i. 327, 329. umstances desperate, slaughtering their wives and 231. and rushing on the enemy, were almost to a man cut appears to have been subsequently recovered by the Mewar; but about 1676 surrendered⁸ to the forces of ⁷ Tod, i 355. * Id. 1. 381. It reverted to the Raipoots on the dismemberebe. the empire of Delhi, in the latter part of the eighteenth

Distance direct from Neemuch, N.W., 30 miles; abad, S., 100, Agra, S W., 270; Mhow, N.W., 175. ' 52', long 74° 4V.

[TRA,1 in the British district of Ramgurh, presidency 1 E.I.C. Ms. Doc. al, a town in a wild and hilly tract, overrun with forest According to a recent publication,² it is "a large ² Bengal and gle. but the country is altogether so thinky peopled and vol. ii. part 1. 223. hat it is a place of no importance in regard to trade or rce. Chittri is distant from Hazareebagh, N.W., 32 from Calcutta, N.W, by Hazareebagh, 250. Lat. 1, long. 2 12 3

ITTRAVUL -- A river rising in the eastern division ysore, in lat 35', long. 77° 54'. It flows first in a erly director twenty-two miles through Mysore, and through the British district of Bellary; then turning 1-east. it community its course for fifty miles through the icts of Beli und Cuddapah, and falls into the Pennar in 14° 47', lon : 7-° 45'.

HITTUNG, .: Sirhind, a small river or torrent, which & E.I.C. Ms. Doc. es off from the Sursooty about lat. 30° 15', long 77° 15', Journ. As. Soc. Beng 1838, p. 752 takes a south-west direction. It is important in an agri- -Edgworth, iral point of view, as a few miles west of Suffedun, and in cultural Account 29° 23', long . 3° 32', it is joined by the celebrated canal of of the Protected Sikh States. schah, the water of which it conveys westward to Hissar, thence proceeds in the same direction, "winding² among 2 Id. 1833, p. 106 sandhills of Bhikanir, or, more properly speaking, along -Colvin, on the Ancient Canals of northern boundary of the sandy desert," until it is lost in the Delhi Terriplains of Bhuttiana, about thirty-seven miles west of sar, its total length of course being about 150 miles. HITTUR.-See CHITOR.

HOBALINGAPOORAM, in the British district of EI.C. Ms. Doc. lura, presidency of Mådras, a town situate 29 miles S. of lura, 51 miles W. of Ramnad. Lat. 9° 30', long. 78° 9'.

Ferishta, n. 229,

Botanic and Agri-

tory.

CHO.

Lat. 30° 45', long. 71° 30'.

CHOBANA, in the Sinde Sagur Dooab division of t Punjab, a town situated 30 miles S.E. of Leia, 43 miles Nd

E L.C. Ms. Doc.

E.I.C Ms Doc. Heber, Journ m India, 1 851.

the town of Mooltan

² Garden, Tables of Routes, 29.

CHOBEE-KE-SERAL¹ in the British district of Futtal poor, lieutenant-governorship of the North-West Provinces small town on the route from Allahabad to the town of Futte poor, and 26 miles² S.E. of the latter. It has a bazaar, u! water from wells, and supplies, are abundant. There is god encamping-ground in a fine grove on the north-west of the town. The road in this part of the route is good in the dy season, but liable in many places to be laid under water during heavy rain. The country is level and cultivated. Lat 25 50, long. 81° 10'.

EIC Ms Doc. Lord Valentia, Travels, i 205.

1 E.I.C. Ms. Doc.

² Garden, Tables of Routes, 161, 163

Boileau, Rajwara, 146, 219

tenant-governorship of the North-West Previnces, a town on the route from the cantonment of Cawnpore to that of Futteb gurh, and 16 miles N.W. of the fermer There is a bazaar, and water and supplies are abundant. The road in this part of the route is good. Lat. 26° 37', long 80° 15'. CHOCHUKPOOR,¹ in the British district of Ghazeepoor,

CHOBIFOOR, in the British district of Cawnpore, lie.

lieutenant-governorship of the North-West Provinces, avillage on the left bank of the Ganges, 26 miles² S.W. of Ghazeeport cantonment by water, 10 by land; 625 N.W. of Calcutta by water, or 802 taking the Sunderbund channel. Lat. 25 30', long. 83° 23'.

CHODHON, in the Rajpoot state of Joudpore, a village on the route from the town of Joudpore to that of Ajmeer, and 27 miles E. of the former It contains 150, houses, three shops, and twenty wells, having good water at the depth of sixty-si feet. The road in this part of the route is indifferent, bung gravelly, occasionally encumbered with stones, and cut up by ravines. Lat. 26° 19', long. 73° 33'.

CHOGDA.-A town in the British district of Nuddea presidency of Bengal: it is situate on the left bank of the Hoogly river, 37 miles N. from Calcutta. This place was formerly elebrated for human sacrifices by drowning; it is still a famous place for burning the dead, and corpses are con veyed to it for that purpose from great distances.¹ Lat. 23⁵ long. 88° 30'.

¹ Calcutia Rev. E.I.C. Ms. Doc.

vi. 413.

CHOHAGAON .- A town in the native state of Nepal 360

distant. S.W. from Khatmandoo 20 miles. Lat. 27° 34', long. 85° 1'. CHOILNA.-A town in the peninsula of Kattywar, province E.I.C. Ms. Doc. of Guzerat, distant S. from Rajkote 90 miles. Lat. 21° 2', long. 70° 40'. CHOKA, in the British territory of Saugor and Nerbudda, E.I.C. Ms. Doc. lieutenant-governorship of the North-West Provinces, a town 20 miles S.W. from Saugor, 45 miles N.E. of Bhilsa. Lat. 23° 40′, long. 78° 31′. CHOKHUN, in the British district of Kumaon, lieutenant- E.I.C. Ms. Doc. governorship of the North-West Provinces, a town eight miles Lat. 29° 30'. S.E. of Almora, 62 miles N. of Pilleebheet. 'long. 79° 49'. CHOLAWARUM, in the British district of Masulipatam, E.I.C. M. Doc. presidency of Ma'ras, a town on the left back of the river Kistnah, 20 miles 5 W. of Masulipatam. Lat. 15° 59', long. 81°. CHOLUH, in the British district of Boolundshuhur, lieu-

tenant-governorship of the North-West Provinces, a village on the route from Ally glur cantonment to that of Delhi, and 37 miles¹ N.W. of the former. Supplies are scarce here, but 'Garden, Tables water may be had from wells. The road in this part of the route is good, the country open and partially cultivated. Lat. 28° 20', long 77° 50'.

CHOMOOA,¹ in the British district of Agra, lieutenant- ¹ E.I.C. Ms. Doc. governorship of the North-West Provinces, a village on the route from the city of Agra to that of Muttra, and 15 miles² ² Garden, Tables N.W. of the former The road in this part of the route is heavy and sandy, the country open and well cultivated. Lat. 27° 15′, long. 77° 54′.

CHONDA,¹ in the territory of Gwalior, a small town or 'E.I.C. Ms. Doc. village 18 miles N.W of the fort of Gwalior. This place and Maharajpoor were the two keys of the position of the Mahratta army in its engagement² with the British under Sir Hugh ² Further Papers Gough, on 29th of December, 1843. The Mahrattas, who respecting Gwaprobably mustered about 15,000 men, with a numerous and both Houses of well-appointed artillery, were attacked by the British, little 1844, pp. 158-165. inferior in number, and being driven from all points of their of British Empire position, fied to the fort of Gwalior, having lost fifty-six guns in India, vi. 507and all their ammunition-waggons. The British loss was 106

of Routes, 44.

of Routes, 14.

Parliament, April, 513,

killed, 684 wounded, and seven missing. Lat. 26 1. long. 78°.

CHONGBA PASS, in Bussahir, near the north-estimated boundary of the district of Koonawur, is over a ridge road on its eastern side with a gentle acclivity, formed of sandside and pebbles, like those of the seashore; and on its wester. sloping down to the left bank of the Lee, or river of Spin, b a surface of loose fragments of limestone. The river three from 120 to 130 feet broad, but in one place narrows to ninuttwo feet, and is at that point crossed by a sange or run wooden bridge. Elevation above the sea 11,900 feet.¹ L: 32°, long. 78° 37',

1 Lloyd and Gerard, Tours in Himalaya, u. 188. E.I.C Ms. Doc.

E.I.C. Ms. Doc.

Garden, Tables of Routes, 5.

CHOOHURPOOR, in the Bratish district of Allyghu, heutenant-governorship of the North-West Provinces, avilla on the route from the cantonment of Allyghur to that of Dda. and 11 miles N.W. of the former The road in this part of the route is in many places heavy and confined between duft 4 ridges of sand; the country open, with a sandy soil, particle cultivated. Lat. 28°, long. 78° 3'.

CHOOKANEEPARA, in the British district of Camrory, in Assam, presidency of Bengal, a town 34 miles S.E. & Goalpara, 45 miles S.W. of Gow hatty. Lat. 25° 52', long. 91° J

CHOOLERA, in the British district of Bareilly, heutenantgovernorship of the North-West Provinces, a village on the route from the city of Agra to Bare div, and 28 miles SW of It is situate in a well-watered, fertile, level, and the latter. well-cultivated country. Lat. 28° 13, 1mg. 79° 10'.

CHOOMBI.-A town in a slip of turnitory belonging to Thibet, lying between the north-western boundary of Bhotan and the eastern boundary of Sikhim, distant N.E. from Darjeeling 53 miles. Lat. 27° 30', long 89°.

E.I C. Ms. Doc.

¹ E.I.C. Ms. Doc.

CHOONAPANEE, in the British district of Kumeon, lieutenant-governorship of the North-West Provinces, a village and small military station on the route from Birm Deo guardhouse to Chumpawut, and four miles N.W. of the former Elevation above the sea 1,500 feet. Lat. 29° 8', long. 80° 9'.

CHOONGA.1-A village in Bahawulpore, on the route from Subzulcote to Shikarpoor, and 60 miles S.W. of the former It is situate on the east bank of a deep and extensive place. dund, or pool of water, replenished by the inundations of the 362

The road in this part of the route is free from jungle, Indus. and there is a good encan ping-ground. Choonga,² by the ² Correspondence draft treaty of November, 1842, was to have been transferred to Bahawulpore. Subsequently, the limits of the cession were altered, and the village was not included within them. Lat. 27° 48', long. 69° 4'.

CHOONHURUH.-See CHOOLEBA.

CHOORCHIN, 1 in the British district of Kumaon, lieute- 1 E.I.C. Ms. Doc. nant-governorship of the North-West Provinces, a haltingplace on the route, by the Unta Liura Pass, from Almorahfort to Hiundes, or South-Western Tibet, 156 miles² N.E. of ² Garden, Tables Almorah. It is situate at the northern extremity of the Unta Journ As. Soc. Dhura Pass, which traverses the ridge of the same name. The Beng. 1843, No. Unta Dhura ridge is about twenty-five miles north of the Weller, Trip to main range of the Hunalaya, in some measure parallel to it; the Buicha a and though of inferior height in some places, has an elevation of Passes. about 18,000 fect. There is encamping-ground on the bank of a stream, and a few stunted bushes yield a scanty supply of firewood. The Chine-e frontier is marked by a low wall, about a mile north of this made Elevation of encampment about 15,000 feet. Lat. CO 35', long. 80' 17'.

CHOOREEA, in the British district of Chota Nagpoor, EIC Ma. Doc. presidency of Bengul, a town three miles from the right bank of the river Dammoodah, 23 miles N.E. of Lohadugga. Lat. 23° 31', long. 85° 7'.

CHOORHA, in the British district of Bareilly, lieutenant- EIC Ms. Doc. governorship of the North-West Provinces, a village on the Garden, Tables of Routes, 98. route from the town of Bareilly to Scetapoor, and 18 miles E. of the former. The road in this part of the route is good; the country open, fertile, and cultivated. Lat. 25° 18', long. 79° 45'.

CHOORHUT,-A town in the rative state of Rewah or E.I.C. Ms. Doc. Baghelcund, distant E. from Rewah 23 miles. Lat. 24° 24'. long. 81° 45'.

CHOOROO, a town in the Rajpoot state of Beekar on the eastern frontier towards Shekhawuttee, lies on the route from Kanound to the town of Beekaneer, and 105 miles E. of the latter. It is situate on the eastern border of the desert, in a tract of extreme desolation. Elphinstone, who Account of visited it in 1808, thus describes its state at that time :--- "It Caubul, L &. is near a mile and a half round, without counting its large but

on Sinde, 443-507.

134, pp. 88, 97the Bulcha and

CHO.

mean suburbs; and though situate among naked sall. has a very handsome appearance. The bouses are all ten and both they and the walls of the town are built # kind of limestone of so pure a white that it gives mr great neatness to everything composed of it. It is, here soft, and crumbles into a white powder, mixed here and with shells. It is found in large beds in many parts d' desert. The chief of Chooroo is a dependant, rather the subject, of the rajah of Beekaneer." Chooroo was forme flourishing place, but at the time of the British missed Beekaneer in 1835, Boileau² found that its commerce had be lost, from causes which he does not distinctly specify in merchants had removed, its bazaars had become desolate a its fortifications had fallen to ruin. This state of things or excite no surprise, since Tod³ relates, that within a very el ³ Annals of Rajasthan, is. 190-194. period, commencing late in the last century and ending a in the present, the city was thrice an object of content. between hostile armies, having on each occasion fallen into:. hands of the assailants (in the first instance after a seguri six months); and in two instances at least, possibly m & having been heavily mulcted. Elphinstone considered it " second place in the state of Beekaneer, and Tod estimated ta number of its houses at 3,000.4 Lat. 28° 14', long. 75° 1'. 4 Ut supra, 197.

E I C. Ms. Doc.

2 Rajwarra, 10.

CHOPALLA, in the Peshawur division of the Punjab. town situated on the route from Jhelum to Pind Dadun Kha eight miles S.W. of the town of Jhelum. Lat. 32° 57', log 73° 30'.

E.I C. Ms. Doc.

CHOPRA, in the British district of Candeish, president of Bombay, a town about eight miles from the right bank d the river Taptee, 51 miles N.E. of Dhoolia. Lat. 21° 14 long. '75° 27'.

CHCERAKOT, in the British district of Gurwhal, lieute nant-governorship of the North-West Provinces, a town 3 Tilles S.E. from Streenuggur, 39 miles N.W. of Almora. La 29⁵⁵⁹, long, 79° 14'

CHOPAA TUCKEA, in the British district of Pancenst lieutenant-governership of the North-West Provinces, and lage on the route from the city of Delhi to Kurnoul, and 2 miles S.E. of the latter. The road in this part of the route is good. Lat. 29° 19', long. 77° ...

E.I C. Ms. Doc.

Garden, Tables of Routes, 143.

CHO.

CHORE, in the British province of Scinde, presidency of E.I.C. Ms. Doc. ombay, a town on the route from Hyderabad to Jessulmeer, 0 miles E. of the former. Lat. 25° 30', long. 69° 55'.

CHORLA, a small river of Sinde, rises in the Keertar E.I.C. Ms. Doc. ange of mountains, about lat. 25° 55', long. 67° 50'. It has a Lad. Map. Journ. As. Soc. course generally northerly of about thirty-five miles, and is 1840, p. 910-De la Hoste, Rep. on lost in the arid tract west of Schwan, in lat. 26° 20', long. the Country be-67° 45'. In the upper part of its course it is called the Mul- tween Kurrachee and Schwan. leeree, lower down, the Joorunb, and finally, the Chorla. It is dry for the greater part of the year, but water may be always obtained by digging in the bed.

CHORWAUR,¹* in the penunsula of Kattywar, province of ¹E.I.C. Ma. Doc. Guzerat, a town lying on the south-west coast, where the small river Vriddi falls into the Arabian Sea. It is stated² to contain ²Tod, Travels in Western India. 1,500 houses, but far from being fully inhabited. The people sss. are of various classes and castes,-Mussulmans, Banyas, Ahurs, and especially Rajpoots of the Jaitwa tribe, to which the rajah belongs. The Rappost whabitants are a fine athletic race, and though they were former'v addicted to piracy, they now follow honest and quiet occurations. Distance from Ahmedabad, S.W., 210 miles; Buroda, SW, 215. Lat. 21° 2', long. 70° 16'

CHOTA BHOWANTS, in the British district of Hurriana, BLC Ms. Doc. heutenant-governorship of the North-West Provinces, a village of Routes, 197. on the route from Hansee to Neemuch, and 11 miles S. of the Supplies and water are scarce. The road in this part former. of the route is good, the surrounding country open and uncultivated. Lat. 28° 56', long 76° 7'.

CHOTA BULLEAH, in the Billish & write of Mongheer, E.I.C. Ms. Doc. presidency of Bengal, a town on the oute from Mongheer to Chupra, 10 miles N.W. of the former. Lat. 25° 24', long. 86° 22'.

CHOTADEKOTE, in the Mooltan division of the Punjab, E.I.C. Ms. Doc. a town situated 10 miles from the west or right bank of the river Indus, 13 miles S. of the town of Dera Ghazee Khan. Lat. 29° 52', long. 70° 49'.

CHOTA KALLEE SIND .- The name of one of the

^{*} Churwar of Tassin. According to Tod,' the name "would imply the ' Travels in city of thieves ;" a title which he thinks " not unmerited," it having in Western Indue, \$56. past days been "a pirate's nest."

CHOTA NAGPORE.

principal feeders of the Chumbul. It rises in lat 22 long 76° 15', in the territory of Dewas, and, flowing a south-westerly direction for 104 miles through the territors of Dewas, Gwalior, Holkar's territory, and Jhalawur, falls a the Chumbul on the right side, in lat. 23° 59', long. 75° 33.

¹ E.I.C. Ms. Doc.

² Bengal Judicial Disp. 16 Sept. 1835.

³ Journ. Roy. As. Soc vill. 407. ⁴ Bengal and Agra Guide, 1841, vol. 11. part 1 pp. 224. ⁵ Transacts, of Med. and Phys. Soc. of Calcuita, 1826, p. 234 --Breton, Medical Topog of Ramguilf and Chota Nagpore.

⁶ Public Disp. to Bengal, dated
³ Jan 1845.
⁷ Bengal Public Disp. 3 Nov. 1852.

the Chumbul on the right side, in lat. 23° 59', long. 75° 33. CHOTA NAGPORE, or NAGPORE THE LINI-A British district of Bengal, under the control and may ment of an officer designated the Political Agent for the Sous west Frontier and Commissioner of Chota Nagpore, to who jurisdiction it was transferred in 1833,2 having previously bez part of the zillah of Ramgurh. It is bounded on the north by the British districts Palamow and Ramgurh; on the estithe British districts Pachete and Sughboom; on the south the British district of Singhboom and the native states of Ber. Gangpoor, and Jushpoor; on the west by the native stated Odespore and Sirgooja; and lies between lat 22° 28'-23° 40. long. 83° 54'-85° 56'. The area 18 5,308 square miles. The country is but very imperfectly known, and trustworthy notirespecting it are scanty.³ It is 1 presented ⁴ as for the **n** < part being a table-land, with an elevation of about 3,000 fer above the sea;⁵ but the surface andulates. Where any ha occur, the chain runs east and west; and, as fer as cal ascertained, they do not appear to have any great element. The north-eastern part of the district is drained by numer a tributaries of the Soobun Reeks, flowing to the south-east ad falling into the Bay of Bengal the south and west part: drained by the Coel and other tributaries of the Bytur. holding a course nearly south.

Much of this district, especially the hilly part, is overrun is jungle and forests, abounding in fine tunber, among which the sal (Shorea robusta) and teak are the best There are, bester the sissoo, various descriptions of palm, ebony, and may others. An experimental coffee-plantation⁶ was formed in the district by the British government in 1844, but was subquently disposed of to a native planter⁷

The wild animals are the gaour, a gigantic quadruped of the bovine family, the wild buffalo, nylgau (Antilope picts) various other kinds of antelopes, deer of several species, and

* Called Chota the "less," in contradistinction to the realm of the Boonsla, also bearing the name of Nagpore.

Of beasts of prey there are the lion, tiger, leopard, d hogs. eta or hunting leopard, bear, hyæna, wolf, jackal, fox, and The huge boa-constrictor is sometimes met with; id dog. d venomous snakes are common, as are scorpions, centides, and tarantulas. Bees are numerous, and the lac insect ounds in the jungles everywhere, producing the valuable dye id gum, which form considerable articles of commerce

The climate is little modified by the great general elevation The range of the thermometer in the plains the surface. may be said to be⁸ from 72° to 88° in the twenty-four hours * Breton, 258. uring the rainy season; from 78° to 98° in the hot season; nd from 66° to 32° in the cold season;" at which last time, in anuary, the thermometer has been known to fall to 28°. The ear⁹ is divided into the hot, ramy, and cold seasons. The first 9 Bengal and Agra s said to commence from about the 20th March ; the rains about Guide, 1841, vol. he 15th June: and the cold season about the 1st October.

The soil in the planes is in general remarkably fertile, consisting of a red loam, producing, when cultivated, abundant crops of wheat, barley rice, pulse, esculent vegetables, cotton, and sugar-cane.1 The uncultivated parts are overrun with a 'Journ Roy. As. coarse grass, used for thatching, and similar purposes.

Coal² is found in many situations in Chota Nagpore, but the ² Journ. As. Soc. veins are said to be deficient in thickness. It is conjectured Beng 1842, p. 738 that some better worth the cost of working might be dis- Coal-field, by covered; but the remotencess of good markets and the want of $E_{sq.}$ good roads would for some time preclude any extensive or certain demand for the commodity. Iron³ probably exists, but 3 Breton, 261. the district does not appear to be rich in mineral productions.

The commerce of Chota Nagpore is not extensive. Its secluded situation, and the difficulty of intercourse with marts of adequate demand, limit the traffic of the country within very narrow bounds; the exports are confined principally to lac. coarse silk, and gum-catechu, and the returns to culinary salt.

The population consists of various races, with scarcely any exception in a very low state of civilization. According to a recent work of respectable authority, "the impervious fastnesses4 of Chota Nagpore conceal many strange tribes, who, 4 Bengal and Agra even at this late era of Hindoo predominance, have not yet Guide, 1841, vol. 11, part 1. 225. become converts to the Brahminical doctrines, and are consequently classed by the priests as abominable. The Khetauri. 367

Soc. vni. 414.

James Homfray,

Keevi, and Dhangar, compose the bulk of the inhabitants; the last of whom are deemed impure, unconverted barbaricus There is also to be found in Chota Nagpore a large population of the Cole and Lurka Cole tribes, more especially in the pergunnah of Tamar and the tracts situated near the hills that separate it from Singhbhoom. The Tamar female Coles possess some wearing apparel; but those of the Lurka Coles go entirely naked, with the exception of a small piece of cloth They appear to be Hundoos, but of the most degraded casts."

The population has been estimated at 482,000,⁵ but the estimate includes the population of Palamow, which has an are equal to about three-fifths of that of Chota Nag₁, re. The Sudder station of the commussioner is at Kishenpore; the official station of the principal assistant is at Lohardugga, where, as at Kishenpore, there is a jarl for civil and criminal prisoners. The military⁶ head-quarters are at Dorunda, where is stationed the principal force of the Rangurh light infantry and four guns, together with two companies of local horse.

The principal routes are-1. From north to south, from Hazareebagh, through Kishenpore and Dorunda, to Sumbulpore. 2. From north-east to south-west, from Hazareebach, through Lohardugga, to the cro-of Nagpore.

In 1832 serious disturbances broke out in this district, and rapidly extended to the adjacent district of Palamow⁷ A state of complete disorganization ensued; and it was only by the employment of a strong military force, and after considerable resistance, that order was at length restored. The disturbed districts, previously parts of a collectorate under the ordinary regulations, were thereupon placed under a system of administration, which, judging from the results, is better suited to their condition; and thenceforward were tranquil.

CHOTA OODEPOOR.-See OODEPOOR.

CHOTA ORAMPAD, in the British district of Cuddapah presidency of Madras, a town on the route from Cuddapah i Madras, 41 miles S.E. of the former. Lat. 14°3', long 79°20

CHOTA SERYE,¹* in the territory of Gwahor, a village on the route from Agra to Gwalior fort, 40 miles² S. a former, 31 N.W. of latter. It is a small place, ill sup * Small caravanseray; from Chota, "small," and Serae, "canava

seray." It is called by Hunter 1 Choola-Seray, apparently erropeously.

⁵ Bengal and Agra Guide, 1841, vol. ii. part 1. 225.

⁶ Disposition of Bengal Army, 1851.

7 Bengal Judicial
Disp. 16 Sept.
1835.

E.I.C. Ms. Doc.

¹ E.I.C. Ms. Doc.

² Garden, Tables of Routes, 22.

¹ As. Res. vi. 14— Narrat. of Journ. Agra to Oujein.

CHO.

plied with water from one well, and has a mud fort at the head of deep ravines, extending north to the channel of the Chumbul. Lat. $26^{\circ} 37'$, long. $77^{\circ} 57'$.

CHOTEE, in the Mooltan division of the Punjab, a town E.I.C. Ms. Doc. situated 38 miles S.W. of Dera Ghazee Khan, 65 miles N. of the town of Mithun Kote. Lat. 29° 52′, long. 70° 19′.

CHOTEYLA,¹ in the peninsula of Kattywar, province of ¹ E.I.C. Ms. Doc. Guzerat, a town near the northern frontier. It is situate close to a mountain of considerable elevat on, denominated from the town, and is the principal place of a subdivision, having a population of 1,840 persons,² and paying a tribute of 252 ² Jacob, Report rupees to the British government. Distant from Ahmedabad, S.W, 100 miles; Buroda, W., 131; Bombay, N.W., 260. Lat. 22° 24', long. 71° 11'

CHOTUN -- A town in the Repport state of Joudpore, ELC. Ms. Doc. distant S.W. from Joudpore 141 miles. Lat. 25° 31', long. 71° 3'.

CHOUBEPOOR,¹ in the Britich district of Benares, lieu-¹EIC. Ms Doc. tenant-governorship (1) is North-West Provinces, a village on the route from the end of Benares to Ghazeepoor, 12 miles² Garden, Tables N. of the former, 34 NW. of the latter. Water is plentiful, and supplies may be had in abundance after due notice. The road in this part of the route is excellent, being laid down with much care. Lat. 25² 28', long. 83° 5'.

CHOUCHUCK, in the Baree Docab division of the Punjab, E.I.C. Ms. Doc. a town situated on the left bank of the river Ravee, 60 miles S.W. of the town of Lahore. Lat. 31°, long. 73° 28'.

CHOUDANS, in the British district of Kumaon, lieute- E.I.C. Ms Doc. nant-governorship of the North-West Provinces, a small Bhoti mahall or subdivision lying between the rivers Kalee (Eastern) and Dhoulee, and extending upwards from the bifurcation at their confluence. It is about twelve miles in length from north to south, and eight in breadth, and lies between lat. 29° 57'-30° S', long. 80° 37'-80° 47'; containing probably between eighty and ninety square miles of area, all consisting of lofty and steep mountains or rugged ravines, as it is situate among the summits of the main-chain of the Himalaya.

CHOUDHA.-See Chodhon.

CHOUDWAN, in the Damaun division of the Punjsb a B.I C. MS. DOC. town situated 49 miles S.W. of Dera Ismael Khan, 56 miles N.W. of the town of Leia. Lat. 31° 26', long. 70° 14'.

2

2в

369

⁴ E.I C. Ms. Doc. ⁹ Jacob, Report on Kattywar, 54. E I.C. Ms. Doc. ¹ E I C. Ms. Doc. ² Garden, Tables of Routes, 93. E.I C. Ms. Doc. È.I.C. Ms. Doc.

СНО.

E.I.C. Ms. Doc.

¹ E.I.C. Ms. Doc.

² Tod, Annals of Rajasthan, 1i 366, 432.

E I.C. Ms. Doc.

E.I.C. Ms. Doc.

¹ E I.C. Trigon. Surv. E.I.C. Ms Doc.

² Fraser, Tour m Himalaya, 132. Journ As Soc Beng. 1842, xxix. -Herbert, Mineralog. Surv. of Himalaya 3 As Res xiv. 822-Hodgson and Herbert, Trigon Survey of Himalaya. Journ. As. Soc. Beng 1842, cxlui. -Herbert, ut supra. Edinburgh Phil. Journ 1825, p. 252-Govan, on Physical Geog of Himalaya. ⁴ Royle, Botany of Himalaya, 21. 5 Govan, ut supra, 281.

¹ East-India Gazetteer, i. 415.

² E.I.C. Trigon. Surv. CHOUGUL.—A town in the native state of Cashner. dominions of Gholab Singh, 34 miles N.W. from Strike: and 111 miles N.E. from Jhelum. Lat. 34° 23', long. 74° 31 CHOUL.—See CHOWUL.

CHOUMOOH,¹* in the Rajpoot state of Jeypoor, at 18 miles N. of the city of Jeypore, the principal place d' zemindarry or fief estimated² to yield an annual revenue : 115,000 rupees. Lat. 27° 12', long 75° 50'.

CHOUNTERA, in the Peshawar division of the Punjah. town situated 26 miles N.W. of Kala Bagh, 70 miles SW d the town of Peshawur. Lat 33° 4', long. 71° 10'.

CHOUPUKHEEA, in the British district of Kumer lieutenant-governorship of the North-West Provinces, a villawith a temple and a small military station, five miles $E \in$ Petoragurh cantonment. Lat. 29° 35', long. 80° 20'

CHOUR,' a remarkable yeak on the northern boundary of Sirmoor, is the most elevated summit among the mounter, rising over Hindostan to the south of the Himalayas, with while range it is connected by a transverse ridge running neutr north and south a distance of almose fifty miles. It is us lie from a great distance, being markel by its peculiar form and its great elevation above the surrounding mountains, why. ramify from it in ridges in every d. ction² It is situate in the tract lying between the Giree + and the Tons ; and the stream which flow from its north-western, south-western, and southen declivities, are discharged into the former, those from other puts into the latter. Its summit is composed of a compact ad highly-crystallized granite,3 and where coated with earth prduces juniper-currants, rhododendrons, rhubarb,4 ferns, same frage, gentian, and a few other plants. From that fact it is plan the summit is below the limit of perpetual congelation, though snow⁵ remains in deep chasms throughout the year. On the northern and north-eastern declivities, deodars and other pase form dense forests, and attain a vast height and girth. The

* Chomu of Tassin.

+ Hamilton' erroneously states, that the streams "that flow from the northern and western exposures, proceed to the Sutuleje and Indus," we they are all turned from the valley² of the Sutluj by the rulge of Www, and the ranges connected with it, and are, without exception, discharged into the Tons and Giri, feeders of the Jumna.

south-western declivity is rocky, steep, and scant of vegetation. The Chour forms a striking object as seen from the plains of Sirhind,⁶ and affords a noble prospect from its summit. ⁶ Lloyd and "Nothing." observes Royle,⁷ " could be more magnificent than Himalaya, i 74. the view from this culminating point, having the plains of ⁷ Ut supra, 21. India indefinitely extended to the southward, and on the north the snowy peaks of the Himalaya towering even above this great height." Elevation above the sea 12,149 feet.⁸ Lat. ⁶ Hodgson and 30° 52', long. 77° 32'.

CHOURAR.-A petty district of Jareegah Rajpoots, in the north-western part of the province of Guzerat. During the rains, when the Runn fills, Chourar is almost an island. It lies between lat. 23° 35' and 23° 50', and long 70° 53' and 71° 11'; and is bounded on the nuth and south by the Runn; on the east by Warye; and on the west by Cutch. It is about twenty-five miles loss and seventeen broad. The country is flat and open. Sale is found in large quantities. The great road from Pallee and Hindostan, which is also the line of transit from all ; its of Northern Guzerat to the Mandavie Bunder and the whole c: Cutch, passes through this district. The population mounts to about 2,500 The chiefs entertain twenty-five sold ors for their own protection, but, like the. neighbouring districts, look for support from foreign invasion to the British governme.iv. The revenue- average about 9,000 rupees per annum. Chourar pays no tribute to any government.

The connection of Chouser with the British government first took place in 1819, a, on the expulsion by the latter of Further engagements were the marauders from Guzerat. entered into in 1826. In its internal affairs no interference is exercised by the protecting power.

CHOURASS,¹ in the district of Pertabgurh, territory of 'ELC. Ms Doc. Oude, a town 13 miles W of the town of Pertabgurh, 85 S.E. of Lucknow. Butter² estimates the population at 4,000, all ² Topography of Oudh, 120. Hindoos and cultivators. Lat. 25° 56', long 81° 47'.

CHOUSALLA .-- A town in the native state of Hyderabad, EIC Ms Doc. or dominions of the Nizam, distant S. from Jaulnah 80 miles. Lat 18° 42', long. 75° 46'.

CHOUTHKA BURWARA .-- A town in the Rajpoot state E.I C Ma. Doc. of Jeypoor, 65 miles S.E. from Jeypoor, and 22 miles S.E. from Tonk. Lat. 26° 3', long. 76° 19'.

2 B 2

Gerard, Tours in

Herbert, ut supra

371

СНО.

E.I.C. Ms. Doc. CHOWBEESA, i.t the British territory of Saugor and Ma budda, lieutonant-governorship of the North-West Promes a town on the left, bank of the Nerbudda river, 58 miles K-Jubbulpore. Lat. 23°, long 80° 55'.

> CHOWDHERA, in the British district of Boolundshub lientenant-governorship of the North-West Provinces, $a_V'_{-}$, on the route from Allygurh cantonment to that of Morada and 18 miles¹ N of the former. The road in this part of t route is good, the country open and partially cultivated. In 28° 9', long. 78° 14'.

E.I.C. Ms Doc.

¹ Garden, Tables

of Routes, 47.

CHOWGONG —A town in the British district of R. shaye, presidency of Bengal, 16 miles N.E. of Natore. La 24° 33', long. 89° 12'.

¹ E I C. Ms. Doc.

² Garden, Tables of Routes, 34.

¹ E.I.C. Ms. Doc.

⁹ Prinsep, Steam Navigation in British India, 48.

¹ E.I.C. Ms. Doc.

² Buchanan, Narr. of Journ. from Madras, through Mysore, Canara, and Malabar, ii. 893.

E.I C. Ms. Doc.

CHOWHAREE,¹ in the British district of Allahabad, lest tenant-governorship of the North-Weyt Provinces, a village of the route by the Kutra Pass from $\lambda^{(1)}$ thabad to Rewa, and 3° miles² S.E. of the former city $\frac{1}{2}$ is road in this part of ψ_{0} route is rather good; the count nevel, well cultivated, at studded with small villages. Let 27° 9', long. 82° 14'.

CHOWKA,¹ a tributary of th great tiver Ghoghra rise in the British district of Bareilly about lat. 28° 59, long 80°4 It takes a south-easter'y direction through the districts (Bareilly and Shahichanpore, and at the distance of forty mile from the source, and in lat. 28° 13', long. 80° 15', it on the left side is joined by an offset from the river Ghoghra. At the distance of 100 miles lower down, it, in lat 27° 41', long. 81°7. receives on the right side the Woel or Ool, a river of smaller size. Continuing a south-easterly course for about forty min. farther, it falls into the Ghoghra on the right side, in lat 27 9, long. 81° 30'. It is navigable² throughout the year. Buchanan signifies this river by the Bhakosa, which he mentions falls unter the Ghoghra about forty miles below the confluence of the Setiganga.

CHOWKAAD,¹ or CHAUGAT, in the British district of Malabar, presidency of Madras, a town² on an inlet of the Arabian Sea, communicating with the estuary of a considerable stream descending from the Western Ghats. Distance from Chattwye or Chitwa, N., three miles; Callicut, S.E., 51. Lat. 10° 35', long. 76° 6'

CHOWKY.—A town in the native state of Berar, or tern-

tory of the rajah of Nagpore, distant N. from Nagpore 82 miles. Lat. 22° 12', long. 78° 31'.

CHOWMIIAN, in the British district of Muttra, lieute- 'E.I.C. Ms. Doc. nant-governorship of the North-West Provinces, a village on the route from Muttra cantonment to Delhi, and 13 miles² ² Garden, Tables of Routes, 148. N.W. of the former. The road in this part of the route is rather heavy. Lat. 27° 37', long. 77° 39'.

CHOWNDIA, in the Rajpoot state of Joudpore, a village Bosleau Rajwara, containing thirty houses, on the route from the town of Joudpore to that of Ajmere, and 36 miles N.W. of the latter. The road in this part of the route is indifferent. Lat. 26° 34'. long. 74° 15'.

CHOWREGURH, 1* in the Fritish territory of Saugor 1 E LC Ms. Doc. and Nerbudda, under the su eric indence of the lieutenantgovernor of the North-West Fravinces, a fort among the Mahadeo Mountains. During the great Mahratta war in 1818, it was held by a garrison for the rajah of Berar or Nagpore, and evacuated on the approach of a British detachment, which took possession² of it. In the same year it was ceded, with the ² Blacker, Mem. rest of the Saugor and Nerbudda territory, to the British British Army in India, 343. government by the treaty of Nagpore. In the close of the same year, a party of 2,000 Gonds attempted to retake it.3 * 14. 395. The garrison consisted of only thirty men, + commanded by a native officer. But these, man funn z a good countenance, deterred the besiegers from an a-sault by the constant fire of their guns, until a relief oppeared, when the enemy were repulsed with great slaughter. Distant E.W. from Jubbulpore 70 miles. Lat. 22° 45', long 79.

CHOWRYE .- A town in the native state of Berar, or E.I.C. Ms. Doc. territory of the rajah of Nagpore, distant N. from Nagpore 60 miles. Lat 22° 3', long. 79° 16'.

CHOWSA,¹ or CHOUNSA, in the British district of JE.I.C. Ms. Doc. Shahabad, presidency of Bengal, a town on the right bank of the Ganges, at the confluence of the Kurumnassa. Heber describes² it as "a large town, with some neat mosques and ² Narrat of It, however, appears to be at present the remains of a fort." in a ruinous³ state. Here, in 1539, the fate of the empire was Impressions,

* Chauragarh of Tassin

373

of Operations of

149, 219.

Journ 1 258, ³ Bacon, First i. 309.

⁺ The great unhealthiness' of the air caused the place to be occupied by 1 prinsep, Trans. in India, 11. 317. so small a number of troops.

decided in a battle between* Humaion, the padshah of Del. and his Afghan rival Sheer Shah. Nearly the whole of we army of Humaion was driven into the river and drowned, at Humaion himself was saved from the same fate by forway upon a water-bag, which had been inflated for the purper of one of the fugitives. Baber⁴ mentions that he visited Chows. Distant N.W. from Calcutta 574 miles by the river's⁵ course, 399 by land, via Sasseram and Buxar. Lat. 25° 27', long \$3' is

4 Memours, 408.

⁵ Garden, Table8 of Routes, 161.

E.I.C. Ms. Doc.

CHOWUL, or CHOUL, in the British district of Tanah presidency of Bombay, a town and seaport of the Norther. Concan, 23 miles S. of Bombay Lat. 18° 34', long 72° 59'

CHOYAH NUDDEE.—A river of Sirhind, rising in lat 80° 48', long. 76° 50', and, flewing in a south-westerly direct a for twenty miles through the British district of Umballa, and seventy miles through the 1. we territories of Patialah and Nabha, becomes absorbed in Fatialah, about lat. 30° 4', kng 75° 50'.

E I.C. Ms Doc.

² Garden, Tables of Routes, 56.

E.I C. Ms. Doc.

1 E I.C. Ms. Doc.

² Garden, Tables of Routes, 157,

von Hindustan,

CHRYAKOT, or CHERIAKOT,¹ in the British district of Azimgurh, heutenant-governot-hip of the North-West Provinces, the principal place of the pergramah of the same name, is on the route from the town of Azimgurh to that of Ghazepoor, 20 miles² S E. of the former, 24 N.W. of the latter, 5 N.E. of Benares, and in lat. 25' 53' long 83° 24'.

CHUASI.—A town in the Fans-Sutley hill state of Suklet. 28 miles SE from Sukhet, and 20 miles N.E from Smid. Lat. 31° 23', long 77° 20'

CHUBRAMOW,¹ in the l'entrsh district of Furrickabal, the principal place of the pergermah of the same name, a large straggling town on the trunk read from Calcutta to Della, and 18 miles² S.W. of Futtehghur. Supplies are abundant here It is mentioned by Tieffenthaler³ under the name of Zebrama, and probably in the Ayeen Akbery under the name of Clupton mow. Lat. 27° 9', long 79° 32'.

¹ Chronolog, Retrospect, iii. 771.

² 11 117.

168. ³ Beschreibung

1. 119.

³ Hist of Bengal, 124. * In Abul Fazl's account, quoted by Price,¹ the locality of Yebra's (obviously Chousa) is stated to be near the bank of the Kurunnass, is the right or south bank of the Ganges. Abul Fazl spells the name of the list Jousah Ferishta,² mistaking the name of the place for that of the new states that the battle was fought on the banks of the Jowsa Steward' however, mentions correctly Sheer Shah, as "having thrown up introve ments on the banks of the Currunnassa river, at a place called Chowar"

CHUCH, an extensive plain to the east of Attock, and, from its proximity to that place, sometimes called the Plain of Attock. Its entruit from east to west 1. according to Vigne, 1 1 II. 189. twenty miles, and from north to south about fifteen miles. Everywhere occur rounded boulders of grante, borne to their present places 'n the furious mundations of the Indus. Its centre is in lat 2.8 50', long. 72° 25'.

CHUCK, as the British province of Seinde, presidency of B.I.C. Ms. Doc. Bombay, a town in the left bank of the Indus, 29 miles W. of Subzulcote. Lan 25° 15', long. 69° 30'.

CHUCKEREE -A town in the Brit district of Chitta- B.I C. Ms. Doc. gong, presidency of Bengal, 49 miles S. of (hittagong. Lat. 21° 42′, long. 92° 10

CHUCKURDL "OOR .- A town in the British district of E.I.C Ms. Doc. Singboom, on the south-west frontier of Bergal, 20 miles N.W. from Chaibassa, and 69 miles S.E. from Lohadugga. Lat. 22° 41', long. 85° 28'.

CHUCKWADEE --- A town in the British district of E.I.C Me Doc. Ramgurh, presidency o' Beng d, 70 miles N.E. of Hazareebagh. Lat. 21° 20', long 86° 25'.

CHUHKOWAL, in the Peshawar dansion of the Punjab, a ELC. Ms Doc. town situated on the route from Attock to Pind Dadun Khan, * 60 nides S of the town of Attock, Lar 33° 3', long. 12, 37'.

CHUKA .- A town in the native star of Bhotan, distant E. E.IC Ms. Doc. from Darjeeling 68 nules. I at. 27° 3' 1 mg '9° 23'.

CHUKDEHA,1 in the British district of Allahabad, lieu- 1 E I.C. Ms. Doc. tenant-governorship of the North-West Provinces, a village on the route by the Kuira Pass from Allahabad to Rewa, and 37 miles² S.E. of the former city. The road in this part of the ² Garden, Tables route is rather good; the country level well cultivated, and studded with small villages. Lat 25° 11, long. 82° 11'.

CHUKHER ., in the British deniet of Futtehpoor, 'E.I.C. Ms. Doc. lieutenant-governorship of the North-West Provinces, a village on the route from Calpee to the town of Luttehpoor, and seven² ² Garden, Tables miles N.W. of the latter The road in this part is good, the country level and partially cultivated. Lat 25° 59', long. 80° 43'.

CHUKSANA,¹ in the native state of Bhurtpore, a village ¹ E.I.C. Ms. Doc. on the route from Agra to the city of Bhurtpore, 23 miles² 2 Garden, Tables W. of the former, 11 E. of the latter. Water is obtainable of Routes, 6. from wells, and supplies may be had. Lat. 27° 11', long. 77° 43'.

of Routes, 34.

of Routes, 31.

375

CHU.

E I.C. Ms. Doc.

1 E.I.C. Ms. Doc.

² Garden, Tables of Routes, 110. ³ Statistical Papers, 83.

1 E.I.C. Ms. Doc.

² Garden, Tables of Routes, 15.

E I C. Ms. Doc.

Garden, Tables of Routes, 83.

٠

E I.C Ms. Doc.

¹ E.I.C Ms Doc. EIC Trigon. Surv.

² As. Res xiv 533 --Hodgson and Herbert, Trigon, Surv. of Hinnalaya. E I.C. Ms Doc (E.I C Trigon, Surv. CHUKUN, in the British district of Poonah, presidency of Bombay, a town on the route from Poonah to Narrayungaum, 20 miles N. of the former. Lat 18° 48', long 73° 51'.

CHUKURPOOR,¹ in the British district of Cawnore, lieutenant-governor-hip of the North-West Provinces, a village on the route from Ca¹pee to the cantonment of Cawnore, and 12 miles² W. of the latter. The road from Cawnore to Calpee is macadamized⁸ throughout, and the country is well-cultuated. Lat. 26° 26', long. 80° 15'.

CHULERA.-See CHILLERA.

CHULEYSUR,¹ in the British disturct of Agra, a village on the route from the city of Agra to Mynpoorce, and such miles² N.E. of the former. The road in this part of the route is heavy in some parts, though generally good; the country partially culturated. Lat. 27° 18', long 78° 10'.

CHULGULLY.—.' town in the native state of Survey, 23 nules N.E. from Surgeojah, and 51 miles S.W. from Palamow. Lat. 23° 20', lorg 83° 28'.

CHUMALARI —A lofty peak in the snowy range of the Himalayas, having an elevation of 23,929 feet. Dista t N L from Darjeeling 80 miles. Lat 27° 49', long. 80° 10

CHUMARPOORA, in the British district of Mora bod, heutenant-governorship of the North-West Provinces, a varge on the route from Barelly to Delhi, and 12 miles Ward the former. The road in this part of the route is good, the country open, with considerable cultivation, but in some places overrun with jungle. Lat $28^{\circ} 27'$, long 78 52'.

CHUMATANG.—A town in the native state of Cashmere, or dominions of Gholab Singh, 205 miles S I. from Sirnagur, and 173 miles N.E. from Simla Lat. 33° 20′, long 75° 27′.

CHUMBA,¹ Gurwhal, a summit in the ridge stretching from Surkanda to the right bank of the Bhagcrettee, as the Ganges is called in the upper part of its course. During the time the Goorkahs occupied the country, 1,000 of their troops held the stockade constructed here. It was a secondary station in the trigonometrical survey of the Humalaya. Elevation above the sea 5,567 feet.² Lat. 30° 20', long. 78° 28'.

CHUMBAGURH, in the Cis-Sutlej hill state of Hindoor, a fort on the steep ridge which, rising over the left bank of the Sutlej, is continued in a south-east direction to Ramgurh, and

J76

ins the Sub-Himalaya. Elevation above the sea 4,400 feet. at. 31° 13', long. 76° 48'.

CHUMBALLA.-- A strong stockade situate on the Arracan E.I.C. Ms. 10c. iver, about 16 miles S. of the town of Arracan. The fortifiation formed an object of contest during the Burmese war in Hayes, Secretary .825. Lat. 20° 28', long. 93° 29'.

CHUMBELA, or CHUMBLA.¹-A river rising in the Vindhya Mountains, near the town of Dhar,² and in lat. 2 Tod, Annals of 22° 40', long. 75° 14'. It holds a northerly course of about Regesthan, 1. 16. seventy miles, in some degree parallel with the Chumbul, into which it falls on the left side, in lat. 23° 21', long. 75° 28'. It is confounded by Ritter³ with the Chambul.

CHUMBUL RIVER,1* a considerable tributary of the 'E.I.C. Ms. Doc. Jumna, rises in Malwa, in lat. 22° 26', long. 75° 45', about eight or nine miles south-west of the British station of Mhow, the elevation of which above the sea is 2,019 feet.² The source ² Dangerfield, in is four miles south-east of the tern of Hasulpoor,3 and two Append. ii. to Malcolm's Cenmiles west of Burgoonda. at 1 on the north side of the line of trai India, ii. 849; waterheads which determine the flow of the streams rising on Malcolm's Map of that side towards the Jumna, those rising on the south side Malwa, 84, 85. Ayeen Akbery, taking their courses to the river Nerbudda. The cluster of a. 44. summits of the Vindhya rage, amidst which the Chumbul n of Janapava.4 Malcolm con- 4 Tod, Annals of rises, has the local appell siders this merely the normal source, observing, "This part of the river is dry in the '. ' season, during which it owes its but for a very short distance as the Chumbul, where crossed by the route from Plow to Dhar, at Achana Munana Ghat, about fifteen miles from its source, is sixty yards wide, with steep banks, small stream throughout the year, and sandy bottom, according to Garden,⁵ who is likely to be correctly "Tables of Routes. Flowing northerly, it, after a course of about informed. eighty miles, receives on the left side, and in lat. 23° 24', long. 75° 28', the Chambela,⁶ or Chumbla, a river of nearly equal Tod, Annals of

* Thus noticed by Wilford '---" The next is the Charmmanwati, or, abounding with hides; it is often mentioned in the Puranas, and is also called Charmmabala and Sivanada, in the spoken dialects, Chambal and Seonad. It is sometimes represented as reddened with the blood of the hides put to steep in its water." According to Tod,2 "Chirmitti, the 2 Annals of classic name of the Chumbul "

Letter from Commodore of Com.-in-Chief. Wilson, Burmese War. ¹ E I.C. Ms. Doc.

⁸ Erdkunde, vi.

749.

and Index to

Rajasthan, I. 16.

240, 255 ⁶ Malcolm, Index to Map of Malwa, 85 Rajasthan, 1. 16.

¹ As Res. xiv. 407 -On the Ancient Geography of India.

Rajasthan, 11, 713.

CHUMBUL RIVER.

length and size with itself, and which holds like it a northerly course. About ten miles below it, on the same side, Chumbul receives the river Waugeri, flowing from the southwest. At the town of Tal, fifteen miles lower down, the nur turns to the north-west, and five or six miles farther, received on the left side the Molance, a tributary of greater event of course than that of the Wageri. Thence winding w. b a strongly-marked detour round the fortress of Nagutwara a flows to the south-east for ten miles, at which distance # turns to the north-c.st, and on the right side, fifteen miles lower down, receives the Seepra, a stream like itself flow : from the Vindhya range, and little inferior in length of come or volume of water. The Chumbul, eight miles below the confluence of the Secpra, receives,⁸ also on the right side, i's Chota Kallee Sind, so called in contradistinction to a ma considerable river, the Kah Sindh, holding its course faither From the confluence of the Chota Sind, the Church. east. takes a north westerly course, and, twenty miles farther, a receives on the left side the bow, and on the same side, five miles forther down, the Savie, both inconsiderable streams. Thence turning to the north-east, it finds its way through the gorges of the Mokundara range to the more depressed tract of Harouti Previously to entering this rugged tract, it is crossed" at the Gujrut Ghat, on the rowe from Neemuch to the Mohandara Pass. It is there " fordable after the first of November, and during the rams there is a ferry-boat in attendance. The banks of the river are steep, and its bed of rock and lase stones." At the entrance into the chivated tract or irregular plateau of Mokundara, it is stated by Tod,¹ on hearsay report, to be seventy yards wide, and confined between cliffs perfectly About forty miles farther down, and two perpendicular. hundred and nine from the source of the river, which still holds a course either northerly or north-easterly, the stram expands* to a lake, from the other extremity of which it flows through a deep and narrow channel in the rock The scene is thus described by Tod.²- ' Nothing seemed to disturb the unruffled surface of the lake until we approached the point of outlet, and beheld the deep bed which the river has cus

7 Malcolm, MS. Map of Central India.

⁶ Malcolm, ut supra, 169. Tod, Ann. Raj. i. 16.

⁹ Garden, Tables of Routes, 285, 286.

1 Ut supra, il. 651.

¹ 11. 714.

⁸ Ibid, 714.

^{*} Styled by Tod,¹ with striking want of precision, " a lake of while dimensions,"

CHU.

CHUNDOUR, in the British district of Goruckpoor, lieu- EI.C. Ms. Doc. tenant-governorship of the North-West Provinces, a town 14 miles N. of Goruckpoor. Lat. 26° 54'. long. 83° 25'

CHUNDOWSEE,1 in the British district of Moradabad, IEIC Ms Doc. lieutenant-governorship of the North-West Provinces, a town Garden, Tables on the route from Bareilly to Delhi, and 45 miles W. of the former. It is of considerable size, has a bazaar, and is surrounded by a low mud wall Water and supplies are abundant. The surrounding country is open, and in some places cultivated, in others overrun with jungle. Population 20,921 2 The road in this , art of the route is good. Lat ' Statistics of N W Prov. 79. 28° 27', long. 78° 50'

CHUNDRATHLIT BERIKOT A town in the native E.I.O Ms Doc. state of Negal, 212 rules NW for Khatmandoo, and 136 miles N from Lucknow Lat. 28° 17, long 81° 31'

CHUNDRAGOONDA - A town in the native state of EIC Ms Doc. Hyderabad, or dominious of the Ariam, instant E from Hyderabad 144 miles Lat 17° 24' lour 80° 40'

CHUNDRAWUL' - A pree rising in B ridele rad,2 in lat 1 EIC Ms. Doc 25° 18', long 7° 53. It holds a course generally north- 2 Transacts Roy As Soc 1 273casterly for about suity nules, and falls into the river Cane on Frankan, Mem. of Bundelcund. the left side, in las 25° 45', long 80' 29

CHUNDROW FEE on the Prins district of B nares, FEIC. Ms. Doc. lieutenant-governo shop of " North-West Produces, " town on the left bank of the tag - two miles > of the confluence of the Goomtoo, 643 r best ? W of Coundta by water, or 2 Garden, Tables 825 taking the Sunderbund passage; 10 5 E, or lower down of Routes, 161, the stream, than the city of Genere- Lat 25° 29'. long. 83° 6'.

CHUNDUNNUGGUR - A to A of the Boutsch district of EIC Ms Doc. Cuttack, presidency of Bengal, 53 mil E of Cuttack Lat 20° 34', long 86° 44'.

CHUNDUNPOOR -A town in the native state of Oude, EIC MS Doc. distant N from Oude 70 miles. Lat 27° 48', long 82° 3'.

CHUNDUNPOOR -See CHANDPOOR.

CHUNDURGOOTY DROOG -A town in the native EIC. Ms Doc. state of Mysore, under the administration and control of the government of India, distant N. from Bedenore 44 miles. Lat. 14° 27', long. 75° 1'

CHUNDWUK,¹ in the British district of Jounpoor, ¹ E.I.C. Ms. Doc. 2 c 2 387

CHUMBUL RIVER.

⁹ Tod, Travels in Western India, 24.

1 Garden, 298.

² As. Res. vi 14 — Hunter, ut supra. Garden, ut supra, 22. ³ Hunter, ut supra, 15.

⁴ Sleeman, Rambles and Recollections, n. 15.

⁵ Thorn, Mem. of War in Hindostan, 466, 468.

6 Garden, 157.

7 Jacquemont,
Voyages, 11. 480.
8 First Impressions, 11. 391.

Chumbul, hitherto northerly, turns north-east, and * miles farther down receives on the left side its g. tributary, the Banas, which, rising⁹ in the Aravull drains or fertilizes a large portion of Raipootana. The bul, after this junction, is a great river, probably in fer. fordable; and continuing a north-easterly course forty-file. farther down, it is crossed¹ by a ferry on the route from ¹ serabad to Gwalior. Continuing to flow in the same Lit about fifty-five miles further it passes by the city of Dhd . situate on its north-western or left bank, where it is so der to be passable by ferry² only, yet fordable at Khitora, at four miles higher up, though there three-quarters of se broad in the dry season. "In the rainy season," when. channel is full, the prospect of such a body of running wa bounded by hills, which rise in a variety of fantastic sha forms a landscape peculiarly nite. sting."

At Dholpore the Chumbul 13 a beautiful clear stree flowing gently over a bed of time sand. In $t \ge close$ of L_{T} 1805, it was forded in this value, probably as Khetri, by British army under General Lake Larching from Blutty to Gwalior, and on that occer on the approach is to the star were found so difficult,⁵ that to was necessary to make a m for the passage of the trops, who amounted to 30, fighting men. About forty-five mins below this citwitt a south-easterly direction, and forty - ree males lower down. the vicinity of Birgowah, on the roath om Etawah to Guale is crossed ⁶ by ferry; but is fordable for elephants and or a in December. Continuing in a south-casterly course for that five miles, it falls into the Jumna on the right side, is k 26° 30', long. 79° 19'. Its total length of course by the winda of the stream is 570 miles, described in a form nearly s. circular; the diameter being about 330 miles, from the sour near Mhow to the mouth, forty miles below Etawah in average volume of water is said to be so considerable, that a its junction with the Jumna the Chumbul has been know. when flooded, to raise 7 the united stream seven or eight 6. in twelve hours. Bacon,⁸ however, who saw the Chumbul. the end of December, and during the dry season, states it that to have but a small volume of water. It does not appear a be used for navigation, which is probably incompatible with

380

CHU.

ie average * declivity of its bed, amounting to nearly two et and a half per mile, and still more so with the general ugged and rocky character of its channel. In the early wars vaged by the Mogul dynasty of Delhi for the establishment or extension of their power, it seems to have been an important military frontier, and is repeatedly mentioned by Baber.⁹

CHUMKOOR,¹ in Sirhind, a village on the route from 'EIC. Trigon. Ropur to Lodiana, and seven miles S.W. of the former place. It is situate on the western brow of a high bank,² formerly ² Journ. As. Soc. apparently the left bank of the Sutlej, which now flows four miles farther north. The tract inter ening between the village count of Wade's and the river is level, low, much intersected by watercourses, sutter. and in consequence always moist, and covered with luxuriant grass and jungle; but, in consequence of want of cultivation, other supplies are scarve.³ Lat. 30° 54', long. 76° 30'.

CHUMMOO, in Raipoot state of Joudpore, a village 1d. ered. 299. on the route from Poin arn to the town of Joudpore, and 46 miles N.W. of the latter It is supplied with water from a well 150 feet deep. I · 26 40', long. 72° 42'.

CHUMMOOREA. I. tl. British district of Camroop, in E.I.C. M. Doc. Assam, presidency of my a town 39 miles E. of Goalpara, 34 miles S.W. of how r tty. Lat. 26°, long. 91° 11'.

CHUMORA, in the Br. . . th district of Kumaon, lieutenant- R.I.C. Ms. Doc. governorship of the North-Western Provinces, a village near the right ba k of the Ramgunga (Eastern), and on the route from Almorah cautonment to Serakot, 30 miles N.E. of the Lat. 29° 47', long. 80° 10'. former.

CHUMPAPOOR, in the British district of Sarun, presi- E.I.C. Ms. Doc. dency of Bengal, a town 21 miles N.E. of Bettiah. Lat. 26° 53', long. 84° 54'.

CHUMPAWUT .--- See CHAMPAWUT.

CHUMUR .-- A town in the native state of Cashmeer, or ELC. Ms Doc. territory of Gholab Singh, 136 miles N.E. from Simla. Lat. 32° 40', long. 78° 35'.

CHUNAHULLY.-A town in the native state of Mysore, El.C. Ms. Doc. under the administration and control of the government of

9 Memours, 373, 375, 383, 386. Surv.

Beng. 1837, p 170 ---Mackeson, Ac-Voyage down the

³ Garden, Tables of Routes, 230.

App No. II, pp. 4, 17.

381

^{*} The elevation of its source above the sea may, as already stated, be Cautley, Report taken in round numbers at 2,000 feet; that of its mouth may be assumed, on Prolongation of from the levels' of the Shekooahad and Etawa canals, at 600, the declivity, Ganges Canal, consequently, at 1,400, or 2 feet 5 inches per mile.

CHUNAR.

India, distant N. from Seringapatam 50 miles. Lat 13 9, long. 76° 56'.

¹ E.I.C. Ms. Doc.

² Lord Valentia, Travels, 1, 213.

 ⁸ Journ. As Soc Beng 1833, p 476
 —Everest, Geol Remarks.

⁴ Prinsep, Benares illustrated, 15.

⁵ Rennell, Plan, ut supra.

6 Id. ibrd.

7 Hodges Travels
in India, 55.
⁸ Heber, i. 806.

⁹ Thornton, Hist. of British Empire in India, iv 564 Prinsep, Polit. Transact 11 284. Duff, Hist. of Mahrattas. m. 478. Heber, Journ. in India, 1. 306. Wilson, Sanscrit Dict. 319 ² Descript of Hindostan, 1 312. ³ Supplement to the Glossary of Indian Terms, 180

¹ Atlas, No. xiv. ² Descript. of Hindostan, i 312. ¹ Views in India, vol. i. Nos. 2, 8.

CHUNAR, or CHUNARGURH, 1 * in the British durns of Mirzapoor, heutenant-governorship of the North-West Provinces, a town with fort, on a sandstone rock, close to the a or south-eastern bank of the Ganges, here at all times my gable for craft of fifty or sixty tons, completely commande. by the batteries. The site is an extensive rock of fine "high's consolidated sandstone, a mouching to quartz rock, usual of a greenish-gray, or faine + 1 colour, and splitting into lar slabs of divers thicknesses ' The white variety, however, a the hardest and most durable, and is admirably suited hi sculpture,4 as it is uniform in its gr in, and may be chened with much sharpness and delicacy ine rocky eminencers abruptly from the edge of the submet to the height of 14 feet, t but attains its greatest elev t on about 200 yards futher south-east, where it is 146 feet h **†** The space inclosed's the rampart is 750⁵ yards in len i from north to south, its greatest breadth (about 300 yards, seing at its northein free, fronting the Ganges; the circuit is a cred round the ramper is 1,800 yards ⁶ At short interv there are many tower along the rampart, which is from t to twenty feet high A great part of this inclosure is gener 'v wely an open space under grass, and a few fine trees, a age which are the busgalows or lodges of the officers, and ... some interior inclosure are the governor's house, the hospital, and the state prison in which was confined 9 Trimbuly Daivgha, an active instigutor and promoter of the Mahratta confederacy, in 1817-181, against the British power. In the midst of this inclosure, and on the highest point of the rocky eminence, is the antique Hindoo palace, a massy vaulted educe, containing a well fifteen feet in diameter, sunk to a very great depth in the sold

* Chanar of Tassin; Chanargarh of Briggs's Index According to Wilford, the Sanserit name is Charangiri; from Charan ' "foot," and Giri, "moun tain," being at the foot of the Vindhya range. Hamilton erroneously supposes³ the etymology to be, Chandalgarh, or "fort of the Chandals" Were there any foundation for such an opinion, it would not have been overlooked by Elliot in his elaborate notice³ on the Chandel Rajpoots.

+ According to the section of the rock and fortress given by Rennell' Hamilton' states erroneously, "several hundred feet high"

[‡] Two views of Chunar are given by Hodges.¹

CHUNAR.

, and always containing water, but of so indifferent quality is not to be used except in case of emergency. Here is a subterranean dungeon now used only as a cellar. In a Il square court overshadowed by a pipal-tree, is a large of black marble, on which, according to Hindoo belief, e Almighty 1 is seated personally, though myisibly, for nine 1 Heber, L 303. rs every day, removing during the other three hours to lares;" and hence the sepoys conclude, that the fort not be taken except between the hours of six and nine in morning. The exterior rampart is of no strength, as was ved in the course of its slege by the British in 1764, when was in a few hours breached * by a slender battering-train. e steepness of the face of the rock would, however, make orming very hazardous; and a number of large rudely-made one cylinders are stored² in all parts of the fortress, for the ² Heber, i 305. urrison to roll down on surming parties. The citadel or rincipal stronghold is in the torth-eastern part of the greater closure. It mounts many innon, and has a fine bombroof powder-magazine. On de the fortifications, and on a ope to the east of them, is 1! " native town, with I c ises all of one, generally two stories 1 th, with verandas - iront, let ut into shops TI 2 populate on is returned at 11,053 8 Behind, 3 Statistics of pre. 1 te the European dwellings and NW. Prov. 153. nd lower down the ardens. The English chust, which belongs to the Church dissionary Society, 4 is built in a good and solid style, and 4 India Eccles. mbellished with a Gothic stuple. There is also here a chapel rected at the cost of the government, aided by private subcriptions, for the use of soillers of the Roman Catholic peruasion.⁵ Chunar is a puncipal invalid station for European ⁵ Bengal Eccles. roops, though the intense heat felt here during the sultry 1847. eason seems ill calculate I to qualify it for such a purpose. "he number of troops located here amounted in 1849 to 280. xclusive of British officers.⁶ Outside the town is the tomb ⁶ Distribution f a certain Kaseem Sohman, and of his son, reputed as Army, April, aints by the Mussulmans, and whose memory has been 1849.

Disp. 1 Dec. 1847.

Return of Bengal

* According to Davidson, " "every part of this rude native fortification I Travels in ould be breached in a dozen rounds with 24-pounders, and the ruins would Upper India, i. oll down to the bottom of the hill, leaving a clear passage " He, however, 842. ppears to have come to this opinion "on reconnoitering with a telecope."

383

honoured by one of the sovereigns of Delhi with a splendd. mausoleum and mosque. "The buildings, and the grove m which they stand, are very solemn and striking ; and the carvag of the principal gateway, and of the stone lattice with which the garden is inclosed, is more like embrcidery than the work 7 Heber, ut supra, of the chisel."7

310.

⁸ Memoirs, 405, 406. 9 Id. 407.

· 1 H. 72. Elphnistone, Hist. of India, it. 181. * Id. il. 138.

> Scott, Hist. of Dekkan, ii. 444, 445.

4 Thornton, Hist. of British Empire in India. 1 475.

⁵ Garden, Tables of Routes, 128.

E.I.C. Ms. Doc.

¹ Garden, Tables of Routes, 299.

¹ Oriental Scenery, twenty-four Views Lond. 1801, View XXII.

Chunar was a place of importance as early as 1529, when it was held⁸ by a garrison of Baber, who then visited the place, and mentions 9 that its vicinity was infested by the elephant, tiger, and rhinoceros. It soon after fell into the hands of Shir Khan, the Patan aspirant to the sovereignty of Delhi, as Ferishta mentions,¹ that in 1532 he refused to deliver it to Humaion, the son and successor of Baber. It was taken by Humaion in 1539, but almost immediately² retaken by Shr Khan; after whose death, Chunar, with the rest of the empire of Delhi, returned under the power of his rival. On the dissolution of the empire of Delhy, subsequently to the invasion of Ahmed Shah Durani, in 1760, it was seized by the nawaub of In the course of the war between the nawaub and Oude. ³ Hist. of Beng. m the East-India Company, it was besieged ³ by the troops of the latter under General Carnac, who was repulsed in a night attack; hus the rampart being breached in the south-western quarter, the garrison surrender ed.⁴ In 1768, the fort, with its territory, was formally ceded by treaty to the East-India Company, and was for some time the principal depôt for artillery and ammunition for the North-Western Provinces. Elevation above the sea 280 feet. Distant E from Mirzapoor, by land 21 miles;⁵ by water, along the course of the Ganges, 30 S.W. from Benares 16; N.W. from Calcutta 437. Lat 25° 5′, long. 83°.

> CIIUNDA.—A town in the native state of Korea, on the south-west frontier of Bengal, 21 miles N. from Korea, and 53 miles N.W. from Sirgoojah. Lat. 23° 24', long 82° 20'.

> CHUNDALLEA, in the Rajpoot state of Joudpore, a village cn the route from Pokhurn to the town of Joudpore, and 3miles¹ N.W. of the latter. It is supplied with water from a tank and two wells. The road in this part of the route u heavy, sandy, and bad. Lat. 26° 35', long. 72° 53'.

> > * A fine view of them is given by Daniell.¹

384

CHUNDA PERTABPOOR,¹ in the territory of Oude, a ¹E.I.C. Ms. Doc. town on the route from the cantonment of Jounpore to that of Sultanpoor, 36 miles² N.W. of the former, 20 S E. of the ² Garden, Tables It has abundance of water, and supplies may be of Routes, 209. latter. obtained from the surrounding country, which is partly cultivated, partly covered with jungle. The road in this part of the Lat 26° 5', long 82° 18'. route is bad.

CHUNDA TAL,^{1*} in the British district of Goruckpore, E.I.C. Ms. Doc. lieutenant-governorship of the North-West Provinces, a small lake which in the ramy season attains a length of about three miles, with a breadth of two; but its dimensions somewhat contract in the dry season. Distant from the town of Goruckpore, W, 43 miles Lat. 26° 45', long. 82° 38'.

CHUNDAWUL, in the Rajpoot state of Joudpore, a village Garden, Tables on the route from Nusseerabad to Deesa, and 61 miles S.W or Routes. of the former. It is of considerable size, and contains twenty shops. Water is obtained from a tank and twenty-seven wells. Lat 26° long. 73° 55'.

CIIUNDEEPOOR,¹ in the British district of Futtehpoor, ¹ E I.C. Ms. Doc. lieutenant-governorship of the North-West Provinces, a village on the route from Caynpore to the town of Futtehpoor, and five miles² N W of the latter. The road in this part of the ² Garden, Tables route is good, the country level and partially cultivated Lat. 25° 58', long. 80° 46'.

CHUNDEPOOR.-A town in the native state of Berar, or territory of the rajah of Nagpore, distant N E. from Nagpore 171 miles. Lat. 22°, long. 81° 40'

CHUNDERGERRY, or CHANDRAGIRI,¹ in the ¹ E.I C. Ms. Doc. British district of Malabar, presidency of Madras, a large square fort² on an elevated site, on the south side of the ² Buchanan, Narr. Chandragiri river, the northern boundary of Malabar. It was of Journey from Malras, through built by Sivuppa Nayaka, who reigned in Ikeri from the year Mysore, Canara, 1648 to 1670,³ and was the first rajah of that state who made 14, 15 conquests in Malabar. The Chandragiri river descends from ^{3 Id. m. 126.} the Western Ghauts, and during the monsoon is a great torrent, but in the dry season is shallow, but very wide, and expands into an extensive estuary communicating with a salt-water lake.

* Moon-mere ; from Chanda, "the moon," and Tal, "a small lake " According to Shakespear,¹ tal means a pond , but it probably signifies a more 1 In v. 485. extensive body of water, in fact, a small lake,-the "mere" of England. 385

of Routes, 31.

2 c

Distance from Cannanore, N.W., 50 miles; Mangalore, SE, 80. Lat. 12° 27', long. 75° 4'.

B.I C. Ms. Doc.

CHUNDERGHERRY, in the British district of N.c. Arcot, presidency of Madras, a town on the route from Cartoor to Nellore, 30 miles N.E. of the former. Lat. 13° 30. long. 79° 21'.

E I C. Ms. Doc.

E.I.C. Ms. Doc.

CHUNDERGOOTYPUTNUM.—A town in the native state of Hyderabad, or dominions of the Nizam, distant s. from Hyderabad 86 miles Lat. 16° 10', iong. 78° 58'. CHUNDERPOOR 1—A desolated town of Burgun, one al

the petty states on the south-west frontier of Bengal, statue on the left bank of the Mahanuddee. The place is memorable only as having been, sixty or seventy years since, the scene of one of those extraordinary tragedies which are not altogether unusual in India, when the females of the establishment of the rajah of Sumbhulpore, to avoid the Mahrattas, who took and sacked the town, deliberately threw themselves from the batlements of the fort (now in runs) into the river below, having previously decked, themselves with their choicest jewels and ornaments. Since that period the town has remained deserted, and the surrounding country, which is represented as eitemely beautiful, and is believed to have formerly been in a high state of cultivation, has been greatly neglected. Lat 21° 38', long 83° 5'.

CHUNDITULLA'. A town in the British district of Hoogly, presidency of Bengal, 10 miles N W. of Calcutta. Lat 22°40, long. 88° 19'.

CHUNDKA,¹ in the British district of Mirzapoor, lieutenantgovernorship of the North-West Provinces, a town on the right bank of the Ganges, seven m les² higher up the stream than Chunar; 699 N.W of Calcutta by the river, or, taking the Sunderbund passage, 876. Lat 25° 7', long. 82° 48'.

CHUNDLAH,' in Bundelcund, a town on the route from Calpee to Adjygurh, 77 miles S. of the former. Davidson describes² it as a "thriving place, with a population of 3,000 souls, and situated exactly at the base of a jet-black gravitie rock, covered with enormous masses of granite blocks and a few stunted trees." Radiation from the rocks causes the heat to be almost intolerable, even in the night-time. Lat 25° 4', long. 80° 15'.

E.I.C. Ms Doc.

I E.I C. Ms. Doc.

² Garden, Tables of Routes, 161.

1 E.I.C. Ms Doc.

² Travels in India, i. 263.

CHUMBUL RIVER.

vated in the rock. This is the commencement of the falls. Proceeding along the margin, one rapid succeeds another, the gulf increasing in width, and the noise becoming more terrific, until you arrive at a spot where the stream is split into four distinct channels; and a little farther an isolated rock appears, high over which the whitened spray ascends, the sunbeams playing on it. Here the separated channels, each terminated in a casesile, fall into an ample basin, and again unite their waters, boiling around the masses o' black rock, which ever and anon peeps out and contrasts with the foaming surge rising from the whirlpools (chools) beneath." The width of the stream is in one place only three yards;⁸ and consequently its 3 if. 715. depth and velocity must be very great as a few hundred yards lower down the width is five hundred vards, as d when visited by Tod in the middle of February, during the dry season, the depth⁴ in the same part was forty feed. The fall is estimated ⁴ n. col. by Tod to be "under two hundred feet" 5 in the mile inter- 5 th. 715 vening between the lace and the sounded rock, the descent of the principal case de lang out sixty feet. At the city of Kotah, about into n be the or down than the remarkable scene, and two hundred and afty-nine from the source, the Chumbul is at all scase a large doop stream, which must be crossed^b by ferry, even elephints making the passage by swim- 6 Gaiden, Tables mmg; but six miles i)wer down the stream, Hunter crossed7 it in the end of March by a ford, which is described as "stony, 7 As Res vi 65uneven, and shpper," Twenty-five quiles lower down the from Agra to strain, it is crossed a the ford of Paranor, by the route from Agra to Mhow at a point where, during part of the year, the "river is about three hundred vaids⁸ wide, the bed of heavy sand, banks story, id cut into deep ravines. During the dry season, the stream is usually about thirty yards wide, and from two to two and a half feet deep." "The bed of the Chumbul, for some distance above and below the Paranor ford, is sandy, and is known to the natives by the name of Koosuk." Ten miles farther down, it receives on the right side the Kali Sind (the larger river of that name), a considerable stream, flowing from the Vindhya range, and about thirty-five miles farther down, on the same side, the Parbati, rising also in the Vindhya, a few miles to the east of the source of the Kah Sind, and flowing nearly parallel to it From this confluence, the course of the

of Routes, 285 Tod, 11 666 Hunter, Jouin Oujein

8 Gaiden, Tables of Routes, 10.

CHU

lieutenant-governorship of the North-West Provinces, a village on the route from the cantonment of Jounpoor to that of

Ghazeepoor, 23 miles? S.E. of the former; 37 W of the latter,

Water is obtainable from wells, and supplies are abundant. The road in this part of the route is good. Lat. 25 35.

² Garden, Tables of Routes, 179

Gerard, Koonawur, Table in. No. 120. long. 82° 59'.

CHUNGRUNG, in Bussahir, a pass in the district of Koonawur, over a ridge dividing the valley of the Pejur from that of the Mulgun. Elevation above the sea 9,527 fort Lat 31° 38', long. 78° 25'.

CHUNGSA KHAGO, a pass over a lofty ridge between Bussahir and Gurwhal leads up the stream forming the most remote feeder of the river Buspa. The journey is one of great danger and difficulty, as it lies over the snow, and rain setting in during the attempt would probably cause the destruction of Some time before the visit of Gerard to this the travellers vicinity, in 1821, eighteen people perished at once in this pass, and since that calamity few travellers venture it Gerard trud in vain, by extravagant offers, to induce a guide to conduct here by this route, which, however, seems occasionally to be pursued by Koonawari freebooters,¹ in their forays into Garwhal. As that intrepid traveller, a few days after, crossed the Charung Pass,² having an elevation of 17,348 feet, some notion may be formed of the great elevation of Chungsa Khago, which was at the same time deemed impracticable. In the great trigonometrical survey of the Himalaya, a cone, having an elevation of 21,178 feet, is 1ud down in lat 31° 13', long. 78° 35',3 and a comparison of this position with that assigned to the pass by approximation in the Map of Koonawur by Gerard, will indicate that the cone is about two miles south-west of the pass, and, consequently, forms a strong evidence of the vast elevation of the ridge in that part. The position is laid in Gerard in lat. 31° 14', long. 78° 33'.

² Lloyd and Gerard, Tours in Himalays, 11, 74.

¹ E.I C. Trigon. Surv.

³ As. Res. xiv. 325^{*}-Hodgson and Herbert, Account of Trigon. Surv. of Himalaya

E.I.C. Ms. Doc.

E I C. Ms. Doc.

74° 50'.
CHUNSHULAPET.—A town in the native state of Hyderabad; or dominions of the Nizam, distant N.E. from Hyderabad
145 miles. Lat. 19° 5', long. 79° 49'.

CHUNNEE.—A town in the native state of Cashmere,

or dominions of Gholab Singh, 11 miles S.W. from Jamoo, and 19 miles N.E. from Sealkote. Lat. 32° 37', long

CHUPPRA,¹ in Malwa, a town with bazaar, on the route ¹ E.I.C. Ms. Doc. m Nusseerabad to Saugor, 197 miles² S.E. of former, 153 · Garden, Tables It, with the surrounding territory, was of Routes, 305. W. of latter. anted to Ameer Khan by Holkar, and guaranteed to him by e East-India Company by treaty² in 1818. (See TONK.) It ³ Treaties with considered to yield an annual revenue of 100,000 rupees. Native Powers, at. 24° 37', long. 76° 51'.

CHUPPUGHATEE,¹ in the British district of Cawnpore, ¹E.I.C. Ms. Doc. eutenant-governorship of the North-West Provinces, a village 1 the route from Allahabad to Etawa, and 74 miles² S.E. of 2 Garden Tables It is situate on the Seengoor, or Kurun, here of Routes, 32, ie latter ossed by ford. The road in this part of the route is bad, fficult, running through narrow ravines. Lat. 26° 10', long.)° 59'.

CHUPRA,¹ the puncipal place of the British district of 'E.I.C. Ms. Doc. run, presidency of Bengal, a town on the left bank of a channel ' the Ganges, and on the route from Dinapore to Goruckpore, 4 miles² N.W. of the former, and 124 SE of the latter. "It Garden, Tables ontains³ a good many large handsome native houses." only one street, however, passable for wheeled vehicles; and of Journ. 1. 249. ren that is so narrow that it is difficult for small conveyances, hile the other thoroughfares are scarcely practicable for alkies or litters. With the exception of the spacious dwellings f the Mahajans, or wealthy tradesmen, the houses are built f mud,4 with tiled roofs. The town has little breadth, but 4 Bengal and Agra stends a nule along the uver, "uniting⁴ with Sahibgunge on Guide, 1841, vol. ii. he east, which again joins Govingunge; this unites with heraied and Doonegunge, from which place to Revelgunge, a istance of fourteen miles, the appearance from the river reembles that of a long straggling town." It has low, being ut a very few feet above the level of the river, which is eparated from the main channel by an extensive swampy sland, and is navigable during the rains; but from October to uly is impracticable for craft of any kind. The civil station s outside the town, and north of it. Chupra appears, from ecent accounts, to be a populous place, well adapted for the comfortable residence of Europeans, in consequence of the alubrity of the air, the intercourse by means of the river with Dinapore, Patna, Benares, and more remotely with Calcutta and many other great towns. The population, variously re-

There of Routes, 150. S Heber, Narrat.

Tieffentbaler, about

Distant

ported, is, without doubt, considerable.*

⁸ Beschreibung von Hindustan, i. 303.

1 E.I.C. Ms. Doc.

² Memoir on Statistics of N W. Prov. 55. Garden, Tables of Routes, 88. N.E. from Benares 118 miles; from Allahabad, E, lx Lat. 25° 45', long. 84° 48'. CHUPROULEE,¹ in the British district of Meerut, let tenant-governorship of the North-West Provinces, a town the principal place of the pergunnah of the same name. The town containing a population of 13,878,² is situate on the left back

eighty years ago, describes⁵ Chupra as extending half and

along the Ganges; consisting of straw-roofed buildings, Ld

containing French, English, and Dutch factories

of the Jumna, in lat. 29° 12′, long. 77° 15′. CHUPROWA, in the British district of Bareilly, heutenangovernorship of the North-West Provinces, a village on the route from Bareilly to Seetapore, and 40 miles S E. of the former. It is situate on the Kunhout, a stream here for yards wide and four feet deep, with unidy banks and sandy bottom. The ford, which is the only mode of crossing it, is in consequence very difficult "The road in this part of the route is good; the country level, in some parts cultivated, in other overrun with jungle. Lat. 28° 10′, long 80° 2′.

CHURCH ROCKS, or ST.'JOHN'S ROCKS —Four rais distant about four leagues from the coast of Arracan, the largest being about sixteen feet high.¹ They receive their name from the circumstance of the largest of the four, when viewed from a particular direction, very much recombing a country church. Lat. 17° 28', long 94° 23'.

E I.C. Ms. Doc.

1 Horsburgh,

Directory, ii, 14.

E.I.C. Ms. Doc.

I E I C. Ms Doc.

CHURDA.—A town in the native state of Oude, 75 miles N.E. from Lucknow, and 26 miles N. from Buraech. Lat. 27° 58', long. 81° 41'.

CHUREEDAHA, in the British district of Sarun, presidency of Bengal, a town 16 miles N. of Chupra, 44 miles W. of Mozufferpeor. Lat. 25° 58', long 84° 46'.

CHURGAON.-See CHIBGONG.

CHURKHAREE.-See CHIBRAREE.

CHUROWLEE,¹ in the British district of Etawa, lieutenant-governorship of the North-West Provinces, a village on

¹ Gazetteer, i. 414. ² Bengal and Agra Guide, 1841, vol. ii. part i. 257. ³ First Impressions, i. 302.

* According to Hamilton,¹ "in 1817 it contained 8,700 families, which, at five persons to a family, would give 43,500 inhabitants" In a later publication,² the number of families is stated at 9,000, or 45,000 inhabitants. According to Bacon,³ the number of inhabitants is about 30,000.

ê

the route from Calpee to the cantonment of Etawa, and 36 miles² S.E. of the latter. The road in this part of the route ³ Garden, Tables is heavy and bad, the country level and cultivated. Lat. 26° 29', long. 79° 32'.

CHUSHUT .- A town in the native state of Cashmere, or E.I.C. Me. Doc. dominions of Gholab Singh, 220 miles E from Sirmagur, and 196 miles N.E. from Simla Lat. 33° 35', long 78° 43'.

CHUSMA, in the Peshawar division of the Punjab, a town E.I.C. Ms. Doc. situated four miles from the right bank of the Indus, 11 miles N.E. of the town of Kala Bagh. Lat. 33° 7', long. 71° 41'.

CHUTNAHULLI -A town in the native state of Mysore, EI.C. Ms. Doc. distant S.W. from Seringapatam 20 miles. Lat. 12° 12', long. 76° 36'.

CHUTRAIL, in the Rajpoot state of Jessulmere, a halting- E.I.C. Ms. Doc. place on the route from Boree, in Sinde, to the town of Jessulmere, from which it is distant 15 miles N.W. Water is obtainable from five wells; but no supplies, except coarse grass, can be had. The road towards Sinde is good, but stony towards the town of Jessulmere. Lat. 26° 58', long. 70° 45'.

CHUTTERPORE, 1 * in Bundelcund, and the principal 1 E.A.C. Ms Doc. place of the territory of the same name, lies on the route from Banda to Saugor, 70 miles² S.W. of the former, and 10 ² Garden. Tables N.E. of the latter. It is situate to the west of a deep jul or mere,3 of about two miles in breadth, and amidst high hills, 3 Tieffenthaler, forming romantic⁴ and picturesque groups. It is on the Beschreibung von Hindustan, i 174. whole a thriving place, having manufactures of paper, and of Spry, Modern India, i 171. coarse cutlery, made from iron mined from the adjacent hills. The rajah has lately built a handsome and extensive serae, or lodging-house for travellers, containing numerous chambers arranged along the sides of a court, into which each opens. The most striking architectural objects here, however, are the ruins of the extensive palace of Chutter Saul, the founder of the short-lived independence of Bundelcund, and in whose honour the town received its name. Adjacent is his mausoleum, a large structure, † of massive proportions and elaborate workmanship, surmounted by five domes. Most of the houses in Chutterpore are low, and the streets narrow; but a few of

+ Views both of the palace and mausoleum are given in Pogson's History² As. Soc 1. 278. Bundelcurd of Bundelcund.

¹ Transacts. Roy.

of Routes.

of Routes, 32.

^{*} Chatarpur of Tassin, Chhattrapur of Fränklin.¹ * "

CHU-CHY.

the residences of the more wealthy inhabitants are spring and well built, in a costly and elaborate style of architeture

The town had formerly considerable⁵ transit-trade,* but the

has much decayed. It is still a good halting-place for trop, having a bazaar,⁶ and being well supplied with wate: As

cording to DeCruz,⁷ the territory of which this is the dist

place contains 1,240 square miles and 354 villages, with a population of 120,000 souls. The annual revenue was stift in 1848 to be 300,000 rupees (30,000/). This state mainta a military force, consisting of 100 cavalry, 1,000 mfanty, as

century, this raj was claimed, rather than possessed, by Nernal

Singh, in right of his descent⁸ from Chutter Sal, who had

wrested it, with the remainder of Bundelcund, from the empire

of Delhi. Sernaid Singh, at his death, left an in ant son .

the guardianship of Seoni, one of his officers, a man of his

origin, who succeeded in usurping the ral, an which he was

confirmed by the British, who found him in possession on the

cession of Bundelcund by the Peishwa, under the treat, "

Bassein, in 1802. The family are Hindoo, and consequent

recognise the rite of suttee Spry gives' an affecting amam of an instance of this occurring a few years since, in which 'w

daughter-in-law of the rajah was the victim. The murderrite has now, however, been suppressed in all the native state of Bundelcund. The town of Chu terpore is in lat. 24 55.

At the close of the u:

ten artillery. It pays no tribute.

⁵ Tieffenthaler, i. 174.

6 Garden, 81.

7 Pol. Relations, 20.

 ⁸ E.I.C. Ms Doc. Trans. of Roy. As. Soc. 1. 270---Franklin, Mem. on Bundelcund. Pogson, Hist of Boondelas, 106. As. Ann. Reg Ix. --Miscellaneous Tracis, 62.
 ⁹ Treaties with Native Princes, Calcutta, 1845, p. 404.
 ¹ Modern Indua, 1. 178.

E.I.C. Ms. Doc.

long. 79° 39'.

95° 36'.

E.I.C. Ms. Doc.

of Madras, a town on the route from Ponany to Coindense. 20 miles S.W. of the latter. Lat. 10° 39', long. 76° 45' CHYKOA, in the British district of Sudiya, in Assam, presidency of Bengal, a town on the left bank of the river Brabmapootra, eight miles S.W. of Sudiya. Lat. 27° 46'. lorg

CHUTTRUM, in the British district of Malabar, presidence

E.I.C. Ms. Doc. CHYLARA.—A town in the native state of Oude, 64 mks S E. from Lucknow, and 52 miles N. from Allahabad. Lat. 26° 8', long. 81° 38'.

I Gazetteer, i. 394. * Hamilton states¹ that it was formerly a sort of mart between Manpore and the Deccan; and adds, "From this city, and from the diamond mines of Pannah, almost the whole sayer or customs duties were levied, must there was then no other mercantile town of magnitude in Bundelcund."

CHY-CIR.

CHYLUH, in the British district of Boolundshuhur, lieutenant-governorship of the North-West Provinces, a village on the route from the cantonment of Allyghur to that of Delhi. and nine miles 1 S.E. of the latter, is situate close to the left 'Garden, Tables bank of the Jumna. The road in this part of the route is in general good, though in a few places heavy and sandy. Lat. 28° 36', long. 77° 21'.

CHYNEPORE, or CHAYANPOOR, 1 in the British district 1 E.I.C. Ms, Doc. of Shahabad, presidency of Bengal, a town at the northern base of the hill-tract in the south of the district. Its situation² is ² Buchanan, very fine, in a fertile and healthful country, amidst beautiful scenery. Here is a quadrangular fort,3 390 feet in length from \$1d. 458. north to south, 369 from east to west, having a ditch and a battlemented rampart of stone, with a round bastion at each corner, and a large handsome gateway in the northern curtain, and a smaller in the southern. In the middle of the eastern and western faces are semicircular bastions. Within are numerous buildings, tanks, and other works suitable for the residence of a family of rank. It belongs to a family now Mussulman, but formerly professing Brahminism, having changed its profession of function prevent confiscation of its possessions. Distant S E il - Benares 39 miles, N W. from Calcutta 350. Lat. 25°, long. >> 34'.

CHYNPORE BAREE -See BAREE.

CICILLY .-- A town in the British district of South Canara. E.I.C. Ms. Doc. presidency of Madras, 45 miles E. of Mangalore. Lat. 12° 54', long. 75° 34'.

CIRCARS,1* (THE FIVE NORTHERN) .- An antiquated 1 E.I.C. Ms. Doc. division of the presidency of Madras. The tract formerly comprised within the Circars lies between lat. 15° 40'-20° 17', long. 79° 12'---85° 20'. Its seacoast² commences at Motapilly, ² Horsburgh. in lat. 15° 40', long 80° 17', and holds a direction north-east tory, 1, 599. for 450 miles, to the vicinity of Ganjam, and lat. 19° 35', long. 35° 20'. Its greatest width is towards the south-west, where it extends about 100 miles in breadth inland, but in one part, towards the north-eastern extremity, the breadth is not more ³ Rennell, Mem. than eighteen miles. The Five Northern Circars³ were formerly of Map of Hindo-

of Routes, 44.

Survey, 1. 455.

stan, exxxiv.

^{*} Gladwin translates the word "province." They have received their Aveen Akbery. distinctive appellation "Northern," from their position with respect to ii. S, note. Madras.

CIS-COC.

Chicacole, Rajahmundry, Ellore, Condapilly, and Guntoor; but the tract comprised within them is at present divided into the British districts lying along the coast, and occurring in proceeding from south-west to north-east in the following order – 1. Guntoor; 2. Masulipatam; 3. Rajahmundry; 4. Viaespatam; 5. Ganjam: detailed accounts of which are given under their respective names in the alphabetical arrangement. Te Circars were obtained by the French in 1753 and continued in their possession till 1759, when they were seized by Clive, who thus deprived his adversaries of the means of carrying on the war in the Carnatic.⁴

⁴ Rennell, Mem. of Map of Hindostan, xci.

CIS-SUTLEJ TERRITORY --- Sce SIRHIND, and HIL STATES. CIVITAL.--- A town in one of the recently sequestrated du-

tricts of the native state of Hyderabad, or dominions of the Nizam, 22 miles N.E. from Moodgul, and 69 miles N from

E.I.C. Ms. Doc.

E.I.C. Ms. Doc.

Ballary. Lat 16° 6', long. 76° 50'. CLAIRALEA.—A town in the British district of Pachete, presidency of Bengal, 36 miles N. of Bancoora. Lat 23' 46', long. 87° 9'.

CLARA.—One of the islands of the Mergur Archipele 30, situate about 36 miles west of the mainland II is he5h, "having small peaks, the southern one very sharp, like a sugarloaf."¹ Its centre is in lat. 10° 54', long. 98° 4'.

CLOSEPETT.—A town in the native state of Mysore, 45 miles N.E. from Seringapatam, and 23 miles S.W. from Bangalore. Lat. 12° 44', long 77° 21'.

E.I.C. Ms. Doc.

¹ Horsburgh, Directory, ii 39

E.I.C. Ms. Doc.

¹ E.I.C. Ms. Doc.

² Pol Disp. to Madras, dated 30 Aug 1837 ³ India Pol Disp. 14 March, 1838. COADLYPETTA.—A town in the native state of Mysore, 60 miles N.W. from Seringapatam, and 70 miles E. from Mangalore. Lat. 12° 48', long. 75° 56'.

COCHIN.¹—A raj, or native state, politically connected with the presidency of Mad.^{24,2},² and so denominated from the town of the same name, formerly its capital, but now a Brutsh⁹ possession, and considered within the limits of the district of Malabar. That district bounds the Cochin raj on the west, north, and north-east sides; a small portion at the south-west angle is bounded by the Arabian Sea, and farther south is an isolated strip of territory of about thirty miles in length, bounded on the south-west by the same sea. On the south and part of the east, Cochin is bounded by the territory of

Travancore: it lies between lat. 9° 48'-10° 50', long. 76° 5'-The area⁴ is estimated at 1,988 square miles. 76° 58'. considerable portion of this raj is mountainous, extending over Journ. As Soc the Western Ghats. The prevailing geological formations of Beng. 1833, p. 490 this part of the range appear⁵ to be granite, overlaid in some Areas of Indian places with sygnitic trap and other volcanic rocks. They are described as precipitous, yet in general thickly wooded from As. Soc. vin. 138 the base to the summit, and having elevations from 4,000 to of Southern India. 5,000 feet allove the sea. The principal forest-growth is teak, with bamboos and other underwood, and high grass, which, Science, iv. 328preventing the free circulation of the air, render these localities very unhealthy. They are consequently avoided, except during of Southern India. the heavy rains of autumn, during which they are perfectly healthy, 6 although in that season they are at most times enve- 6 Report on Med. loped in thick clouds. The most striking physical feature of the country is furnished by the series of shallow lakes called Southern Division by the British backwaters, receiving the drainage of the numerous streams descending from the Western Ghauts," and f. on " Journ Roy. As. this circumstance hable to rise enormously as these feeders swell, and to fall as they shruk or dry up. One of these of the Seaports of feeders, the Alwye, has been known to rise nearly sixteen feet in twenty-four hours. This affects the backwater in the like degree, which sometimes continues swollen for months, but in the dry season shoals in many places to two feet, and even to six inches at the northern and southern extremities. The limits of the Cochin backwaters, distant north and south about 120 miles,⁸ pass considerably beyond the boundary of the state ; ⁸ Edye, ut supra, the greatest breadth is about ten miles, but in some places the breadth is not more than a few hundred yards. The form is exceedingly irregular, branching into a great number of intricate and shallow channels, inclosing various low alluvial islands. The communication with the sea is at three points: one at the city of Cochin, another at Kodungaloor or Cranganore, and a third at Chetuwaya or Chatwye. Though in most places rather shallow, the backwater is navigable at all times from Cochin to Cranganore, and from Cochin to Aleppi or Aulapolay, both for passage and cargo-boats. During the rains it is everywhere navigable for flat-bottomed boats; but for the conveyance of small merchandise, canoes drawing little water are preferred.

All the lands washed by this great estuary, whether islands

A 4 Prinsep, India --Sutherland, on States. ⁵ Journ. of Roy. -Newbold, Geol. Madras Journ. of Literature and Allardyce, on the Mountain Chains

> Topography and Statistics of of Madras Army. 74.

Soc ii 327-Edye, Description Malabar.

327.

⁹ Report, ut supra, 98, 99. Bartolomeo, Voyage to the East Indies (translation), 105.

¹ Report, ut supra, 98.

³ Edye, ut supra,

333, 335.

2 Id. 1b.

covered with luxuriant and productive cocoanut-palms, and m such places as are embanked great quantities of rice are grown; but this state of the land, and the sluggishness of the water, which has scarcely any current, render the atmosphere very damp, and sometimes very offensive to the smell, though it u not found particularly unhealthy 9 The average annual fall of rain during the prevalence of the monsoon is as much as seventytwo inches. This season is very long, beginning about the end of May, and lasting to the end of September During its continuance, the average temperature is 78°;¹ in the dry serson it is about 85°. Even during the latter, though called dry, the air is moist, and frequent showers of rain reduce the temperature, so that a continued drought is almost unknown. In the¹ northern part of the low country there is much latente, or ferrugineous clay-stone, soft when first raised, so that it may be cut with a knife, but becoming hard as brick on exposure to the air. The cultivable land is in some places elayey, in others gravelly. In the south the soil is sandy, and on the banks of the rivers and of the backwater it is overlaid by the monsoon inundations with a rich alluvial deposit, sometimes so thick and heavy as completely to overwhelm and destroy the rice crops. In a commercial point of view, the timber of this state is amongst the most valuable of its productions. It grows principally, in Iruari, a considerable' tract in the north-east, covered with dense forests of teak of enormous size,3 but less durable and elastic than timber of the same kind produced in Travancore and Malabar. It is consequently more in demand for building houses than for ships, for which latter purpose it is also rendered less suitable by being cut into short junks, in order that it may the more easily be dragged to the torrents which sweep it down to the backwater, whither it is carried with such extreme violence that it is often shaken to such an extent as to be unfit for purposes requiring timber of large dimensions. Another valuable description of timber is the peon, probably a sort of pine, which furnishes excellent masts. Besides the above, there are black-wood, angely, jack, ben-teak, and bastard-cedar. The vegetable productions are rice, pepper, cardamoms, betelnut, ginger, yams, sweet potatoes, and arrow-396

COCHIN.

or inclosing banks, are low and swampy, and liable to be flooded during the monsoon inundations. They are in general deresty

root. The fruits include the plantain, breadfruit, jackfruit, mango, pine-apple, tamarind, guava, lime, and others. Coffee 4 A Report, ut of excellent quality is produced to a small extent; and it is ^{supra, 100.} believed that the culture might with great success be considerably increased, the chief obstacle being the apathy of the natives. Cotton⁵ is grown, but in small quantities, and is con- ⁵ Id 1b. sidered of inferior quality. The sugar-cane is also cultivated, but only to a triffing extent \cdot the natives, not having the skill to make sugar, convert it into jaggery or molasses.

The zoology of the country is rich, but has not been adequately investigated. The list of wild animals comprises elephants⁶ and tigers of inormous size, buffaloes, swine, deer 6 Edye, ut supra, of various kinds, monkeys and apes in great number and Bartolomeo, 125. variety, parrots of many kinds, and other birds of several descriptions. Snakes are very numerous and deadly, and the rivers swarm w. h alligators.

Passing to domestic animals, it may be remarked that the black-cattle are of little value, the cows giving but a triffing quantity⁷ of milk, and the bullocks being nearly useless for ⁷ Report, ut draught or carriage, for which purposes recourse is had to buffaloes, these animals thriving well, and being remarkably vigorous. Sheep, which have been brought hither from time to time, have by a found to deg merate greatly; but swine and poultry are and dant, and of good kinds.

Implements of agriculture are very rude and imperfect; the plough especially being wretched and inefficient. Most of the work performed by its means in other places is here effected by manual labour, which is very cheap, the daily hire of an agricultural labourer being only one anna⁸ $(1\frac{1}{2}d.)$

The only branches of manufacturing industry of any importance are the distillation of arrack from the fermented sap of the tar-palm, and the manufacture of coir, or husk of cocoanut, into cables and cordage. The principal exports are rice, pepper, cardamoms, and timber. The rajah has the monopoly⁹ ⁹ Id. 99. of pepper and cardamoms, which he buys at the lowest price at which they can be brought to market, and sells at a great The forests belong to him, and the timber sold from advance. them brings him an average income of 80,000 rupees1 annually. 1 Edge, at supra, In consequence of the great extent and facility of water-carriage, and also, in the low country, from the impediments presented by 397

supra, 99.

⁶ Id. 101.

\$37.

torrents, lakes, inlets of the sea, or backwater, the construction of roads until of late has been little regarded. The longest and most important road is nearly parallel to the seashore, and on an average about a mile from it. This forms the principal military and official route between Travancore and Malabar Its continuity, however, must be greatly broken by the numerous pieces of water which intersect its course. In the less swaripp parts, about Trichoer, there are some excellent portions of road, for making which, laterite, there the prevailing formation, is well suited.

The principal towns in the native territory—Trichor, Cranganore, Chittoor, Vullarapullai, Verapoli, Vaipu, Aikota, Edapa'i, Tiripunaitorai—are noticed under their respective names in the alphabetical arrangement.

Cochin contains eight talooks or subdivisions, called² respectively, Cochin, Cannianore, Moogoondaparum, Trichoor, Tallapilly, Chatoer, and Granganore. The number of houses in 1836 was stated to be 53,720, and that of the population 288,176 The number of people, compared with the area, shows a relative density of 145 to the square mile. The population is much divided and subdivided into castes and classes, the principal of whom are, first, Namboories or Brahmins, composing the priesthood, and having wonderful influence over the Brahminical population in gene-a'~ Contrary to the usual Brahminical practice, they discourage marriage³ in their families, only the eldest male in each being allowed the privilege of Second, Nairs, being of the Sudra or servile4 marrying. elass, yet exclusively holding power and military station in the country, and treating all other classes except the Namboon Brahmins with great disdain. The marriage⁵ ceremony amongst this caste is very simple, and consists merely of the bridegroom, in the presence of his friends and relatives, purposely assembled, presenting a cloth to the bride, and tying a string round her neck. The engagement is as easily dissolved as formed, for on either party becoming dissatisfied with the other, they separate, and the relationship of husband and wife ceases from that moment, each being then at liberty to enter into a new engage-The military avocations of this class having been termiment. nated by the establishment of British supremacy, the Nairs are now maintained either by employment in the few public offices

* Report, ut supra, 107.

3 Id. 102.,

⁴ As. Res. v. 55— Colebrooke, Enumeration of Indian Classes.

⁵ Report, ut supra, 102.

of government, or by agriculture. Third, there are several other denominations of the population, mostly outcasts of Brahminism; such as Chagowias and Kanakas, gatherers of fruit and drawers of toddy or fermented sap from the palm; Mooguas, or fishermen. This race is rather numerous, as fish abound in the backwater and the rivers, and are much in request for diet among the majority of the population. Pellers, or slaves, are either attached to the soil, and salable with it, or else unconnected with the soil, and salable at the will of those who are regarded as their owners. Fourth, Christians; of whom there are two denominations, viz., the Syrian or Jacobite Christians, who acknowledge as their spiritual head⁶ ⁶ Buchanan the patriarch of Antioch, and who generally adhere to a Christian Retradition that their church was founded by St. Thomas the searches, 107. Apostle, who landed? at Crarganore, or Kotunglur, for the 7 Journ. of Roy. purpose of disseminating the gospel; and Romanist descen- 172-Swanstone, dants of Fortuguese, or of natives converted by them. Fifth, on the Primitive Jews; comprising Black⁸ Jews, settled in the country from layala. time immemorial, and White Jews, descended from a colony (Claudius), ut much more recently planted here. Sixth, Mussulmans, whose supra, 210-226. number is not great Besides those above enumerated, "there? Report, ut is a race of people inhabiting the mountains and jungles, called supra, 108. hill-people. They are regarded with abhorrence and conferring, even by the Pellers (polers or slaves), who consider themselves defiled by coming in contact with them. These wretched out." casts from society reside altogether in jungles, and rarely visit the villages; but are often seen by travellers on the roadside. Their appearance and gestures are scarcely human, and they subsist chiefly on fruits, roots, and such animals as they succeed in entrapping." There does not appear to be any official return of the relative proportion of the respective classes of the population; but some estimate may be formed from the return¹ of 1 1d. 108. the places of worship for each class; being, Brahminical, 2,734; Mussulman, 31; Jewish, 8; Christian, 108. The number of places of education respectively are, English, 5; Malayalam, 69; Tanul, 9; Mahratta, 1; Sanscrit, 7; Hebrew, 4: total, 95.

The rajah of Cochin claims to hold the territory in right of 2 Buchanan, Narr. descent from Cheruman Permal, who governed this country as of Journey from viceroy about the beginning of the ninth century, and who Mysore, Canara, became its independent ruler by successful revolt.² Whether and Malabar, ii. 348.

As Soc. No. ii. ⁸ Buchanan,

Madras, through

or not the line of succession has been interrupted, is a que-ton neither easy of solution nor necessary to be discussed; but is is certain that neither the state nor its rulers have esci-i reverses. Cochin early succumbed to the Portuguese, w. built a fort there. In 1599 their archbishop of Goa councid a synod at Udiampoor, in which assembly he caused the tends of the Syrian Christians to be declared heretical, and ther condemned books to be publicly³ and judicially burned. In 1662 the town of Cochin was taken⁴ from the Portuguese by the Dutch, under whose management at attained a high prosperity.

The retained the rest of the country, was in 1759 attacked the rajah of Collicut, called by Europeans the Zamorin, who was expelled 5 by the raiah of Travancore; and as a reward for the survice performed on that occasion, certain portions of territory were transferred from Cochin to Travancore. In 1776, the mate of Cochin was conquered by Hyder Ali, the columnated adventurer, who had raised himself to the sovereign+y of Mysore. It remained tributary and subordinate to Hyder, and subsequently to his son Tippor Sultan, until the peace concluded by the latter with the Britsh in 1792, when the claims of My sore were transferred to the Last-India Company. A treaty⁶ had previously been concluded (1791) between the rajah and the East-India Company; by which he had agreed to become tributary to that body, and pay a subsidy of 100,000 rupees annually This treaty was followed by another⁷ in 1809; by which the rajah agreed to pay annually to the East-India Company, in addition to the usual subsidy of one lac of rupees, an annual sum equal to the expense of one battalion of native infantry, or 176,037 Arcot rupees; making an aggregate payment annually, in sit equal instalments, of 276,037 rupees; the disposal of the amount of subsidy, as well as the distribution of the force maintained by it, whether stationed within or without the territories of the rajah of Cochin, being left unreservedly to the Company. It was further stipulated that, should it become necessary to employ a larger force for the defence of the Cochin territories against foreign invasion, the rajah should contribute towards the expense in proportion to his means; and that if there should appear to the government of Fort St George

³ Journ. of Rov. As Soc. No. 1i. 186, 187-Swanstone, on Primitive Church of Malayala Madras Journ. of Lit. and Science, i 260-268-Robinson, Account of Christians on Malabar Coast 4 Wilks, Historical Sketches, ii1 31 5 Id. n. 84.

⁶ Treaties and Engagements with Native Princes, London, 1812, p. 421.

7 Id. p. xxxviii.

reason to apprehend failure in the funds requisite to defray either the ordinary or extraordinary military expenses, that government should have power to introduce such regulations and ordinances, and to take such measures as should be necessarv to render the funds efficient and available; it being provided, that in no case whatever should the rajah's actual receipts of annual income be less than the sum of 35,000 rupces, together with one fifth-part of the revenue of the whole of his territory. The rajah engaged to hold no correspondence with any foreign state, without the knowledge and sanction of the Company; to admit no Europeans to his service, nor allow any to remain within his territory, without the consent : .d concurrence of the Company, which nower might dispantic or corrison any fortresses or strong places in his demandes u the other hand, the Company undertook to defeed the series of the rajah against all evenies whatever. Subsequently, the annual payment to the British government verrelaced to 2,40,000 rupees,8 being one-half of the + - invited vaount of the revenue 8 Bengel and Agra Under the influence of the protection power, many changes ", part n. 327. have been effected, calculated to advance the wealth and promote the happiness of the people. The inconvenient and vexatious imposts kno s transit-dates were abolished in 1836;9 and in 1848, by the mutual corsent of the British and Pol Disp to Cochin authorities, the custom-house st +ions of both parties 19 Sept 1838. on the frontier were removed,¹ thus, an eng other advantages, 1 id. 19th Jan. facilitating the passage of an rehandles from Malabar and Combatore to the port of Cochin. The enlightened policy Madras, dated pursued by her majesty's government at Lome, will doubtless No. 18. afford additional stimulus to the productive powers of the country, as by a late order the trale of Cochin has been placed, as regards the United Kingdom, on the same footing, with certain specified exceptions, as that of the British possessions in India.²

So tranquil is the country, that there appears to be but one 1859. military station, that of Trichoor, which is unfortified, and is held by a single company³ of a native regiment, the average ³ Report on Met strength of which was 142 men.

In 1839 the misconduct of the reigning prince rendered it Southern Divinecessary to limit his personal expenditure, and intrust the Army, 106. administration of the government to a minister in communi-

Guide, 1841, vol.

1848 Revenue Disp. to 29 Nov. 1848,

² Madras Rev. Disp 14 Sept.

Topography and Statistics of sion of Madras

2

2 D

cation with the British resident. The result has been h, r successful. The existing difficulties were in a very short the surmounted, and the flourishing state of the revenue permit i an addition to be made to the presonal income of the rad Improvement continues. In all the elements of prosperty Cochin is rapidly advancing; an outlay not inconsiderable has been incurred in the construction of roads, bridges, cana's ad other works of public utility; yet, at the date of the latest information, the revenue had been found sufficient not only to meet all the demands upon it but to afford an angle ad The aboution⁴ of predial slyery has increasing surplus recently been recommended by the British government, and will in all prove will 'v be effected at .po very distant prov The present what Cochin, who suce ded to the three upon the e at . " and nother, is in the twenty-fouril year of . his age. 1 is instaliation took place in 1853 5

COCHIN 1-K wu which though giving name to a sm . raj or nature state, colongs2 to the East-India Company, and is included within the ! strict a' Malabar, under the preside) 1 of Madras. It 1- & + ate at the northern extremity of a piece of land about twels makes in length from north to south, L. in few places more in in mile, an nany not more than a quarter of a mile in breadth, and was in is nearly insulited! by inlets of the sea and estuaries of streams flowing from the Western Ghauts. These salt-water inlets, and the occurres communicating with them, form what is technically called 'w seamen frequenting the coasi the Backwater of the line The river or estuary, on, the southern side of which the town is situate, is the principal channel of communication between this extensive inland navig and the sea Outside the Louth of the river is a bar, placticable for ships drawing fourtees or fifteen feet water * . Notwithstanding this depth, there is a surf on the bar in particle or states of the weather. After passing the bar and entering the river under the old walls of the fort, the depth of water is about twenty-five or thirty feet Тu addition to the impediment of the bar, the port of Cochin is injuriously affected by the south-west monsoon, during the prevalence of which (several months) vessels can neither enter

* According to a writer in the Journal of the Royal Asiatic Society, vol. n. p. 327 (Mr. Edye), the depth varies from eleven to sixteen feet

⁴ Madras Pol Disp 22 May, 1850.

⁵ Friend of Indua, June, 1853, p 842. Madras Pol Disp 81 Aug 1853. ¹ E I C. Ms. Doc.

² Pol Disp to India, dated 14 March, 1838

³ Wilks, Historical Sketches, in, 31.

⁴ Horsburgh, East-India Directory, i. 513. to not acpuse nom it m 7. Cochin is the only part south Cole built, all of in 1-) of Bombay where ' ', and 1821, were b ighter for the 1 is na . Sr . , SEdye, ut supra, 3.58 ave also been mat the the vessels for the ons' burthen, in the reast Worsburgh, many ships + East-India Direcservice. l is teak, produçed . - cei t tory, 1 513 sestern Ghants Let formen's quality ... down therefore 5, rushing m 80 11 as to be and if - the construnumer from hist 22+ tons burthen, in . illas 🐐 ann m ... n. 1 ngth, a' l hi f a mile in I find to what it post sion N. 1. ic only, T in fold by the ofi rie us . ' o be" shed" Рлt Partolomeo, , age to the ne et bed. " 345 n the Last Indies, 130. 1', in 165' v. 📲 Č. – 1 L o capt lie c he h C . 2 a warehous for the int \mathcal{N} **'** , , LE is is . , " i i ibid. for preserving the sugar with the try pary stan + fie . Batavia, and the cinnamon they receive own feylow togethe with nutmegs, cloves, iron, copper, core a ree, pe, per, and oth r articles of merchandise, y in they bring hither Valio - c entries, and sell, partly to the Indian runnes, from Trabian as well as ther . To aid for ຄ ∘ ດີ * ť` I in is intersected by be. lis≻et ⊬u e mei av or or ind vided with all kind of arso : Asty to fiel D - 🛄 # a in con the with new utche 1778. bł. 108 15 the same time 1 rbi \$ 1. ... 90 / il Mem. bastic .8 place so, "a harbour allea v s . E into crowde 1 v on's, and ar ouse. 1 dз from eve 'As 1 and Eur 19, 1 and nd – у, the correct ' the wealth of the second second 18 rarily t least, ... par . . y t'a h of ie prosper v w. Dir. La 1796 for harman to see by the dominio of in smite for in the mark mark public pullings, Bedre, ut supra, British, rd (under ' orders the L' Br trah and cathes, were destroyed weish, Mil Rem. iı 92, **93.** by blowing the a, it gunporde The effects of the explosions so shall real the private his -calitant' scarcely one of 403

COD--('OE.

² Francklin, Observations on a Tour from Bengal to Persia, 8.

3 Journ of Roy. As. Soc. ii. 244-Swanstone, Mem. of Primitive Church of Malayala. 4 Evidence before Select Committee of House of Commons on East-India Affairs Public, i. 846 5 Journ. Roy. As. Soc. u. 325-Edge, Description of Seaports of Malabar. Buchanan (Claudius), Christian Researches, 220.

- E I.C. Ms. Doc.
 - •

1 E.I.C. Ms Doc.

² Elphinistonol, Hist of Irela. S14. *****, ³ Cautley, 1 rolongation of Gauges Caule, App n. 4. ***** ⁴ Statistics of N.W. Prov. 64.

any size or value remained standing. On this severe vision such I true families as had add at at end as left the place those the remain able to remain anto abject beging them could remain posses to 1 and and i gh rank a stati Under Dutch and C4 min as very popul ing, be des some Eur de Moples or n a Mu cont mans, H. doce Arabians, Frage Church 5. 10 Armenian, Roganists, and the second mid the op .11tians The Tor store Come sour desc ball a 11 9 deprayed, _ we'. and about is super mions, clergy as course t, i ce mous, a tag and the Trear w t a Dutch chur 1,4 mbre; after werter forces in a of the E share " Me Jens on the Law Parks more recent and showed to compt. J ws that side at this surge outsi t · b'. The at a strike a synthesis here. I stance I in the S.D., Z. n. 15; from (manure, S.E., 155 de f _ Mangal - SF, 25 G , from Bombay, SL, 655 h. 4, from Baller's W 23 (miles , from Madias, SW, 550 1 38 lor. 70 1miles. COD CONDA -A own in the British dist et of Barry, preside y of Madras, I 9 n ile S.I. of Bellary Lat 13 50, long. 77° 50'. ~ CC1'T in the True's discrict of Allygrit is generation of the four-West Provinces, a for the ate in the state of the four miles S 💀 1×11.1 cars a have the end of the improvement J * #* the ye state it is contrad if . **∵**`i` У ેં જે જે હો

en in int in that is in in immediate on shout of our en in the an abazaas i scotta abaze i set there The name of the total is the Land of the State offer the RETURN of the set of the State of the Stat

. _____

404