
Rare section

Dhananjayarao Gadgil Librar,
GIPE-PUNE-017873



TEMPLES AND GHAT ABOVE LAKE, LONAR.

(3)

Rare section

CENTRAL PROVINCES DISTRICT GAZETTEERS

BULDANA DISTRICT

VOLUME A
DESCRIPTIVE

EDITED BY A. E. NELSON, I.C.S.



CALCUTTA
PRINTED AT THE BAPTIST MISSION PRESS

U. 271k D6:71 17873

1. 271-K Wildrawn, From The S. L. S. Library.

PREFATORY NOTE.

The Taluk Reports of the original settlement were written by Major Anderson (Malkapur and Khamgaon) and by Captain Elphinstone (Jalgaon, Mehkar and Chikhli), and those of the revision settlement by Mr. F. W. Francis. The old Berar Gazetteer (1870) by Sir A. C. Lyall is a work of permanent value, and quotations from it have been freely inserted in this Volume. Large extracts have also been taken from Mr. E. J. Kitts' Census Report of 1881, which is still the main authority for the castes and religion of Berar. Part of Chapter I and a few of the articles in the Appendix have been written by Mr. Wilson, I.C.S. Mr. Fermor of the Geological Survey is responsible for the articles on Geology and Minerals. Chapter II, History and Archæology, is the work of Major Haig. The Sections on Botany, Wild Animals and Forests are based entirely on notes supplied by Mr. Shrinivāsulu Naidu, Divisional Forest Officer. Chapter on Agriculture is from the pen of Mr. Clouston, Deputy-Director of Agriculture. Mr. Currie, Deputy Commissioner, has contributed the Chapter on General Administration (IX) and has also read the whole book through in proof. The Editor is also indebted for information on various subjects to Mr. Damle, Pleader of Buldāna, and Mr. L. G. Deshpande, Extra Assistant Commissioner. Mr. Hīra Lāl, Assistant Superintendent of Gazetteer, has given much assistance in the compilation of the Volume.

A. E. N.

NAGPUR: 30th June, 1909.

BULDANA DISTRICT GAZETTEER.

CONTENTS.

				Facing page
LIST OF DEPUTY C	OMMISSIONE	RS WHO	HAVE	• •
HELD CHARGE OF	THE DISTR	ICT	• •	I
CHAPTER I.—GENE	RAL DESC	CRIPTIO	N.	
				Page
Boundaries an	D PHYSICAL	FEATURE	s	1-5
GEOLOGY	• •	• •	• •	5—13
BOTANY	• •			1316
WILD ANIMALS	AND BIRDS			1619
RAINFALL AND	CLIMATE	• •		19-23
CHAPTER II.—HIST	ORY AND	ARCHA	EOLO	GY.
HISTORY	• •			2454
Archæology	• •	••		
CHAPTER III.—POP	ULATION.			
STATISTICS OF P	OPULATION			6071
RELIGION	••			71—100
CASTE	• •	• •		•
SOCIAL LIFE ANI	CUSTOMS			153—165
LEADING FAMILI		• •	• •	_
CHAPTER IV—AGR	ICULTURE	Ç.		,
Sous	• •			178—181
STATISTICS OF C	ULTIVATION	• •		
Crops	• •			183-213
FARM STOCK	••	• •		213225

iv CONTENTS.

CHAPTER V.—LOANS, PRICES, WAGES, MANUFACTURES, TRADE AND COMMUNICATIONS.

				Page
Loans	• •	••		226-239
Prices	• •	••		239243
WAGES	• •	• •		243-247
Manufactures	• •	••		247265
TRADE	• •	••		265-277
COMMUNICATIONS	3. <i>i</i>	••		277—288
CHAPTER VI.—FORE	ESTS AND	MINERAI	JS.	
Forests	• •	••		289298
MINERALS	••			299—309
CHAPTER VII.—FAM	INE	••	• :	310-324
CHAPTER VIII.—LAI	ND REVE	NUE ADMI	IN-	
ISTRATION	• •	• •	• •	325-377
CHAPTER IX.—GEN	ERAL A	DMINIST	RA-	
TION	•			37 8—393
APPENDIX.—Gazettee	er of Tāluk	s, Towns, l	[111-	
portant Villages,	Rivers and	Hills		397-470

LIST OF MAPS AND PHOTOGRAPHS.

			Page
ı.	Temples and ghāt above Lake, Lonār	· · Fre	ontispisœ
2.	District map		I
3.	Geological map		5
4.	North face of temple, Lonar		54
5.	North view of temple west of vill	age	
	Dhotrā		57
6.	Interior of large temple, Sātgaon		74
7.	Old masjid, Anjani Khurd		96
8.	East view of temple, Satgaon		155
9.	Khāmgaon bullock		215
IO.	Interior of a ginning factory		252
II.	Exterior of a ginning factory.		256
12.	A scene at Dhanorā Fair, Jalgaon Tāl	uk	267
1 3.	Map of railways and roads		277
14.	Lake, Lonār		299
15.	Colossal feet and hand, Amrāpur		398
16.	Old temple from north-east, Dhotrā		417
17.	Mosque at Fatehkheldā		418
18.	Enlarged view of temple entra	nce,	
	Kothali	• •	434
19.	Large tank and east of town with	bal-	·
	cony, Lonar		435
20.	Interior of Dharamsāla, Lonār		436
21.	North colonnades of temple, Mehkar		448
22.	Large temple from north, Satgaon		461
23.	Temple and tank, Sendurjanā		462

PARAGRAPH INDEX.

CE	IAPTER I.—(GENERAL	DESCRI	PTION.	
Roundan	ies and Physi	ical Feature	ç		Page
1.	· .				1
_•					2
	Pāyanghāt		••		3
-	Elevation				ib.
•	Rivers				4
Geology-					•
	Geological f	formation, h	ills, etc.		5
7.	Pūrna alluv	•			ib.
8.	Formation	of the alluv	ium		. 9
Botany-				*	٠,٠
9.	Botany	• •	• •		13
Wild An	imals and Bi	rds			•
10.					16
II.			••	• •	18
12.	Deaths from	n wild anim	als	10. = ******	ib.
Rainfall	and Climate-	····			
•	Rainfall				19
•	Influence		1 on ag	ricul-	7
•	ture	• •		• •	21
15.	Temperatu	re and clima	ate	• • >	22
CHAP	TER II.—HI	STORY A	ND ARCI	HÆO LOG	Y.
16.	Hindu peri	od	• •	• •	24
17.	The first ap		Musalmā	ins	25
18.		r Shikkdārs		• •	26
IQ.	The Bahma	anis			27

		Page
History—	•	
20.	War between the Deccan and Khān-	•
	desh	28
21.	Battle of Rohankhed	29
22.	The king of Mālwā invades the	
	Deccan	30
23.	-	31
•	Berär an independent kingdom	32
25.	War with Ahmadnagar	ib.
26.	Daryā Imād Shâh and invasion of	
	Berār	33
27.	Berar annexed to Ahmadnagar	34
28.	Field operations in the Buldana Dis-	
	trict and anarchy at Ahmadnagar	35
29.	Battle of Rohankhed	36
30.	Cession of Berär to Akbar	38
31.	The Ain-i-Akbarī	ib.
32	Accession of Jahangir	39
33⋅	Operations against Malik Ambar	40
34.	The Mughals again checked	41
35.	Defeat of Malik Ambar	42
36.	Buldana again in the hands of the	
	Deccanis	43
37:	War between Delhi and Ahmadnagar	44
38.	Famine	ib.
39.	Fall of Daulatābād and reorganiza-	
ŕ	tion of the Deccan administra-	
	tive divisions	ib.
40.	Accession of Aurangzeb	45
41.	Intrigues against Nizām-ul-Mulk	46
42.	Battle of Shakarkhelda	47
43.	The Marathas	48
44.	Disturbances at Aurangābād and at-	
	tack on Sindkhed	49

	PARAGRAPH II	NDEX.		ix
				Page
History-				
• • • •	The second Maratha wa		• •	50
46.	The Pindaris and the	revenue i	arm-	
	ers	• •	• •	51
47.	Affray at Malkāpur	• •	• •	52
48.	The Assignment	• •	• •	ib.
49.	Progress since the Muti	iny	• •	. 53
Archæolo)g y			
50.	Architectural remains.	Lonar		54
51.	Mehkar	•,•	• •	56
52.	Hindu shrines at Deul	gaon Rāja	and	
_	other places	••	• •	57
5 3•	Fatehkhelda and Roha	nkhed		58
Statistics	CHAPTER III.—POI	PULATIO	N.	
54.		d popula	ation.	
σ,	density, towns and v			· 60
55.	Growth of population	-		62
	Vital statistics	• •	• •	64
57.	Diseases			65
- •	Migration	• •		66
	Occupation	• •		67
	Language. Marāthī	i		69
	Other languages	. .		71
Religion-) " "	1		,-
•	Statistics of religion	:	-	ib.
63.	Hinduism. Popular re	·· diction	• •	
64.	External influences	angion .	• •	72 ib.
65.	Need of Brāhman pries	te	• •	
66.		iw)	• •	73
6 ₇ .	Worship of Devi	• •	• •	ib.
68.	Māroti	• •	• •	74
69.	Ancestor worship	• •		75
* 7.		• •	, . ' ;	ib.

Religion	-contd.		Page
70.	Véneration of heroes and saints	- 4	76
71.	Ghosts	,	77
72.	Demon gods and goddesses		79
73.	Tree worship	• •	80
74.	Serpent worship		81
75·			.82
76.			ib.
77·	Omens		ib.
78.	Worship of implements of h	andi-	,
•	craft	• •	83
79.	The religion of an ordinary Hind	u	84
80.	His actual working belief		86
81.	His standards of right and v	vrong	
•	and his belief as to the consequ	ience	
	if he disregards them		ib.
82.	Lingāyat sect		87
83.	Jainism		90
84.	Muhammadans	• •	92
85.	The religion of an ordinary Musa	lmān	
	and his actual working belief	• •	94
86.	Religious organisation. Religi	ous	
•	officers	• •	95
87.	Five duties of the Muslim law		96
88.	Religious practice		ıb
89.	Conversion to Islām	• •	ib.
· 90 .	Festivals		97
91.	Christians		100
Caste-	•		
92.	Principal castes, number and cupation	i oc-	. 101
no.	Social position of the va	rious	101
93.	castes	11002	102
04	Castes of good social standing		ih

PARAGRAPH INDEX. xi

				Page
Caste—c			•.•	
95.	Castes of infer	-	sition	104
96.	Variety of opi	nion	• •	107
97.	Andh .	•••	• •	ib.
98.	Bairāgi .	·	• •	108
99.	Banjārā .		• •	ib.
100.	Bāri .		• •	110
IOI.	Bedar .			111
102,	Beldār .			ib.
103.	Bhangi		• •	ib.
104.	Bhoi		• •	ib.
105.	Borekar .			112
106.	Brāhman .		• •	ib.
107.	Thread cerem	ony	• •	114
108.	Marriage ceres	nony		115
109.	Burud .			117
110.	Chambhār .			ib.
III.	Dhangar .	,	• •	118
112.	Dhobi .			ib.
113.	Dohor			ib.
114.	Gaoli		• •	119
115.	Ghisādi	• •		120
116.	Golak		• •	ib.
117.	Gond	• •		ib.
118.	Gondhalf		• •	121
119.	Gosāwi			ib.
120.	Gurao	• •	• •	ib.
121.	Jangam			122
122.	Jāt			ib.
123.	Jirāyat		• • • • • • • • • • • • • • • • • • • •	ib.
124.	Jogi			ib.
125.	Joshi	• •	• •	ib.
126.			• •	ib.
127.	Kasār	• •	• •	ib.

Caste—c	ontd. K ä yasth ai				
TOP	Kāvasth ar				
120.	zzaj astii az	nd Parbh	u		123
129.	Khatīk	, .			ib.
130.	Kolhāti				$\imath b$
131.	Kolī				ib.
132.	Koshtī				ib .
1 33.	Kumbhār	•	• •		$\imath b$.
134.	Kunbī		• •	•	$m{i}b$
135.	Lād				129
136.	Lohār		• •		ib.
137.	Mahār. C	ustoms a	and ceremon	ies	ib
138.	Religion	• •		•	130
139.	Superstitio	ns			132
140.	Somas Ma	a hā rs ai	nd other	(livi-	
	sions			• •	ib
141.	Social life	and vill	age duties	of the	
	Mahārs		• •		133
142.	Māli	• 1			134
143.	Mānbhao		• •		136
144.	Māng				ib
145.	Status in v	illage			137
146.	Subdivision	ns			ib.
147.	Customs	and re	eligious o	bser-	
	vances		• •		138
148.	Marāthā	• •			ib.
149.	Mhāli				141
150.	Musalmān		• •		ib.
151.	Panchāl	• •			142
152.	Pārdhi		• •	• •	ib.
153.	Omens and	d ordeals		• •	143
154.	Pathrāt				144
155.	Rājput		• •		ib.
156.	Rangāri				145
157.	Shimpī			• •	ib.

	PARAGRAPH 1	INDEX.		X111
C	.			Page
Caste—co		•		T 4 =
158.	Sonār	• •	• •	145
159.	Sutār	• •	• •	146
	Takāri	• •	• •	ib.
161.	Teli	• •	• •	ib.
	Thakur	• •	• •	ib.
	Vidur	• •	• •	$oldsymbol{ib}.$
•	Waddar	• •	• •	147
•	Wāni	• •	• •	ib.
· 166.	Wanjāri	• •	•••	$m{i}b.$
167.	Criminal classes	• •	• •	150
Social La	ife and Customs—			
168.	Names of villages		• •	15 3
169.	Construction of houses	s	• •	154
170.	Pregnancy and birth of	customs	• •	155
171.	Marriage	• •		158
172.	Death rites	• •	• •	1,59
173.	Standard of comfort	• •		162
174.	Characteristics of the	people '	• •	16 3
Leading	Families—			
175.	General notice	• •	• •	165
176.	Jāgirdārs. The Jād	hav family	of	
	Sindkhed		• •	166
177.	The Nawab of Deulgh	āt	• •	170
178.	Rājā Nemiwant	• •	• •	ib
	Bhingāra Rājā	• •	• •	171
180.	Deshmukhs and Desh	pāndias	• •	174
181.	Kāzis	• •		175
182.	Other families	• •,	• •	176
	CHAPTER IV.—AGE	RICULTURI	₹.	
Soils—				
183.	Classes of soil			178
184.	Formation of soils	. •	<i>:</i> .	181

PARAGRAPH INDEX.

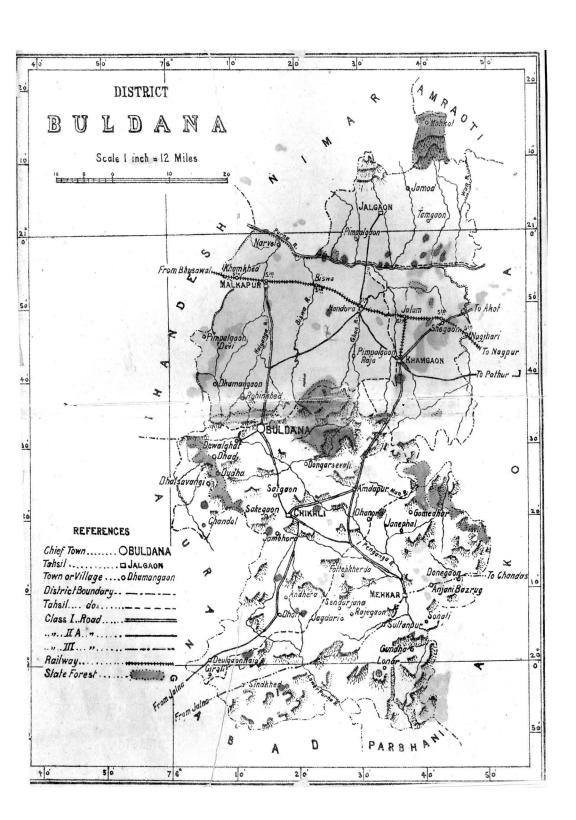
Ctatiotics	of Cultivati	044			Page
	Occupied a		ad areas		· 181
185. 186.	Fallows	na croppe	eu areaș	••	182
		of arone	• •	• •	ib.
•	Statistics of	i crops	• •	• • ,	* 0.
Crops—					.0
188.	Cotton	• •	• •	• •	183
189.	Jarī	• •	. ••	• •	185
190.	Banī	• •	• •		187
191.	Upland Ge	orgian		••	ib.
192.		• •	• •	••	ib.
193.	Rotation		• •	• •	188
194.	Manure		• •	••	189
195:	Seed select	ion	• •	• •	ib.
196.	Insect and	animal pe	ests	• •	190
197.	Cotton wil	t	• •		192
r98.	Cost of cu	ltivation :	and profit		193
199.	Juāri				194
200.	Varieti es	•	• •		195
201.	Rotation				196
202.	Juāri culti	vation	•• ,	• •	ib.
,203.	Harvesting	g and thre	shing juā	ri	197
204.	Winnowin	g			ib.
205.	Juāri pest	s	• •	* *	198
206.	Fungoid	diseases	and p	arasitic	
	weeds	*, *	•••		199
207.	Cost of cu	ltivation			200
208.	Wheat	• •	• •		202
209.	Bājra	••	•*•	• •	204
'210.					205
211.	Diseases a	nd pests	• •		ib.
212.		-			206
213.					207
214.		t			ib.
-	Cost of cu		•		208
-	Cane :		- .	• •	200

PARAGRAPH	INDEX.		XV
			Page
ontd.			
Other crops	• •	• •	211
-	• •	• •	212
Betel-vine	• •	• •	ib.
ock			
Statistics	• •	• •	213
Cattle		••	214
Khāmgaon breed	• •	• •	215
Deterioration and sca	rcity of cattl	e	216
Cattle rearing	• •	• •	217
Buffaloes	• •	••	ib.
Ponies		••	218
Donkeys	• •	• •	ib.
Sheep and goats	• •	• •	ib.
Cattle diseases	• •	• •	219
Weeds and fodder gra	asses	• •	220
Tillage implements as	nd tools	• •	221
The plough (nāgar)	• •	• •	222
Wakhar or bakhar	• •	• •	ib.
Hoes	• •	• •	223
Seed drills	• •	• •	224
The mot		• •	ib.
Hand tools	• •	• •	225
MANUFACTURES,	TRADE A		
Government loans			226
	orivate loans	••	228
_	-	• • •	229
-			23 0
	Propie	- -	-3*
			420
	• •	• •	239
	Other crops Gardens Betel-vine Ock— Statistics Cattle Khāmgaon breed Deterioration and scattle rearing Buffaloes Ponies Donkeys Sheep and goats Cattle diseases Weeds and fodder gratilage implements at The plough (nāgar) Wakhar or bakhar Hoes Seed drills The mot HAPTER V.—LOANS, MANUFACTURES, COMMUNIC Government loans Rates of interest on pankers and moneyle Economic condition of	Other crops	Ontd. Other crops

Prices-	contd.			Page
244.	Wheat			240
	Gram			241
246.		linseed and til		ib.
247.				242
• •	Cotton			243
Wages-				15
249.	Farm-servants			. ib.
250.	Agricultural lab	ourers		245
251.	Other labourers			246
M anu ja	ctures—		•	·
-	Manufactures	• •		247
253.	Dyeing			249
	Metals			ib.
255.				251
256.	Oil-presses and	mills, and suga	rcane	
	mills	• •		ib.
257.	Ginning and pre	ssing factories		252
258.	Miscellaneous			25 3
259.	Weights and me	asures		254
260.	Cotton weights		••	255
261.	Miscellaneous	• •		256
262.	Saka calendar			257
263.	Vikrama Samva	t		259
264.	Fasli year	••	* *	ib.
265 <i>.</i>	Markets		• •	260
266.	Bazar cess			261
. 267.	Fairs			262
Trade-				
· 268.	Cotton trade in	former years		265
269.		-	Ex-	3
•	ports	• •	• •	269
270.	Imports	••		272
271.	Excess of export	s over imports		274

	PARAGRAPH	index.		xvii
				Page
Trade-	contd.			
272.	Railway stations	• •	••	274
273.	Classes engaged in tra	.de	• •	276
Commun	ications—			
274.	Railways and railway	feeder re	oads	277
	Development of road		••	280
276.	Statistics of roads	• •		283
277.	Proposed roads	• •	• •	ib.
278.	Methods of carriage	• •	• •	285
279.	Post and telegraph sy	stem	• •	287
Сна	PTER VI.—FORESTS	AND N	MINERAL	S.
Forests-	 -			
280.		eneral d	escrip-	
	tion	• •	••	289
281.	Types of forest		• •	290
282.				292
283.	Principal forests	• •		.293
_	Forest administratio	n with	income	, ,,,
•	and expenditure	• •		295
285.	Private forests		• •	29 6
286.		• •	• •	297
Mineral:	ç			,
287.	Lake of Lonar			299
•	Working of the lake			30 8
289.	Other minerals	••	••	309
-			-	•
Famine-	CHAPTER VII.—	-FAMIN	E, .	
290.	Early famines			310
291.	The famine of 1896-	-1897		311
292.	Crime	••	. •	314
293.	Public health	÷ •		315
•	The famine of 1899-	-1900	• •	ib.
295.		••		316

	_			Page
Famine-				_
296.		• •	• •	318
297.	Indirect relief	• •	• •	319
298.	Private charity	• •	• •	320
299.	Fodder and cattle	• •	• •	321
300.	Crime and public hea	llth	• •	ib.
301.	General remarks	• ••	• •	3 2 3
	CHAPTER VIII.—LA	ND REV	ENUE	
	ADMINIST	RATION.		
302.	Sovereignty	• •		325
303.	Territorial divisions	• •	• •	326
304.	Tāluk boundaries	• •	• •	327
305.	Early revenue adr	ninistratio	1—	
	pre-Muhammadan	period		330
306.	Early Muhammada	n period	1294	
. •	A.D.—1596 A.D.	• • *		331
307.	Mughal period 1596	A.D. to 172	o A.D.	333
308.	Period of double	Governmen	t (Do	
	Amli), Marāthā a	and Nizām	, 1720	
* 1	A.D.—1803 A.D.	• •	• •	336
309.	Period of Nizām's	sovereignty	1803	
•	—1853 A.D	• •		337
310.	Land tenure and	the positi	on of	•
	revenue officials p	rior to 185	3	33 9
311.	Early British admin	istration	• •	342
312.	Berār survey and se	ttlement s	ystem	- 346
313/	Land tenure			350
314.	Malkāpur, Khāmga	on and J	algaon	
:	tāluks. Original	settlement		351
315.	Revision settlement	• •	• •	355
316.	Chikhli tāluk. Orig	ginal settler	nent	359
317.	Revision settlement			361
318.	Chikhli tāluk since s	settlement		364
310.	Mehkar tāluk. Old	settlement		364



	PARAGRAPH I	NDEX.		AIA
				Page
320.	Revision settlement		• • •	366
321.	Mehkar tāluk since	the 1	revision	
Ü	settlement		• •	369
322.	Tenures. Ryotwāri te	enure		370
·323.	Jāgīr tenure			3 7 1
324.	Cesses	• •	••	375.
Снар	TER IX.—GENERAL	ADMIN	NISTRATIO	N.
325.	District Subdivisions a	ind Sta	ff	37 8
326.	Land Record Staff	•		379
327.	Litigation and crime		• •	38 0
328.	Statistics of revenue		• •	'. ib.
329.	Excise. Country liqu	or	• •	381
330.	Tāri		• •	383
331.	Opium	• •	• •	ib.
332.	Gānja	• •		384
333-	General		• •	385
334.	Registration	• •	• •	.3 86
335∙	District Board			ib.
336.	Municipalities	• •	• •	387
337.	Village Sanitation		• •	ib.
338.	Public Works	• •	• •	388
339.	Police	• •		ib.
340.	Village servants		• •	389
341.	Jail		• •	3 9 0
· 342.		• •		391
343-		• •	• •	392
344.	Vaccination	. •	• •	39 3
345-	Veterinary dispensari	ies		ib.
APPENI	oixGAZETTEER O	F TA	LUKS, TO	OWNS,
IMPO	ORTANT VILLAGES.	RIVE	RS AND H	ILS.
Name (of Place—			
Aj	anta Hills	• •	••	397
Ar	nrāpur :.	••	• •	398

Name of Place—conto	1.			Page
Anjani Khurd	••			399
Asalgaon				ib.
Badner				400
Bālāghāt	• •			ib.
Bān River		• •		401
Buldana Town	• •	• •	. •	402
Chandol				405
Chāndur or Bisw	a bridge	• •		406
Chikhlī Tāluk	.,			ib.
Chikhlī Town	• •		• •	410
Datāla	• • •	• •	••	411
Deulgaon Mahi o	r Deulgae	on Pathān		ib.
Deulgaon Rāja	••	• •		ib.
Deulghāt	• •	• •		413
Dhālsāwangi	• •	• •	• •	415
Dhanorā	• •	,		416
Dhotrā ''		• •	• •	417
Dongaon	• •	• •		418
Fatehkheldā	• •	• •	• •	ib.
Geru Mātargaon	• •	• •	• •	420
Girdā	• •	• •	• • •	ib.
Gyan River	• •	• •	• •	421
Itkhed		• •	• •	ib.
Jālamb [.]	• •	• •		ib.
Jalgaon Tāluk	• •	• •	• •	422
Jalgaon Town	•	• •	• •	426
Jāmbhora	• •	• •		427
Jāmod	••	• •		ib.
Jānephal	• •	• •		428
Kalambeshwar	••	• •	• • '	ib.
Khāmgaon Tālul		••	• •	ib.
Khämgaon Town	1	• •	• •	431
Kothali	• •	••	• •	434
Lonār				135

P	ARAGR	APH INDEX.		xxi
Name of Place—con	td.			Page
Lower Pūrna R			• •	437
Madha		• •	•	ib.
Malgi		• •		ib.
Malkāpur Tāluk	ĸ.	. •		438
Malkāpur Town				441
Män River	• •	• •		4 4 3
Māsrul	•.•	• •		ib.
Mātargaon Buz	ruk	. •		444
Mehkar Tāluk	• •	• •		ib.
Mehkar Town		• •		448
Nalgangā River		• •		450
Nalkund		• •	• •	45I
Nāndurā Buzru	k	, • •		ib.
Nāndurā Khurd	i	• •		452
Narwel		a •	• •	ib.
Pahur Jirā				453
Pāturda		• •	• •	<i>ib</i> .
Pāyanghāt	• •	g *		ib.
Pengangā River				454
Pimpalgaon Dev	r i	• •		455
Pimpalgaon Kāl	le			ib.
Pimpalgaon Nāt	th			456
Pimpalgaon Rāj	a	• •	• •	ib.
Pimpalner		• •		457
Pūrna River		• •		ib.
Rājura	• •	• •	• •	458
Rohankhed		• •		459
Sākegaon		• •		460
Sātgaon				461
Sendurjanā	• •			462
Shāhpur		• •	• •	463
Shegaon Town		• •	• •	ib.
Sindkhed		• •	• •	465
Sivani	• •	* *		466

Name of Place—cont	ŀď			Page
Sonāla		• •	• •	467
Sonāti		. •	• •	ib.
Sungaon			• •	468
Tārāpur		• •		ib.
Undri				469
Vishwagangā Ri	ver	• •		ib.
Wadhawā	• •	• •	• •	ib.
Warwand				ih

List of Deputy Commissioners who have held charge of the Buldana District, with the dates of their periods of office.

		Period.		
		Names.	From	To
×	ſI.	Mr. Т. H. Bullock	1853	13-9-1857
North Berär.	2.	Captain Meadows Taylor	14-9-1857	End of Feb., 1858
North		Mr. T. H. Bullock	End of Feb. 1858	End of Dec., 1858
	-3⋅	Captain J. G. Hamilton	Jan. 1859	
	4.	Lieut. J. G. Bell	1861	
	5.	Captain J. Stubbs	1862	20-5-1864
	4.	Captain J. G. Bell	21-5-1864	1866
	6.	Major J. Allardyce	Jan. 1867	27-3-1868
	7.	Mr. C. Hordern	28-3-1868	27-3-1869
	7· 8.	Mr. Taj-ud-din Husain	28-3-1869	5-4-1669
	9.	Captain H. C. Menzies	6-4-1869	31-7-1869
	10.	Captain K. J. L. Mac-	•	
		kenzie	1-8-1869	21-1-1870
		Major J. Allardyce	22-1-1870	9-3-1872
	II.	Mr. A. Elliott	10-3-1872	11-3-1872
	12.	Captain A. Farrer	12-3-1872	7-4-1872
	13.	Captain R. Bullock	8-4-1872	6-11-1872
	14.	Major R. H. Hudleston	7-11-1872	17-4-1876
	15.	LieutCol. J. T. Bushby	18-4-1876	25-4-1879
	16.	Major R. S. Thompson	26-4-1879	25-7-1879
		LieutCol. J. T. Bushby	26-7-1879	24-9-1880
		Major R. S. Thompson	25-9-1880	6-10-1880
	17.	Mr. A. J. Dunlop	7-10-1880	31-12-1880
	_	LieutCol. J. T. Bushby	1-1-1881	29-3-1881
	18.	Mr. H. B. Knowlys	30-3-1881	6-7-1881
		LieutCol. J. T. Bushby	7-7-1881	11-9-1881
		Mr. H. B. Knowlys	12-9-1881	24-10-1881
	19.	LieutCol. D. W. Laugh-		
		ton	25-10-1881	23-12-1881
		LieutCol. J. T. Bushby	24-12-1881	31-12-1881
		LieutCol. D. W. Laugh-	1.	
		ton	1-1-1882	6-4-1882
		Colonel H. C. Menzies	7-4-1882	6-11-1884
		Major R. S. Thompson	7-11-1884	16-11-1884

		Period.		
	Names.	From	То	
	Colonel H. C. Menzies	17-11-1884	19-6-1885	
20.	LieutCol. J. FitzGerald	20-6-1885	3-10-1885	
	Colonel H. C. Menzies	4-10-1885	21-6-1886	
21.	Mr. H. S. Nicholetts	22-6-1886	20-8-1886	
22.	LieutCol. H. C. A.			
	Szczepanski Lieut. Col. R. S. Thomp-	21-8-1886	17-11-1886	
	son	18-11-1886	7-4-1887	
23.	Mr. R. Obbard, I.C.S	8-4-1887	22-9-1887	
•	Mr. H. S. Nicholetts	23-9-1887	26-11-1888	
	Col. H. C. A. Szcze-			
	panski	27-11-1888	4-2-1889	
	Mr. R. Obbard, I.C.S	5-2-1889	19-2-1889	
	Col. H. C. A. Szcze-			
	panski	20-2-1889	2-8-1889	
24	Mr. Muhammad Yasin	_	,	
	Khan	3-8-1889	4-11-1889	
	Col. H. C. A. Szcze-	-		
	panski	5-11-1889	15-11-1889	
	Mr. Muhammad Yasin		1	
	Khan	16-11-1889	19-12-1889	
	Col. H. C. A. Szcze-			
	panski	20-12-1889	21-5-1891	
	Mr. Muhammad Yasin			
	Khan	22-5-1891	14-6-1891	
	Col. H. C. A. Szcze-		6 0	
	panski	15-6-1891	4-6-1892	
25.	Kumar Shri Harbhamji	, , , , , , , ,		
	Rawaji Col. H. C. A. Szcze-	5-6-1892	5-7-1892	
	panski	6 = = 2000	70 0 7800	
26.	Col. E. J. Gunthorpe	6-7-1892	19-3-1893	
201	Col. H. C. A. Szcze-	20-3-1893"	30-11-1893	
	panski.	1-12-1893	14-4-1894	
	Kumar Shri Harbhamji	1-12-1093	14-4-1094	
	Rawaji	15-4-1894	14-6-1894	
	Col. H. C. A. Szcze-	~3-4-1094	14-0-1094	
	panski	15-6-1894	23-8-1894	
27.	Mr. H. Godwin-Austen	24-8-1894	24-12-1894	
28.	Major W. Hastings	25-12-1894	21-9-1895	
29.	Lieut. D. O. Morris	22-9-1895	21-10-1895	
30.	Mr. F. W. A. Prideaux.	22-10-1895	8-12-1895	

Names.		PEI	RIOD.
		From	То
31.	Captain R. P. Colomb	9-12-1895	31-3-1898
	Mr. H. Godwin-Austen	1-4-1898	14-7-1898
32.	Mr. Rustomji Faridoonji	15-7-1898	16-10-1898
	Mr. H. Godwin-Austen	17-10-1898	22-7-1900
	Major R. P. Colomb	23-7-1900	9-7-1901
	Mr. Rustomji Faridoonji	10-7-1901	3-9-1902
33.	Munshi Aziz-ud-din	4-9-1902	18-9-1902
	Mr. Rustomji Faridoonji	19-9-1902	15-3-1903
34.	Captain T. C. Plowden	16-3-1903	1-4-1903
	Kumar Shri Harbhamji	0 , 0	' '
	Rawaji	2-4-1903	31-8-1905
35.	Major R. P. Horsbrugh	1-9-1905	13-3-1906
36.	Mr. B. Clay	14-3-1906	15-11-1906
37.	Mr. F. L. Crawford	16-11-1906	25-5-1907
-	LieutCol. R. P. Colomb	26-5-1907	7-11-1908
38.	Mr. A. C. Currie	8-11-1908	

APPENDIX.

CAZETTEER OF TALUKS, TOWNS, IMPORTANT VILLAGES, RIVERS AND HILLS.

APPENDIX.

GAZETTEER OF TALUKS, TOWNS, IMPORTANT VILLAGES, RIVERS AND HILLS.

Ajantā 1 (or Inhyadri) Hills.—The southern portion of the Buldana District is covered by the Ajanta hills. This range, also called the Chandor, Satmala, or Inhyārdi hills, and Sahyādriparbat in Hyderābād territory, consists of a series of basalt pinnacles and ridges of the same geological formation as the Western Ghats, from which it breaks off at right angles near Bhanvad in Nasik District (Bombay) and runs nearly due east, with a general elevation of 4000 feet or more, for about 50 miles, to near Manmad, where there is a wide gap through which the Great Indian Peninsula Railway passes. From Ankai, south of Manmad, the range runs eastwards at a lower level for about 20 miles, widening into the small tableland of Rājāpur. At Kāsāri there is a second gap, from which the hills run north-eastwards for about 50 miles, dividing Khāndesh District from Aurangābād, to near Ajantā. Thence they again turn eastwards into Berār, entering the Buldana District, and pass on into Akola and Yeotmāl. The Hyderābād Districts of Parbhani and Nizāmābād are traversed by the southern section. of the range, locally called Sahyadriparbat. The length of the latter is about 150 miles, and of the section called Ajanta about 100. The range forms the northern wall of the Deccan tableland, and the watershed between the Godāvari and Tāpti valleys, rising in parts of Berār into

¹ The article on the Ajanta range is a reprint from the Imperial Gazetteer.

398 AMRAPUR.

peaks of over 2000 feet in height. The old routes followed by traders and invading armies from Gujarāt and Mālwā enter the Deccan at the Manmad and Kasari gaps, and at the passes of Gaotāla and Ajantā. At the last-named place in the Nizām's Dominions, are the famous Buddhist cave-temples of Ajanta. The range is studded with hill forts, most of which were taken from the Peshwa's garrisons in 1818. The most notable points are Mārkinda (4384 feet), a royal residence as early as A.D. 808, overlooking the road into Baglan, and facing the holy hill of Saptashring (4650 feet); Raulyā-Jaulyā, twin forts taken by the Mughals in 1635; Dhodap, the highest peak in the range (4741 feet); Tudrai (4526 feet); Chandur, on the north side of the Manmad gap; Ankai, to the south of the same; Mānikpuni, on the west side of the Kāsāri gap; and Kanhira, overlooking the Patna or Gaotala pass. The drainage of the hills, which in Bombay are treeless save for a little scrub jungle in the hollows at their feet, feed a number of streams that flow northwards into the Girnā or southwards into the Godavari. Beyond Bombay the hills are well wooded and picturesque, and abound in game. In Hyderabad they form the retreats of the aboriginal tribes, and in Yeotmal District are peopled by Gonds, Pardhans and Kolams, as well as by Hindus. The hills are mentioned in the Ain-i-Akbari under the name of Sahia or Sahsā.

Amrapur.—A thriving village in the Chikhlī tāluk, situated 14 miles west of Chikhlī on the road to Khāmgaon. The population in 1901 was 3174; its area is 11,076 acres, and it pays a land revenue of Rs. 8662. There are Urdū and Marāthī schools and a police Stationhouse. A weekly bazar is held but the trade is of little importance. On the summit of a small hill about half a mile to the south of the village stands a fine modern temple dedicated to Bhawāni, of whom there is an image

COLOSSAL FEET AND HAND, AMDAPUR.

bedaubed with red lead in the sanctuary which is curiously lit from above in such a way as to throw the full light upon the image; to the spectator, seeing it only through the chink in the door, the mandap being nearly dark, the effect may be somewhat startling. On the temple is an inscription of eight lines, the characters of which are Near it are some fragments of two colossal statues, consisting of two pairs of feet, so that the statue must have stood about fifty feet high. Other fragments built into and lying round a temple dedicated to Mahādeo seem to point to the former existence of an older building, probably a Hemādpanthī temple. This is confirmed by local tradition. The village contains a local Board school, a P.W.D., inspection bungalow, a sarai, a police stationhouse, a sub-registrar's office, and a branch post office. A weekly market is held on Wednesdays.

Anjani Khurd.—A village in the Mehkar tāluk, 9 miles south-west of Mehkar on the old Bombay-Nāgpur road. Its population in 1901 was 995, and it pays a land revenue of Rs. 3792. It has a Board school, an opium shop, and a cattle pound. A weekly market is held on Saturdays. The village contains an old step well with a flight of steps, and a little room on the south side; also an unfinished masjid built up solidly to the crowns of the arches all around. In general design the building is similar to the mosque at Fatehkheldā.

Asalgaon.—A village in the Jalgaon tāluk lying on the main road from Jalgaon to Nandurā, 3 miles south of Jalgaon. The population is 2508, and it pays a land revenue of Rs. 8696. A large weekly bazar is held every Tuesday which is attended by about 7000 people. The bazar has been equipped by the local Board with chabūtras and shelters, and shade is also afforded by numerous fine nīm trees. The principal articles dealt in are teakwood, bamboos, cloth, cattle, hides, grains, betel leaves,

meat, fruit and vegetables. The village contains a large Local Board vernacular school, a branch post office, and a sarai. A ginning factory belonging to the Khāmgaon Ginning Company is also located here.

Badner.—A village in the Malkāpur tāluk lying 10 miles to the south-east of Malkāpur on the right bank of the Vishwagangā river. It is also called Badner-Bhuljī from one Bhuljī Marāthā who was its first inhabitant. Its population in 1901 was 3248 as against 3067 in 1891. The land revenue of the village is Rs. 8878, and its area 6582 acres. A weekly market is held on Saturdays.

Bālāghāt.—The upland country of Berār above the Ajantā ridge sloping southwards beyond the ghāts or passes which lead up to it from the north. Here is the extreme northern limit of the tableland of the Deccan; the sides and summits of the outer hills are covered with low forest; from their crests the main slope of the lands is southward; wide basalt downs follow each other in successive expanses of open fields sloping down to shallow channels which carry off the water like gutters between two pents of a low roof. The trees are finer and the groves more frequent than in the valley below; water is more plentiful and nearer to the surface. This is the character of much of the Bālāghāt highlands in the west of Berar where they fall southward toward the Nizam's country by a gradual decline and by a series of ridges or But the whole face of the Balaghat has no uniform features; it stretches into downs and dales where it is most open; then it gets broken up into flat-topped hills and steep ravines; while in its eastern section the country is still more sharply accentuated by a splitting up of the main hill range, which has caused that variety of low-lying plains, high plateaus, fertile bottoms and rocky wastes which is sketched in the description of the Yeotmāl District. The country comprised in the tāluks of Chikhlī and Mehkar forms part of the Bālā-ghāt.

Ban River. A river which, rising in the Melghat, flows down from the north for some distance along the eastern boundary of the Jalgaon taluk and thence turning a little to the west runs past Wankhed and Paturda and eventually empties itself into the Pūrna. The Bān is a speciality and the best of the District streams. As traced on the map she seems, with a few wriggles and curves, to run in an almost direct course from her source on the hills into the Pūrna. This causes her water in some places to flow rapidly; and up to or within a mile or so of the Purna her bed is stony. On quitting the hills she passes for five miles through the undulating inferior soil at its foot and there does not differ from other district streams. About here after the rains, she subsides into a succession of pools at various distances from each other. When she enters the region of black soil the stream takes a stony channel laid on a deep loam deposit varying in width between false banks from one-eighth to half a mile. These false banks of muram and trap rock, rugged and washed-out looking, become more and more prominent as the river approaches its confluence with the Purna. The loam deposit between the stream and these false banks is occupied with permanent gardens irrigated from wells except where the strip is too narrow for any but a little casual cultivation. From Warkhera to Katikher, 6 miles, the channel is a dry bed; but from the latter point to the Pūrna it contains water dammed here and there all through the year. The course of this river, in strange contrast with the brown line of rugged bank, can be traced by a continuous green line marked by the trees growing along its real banks which are so low that the tree tops can only be seen when near at hand.

Its distance within the District, roughly measured from the map, is about 25 miles.

Buldana Town.—The headquarters town of the District situated in 20° 32' N. and Situation and people. 76° 14' E. on the metalled road 28 miles to the south of Malkapur station of the Great Indian Peninsula Railway. There is a daily mail tonga service between Buldana and Malkapur. The area of the town is 495 acres, and it stands at an elevation of 2190 feet. The climate of the town is good, and it is the coolest place in Berär next to Chikalda. Buldana is probably a corruption of Bhīl-thāna, the place of Bhīls. Very little is known of its early history, but when Berar first fell into the hands of the British in 1853 it was divided into two districts, one of which was known as North Berār with its headquarters at Buldana. North Berar included the whole Pāyanghāt valley, that is to say, the present Amraoti District, the northern half of Akola, and part of Buldana. In 1857, the year of Mutiny, Colonel Meadows Taylor was appointed Deputy Commissioner of North Berar, and in his autobiography he quotes the note he received from the Resident: 'Go to Berar directly and ' hold on by your eyelids. I have no troops to give you, ' and you must do the best you can. I know I can depend 'upon you and I am sure you will not fail me.' Colonel Meadows Taylor refers to the beautiful wooded ravines and the picturesque morning rides at Buldana, but his stay there was very short, as his important work lay in the valley below. After the Mutiny the province was reconstituted, and Akola became the headquarters of West Berär. In 1867 Buldana again came into prominence, when it was selected as the headquarters of the District. Its population in 1867 is unknown, but it was 2979 in 1881, 3243 in 1891, and 4137 in 1901, thus showing an increase of 39 per cent. in 20 years. In 1901 the population comprised 3229 Hindus, 795 Mahommedans, 23 Jains, 114 Christians, and 12 others. Buldāna pays a land revenue of Rs. 1726. The Malkāpur-Chikhlī road practically divides the town into two portions—that lying to the west of the road being called the old village, and that lying to the east of it being called the new town. The Civil Station lies to the south-west of the town.

As the headquarters of the District, Buldana contains the usual executive and civil Public institutions. courts with the exception of a tahsīl which is located at Chikhli 14 miles to the south. It also has a hospital, a veterinary dispensary, a jail, an observatory, a circuit house, a combined dak and inspection bungalow, a sarai, a fine camping ground, a European club (located in the old magazine), a native club with a library, and a cemetery. In the new town there is a Government school for girls in which education is given free of cost. The average daily attendance is 55. A weekly market is held on Sundays, but the trade of the place is small, and it is only during the cotton season that any business is done. Foreign and country liquor shops, gānja and opium shops are located here. There is a combined post and telegraph office.

The Municipality was established on the 1st of April, 1893. The Committee is composed of 12 nominated members. The Municipal area is 530 acres. The average annual receipts, derived mainly from Government contributions, water tax and cattle pounds, during the seven years ending 1907-08, amounted to Rs. 13,181. The average annual expenditure during the same period was Rs. 13,085, the main heads of expenditure being water-works, conservancy, arboriculture, public garden, education, hospital and dispensaries. The Hindustani and Marathī schools for boys are main-

tained by the Municipality, the daily average attendance in them being respectively 22 and 208. Four English classes have been attached to the Marāthī school and are chiefly maintained from the annual contribution, locally raised, amounting to Rs. 780. The opening of a High School is under contemplation. The public garden has till recently been in charge of the Municipality. The annual income derived from the sale of mangoes, other fruits and vegetables, together with a fixed annual contribution of Rs. 300 from Government, amounted to Rs. 931 in 1906-07, and Rs. 623 in 1907-08. The expenditure during the same period amounted to Rs. 1155 and Rs. 1335, respectively. From the 1st of April, 1909, this garden was transferred from Municipal to Provincial management.

The town of Buldana is supplied with drinking water from the Satrabar tank (so called Water-supply. after the large bar (banyan tree) situated close to the north-western extremity of the tank) about a quarter of a mile east of the Buldana Civil · Station. The tank was constructed in 1891, and water began to be supplied in March 1892. The total outlay on the construction of a tank amounted to Rs. 98,902. The Satrabar tank has a catchment area of 410 acres, the tank itself having an approximate area of 7 acres. The water is pumped by means of two direct acting Duplex Cornish suction and force pumps into a reservoir which commands practically the whole of the Civil Station and town of Buldana. The reservoir is divided into two compartments, each with a capacity of 55,000 gallons, and the water is passed down from these through 6" pipes and distributed to the Civil Station and town by means of 30 stand-posts and 53 private connections. The daily authorized supply of water is 40,000 gallons at 10 gallons per head of population for 24 hours; but this

supply could not at first be maintained on account of the weakness of the band puddle. The tank was overhauled in 1908 and a fresh puddle laid up to 115 reduced level, and the waste weir level was raised from 110 to 112 which will enable an additional volume of water, representing about three months' supply, to be impounded. The total capacity of the tank is now 4,338,701 cubic feet. With a view to reduction of expenditure which works out at 5 as. 8 pies per 1000 gallons, the question of substituting an up-to-date oil engine with suitable pumps for the present machinery is under consideration. This change is expected to reduce the expenditure to about 3 as. per 1000 gallons. The water-works are in charge of the Public Works Department, and are maintained at an average annual cost of Rs. 3500, of which one-fourth is provided from Provincial Funds and the remainder from Municipal funds. Besides the Satrabar tank there are five other tanks, viz., the 'Bullock tank' which suplies water to the public garden, the 'Chinch Talao,' the 'Dhobi Talao,' the 'Lendi Talao,' and the 'Tar Talao.' These tanks only hold water for about eight months and dry up in the hot weather.

Chandol.—A fairly large village in the Chikhlī tāluk 14 miles west of Chikhlī. Its population in 1901 was 1629, and it pays a land revenue of Rs. 4743. It contains four old temples, one dedicated to Narsinha, one to Mahālakshmi, and two to Mahādeo. The principal building of the temple of Narsinha is octagonal in form; the hall in front quadrangular. It is profusely sculptured. Repairs are sometimes carried out by subscription and the top has been rebuilt of brick and mortar. It has an inām land of an annual rental of Rs. 6 for its support. The temple of Mahālakshmi is in good repair, and is covered with sculpture. The temples of Mahādeo are octagonal in form, and the front halls or mandap recoctagonal in form, and the front halls or mandap

tangular, most of which have fallen. The top of one of the temples has been rebuilt of bricks in mortar.

Chandur (or Biswa Bridge).—A village in the Malkāpur tāluk, and a station on the Nāgpur branch of the G. I. P. Railway to the east of Malkāpur. To the west of it runs the Vishwagangā or Biswa river, over which a railway bridge has been built. Hence the village is sometimes called Bishwā Chāndur or Biswa bridge. Its population in 1901 was 2732 as against 2712 in 1891; its area is 3073 acres, and the land revenue demand Rs. 5562. The District Board maintains a Hindustāni and a Marāthī school. The village has a branch post office and a Local Board sarai. A weekly market is held on Sundays.

(Chikhli Tāluk.) A tāluk lying between 20° and 20° 37′ N. and 75° 57′ and 76° 42′ E. with an area of 1009 square miles.

It consists of 299 Government and eight jagir villages. The Chikhli or Deulghat taluk as it was formerly called, is one of the hill tālüks of Berār and lies entirely in the Bālāghāt, the southern plateau of Berār. It is bounded on the north by the Malkapur taluk; in the east it borders upon Mehkar and Khamgaon tāluks, and in the south it abuts on the Mehkar tāluk and on His Highness the Nizām's Dominions which it likewise touches in the west. The greater portion of its lands lies on the Ajanta range of hills which enters the Berar Districts from the southwest and forms the basis of an extensive tableland which comprises a large portion of southern Berar. The tableland inclines gently towards the south-east; in which direction the Penganga, which is its main drainage, takes its course, dividing the plain in almost equal halves and finally debouching in the Wardha. (The elevation of the tableland as a whole is about 1800 feet above the sea-level, and this, small as it is, makes a very perceptible difference in the climate which is far cooler than that of the valley below. The pargana of Dhar on the western boundary lies at a lower level, being separated from the remainder of the taluk by a ghāt some 300 feet in height. The tāluk, measured from north-east to south-west, has an extreme length of 56 miles, its greatest breadth from east to west being 42 miles. But south of the town of Chikhli the width of the tāluk rapidly decreases until in the south-west corner in the neighbourhood of the village of Deulgaon Rājā it has dwindled to a few miles only. The northeastern portion of the taluk is of a very rugged description: many of the villages here situated still remain unpopulated, and cultivation is scanty; it is here that the Geru-Mātargaon forest reserve has been formed, much of the country being fairly well timbered and more fitted for forest growth than for cultivation. (The taluk on the whole consists of a series of plateaus intersected by ravines containing generally a plentiful supply of water. There are no rivers of any importance in the taluk except the Pengangā already alluded to, but it has hardly assumed the character of a river until it has left the tāluk.

The population of the tāluk in 1901 was 129,590 persons or 21 per cent. of that of the District. In 1891 the population was 150,098, and in 1881, 140,111 persons. The increase in the first decade was 7'2 per cent. as against the District figure of 5'7, and the decrease in the second decade was 13'7 per cent. against the District figure of 9'6. The decrease was due to the two famines of 1896-97 and 1899-1900. The tāluk contains three towns, Chikhlī, the headquarters (5889), Deulgaon Rājā (6293), and Buldāna, the headquarters of the District (4137), and 310 villages of which 41 are uninhabited; 12'59 per cent. of the population live in towns, and 87'41 per cent. in

villages. The total density of population was in 1907 128 persons to the square mile, and that of the rural population 112. Besides the three towns, the following three villages in the taluk contained a population of more than 2000 persons in 1901:—Amrapur, Undri, and Deulghat. There were also 16 villages having a population of more than 1000 persons.

The taluk cannot boast of that luxuriance of vegetation which is one of the charac-Agriculture. teristics of the valley of Berar, and the soils here are very much inferior to those found in Malkapur, Khamgaon and Jalgaon taluks. However, the climate and soils permit of the kharif as well as some of the rabi crops being cultivated with success, the latter especially in the valleys of streams. The kharif crop consist of juari, cotton, tur, etc., and the rabi, wheat, gram and masūr only. Linseed, which is one of the chief rabi crops in the valley of Berar, does not thrive at all as the ground is too dry for it. At the revision settlement the figures for five years' (1890-1894) show that out of the total area of 459,708 acres under cultivation juāri was the crop most largely cultivated, 130,000 acres or 24.6 per cent. being annually devoted to its growth; this was followed closely by cotton with 100,000 acres or 21.6 per cent. The next in importance was wheat with 70,000 acres or 15.3 per cent. The area under grass and fallow, 82,000 acres or 18 per cent. of the whole, was very extensive, but the nature of the country in a measure accounts for the excess. A large proportion of this area lies in the uninhabited villages in the north-east of the taluk, but the steep faces of the ravines with which the rest of the country abounds are incapable of being brought under cultivation, and tend to swell the total. They are, however, serviceable as affording grazing areas for the village cattle.\ In 1907-08 out of

the total village area of 513,316 acres, excluding State forests, 482,467 acres or 94 per cent. were occupied for cultivation. The total cropped area, excluding double-cropped area, was 366,449 acres or 76 per cent. of the occupied area; of this juari occupied 130,435 acres or 36 per cent; cotton 126,781 acres or 34½ per cent., and wheat 25,006 acres or 7 per cent. The irrigated area was 10,124 acres.

At the original settlement (1866-67) the 305 Government villages were divided into four Land revenue. groups and settled with a dry crop maximum acreage rate varying from R. 1 to R. 1-12. The occupied land for cultivation was 223,151 acres, and the assessment was Rs. 1,68,083, the incidence per acre falling at As. 10-3 per acre. During the currency of the settlement the occupied area increased, and at the time of the revision settlement it stood at 458,316 acres with an assessment of Rs. 2,95,592, the incidence per acre being As. 10-4. At the revision settlement which came into force in 1896-97, the villages were divided into three groups and rated at R. 1-6 to Rs. 2. The occupied area according to revision survey was 457,655 acres, and the revised assessment increased to Rs. 3,68,777, giving an incidence of As. 12-11 per acre. The increase in revenue thus amounted to Rs. 75,185, being 24.8 per cent. in excess of the previous demand. The land revenue demand for 1907-08 was Rs. 3,66,925, of which Rs. 3,65,247 were collected during the year.

For purposes of land records the tāluk is divided into five Revenue Inspectors' circles, with headquarters at Buldāna, Dhār, Amrāpur, Andhera and Chikhlī. The tāluk forms one police circle under an Inspector with six stationhouses at Chikhlī, Buldāna, Dhār, Andhera, Amrāpur, and Deulgaon Rājā, each under a Sub-Inspector. The

tāluk is well provided with roads. Buldāna, the District headquarters lying in this tāluk, is connected with the railway by a made road 28 miles in length running to the Malkāpur station.

Chikhlī Town.—The headquarters of the taluk bearing the same name. It is situated in 20° 21 N. and 76° 18' E. on the high road which runs from Malkapur to Mehkar at a distance of fourteen miles from Buldana. A metalled road runs from Chikhli to Khamgaon via Amrāpur. The population was in 1901 returned as 5889. having increased from 4672 in 1891 or by 26 per cent. The principal inhabitants are Hindus, numbering 4629, and next to them come Muhammadans with a figure of 1165. The area is 4446 acres, and land revenue Rs. 3928. The largest bazar in the taluk is held here on Mondays at which a considerable amount of business is done. Ralli Brothers have a ginning factory of forty gins here, and there is a small factory owned by some native traders. The tahsili, inspection bungalow. Anglo-vernacular school, dispensary; combined post and telegraph office, and police station-house are the principal official buildings. There are also an Urdū school, a girls' school, and a dharmshāla known as 'Coronation Dharmshāla.' A bonded warehouse is under construction. Chikhli has about 20 shops of moneylenders and over 50 shops of cloth merchants and others. For sanitary purposes a small conservancy establishment is maintained by the District Board. There is a dargah or tomb of Madan Shāh Wali in whose honour an urus or anniversary is held every year at which about 500 people assemble from the surrounding villages. The dargāh has some inām land for its support. A temple of Mahadeo to the west of the village is of some archæological importance. The top was rebuilt about 40 years ago, and other buildings have been added to it.

Datala.—A village in the Malkāpur tāluk lying about 6 miles south of Malkāpur. To the west runs the Nalgangā river, and to the east passes the Malkāpur-Buldāna road with its mail tongā service. The village has a large colony of Pājne Kunbīs who are very hardworking cultivators. Its population in 1901 was 2224 against 1948 in 1891; its area is 4759 acres and the land revenue demand is Rs. 8836. The District Board maintains a vernacular school. The village has a branch post office and a Local Board sarai.

Deulgaon-Mahi, or Deulgaon-Pathan.—A village situated on the banks of the Lower Purna on the high road to Deulgaon Rājā at a distance of about 38 miles to the extreme south of Buldana in the Chikhli taluk with a population of 901 persons; an area of 4725 acres, and paying a revenue of Rs. 2021. The village is called Deulgaon-Mahi from the goddess 'Mahi' worshipped by Kasars who originally inhabited the village. Certain Pathans of Jaffrabad, which lies about 12 miles to the west of the village in His Highness the. Nizām's Dominions, are said to have rendered some assistance to the Nizam who conferred on them certain inām lands and the patelki of the village; and since then it has been called Deulgaon-Pathan. Some of the descendants of these Pathans are still living, and hold the office of patel in rotation. The village contains an old garhi mostly in ruins and occupied by the Pathans, a Marāthī school attended on an average by 43 boys every day, a branch post office, opium and liquor shops, and a comfortable dàk-bungalow. A weekly bazar is held on Sundays. Blankets are locally manufactured by the Dhangars.

Deulgaon-Rājā.—A town in the Chikhlī tāluk situated on the Khāmgaon-Jalna road, 49 miles to the south of Buldāna, and lying in 20° 1′ N. and 76° 5′ E. Its

original name was Dewalwari, from a wari or hamlet close by. This wari is said to have been increased in extent and population by Rāsoji, a natural son of a decendant of the Jādhao Rājās of Sindkhed, some time in the seventeenth century. Rāsoji invited people of all trades and professions to come and settle at Dewalwari, whose name was changed to Deulgaon as the place increased. The shape of the town is that of a gnomon and its area It was once fortified by a wall, which is is 102.8 acres. now in ruins. This wall has seven approaches—five large gates and two small ones. There is a small range of hills close by on the northern side of the town, down which flow two tiny streams. A small rivulet called Amni forms the southern boundary of the town. There is on the east of the town a very pretty little domed tomb called the Moti Samadh of Chimakabai Sahib, daughter of Anandrao Mahārāj of Deulgaon Rājā. It is of cut stone in the Muhammadan style, and is as chaste and well proportioned a little building as it is possible to find. It is a square building with a minaret rising from each of the four corners of its roof with clusters of miniature minars round the base of each. Over the centre rises a well proportioned dome with other little minars around its dome and surmounted by a remarkably well designed finial. An ornamental open work parapet and deep cornice surround the top of the roof, and the whole building is set up on a very ornamental high basement of the same design as the beautiful green stone' sarcophagus at Bijāpur. At the census of 1867 the population of the town was 9298, which had declined to 7025 or by 24 per cent. in 1881. During the decade ending 1901 it had again fallen to 6293 or by about 15 per cent. The present population comprises Hindus 4940, Musalmans 955, and Jains 372. Formerly the town was a centre of the cotton and silk trade; but the

trade is now declining and the weavers are in straitened circumstances. Amongst the traders, the Shrāwak or Jain are said to have come from the north about 300 years ago. Of all the dewasthans in Berar that of Balaji at Deulgaon is the most celebrated. An annual fair, the largest in Berar, is held in connection with it in October. It is much frequented by traders and pilgrims from very distant parts. The paved yard in front of Bālajī's temple, about 360 by 30 feet, is for the occasion overshadowed with a sort of canopy supported by posts. The offering given to Bālajī is called kāngi, and its annual value has been known to exceed Rs. 1,00,000. This amount, besides defraying the expenses of the temple (which are about Rs. 1500 per mensem), leaves a large balance. The temple managers spend during the fair Rs. 15,000. Large dinners are given to pilgrims, wandering devotees, mendicants, and all other persons distinguished by piety or religious learning. Owing to a dispute between the descendants of the Jadhao family who claim the temple and the income as their own, and the people of Deulgaon Rājā, the District Judge at Akolā has, pending the settlement of the dispute, appointed a receiver who receives 4 per cent. on the collection of the kāngi for managing the 'Sansthān.' The town contains a Government second grade Anglo-vernacular school, a girls' school, and a Local Board Hindustani school. It also contains three dharamshālas, a police Stationhouse, a dāk-bungalow, a dispensary, a sub-registrar's office, and a branch post office. The total area of the town is 1617 acres, and it pays a land revenue of Rs. 770.

Deulghat.—A village situated in the Chikhlī tāluk in latitude 20° 31' N. and longitude 76° 10' 30" E. on the Pengangā river, 6 miles to the south-west of Buldāna. The population was 3594 in 1867; 3867 in 1881; 3916

in 1891; and 3735 in 1901. The total area of the village is 3352 acres, and it pays a land revenue of Rs. 2832. It is a town of considerable antiquity. It appears originally to have been a very small village, about one-third of its present size. Its oldest name was Deoli, probably derived from Hemādpanthi temples, of which ruins still exist. From the fact that such temples, for whatever object, have almost invariably been built in retired places, it is to be supposed that the town is of later date than these ruins, and possibly this village was first built during the troubled period of the Muhammadan invasions, which caused the people of the plains to disperse and seek shelter in secluded parts of the hill-country.

In the time of the Emperor Aurangzeb the village was considerably augmented (about A.D. 1700). One of his chiefs. Nasār-ud-dīn, had been sent into the Deccan to quell disturbances. The seat of the pargana was Girda, on the hills, about 8 miles from Deoli. Nasār-ud-din on his arrival found Girdā quite unsuited for headquarters, and looking out for a better place, the extensive plains of Deoli at once decided him in its favour; and he settled there with his whole army and retinue. The intolerant proselytizing spirit of the master was not asleep in the deputy; and Nasār-ud-dīn displayed his hatred of Hindu institutions by immediately pulling down the magnificent temples near his residence; the materials were utilized in constructing private buildings, and a small fort (now the Nawab's house) on the boundary of the village. The memory of the old boundary is still preserved with the ceremony of killing a buffalo on the Dasahra holiday every year. The place has been 'called Deulghat at the least from the end of the seventeenth century, as it is mentioned by Thevenot, who passed it on his road from Golconda to Burhanpur. The pass up the hills just south of the town is evidently, therefore, of some antiquity, and was once much more frequented than it is now.

It was an able Tahsildar named Sakhanand who raised the rampart round the town to keep out marauders, who planted the numerous mango trees round the village, and who laid out most tasteful gardens, of which the remains are still to be seen. In the time of Sakhanand the population of the village was mostly of the Rajput caste, whom he enlisted as good soldiers. After the death of their patron the Rajputs were supplanted by Muhammadans, who had then great political preponderance, and this accounts for the greater proportion of Muhammadans at Deulghat as compared with other towns.

The court of a special magistrate, presided over by Khān Bahādur Nawāb Muhammad Salām-ullah Khān, who exercises first-class magisterial powers, is located here. A weekly market is held on Fridays. A school for Muhammadan girls is maintained by Government; a Marāthī and a Hindustāni school are supported by the District Board. The village contains a branch post office and a sarai. It is a neatly laid out village and in good sanitary condition.

Dhalsawangi.—A small village in the Chikhlī tāluk 15 miles to the south-west of Buldāna. The population in 1901 was 2000 and it pays a land revenue of Rs. 1539. Close to it an old temple of Devī called Murdadi is situated in a picturesque spot in the midst of hills covered with forest. This has been partly rebuilt and consists of three shrines. The principal shrine holds the image of Murdadi which is very large, ferocious looking, and coloured all red; while the side ones have those of Kālikā and Mahādeo. Behind the temple is a square masonry cistern into which three separate springs are led through cowhead (Gaomukh) gargoyles. The temple is owned

by the Mohite family of Dhār. Two fairs are held each year in honour of the deity on the 15th day of the bright fortnights of the months of Kārtik (November) and Chaitra (April). The assemblage at the fairs is, however, not great, between 200 and 300 persons coming to make their offerings. The pujāri is a Gurao by caste, but the ināmdar is a Brāhman, by name Tulsirām Bhat, who enjoys an inām of about 19 acres of land of the annual rental of Rs. 12. Some dispute is now going on between the Deshmukhs of Dhār and the Guraos in connection with the rights attached to the temple, and the income of the temple is being held in deposit.

Dhanora.—A small village in the Jalgaon taluk about 6 miles south-west of Jalgaon. Its population is 1174, its area is 3058 acres, and it pays a land revenue of Rs. 4,711. An annual fair lasting for a week is held here in February in honour of a saint Mahāsiddha to whom a temple has been dedicated. According to the legend, the saint came to this place in the train of two deities, who selected the spot and vanished, leaving him invested with full miraculous powers. The shrine is noted for its power over snakebites, and scrofulous symptoms. A large two-storied gate to its inclosure was erected by the gratitude of a wealthy tailor, who was here healed of sore disease of the loins. Cures from mad-dog bites are also ascribed to the shrine. The temple is 29 by 16 feet, built partly of stone and partly of brick and mortar. The fair is attended by cloth and metal dealers from such distant places as Poona and Nāsik. The principal trade is in brass and copper utensils, and the value of the trade is estimated at Rs. 50,000. A ceremony in honor of Mahasiddha takes place on the 15th of Māgh (February), a peculiarity of which is that persons favoured by the deity are required to bark like dogs in the temple and through the fair. After this ceremony,

OLD TEMPLE FROM NORTH-EAST, DHOTRA.

DHOTRA. 417


which takes place in the night time, is over, a dinner consisting of bread and meat is partaken of by all the votaries indiscriminately. The village has a Local Board vernacular school.

Dhotra.—A small village in the Chikhli taluk 18 miles south of Chikhli, containing 39 houses and 140 inhabitants. The area is 3478 acres and it pays a revenue of Rs. 1368. The village has three old temples. The one about a quarter of a mile south of the village, in the fields, is the most important. It is a temple of Siva and faces the east. consists of a shrine and closed mandap (canopy) and has but one entrance on the east. Upon the south and north sides of the mandap where other temples would have two other entrances with their porches, there are here two deep recesses off the mandap like shallow shrines without doorways. Four plain pillars support the ceiling of the mandap. The pilasters are built in sections with the courses of the wall masonry, and are not as in earlier work single shafts built into and against the wall; this is a sign of late work. The bracket capitals of the pillars have the cobra ornament upon them. In the shrine is a linga. The dedicatory blocks over the doorways have been left plain, no image having been carved upon them. The exterior of the temple is fully moulded in ornamental bands, but there are no images whatever, not even the usual three inches round the walls of the shrine. seems little doubt that these temples, more or less devoid of figure sculpture upon the exterior, represent the true Hemādpanthī class if we believe that Hemādpanth or Hemādri, minister to the Yādava kings of Deogiri, set a particular style and built a good deal himself. In this temple bands of chequered squares are used as ornament, i.e., the surface of the stone is marked out into inch squares and every alternate one is sunk. This was a favourite and often characteristic ornament in

very early temples such as those of the Gupta period. This building is conserved by Government. On the west of the village is another old temple, but it is very much dilapidated. It consists of a shrine and mandap with a porch and entrance on the east. The whole of the mandap has fallen with the roofing of the porch. The exterior was severely plain. On the north-west of the village is another old ruined shrine with a closed mandap, the outer casing of the walls having gone. The shrine is empty. The temple faces the east. In a row over the shrine door-way are nine faces, the third from each end having carved tusks at the corners of the mouth; otherwise the faces are alike. These temples represent the true Hemādpanthī class.

Dongaon.—A large and purely agricultural village in the Mehkar tāluk situated 10 miles to the east of Mehkar on the old Nāgpur dāk line on the banks of the Kach river. Its population in 1901 was 3050, its area is 10,724 acres, and it pays a land revenue of Rs. 12,405. The village has a dispensary, a Marāthī school, and a branch post office. A weekly bazar is held on Wednesdays. It was once noted for its sāris, and though the industry has how decayed considerably, there are a few weavers who still turn out good work. There is an old garhī or fort strongly built, but now in ruins.

Fatehkhelda.—A village in the Mehkar tāluk situated in 20° 13' N. and 76° 27' E. on the small river Bhogāwati, an affluent of the Pengangā, 12 miles north-west of Mehkar. Its population in 1901 was 4198, its area is 6855 acres, and it pays a land revenue of Rs. 4956. The original name of the village was Shakarkheldā which, according to tradition, it received from a well close by, which yields sugar. The place is of considerable antiquity, and a local tradition says that a saint named Palasi Siddha settled in Sankhedi, a hamlet of the town.



Benerase, Cella., Dordy.

On being invited to come to live in the town he replied that he would not go to the town but that the town would come to him. The town gradually spread till it reached. the hamlet, but it has again receded, and the tomb of the saint is at present at some little distance from it. was here, in 1724, that the battle which decided the Nizām's supremacy in the Deccan was fought between Nizām-ul-Mulk and Mubāriz Khān who represented the Mughal Emperor. In memory of the victory the name of the town was changed to Fatehkhelda. The present appearance of the town shows that it is much decayed, the chief causes of its ruin being the plunder of it by Sindhia's troops on their way to Assaye in 1803 and the great famine of that year. A ginning factory has been established but does not seem to flourish. A weekly bazar is held on Fridays, and there are schools for boys and girls, a police station-house, and a branch post office. A very fine little mosque much resembling that at Rohankhed in the Malkapur taluk built by Khudawand Khan Mahdavi, and in an excellent state of preservation, is situated in the highest part of the town with a Persian inscription showing its date to be 1581 A.D. It has a threearched facade and four free standing pillars. The latter have octagonal shafts with square caps and bases. ple little rosettes decorate spandrils of the arches. Nearly all the decoration is above the cornice. The roof has one central dome which stands upon an ornamental octagonal drum and four little lantern minars one at each corner. The mosque is surrounded by a garden and a walled enclosure. It enjoys an inam of 12 fields worth Rs. 170 for its upkeep. It is managed by Khān Bahādur Abdul Baki Khān of Mehkar on behalf of Inamdar Maulvi Māsum Hasan, resident of Hyderābād. It is under Government conservation under the Preservation of Monuments Act. There is a tomb of Mubariz Khan who

was killed in the battle, referred to above, for the upkeep of which an *inām* of two fields is held by the same Inām-dār of the mosque.

Geru-Matargaon.—A small village situated in the reserve forest known as Geru-Mātargaon about 22 miles to the east of Buldana at a height of 1769 feet above sealevel. Its population is 216, area 2579 acres, and land revenue Rs. 227. Surrounded by hills and forest with the river Gyan running through its centre it affords some beautiful scenery. In the bed of the river there is a large doho (pond) where some good-sized fish may be found. During the Mughlai administration the village was the chief town of the pargana of the same name, and formed the headquarters of the Kolīs, who then lived generally on plunder. It contains an old dargah (a Muhammadan place of worship) which has the following inscription in the Urdū character: 'I will try to find out what it is.' The majority of the people are Kolis, and Banjārās who make gonīs or gunny bags. There is a forest rest-house here, and some good sport may be obtained in the neighbourhood.

Girdā.—A small village situated about 16 miles to the west of Buldāna, containing 33 houses and 134 inhabitants. The area is 3343 acres and land revenue Rs. 2143. About half a mile from the village among the hills a narrow path leads to a very old Hemādpanthī temple dedicated to Mahādeo. Close to the temple is a big well; both temple and well are now in ruins. The stones of the hills here are exceptionally black and produce what is generally known as shilājīt (bitumen) or mineral oil, much used by natives for medical purposes. The cliff where this substance is obtained is called by the natives 'Kāli Bhīnt' (black wall), but owing to its inaccessible situation little use is made of it. Good sport may be obtained in the neighbourhood.

Gyan (Ghan or Dyanganga) River.—A river which takes its source from a spring of water issuing from under an umar tree (Ficus glomerata) near the temple of the god Mahādeo at Dongershewāli, a village lying on the tablelands north of the valley of the Penganga in the Chikhli tāluk. It passes through the hills in the centre of which the village Botha is situated, and collecting their drainage runs in a northerly direction past Pimpalgaon Rājā and Nāndurā. Close to the latter place it is crossed by a railway bridge and thence taking a north-easterly course it enters the Khamgaon taluk where it takes a sharp bend towards the north-west and finally falls into the Purna. During its course it receives many streams and in the hot weather it is dry. Indigenous sandal wood is found round the headwaters of this stream, and it is hoped with care to increase the stock from self-sown seedlings. total length of the river is 50½ miles, the whole of which lies within the District.

Itkhed.—A small village in the Jalgaon tāluk about 12 miles south-east of Jalgaon on the river Pūrna. Its population is 391, its area 264 acres, and it pays a land revenue of Rs. 361. The village owes its importance to the existence of a temple of Dattatreya which is visited every Thursday by numbers of people in search of relief from various ailments. Those afflicted with evil spirits are supposed to derive especial benefit from a visit to the shrine. They burn camphor, burst into paroxysms of dancing and crying before the god, and then plunge three times into a deep pool of water, whence they emerge cleansed and freed from their afflictions. Three dharmshālas have been built for the accommodation of visitors. A religious fair is held here in the light fortnight of Chaitra (April), and the value of camphor then consumed is estimated at Rs, 500.

Jalamb.—A village in the Khamgaon taluk 8 miles

north of Khāmgaon. It is a railway station of the Nāgpur branch of the G. I. P. Railway, and the junction of the State Railway to Khāmgaon town. Its population was 2308 in 1901 as against 2326 in 1891. Its area is 7180 acres, and its land revenue demand Rs. 11,328. The land is rich and produces more rabi than kharīj. The village contains a primary school for boys, a dāk bungalow, a branch post office, and an encamping ground. A weekly market is held on Saturdays, the articles brought for sale being grain and groceries. The reserved forest of Mātargaon, where good shooting is available, is about 7 miles from the station.

/ Jalgaon Taluk.—A taluk of the Buldana District lying between 20° 65' and 21° 13 N. Physical features. and 76° 23' and 76° 48' E. with an area of 410 square miles. / It is the smallest tāluk in Berār in respect of area, and except the Melghat, of population also. It contains 217 khālsa and 8 inām villages) [Until August, 1905, when it was transferred to the Buldana District, the taluk formed part of the Akola District.) It occupies the extreme north-west corner of Berar. the north it abuts on Holkar's territory from which it is separated by a branch of the Satpura range of hills. On the east it adjoins the Akot taluk, on the south it is bordered by the Purna river which separates it from the Khāmgaon and Malkāpur tāluks, and on the west it adjoins the Khandesh Districts. Ualgaon is one of the champaign tāluks of Berār, lying in the Pūrna valley so well known for its fertility, and especially for its cotton-producing qualities. From one end to the other the taluk presents an uninterrupted open plain carefully cultivated and in parts well wooded with fine shade and fruit-bearing trees. The more than usual luxuriance of the crops and the valuable gardens that meet the eye in every direction have earned for the taluk the name of the Garden of West

Berar. \\Towards the north where the hills are approached the soil changes rapidly to one of a poorer nature, more shallow and stony.\ The hills themselves, although covered with jungle, cannot be said to be well wooded, the growth being poor and the trees stunted and of not much value. (The predominant surface soil is a black alluvial earth of decomposed vegetable matter, varying in depth from one to eight feet and covering the whole face of the country from almost the very foot of the hills in the north to within a mile or two of the banks of the Pūrna. where the soil is of a very variable nature. This surface soil is underlaid by a stratum of a light coloured earth of considerable thickness and of a very inferior quality. The chief river of the taluk is the Ban which, rising in the Melghāt, flows down the eastern boundary and eventually falls into the Pūrna. It contains water throughout the year for the last eight miles, of its course. In addition there are several streams running in almost parallel lines from the hills south-west and debouching into the Pūrna. These streams are very sluggish and deficient in water, but their slow flow enables large accumulations of light but rich soil to settle in sheltered places along their banks; these accumulations are in some places very extensive, and the people taking advantage of the vicinity of water have turned these plots into gardens.)

The population of the tāluk in 1901 was 87,798 persons or about 13 per cent. of that of the District. In 1891 the population was 977,908 persons and in 1881, 106,132. There was thus a decrease in both the decades; in the first decade the decline being 7.9 per cent., and in the second 10.8 per cent. This falling-off may be attributed to the periodical thinning of population by epidemics and other diseases as well as to the two great famines in the last decade. The density of population is 213 persons per square mile,

and that of the rural population 192. The bulk of the population consists of cultivators, most of the artizans and others having taken to agriculture which they found more profitable employment than plying their own trades. The tāluk contains one town, Jalgaon, the head-quarters, and 221 villages, of which 47 are uninhabited according to the census village lists; 9.73 per cent. of the population live in towns, and 90.27 per cent. live in villages. Besides the one town the following four villages contained a population of more than 2000 persons in 1901, viz., Asalgaon, Pimpalgaon, Sungaon, and Sonāla. There were also 12 villages whose population exceeded 1000 persons.

The crops principally grown in the taluk are the kharif or autumn crops; and the Agriculture. rabi or spring crops, such as wheat, gram, etc., are very sparingly cultivated though the soil is suited for the cultivation of both. (Of the kharif crops cotton, the area of which has largely increased owing to its commercial importance, is the most important. Next to it comes juari, which is the staple food of the people. The garden cultivation is also of some importance in this taluk. There are numerous plantain gardens, to which the soil and climate seem especially suited. The betel creeper, which produces the well-known $p\bar{a}n$, one of the luxuries fi not necessaries of life of the Indian, be he Rājā or ryot, is cultivated most extensively in the northern part of the tāluk: The villages of Jalgaon, Sungaon, and Jāmod are particularly famed for its production. The figures for the five years 1887-1891 worked out at the revision settlement show that out of the total area of 205,585 acres occupied for cultivation, 88,670 acres or 43 per cent. were devoted to cotton, 71,338 acres or 34.7 per cent. to juari, 3452 acres or 3.4 per cent, to linseed. The area devoted to garden crops was 1206 acres or 6 per cent. of the total. In 1907-08 out of the total village area of 226,111 acres, excluding State Forest, 211,024 acres or 93 per cent. were occupied for cultivation. The cropped area during the year was 196,954 acres or 93 per cent. of the area under cultivation. Of this juāri occupied 62,697 acres or 32 per cent., cotton 115,168 acres or 58 per cent., and wheat 131 acres only. Irrigation is chiefly carried on from wells, and the area so dealt with was 1312 acres.

At the original settlement in 1864-65 the villages of the taluk were divided into three Land revenue. groups and settled with maximum dry crop rates varying from R. r-8 to Rs. 2-4. The land occupied for cultivation was 197,056 acres, and the amount of assessment was Rs. 310,916. The average incidence per acre was R. 1-8-10. During the currency of the settlement the occupied area increased, and at the time of the revision settlement it stood at 201,583 acres with an assessment of Rs. 3,12,837, the incidence per acre being R. 1-8-10. At revision settlement the villages were divided into two groups with maximum rates of Rs. 2 and Rs. 2-12. The assessment was raised to Rs. 3,92,422, giving an incidence of R. 1-15-2 per acre. The increase in revenue amounted to Rs. 79,585 or 15 per cent. in excess of the previous demand. The land revenue demand for the year 1907-08 was Rs. 3,82,160, the whole of which was recovered during the year.

been divided into three Revenue Inspectors' circles, with headquarters at Pāturda, Bāwanbīr and Jalgaon. Jalgaon tāluk forms with Khāmgaon a single police circle under an Inspector and contains two station-houses at Jalgaon and Khāmgaon, each under a Sub-Inspector. The tāluk is not well off

for communications, the only made road being that connecting Jalgaon with Nāndurā railway station on the Great Indian Peninsula Railway along which all the export trade of the tāluk is carried. This road is not bridged over the Pūrna, which is crossed by a ferry during the rains, and trade is occasionally interrupted by floods.

Jalgaon Town.—The headquarters of the Jalgaon tāluk situated in 21° 3' N. and 76° 35' E. It is 8 miles south of the Satpura range of hills, and 16 miles from the Great Indian Peninsula Railway station at Nandura, with which it is connected by a muram road. The town is called Jalgaon-Jāmod from a village near it to distinguish it from Jalgaon in Khandesh. It is mentioned in the Ain-i-Akbarī as a pargana town in the Sarkār of Narnāla. Its area is 3453 acres, and it pays a land revenue of Rs. 6735. The population in 1901 was 8487, and the decrease during the preceding decade was 8.8 per cent., the figure for 1891 being 9307. Jalgaon is an important centre of the cotton trade and contains five ginning factories, two presses, and a cotton market. Upwards of 12,000 bojhās of cotton are annually ginned here. The firms of Ralli Brothers and Gadam and Company have their agents here for the purchase of cotton. 'A Cotton Market Fund was established five years ago and the receipts of the Fund in 1907-08 were Rs. 350, while the expenditure amounted to Rs. 781. A considerable trade is also done in betel leaves by the Barai community. Jalgaon has a second-grade middle school, in two standards of which the teaching of English is arranged for by private subscriptions, a girls' school with an attendance of from 30 to 40 and a boys' Urdū school for the Muhammadan community with over 100 pupils. It also has a dak bungalow, a branch dispensary, a combined post and telegraph office, a police Station-house, and four sarais. There is a depôt for the supply of liquor to the shops in the taluk. A

weekly market is held on Sundays. To the north-west of the town stands a temple dedicated to Rājā Bhartrihari in whose honor a fair is held on Nāgpanchamī day in August. There is a small masjid in the town which has an inscription partly in Arabic and partly in Persian, and some inām land has been set apart for its maintenance.

Jambhora.—A small village in the Chikhlī tāluk lying 18 miles south of Buldāna with a population of 175 persons, area of 1312 acres, and paying a land revenue of Rs. 897. The village was formerly granted as an *inām* to Yelluji, a favourite deity of carpenters, to which caste the patels of the village belong; the latter still hold a sanad engraved on an iron plate bearing the seal of the Emperor Shāh Jahān of Delhi, dated 1121 Fasli, corresponding to 1711 A.D. The temple dedicated to Yelluji is said to have been built about 200 years ago. Of about the same date are two large bāravs (wells with steps) with a small tank in the centre; behind which flows a small stream called Sīta-nhāni or the bathing place of Sīta, the wife of Rāma.

Jamod.—A village in the Jalgaon tāluk situated 6 miles north-east of Jalgaon, with a population of 3128 persons, an area of 5683 acres and paying a land revenue of Rs. 6220. It was once a place of considerable importance and famous for its vines, but it has now decayed though it still does a good trade in betel-leaves. To the north of the village is a temple of Mahādeo with a reservoir on its south side which never fails. There is a dargāh or mausoleum of a Muhammadan saint Pīr Pawalād Shāh said to have been built in the time of Alā-ud-dīn Ghorī, Emperor of Delhi, and also a masjīd. A gathering annually takes place at the dargāh at the time of Bakar-Id. The village has a branch post office and a Local Board vernacular school. A weekly market is held on Sundays.

Janephal.—A village in the Mehkar tāluk, about 10 miles north of Mehkar, which was for a year or two previous to 1867 the headquarters of the District. It has a population of 2195 persons, an area of 5699 acres, and pays a land revenue of Rs. 4262. Although the village is not a large one, the weekly bazar held here on Saturdays is the most important in the taluk, and is the occasion for a large cattle market. A ginning factory has recently been established. The village is pleasantly situated with many fine trees in the neighbourhood, and here and there may be traced the foundations and gardens of the old bungalows. A made road formerly ran through from Jānephal to Akolā. The village garhī is of unusual size, but of no special interest. It formerly belonged to the Yadava family of Deulgaon Raja. In the middle of the village there is a dipmāl, a pillar-shaped monument for lighting purposes, the only curious point about which is that it shakes with ease when touched. The police station-house, a Marāthī school, a branch post office and a sub-registrar's office, are the only public buildings.

Kalambeshwar.—A fairly large village in the Mehkar tāluk 12 miles north of Mehkar. Its population in 1901 was 1407, and it pays a land revenue of Rs. 2232. In the middle of the village is an old square kund or reservoir. It is in good condition and is in use. Steps leading down to the water surround its four sides with a platform half way down, and a little shrine of Padmāvati Devī is upon one side. Two images of a Devī are placed outside the shrine. In the shrine is a shapeless red lead stone representing the Devī.

Khamgaon Taluk.—A tāluk formerly belonging to the Akolā District and transferred to Buldāna in 1905 and lying between 20° 26′ and 20° 55′ N. and 76° 32′ and 76° 48′ E. with an area of 443 square miles. Originally the tāluk

was included in the old Balapur taluk of the Akola District, but in 1870, 144 khālsa and 4 jāgīr villages were separated and made the present Khamgaon taluk. 1872 one Government village was granted as jagir. There have been no changes since, and the present taluk therefore contains 143 khālsa and 5 jāgīr villages. It is bounded on the north by Jalgaon taluk, on the west by Malkapur. on the south by Chikhli and on the east by Balapur taluk. In shape the taluk is roughly an oblong with a broad base. The northern and central portions of the taluk consist of a slightly elevated plain containing rich black soil of the most fertile description. But in the valley of the Pūrna and Mān which bound the tāluk on the north and east, for some miles on their left banks the soil has been much cut up by drainage and has assumed a lighter colour: it has become mixed with nodules of lime and gravel and is of an inferior quality. In the southern portion where the hills are approached the soil changes rapidly to one of a poorer nature, more shallow and stony. This southern portion is rocky and irregular in every direction, with a slight general slope from south to north. Along the banks of the river Pūrna which separates the tāluk from Jalgaon tāluk and at Mātargaon Buzruk, a few miles to the north-west of Jalamb are valuable babul reserves managed by the Forest Department. The drainage of the tāluk is chiefly towards the east, falling into the Man river. a tributary of the Pūrna; but there are no streams of importance.

The population of the taluk in 1901 was 102,948

Population.

persons or 16.7 per cent. of that of the District. In 1891 the population was 99,785 and 1881, 96,179. This is the only taluk in the District which shows an increase of population in both decades; in the first decade the increase was 3.7 per cent., and in the second decade 3.2 per cent. The

increase is chiefly attributed to immigrants attracted by trade. The density of population is 232 persons per square mile and that of the rural population, excluding towns, is 157 persons. The population in towns is largely commercial and industrial, while in the interior it is purely agricultural; 32.44 per cent. of the population live in towns, and 67.56 in villages. The tāluk contains two towns, viz., Khāmgaon (18,341), and Shegaon (15,057), both of them leading cotton marts of Berār; and 146 villages, of which 12 are uninhabited according to the village lists. Besides the towns the following three villages contained more than 2000 persons in 1901, viz., Mātargaon Buzruk. Pāhur Jira, and Jālamb. There were also ten villages with more than 1000 inhabitants.

The soil of the taluk in general is suited both for kharīt and rabi cultivation, but the Agriculture. former having been found more profitable predominates, cotton and juari being by far the most important crops.) The average statistics for five years (1887-1891) worked out at the revision settlement, show that of the total area of 242,642 acres in cultivation, cotton occupied 82,960 acres or 34.2 per cent., and juari 74,961 or 30.9 per cent. Wheat occupied 7.3 per cent. and linseed 3'7 per cent. In 1907-08, out of the total village area of 263,234 acres, excluding State forests, 248,494 acres or 94 per cent. of the total were occupied for cultivation. Of this the cropped area during the year was 217,501 acres or 87 per cent. The area under cotton has largely increased since settlement, and it now (1907-08) occupies 110,633 acres or 51 per cent. of the total cropped area; the area under juari has also increased and it now occupies 82,944 acres or 38 per cent. The area under wheat is 817 acres. The area under irrigation which is principally motasthal, i.e., by wells, is 1135 acres.

The Khamgaon taluk was originally divided into four groups and settled between 1864-66 Land revenue. with standard dry crop acreage rates varying from R. 1-6 to Rs. 2, the average incidence being As. 15-3. At the time (in 1891-92) of the revision settlement which came into force in 1895-96, the area of Government occupied land was 241,819 acres and the assessment was Rs. 2,30,799, giving an incidence of As. 15-3 per acre. At the revision settlement the taluk was divided into two groups and rated at Rs. 2 and Rs. 2-12 per acre. The Government occupied area according to revision survey was the same, and the revised assessment was Rs. 3,26,668, giving an incidence of R. 1-5 per acre. Thus the increase in revenue amounted to Rs. 95,868, being 41.5 per cent. in excess of the previous demand. The land revenue demand in 1907-08 was Rs. 3,30,445, the whole of which was collected during the year.

For purposes of land records the tāluk has been divided into three Revenue Inspectors' circles with headquarters at Khāmgaon, Alasnā, and Atalīs. It forms with Khāmgaon a single police circle under an Inspector, with five station-houses, two at Khāmgaon and one each at Shegaon, Jālamb and Hiwarkhed, each under a Sub-Inspector. The Khāmgaon State Railway, connecting Khāmgaon with Jālamb on the Great Indian Peninsula Railway, lies within the tāluk.

Khamgaon Town.—The headquarters town of the Khamgaon taluk situated in 20° 43′ N. and 76° 38′ E. It is also the headquarters of the Khamgaon subdivision consisting of the Khamgaon, Jalgaon and Malkapur taluks. A State railway, 8 miles in length, connects the town with the Nagpur branch of the G. I. P. Railway at Jalamb station. The municipal area is 1316 acres.

The population in 1901 was 18,341 and the number of houses 3870. Since the census Khamgaon has suffered severely and repeatedly from plague, the number of deaths in 1902 being 241; in 1903, 1043; in 1905 823; and in 1907, 174. The population is now estimated at 16,242. The total area of the town is 2778 acres, and its land revenue demand Rs. 2419. The cotton trade dates from about the year 1820, when a few merchants opened shops and began to trade in ghi, raw thread and a little cotton. The place is said to owe its start in commercial life to the good management of one Jetalkhān, a revenue collector, who harboured and encouraged traders. But the settlement of capitalists here is ascribed to a characteristic accident. The great camps of Pindaris were followed by many merchants and brokers, who made great gains by buying up the booty. In 1818, Colonel Doveton broke up a large horde of Pindaris at a village close to Khamgaon; they were forced to disband and scatter, so the honest prizeagents of this camp settled at Khamgaon, and their descendants are virtuous cotton dealers.

In 1870, Khāmgaon was said to be the largest cotton mart in all India. This is no longer the case, but it still despatches in an ordinary season 70,000 bales of 3½ cwt. each, and it contains 13 ginning factories and eight cotton presses. The weekly market is held on Thursdays, and is very largely attended during the busy season.

The general appearance of the town is picturesque. It is surrounded by low irregular hills, while in the hollow, in and about the town, trees are plentiful. The northern side of the town is occupied by the railway station, the Assistant Commissioner's court, the civil courts, the tahsīli, the municipal office, a dāk bungalow, a P.W.D. bungalow, the hospital, post office, telegraph office, and

Anglo-vernacular school. The eastern side is largely occupied by ginning and pressing factories and by the sites of the cotton market and the weekly market. The town proper is split in two by a large nullah which runs from east to west. To cross it, there are a large bridge on the Amrapur Road, and a large causeway in the heart of the town. The bulk of the town is to the south of this nullah. Other public buildings are-Marathi and Hindustāni boys' and girls' schools, a municipal sarai, a daily vegetable market, meat markets, and town and taluk police stations. The civil courts were opened in 1907 and form a large and handsome building. The municipal office was a club building many years ago when there were several Europeans in Khämgaon. There is a large fort belonging to the Deshmukh. Outside it again there is a large wes, or gateway, which clearly belonged to the fortifications of the former village. There are also slight remnants of the ancient wall. There are a temple of Māroti, which is possibly of some age, a handsome temple of Bālājī, two fine Jain temples, a few lesser temples and four small mosques. Khamgaon is a 'wealthy town and carries on an important trade, but there are practically no well-built shops. There are very few handsome modern dwelling houses, and well-to-do people in general find it difficult to get sites quite to their liking. There is a library, not in a flourishing condition. There has been since 1888 an institution for the protection of cows.


Khāmgaon was created a Municipality in 1867. The committee consists of nine elected and three nominated members. The average annual receipts and expenditure for the five years ending 1907 have been Rs. 32,000 and Rs. 27,000, respectively. The income is derived chiefly from ground rent, taxes and cesses, and the expenditure is mainly on conservancy, drainage, water-supply, roads


434 KOTHALI.

and education. In 1907, there was a large balance in hand of Rs. 44,831 in the Government treasury, and Rs. 27,500 in promissory notes, but the whole will be needed for further improvements in the drainage scheme of the town.

The town is supplied with water from a tank in Ianuna, about 2½ miles south of the town. This was constructed between 1882 and 1885. It is calculated to hold 156,000,000 cubic feet of water, and to supply a population of 15,000 with 20 gallons a head per day. It sufficed both for the scarcity of 1896 and the famine of 1899. The cost of construction was Rs. 1,70,000, of which the Municipality bore Rs. 50,000 and Government the rest. The tank is managed by the Municipality under the advice of the P.W.D. The Municipality has a large garden close to the tank. The town is well supplied with stand-pipes. A number of private pipe connections have also been made. The water has been developing an appearance of impurity for some years and remedies are under consideration, but no ill effects have as yet been traced to its use.

Kothali.—A village in the Malkāpur tāluk lying about 15 miles to the south of Malkāpur, and about 12 miles to the south-west of Pimpalgaon Rājā, at the foot of the Ajantā hills on the Vishwagangā river. Its population in 1901 was 1276 as against 1133 in 1897; its area is 4511 acres, and it pays a land revenue of Rs. 2409. Two old temples of the Hemādpanthi class are found here. The largest, the temple of Mahādeo; is in the village on the bank of the Vishwagangā river and consists of three shrines with one central mandap. It faces the east and has Ganesh over the shrine doorway. The doorways are elaborately carved. On either side of the shrine doorway are five figures with Vishnu in the centre. In the main shrine is an old square salunkā with a circular hole for





LONAR. 435

a linga; but the latter has gone. In the side shrine on the north is a linga while the shrine on the south is empty. The mandap has no pillars. The porch in front of the entrance has fallen, the platform only remaining. front of this porch stand the ruins of what was once, perhaps, the Nandi pavilion, but it is ruined. Beyond this, again, are the remains of the main entrance to the temple courtyard with its steps. The sikhara was probably built of brick work, since some-brick masonry remains upon the roof and no carved sikhara stones exist. The roof is carved with bushes and shrubs, and the building is surrounded by houses and is in a filthy state. second temple is outside the village to the south-east. It is dedicated to Chintamani Mahadeo and faces west. It consists of a shrine and mandap, the latter being supported on four pillars; Ganesh is on the lintel. shrine doorway is carved, but not so elaborately as in the first temple. On each side of the shrine doorway are three figures, Siva being in the centre. Both side porches are closed with mud walls. The temples are now under Government conservation. The village contains a Board school and a branch post-office.

Lonar. A town in the Mehkar tāluk situated in 19° 59' N. and 76° 33' E., about 12 miles to the south of Mehkar. The town is one of the oldest in Berār, tradition ascribing its foundation to the Krita Yug, the first of the four Hindu ages. The story of the giant Lonāsur is given in the Skanda-Purān, and the legend runs that the giant lived in a subterranean abode from which he issued to devastate the surrounding country, even aspiring to wage war against the gods themselves. They becoming alarmed, petitioned Vishnu to destroy him, and he, assuming the form of a beautiful youth—Daitya-

¹ See also the articles on Geology and Minerals.

436 LONAR.

sūdan—and having won by his beauty the assistance of the giant's two sisters, discovered his abode. With a touch of his toe he is said to have unearthed the giant, and having overcome him in single combat, buried him in the pit which was his home. The present lake is the den of the giant, and a conical hill near the village Datephal, some 36 miles to the south-west, is said to be the lid of the giant's den which Vishnu removed with his toe. The water of the lake is supposed to be the blood, and the salts which it contains, the decomposed flesh of the giant.

At the head of the path which leads down to the lake is a perennial spring, which is locally supposed to come from the Ganges. The story is alleged to have been proved by a sage who threw a stick into the Ganges at Benares and running all the way to Lonar arrived just in time to see it issuing from the spring. A picturesquely situated group of temples, held in great veneration and visited annually by many thousands of pilgrims, surrounds the spring which issues from a Gaomukh and falls into a small tank in which the pilgrims bathe. There are numerous temples round the lake itself, most of which are in a somewhat ruinous condition. In the centre of the town, built in honour of Vishnu's victory over the giant Lonasur, is the temple of Daitya-sūdan, the finest specimen of early Hindu architecture in Berar. It is of the Hemadpanthi class and is built in the form of an irregular star, the exterior walls being covered with carved figures, the profusion and inferior workmanship of which seem to point to a fairly late date for the construction of the building. It stands on a plinth some four or five feet in height, and the unfinished roof seems intended to take a pyramidal form. The town of Lonar, the population of which has increased from 1865 in 1870 to 3085 in 1901, is a trading centre of some importance, and a considerable number of Mārwārīs are settled here. A ginning

INTERIOR OF DHARAMSALA, LONAR.

factory has been established for some time. There is a branch post office, a police station-house, and primary school. An indigenous girls' school has also recently been started.

Lower Pūrna River.—A river which rises in the hills of the Ajantā range to the west of the District, and flowing past Dhār and Mhālsā in a south-easterly direction enters the Nizām's territory about three miles south of the village Chāndol. Then flowing for some distance in the same direction eastward of Jafarābād through the Nizām's territory it again enters the District near Chinchkhed, and after traversing a distance of about 30 miles leaves the district to pass into the Nizām's Dominions a few miles north of Pokhari village. Its course through Buldāna is parallel to that of the Pengangā. It does not flow in the hot weather. The drainage of the southern portion of the Chikhlī tāluk feeds it in the rains. Its total length is 86½ miles, of which 38½ are within the District.

Madha.—A village in the Chikhlī tāluk, situated 14 miles to the west of Buldāna. The population in 1901 was 545, area 2602 acres, and it pays a land revenue of Rs. 1522. The river Pengangā takes its rise from a small spring of water at the foot of a low hill near the village. There are traces of a small tank in the village, some portion of which still contains water; but the water is stagnant and the tank silted up. The village has also an old Hemādpanthī temple of Mahādeo standing at the source of the Pengangā, which is all in ruins. It is said that in ancient times a rishi (sage) lived here, and traces of his abode (math) are still to be seen in the stones close by the stream.

Malgi.—A village in the Chikhli tāluk 20 miles to the south of Buldāna, containing 82 houses, and 201 inhabitants. The area is 1837 acres, and it pays a land revenue of Rs. 1006. Here is a temple dedicated to Mahā-

deo and a subterranean spring the water of which collects in a large bārav (well with steps). This water is reported to benefit the covered buffaloe and to cure persons of their lameness. A cure requires three successive visits, and the place is very popular during the Hindu month Chaitra (March—April).

Malkapur Taluk. A tāluk lying between 20° 33' and 21° 2' N. and 76° 2' and 76° 36' Physical features. E. with an area of 792 square miles and containing 330 khālsa and 9 jāgīr villages.) It is bounded on the north by the river Pürna separating it from part of the Khandesh District and the Jalgaon taluk, on the east by Khamgaon, on the south by Chikhli, and on the west by the taluks of Jamner and Bhusawal of the Khāndesh District. (It lies between the fertile valley of the Pūrna and the hills of the Bālāghāt, and consists of a level plain containing rich black soil of a most fertile description, the commencement of the well-known valley of Berar. In the valley of the Pürna for some miles on its left bank the soil has been much cut up by the drainage, and has assumed a lighter colour; it has become mixed with nodules of lime and gravel, and is of an inferior quality. In the south where the hills are approached the soil changes rapidly to one of a poorer nature, more shallow and stony. The hills themselves, though covered with jungle, cannot be said to be well wooded, the growth being poor and the trees stunted and of not much value. The river Purna which runs along the northern boundary of the taluk has three considerable tributaries, the Nalganga, Vishwaganga, and Gyan rivers, all of which, rising in the hills of the Bālāghāt, run parallel from south to north, containing more or less water throughout the year. Flowing mostly in deep beds between high banks, they are ill-adapted for purposes of irrigation and drain the country rather than water it \

The population of the taluk in 1901 was 173,234 persons or 28 per cent, of that of Population. the District. The population 1891 was 177,877 persons, and in 1881, 168,508. Between 1881 and 1891 the increase was under 6 per cent. During the last decade the population decreased by a little more than 2½ per cent., this being equivalent to a loss of more than 9000 persons. The bulk of this decline must have occurred during the famine of 1900. The density of population was 219 persons per square mile in 1901 as against the District figure of 168. Excluding the towns, Malkapur is much more thickly populated than any of the other tāluks of the District, with a density of 194 per square mile. The tāluk contains two towns, Malkāpur (13,112), and Nandura (6669), 286 inhabited and 51 uninhabited villages. Besides the towns, the following villages contained a population of more than 2000 persons in 1901: Chāndur, Datāla, Dhāmangaon, Nāndurā Khurd, Nimgaon, Pimpalgaon Raja, Rohankhed, and Badner. No less than 34 villages also contained over 1000 persons.

The soil of the taluk being of a rich black description, very retentive of moisture, is adapted to the growth of either kharīj or rabi crops; and the climate being mild during the cold months of the year, the cultivation of rabi crops is likely to be particularly successful. But as in the rest of the Berār valley kharīj cultivation predominates, and cotton and juāri are by far the most important crops, The figures for five years (1887-1891) worked out at the revision settlement show that of the total area of 427,517 acres under cultivation cotton occupied 144,896 acres or about 34 per cent., and juāri 138,058 acres or more than 32 per cent. Wheat occupied 19,652 acres or 6 per cent., and linseed 21,757 acres or 5 per cent. The area under

grass or fallow was 48,566 acres or 11.4 per cent.; this consists of land unfit for cultivation, and is taken up by the ryots who readily pay the light assessment to secure pasturage for their cattle. In 1907-08 out of the total village area of 458,098 acres excluding State forests, 436,529 acres or 95 per cent. of the total were occupied for cultivation. Of this 403,934 acres or 92 per cent. were cropped during the year. The area under cotton has largely increased since settlement, and it now (1907-08) occupies 180,807 acres or about 45 per cent. of the cropped area; the area under juari has declined a little and it now occupies 135,746 or 35 per cent. The area under wheat has decreased to a large extent, and it occupies only 2577 acres. (The area under irrigation, which is principally motasthal, i.e., from wells, is 4256 acres.

The Malkapur taluk was originally settled between 1862 and 1867. It was divided Land revenue. into five groups with maximum rates varying from R. 1 to Rs. 2. At the time (in 1891-92) of the revision assessment which came into force in 1895-96, the Government occupied land according to the former survey was 421,527 acres with an assessment of Rs. 4,07,481, giving an incidence of As. 15-5 per acre. At the revision settlement the taluk was divided into two groups and rated at Rs. 2 and Rs. 2-12 per acre. The Government occupied land according to the revision survey was the same, and the revised assessment was Rs. 6,21,603, the incidence per acre being R. 1-7-7. The increase in the demand thus amounted to Rs. 2,14,122, being 52 per cent. in excess of the previous demand. The land revenue demand for 1907-08 was Rs. 5,65,056, the whole of which was collected during the year. This demand is less than that assessed at settlement, and it may be explained that in 201 villages of the taluk the full revision

survey assessment rates are not to be recovered till the expiry of the first fifteen years of the settlement.

For purposes of land records the tāluk has been divided into four Revenue Inspectors' circles, with headquarters at Sarolā, Nāndurā, Pimpalgaon Rājā, and Malkāpur. It also forms one police circle under an Inspector with five station-houses at Malkāpur, Nāndurā, Pimpalgaon Rājā, Borākhedi, and Dhāmangaon, each under a Sub-Inspector. The tāluk is well provided with communications. The Nāgpur branch of the Great Indian Peninsula Railway runs through the tāluk, and Buldāna, the headquarters of the District, is connected by a metalled road with Malkāpur station on the line. Metalled roads also pass through the tāluk from Nāndurā railway station to Molā on the Malkāpur-Buldāna road and to Khāmgaon.

Malkapur Town.—The headquarters of the Malkapur tāluk, 28 miles to the north of Buldāna situated in 20° 53' N. and 76° 15' E. on the Nalganga, a tributary of the Pūrna, at an elevation of 900 feet. Malkāpur is a station on the Nagpur branch of the G. I. P. Railway, 308 miles from Bombay and 213 from Nagpur. The town has within the decade ending 1901 increased in population from 9222 to 13,112, or by 42 per cent. The increase is due to the development of its cotton trade which will no doubt still continue to add to its population. The bulk of the population are Hindus, but the Muhammadans number 3829. The area of the town is 7398 acres and the land revenue demand of Malkapur Rs. 12,923. Two bunds or dams cross the Nalganga here, one of which is said to have been constructed about 200 years ago to facilitate communication with the peth or suburb, and the other about 50 years later to fill the town ditch with water and thus protect it from surprise by marauders. The old rampart of dressed stone, with five gates and twenty-eight bastions, surrounds the town, which is divided into four principal quarters. One of the gates bears on it an inscription to the effect that it was erected in 1729 during the rule of Muhammad Malikkhān. Malkāpur is mentioned in the Ain-i-Akbari as the headquarters of a pargana in the sarkar of Narnala. The town is said to have been founded about 450 years ago by a prince of the Fāruki house of Khāndesh and to have been named by him after the princess (Malika) his daughter, but the story is improbable, for we have no record of any journey in this direction by Miran Ghani Adil Khan, the Faruki prince of the period. In 1761 the town was rich enough to pay Rs. 60,000 to the army of Raghunath Rao Peshwa for exemption from plunder. The Nizāms used to keep a force of about 20,000 men in this frontier District of their dominions. Daulat Rao Sindhia and Raghujī Bhonsla were encamped near Malkapur when the British envoy Colonel Collins, after presenting General Wellesley's ultimatum, quitted Sindhia's camp on August 3rd, 1803.

Malkāpur was the scene of several petty battles between zamindars, rival tālukdārs, Rājputs and Musalmans during the period between the beginning of the nineteenth century and the Assignment of Berar. An interesting account of one of these fights which took place in 1849 is given on page 52 in the History Chapter. Malkāpur is now an important industrial centre containing five ginning factories and six presses. It was created a Municipality in 1905. Figures of its receipts and expenditure for the year 1905-06 are not available, but in 1906-07 the total receipts were Rs. 7753 and expenditure Rs. 6377. In 1907-1908 the total receipts amounted to Rs. 11,708 chiefly derived from a cess on professions and trades, from conservancy fees and from the revenue from markets and slaughter-houses; and the expenditure was Rs. 10,379, principally under public health and education.

A cotton market fund also exists, the receipts of which during 1907-1908 were Rs. 1705, while the expenditure amounted to Rs. 3198.

A subordinate civil court under a munsiff, and a Bench of Honorary Magistrates exercising third class powers are established at Malkāpur, which also contains a tahsīli, a dispensary, a combined post and telegraph office, two police station-houses, a sub-registrar's office, and P.W.D. dāk and inspection bungalows. Education is carried on by means of a government Anglo-vernacular school with a hostel for the boarders; two Hindustāni and one Marāthī school managed by the Municipality; and a Government girls' school. A mosque known as the Jami Masjid near the Kāzi's house is said to be older than the town. There is also a temple of Shri Rāmchandra in which there is an illegible inscription of about ten lines in Nāgari character.

Man River.—A tributary of the river Pūrna from the south, takes its source near the village of Shebsur in the Chikhli tāluk of the District, and flowing in an easterly direction past the large village of Amrāpur leaves the District a few miles south of the village of Kinhai. Thence taking a northerly course through the Bālāpur tāluk of the Akolā District it is met by the river Mosi at Bālāpur forming an island on which the town stands. The channels at this point contain water all through the year; this greatly benefits Bālāpur. about five miles to the north of Balapur until it joins the Pūrna, it forms the natural boundary between the Akolā and Buldana Districts. The country on both sides of the river, from Bālāpur down to its confluence with the Pūrna, is cut up and bulged out far inland on both banks by ravines and alluvial mounds.

Masrul.—A village in the Chikhlī tāluk 16 miles to the south-west of Buldāna with a population of 904

persons, area of 2861 acres, and paying a land revenue of Rs. 2137. The Ajantā caves are at a distance of about 14 miles from this place. There is a very old Hemādpanthi temple here, still in good condition, although the roof leaks in several places. The temple contains an image of Ganpati. It is made all of stone with ornamental work over the pillar and the gate. The ornamental work consists of flowers, creepers, etc., and is of the most ordinary kind. The temple is said to be used as a sarai. The village contains a Marāthī school, the average daily attendance of boys being 39.

-Matargaon Buzruk.—The largest village in Khāmgaon tāluk three miles to the north-east of Jālamb railway station. Its population was 3490 in 1901 against 2999 in 1891. Its area is 5402 acres, and its land revenue demand Rs. 8701. The village contains a primary school for boys, a camping ground, and a branch post office. A weekly market is held on Fridays, the principal articles of trade being grain, groceries and cloth. There are extensive bābul bans near this village which are conserved by the Forest Department.

District lying between 19° 52' and 20° 25' N. and 76° 2' and 76° 52' E. with an area of 1008 square miles. The tāluk formerly contained 344 Government villages and 14 jāgīr villages; but in August 1905, five forest villages, one from the Ghātbori forest of the Khāmgaon tāluk, and four also from the Ghātbori forest of the Bālāpur tāluk, were added to this tāluk when the boundaries were revised with a view to the forest boundaries being made conterminous with those of the revenue tāluk. The tāluk forms a part of the south-western tract of the country known as the Bālāghat or Berār above the Ghāts, but the valley of the Pengangā, and the southern Pūrna which traverse

it, contain fertile tracts. The taluk is bounded on the west by the Chikhlī tāluk, on the east and north by Akolā District, and on the south by His Highness the Nizām's The tāluk is very irregular and roughly shaped like a boot, having an extreme length of 60 miles, the average width being about 25 miles. In climate and physical features it closely resembles Chikhli where the general contour of the country may be described as a succession of small plateaus intersected by ravines decreasing in elevation from the northward where the greatest height is attained to the extreme south where a series of small ghats bound the taluk and separate it from His Highness the Nizam's dominions. (The succession of plateaus and ravines is, however, more rapid in Mehkar, and communications are consequently somewhat more difficult. In a country of this description soils are very variable, and although the taluk contains a large amount of wheat-growing soil of a fertile description, it does not approach the uniformity of the rich black soils of the plain tāluks of Berār. The villages in the north of the tāluk are of a very hilly and rugged description, and a considerable extent of land is here reserved as forest. The large village of Deulgaon Sākarshā in the extreme north lies beyond the range of hills and partakes of the nature of the plain villages of the Balapur taluk. The drainage of the taluk is from north-west to south-east, and there are two rivers of importance, the Penganga and the Lower Purna, both of which run parallel through the taluk and hold water throughout the year. There are many smaller streams, tributaries of these rivers which are useful for shorter periods, and on the whole the tāluk is plentifully supplied with water.

The population of the taluk in 1901 was 120,972 persons or about one-fifth of that of the District. In 1891 the popula-

tion was 153,046, and in 1881, 131,244. The increase between 1881 and 1891 was the largest of all the tāluks, being 16.6 per cent. against the District figure of 5.7; and the decrease between 1891 and 1901 was also the largest, being 21.07 as against the District figure of 9.6. Part of this large decrease in the last decade may be attributed to the cycle of bad years and the ensuing famines. The density of population was 120 souls per square mile, being the lowest of all the taluks. The rural density was 115 per square mile. Only 4'41 per cent. of the population live in towns. The taluk contains one town Mehkar (5330) and 357 villages, of which 44 were uninhabited according to the census village lists. Excluding the town the following five villages contained more than 2000 persons in 1901, viz., Kheldā alias Fatehkhelda, Jānephal, Dongaon, Lonār and Sindkhed. There were also II villages which contained a population of more than 1000 persons.

Major Elphinstone and Major Prescott, who carried out the original settlement 42 years Agriculture. ago, pointed out that Chikhli and Mehkar closely resembled each other in soil and climate, but regarded the latter as being on the whole somewhat inferior to the former. The average statistics for the five years (1892-96) worked at the time of revision settlement (1896-97) show that out of the total cultivated area of 511,247 acres wheat covered an area of 126,621 acres or about 25 per cent., and was more largely cultivated than either juari or cotton; the three taken together absorbed three-quarters of the area under cultivation. Cotton did not appear to be much in favour with the ryots of this taluk, only 83,529 acres or 16.3 per cent. being devoted to its growth. Juari occupied 107,938 acres or 21 per cent. of the total cultivated area. The area under grass and fallow 75,529 acres, or about 15 per cent. of the


whole, was extensive, but as with the Chikhli taluk it is largely accounted for by the nature of the country. Where the numerous plateaux terminate abruptly in steep drops there must of necessity be a considerable area that is incapable of cultivation, and can only be devoted to grazing purposes. (There is no well irrigation here, and the area of lands irrigated by channel from streams and tanks, known as pātasthal bagait, was only 583 acres) In 1907-08 the total village area excluding State forests was 556,278 acres, of which a proportion of about 92 per cent. was occupied for cultivation. The total cropped area during the year, excluding double-cropped area, was 367,562 acres or 72 per cent. of the occupied area; of this, wheat occupied 40,610 acres or II per cent., cotton 128,248 acres or 35 per cent., and juari 135,710 acres or 37 per cent. The total irrigated area was 4814 acres.

At the original settlement (1868-69) the 344 Government villages were divided into Land revenue. groups according to their four proximity to and facility of communication with market towns and large villages, and assessed with a maximum dry crop standard acreage rate varying from As. 14 to R. 1-8. The average incidence per acre fell at As. 7-10 per acre. In the first year of the settlement there were 423,370 acres of occupied land paying an assessment of Rs. 2,57,279, the incidence per acre falling at As. 9-8. During the currency of the original settlement the occupied land increased, and at the time of revised settlement amounted to 488,111 acres; and the assessment was Rs. 2,81,233, giving an incidence of As. 9-2 per acre. At the revision settlement all the Government villages were divided into three groups, and assessed with rates varying from R. 1-2 to R. 1-12. The area of Government occupied land according to revision survey was 487,951

acres, and the revised assessment was Rs. 3,66,224, giving an incidence of As. 12-3 per acre. The increase of assessment at revised settlement amounted to Rs. 84,991, being 32.2 per cent. in excess of the previous demand. The land-revenue demand in 1907-08 was Rs. 3,73,991, of which Rs. 3,70,538 were collected during the year, leaving a balance of Rs. 3453 to be collected.

For purposes of land records the tāluk is divided into five Revenue Inspectors' circles with headquarters at Lonār, Mehkar. Loni-Gaoli, Sendurjanā and Sindkhed. The tāluk forms a single police circle under an Inspector with five Stationhouses at Mehkar, Jānephal, Fatehkheldā, Lonār and Kīngaon Rāja, each under a Sub-Inspector.

Mehkar Town.—The headquarters of the taluk bearing the same name. It is situated in 20° 10' N. and 76° 37' E., 42 miles to the south-west of Buldana, with which it is connected by a metalled road. The population was in 1901 returned as 5330. The area is 8403 acres, and it pays a land revenue of Rs. 7713. The myth connected with the name of Mehkar is that many thousand years ago there lived a demon by name Meghankar who, like the giant Lonasur, devastated the surrounding country and threatened even the gods themselves. Vishnu, appearing in the incarnation of Sharangdhar, put the demon to death, and the scene of the fight has since borne his name in the corrupted form of Mehkar, There are, outside the town, traces of a Hemādpanthī temple, which may be connected with the legend. A Muhammadan poet tells us that Mehkar is 795 years older than the Hijra era. Mehkar is mentioned in the Ain-i-Akbarī as the headquarters of a sarkār or revenue district. In 1769 the Peshwa Madhao Rao accompanied by Sindhia and Ruku-ud-daula, the Nizām's minister, encamped at Mehkar while on his way to punish the Bhonsla



NORTH COLONNADE OF TEMPLE, MEHKAR.

for assisting in Raghunath Rao's insurrection. General Doveton also encamped at Mehkar in 1817 on his march to Nāgpur against Appa Sāhib Bhonsla who had broken the treaty of Deogaon. Formerly the town contained a thriving community of weavers and Momins, the latter being so rich that about 400 years ago they fortified the place and built up the fallen rampart on the gate which is still called by their name. An inscription on the gate fixes the date at 1488 A.D. The town was in a very prosperous state until the inroads of the Pindaris began, and these, together with the famine of 1803, completed its decline. It was formerly famous for the excellence of its dhotis, but these have now been driven out of the market. Mehkar at one time gave its name to the District. Of the Hemādpanthī temple mentioned above nothing is now left except the retaining walls of the site on which the temple stood. Close by is a partly ruined dharmshala which was probably merely a subsidiary building to the temple. It was used during the late famine as a kitchen and much of the building has fallen in the last thirty years. The dharmshala is about 72 feet square inside, and is formed by a deep covered colonnade with two rows of pillars surrounding a small central square courtyard 23 feet square. Twenty-five of the sixty pillars still stand and many others are scattered about the town The marked absence of figure sculpture, and the confinement of the decoration on the pillars to geometrical and conventional leaf design, indicate a period later than the earliest inroads of the Muhammadans into Central India. On the high ground to the east of the town there is an old Muhammadan shrine called the Panch Pir, and about a mile to the north-east are the remains of a palace which are known as the Kasbin's Mahal. There are no other buildings of architectural merit in the town. The modern temple of Bālājī finely situated in the centre of the town with a magnificent outlook over the surrounding country was recently built at a cost of a lakh and a half of rupees subscribed by the public to house an image of Vishnu which was found on the site in 1888 while some excavations were in progress. The image is of black marble finely carved and is about ten-and-a-half feet in height. Of its origin and date nothing is known. The temple has an extensive sabhā-mandap, and close to it there is a big dharmshāla. The temple has no fixed source of income; but its estimated income is nearly Rs. 600 a year, while the expenditure amounts to Rs. 700. It is managed by a body of II members elected by the public. The town is situated on the old Dak line from Bombay to Nagpur on the slopes of a small hill at the foot of which flows the river Penganga, from which the main watersupply of the town is derived. The taluk officials are the Tahsīldār and Naib-tahsīldār. A munsiff also holds his court here. The tahsīli, inspection bungalow, police station-house and lines, Anglo-vernacular school and boarding house, dispensary and veterinary dispensary, Coronation sarai and library are the principal official buildings. There is also a combined post and telegraph office. An Urdū school and a girls' school are situated in the town. A weekly bazar is held on Sundays at which a fair amount of business is done.

Nalganga River.—A river in the Malkāpur tāluk which rises in the hills of the Ajantā range adjoining the forest village of Nalkund about 27 miles to the southwest of Malkāpur and flows north-west past Rohankhed as far as Shelāpur. It then takes a course due north and runs past Datāla and Malkāpur, where it is crossed by a railway bridge, and following the same course empties itself into the Pūrna after its junction with the Wagar river. In the hot weather this river dwindles into a mere series of unconnected pools. The

total length of the river is $40\frac{1}{2}$ miles, the whole of which lies within the Malkāpur tāluk of the District.

Nalkund,-A small village in the Malkapur taluk lying about 27 miles to the south-west of Malkapur. now included in Amdari reserve forest (A Class) and is deserted. In the adjoining hills of the Ajanta range a series of natural cisterns have been formed one above the other. On the top of the ninth cistern stands an umar tree (Ficus glomerata) of holy repute. Hard by is a cave, once the abode of rishis who here performed their religious duties and sacrifices, as is evidenced by the sacred ashes still found therein. The village owes its name to the cisterns which are associated with the name of Raja Nal, husband of Damyanti, the only daughter of Bhima, an ancient king of Berar. Their story is told in the Mahabhārat-how Nal lost all by gambling and wandered about the forests without a morsel of food, followed by his faithful wife whom he deserted in the hope that she might find her way to her father's and not kill herself by following him. The Nalkund seems to mark the place where Nal probably quenched his thirst.

Nandura Buzruk.—A town in the Malkāpur tāluk situated in 20°49' N. and 76° 31' E. It is a railway station on the Nāgpur branch of the G. I. P. Railway, and is 324 miles from Bombay. It is divided from a town of the same name by the river Gyāngangā. Its population in 1901 was 6669 against 6471 in 1891. The bulk of the population consists of Hindus who number 5374, while there are 1240 Musalmāns. The land revenue demand is Rs. 6291, and the area is 2877 acres. The town which previously was a small village was largely populated by dyers fleeing from the depredations of the Pindāris and of Mahadjī Sindhia in the pargana of Pimpalgaon Rāja towards the end of the eighteenth century. It now has

some commercial importance, possessing as it does two cotton presses and three ginning factories. It is also famous for its dyeing industry, and the sāris woven here have some repute. The potters of the place make a special kind of red chatti which is largely used at railway stations. Education is carried on by means of three schools, a Government girls' school and District Board Hindustani and Marāthī schools. A bench of Honorary Magistrates exercising second class powers is located here. The town contains a dak bungalow, a combined post and telegraph office, a police station-house, and a sub-registrar's office. It is also the headquarters of a Revenue Inspector of the Land Record staff. A weekly market is held on Mondays which is noted for the cattle and carts brought for sale. The carts known as damnis are sold for prices varying from Rs. 35 to Rs. 70, and people from long distances come to buy them. It is also a large market for the sale of cloth, timber and grain of all kinds. The estimated weekly sales amount to Rs. 11,200.

Nandura 'Khurd.—A village in the Malkāpur tāluk separated from Nandurā Buzruk by the river Gyāngangā. Its population in 1901 was 2654 against 2514 in 1891; its area is 1159 acres and the land revenue demand is Rs. 2149. Like its namesake it is noted for its sāris and its dyeing industry.

Narwel.—A village in the Malkāpur tāluk lying 7 miles to the north of Malkāpur. A temple of Koteshwar Mahādeo stands near the junction of the Nalgangā and the Pūrna rivers, and some inām land has been assigned for its support. A small annual fair is held here every year in the month of January. The village is noted for its excellent tobacco. Its population in 1901 was 1878 as against 1924 in 1891. The land revenue demand is Rs. 7657, and its area is 4323 acres. The village contains a Board school and post office.

Pahur Jira.—A large village in the Khāmgaon tāluk 6 miles to the north of Khāmgaon, a little distance off the Nāndurā road. Its population in 1901 was 2644 as against 2537 in 1891, its area is 6475 acres and its land revenue demand Rs. 7046. The village owes its name to the large colony of Jire Mālis residing here. It contains a primary school for boys, a camping ground and a branch post office.

Pāturda.—A large village in the Jalgaon tāluk situated 14 miles south-west of Jalgaon with a population of 4247, an area of 4153 acres and paying a land revenue of Rs. 8019. The village contains a vernacular middle school, in the upper two classes of which the teaching of English is carried on by means of private subscriptions, and also an Urdū school. A Local Board sarai and a branch post office form the public buildings. Pāturda is famous for its sweet ber (Zizyphus jujuba) fruit; and a considerable weekly market, next in importance in the tāluk to that of Asalgaon, is held here on Mondays.

Payanghat-The lowland country comprised in the valley of the Pürna river, the principal affluent of the Tapti. The valley running eastward lies between the Melghat or Gawilgarh hills in the north, and the Ajanta range on the south, like a long back water or deep bay varying in breadth from 40 to 50 miles and broader toward the end than at its mouth. The surface of this valley is not flat or even; it rises and descends by very long low wanes with their troughs cutting mostly north and south, flowing up westward to a point just beyond Amraoti; here this formation is broken up by a chain of low hills that run in a north-westerly direction across the plain. These hills mark a change in the country's watershed. Westward of them the main slope of the valley is toward the west from the point where the Pūrna river makes almost a right angle by its sudden turn; but

eastward of Amraoti the streams take an opposite direction and their course is to the Wardha or some of its affluents. Except the Pūrna, which is the main artery of the river system, scarcely a stream in this tract is perennial. The Pāyanghāt valley contains all the best land in Berār; it is full of that deep rich black alluvial soil called regar of almost inexhaustible fertility, and it undulates just enough to maintain a natural system of drainage which is probably very favourable to the productive powers of the land. Here and there are barren tracts where the hills spread out ample skirts far into the plain, covered with round stones and scrub jungles; or where a few outlying flat-topped hills, often with hummocks or humps looking like huge cairns on their crown, stand forward beyond the ranks to which they belong. But there is nothing picturesque about this broad strip of alluvial champaign country; it is very destitute of trees, except near the villages close under the hills. In the early autumn it is one sheet of cultivation and looks fresh enough, but from the beginning of the hot season, when the crops have been gathered, its generally monotonous plain is relieved by neither verdure, shade nor water, and the landscape is desolate and depressing. The tāluks of Malkapur, Jalgaon and Khamgaon of the District belong to the Payanghat valley.

Penganga River.—A river having its source in the hills beyond Deulghāt on the western border of the District in 20° 31' N. and 76° 2' E. After running right across the District diagonally in a south-easterly direction past Mehkar and a portion of the Akolā District it forms the southern boundary of Berār, joining the Wardhā, which forms the eastern boundary of the Province, at Jugad in the south-eastern corner of the Yeotmāl District (19° 52' N. 79° 11' E.). That portion of the river which lies in this District collects the drainage of the Mehkar

and partly that of the Chikhli taluks and is almost dry in the hot weather, in parts quite so; and even near its source the river cannot be said to be perennial. no tributaries of any importance within the District, and does not assume the character of a river until it leaves the District. The course of the Penganga from its source to the point where it is joined by the Wardha exceeds 200 miles in length, of which 65 miles lie within the District. Its principal tributaries beyond the District are the Pus, the Arna, the Aran which unite before they flow into it; the Chandrabhaga, the Waghari which displays on its banks a curious laminated formation of Purāna sandstone, and the Waidarbhā, the name of which is the adjectival form of the name of the old kingdom of heroic times. All these tributaries flow into the Pengangā from the north.

Pimpalgaon Devi.—A village in the Malkāpur tāluk lying 14 miles south-west of Malkāpur. It owes its name to the existence of a temple of Devī (goddess) in the village. A big fair is held here annually in honor of the Devī in the month of January (Paush Paurnimā) which lasts for about 15 days and is attended by 25,000 people from Khāndesh and Berār Districts. Temporary shops for the sale of all kinds of goods are established, and the value of the sales is said to average Rs. 7000 annually. Carts of all description are largely brought in from the Khāndesh District and form one of the principal articles of trade. The population of the village in 1901 was 633 against 826 in 1891, and its area is 3824 acres. The land revenue demand is Rs. 2612. The village contains a Board school.

Pimpalgaon Kale.—A large village in the Jalgaon tāluk 8 miles east by south of Jalgaon, with a population of 4681 persons, an area of 5327 acres and paying a land revenue of Rs. 11,399. A considerable trade in cotton is

carried on, and a ginning factory was established in 1901-02, with a capital of about Rs. 50,000. The village has a vernacular middle school and a branch post office. A weekly market is held here on Fridays.

Pimpalgaon Nath.—A small village in the Malkāpur tāluk lying about 18 miles south-east of Malkāpur and 7 miles west by south of Pimpalgaon Rāja. Its population in 1901 was 515, its area is 756 acres and the land revenue demand is Rs. 439. A great sage called Kambal Nāth lived here in former days. He was one of the nine Nāths described in the 'Nao Nāth Granth,' and was so famous that all the surrounding villages affixed 'Nāth' to their name by way of distinction from villages of the same name elsewhere located. The village contains a large temple dedicated to the sage, and a small annual fair is held here.

Pimpalgaon Raja.—A village in the Malkapur taluk lying on the river Gyanganga, 26 miles to the southeast of Malkapur and 10 miles from Nandura. It is said to have been founded about eight hundred years ago by a Raja or prince of the cowherd caste named Piratsingh. Another tradition is that a Rājā and his family were buried alive here in order to ensure the successful building of the fort. In the 18th century Pimpalgaon Rājā was an important town and the headquarters of a pargana, but it was harassed by the Pindaris about 1787 A.D., who forced a large colony of dyers to emigrate to Nāndurā and other places. Its ruin was completed by the blackmail levied by Sindhia Mahadji in 1790, when he passed through Berar on his way to Poona from the expedition against Ghulam Kadir Beg of Delhi. Since the introduction of British rule the town has recovered some of its prosperity. Its population in 1901 was 4808 against 4696 in 1891, its area is 5259 acres, and its land revenue demand Rs. 7781. There is a large Muhammadan community. Outside the village on the south, close to the river, is the subterranean rock-cut cell of Renukā Devī. The image is only a face painted upon the rock in the cell at the bottom of a flight of steps. In front of the cell is a water cistern. A police station-house is located here. The village has also a branch post office, a sub-registrar's office and a Local Board sarai. About 1619 A.D. there flourished here a Hindu author of various works on theology by name Ganesh Devajnya.

Pimpalner.—A village in the Mehkar tāluk lying 14 miles to the south-east of Mehkar. Its population in 1901 was 453, and it pays a land revenue of Rs. 1279. The village was originally owned by a rich Deshmukh surnamed sarkate (beheaded), but in the time of Aurangzeb it came into the possession of two Muhammadan leaders Nawāb Kartalab Khān and Nawāb Yeshwas Khān. They built a strong garhī or fort and a bārādari (a high tower with twelve windows), the ruins of which still remain. A stone masjid was also erected by them. The village contains two large well-built tanks, but they no longer hold water and one of them has been included in Government forest and the other made available for cultivation. A descendant of the Nawabs-Omraobegwas until recently living in the village. He and as family draw a deshmukhi pension of Rs. 425, and Le also owns the patelki of the village which he manages through an agent.

Purna River (the ancient Payoshni).—A river having its source in the southern slopes of the Gāwīlgarh hills in 21° 36′ N. and 77° 36′ E. The river, after flowing in a south-westerly direction for about 50 miles, runs in a westerly course about midway between the Gāwīlgarh and Bālāghāt hills, draining the central valley of Berār. It enters the District from the east at a point about

6 miles to the south-east of the village of Pāturda in the Jalgaon taluk, and forms the southern boundary of that tāluk, separating it from Malkāpur and Khāmgaon, and receives the whole drainage of the country. It also forms a natural boundary between part of Malkapur tāluk and the Province of Khāndesh, and finally falls into the Tapti. It has within the District four considerable tributaries running from south to north, the Nalgangā, Vishwagangā, Gyān and Mān rivers, and one from north to south, the Ban. During the high floods the water of the river cuts across the original course and comes up to the village sites. The Purna may certainly be called a perennial stream as it contains water all the year round, but its banks are so high and its sluggish waters so small in quantity, that it is quite useless for irrigation; and owing to the very gradual fall of the river the water collects here and there in large dohos or pools which, especially in the hot weather, become covered with a green scum and emit exhalations which are anything but agreeable or healthy. The people living on its borders are said to suffer much more from fever than those further from it. In the cold season when the supply of water in the river is still somewhat abundant, broad sheets of water in some places are seen suddenly to change into narrow scarcely perceptible rills in others. The banks of the Purna are so high and abrupt that they present serious obstacles to cart traffic, and the soil composing them being soft and of a friable nature cannot resist the inroads of the channel water; and in each rainy season the banks fall in considerably. The total length of the river Purna is 180 miles, of which a course of 32 miles lies within the District.

Rajura.—A village in the Malkāpur tāluk, 22 miles to the south of Malkāpur. The population has increased from 584 in 1891 to 1085 in 1901. Its area is 3266 acres

and land revenue demand Rs. 2067. An anicut has been built here on the Nalgangā river for the storage of water. There is an old temple of Rāmeshwara in a dilapidated condition. It faces west and has a deepsunk shrine approached by a flight of steps. The mandap has fallen, save the four pillars which stand alone. In the shrine is the linga. The shrine doorway is well carved. The sikhara or tower of the shrine has fallen and a modern dome has replaced it. Old carved stones are scattered all through the village. There is also a temple of Devī on a hill half a mile from the village. The village is close to the Ajantá hills and the reserved forest of Amdari, where shooting can be had.

Rohankhed.-A village in the Malkapur taluk situated 20 miles south of Malkapur in 20° 37' N, and 76° 11' E. immediately below the Balaghat plateau. Its population in 1901 was 2130 as against 1657 in 1891; its area is 8163 acres and the land revenue demand is Rs. 4115. The village has been the scene of two battles. In 1437 Nasir Khān, Sultān of Khāndesh, invaded Berār to avenge the ill-treatment of his daughter by Ala-ud-din Bahmani to whom she had been married. Khalaf Hasan Basri, governor of Daulatābād, who had been sent against the invader, fell upon Nasir Khān at Rohankhed, routed him and pursued him to his capital Burhanpur, which he sacked. In 1590 Burhan, a prince of the Ahmadnagar dynasty, who had taken refuge in the Mughal Empire, invaded Berār in company with Rājā Ali Khān, vassal ruler of Khandesh, to establish his claim to the kingdom of Ahmadnagar against his son Ismail who had been elevated to the throne by a faction headed by Jamalkhan. invaders met the forces of Jamalkhan at Rohankhed and utterly defeated them, Jamalkhan being slain and the young Ismail captured at Rohankhed. There is a small but handsome mosque built in 1582 by Khudawand

Khān the Mahdavi, a follower of Jamālkhān. The mosque is built much on the same lines as that at Fatehkheldā in the Mehkar tāluk, but is now in a dilapidated condition. It has an inscription in Persian characters, for an account of which the section on Archæology may be consulted. The village has also a temple of Kāleshwar Mahādeo, partly rebuilt but much ruined. The village was once called Raunakābād. A' weekly market is held on Sundays.

Sakegaon.—A village in the Chikhli taluk situated 14 miles to the south of Buldana and 6 miles west of Chikhli. Its population is 338, area 1721 acres and land revenue Rs. 1175. It has an old temple of Mahadeo of much the same style of work as the temple at Satgaon. It faces the east, and consists of a shrine, an ante-chamber and a mandap, with a porch in front of the entrance doorway which is on the east. It was surrounded by a heavily-built wall enclosing a courtyard and having its entrance upon the north side. To the south of the main building is a small subsidiary temple facing the north, against which the surrounding wall abuts upon either side, i.e., the temple stands athwart the wall and cuts through it. It is, therefore, evident that the wall was built after the shrine, and perhaps long after the big temple. The masonry of the walls and the pillars of the courtyard gateway are of the same style and age as those of the temple at Mehkar, and therefore later than the temple itself. The walls of the mandap and shrine are quite free of images, save for those in two of the three niches round the shrine, and decorated with the usual basement mouldings and bands of geometric ornament. The back-wall of the shrine, or rather its outer casing, has fallen, carrying with it a great part of the spire upon the site. The back niche has gone with it. In the niche on the south side is a figure of the Tan-

Bemrose, Collo., Derby.

LARGE TEMPLE FROM NORTH, SATGAON.

dava of Siva, and in the niche on the north side is that of Mahākāli. The front of the tower is decorated with the tri-foliated chaitya arch; under it are the images of the Tāndava and of Siva and Pārvatī, while on the sides of the same are those of Bhairava, Mahishāsur-mardini, and Ganpati. Within the shrine is the linga. In the small temple, on the south side of the main building against the back wall, is a seat for an image; but it is now vacant, and it is not known to whom the shrine was dedicated. These Hemādpanthī temples are under Government conservation.

Satgaon.—A small village in the Chikhli taluk situated 10 miles on the main road to the south of Buldana; it has a population of 829 persons with 182 houses, and an area of 5682 acres, yielding a land revenue of Rs. 4596. There is a Marathi school in the village with an average daily attendance of 29. The village is of some importance by reason of its antiquarian remains, showing the existence of Jainism side by side with Brahmanism. There are ruins of temples and statuary which show that out of four temples now traceable three were Hindu and one was Jain. They are all in a dilapidated state, one of them being a total wreck. The principal temple is that of Vishnu to the west of the village. It is somewhat peculiarly built in that it faces the west instead of the east as usual. The image of Vishnu is broken and lost. leaving only his feet above the figure of Garuda which is his conveyance, and which is still in situ. The temple is much dilapidated, but it is a fine structure. The ceilings of the mandap and the exterior walls of the shrine are well decorated, and in style seem to stand half way between the later temples of the 13th and 14th centuries and those of the 11th. To prevent further decay. the Archæological Department have taken it under their charge. At a short distance behind the Vishnu

temple is a remnant of a small temple of Mahadeo, which is in a very ruined condition; the entrance to it is from the east side, local mud walls having recently been built in the verandah of the mandir. Inside the temple there is a linga and outside the Nandia; the door is elaborately carved and has the Ganesh on the dedicatory block, above which there are niches with figures of Vaishnavi, Brāhmi and Parvati. These are all goddesses, the wives of the gods constituting the Hindu Trinity. It is, however, noticeable that there are no figures of gods to be seen there. The third Hindu temple is to the north of the Vishnu temple and, as already stated, is a wreck. Of the fourth, which was apparently a Jain 'temple, all that now remains are four standing pillars. A short distance to the north-west of this is a large pipal tree with a high platform around its base on which are some fragments of old images. Among them is the lower portion of an image of the Jain god Pārasnāth with an inscription of two lines beneath, dated Saka 1173 (A.D. 1251). It is Digambara, its nakedness being distinctly indicated. Apparently it was originally enshrined in the temple of which the four pillars remain. Another noticeable image on the platform is that of a Devi which is broken, but above her head there is a wreath of flowers at the top of which is seated a little Jina, indicating that the Devi does not belong to the Hindu but to the Jain pantheon.

Sendurjana.—A large village in the Mehkar tāluk, 14 miles to the west of Mehkar. Its population in 1901 was 1298, and it pays a land revenue of Rs. 3517. It contains a Board school, post office and a liquor shop. A weekly market is held here on Fridays. Here is a Hemādpanthī temple dedicated to Mahādeo. By its side is a small tank whose water, though by no means deep, never diminishes or dries up. A few yards away is a spot 'Sīta Nhāni,' the bathing place of Sīta, wife

TEMPLE AND TANK, SENDURJAN.

Bemrose, Cosp., Dorby.

of Rāma. Both the tank and the bathing place are held in great veneration.

Shahpur.—A village in the Khamgaon taluk situated on the Man river, 20 miles to the south-east of Khamgaon. Its population in 1901 was 1094, its area is 2583 acres, and its land revenue demand Rs. 2493. The land of this village is of inferior quality. The village is said to have been founded by Prince Muradshah, son of the Emperor Akbar. It was the residence of a famous saint Nipanishāh, who never drank water. The story goes that Muradshah entertained the saint at a feast, whereat the food burnt the latter's stomach. He, therefore, cursed Murādshāh with the words, merā dūja and terā tīja, which being interpreted mean: 'I will die to-morrow and you will die the next day.' He also laid a curse on all Muhammadans who took up their residence there. Murad died on the third day with all his force, and no Muhammadan has been brave enough to live in the village since.

The village contains the ruins of a mahal or palace built by Prince Murād.

Shegaon Town.—A town in the Khāmgaon tāluk, situate in 20° 48′ N. and 76° 45′ E. It is a railway station on the Nāgpur branch of the G. I. P. Railway, and is 340 miles from Bombay and 180 from Nāgpur. The municipal area is 1421 acres. The town lies in an open situation in the middle of the Berār plain. Shegaon was of little importance before the opening of the railway in 1863, and in 1867 it was still described as a large agricultural village. Its subsequent progress has been remarkable. In the decade 1891-1901 its population increased from 11,422 to 15,057 or by 31 per cent The bulk of the population are Hindus (13,259), while there are 1607 Muhammadans. The town is now an important centre of the cotton trade, containing five

presses and seven ginning factories. The weekly market is held on Tuesdays, and a considerable trade in grain and cattle is done. The land revenue of Shegaon is Rs. 32,838. The village lands cover a much wider area than the municipal area. The land revenue is larger than that of any other town or village in Berār:

To the north of the railway there are a ginning factory, and two quarters occupied principally by labourers. The bulk of the town lies to the south of the railway. On the western portion are to be found a few large factories and bungalows connected with them, the bungalows of railway officials, the headquarters of the Christian and Missionary Alliance of U.S.A., the railway station, a dāk bungalow, a municipal sarai and a police station. These are separated from the town itself by the cotton market and weekly bazar. The town proper is divided into two parts by a nullah running from south-west to north-east. The nullah is crossed by a causeway, but is dry for most of the year. Shegaon has a small Roman Catholic chapel, two mosques and 16 temples. Three sarais for travellers have been built by Mārwāris on the west side of the nullah. There are in the town a Government charitable dispensary, an Anglo-vernacular school, vernacular Marāthī and Hindustāni boys' schools, and a Marathi girls' school.

The Municipality was constituted in 1881. The Committee consists of nine elected and four nominated members. The average receipts and expenditure for the five years ending 1907 were Rs. 16,000 and 11,500 respectively. The income was derived chiefly from ground rent, taxes and cesses, and the expenditure was mainly devoted to drainage, conservancy, roads and education. In 1907 there was a balance of Rs. 25,000, but a large outlay is required in connection with schemes of water-supply and drainage.

The water-supply of the town is very scanty; a tank with an area of 250 acres was made in 1877 at a cost of Rs. 30,000, but it dries up in the hot weather. Below its bund a supplementary tank was made in the famine of 1899, but this also is of little use save for watering cattle. A scheme is now in hand for utilizing these tanks for the provision of an adequate water-supply. Drains have been constructed in the principal streets of the town, but the general drainage is still very defective.

Sindkhed.—A village in the Mehkar taluk of very considerable antiquity, situated in 19° 57' N. and 76° 10' E., 32 miles south-west of Mehkar with a population of 2711, an area of 7730 acres and paying a land revenue of Rs. 4746. According to one account the village received its name from the King Sinduram who is said to have founded it. Another derivation of the name is from Siddha kshetra, i.e., a village of saints, but the fact seems to be that like many other villages it derives its name from the sindi tree. The pargana of Sindkhed was granted as a jagir to the Kazi of the town about 1450 A.D., and was after about a century made over by him to the Jadhao family, the most famous member of which was Lakhji who had recently settled there. Lakhji was, according to one account, a Rājput from Karauli in Hindustan, but the family has also claimed descent from the Yadava Rajas of Deogiri. Lakhji obtained a command of 10,000 horse under the Ahmadnagar government, but afterwards espoused the Mughal cause, receiving a command of 15,000 horse in the imperial army. He was entrapped by Māloji, grand-father of Sivāji, into giving his daughter in marriage to Shāhjī, and she thus became the mother of the famous Sivāji. Notwithstanding this connection the Jadhaos were, except on one occasion, steady imperialists throughout the wars between Mughal and Maratha, and held high rank in the

imperial army. The family enjoyed the pargana of Sindkhed for another hundred years, but about 1650 an envoy of the Emperor, Murshid Ali Khan, being displeased with the reception given him by the Jadhaos. restored the jagir to the Kazi. To the north-west of the town lies the half-finished fortress built by the Jadhao family, the construction of which was stopped by this envoy. The fort, still an uncompleted structure, is of solid black stone cemented with lead, and has a look of immense strength. The family lost their possessions in 1851 owing to an act of rebellion by Arab troops under their command. Various buildings, tanks and palaces bear testimony to the ancient glories of the House of Jadhao. The temple of the god Nīlkantheswar to the south-west supposed to have been built by Hemādpanthī is the oldest structure in the town. It bears an inscription which, however, has become illegible, being some feet under water in the tank by the temple. There are two tanks to the west of the village, one of which has a lofty masonry embankment and supplies water for irrigation purposes to the fields below. Sindkhed was held by Sindhia for nearly 60 years and was restored to the Nizam in 1803. It is described by Wellesley in 1804 as being a nest of thieves. The decline of the village was hastened by marauders whose names Mohan Singh, Rudlam Shah, Ghazi Khan were long remembered with terror. Bājirao, the last of the Peshwas, while pursued by the English in 1818, encamped for some days near Sindkhed. The water-supply is good and the climate is healthy; the village is surrounded by good mango groves. It contains Marāthī, Hindustāni and girls' schools, a Local Board sarai, and a branch post office.

Sivani.—A small village in the Mehkar taluk about 36 miles south-west of Mehkar, with a population of 258 and paying a land revenue of Rs. 721. On the top of a

hill close by is a reservoir of water with a canopy of stone supported by pillars. Near this is a temple dedicated to the goddess of Tuljāpur. Formerly military officers from Jālna used to sojourn here during the hot season. The village also contains a ruined mosque.

Sonala.—A village in the Jalgaon taluk lying at the foot of the Satpuras about 13 miles north-east of Jalgaon, with a population of 3832, an area of 5302 acres and paying a land revenue of Rs. 7481. It was once the headquarters of a pargana, and is still the residence of some Deshmukh and Deshpandia families. The village is famous as the birthplace of a saint by name Sonāji Bowā. The latter, by origin a cowherd, is said to have healed the sick and performed other miracles and was worshipped during his lifetime. His tomb is still visited by many people in search of health, and a temple has lately been built to his memory. In his honour a fair is held annually in November, during which in the night time a carriage procession passes through the streets of the village and back to the temple. The carriage is of costly construction. A grandson of the saint still lives in the village, and acts as manager of the tomb and temple. The village has a Local Board vernacular school, a sarai, and a branch post office. A weekly market is held on Mondays.

Sonati.—A village in the Mehkar tāluk, lying 6 miles to the east of Mehkar, with a population of 738 persons and paying a land revenue of Rs. 2465. It contains an old Hemādpanthī temple of Mahādeo which has been recently repaired by the villagers. An annual fair is held here in December in honour of the Hindu deity Khandobā. It lasts for about a month, and is attended by about 12,000 persons. Temporary shops are opened for the sale of provisions and ordinary articles as cloth and utensils. During the fair a bazar cess

is levied, and about Rs. 200 are realized from it. A weekly market is held on Mondays.

Sungaon.—A large village in the Jalgaon taluk about 3 miles north of Jalgaon, with a population of 3832 at the last census. Its area is 4507 acres and it pays a land revenue of Rs. 5304. The population is principally composed of Baris, and the village is noted for its betel-leaves in which a very large trade is done, buyers coming from Nāgpur, Burhānpur, Khāmgaon, Akolā and other places. The plantains grown here also have some local reputation. To the south-east of the village stands a temple built in honour of Aoji Bowa, the special deity of the Baris. The latter will not do anything without the special sanction of their deity whose wishes they ascertain according to the fall of bel (Ægle Marmelos) fruit placed upon the leaves of a nirgundi (Vitex Negundo) tree. It is said that the inhabitants abstain from using tiles for their houses and burning kerosine oil for their lamps in consequence of some fancied prohibition on the part of the deity. The village has a Local Board school and a branch post office. A weekly market is held on Saturdays.

Tarapur.—A deserted village in the Chikhlī tāluk, 8 miles north-east of Buldāna. Among the hills close to it is an old temple of Devī, which is much decayed and has partly fallen. It faces the north and is built of old bricks upon a stone foundation. It consists of a shrine and a mandap with three doorways, the western one of which is now closed up with stone and mud. The walls are plain. Attached to the front entrance is a verandah in which are placed some odd stone statues, among which are three of the seven mothers, viz., Vaishnavi, Shaivi and Brāhmi; one of Ganesh, and one of a logi. There are inscriptions each in three lines in five different places on this temple, but they are illegible. On

some of the stones are roughly inscribed pilgrims' names. An annual fair is held at Navrātra.

Undri.—A village situated on the Khamgaon-Mehkar road on the banks of a small stream called Masse, at a distance of about 18 miles to the north-east of Chikhli and 20 miles to the south-west of Khamgaon, at an elevation of 1879 feet above the sea-level. It contains 454 houses and 2234 inhabitants. The area is 2344 acres, and it pays a land revenue of Rs. 1917. A Marāthī school with an average daily attendance of 39 boys, a branch post office, liquor and ganja shops form the public buildings. The garhi, which is used as the village chāwdi, is called the Atole's garhi after a rich banker who is said to have built it many years ago. It is now in ruins. During the Mughlai rule the village was the headquarters of a Naib, and a small irregular force was stationed here. The mass of the population are cultivators, but the village also contains a number of bankers and merchants.

Vishwaganga River.—A river which takes its rise at Buldāna itself and runs due north parallel to the Nalgangā. It flows past Jaipur, Badner and Chāndur, being crossed at the latter place by a railway bridge known as Biswa Bridge and, following the same northerly course, finally falls into the Pūrna. It is not a perennial stream. Its total length is $42\frac{1}{2}$ miles, the whole of which lies within the District.

Wadhawa.—A village in the Mehkar tāluk 15 miles to the south of Mehkar. Its population in 1901 was 712, and it pays a land revenue of Rs. 2062. It contains an old mud fort once occupied by one Lakshmanrao Naik, a notorious freebooter and a terror to the country side in the Mughlai days. His family is now extinct, and the garhī is in the possession of the Deshpāndias.

Warwand.—A village in the Chikhlī tāluk lying 7 miles south-east of Buldána. Its population is 1160,

its area 5038 acres, and it pays a land revenue of Rs. 2794. It contains a Marāthī school with an average attendance of 24 boys. There is also a forest rest-house, and good sport may be obtained in the neighbourhood. There is an old temple here dedicated to Eknāth, which is said to have been built 800 years ago. The temple is still in good condition. Two small Hemādpanthī temples are in ruins. Rough woollen blankets are manufactured here.