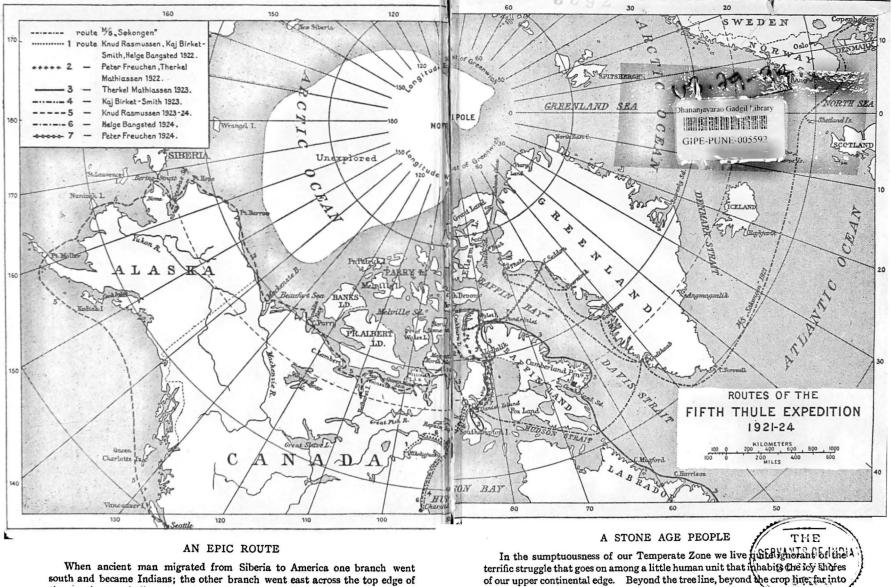

# ACROSS ARCTIC AMERICA

KNUD RASMUSSLN



When ancient man migrated from Siberia to America one branch went south and became Indians; the other branch went east across the top edge of the continent, winding through the American archipelago to Greenland and down the Greenland coast, around Cape Farewell and up to the Angmagsalik on its eastern side. Starting from Greenland Knud Rasmussen sledged backwards over this epic highway. En route he visited the little tribes of Eskimos, left like pools of water after rain by that great ancient human migration.

In the sumptuousness of our Temperate Zone we live intelligent and of the terrific struggle that goes on among a little human unit that inhabits the by shores of our upper continental edge. Beyond the tree line, beyond the crop hine far into the area of eternal ice and snow are buried a score of nomadic Eskimo tribes. These tribes eke out an existence by hunting and fishing. They have no business, no work, no real interests in life save preservation thereof. Their struggles and sacrifices, while tragic, make one of the great stories of the human race.



Amid Rasmissen.

# ACROSS ARCTIC AMERICA

Narrative of the Fifth Thule Expedition

#### By Knud Rasmussen



WITH 64 ILLUSTRATIONS
AND 4 MAPS

G. P. PUTNAM'S SONS NEW YORK—LONDON 1927 Copyright, 1927 by G. P. Putnam's Sons



Made in the United States of America

#### INTRODUCTION

IT is early morning on the summit of East Cape, the steep headland that forms the eastern extremity of Siberia.

The first snow has already settled on the heights, giving one's thoughts the first cool touch of autumn. The air is keen and clear; not a breeze ruffles the waters of Bering Strait, where the pack ice glides slowly northward with the current.

The landscape has a calm grandeur all its own; far away in the sun-haze of the horizon rises Great Diomede Island, here forming the boundary between America and Asia.

From where I stand, I look from one continent to another; for beyond Great Diomede lies, like a bank of blue fog, another island, the Little Diomede, which belongs to Alaska.

All before me lies bathed in the strong light of sun and sea, forming a dazzling contrast to the land behind me. Here lies the flat, marshy tundra, apparently a land of dead monotony, but in reality a plain-realm, with the life of the plain in game and sounds; a lowland which, unbroken by any range of hills, extends through a world of rivers and lakes to places with a distant ring, to the Lena Delta, and, farther, farther on, beyond Cape Chelyushkin, to regions that lie not far from my own land.

At the foot of the hill I have just ascended I see a crowd of Tchukchi women on foot, dressed in skins of curious cut; they have on their backs bags made of reindeer skin which they are filling with berries and herbs. They fit, as an item of detail, so picturesquely into the great expanse that I continue to gaze at them until they are lost to sight among the green slopes of the valley.

On a narrow spit of land, with pack ice to the one side and the smooth waters of the lagoon on the other, lies the village or township of Wahlen. It is only now beginning to wake; and one by one the cooking-fires are lighted in the dome-shaped tents of walrus hide.

Not far from the coast town, clearly silhouetted on the skyline, a flock of tame reindeer move slowly along the crest of a hill, nibbling the moss as they go, while herdsmen, uttering quaint far-sounding cries, surround them and drive them down to the new feeding grounds.


To all these people, this is an ordinary day, a part of their everyday life; to me, an adventure in which I hardly dare believe. For this landscape and these people mean, to me, that I am in Siberia, west of the last Eskimo tribe, and that the Expedition has now been carried to its close.

The height on which I stand, and the pure air which surrounds me, give me a wide outlook, and I see our sledge tracks in the white snow out over the edge of the earth's circumference, through the uttermost lands of men to the North. I see, as in a mirage, the thousand little native villages which gave substance to the journey. And I am filled with a great joy; we have met the great adventure which always awaits him who knows how to grasp it, and that adventure was made up of all our manifold experiences among the most remarkable people in the world!

Slowly we have worked our way forward by unbeaten tracks, and everywhere we have increased our knowledge.

How long have those sledge journeys been?—counting our road straight ahead together with the side excursions up inland and out over frozen seas, now hunting game,





DOGS WHICH MADE THE WHOLE JOURNEY FROM HUDSON BAY TO POINT HOPE, ALASKA

and now seeking out some isolated and remote people? Say, 20,000 miles; more or less,—nearly the circumference of the earth. Yet how little that matters, for it was not the distances that meant anything to us! One forgets to count miles after three and a half years of constant go, go, go,—and tries only to keep in mind the accumulating experiences.

In my joy in having been permitted to take this long sledge journey, my thoughts turn involuntarily to a contrasting enterprise ending also in Alaska, where last Spring, people were awaiting the visit of daring aviators from the other side of the globe. And from my heart I bless the fate that allowed me to be born at a time when Arctic exploration by dog sledge was not yet a thing of the past. In this sudden retrospect, kindled by the great backward view from East Cape, indeed, I bless the whole journey, forgetting hardship and chance misfortune by the way, in the exultation I feel in the successful conclusion of a high adventure!

A calmer and more deliberate mental review of that long journey brings almost as much regret as pleasure. For I find that to tell of my observations on the trip, in a book of proper length, compels me to omit more than I can include; and, often, things of great interest.

Particularly painful is it to leave out a statement of the accomplishments of my associates on the Expedition. At the beginning I was merely the leader of a whole group, which included some Danish scientists of note. During the first year, we worked together out of a base on the eastern coast of Canada, going out in small parties to various stations, and returning from time to time to collate our material. Our work had mainly to do with ethnography; my associates were concerned also with

archeology, geology, botany and cartography. They did notable work in mapping territory known before only in a vague way. We did much excavating in ruins of former Eskimo cultures. The work of my colleagues in this field, especially, contributed much to knowledge of the past. Full reports of their findings have been published in books, monographs, and papers under their own names before learned societies. This allusion here must stand as the chief acknowledgment, in the present book, of their work. They enter hereafter only in passing.

For, here, I am constrained by limitations of subject to confine myself to a portion of the material I gathered personally, both while I was with them, and later, when I set out on my visit alone to all the tribes of Arctic North America.

It was my privilege, as one born in Greenland, and speaking the Eskimo language as my native tongue, to know these people in an intimate way. My life's course led inevitably toward Arctic exploration, for my father, a missionary among the Eskimos, married one who was proud of some portion of Eskimo blood. From the very nature of things, I was endowed with attributes for Polar work which outlanders have to acquire through painful experience. My playmates were native Greenlanders; from the earliest boyhood I played and worked with the hunters, so that even the hardships of the most strenuous sledge-trips became pleasant routine for me.

I was eight years old when I drove my own team of dogs, and at ten I had a rifle of my own. No wonder, therefore, that the expeditions of later years were like happy continuations of the experiences of my childhood and youth.

Later, when I became aware of the interest which the culture and history of the Eskimo hold for science, I was able to spend eighteen years in Greenland again, laying

down the foundation, by the long study of one tribe, for a more comprehensive study of all the tribes.

In 1902, I began my active ethnographical and geographical work with the Eskimos, which has continued pretty steadily since. In 1910 I established, in collaboration with M. Ib Nyeboe, a station for trading and for study in North Greenland, and to it I gave the name of "Thule," because it was the most northerly post in the world,—literally, the Ultima Thule. This became the base of my subsequent expeditions, four major efforts in ten years, and all called "Thule Expeditions."

By 1920 I had completed my program of work in Greenland, and the time had come to attack the great primary problem of the origin of the Eskimo race. The latter enterprise took definite shape in the summer of 1921, in the organization of an expedition which went from Greenland all the way to the Pacific. At the beginning we worked from a headquarters on Danish Island, west of Baffinland, excavating among the ruins of a former Eskimo civilization, and studying the primitive inland Eskimo of what are known as the Barren Grounds.

Later, with two Eskimo companions, I travelled by dog sledge clear across the continent to the Bering Sea. I visited all the tribes on the way, living on the country, and sharing the life of the people. What I observed on that trip constitutes my story.

The Eskimo is the hero of this book. His history, his present culture, his daily hardships, and his spiritual life constitute the theme and the narrative. Only in form of telling, and as a means of binding together the various incidents is it even a record of my long trip by dog sledge. Whatever is merely personal in my adventures must be cut out, along with the record of the scientific achievements of my associates.

Even the Eskimo will suffer some omissions,—for it is obvious that only a portion of the story can be told, when the selection has to be made from thirty note-books, and 20,000 items of illustrative material.


Yet I think it due my companions, before so summarily disposing of them, to point out that the first year of joint effort with them helped greatly to shape my own work and to spur me to enthusiasm sufficient to carry over the long pull alone. In enumerating the rest of the party, I am in one sense naming co-authors.

With me, then, were Peter Freuchen, cartographer and naturalist; Therkel Mathiassen, archeologist and cartographer; Kaj Birket-Smith, ethnographer and geographer; Helge Bangsted, scientific assistant; Jacob Olsen, assistant and interpreter; and Peder Pedersen, Captain of the Expedition's motor schooner, Sea-King.

The official title of the Expedition was: "The Fifth Thule Expedition,—Danish Ethnographical Expedition to Arctic North America, 1921–24."

It was honored by the patronage of King Christian X. of Denmark, and advised by a committee consisting of M. Ib Nyeboe, chairman, and Chr. Erichssen, Col. J. P. Koch, Professors O. B. Boeggild, Ad Jensen, C. H. Ostenfeld, of Copenhagen University, and Th. Thomsen, Inspector of the National Museum at Copenhagen.

Hardly less important to the comfort and success of the Expedition than the work of these scientists was the contribution of our Eskimo assistants from Greenland, and those we added locally from time to time. We brought with us Iggianguaq and his wife, Anarulunguaq; Arqioq and his wife Anaranguaq; Nasaitordluarsuk, hereinafter known as "Bosun," together with his wife, Aqatsaq; and finally, a young man, known as Miteq,—a cousin of Anarulunguaq.



"THE SEA-KING" AT DANE ISLAND

In the foreground, preparations for our winter quarters.

Iggianguaq died of influenza after we were far from home, and his wife continued with me to the end of the long trip, along with Miteq. It was her duty, as that of the other women, to keep the fur clothing mended, to cook, and, on the journey, to help drive the dogs. The men drove, hunted food for men and dogs, and built snow huts wherever we set up new camps.

Anarulunguaq is the first Eskimo woman to travel widely, and along with Miteq, the only one to visit all the tribes of her kinsmen. She has received a medal from the King of Denmark for her fine work. After the first year, I struck out with one team of dogs and these two Eskimos for the trip across to Nome. Considering the rigors they endured, I don't know which is the more remarkable, that I came through the three and a half years with the same team of dogs, or with the same Eskimos. Surely, however, it is no mere sentimental gesture to point out that they had a bigger share in the outcome of the trip than I have space to show.

One omission likely to be welcomed, at least by the reader, is the almost total excision of theories about the origins of the Eskimos. This being one of the chief assignments of our research, I think it a mark of strict literary discipline to have succeeded in keeping it so nearly completely out of the story,—at least in the manner approved by scientists. As an outlet to suppressed dogmatizing, therefore, I am going to make a compact little statement, at this point, of some of our conclusions, and hereafter allow the facts to point to their own conclusions.

The Eskimos are widely scattered from Greenland to Siberia, along the Arctic Circle, about one-third of the way around the globe. They total in all no more than 33,000 souls, which represents, perhaps, the outside

number of persons who can gain their livelihood by hunting in a country so forbidding. They have a wide range in following the seasonal movement of game, but in so vast a territory the different tribes are scattered and isolated from each other. Good evidence leads us to believe that a period of at least 1500 years has elapsed since the various tribes broke off from one original stock.

In so prolonged a separation, it would be natural for the language and traditions of the various tribes to have lost all homogeneity. Yet the remarkable thing I found was that my Greenland dialect served to get me into complete understanding with all the tribes. Two great divisions appeared in the customs,—a land culture and a coastal culture. The most primitive Eskimos, a nomadic tribe who lived in the interior and hunted caribou, had almost no knowledge of the sea, and their customs and tabus were limited accordingly. Nothing in their traditions or implements indicated that they had ever been acquainted with marine pursuits. But the folklore of the sea-people, in addition to being unique in its references to ocean life, was in many other respects identical with that of the tribes that had never been down to sea. conclusion was inevitable that originally all the Eskimos were land hunters, and that a portion of them later turned to hunting sea-mammals. The latter people retained all their old vocabulary and myths, and added thereto a nomenclature and a folklore growing out of their experience on the water.

As for what happened before that, in the remote past, the theory I came to accept was that long, long ago, the Eskimos and the Indians were of common root. But different conditions developed different customs, to such a degree that now there seems to be no resemblance between the Indians and the Eskimos. But the like-

nesses are there, not obvious to the wayfarer, but sufficiently plain to the microscopic eye of the scientist.

The aboriginal Eskimos developed a special culture around the big rivers and lakes of the northernmost part of Canada. From here, they moved down to the coast, either because they were driven by hostile tribes or because they had to follow the caribou in their migrations. They developed the first phases of a coastal culture at the Arctic Coast of Canada, most probably between Coronation Gulf and the Magnetic North Pole.

From here they wandered over to Labrador, Baffinland, and Greenland, to the east, and westward, reached Alaska and the Bering Sea. Around the Bering, with its abundance of sea-animals, they had their Golden Age, as a coastal people.

From here a new migration took place, for what reason we cannot know, but this time from the West to the East, and here we find the explanation for all the ruins of permanent winter houses we discovered along the Arctic Coast between Greenland and Alaska. The present Eskimos do not construct such houses, which were built in rather recent times by people known as the Tunit. The Greenlanders, however, do, and they are undoubtedly the original Tunit.

During all these years of migration, some tribes kept to their old places in the interior, which explains why we were able to find aboriginal Eskimos in the Barren Grounds. These facts, together, explain why the spiritual culture exhibited a certain continuity between all the tribes.

The foregoing was the theory advanced by Prof. H. P. Steensby, of the University of Copenhagen, and all of our researches lent support to it.


There is another general theory with regard to the

Eskimos which has but slight relation to the question of American origins, for it goes back to much more ancient times,—not less than 25,000 years ago. This theory traces the Eskimo back to a time when our own ancestors of the Glacial Period lived under similar arctic conditions. and, presumably, resembled the Eskimo of today. All remains of the material culture of the Glacial, or Stone Age are exactly comparable with that of the Arctic dwellers, and the theory assumes that a similar spiritual resemblance can be inferred. This grows naturally out of the discovery that the Eskimos, intimately studied, are much more spiritual-minded, much more intelligent, much more likeable than the average man has been led to expect. They prove to be human beings just like ourselves,—so like, indeed, that we cannot avoid drawing them into the fold, and saying, "These people belong to our race!"

For they do, certainly, react to the suffering, the sacrifices, the hardships and the mysteries of evil which they face, much as we do. Their philosophy, even when untouched by any influences of civilization, has many curiously modern slants, including such ideas as auto-suggestion, spirit seances, and cataleptcy. Their poetry has many resemblances to ours, their religion and folklore often resemble, even in phrasing, as well as in content, our earlier religious literature.

Some archeologists have made bold to assert that the Eskimos are surviving remnants of the Stone Age we know, and are, therefore, our contemporary ancestors. We don't have to go so far to claim kinship with them, however, for we *recognize* them as brothers.

I believe that the following pages will bear out this statement. Even so, I do not dare to feel that the whole story of the Eskimo, or his whole appeal to our sympathies will be found here.



THE BLOW-HOLE"

Headquarters of the Expedition on Dane Island. As soon as the snow had formed in good firm drifts round the wooden house, we laid a covering of thick snow blocks over all. A whole system of snow huts was also built close by, to serve as sheds and store rooms.

I have not sounded all the depths. One can never finish exploring a people.

The Expedition started from Copenhagen on the 17th of June, 1921, and proceeded via Greenland, in order to pick up additional members of the party, and arctic equipment. The vessel employed was one built especially for the trip,—the schooner *Sea-King*, of something over 100 tons.

Since the scientific members of the Expedition would be so occupied with their tasks that they would hardly have time for hunting, and procuring food for the dogs, this important task was to be entrusted to the Greenlanders from Thule, who are at once skilful travellers and notable hunters.

After a favorable passage across the dreaded and ice-filled Melville Bay, we arrived at Thule on the 3rd of August, and engaged our native assistants. Leaving Greenland through Fox Channel in mid-September, forcing a passage through heavy ice around to the north of Southampton Island, we found a harbor on a little, unknown and uninhabited island. A whole month was spent in building a house for our winter quarters,—we called it the "Blow-hole," by reason of the prevalent winds—and in sledge trips in various directions with a view to ascertaining our position. Our observations gave this as 65° 54′ N, 85° 50′ W, but the old maps were so inadequate that we could not at first mark the locality on any existing chart.

The place was afterward called Danish Island. Here in a smiling valley opening seaward upon a shelving beach, and landward, sheltered by a great crescent of guardian hills, we erected what was to be our home for months to come.

Scarcely were we ashore when we found fresh bear tracks in the sand immediately below the location we had chosen for our home. On our first brief reconnaissance to the top of a neighboring hill, we encountered a hare so amazingly tame that we were tempted actually to essay his capture with our bare hands. Soon afterward we spied a lonely caribou who at once was all curiosity and came running toward us to investigate these strange visitors. The confidence of the game showed well enough how little disturbed the region had been. Never before had I encountered from animals such a friendly greeting.

From the top of the hills we had a fine view of a neighboring fjord, and out in the open water were seen glistening dark backs of walrus curving along the surface as they fed. Such was our first impression of this new country, truly a land hospitable in its promise of game.

By October, the ground was covered with snow, and a narrow channel behind the house frozen over. The first thing now was to get into touch with the nearest natives as soon as possible; but as the mouth of Gore Bay was open water we were unable to travel far, and by the end of October all we had found was a few old cairns and rough stone shelters built by the Eskimo of earlier days for the purpose of caribou hunting with bow and arrow. The first meeting with the Eskimos of the new world was yet before us.

#### CONTENTS

				PAGE
Introduction	•	•	. •	iii
CHAPTER				
I.—Old Friends in New Skins	•	•	•	3
II.—Takornaoq Entertains	GENT	LEME	N	
Friends	•	•	•	12
III.—A WIZARD AND HIS HOUSEHOL	.D	•	•	18
IV.—FINGER-TIPS OF CIVILIZATION	•	•	•	36
V.—A People Beyond the Touce	Ţ.	•		55
VI.—Nomad's Life in the Barren	Gro	UNDS	•	71
VII.—WITH NO EDITORS TO SPOIL		•		87
VIII.—BETWEEN TWO WINTERS.	•	•		102
IX.—FAITH OUT OF FEAR .	•	•	• '	118
X.—"I HAVE BEEN SO HAPPY!"	•	•		139
XI.—Separate Ways	•	•		154
XII.—Stepping Out	•		•	158
XIII.—Going Pretty Far With the	Spiri	TS .		176
XIV.—An Innocent People .	•	•		188
XV.—Truly Thankful	•	•	•	201
XVI.—From Starvation to Savager	Y	•	•	218

xvi COI	VTENTS
---------	--------

CHAPTER					PAGE
XVII.—BELATED HONORS .	•	•	•	.•	237
XVIII.—An Exuberant Folk	•.	•	•	•	243
XIX.—THE PLAY OF SPIRIT	•	•	•	•	255
XX.—THE BATTLE WITH EVIL	•	•	•	•	268
XXI.—Among the Blond Eski	MOS	•	•	•	281
XXII.—TRADE AND PROSPER	•	•	•		292
XXIII.—New Ways for the Ess	KIMO	•	•	• '	304
XXIV.—THE GIFT OF SONG AND	DANG	Œ	•		317
XXV.—Uncle Sam's Nephews	•	•	• '	•	328
XXVI.—CLIFF-DWELLERS OF THE	Arca	ric	•	•	340
XXVII.—THE BOLSHEVIK CONTRAS	ST	• ,	•	•	357
XXVIII.—Sila	_		_		<b>381</b>

#### *ILLUSTRATIONS*

				ING AGB
KNUD RASSMUSSEN	Fr	ontist	riece	
Dogs which Made the Whole Journe's son Bay to Point Hope, Alaska	Y FROM	ı Hui	D-	iv
"THE SEA KING" AT DANE ISLAND.	•	•	. ,	viii
"THE BLOW-HOLE"	•	•		xii
THE FIRST MAN TO GREET US IN THESE	New	Lani	os	4
Woman's Dress, Front View .	•	•	•	16
Aua's Encampment of Snow Huts	•		÷	22
YOUTH AND BEAUTY			•	38
CHESTERFIELD: THE WHITE MEN'S PLACE	E	•	•	50
Moving Day	•	•	•	54
PUKERDLUK, CHIEF OF THE PEOPLE OF T	тне Еі	DDIES	•	58
IGJUGARJUK, CHIEF OF THE WILLOW FOL	K AND	а No	o-	62
Simigaq and her Two Husbands, Nilak a	ND IN	DRAJU	K	66
Akjartoq, the Oldest Woman in the	Tribe			72
Tatilgaq, who Described the Native Hunting	Метн •	ods c	)F	, 76
A HUT OF ICE BLOCKS			•	82
Qingaruvdliaq, the Woman who Kni Men's Songs and Prompted Them Forgot the Words				92
V1711				

## xviii ILLUSTRATIONS

	AGE
Young Women	00
ICE ON THE LAKES	06
REMAINS OF ESKIMO DWELLINGS	[]2
MITEQ CUTTING UP A NEWLY CAPTURED SEAL . 1	20
Snow Huts	24
A Promising Young Hunter on the Lookout for	
<b>G</b>	130
TERTAQ, THE "AMULET BOY"	136
TYPICAL WOMEN OF THE TRIBE	[42
THE DANISH MEMBERS OF THE EXPEDITION	154
Anarulunguaq, the Young Eskimo Woman from	
_	58
A Family Party Setting Out for Repulse Bay . 1	60
NATIVE FROM PELLY BAY	64
Eskimo from the Magnetic Pole, Armed with Bow	
•	74
QUERTILIK, NALINGIAQ'S PRETTY DAUGHTER, WIFE OF	
THE CHIEF QAQORTINGNEQ	176
THE ARRIVAL	78
NIAQUNGUAQ, THE WIZARD	<b>186</b>
NULIALIK, THE MOST SKILFUL REINDEER HUNTER ON	
THE GREAT FISH RIVER	192
Two Little Girls from Lake Franklin	198
"TAILS UP!"	200
NETSILINGMIUT CATCHES FISH AT AMITSOQ, KING	
WILLIAM'S LAND	206

	IONS			X FAC
THE VICTIM			•	. 2
EQALUK AND HIS TWO WIVES, PAM	IOQ A	ND A	GSATO	G 2
Honor to the Dead	•		•	. 2
LEO HANSEN, THE FILM PHOTOGRAM	PHER			. 2
Arctic Cod	•	•		. 2
SETTING OUT IN SEARCH OF A NAT	ive V	ILLAG	E	. 2
THE RETURN OF THE SUN .	•	•	•	. 2
THE HUNTING CAMP NEAR BERNARD	HARB	OR	•	. 2
Our Host, Qanigag, a Typical "Blond" Eskimo of these Ri			OF TH	IE . 2
NEAR PIERCE POINT	•		•	. 2
THE SMOKING MOUNTAINS, NORTH O	F Hor	ton l	River	. 2
Anguisinaoq, My Story-teller fro	ом Ва	ILLIE	Islan	D 2
Young Woman and Child from H	Bailli	e Isl	AND	. 2
			<b>ሰ</b> ድ ፕሀ	
Inspector Wood of Herschel Isla Royal Canadian Mounted Pol- west Territory	•			
ROYAL CANADIAN MOUNTED POL	•			<b>I-</b>
ROYAL CANADIAN MOUNTED POLYWEST TERRITORY	ICE IN	тне •	Norti •	· 3
ROYAL CANADIAN MOUNTED POLICE WEST TERRITORY	ICE IN	тне •	Norti •	· 3
ROYAL CANADIAN MOUNTED POLY WEST TERRITORY  WOMAN FROM POINT BARROW .  POINT BARROW, THE MOST NORTH	ICE IN	тне •	Norti •	· 3 · 3
ROYAL CANADIAN MOUNTED POLY WEST TERRITORY  WOMAN FROM POINT BARROW  POINT BARROW, THE MOST NORTH IN AMERICA	ice in . ierly .	тне •	Norti •	· 3 · 3
ROYAL CANADIAN MOUNTED POLY WEST TERRITORY  WOMAN FROM POINT BARROW .  POINT BARROW, THE MOST NORTH IN AMERICA  THE NALUKATAQ	ice in . ierly	THE  SETT  .	Norti •	· 3 · 3 · 3 · 3
ROYAL CANADIAN MOUNTED POLE WEST TERRITORY  WOMAN FROM POINT BARROW .  POINT BARROW, THE MOST NORTH IN AMERICA  THE NALUKATAQ  SAGPLUAQ, FROM COLVILLE RIVER	ice in . ierly	THE  SETT	Norti •	· 3 · 3 · 3 · 3

### ILLUSTRATIONS

XX

	FACING
	PAGE
NASUK, FROM KOTZEBUE SOUND	336
VIEW OF THE BEACH AT NOORVIK	338
King Island, a Small Island in the Bering Straits	344
In Bering Straits	352
DANCING AT THE NATIVE FESTIVALS IN ALASKA .	356
EAST CAPE, SIBERIA, THE WESTERN BOUNDARY OF	
Eskimo Occupation	360
REPRESENTATIVE OF THE RUSSIAN SOVIET FROM EMMA-	
TOWN	364
THE "TEDDY BEAR"	378
B.C.A.D.C.	
MAPS	
MAP: REGION NORTH OF HUDSON BAY. SHOWING	
HEADQUARTERS AT DANISH ISLAND	10
MAP: BAFFIN ISLAND TO MACKENZIE BAY	224
MAP: MACKENZIE BAY TO EAST CAPE	310
Routes of the Fifth Thule Expedition, 1921-24	382

# ACROSS ARCTIC AMERICA