ESTATES LAND ACT COMMITTEE

LANDHOLDERS' STATEMENTS

PART III



CONTENTS

			PAGE
1	Memorandum by	Zamindar of Sillathur ••	1
2	1)	Proprietor of Avanam	1
3	13	Froprietor of Manakkal village	2
4		Zamindar of Periyakulam, Salem district	3
5		Proprietor of Karaikottai, etc	4
6	3)	Mittadar of Rayakot, etc	5
7	93	Pleader, East Main Street, Tanjore	6
8	93	Mittadar of Bynapally	9
9		Mittadar of Selur	10
10	99	Zamindar of Kannankurichi, etc	11
11	,,	Zamindar of Kattuputhur	12
12	77	Zamindar of Udaiyarpalayam	14
13	23	Zamindar of Palayavanam	29
14	33	Mittadar of Khambainallur	32
15	"	Poligar of Samathur and Kottampatti	35
16	2)	Zamindar of Salem	38
17	9)	Zamindar of Kadavur	40
18	"	Poligar of Uttukuli	48
19	••	Zamindar of Sevvalpatti	5 6
20		Mittadar of Perakuruchi	63
21	,,	Zamindar of Kallakottai	63
22	**	Poligar of Myandi	67
23	**	Zamindar of Perayur	69
24	,,	Zamindar of Devakottai	76
25	**	Mittadar of Elayirampannai	82
26	3)	the Agent of Arikalvadi Mitta	83
27	**	Zamindar of Vettavalam	85
28	3)	Proprietor of Konurnadu	98
29	,,	Zamindar of Pillur	99
30	**	Zamindar of Sandaiyur	100
31	**	Zemin Manager, Ammayanayakkanur	102
32	**	Dewan of Bodinayakkanur	105
33	>>	Proprietor of Chatrapatti	112
34 35	13	Diwan of Ettiyapuram	113
36	33		127
37	**	Mittadar of Wollands	129
38	>)	Mittadar of Malleswarapuram	129
39	33	Mittadan of Voinaway bule m (Mitta)	131
40	21	Large Candomonombone Frank Lat	140
41	**	Zamindan of Singanana	144
42	**	Zomindonini of Empellone and house	149
43	**	Zamindan of Circuit	151
44	>>	Tombo Jones CSE 3 Tours	154 168
45	**	D' of S'	173
46)) 	Mittadan of Thimmalaimalahan and La Je	187
47	. "	Zamindon of Tath: Incombany	189
48	31	Zamindar of Idajyakottaj	192
40	31	Zamindar of Cantus	194

CONTENTS

		•	PAGE
50	Memorandum by	Zamindar of Kannivedi	236
51	**	Zamindar of Manjanayakanpatti	246
52	**	Executive Officer, Madura	248
53	,,	Zamindar of Ayakudi	254
54	,,	Zamindar of Attangarai	263
55	. ,,	Zamindar of Sembarambakkam	268
56	,	Zamindar of Kovilampundi · · · · · · · · · · · · · · · · · · ·	269
57	. 11	Seithur Zamin	273
58	**	Zamindar of Kakalur	283
59	Letter from Egab	oga-Mirasidar, Nerumbur	283
60	Memorandum by	Zamindar of Yelumalai	286
61	,,	Uthumalai Estate	289
62	. **	Zamindar of Palavaraikadu	307
63	"	Muttadar of Mahendramangalam	311
64	33 ·	Zamindar of Elimbedu	312
65	**	Zamindar of Chinna Vepambattu	318
66	.,,	Zamindar of Natham	320
67	* 27	Singampatti Zamin	321
68	. 27	Arni Jaghir	326
69	* >>	Pappanad Estate	337
70	. 19	Kadambur Estate	339
71	٠,,,	Ramnad Estate	344
72	. 33	Marungapuri Estate	361
73	,,	Bagalur Estate	368
74	٠,,,	Peraiyur Zamin	372
7 5	***	Zamindar of Turaiyur	374

FORT ST. GEORGE, 8th December 1937.

Ďear Sir,

The Parliamentary Committee elected by the Madras Legislature to enquire into the conditions, prevailing in zamindari and proprietary areas, after having called for memoranda from the interested parties and the public, began its deliberations on the 6th December 1937. During the course of its deliberations, the Committee has found that information on the following points is required for its consideration of the various problems raised in the memoranda received by it:—

- (1) The rates of rent prevailing in villages in the estates with particular reference to crops grown and the quality of the soil and facilities for irrigation. In cases where rent is paid in kind, the share of the produce to which the zamindars or proprietors are entitled and how the share is computed; the date since which the existing rates of rent have been in force and their prior history.
 - (2) Any customary levies or cesses collected by the zamindars or proprietors.
- (3) The number of tanks and other water-sources in the estates and their condition, the amount spent by the zamindars or proprietors on the maintenance of such sources; the extent of tank-beds which have been assigned for cultivation.
 - (4) The extent of waste land that has been assigned for cultivation since 1908.
- (5) The accounts which are kept for revenue administration and the system of accounting.
 - (6) The total demand and collection from each yillage in the estates.
- (7) Whether and if so how many of the pattadars sublet their patta lands and the rate or amount the pattadars realize by such sub-letting.
- (8) The prevailing rates of rent in Mokhasas, Inams, Agraharams or Shrotriyams within the estates.
- (9) The nature of the forest, the extent of the reserved and unreserved area and the rate of forest fees which are in force.
- (10) The extent of "Private land"; whether it is old or of a recent origin and if so the nature of the acquisition.
- (11) Whether survey has been done in the estates and if survey was made, whether it is a private or a Government survey.

The Committee, therefore, desires you to give a concise statement on the above points in so far as your estate is concerned and make it available for the Committee, before the 7th January 1938 on which date the Committee will begin to take oral evidence at particular centres in this Presidency.

You are also requested to send to the Committee authentic copies of the sanads and other historical documents in your possession showing the origin of the estate, your title and enjoyment thereof.

As the points raised are of great importance, I trust you will pay urgent and careful attention to the matter.

Yours faithfully,

T. VISWANATHAM, Secretary.

ESTATES LAND ACT COMMITTEE

LANDHOLDERS' STATEMENTS—PART III

Memorandum by Zamindar of Sillathur, Pattukottal taluk, Tanjore district, dated 8th January 1938.

1. There is no cropwar rent fixed. Different rates of rent are payable for wet and dry lands. Separate rent is payable in respect of trees in some cases, not all. The tenure of the zamin is amani, specifically declared by the Civil Courts. Rent is payable in kind one-third of the produce for the dry lands and half for the wet lands. But, for the convenience of the landholder and his ryots, rent is being collected in cash at different rates for different villages. It ranges from Rs. 3 per acre to Rs. 7 per acre for dry lands according to the quality of the soil and the nature of the crop that is raised. In cases of wet the rate ranges from Rs. 5 per acre to Rs. 12 per acre according to the soil. These rates have been in vogue for at least 20 years.

2. Except road-cess, education-cess and kaval fees; nothing else is collected.

3,

Name	of the	village			Tanks.	Condition.	Cost of repairs,	Tank bed let for cultivation.
Sillathur Vattam	• •	• •	••	••	4	Satisfactory,	2 per cent of the income.	Nil.
Vengarai Vattam			• •		5	Do.	Do.	Do,
Puvalur Vattam Periyalur Vattam	••	• •	••	••	3 3	Do. Do.	Do. Do.	Do. Do.

- 4. The ryots have been allowed to cultivate the waste lands as much as possible. The extent is not easily ascertainable.
- 5. Accounts.—Daybooks, Ledgers, Register of holdings, Revenue Accounts Nos. 10 and 14 and printed counterfoil receipts for collections.
 - 6. Total demand for fasli 1345:—

					Sillathur.	Vengarai.	Puvalur.	Por $iyalur$,		
					BS, A. P.	BS. A. P.	RS. A. P.	RS, A, P.		
Damand Collection			••	• •	4,706 9 7 2.046 7 11	7,278 7 0	4,821 4 10	6,627 6 9		
COHECTOR	• •	• •	• •	• •	2,046 7 11	6,778 7 11	4,643 9 11	5,570 11 7		

N.B.—75 per cent the total demand may be collected in cases of each rent while the whole can be collected in cases of rent in kind.

- 7. No cases of sub-letting of patta land in my zamin.
- 8. There is only one shrotriyam iruvaram village for which rent is payable in kind. For other inam villages, jodi alone is being collected.
- 9. No reserved forest, what is called forest in this zamin is uncultivable land overgrown with rambles. No forest fees.

					AUS.
10. The total area of the zamin	• •	 • •	• •		10,713 30
The extent of private land	• •	 • •		• •	1,700.00

No new acquisition of private lands.

11. The zamin villages have all been surveyed at the cost of Government and the Regular Record of Rights Register is being maintained.

I would very much like that my agent Mr. S. Raghavendra Rao, B.A., who has enough experience may be examined as witness by the Committee.

S. Rm. Ar. Rm. Ramanathan Chettiyar, Zamindar.

Memorandum by M.R.Ry. S. M. Sheik Meera Sevai Rowther, Proprietor of Avanam, Peravurni, P.O., Tanjore district, dated 5th January 1938.

1. In Avanam, there are both dry and wet lands. For the latter there are two irrigation tanks. For the wet lands under their ayacut the landholder is entitled to 5½ marakals out of a kalam (= 12 marakals) of gross yield (i.e.), out of every 12 marakals of gross yield 2 marakals are taken by the ryot for coolie, ½ marakal is taken by the landholder for "kulavettu" and the balance is divided into two halves are for the landholder and one for the ryot. For dry lands the landholder is entitled to ½ of

the gross produce. Rent is payable in kind. These rates are in force from time immemorial and they have also been recognized by decrees of courts confirmed by the High Court in S.A. Nos. 1188 to 1200 of 1921. The share of the crop due to the landholder is computed by actual harvest and division or by appraisement of the standing crops. In Perianayagipuram a shrotriem village, I am a co-sharer with others and for wet lands \(\frac{1}{2}\) varam is collected and \(\frac{1}{3}\) for dry lands. In some cases Rs. 6 per acre for wet lands and Rs. 4-8-0 per acre for dry lands are being collected as rent under term lease with ryots. Separate tree tax is collected for village common trees.

- 2. Only road-cess and education-cess are collected in accordance with law. Kaval fees are payable by the ryot at the rate of 6 pies per mah for wet and 3 pies per mah for dry.
- 3. There are two tanks in Avanam. They are maintained well at the common expense of both the landholder and ryot by the landholder collecting \(\frac{1}{2} \) marakal for every kalam of gross yield of wet lands and utilizing it for repairs. The collection is called "kulavettu" and it is a contribution by both since it is deducted from the gross yield before division of the produce. No portion of the tank-bed has been assigned for cultivation.
- 4. No waste land has been assigned for cultivation since 1908. About 50 acres of dry lands are lying waste and are in the possession of the proprietors.
- 5. The Revenue Department are maintaining cultivation accounts for collection of Cauvey-Mettur Project water-cess. The proprietors are maintaining register of holdings, appraisement accounts, harvest and division accounts and collection accounts.
- 6. The total demand for the village cannot be stated as rent is payable in kind and varies with the nature, value and yield of the crop. A majority of the ryots have sometimes past joined together and resolved not to pay any rent to the landholder and we have to sue for arrears of rent. A very few of the ryots pay whatever they like or choose. Even they do not pay all their landholders.
 - 7. No cases of sub-letting of ryoti land by pattadars.
 - 8. There are no inam within Avanam zamın.
- 9. There is a forest, not reserved under the Act, but solely belonging to and in the possession of the landholders and used by them for hunting and shooting as also for timber, fuel, etc. The extent of the forest will be about 100 acres. No fees are charged. But leaves for green manure are used for home farm lands and sold also.
- 10. About 40 acres for the whole village are private lands. About 20 acres are old private lands and the rest acquired by purchase for cash of kudikkani right by the landholder. All pannai lands are under the direct cultivation of the proprietors.
 - 11. The village has been surveyed at the cost of Government.
- 12. The village was purchased in court auction by our ancestors long ago and we are not in possession of the sannad. A copy is available with the Collector of Tanjore. The village was part of Palayavanam zamin formerly and there will be a common sannad and muchalikka.

S. M. SHEIR MEERA LEVAL ROWTHER.

Memoranda by Messrs. (1) S. M. Sultan Mohideen, (2) S. V. Syed Khader, (3) Syed Batcha Rowther and (4) Khader Meera Rowther, Proprietors of Avanam zamin, dated 6th January 1938.

[Same as above.]

Memorandum by M.R.Ry. V. R. Rajagopalachariyar Avargal, B.A., B.L., proprietor, Manakkal village, Ariyalur, dated Tanjore, the 6th January 1938

1. In my village the rent varies according to the nature of the crop raised on the land and the nature of the soil, viz., black soil or sandy soil.

Dry land—Dry crop.—For 1 kani or 1.33 acres, the rate varies from Rs. 2-0-3 to Rs. 4-13-0 according to the nature of the soil.

Garden crop.—The rate varies from Rs. 4-0-9 to Rs. 5-6-8 per kani (1.33 acres). Wet land.—The rate varies from Rs. 3-0-6 to Rs. 9-9-2 per kani, according to the nature of the crop raised, viz., dry crops, garden crops or paddy.

For certain dry lands the rate is low ranging from Re. 0-8-0 to Rs. 2-12-0 per kani based upon contract between the original zamindar and the tenants, which is fixed for all time to come.

These rates are the customary rates prevailing in the village, according to which the actual amount of rent is calculated every year, based on the nature of the crop raised on the particular soil. These rates seem to be very fair and equitable, as they are based

upon the nature of the crops raised and the nature of the soil. There has not been any complaint about the rates in my village, since I purchased it 11 years ago. Nor has there been any complaint, to my knowledge, about these rates in the adjoining villages of the Ariyalur zamindary, Trichinopoly district. These rates seem to have been fixed long ago when the price of paddy and other foodstuffs was very low, even compared with the present low level, and hence they do not call for any change.

My village is purely a dry village mostly rainfed, except for about 15 acres which are irrigated by two ponds and which alone are called nanja lands. There is no other source of irrigation in my village.

- 2. There is no customary levy collected by the proprietor in my village, except half the amount of the local-cess levied by the Government from the proprietor.
- 3. Except the two small tanks (ponds) mentioned above, there are no irrigation sources in my village. These two ponds are in a fairly good condition. No tank-bed lands have been assigned for cultivation in my village.
- 4. Except small bits of poramboke lands here and there adjoining patta lands, no substantial poramboke lands have been assigned for cultivation since I purchased the village in 1926.
- 5. The accounts kept in the village for purposes of revenue administration are the usual ones, kept in the ryotwari villages, viz., the A & B registers, adangal, chitta, cultivation account and harvest account.
 - 6. The total average demand in my village is about Rs. 1,700 per year.
- 7. Most of the tenants in my village cultivate the lands themselves except about 25 of them (out of a total of about 300 pattadars) who alone sublet them.
 - 8. There are no shrotriyam or inam lands in my village.
 - 9. There is no forest in my village.
- 10. Except the poramboke lands which are owned by the proprietor there are no Private lands in my village.
 - 11. My village has not been surveyed.

I am not in possession of any sannad or any other historical documents showing the origin of my estate. I have with me only the sale deed under which I purchased the village in 1926.

V. R. RAJAGOPALACHARIAR.

Memorandum by M.R.Ry. PS. AK. AR. Arunachalam Chettiar, Zamindar of Periyakulam, Salem district, dated 6th January 1938.

- 1. For dry lands the assessment varies from Re. 0-10-0 to Re. 1-4-6 per acre and for paimash garden lands from Rs. 5-4-0 to Rs. 5-12-0 and for wet lands from Rs. 6-4-0 to Rs. 10 according to the different tarams. The above rates are ancient and do not appear to have been altered within living memory.
 - 2 Nil.
- 3. There are two tanks of which water from one irrigates the wet lands in this estate. There are three (3) ponds or kuttais and three (3) anicuts over jungle streams. All the sources are in good condition. The periodical repairs to irrigation sources cost the zamindar on an average Rs. 200 per annum. Only 0.6 acre of the tank-bed has been assigned in the tank irrigating wet lands and 3.39 acres of another tank irrigating lands in another village has been assigned. The ryots have unauthorizedly encroached upon portions of tank-beds.
 - 4. Acres 5.55.
- 5. The system of accounts maintained in this estate is exactly as in ryotwari villages except the village accounts Nos. 4, 5, 7, 8, 16, 17 and 19 are not maintained. The village accounts do not contain expenses incurred for the estate and they find a place only in personal accounts.
- 6. The total beriz demand is Rs. 4,440-14-7 and the amount collected is Rs. 4,410-12-8. The figures do not include cesses.
- 7. There are 368 pattadars in all. About 255 pattadars cultivate their lands in person or through hired labour.

Ninety-four pattadars have sub-let their holdings on varam tenure and they get half share of the produce and contribute an equal share of expenses.

Nineteen pattadars lease out annually. According to the prevailing rates an acre of wet land will fetch annually as lease 2 to $2\frac{1}{2}$ pothis of grain valued from Rs. 35 to Rs. 45; an acre of garden land fetches annually Rs. 20 to Rs. 30; an acre of dry land fetches Rs. 10 to Rs. 20 per annum.

- 8. Nil.
- 9. Nil.
- 10. Nil.
- 11. The village has been surveyed by the Government Survey Party.

I have not got in my possession any sannad or original grant as I am only a recent purchaser. I trust the information given above will be found useful for your investigation.

Memorandum by M.R.Ry. VE. RM. N. R. Somasundaram Chettiyar Avargal, Proprietor of Karaikottai, Omakkanvayal etc., Arantangi taluk. dated 5th January 1938.

- I have been enjoying Karaikottai, Kamberkovil and Omakkanvayal villages purchasing the same from the Official Assignee on 9th January 1933. Isthimrar sannad to the above villages has already been given to the Zamindar of Singavanam, by the Collector of Tanjore. I shall produce public copy of the same at the time of the hearing in Trichinopoly centre.
- 1. It has been the practice in the villages in this estate, to take half waram in nanja produce and one-third waram in punja produce for the proprietor. It is learnt from the pattadars and the old servants of estates, that this had been the practice during the time of the proprietor in title before me and the Zamindars of Singavanam.
- 2. Half the cesses are collected from the ryots, in proportion to the holdings possessed by them with occupancy rights for the amount of road-cess and educational-cess, paid by the proprietor to the Government.
- 3. There are two big tanks (eri) and 38 small tanks, in addition to the 2 endals and 4 tanks in tank-beds in Karaikottai village. Thus, the village of Karaikottai owns 4 eris and 42 tanks.

There are 4 tanks and 1 eri in Kamberkovil village.

There are one eri and one tank in Omakkanvayal village.

There are three channels, viz., Vellathoo vathalai, Vellaikottai vathalai and Amara vathi vathalai for Karaikottai eri. There are two channels to Kamberkovil eri, viz., one from Narasingacauvery and another from Koombalam Vellathumangalam, etc., villages. Water will flow in these channels only during rainy seasons. The channel coming from Vellar is under repairs.

The proprietor is spending about Rs. 1,000 annually for the repairs of these tanks, etc., and also spends in addition for the calingula repairs in the discharge of water and for special repairs when breaches occur.

- 4. No land has been assigned for cultivation since 1908 from waste lands.
- 5. The accounts kept for Revenue administration are:-
 - (a) Accounts showing the lands in the holding of pattadars with names of lands, the extent, and description as nanja or punja;
 - (b) cultivation accounts with reference to the crops raised;
 - (c) accounts appraising the crops (pulli accounts);
 - (d) obbady accounts kept at the time of harvest; and
 - (e) jamabandi goshpara, etc.
- 6. Details of average demand or income of the villages in the estate for each fasli :-
 - (a) Karaikottai village about 2,500 kalams.
 - (b) Kamberkovil village about 300 kalams.
 - (c) Omakkanvayal village about 200 kalams.

Regarding collections; the ryots in general do not pay properly the cesses and the warams in kind due to the proprietors. This is the main reason, for the decrease in the usual annual income of the zamindar or the proprietor. This way of behaviour on the part of the ryots causes the proprietor to go to summary or civil courts for collection at enormous expenses in filing suits for recovery of arrears of rents. Even after the decree, the ryots do not pay the decree amounts. Again the proprietor, has to execute the decrees with additional expenses. In the majority of cases, the execution proceedings prove futile and infructuous. The above facts will be made plain and true by a reference to the suits filed and execution proceedings taken in summary and civil courts. The above acts of the ryots' population in general causes much worry and loss both to the ryots and the proprietors.

7. In Kamberkovil village, the lands are both warams lands of the proprietor. The lands are let for cultivation to ryots on muchalickas executed by the ryots. The proprietor gets half-waram and swamibogam in kind from the cultivating ryots. No pattadars sublet their lands. There are both waram nanja and punja lands in other villages also. Waram and swamibogam are taken for the proprietor in the same way as above.

- 8. There are no mukhasa, inams, agraharams, or shrotriams in the estate under the proprietor.
- 9. The forest to the extent of 150 acres is under the supervision of the proprietor. There are palai, usilai, kurunthoo, naval, vela, kanjirankasa, etc., trees. No forest fees are levied. The forest is not reserved.
 - 10. There are no private lands in the estate under the proprietor.
 - 11. Survey has not been made in the estates.

Rayakot, Ets.

Mitta]

(Signed in Tamil as VE. RM. N. R. Somasundaram Chettiar, in Tamil statement submitted herewith.)

Memorandum by M.R.Ry. T. D. Thiruvengada Mudaliyar Avargal, Mittadar of Rayakot and Nammiandahalli, Salem, dated 2nd January 1938.

- 1. The rates of rent fixed at the paimash time with reference to soil, irrigation sources, etc., are in force since then. There are no cases in my estate where rent is fixed in kind.
 - 2. Pasturage fees, Land and Education cesses are in force.
- 3. There are five small tanks and two streamlets which are maintained with minor help of tenants. Zamindar undertakes repairs, etc., whenever necessary. No tank beds have been assigned for cultivation.
- ACS. 2.011.85 4. Fasli 1346 ,, 1318 1,627.25 354.60 acres have been assigned for cultivation out of waste land in Nammandahalli Mitta since 1908. Fasli 1346 2.341.13 ,, 13:8 1,788-26 552.87 acres have been assigned for cultivation out of waste land in Royakota Mitta since 1908.
- 5. No. 3 account—This Register shows increase and decrease (Jasthi and Kammi) in cultivation and Pathavi and relinquishment.
 - No. 10.—Jamabandy Chitta—Copy of this is being sent to Taluk office yearly.
 - No. 13—Rent recovery or Collection Register.

No. 14.—Averja or I	emano	d Collec	ction a	id B a la	nce a	ccour	ıt.		
6.—	7	Vamma	ndahal	li Mitta	3 .				
						RS.	A.	P.	
Nommandchall: .		• •	• •	• •		700	9	7	<u> </u>
Gummanur .			• •	• •	٠.	658	5	7	Under-tenure
Chennamanahalli .		• •		• •	٠.	127	10	11	villages.
Beraimahalli .		• •	• •			92	0	9	,
Bodevahalli .	•	• •				207	9	1	•
Neclanchinahalli .	•			• •	• •	112	13	2	
Pasigam .			• •		• •	252	8	11	
Ekkandahalli .		• •		• •		337	5	1	
,	•	• •		• •	٠.	267	5	1	
Koothandahalli .	•		• •			354	2	6	
Sathanahalli .					٠.	59	6	5	
Karthamaranahalli		• •		• •	٠.	94	10	11	
Thandekuppam .	•	• •		• •				1	
Avengoundanahalli		• •		• •			. 4.	}	Un-inhabited
Chenroyadurgam		• •	• •		• •		٠.	j	villages.
						3,264	8	Ö	
		Roya	kota M	itta.	•				
Royakota	•	• •	• •	• •		474	8	0	
Pikkilipalampatti .	•	• •	• •	• •	• •	52	3	0	
Gunthahalli .	•	• •	• •	• •		312	5	4	
Bodinayakampatti		• •	• •	• •		543	11	4	
271h					• •	268	2	9	
Kalapanaikampatti		• •		• •	• •	196	2	8	
Yechanahalli		• •		• •		135	3	0	
Kurubarahalli .	•	• •	• •	• •	• •	118	1	5	
Morasthimmanahall	j ,	•••	• •	• •	• •	40	1	3	
Odayandahal i .		• •	••		• •	231	0	5	

Royakota Mitta-cont.

					RS.	A.	r.
Collahalli	 				65	12	1
Ethirkotai	 			• •	36	0	4
Sathegoundanaha	 	• •			246	7	2
Chimpanahalli	 		• •		70	6	11
V					2,786	10	5
Kadusauthiram	 		• •	••	207	8	7
Choodanur	 	• •	• •		367	7	11
Gooliganur	 		• •	• •	268	11	6
Naganur	 	• •			66	3	7
Chettipatti	 		• •		92	9	в
•			Total		3,789	3	6
					•		

- 7. There may be about 20 pattadars who sublet their patta lands and realize one fourth the produce and half the assessment.
 - 8. The paimash rate of rent in inam villages-

						RS.	A.	P.	
Palopanahalli	•••	 •••	•••	•••	•••	0	_	_	
Chinnegoundanahalli		 	•••	•••	•••	1	1	5	

- 9. No forest area is reserved. The extent is 2,670 acres 38 cents in Nammandahalli and 2,085 acres 58 cents in Royakota mitta. Pasturage fee of four annas per head of cattle and plough-rate of one rupee per pattadar per year.
 - 10. There are about 40 acres of lands.
 - 11. No survey was done.

The old sannads and records relating to the history of my estate are not readily available. My ancestors and myself have been enjoying them for about 130 years.

T. D. THIRUVENGADA MUDALIYAR.

Memorandum by Mr. T. S. Sarangapani Ayyangar, B.A., B.L., Pleader, East Main Street, Tanjore.

Under instructions from my client, Rao Bahadur Maharaj Sethuramji Saheb Puar of Dhar, proprietor of Wallajanagaram, Venkataramanapuram, Allinagaram and Mangalam in Trichinopoly district, South India, I am furnishing the available information, called for by you in your C.L. No. 74/37-G, dated 8th December 1937:—

Schedule I.—Contains the information regarding the villages of Allinagaram and Mangalam.

Schedule II.—Contains the information regarding Wallajanagaram.

Schedule III.—Contains the information regarding Venkatramanapuram.

Exact information regarding the total demand for the several faslis are contained in the rental statements submitted each year to the Tahsildar concerned. It is submitted that those statements may be sent for for further particulars.

Regarding actual collection, the villages have been leased out for the past nine faslis and the information is not available.

In addition to the information contained in the schedules no other cesses and levies are collected.

The proprietor has no information if pattadars have sublet their patta lands and, if so, at what rate.

No tanks are maintained by the proprietor.

There are not much of forests in the villages and no forest fees are levied.

Private land also is limited to a small extent. Some being of very old origin and some being those taken in auction and which are from time to time so taken and let into possession of tenants after granting them patta.

No survey had done in the estates.

Regarding sanads to show the origin of title, the proprietor has title to the properties under the decree in O.S. No. 36 of 1895, Sub-Court, Tanjore, as would appear from the registers maintained by the District Collector, Trichinopoly. The lands originally belonged to Raja Sakaram Saheb and the present proprietor is the legatee under his registered will. The said right has been affirmed and confirmed in the decree in O.S. No. 36 of 1895 on the file of the Sub-Court at Tanjore.

T. S. SARANGAPANY.

SomeDule II. வாலாஜாநகரம் கிராமத்தில் காணி 1-க்கு ஏற்படும் பயிர்வாரி தீர்கவை ரேட்டு விபரம். ÷ அர்க அர்க் தீர்

தே தேசாட்ட்ம் பி. படி. தெல். ஐ	இ புஞ்சை பி. படி கரு. முனகா, நக்கை பி. படி கம்பு கவு. படி ஐ நெல்.	் ந் நி நி நி	இ ந்தத்தை பி. படி, வரகு, சோள்மி, த் க. படி மேபு, புக்கை பி. படி ந் மண்ஸ் முள்கா க். படி. கடு. முன்கா.	জি প্ৰজ্ঞে ক. uap কলি. আগতে, কটাধ্ জি ক. uap কলেটাধ্য কটাধ্য জি ক. uap কলেটাধ্য	் நஞ்சை பி. படி கொள்ளு, க். படி ஆ விறகு, புஞ்சை க். படி மண் ர் முள்கா.	் பி. படி கரு. கொள்ளு, பி. படி நட்கனல் வாகு, சோளம், கே. படி நட்கரு. வா. க. படி மணன் நட்கரு.	் நஞ்சை க. படி சொன்ஞ.	இ புஞ்சை க. படி. கரும்பு, கொள்ளூ ட் பி. படி மணல் கொள்ளூ, க. படி ந் மணல் வாகு, சோனம்.	டு ச் புஞ்சு கே. படி மணல் கொள்ளு. ந	Φ σπ.
9 9 2	7 3 6	6 5 6	5 6 6	4 13. 0	4 0 9	3 9 9	3 0 6	2 11 3	2 0 3	மிளகாய், நெல், வெங்காயம், புகையிலே, ஒரே தீர்வை. கம்பு, ராதி, கடலே ஒரே தீர்வை. வரகு, சோளம், என்ன ஒரே தீர்வை.

எந்தப் பமிர் சாகுபடி ஆளுலும் நிலேயாக காணி 1-க்கு விதிக்கப்படும் கவுல் ரேட்டு.

இடி.		தரம்.		தீர்வை.	क्रिक	தாட	ò.	தீர்வை.	
श्यम् श्यम् श्यम् श्यम् ह्यम्	••	ख्य ख्य ख्य ख्य ख्य ख्य		65.44.60 U 5 0 0 4 0 9 4 12 0 4 9 6 4 0 0 3 8 0 3 0 0 2 12 0	eyd eyd eyd eyd eyd eyd eyd egd	& (G) at 1	••	##	(1) பிரிக்கப்பட்டிருக்கிறது. (2) சாசுவதம் பயிரின் பேரில் மாறுமே தனிர விஜே மாறுதலால் நீர்வை மாறுது. வெகு நீண்ட காலமாக ஜபீன் ஏற்பட்ட மூதல் இந்த ரேட்டு இருந்து வருகிறது. (3) ரூபாய்க்கு ரோட் செஸ் 10½ பைசா வீதம் குடிகளிடம் வசூல் ஆகிறதே தவிர வேறு கட்டள் செஸ் இடையாது. (4) கிட்டா 1, அடங்கல் 2, ஜாஸ் டூ கம்பி 3, பட்டா போஸ்து 4, ஒத்தையேடு 5. (5) இணும், மான்யும் வுக்கர் 6 செண்டு 14-க்கு நீர்வை ரூ. 13—15—0. (6) காடு கிடையாது; (7) சுவான்தார் பட்டா காணி 1—14—0-க்கு ரூ. 7—4—3. (8) சர்வே ஆகவில்2லே.
egné egné egné egné egné	•••	Ord Ord Ord Ord	••	2 4 0 2 0 0 1 0 0 0 14 0 0 8 0	ख्यू ख्यू ख्यू ख्यू	छाप छाप छाप छाप	••	1 0 0	ஸ்தல மான்யம்— மான்யம் வகையாரு— குடித்தன் ணிர் குளம்

65 15 6

11 12 0

3 8 0

2 0 0 1 0 0

0 14 0 0 8 0

							Sc	HEDULE	ı I.						
				ெ ரப்பலூ ர்	் <i>தூலூ</i> கம்	(அல்லி ந± மங்காலஇ்	வ் வ ாரை வ்வர வ்வா	} ^{இராம்,}	த் தி ல் தீர்வை க	சட்டம் வி	பரம்.				
क ए करते.	நஞ்சை, தோட்டம், உள்குடி, புகை மிஃ, நெல்லு.	தோட்ம், உள்குடி, கம்பு, யிகுமுடி நெல்லு, உள்குடி கருமுள்கா.	புஞ்சை, உன்குடி, கிருப்பு கம்பு, மாதி.	புஞ்சை யிசிடி, கரு. முள்கா, உள் மண் முன்கா, நஞ்சை, பி. படி கம்பு, க. படி நெல், உள்குடி வாகு.	புஞ்சை, உன் மணல், கம்பு, பி. இடி கரும்பு, ராசி, உன் கரு. வரகு.	நஞ்கை, உள் கொள்ளு, பி. படி வாகு, சோளம், க. படி கம்பு, புஞ்சை, பி. படி மணல் முள்ள, க. பிடி கரும்பு, மிளகோ,	பුල්කෙණ, ඩා. படி සෙයි. කැලි. ඩා. படி மனால், සාධ්ය ළබැ. සෙලු. ඛණාම ලෝ, ස. ඩිගු. සෙලි. සෙඩ්යු, එමේ යිකමෝ, මැරිලී.	நஞ்சை உள் மணல், கொள்ஞ், கே. படி வெரு. புஞ்சை, கே. படி மணல் முளகா.	புஞ்சை உள் மணல் கொள்ளு, பி. படி கரு. கொள்ளே, பி. படி மணல் வரகு, கொள்ளு, க. பிடி கரு. வரகு, க. பிடி மணல் கம்பு.	நஞ்சை க. படி, கொள்ளு.	புஞ்சை க. படி கரு. கொள்ளே, க. படி மணல் வரகு, பு. படி மணல், கொள்ளு.	புகுகை க. படி மண்ஸ் கொள்ளு.	் அல்லிறகரம். கவுல் ரோட்டுகள் காணி 1-க்கு ரோட்டு. மங்கலம் கவுல் ரோட்டு கள்காணி 1க் ரேருகுட	அல்லிநகரம. ஸ்தல மான்யம். காணி 17—11—0. குடித்தண்ணீர் குளம் 4 பானம் 4 + 1.	மங்கலம் ஸ்தலமான்னியப்படி. எ. க். சே. 36. குடித்தன்னிர் குணம் 1. பான் எரி 1.
	(1)	(2)	(3)	(4)	(5)	- (6)	(7)	(8)	(9)	(10)	(11)	(12)	பிக்செட். (13)	பிக்செட். (14)	(15)

SCHEDULE III. Venkataramanapuram village, Udayar palayam taluk, Jayankondasolapuram.

4 13 0

ஸ்தல மான்யம், மான்ய வடையறு.

ரு.அ.பை.

2 11 3

கு.அ.பை.

2 0 3

4 0

3 12 0

ளு. அடியை.

≅क्रीकृ	Coi.O.	#ग शारी	J-ඇ@	உ டிப்படி•	

1 காணி அல்லது 1 எ. 32 சென்டு-

12 12 0

கு.அ.பை.

•		
4 7 3		(1) சுவான்தார் பட்டா கிடையாது. காடு காணி 6+5-6 இருக்கிறது. இது தலிர புறம்போக்கு இருக்கிறது.
380		(2) ஸ்தல மான்யம்—மாரி யம்மன், காமாக்டி அம்மன், வண்ணன், நாவிதன், கூத்தாடி, பஞ்சாக்கம், கருப்பளூர் இவைகளுக்கு ஏக்கர் 5 செண்டு 92-க்கு இரசை
4 0 9		er. 12-5-0.
4 13 0		(3) ஷெ தொமத்தில் நகுகை, புத்கை, தோட்டம் இவைகளுக்கு உள்குடி ரேட்டு திர்வை கிடையாது நகுகை, தோட்டம் இவைகளில் ட்வுவகுபேரோர் தட்சியுடு வலக்கா
203		ඔහුම්බ
1 12 0		~
4 0 0		
3 0 0		
2 11 6	***	
300	••••	\cdot

ளு.அ.னப.

Memorandum by Mr. Md. Abdul Azeez, Mittadar of Bynapally estate, Krishnagiri, Salem district, dated 16th December 1937.

- 1. The rates of rent prevailing in the proprietary estates in this part of the country are in accordance with the paimash accounts prepared by the East India Company and fixed for ever for specified lands according to the nature of the soil as shown in the paimash and jareeb accounts which are also available in the District Collector's office, Salem. Right has been granted by the said company at the time of permanent settlement that only certain fixed rates should be levied over waste lands, if they come under cultivation, and not more. So also in my estate of Byanapalle Rs. 1-9-0 per acre is levied for further assignment on old waste, and no more.
- 2. No customary levies are collected in my estate. Only legal cesses such as rail-way-cess, road-cess and educational-cess are collected and remitted to the Government, along with the paishcush.
- 3. There are two tanks in my estate, one is bigger than the other. They are in good condition as they are promptly repaired whenever necessary. A sum of Rs. 50 at an average is spent per year for the upkeep of the tanks. Nearly ten acres in the outskirts of the tank-beds have been assigned to tenants for cultivation.
- 4. Nearly 20 acres of waste land have been assigned for cultivation since the year 1908.
- 5. Generally two accounts are being kept—one jamabandi account, i.e., the record of rights, and the other avarga chitah, i.e., day-book for the purpose of collection. These two accounts are kept for the purpose of revenue administration and system of accounting and collection.
- 6. There are other three hamlets attached to my village of Byanapalle. All the lands in the estate belong to Byanapalle village only. No separate lands are accounted for different hamlets.
- 7. The number of pattadars who sublet their lands is nearly ten. They sublet their lands to tenants on waram rates, by which half of the produce goes to the pattadar and the other half goes to the tenant after deducting the expenses incurred in the process of cultivating the land. And sometimes they sublet the lands on kandacharam rates, according to which one-quarter of the whole produce goes to the pattadar and the rest goes to the tenant and no charges are incurred by the pattadar. In addition to this one-quarter of the rent has to be paid by the tenant and the rest of it has to be paid by the pattadar.
- 8. There are no mokhasas, agraharams or shrotriyams in my estate. There are inam lands in my estate. The Government collects its rent directly in respect of those inam lands.
- 9. There is a forest to the extent of 300 acres in my estate which is the sole property of the proprietor. Grazing fees are charged as follows: annas four is charged for each head of cattle, annas three per each goat; annas two per each sheep. Pies three is charged per each head-load of green manure and pies three is charged per each head-load of dry wood. There is no such distinction made in my forest as reserved and unreserved. The whole forest is thrown open for the above purposes.
- 10. I own nearly 45 acres of dry lands containing mango trees and three acres of wet lands producing paddy. All this property I inherited from my mother along with the estate after her demise.
 - 11. My estate has been surveyed. My survey is private.

I have not got copies of original sanads of the estate. As a matter of fact this estate was part and parcel of the bigger estate of Kundarapalle. This estate was separated from the Kundarapalle mittah and sold in auction for arrears of paishcush of the whole mittah of which this formed a part. Afterwards, on application this was declared to be a mittah and registered in the Collector's office as such some seventy years ago.

Memorandum by M.R.Ry. M. D. Subbaraya Ayyar Avargal, Mittadar of Selur, dated Pilikalpalayam, the 19th December 1937.

- 1. The rates of rent prevailing in my estate are as follows:—
 - (a) Dry lands depending on rain are rented at sums varying between Re. 1 and Rs. 1-10-0 per acre.
 - (b) Garden lands having well between Rs. 3 to Rs. 6 per acre.
 - (c) Garden lands with right to bale out channel water vary between Rs. 6 to Rs. 9.
- (d) Nanja lands with gravity flow Rs. 9 to Rs. 16 per acre.

 In addition to these rents paid to the proprietor by the ryots the Government levy a water-rate for all garden lands which by the ryots labour have been deepened to facilitate gravity of flow, rendering the ryot to pay rent twice over. Protests have been made to Government in regard to this hardship and the matter is still pending. No rent is paid in kind in my estate. The rates that are now prevailing can be traced to paimash, i.e., the original settlement of 1780.
 - 2. No customary levies or cesses are collected by the proprietor in this estate.
- 3. There are no tanks, but the Rajavayakal channel flows into this estate on the western and southern border of the estate.
- 4. The extent of waste land assigned for cultivation may be about 10 or 15 acres in the whole estate.
 - 5. The accounts kept for revenue administration are as follows:-
 - (a) Chittahs showing the manner in serial numbers, the names of pattadars, the extent of holding and the rent thereon together with cess.
 - (b) Thandal—collection account kept by the village officers.
 - (c) Printed receipts books given to village officers for collections.
 - (d) Irusal—remittance to mitta office.
 - (e) Collections noted.
 - (f) No. 14 account showing how much was collected for particular fasli and how much remained to be collected.

The system of accounting is: The village officers make out a list from the chitta as to what amount they have to collect just before November. Take printed receipt book with foil or counterfoil supplied by the office. As they collect they enter in the thandal form and grant receipts and remit the collections on about 14th or 15th to the office. The proprietor or his clerk check the collections with the help of the receipt book and on finding it correct, signs the irusalnama foil. At the end of the collection season the village musifs prepare a bakkipatti or outstanding balance and hand it over to mitta office and thereupon the proprietor collects through the office or by attachment proceedings or by suits.

6. The total demand and collection from each village is shown below :-

Name	of vills	age,			Rent	Axe	đ.	Rer	nies!	on.	Deman collect		
					R8.	▲.	P.	rs.	•	P.	RS.	▲.	P.
Anangur	••	••	• •	••	2 ,532	3	4	144	7	1	2 ,387	12	3
Kun athur	••	••	••	• •	2,907	5	9	245	7	2	2,661	14	7
Pilikalp layam	••	••	••		2,328	13	4	103	3	7	2,223	9	9
Selur East	••	••	••	••	2,291	4	8	61	14	9	2,229	5	11
•							Gr	and tota	a.I	••	9,572	10	6

- 7. Subletting is not in vogue here.
- 8. Agraharams, shrotriems, or similar inams do not form part of the estate.
- 9. There are no forests.

: Kannankurichi & LANDHQLDERS' STATEMENTS—PART III Selur Zamins]

- 10. The extent of private land is about 30 acres, 15 of which are padugai lands bordering the river used for grazing and 8 acres forming tope and 7 acres 50 cents of dry cultivation and grazing land which were purchased outright at a price very much above the prevailing rate, viz., for Rs. 3,400. The last item of 7½ acres is a rent origin.
- 11. No Government survey has been made, but a private survey of two villages were made and I have commenced third.
- I have no copies of sanads or any historical documents and when I applied to Government for a copy I was informed it was not available.
 - I trust this will meet the requirements of the Committee.

M. D. SUBBAROYA AYYAR.

Memorandum by Messrs, K. Sivasankara Mudaliar, Zamindar of Kannankurichi, and M. D. Subbaraya Ayyar, Zamindar of Selur, Salem.

We the undersigned proprietors of Estates in the Salem district desire to place before the Parliamentary Committée Certain aspects of the peculiar circumstances prevailing in this district for their mature consideration. In origin and history the estates in this district with the exception of two or three Palayapets, form a class by themselves and are not comparable to the estates in the north of the Presidency. Salem district was acquired by the British Government from the Mysore War by a treaty about the year 1778. Soon after the acquisition an extensive survey was made each holding was very carefully measured, classified and assessed. Even the unoccupied and uncultivated lands were included in the survey and settlement. It was on the basis of this settlement that groups of villages were tacked on and peshkash payable to Government was fixed and auctioned to the highest bidders. The assessment fixed at the time of settlement of 1782 was unalterable. The persons who bid at the auction were none but farmers of Revenue. The present holders of the estates are their succesors in title by purchase and the purchase price has been increased from time to time according to the market increase of rates of interest on investment. Whatever may be the appellation and whatever dignified titles and privileges may be conferred on these owners of estates, they are no more than farmers of revenue contracting with the Government that they would collect the assessment at the rates fixed by Government and not increase it except for special or extra-ordinary reasons of improvement effected at their cost and pay the fixed peshkash permanently. Sanads or titles were granted and Kabuliats were taken in exchange.

Regulation XXV of 1802 does not mention anything about the quantom of rent or assessment payable by the ryots although it insists on the grant of pattas and issue of receipts for the money collected. This is likely to give rise to the notion that the assessment payable by the ryots was fixed and varied arbitrarily by the Estates holders. Perhaps in some other districts they were so done and relief is legitimately sought. Those conditions do not apply to this District as Colonel Read an able Officer very carefully conducted an elaborate survey land by land, classified the lands according to the tharam and fixed the assessment payable by the ryots for their occupation. These circumstances we wish to make a special mention of, because there is and there can be no case for reduction of rent or assessment payable by the ryots or any remedial measures based on same, in the face of such careful settlement.

The peshkash payable to Government was very high and several of the original owners had to surrender or sell the estates having been unable to shoulder the burden. This a long tale of woe experienced by estate owners peculiarly in this district and it is described in graphic language by the late La Fanu in his historic Manual of the Salem district. We pay 60 per cent and even much more of the Collections to Government by way of pashkash and cess. The margin left is very little after paying establishment charges, etc. It is but meet that our case should be properly understood by the Committee.

In these circumstances, Salem deserves a special and separate treatment in the matters of reduction of rent, if that is in contemplation. If nevertheless, the rent is reduced to any extent, to so much extent the pashkash also has to be reduced in fairness.

Another aspect we wish to place before the committee is this. Despite the grim fact that Government have entered into a solemn agreement with the estate owners that

the pashkash would never be increased under any circumstances, indirectly the estate owners are made to bear a portion of the different cesses levied by Government from time to time on the basis of land assessment. This levy is wrong, unfair and illegal. Again with reference to the estates the aforesaid conception of unfair terms of revenue of estate ryots as compared with ryots holding direct on which as might be seen from paragraph 12 of the statement of objects and reasons given whilst introducing the Bill No. 2 of 1870, and which opinion of the aforesaid incidence in rates of revenue of zamin and Government ryots constituting the very basis of requiring the tenants to pay a moiety of the rates only and the proprietors the balance, as clearly wrong, and untrue, as, as had been already pointed out, all these lands had been carefully surveyed and assessed and hence there is here absolutely no question of any incidence in taxation or unfairness of same, etc. It was ultravires of the Legislature to pass an Act in contravention of the solemn agreement. Nevertheless the proprietors have been silently bearing this burden and now before a popular Government they pray for relief. It is wrong to call this a taxation. The cess is based on land assessment and the proprietor by reasons of his being so called is made to pay. This is virtually an enhancement of pashkash though in a different form. In fairness to the proprietors this illegal and improper burden should be removed.

Memorandum by Zamindar of Kattuputhur M.R.Ry. Rao Bahadur Saptharishi Reddiyar Avl., M.L.A., dated 18th February 1938.

The Kattaputhur mitta originally formed part of Salem district. It was transferred to Trichinopoly district from fasli 1261 owing to considerations connected with the irrigation from the river Cauvery (vide Le. Fanus Manual of the Salem district, page 419). It was created by British Government in 1802. The Estate consists of 5 villages and is a little over 11 square miles in extent.

- 2. The sanad issued in 1802 is not available. I could not get a copy from Government even though I applied for it some years ago. I inherited the estate partly through my ancestors and partly by purchase.
 - 3. The answers to the several points are as follows:-

Point 1.—The rents prevailing in this estate are not fixed with reference to the crops grown. They are fixed with reference to the quantity of soil and facilities for irrigation. The rent is not collected in kind in this estate. The rates are those fixed by the Government before the creation of this estate 135 years ago and they have not been enhanced since by the proprietors. The prevailing rates per acre are as follows:—

Name of the village.	Baling wet.	Direct flow,	Dry.	Garden.
	PS, A. P.	RS. A. P.	28, A. P.	128, A. P.
1 Kattuputhur	11 2 O	16 4 0	070	260
	to	to	to	to
	16 7 O	21 2 1	2 4 0	5 9 3
2 Kaduvetti	10 3 0	11 14 9	0 6 10	4 4 3
	to	t o	to	to
	16 4 O	19 8 1	3 2 0	7 12 0
3 Unmyur	9 4 0		. 8 .	6 0 6
·	to		to	
	17 0 0		280	
4 Periapallipalayam	6 4 0	20 12 3	0 3 9	2 0 0
	to		to	to
	16 14 0		200	5 14 9
5 Chinnapallipalayam	10 7 10	20 12 3	0 4 6	5 6 10
	to		tu	to
	I9 12 -8		1 2 9	8 3 2

As Kattuputhur mitta was originally in Salem district, I note below the prevailing rates in Mohanur Government village which is about 3 miles from the western boundary of this estate and which is about a mile and a half from the head of the Kattuputhur channel:—

Wet direct flow Rs. 9-15-0 to Rs. 20-11-0.

Dry Rs. 1-4-0 to 2-4-0.

Besides the above rates of assessmell, the land owners have to pay Rs. 3 per acre towards irrigation cess fund. No such cess is collected in this estate. The amount collected from the land owner under the Cauvery channel in Mohanur Government village will thus be seen to be higher than that collected in this estate. It must be noted here that water is available for irrigation in Kattuputhur channel throughout the year and the channel is not closed for any period as is done in Government villages where no irrigation cess is levied.

Point 2.—No customary levies or cesses are collected by the zamindar in this estate except land and education cess at 102 pies as against As. 1-92 per rupee paid by him to the Government.

Point 3.—There is no tank in this estate. The only irrigation channel is what is known as Kattuputhur channel about 9 miles long branching off the river Cauvery in Oravandur adjoining this estate in Salem district. The channel is maintained at an average cost of Rs. 6,087 per annum.

Point 4.—It is not possible to furnish the information on this point from 1908. In fasli 1324, the total extent under occupation was 4,796.44 acres and that under occupation at the end of fasli 1346 is 4,854.03 acres. The extent assigned for cultivation from fasli 1324 to 1346 is 57.59 acres.

Point 5.—Cultivation and adangal accounts are maintained by the karnam for Government purposes.

Pattukattu or chitta, Register of changes, Landal (daily collection register), I irasu (individual posting register), Beriz account and D.C.B. statement for estate purposes. The D.C.B statements are checked once in a month and the accounts are checked and verified at the time of jamabandi.

Point 6-

						*	asli	1345.				¥	asli	1346.		
	Name of the	Dema	nd.		Collection 30th Nov 1937.	ещ		Dema	nd,		Collection 30th Nov 193	vem	ber			
	(1)			,	(2)			(3)			(4)	1		(5	-	
					BB.	▲.	P.	R9.	A,	P.	B 8-	▲.	P.	23.		P.
1	Kattuputhur			• •	24,636	5	8	23,962	4	6	24,874	7	3	14,540	11	11
2	Kaduvetti		• •		5,707	2	0	5,186	2	ø	6,006	15	ð	2,236		
8	Unaiyor		••	••	2,093	13	8	2,015	7	6	2,093	13	4	1,316	8	10
4	Periapallipalayam	••		••	2,547	0	9	2,506	7	9	2,353	12	٠,0	1,166		
5	Chinnapallipalayam		••	••	1,026	12	4	1,023	0	11	1,026	12	4	428		
			Total	••	36,011	2	5	34,693	6	8	36,355	11	11	19,688	7	11

Point 7.—On a fairly rough estimate, it can be said that about 60 per cent of the pattadars sublet their patta lands. In normal times, the pattadars can realise about Rs. 100 to 225 per annum, per acre in the case of wet lands, according to the nature of clops grown such as paddy, sugarcane, plantains and betel-leaves.

In the case of dry lands Rs. 5 to 10 may be realised.

Point 8.—There are no mokkasas, inama, agraharam or shretriye as in this estate.

Point 9.—There are about 100 acres of padugai lands on the right margin of the Kattuputhur channel and on the left margin of the river Cauvery. They are reserved and no forest fees are levied. The trees and the nanal grown on it and the leaves of trees, brush wood, the trees and the nanal are required for Korambu purposes and for the maintenance of channel banks.

Point 10.—The extent of private lands is 470 '98 acres. It is of very old origin and it is not possible to say at this distance of time when and how it came to be acquired.

Point 11.—The Government have surveyed the irrigable area in this estate at their cost, although it has not come into force.

4. Remarks.—All the figures given above as regards extent are only approximate.

K. C. SAPTHARISHI REDDIYAR,

Zamindar.

Memorandum by the Zamindar of Udayarpalaiyam, dated 27th December 1937.

Herewith annexed, marked A is a copy of the sanad-i-milkeat istimirar of my estate. The history of the estate is fully set out in the Udaiyarpalayam case, I.L.R. 24 Madras, 562 and in 28 Madras, 508 (the same case decided by the Privy Council). I have the printed books in which are the documents referred to in the above decisions, but I am not swelling the bulk of this reply with them, because the origin of my estate, my title and enjoyment thereof and the historical documents relating to my Raj are exhaustively dealth with in the judgment of the High Court in the first of the two cases above referred to.

1. Three factors determine the rates of rent prevailing in the villages in my estate.

The first is the nature of the original occupation of the soil by the ryot or of his admission into it for cultivation from time to time. The terms ulkudi, pirakkudi, kowl-pirakkudi and piravadai mahajanam, carry sufficient connotation regarding the nature of the occupation or admission. The ulkudi rates are the highest; the kowl-pirakkudi, the lowest. The lands classed as ulkudi are hardly 32 per cent of the whole extent of the ryots' holdings in all my sixty-five villages. The majority of the holdings are kowl-pirakkudi.

The second is the nature of the soil: sand, clay or loam.

The third is the kind of crop raised. There is no division as wet and dry for the determination of the rate of rent: indeed hardly 370 cawnies are shown in the whole zamindari as nanja (wet) in the adangal.

The table of rates herewith annexed (marked B) sets out the fixed money-rents prevailing in the villages having regard to the three factors above set out.

These rates have been prevailing according to the records now available for over sixty years. The present table was prepared at the instance of the Collector of Trichinopoly and the Board of Revenue in 1887 from records then available.

The facilities for irrigation do not determine the rate of rent: it depends on the kind of crop raised. No water-cess is collected for irrigation from any source.

The unit of extent is given as a cawny: it is equal to 1 acre and 32 cents. The rates therefore will have to be taken as three-fourths of them for each acre. I may add that pirakkudi is three-fourths of ulkudi and kewl-pirakkudi is three-fourths of pirakkudi. Piravadai mahajanam is a concession rate.

In fifteen villages for about 64 cawnies, what is called kattukuttagai, without reference to crop is charged. This has been in vogue from the time of the "tirvai-chattam" (table of rates) for over sixty, years.

In the village of Kalumangalam a fixed money rent not varying with the crop has been prevailing for the same period.

- 2. The only customary levy in my estate is what is called "kattalai". It covers the charges of collection through "pattamaniyams". There are 101 of them and the annual amount levied is Rs. 1-8-0 per Rs. 100 of the collected rent. This fee has been levied for more than sixty years and its legality has been upheld by the District Court, Trichinopoly, even after the Estates Land Act of 1908 was passed.
- 3. There are more than three hundred drinking-water ponds and tanks. But the more important of them are 12 in number. From 1926 more than Rs. 10,000 have been spent in their repair through a qualified overseer employed by the estate. As already pointed out, there is no "wet" ayakut and no water-cess. If with the aid of water available a wet crop is raised, then the corresponding rate of rent is levied. If on even land classed as wet a dry crop is raised the rate is that determined by that crop according to the table of fixed money-rents adverted to above. There are a few cases in which the foreshore of tanks was occupied and cultivated by ryots and the occupations were recognized and pattas issued. There are no other cases of assignment of tank-beds for cultivation in my estate.
- 4. The extent of waste land assigned after the Estates Land Act came into force is negligible. But as indicated in my original memorandum the ryot adds to his holding the fields adjoining it. For this, patta is issued when the extent encroached is discovered. In that way C. 3,403-13-3 have come into the pattas. That is to say the excess extent after measurement of the holding as it stood originally is included in the patta tendered and rent is collected on the kind of crop raised.
- 5. The following registers and accounts are maintained in my estate. I have had always a retired Tahsildar or Deputy Collector as my Diwan and they have seen to the maintenance of these registers and accounts in due form:—

The adangal—which shows the holdings and their extents.

The cultivation account—which shows the kind of crop raised on each holding.

The chitta—the account shows the rent payable on each holding on the cultivated, and the crop raised.

Patta beristh.

Pattas.

Demand, collection and balance,

Day-book.

Rent receipt book.

Cash chitta.

Deposits register.

The pattas show the holding and the rent for the fasli relating to them: in order to determine the extent and the crop, the cultivation and chitta accounts are maintained. They are prepared with the aid of the karnam. The "day-book" and the "rent receipt book" and "the cash deposit registers" are maintained for the purposes indicated by their names. The expenses incurred in instituting suits, execution of decrees, in distress proceedings and other things incidental to the administration of the estate and Collectors of the revenue are set out in the accounts. The office is controlled by the Diwan appointed by me and he holds a power-of-attorney authorizing him to appear and act for me in courts and public offices.

- 6. The demand, collection and balance for faslis 1344 and 1345 are herewith appended (marked C). I have to pay the land-cess for the melvaram and kudivaram in advance and collect the portion leviable on the kudivaram along with the rent. Thus when the rent falls in arrear, the amount already paid by me as land-cess has also to be paid by the ryot. The amount of money spent for each fasli for the recovery of decrees, and execution proceedings has also to come from him. This will not be shown in the statement above referred to.
- 7. As far as I know there are no cases of sub-tenancy, they have not come to the notice of my Diwan or his office.
 - 8. There are no such cases in my estate.
- 9. The total extent of land reserved in 1916 as forest by notification duly promulgated in the district gazette is 8,441 acres and 88 cents. It consists for the most part of

scrub jungle and some cassia and other trees. There is no unreserved forest. with reference to these lands are fees levied according to the list herewith annexed (marked D). This has nothing to do with the large extent porambokes and unoccupied land belonging to the zamindar which are available for pasture and other purposes set out in my proclamation in 1931 in the presence of the Collector of Trichinopoly and assembled ryots when I gave up decrees of the value of Rs. 31,000 and explained to them the nature and extent of their privileges and the way in which things should be managed so as to cause no loss to them or to me. That notification is herewith annexed (marked E).

- 10. The extent of private land is small, but has been enjoyed from generation to generation from as far as I can ascertain before the permanent settlement. The total extent is about 250 acres and the land is situated in eight villages.
- 11. I have had nineteen villages in my estates surveyed at a cost of Rs. 28,666-4-8. Two more villages are being surveyed. The rest of the villages have still to be surveyed. This is a private survey. I have referred to this in my answer to the original list of questions, when I had to point out that the cost was enormous and it was difficult to get through the survey of the remaining 44 villages without the co-operation of the ryots.

If any further information bearing on the above points be required, I shall be ready to have them furnished. I note the dates on which the evidence of witnesses regarding my estate will be taken in Trichinopoly.

> Kachi Chinna Nallappa Kalakka Thola Udayar. Zamindar of Udaiyarpalaiyam

> > கஸ்பா **உடையார்பாளேயும் மூரா 5 உ**ள்பட.

Conditional Sannu-di-Milkeat Istimira: or Deed of Permanent Property granted by the Right Honourable Hugh Elliot, Governor in Council of Fort St. George subject to the confirmation of the Honourable Court of Directors of the United Company of Merchants of England trading to the East Indies to Kutchy Rengappa Kalakka Tolah Woodiar, Zamindar of Udaiyarpalaiyam, in lieu of all former privileges.

The Right Honourable the Governor in Council of Fort St. George subject to the confirmation of the Honourable Court of Directors having resolved in lieu of all your former privileges to confer upon you the rights of a Zamindar under Regulation XXV of 1802 in certain lands hereafter specified has been pleased to grant you this Sannud in explanation of the rights confirmed upon you.

First—The assessment of your Zamindari composed of sixty-five villages hereinafter named situated in the district of Trichinopoly and of the computed annual value of Star Pagodas seven thousand eight hundred and thirty-two, fanams four, and cash eighteen has been fixed from the commencement of fasli 1227 at the annual sum of Star Pagodas (175) one hundred and seventy-five, which said sum of Star Pagodas (175) one hunderd and seventy-five shall be fixed, and is hereby accordingly declared by this Sannud to be the permanent annual Jummah of your zamindari payable in current coin of the province, on the 1st of September of each year.

Second—The following are the names of the villages abovementioned included in zamindari of Udaiyarpalaiyam.

rahas. 2 Yaindal. எந்தல். 3 Kalimangalam. களிமங்கலம். 4 Ediar. இடையார். 5 Tungam. துங்கம். 6 Catchiperumal. கச்**சி**பெருமான். 7 Toolauranguruchy. தொளாரங்கு**ருச்சி.**

8 Kasba Vandarampatanam including 1 கஸ்பா வாணை தார்ப்பட்டணாம் முஜரா 1 உள majarah.

9 Wothiarkudy ் உத்திரகுடி. 10 Pelichakudy.

1 Kasba Udaiyarpalaiyam including 5 maja-

Udayarpalayam LANDHOLDERS' STATEMENTS—PART III Zamin

11 Anagarayanellore.12 Davaumangalam.

13 Kasba Thuttanur.

14 Yoackanutham.

15 Menagere including 1 majarah.

16 Noyagumperian.

17 Nallanam.

18 Kangian Kuruchy.

19 Sholagankurichy.

20 Caduvittanguruchy.

21 Hoonjisini including I majarah.

22 Pauliackudy including 1 majarah.

23 Vinnamgurichy.

24 Eroomalgurichy.

25 Palagurichy.

26 Sadalvadi.

27 Veerackan.

28 Paranam Koomiliam including 2 majarahs.

29 Kasba Eliore.

30 Collattor.

31 Elamuncalam.

32 Wariankaval.

33 Naugulkuly.

34 Puduckudy. 35 Kelimungalam.

36 Solunguruchy.

37 Anundavady including 1 majarah.

38 Keelaroyembalum.

39 Anackuttam.

40 Porpadanjanellore.

41 Kodumgudy.

42 Chintamany including 1 majarah.

43 Murtian.

44 Cusba Suttamully.

45 Audichanur,

46 Alisegudy.

47 Nadavalur.

48 Caurakattangurichy.

49 Anackurichy.

50 Cauragudy.

51 Wanavangoandan.

52 Vadagadul.

53 Parukal.

54 Suriamanaul.

55 Caradickulam.

56 Malur.

57 Nachiarpettah including 1 majarah.

58 Vannarakurichy.

59 Cusba Kuvattur including 3 majarahs.

60 Cauttathur.

61 Davanur.

62 Vallum.

63 Coovagum.

64 Mardur.

465 Keelamaligay

அனங்கராயநல்**லூர்.**

தேவாமங்கலம்.

கஸ்போ தத்தனூர்.

யொக்கநத்தம்.

மணுகிரி மஜரா I உள்பட.

நாயகம்பிரியான.

நல்லணம்.

காங்கயன்குருச்சி.

சோழங்குருச்சி.

காடுவெட்டான்குருச்சி.

உஞ்சினி மஜரா 1 உள்பட.

பாளாயக்குடி மூரோ 1 உள்பட.

வின்னம்குருச்சி.

இரும்பல்குருச்சி.

துள்ளதருச்சி.

சாதல்லாடி..

வீராக்கன.

பறநம்குமினியம் மஜரா 2 உள்பட.

கஸ்பா எஃயூர். கொளத்தூர். இலமங்கலம்.

வாரியன்காவல்.

நாகல்குழி.

புதுக்குடி.

🕏 விமங்கலம்.

சோளம்குரிச்சி.

ஆனந்தவாடி மஜரா l உள்பட.

ஃமுசாயம்பலம்.

அனக்குட்டம்.

பொர்பதிஞ்சநல்**லூ**ர்.

கொடங்குடி.

சிந்தாமணி மஜரா 1 உள்பட.

மூர்த்தியன்.

கஸ்போ சுத்தமல்லி.

ஆதிச்சனூர்.

அளிசிகுடி.

நடவலூர்.

காரக்காட்டான்குரிச்சி.

அனுகுரிச்சி.

காரைக்குடி. ,

வாணவான்கொண்டான்.

வடகடல். பருக்கால். சூரியமணல்.

கரடிக்குளம்.

்ம**லா**ர்,

நாச்சியார் பெட்டை மஜார 1 உள்பட.

வண்ணுறகுரிச்சி.

கஸ்பொ கூவத்தாள் ம**ஜ**ர**ா 3 உ**ள்பட.

காட்டத்தூர். ்தவனூர். வல்ல்ம். கூவாகம். மருதூர்.

குமானிகை.

Third—This permanent assessment of the land-tax on your Zemindary is exclusive of the revenue derived from the manufacture and sale of salt, and saltpetre, exclusive of the Sayer or duties of every description the entire administration of which the Government reserves to itself exclusive of the Abkari or tax on the sale of spirituous liquors, and intoxicating drugs exclusive of the exercise which is or may be levied on commodities or articles of consumption, exclusive of all taxes personal and professional as well as of those from markets, fairs and bazaars exclusive of Lakhiraj lands (lands exempt from the payment of public revenue) and of all other alienated lands paying a small quit-rent (which quit-rent unchangeable by you is included in the assets of your Zemindary) and exclusive of all lands and Rusums heretofore appropriated to the support of police establishments.

Fourth—You shall regularly pay in all seasons the amount of the permanent assessment as now fixed. The remissions which have occasionally been granted according to the custom of the country on account of drought inundation or other calamity of the season, shall now cease and never be revived, and of which (God forbid) you should fail to discharge your engagements, your Zemindary and your personal property shall be answerable for the consequence of such failure in the manner provided in the regulations.

Fifth—The Government having charged itself with the maintenance of the police of the country will defray the entire expense of that establishment, you shall aid and assist the officers of Government in apprehending and securing offenders of all descriptions, and you shall enquire and give notice to the Magistrates of all robbers or disturbers of the public peace; who may be found or who may seek refuge in your Zemindary.

Sixth—Sensible of the benefits conferred on you by this Sannud and the Regulations of Government and confident of enjoying the fruits of your good management of your zamindari you shall be punctual in your engagements with Government, you shall conduct yourself with good faith towards your ryots whose prosperity is inseparably connected with your own, you shall treat them with tenderness, encourage them to improve and extend the cultivation of the land and lay the foundations of your own happiness in the permanent prosperity of your Zemindary.

Seventh—Continuing to perform the above stipulations and to perform the duties of allegiance to the British Government its Laws and Regulations, you are hereby authorized and empowered to hold in perpetuity to your heirs, successors and assigns at the permanent assessment herein named the Zemindary of Woodiarpalayam.

Given in Fort St. George, this 23rd day of December 1817 by and in the name of the Right Honourable the Governor in Council.

(Signed) H. ELLIOTT

(,,) [Illegible]

(Signed) [Illegible]

Entered in the Secretary's office.

By order of the Right Honourable the Governor in Council.

(Signed) D. HILL, Secretary to Government.

Delivered on the 2nd October 1818 to Kutchy Rungappah Kalakka Tolah Woodiar Zemindar.

(Signed) [Illegible]

True copy produced as the original Sanad is an old document. Plaintiffs undertake to produce the original on the hearing whenever ordered.

Plaintiffs, Authorized Agent.

Conditional sannadi milkeat or deed or (sic) permanent property granted by the Right Honourable Hugh Elliot, Governor in Council of Fort St. George, subject to the confirmation of the Honourable Court of Directors of the United Company of marchants of England trading to the East Indies to Vijaya Oppilatha Malavaraya Nainar, zamindar of Ariyalur, in lieu of all former privileges The Right Honourable the Governor in Council of Fort St. George subject to the confirmation of the Honourable Court of Directors having resolved in lieu of all your former privileges to confer on you the rights of a zamindar under Regulation XXV of 1802 in certain lands hereafter specified, has been pleased to grant you this sannad in explanation of the right conferred upon you.

I. The assessment of your zamindari composed of 57 villages hereinafter named situated in the district of Trichinopoly and of the computed annual value of star pagodas seven thousand eight hundred and eighty-three (Rs. 7,883) and cash thirty has been fixed from the commencement of fasli 1227 at the annual sum of star pagodas two hundred (200) which said the star pagodas two hundred shall be fixed and is hereby accordingly declared by this sannad to be the permanent annual jummah of your zamindari payable in the current coin of the province on the 1st day of September of each year.

II. The following are the names of the villages above mentioned included in the zamindari of Ariyalur:—

- (1) Kasba Ariyalur including two muzarahs.
- (2) Usainagaram.
- (3) Thondappadi.
- (4) Elandanguli.
- (5) Seranatham.
- (6) Alagiripalayam.
- (7) Seetharamapuram.
- (8) Allinagaram.
- (9) Mahalingapuram.
- (10) Kollapuram.
- (11) Jairamapuram.
- (12) Govindapuram.
- (13) Manakkal.
- (14) Kurumbanchavadi.
- (15) Thamaraikulam.
- (16) Ravuthanpatti.
- (17) Venkataramanapuram.
- (18) Asbabad.
- (19) Muthunayakanpatti.
- (20) Srinivasapuram.
- (21) Hunumanthapuram.
- (22) Konerirayapuram.
- (23) Hasthinapuram.
- (24) Kallankuruchi.
- (25) Manakkudi.
- (26) Usainabad.
- (27) Valajanagar.
- (28) Velur.

- (29) Venkatakrishnapuram.
- (30) Krishnapuram.
- (31) Subbarayapuram.
- (32) Ammakulam.
- (33) Thirumalairayapuram.
- (34) Thavuthakulam.
- (35) Maravanur including mazara.
- (36) Ramalingapuram.
- (37) Rasulabad.
- (38) Makkaikulam.
- (39) Patharkudi.
- (40) Arunagirimangalam.
- (41) Peraiyur.
- (42) Bujangarayanallur.
- (43) Nochikulam.
- (44) Ramanathapuram.
- (45) Melasubbarayapuram.
- (46) Mukunthapuram.
- (47) Puthu Venkataramanapuram.
- (48) Athur.
- (49) Pappanacheri.
- (50) Varanayasi.
- (51) Nallakkapalayam.
- (52) Mallur.
- (53) Kasba Melamathur.
- (54) Kilamathur.
- (55) Mangalam.
- (56) Kairlabad.
- (57) Eruthukaranpatti.

III. This permanent assessment of the land tax on your zamindari is exclusive of the revenue derived from the manufacture and sale of salt and saltptre exclusive of the sayer or duties of every description the entire administration of which the Government reserves to itself exclusive of the abkari or tax on the sale of spirituous liquors, intoxicating drugs, exclusive of the excise which is or may be levied on commodities or articles of consumption, exclusive of all taxes personal and professional as well as of those from markets, fairs and bazaars, exclusive of Lakkiraj (lands exempt from the payment of

public revenue) and all other alienated lands paying a small quit-rent, (which quit-rent unchargeable by you is included in the assets of your zamindari) and exclusive of all lands and possessions heresofar appropriated to the support of police establishments.

- IV. You shall regularly pay in all seasons the amount of the permanent assessment as now fixed, the remission which have occasionally been granted according to the custom of the country on account of draughts, inundation or other calamity of the season shall now cease and never be revived and if (which God forbid) you shall fail to discharge your engagements your zamindari and your personal property shall be answerable for the consequence of such failure in the manner provided in the regulations.
- V. The Government having charged itself with the maintenance of the police of the country will defray the entire expense of that establishment, you shall aid and assist the officers of Government in apprehending and securing offenders of all description and you shall enquire and give notice to the magistrates of all robbers or disturbers of the peace who may be found or who may seek refuge in your zamindari.
- VI. Sensible of the benefits conferred on you by this sannad and the regulations of the Government and confident of enjoying the fruits of your management of your zamindari you shall be punctual in your engagements with Government, you shall conduct yourself with good faith towards your ryots whose prosperity is inseparably connected with your own. You shall treat them with tenderness, encourage them to improve and extend the cultivation of the land and lay the foundation of your own happiness in the permanent prosperity of your zamindari.
- VII. Counting to perform the above stipulations and to perform the duties of allegiance to the British Government, its laws and regulations, you are hereby authorized and empowered to hold in perpetuity to your heirs, successors and assigns at the permanent assessment herein named the zamindari of Ariyalur.

Given in Fort St. George this 23rd day of December 1817 by and in the name of the Right Honourable the Governor in Council.

(Sd.) A. D. CAMPBELL, Secretary.

Entered in the Secretary's Office by order of the Right Honourable Governor in Council.

- (Sd.) WRAMPTON.
- (,,) HILLIOT.
- (,,) Rr. Alliot.
- (,,) ROFALLAND.

Delivered by order on the 28th day of July 1818 to Vijaya Oppilatha Malavaraya Nainar.

(Sd.) D. HILL, Secretary to Government.

ம-m-m-ஞூ. திருச்சினுப்பள்ளி ஜில்லா கலெக்டர் அவர்களால் 1931-ம்௵ நவம்பர்மீ 17உ ஜெயங்கொண்டத்தில் கூட்டப்பட்ட உடையார்பாளியம் சமஸ்தான ரயத்துகளின் கூட்டத்தில் ம-m-m-ஞூ சமஸ்தானுதிபதி அவர்களால் வெளியிடப்பட்ட கன்செஷன்களின் விபரம்.

- 1. கால ஸ்திதியையும் குடிகளுடைய வேண்டுகோளேயும் அனுசரித்து குடிகள்பேரில் தற்போது ரற்பட்டிருக்கும் டிசிரி தகைகளில் **ரூ. 31,000** தயாள குணமாய் வஜா செய்யப்பட்டிருக்கிறது. டிதிரி**களி**ன் விவரம் ஜெயங்கொண்டம் தாலூகா ஆபீசில் ஒட்டப்படும்.
- 2. கர்ணங்களின் கணக்குகளே அப்போதைக்கப்போது சரிவர தணிக்கை செய்யவும் வசூல் சிப்பந்திகளின் வேலேகளே தணிக்கை செய்யவும் அதிகப்படி தணிக்கை ஆபீசர்களே ஏற்படுத்தப்படும். ெயார்களிடம் அவர்கள் சிராமங்களுக்கு வரும்போது குடிகள் தங்கள் குறைகளே தெரிவித்துக் கொண்டால் அவர்கள் அவைகளே கவனிப்பார்கள்.
- 3. இஸ்திமிரு **சிராமங்க**ோ கவர்னமெண்டாரால் சர்வே செய்துவைக்க அதற்கு ஏற்படக்கூடி**ய** சிலவில் குடிகள் பேர்பாதி செலுத்த சம்மதித்தால் ஜெ**மீன்**தார் மற்ற பேர்பாதி சிலவைக் கொடுத்து சர்வே செய்துவைக்கத்தயாராயிருக்**சு**ருர்.

- 4. சர்வேயில் **ஏ**ற்படும் ஜாஸ்தி விஸ்தீர்ணத்துக்கு எந்த நிலத்தில் ஜாஸ்தி ஏற்படுகிறதோ அந்த நிலத்தின் **வீதமே தீர்வை** விதிக்கப்படும். ஆகுல் இந்த விதி சிவாய்ஜமா சாகுபடிகளுக்கு **ஏ**ற் படாது. சிவாய்ஜமா கேஸ்க**ளில் அந்த**ந்த கேசுகளில் சுபாவத்துக்குத் தக்கபடி தீர்வை விதிக்கப்படும்.
- 5. குடிகள் பண்ணே அல்லது சிவாய்ஜமா நிலங்களே சாகுபடி செய்திருப்பதாக கர்ணம் சாகுபடி கணக்கில் தாக்கல் செய்திருந்தால் அவைகள் குடிகளுக்குத் தெரியும்பொருட்டு சாகுபடி பயிர் விஸ்தீர்ணம் தீர்வை இவைகளே விபரமாய்க் கண்டு ஒவ்வொரு கேசுக்கும் சாகுபடிதாருக்கு நோட்டீஸ் கொடுக்கப்படும். அவைகளில் எதாகிலும் வித்தியாசமிருந்தால் குடிகள் உடனே சமஸ் தானம் திவான அவர்களுக்குத் தெரிவித்துக் தொண்டால் அதற்குத் தகுந்த பரிகாரம் செய்யப்படும். தவிற குடிகள் வேண்டும்போது அவர்களுக்கு சாகுபடி. கணக்குகவே காண்பிக்கும்படி காணங்களுக்கும் உத்தரவு பிறப்பிக்கப்படும்.
- 6. பட்டா நிலங்களில் 1908-ம்ளு) த்துக்கு முன்னுல் ஏற்பட்டிருக்கும் எல்லாவித மரங்களும் ஜமீந்தாருக்குச் சொந்த**மானது. அ**வைகளின் சென்னுல் கணக்கு ஒன்று ஜெமீன் உத்தியோகஸ் தர்களால் தயாரிக்கப்படும். அப்படி தயாரிப்பதில் குடிகள் ஒத்தாசை செய்யவேண்டும். அப்பேர்ப்பட்ட மரங்களில் பின்னிட்டு குடிகள் எவ்வித பாத்தியமும் கொண்டாடக்கூடாது. 1908-ம்ளு) த் துக்குப் பின்னிட்டுப் பட்டா நிலங்களில் ஏற்பட்ட மரங்களே குடிகள் இஷ்டப்படி அனுபவிக்கவும் அவைகளே வெட்டி அப்புரப்படுத்தவும் செய்யலாம். இதற்கு சமஸ்தான அனுமதி பெறவேண்டிய அவசியமில்லே.
- 7. பட்டாவில் சேர்ந்த **நிலங்களில் ஏ**தா**கிலும்** சாகுபடிக்கு லாயக்கில்லாமல் அதிக காலம் தரிசு போடவேண்டியிருந்தால் அப்**பேர்ப்பட்ட** நிலங்களுக்கு காலாகாலத்தில் சட்டப் பிரகாரம் ராஜிநாமா கொடுத்தால் அதை அங்கோர**ம் செய்து தீர்வை கம்மி** செய்யப்படும்.
- 8. பண்ணே கேசுகளின் சங்கியை குறைக்க இப்பொழுது இருக்கும் கேசுகளில் ரயத்துகளின் அனுபோகத் நில் துடர்ச்சியாக இரண்டு வருஷத்துக்கு மேற்பட்டிருக்கும் பழய பண்ணே கேசுகளே பணம் ஒன்றும் வாங்காமலே குடிகள் அனுபோகப்படி பட்டா செய்து கொடுக்கப்படும்.
- 9. இஸ்**தியி**ரு கோமங்களில் ஜெமீந்தார் அவர்களுக்குச் சொந்தமான வரி குட்டைகளிலுள்ள பாசியை வருஷா வருஷம் குத்தகைக்கு விடுவதை எலத்தில் எடுப்பதில் கிராம சமுதாயத்தார்களுக்கு **முதல் பாத்**திய**ம் கொடுக்கப்படும்.**
- 10. ஜெமீந்தாரவர்களுக்குச் சொந்தமான சம்பந்தம் பண்**ணே நி**லங்களிலுள்ள எரிக**ோ**த் தவிற மற்ற எரிகளிலிருக்கும் பொருக்கு மண்ணே எரிக்கு ஒரு வித கெடுதலும் செய்யாமல் குடிகள் தங்களுடைய பட்டா நிலங்களுக்கு எடுத்துக்கொள்ளலாம்.
- 11. ஏரி உள்வாய்களிலும் புறம்போக்கிலும் குடிகள் தங்களுடைய காலநடைகளே மேய்த்துக் கொள்வதில் ஜெமீந்தாரவர்களுக்கு ஆக்ஷேபீனமில்லே.
- 12. இஸ்திமி**ராவிலுள்ள பாய்ச்சலா** தாரங்களாகிய **ஏ**ரிகளே தகுந்த சிப்பந்திகளே **ஏ**ற்படுத்தி ஒவ்வொன்றும் **தாரஸ்து** செய்யப்படும். தவிரவும் கிராமங்களில் கிரமேண குடித்தண்ணீர் வசதியும் செய்யப்படும்.
- 13. குடிகள் அவர்களுடைய குறைகளே ம-m-m-ஸ்ரீ சமஸ்தானு இபதி அவர்களிடம் நெரில் தெரிவித்துக்கொள்ள பிரியப்பட்டால் அவ்விதமாக தெரிவித்துக்கொள்ள தகுந்த ஏற்பாடுசெய்யப்படும். சாதாரணமாய் எவ்வித குறைகளேயும் நெரிலோ அல்லது மனு மூலியமாகவோ சமஸ்தான திவானவர்களுக்கு எந்த காலத்திலும் குடிகள் தெரிவித்துக்கொள்ளலாம். அவர்கள் அவைகளே உடனே விசாரித்து தகுந்த பரிகாரம் செய்வார்.
- 14. வருஷா வருஷம் வழக்கம் போல் ஜமாபந்தி நடத்தப்படும். அப்பொழுது குடிகள் நேரில் வந்து அவர்கள் சந்தேகங்களே நிவர்த்தி செய்துகொள்ளவோ அல்லது குறைகளேத் தெரிவித்**துக்** கொள்ளவோ செய்யலாம். ஜமாபந்தி நடக்கும் ித்தி தண்டூரா மூலமாய் இராமங்களுக்கு தெ**ர்** விக்கப்படும்.

என். சி. சேஷய்யங்கார், திவான்.

Rates for cattle grazing, etc., in reserve forests of the Udayarpulayam Zamindari.

							RS.	A.	P.
Each buffalo	• •	• •	••	••	• •	• •	0	8	0
Each cow or bull	• •	••	• •	• •	• •	• •	0	4	0
Each sheep	• •	• •	• •	• •			0	2	0
Gravel (per cart-load	l)		••		• •	• •	0	0	6
Latterite stones. (]	Per ca	rt-load	conta	uning 5	yards	of			
stones)	• •	• •	• •	••	puis.	••	U	6	0
Leaves	• •	• •	• •		• •	• •	0	7	G
Lime (per cart-load)		••	••	• •	• •		0	3	0
Scrub (do.)	***	• •	• •	• •	••		0	8	0
Fuel (do.)	• •	• •	• •	••	9-4	••	1	0	0

உடையார்பா**ீளயம்** சமஸ்தானம் இராமங்களின் **1344-ம்** பசலி இராமவாரி பேரீஜ் வசூல் பாக்**இ** ஸ்டேட்மென்ட்—

60V	டேட்மென்ட்—			٠٠ حقو										
		ரும், 🛢	Baroan	.h			ادن	i e		வசூல்.		பாக்கி.		ஷ.ரா.
	٠	(Jul, 4	. نواندا ۱۰۰۰	ω.			65. ♣			eg. ⊿v. €			n.	
~							8,518		6	7,378 2	_	40 11		
1		••	••	••	••	••				2,340 11	_	65 10		
-2	இடையார்	••	••	• •	• •	• •	3,306	6	7					
3	இளமங்கலம்	• •	• •	• •	••	••	2,530	3				00 13	0	
4	எந்தல்	• •	••	• •	• •	• •	1,112		10	1,020 3		92 10	4	
5	துங்கரன்	• •	••	• •	• •	• •	176	13	0	175 10	3	1 2	9	
6	கச்சிப்பெருமாள்						1,698	6	8	1,500 14	4 1	97 8	4	
7	<i>துளாரங்குரிச்</i> சி						935	8	11	741 6	2 1	94 2	9	
8	சூரியமணல்						1,923	3	2	1,214 15	8 7	08 3	6	
9	கரடிகுளம்						2,848	6	10	2,210 13	0 6	37 9	10	
10	பரனம்						6,413	11	3	4,504 11	3 1,9	09 0	0	
						•••	1,456			1,158 10	•	97 9	10	
11	-	••	••	• •	••		2,421			2,176 8		45 3	9	
12	வீராக்கன்	••	••	••	• •	••	-					_		
13	பெலாக்குரிச்சி	••	••	••	• •	••	2,775		4			55 12	3	
14	- ·	வரு	• •	• •	• •	• •	6,353	4	9	5,833 3		20 1	8	
15	அங்கராயநல்லூர்	••	• •	• •	• •	• •	2,210		7	1,970 1		40 13	6	
16	உத்குரக்குடி .	• •	••	• •	• •		2,063	9	3	1,904 0	0 1	59 9	3	
17	தேவாமங்கலம்			• •	••		5,824	1	1	4,209 5	5 1,6	14 11	8	
18	பார்பகுஞ்சநல்லு	rit .					2,729	12	11	2,511 8	9 2	18 4	2	
19	அனக்குடம்			••			1,995	14	0	1,619 0	4 3	76 13	8	
	_	• •					2,563	7	2	2,317 7	3 2	45 15	11	
21	மூர் <i>த்</i> தியா ன்		•••				752		8	723 12		29 3	3	
	•						1,700	9	2	1,671 9		28 15	9	
	திந்தாமணி _ + + _ 0	••	••	••	••	••	4,453	5	6	3,460 14 1		92 6	7	
	சுத்தமல்லி	• •	••	••	• •	• •	-	-		-		_		
	அணுக்குரிச்சி	••	• •		••	••	2,105		0	1,914 14		90 15		
-25	நடுவலூர்	• •	• •	••	• •	• •	2,032	7		1,997 9 1		34 13		
26	அழிசுகுடி	• •	• •	••	• •	• •	2,116		2	1,903 7	=		11	
.27	பருக்கல்	• •	• •	••	• •	• •	2,044	13	1	•	l0	67 8	3	•
:28	வடகடல்		• •	• •	• •		1,933	14	7	1,667 13	5 2	66 .0	11	
29	ஆ குச்ச ல ூர்	• •	••	••		••	1,102	7	11	958 1 4	0 1	43 9	11	
	நாச்சியார்பே ட் டை						1,131	11	3	1,008 6	7 1	23 4	8	
	<i>கார்</i> குடி						3,188	3	0	2,903 5	9 2	84 13	3	
	காரைக்காட்டான்குர்	R#81				••	2,679	11 :	10	2,654 11]	10	25 0	0	
							9,775		4	8,254 11	9 1,5	21 2	7	
	–	••					1,790			1,574 7	· ·	14 5	9	
	மனகெதி	••	• •		••	••	3,265		2				11	
	வெண்மாங்குண் பா	ear	••		• •	••	-	_	Õ	•			8	
	த. சோழங்குரிச்சி	• •	••	••	• •	••	4,425	5		3,668 1		57 3	_	
	நல்லணம்	••	• •	••	• •	••	1,021			873 13		47 15	5	
	நாயகனேப்பிரியான்	_	••	• •	• •	••	6,029		4	5,621 3		08 10	1	
.39	காடுவெட்டாங்குரிச்சி	a	••	• •	• •	• •	2,520	9	6	2,189 3	6 3	31 6	0	
· 4 0	பிலிச்சிக்குழி	••	• •	••	• •	. •	1,475	3	2	1,392 1	9	83 1	5	
· 41	காங்கயங்குரிச்சி			••	• •		1,476	8 1	11	1,364 9	7 1	11 15	4	
	ஒ க்கந <i>த் த</i> ம்	••	••	••.			855	6	9	<i>1</i> 99 <i>7</i>	4	55 15	5	
43	ஆனந்தவாடி						3,475	11	2	3,210 7	8 2	65 3	6	
	உஞ்சினி					.,	3,946	0	8	3,599 12	4 3	46 4	4	
	திளிமங்கலம்			••	••	••	1,528			-		81 15	0	
46	வான ரக்குரிச்சி	••		••	• •	••	1,273	8		1,116 5		57 3	8	
	பாகையைக்குடி			••	••	••	1,895		5	1,734 9		61 6	1	
47		••	• •				1,928		2	1,570 3		38 9	1	
-48	இ ழராயம்புரம்	• •	••	••	••	••	1,920 340		9	-		39 7	3	
49	விண்ணங்குரிச்சி	• •	••	• •	••	••								
.50	இரும்பிலிக்குறிச்சி	• •	••	• •	• •	••	4,273		9	3,739 5		34 10	7	
.51		••	• •	••	• •	••	862		8	711 1		51 13	7	
	இகயூர்	••	••	••	••	••	4,302	5	9	3,309 10		92 11	7	
53	வாரியங்கரவல்	• •	••	••	• •	• •	3,519	7	6	2,993 10 1	10 5	25 12	8	
.54	பு துக் குடி		••	• •	• •	••	2,972	9	6	2,558 8	6 3	84 1	0	
5 5	தேவனூர்	• •	••	••	• •	. •	3,656	7	6	3,106 6	7 5	50 0	11	
	மேலூர்						5,164	0	8	3,902 6	11 1,2	61 9	9	
	- <i></i> கமுமங்கலம்						2,338	7	1	1,378 8	5 9	59 14	8	
	நாகல்குழி		• •				2,296		6	1,657 6		39 4	4	
					••	••	9,045	1	9	8,109 7		35 10	9	
59		••	••	• •			3,479	5	4	3,293 7		05 13	7	
-60	· -	• •	••	• •	• •	••		4	8	•	-			
61	• . •	• •	••	••	••	••	3,277			2,575 5		97 15	3	
	•	••	••	••	• •	••	4,474	6	6	3,655 5			10	
63		• •	••	••	• •	••	1,820		2	1,656 6		64 4	8	
	மருதூர்	• •	• •	••	• •	••	4,641	9	5	3,885 13 1		55 11	6	
∙65	இழ மா ளிகை	••	••	••	••.	••	4,586			4,481 6		04 13	_3	
				மொத்	தம்	••	1,92,841	1	9 1	64,869 13	4 27,9	71 4		

Udayarpalayam Zamin]

_ உடையார்பாளேயம் சமஸ்தானம் திராமங்களின் 1345-ம் பசலி திராமவாரி பேரீஜ் வசூல் பாக்கி ஸ்டேட்மென்ட்—

€ ₩	<u> «СГ</u> ОПО <u>ем</u> С—	0.		_		(A. 1844	a.m.di	
	நெம்ப	ரும், 80	யமமுட	D.		பேர்ஜ்.	வகுல்.	பாக்கி.
	a an water a family					ரூ.அ.பை. 8,261 4 4	ரூ.அ.பை. 7,396 0 0	ത്ര.എ.ചെ. 365 4 4
_	உடையார்பானேயம்	••	••	••	••	3,389 14 6	2,733 2 8	656 11 10
2	இடையார்	••	••	••	••	2,680 6 2	1,931 3 7	782 2 7
3	இளமங்க லம் கூர் சல்	••	••	•• ••	••	1,114 10 8	848 0 1	266 10 7
4	எந்தல்	• •	• •	**	••	• ¶87 12 11	175 0 3	12 12 8
Ð	துங்கான் சுச்பெடுபாரைன்	• •	••	••	• •	1,776 0 8	1,503 12 7	272 4 1
6	கச்சிப்பெருமாள்	• •	••	• • • • •	••	920 0 5	•	189 2 4
7	துளாரங்குரிச்சி	• •	••	••	••	2,003 8 5		849 14 11
8	சூரியமணல்	••	••	••	••	2,793 4 0	2,155 9 1	637 10 11
9	கரடிகுளம்	••	• •	••	• • •	6,414 7 8		1,418 6 8
	பரனம்	••	••		• • •	1,421 5 1	1,213 10 8	207 10 5
11	செதலவா டி கீரைக்கள்	••	••	••	••	2,212 9 6		2,258 4 11
	வீராக்கன் பெலாக்குரிச்சி	••	• •	••	••	2,686 6 8		365 10 2
13 14	- · · · · ·	emub.			••	6,339 9 0	5,615 5 7	724 3 5
						2,501 15 11	2,212 0 4	289 15 7
15	அங்கராய நல்லூர் கே அது சூர்களும்	••	••	••	• •	5,965 10 5	3,788 8 1	2,177 2 4
16	தேவாமங்களம்		• •	••	••	2,906 15 3	2,646 2 1	260 13 2
17	பொர்பகுஞ்சநல்லூ		• •	••	• •	1,980 5 4	*	
18	அணக்குட ம் சோன்கும்	• •	• •	••	• •	2.738 13 5		
19	கோடங்கு டி	••	••	•• ••	••	751 4 11		
20	மூர் த் தியான் தொக்கவனி	••	••	••	••	1,728 12 7		
21	சிந்தாமணி கர் சமல்லி	••	••	••	••	4,416 8 2		52 11 3
22 23	சுத் தமல்லி அனுக்குறிச்சி	••	••	••	••	2,198 3 7	1,976 2 3	845 11 9 222 1 4
24		••	• •	••	••	2,067 6 2		222 1 4 60 11 6
25	நடுவலூர் உத்திரக்குடி	••	••	••	• •	2,259 10 0	_,	253 0 10
	0	••	••	••	••	2,097 5 9	_,	245 14 1
27		••	••		••	2,068 8 0	1,938 10 7	179 13 5
	வடகடல்	••	••		• • • • • • • • • • • • • • • • • • • •	2,097 4 9		156 2 1
29	ஆகுச்சனூர்					1,229 14 2	•	190 15 5
30	நாச்சியார்பேட்டை	••			• •	1,174 7 1		114 10 9
31	கார்குடி	••				3,167 3 9	2,774 10 1	192 9 8
32	காரைக்காட்டான்குரி		••			2,624 9 3	2,616 0 6	48 8 9
33	தத்தனூர்					9,785 6 11	8,631 9 10	1,553 13 1
34	மனக்டு					1,881 1 11	1,740 10 4	140 7 7
35	வென்பான்கு ண்டா	क्षा				3,463 5 4	3,386 1 1	77 4 3
36	த, சோழங்குரிச்சி					4,572 1 5	3,666 7 4	905 10 1
37	நல்லண ம்					1,032 0 4	967 9 8	64 6 8
38	நாயக னேப்பிரியான்					6,041 14 4	5,077 14 11	963 15 5
39	காடுவெட்டா ன்கு ரிச்	ନ				2,592 4 6	2,174 13 0	417 7 6
40	பிலிச்சக்குழி				• •	1,496 14 3	1,425 2 5	71 11 10
41	காங்கயக்குரிச்சி	••		••		1,468 14 3	1,333 14 3	135 0 0
42	<i>ஒக்க ந</i> ுத் தம்		• •	••	• •	889 14 11	807 0 5	72 14 6
43	ஆனர். தவா டி	• •	• •		• •	3,376 9 4	3,028 10 0	347 15 4
44	உ⊛ைசினி	• •	• •		• •	4,226 0 5	3,741 8 5	484 8 0
45	சிளி மங்கலம்	• •	• •	• • • • •	• •	1,593 8 4	1,389 10 4	203 14 0
46	வா <i>வாக்கு</i> ரிச்சி	• •	• •		••	1,259 4 7	1,139 14 4	119 6 3
47	பாகயைக்கு டி	••	• •	••	• •	1,893 0 11	1,692 15 4	200 1 7
48	இ ழுசாயபுச ம்	• •	• •	••	• •	1,950 9 11	1,227 8 4	223 1 7
49	விண்ணங்குரிச்சி	• •	• •	••	••	369 6 6	340 12 7	28 9 11
50	இரும்பிலிக்கு ரிச்சி -	• •	• •	••	• •	4,215 15 8	3,697 2 3	518 13 5
51	ஆ. சோழங்குரிச்சி	• •	••	••	••	842 10 8	697 1 0	145 9 8
52	இகயூர்	••	• •	••	• •	4,563 4 10	3,384 15 0	1,178 5 10
53	வாரியங்காவ ல்	• •	••	••	••	3,565 13 5	2,915 11 9	650 1 8
54	ர்வு∉இர் ∵்		• •	•• ••	••	3,059 14 0	2,542 4 10	517 9 2
			• •	••	• • •	3,769 12 2	2,991 1 5	805 10 9
56	•		• •	••	••	5,015 13 0 2,399 0 1	4,370 1 8	645 11 4
57	•		• •	••	••		1,852 11 2	546 4 11
58			• •	••	••		1,775 11 5	728 9 8
59 80			• •		••	9,234 1 9 3,666 6 11	8,318 3 8	915 14 1
60 61	, •		• •	•• •	• •	3,191 4 6	3,480 3 5 2,445 14 11	186 3 6
62			• •		••	4,722 14 6	4,331 10 5	745 5 7 391 4 1
	**************************************		••		•••	2,048 13 0	1,879 1 5	169 11 7
64			••		••	4,949 14 7	4,258 9 7	691 5 0
	G		••		••	4,908 14 2	4,625 11 10	283 2 4
	-			மொத்தம்		1,97,257 7 0	1,69,011 1 2	28,246 5 10
								

TABLE OF RATES PREVAILING IN THE UDAYARPALAYAM ZAMINDARI.

உடையார்பாளேயம் திராமத்தின் தீர்வை.

உள்குடி, மணல், நெல்லு, வங்காயம், மல்லி காணி 1-க்கு தீர்வை பேட்								. ன ப்.
உள்குடி, மணல், கம்பு முதல் கொள்ளு வரைக்கும் காணி 1-க்கு தீர்வை	. 0	• •	••	••	• •	6	9	
பிறக்குடி, மணல், நெல்லு, வக்காயம், மல்லி காணி 1-க்கு தீர்வை ரேப்		• •	• •	••	• •	3	8	
			• • •	• •	• •	5	D	
பிறக்குடி, மணல், கம்பு முதல் கொள்ளு வரை காணி 1-க்கு தீர்வை ரே	L		- •	• •	• •	2		•
கவுல், மணல், நெல்லு, வங்காயம், மல்லி காணி 1-க்கு தீர்வை ரேட்	• •	• •	• •	• •		4	0	0
கவுல், மணல், கம்பு முதல் கொன்னு வரை காணி 1-க்கு தீர்வை ரேட்		• •	• •	• •		2	3	0
பிறவிடை மகாஜனம் நெல்லு காணி 1-க்கு தீர்வை ரேட்	• •	• •				4	0	0
வாழை, புகையில், கத்தரி, மிளகாய் மற்ற இராமங்கள் ஒப்பந்த ம் தீர்ன	வை தாக்	கல் செ	ய்துடுகர	ரவ் ளுகி	DøJ.			
கமுமங்கல்ம் தொமம்								
உள்குடி, மணல், வாழை, புகையில், முதல் கொள்ளு வரைக்கும் கான	ரி 1-க்கு	தர்வை	ı GaL			4	13	0-
பிறக்குடி, மணல், வாழை, புகையிலே முதல் கொள்ளு வரைக்கும் கான						3	9	
பூ ர்த் தியான் திராமத் தில் சுமார் 10 காணிக்குட்பட்ட விஸ் தீ ர்ணத் த ர் கும்		_				•	-	•
Carry Ones of read 1 day						q	15	5
அரை தாவை பந்பலு காடை 1-க்கு அரைத் தீர்வை கம்பு, ராசி வகையரு, காணி 1-க்கு தீர்வை ரேட்	••	• •	••	• •	••	3	2	
அரைத் தீர்வை வரகு, சோளம் வகையரு, காணி 1-க்கு தீர்வை ரேட	•	••	• •	••	• •	-		
		• •	• •	• •	• •	2	6	1
அரைத் தீர்வை வரகு, சோளம் வகையரு, காணி 1-க்கு தீர்வை ரே.		• •	• •	• •	••	1	9	4 🛊
கால் தீர்வை மகாஜனம் கட்டு குத்தகை காணி 1-க்கு தீர்வை ரேட்	• •	• •	• •	• •	• •	0	14	0
மேல்கண்ட விஸ்தீரணத்தைத் தவிர மற்ற நிலங்களுக்கு மற்ற கிராமங்க	ள் விதித	0 جويان	ரட்—					
மற்ற 62 இராமங்களின் தீர்வை (•						
உள்குடி கரிசல், கரும்பு காணி 1-க்கு						14	4	5
உள்குடி, மணல், கரும்பு காணி 1-க்கு				• •	• •			
							11	
	••	• •	••	• •	• •		15	1
பிறக்குடி மணல், கரும்பு காணி 1-க்கு	••	••	••	••	• • •			
கவுல் கரிசல், கரும்பு காணி 1-க்கு	• •	••	• •	• •	• •	8		8
கவுல் மணல், கரும்பு காணி 1-க்கு	•••	••			• •	6	11	8
உள்குடி கரிசல், மணல், வாழை, புகையிரீல பூண்டு, சர்க்கரைவெள்ள 1-க்கு	t, & ⊕ ZG0 		துகளை, ழூ	⊗ #, 4	en essi	12	11	0.
உள்குடி கரிசல் மணல், கத்தரி, மினகாய், உள்குடி கரிசல் நெல்லு, (www. G	ender.	ക്കിം		^-		•
யரு, பிறக்குடி கரிசல் மணல், வாழை, புகையில் வ கைய ரு, காணி இ			י פקפע ויוסיו		nenæ	9	8	3
உள்குடி மணல், நெல்லு, வெங்காயம், கொத்தமல்லி, உள்குடி கரிசல்		மாடு. ⊿	அட எெ	ir 605. 📣				
காணி 1-க்கு				·		7	14	10
கவுல் கரிசல் மணல், வாழை, புகையிலே, பூண்டு வகையரா, பிறக்குடி	கரிசல்	மனால்,	கத்தளி	, மினை	எம்,			
பிறக்குடி கரிசல், நெல்லு, வெங்காயம், மல்லி; வகையரு, காணி 1-	க் கு		• •	• •	• •	7	2	71
உள்குடி மணல், கம்பு, ராசி, ஆடி என்று, நிலக்கடில், அவுரி வகையேறு	, உள்கு	ு கருச	ல் வரகு	5, C 5-11	ளம்,		_	_
போ எள்ளு, பருத்தி, ஆமணக்கு, சாமை வகையரு, காணி 1-க்கு	• •	• •	• •		• •	6	5	6
பிறக்குடி கரிசல் கம்பு, ராகி வகையரு, பிறக்குடி மணல் நெல்லு, வெங்					5	5	15	44.
கவுல் காரிசல் மணல், கத்தாி, மினகாய், கவுல் காரிசல் நெல்லு, வெங்காய					• •	5	5	9
உள்குடி மணல், வரகு, சோளம் வகையரு, கரிசல் வரகு, சோளம் வல எள்ளு வகையரு, காணி 1-க்கு		ம ண ல் 		σπ & ,	<u>க</u> ிர்	4	12	14.
கவுல் கரிசல், கம்பு, ராகி வகையரு, கவுல மணல், நெல்லு, வெங்காயம்				æs.		4	7	9
கவுல் கரிசல் வரகு, சோளம் வகையரு, மணல், வரகு, சோளம் வகை		-	மணல்	_	a a 🗟			
·					• • •	3	9	y
உள்குடி கரிசல் மணல், கொள்ளு, பயறு, படர்பயறு, காராமணி வகையமு	ற, காண					3	2	9
கவுல் மணல், வரகு, சோளம் வகையரு, காணி 1-க்கு	_	٠. ٠				2	11	9
பிறக்குடி கரிசல், மணல், கொள்ளு, பயறு வகையரு, காணி 1-க்கு							6	
கவுல் கரிசல் மணல், கொள்ளு, பயறு வகையரு, காணி 1-க்கு								104

உடையார்பாணமம் இடையார், பிலாக்குரிச்சி, மூர்த்தியான், சிந்தாமணி, சுத்தமல்லி, அழிசுகுடி, பருக்கல், நாச்சியார் பேட்டை, தத்தனூர், த. சோழங்குரிச்சி, பிலிச்சிக்குழி, ஒக்கநத்தம், ஆனந்தவாடி, உஞ்சினி, சிளிமங்கலம், இலயூர், கழுமங்கலம் இந்த சிராமங்களில் சொற்ப பாக நிலங்களுக்கு காணி 1-க்கு ரூ. 4-8-0, ரூ. 3-8-0, ரூ. 3, ரூ. 2-13-0, ரூ. 2-10-6, ரூ. 2, ரூ. 1-14-4, ரூ. 1-10-0, ரூ. 1-9-0, ரூ. 1-8-0, ரூ. 0-14-0 வீதம் எந்த பயிரிட்டாலும் கட்டுக்குத்தையாக இர்மை வறபட்டிருக்கிறது. பெரும்பாலும் ஐமீனில் காணி 1-க்கு ரூ. 4-7-9, ரூ. 3-9-9, ரூ. 2-11-9 தீர்வை வறபட்டுள்ள கவுல் மணல். நெல்லு, கடலே, வரகு, பயிர்கள் எராளமாக சாகுபடியாக வருகிறது. அதற்குமேல் ஜாஸ்தி தீர்வையுள்ள சாகுபடிகள் சொற்பம். ஐமீன் பூரா சாகுபடி விஸ்தீரணத்துக்கு ஆவரேல் தீர்வை விகிதம் பார்த்தால் ஏக்கச் 1-க்கு தீர்கை கு. 2-11-0.

Supplemental.

I have purchased on 12th May 1923, the entire Isthimira village of Ariyalur with all its appurtenances, and with the sole proprietary zamin rights of all kinds including easements, etc., and absolute powers of alienation. I have similarly purchased on October 1925 the village of Thowthayeekulam and Ramalingapuram and on 26th August 1936 Seetharamapuram. All these villages were comprised in the Ariyalur zamin.

I may state in all confidence that Ariyalur is also one of the oldest zamindaris coexistent with my estate of Udayarpalayam about which I have dealt with sufficiently and separately in my answers to the general questionnaire and particularly in reply to your confidential communication quoted above.

1. The following factors have been taken into account, as far as I am able to gather, in determining the rates of rent in the four villages cited above:—

The first—is the nature of occupation of the soil by the ryot or of his admission thereto for cultivation. The terms Ulkudi, Pirakkudi, Kowl Pirakkudi, Pannaikudi, Pannaikudi, Pannaikudi, Pannaikowl and Kawal have been adopted regarding the nature of occupation or admission by the landholder. While all the above classifications obtain in Ariyalur village, Ramalingapuram has the first three classifications only and Thowthayeekulam and Seetharamapuram have only the Pirakkudi and Cowlepirakkudi classifications. A statement to illustrate the above with the occupied extent under each classification is annexed for reference. The dry lands in each of the villages above mentioned are again classified under each major items as Blackloam and Sand.

Pannaikudi, Pannaikowl and Kawal classifications prevail only in respect of nanja (wet) lands in Ariyalur village and their corresponding extents are only 29—14, 11—3—6 and 3—6—6 cawnies. The major extent of lands in Ariyalur, Ramalingapuram and Thowthayeekulam villages comes under Pirakkudi, while that of the lands of Seetharamapuram comes under Cowlepirakkudi. Ulkudi rates are the highest; but they are of so negligible an extent that requires no special notice. The percentage of lands in Ariyalur under Pirakkudi is 25 and under "Fixed rate" which is described below 61.5 per cent. The extent under other classifications is very small with Ulkudi estimated as only 6 per cent. Similarly in Ramalingapuram, Pirakkudi 48 per cent, "Fixed rate" 38 per cent; in Thowthayeekulam, Pirakkudi 32 per cent and "Fixed rate" 63.5 per cent; and in Seetharamapuram, Cowlepirakkudi 60 per cent and "Fixed rate" 31 per cent. The majority of holdings under these heads works out an average rate of Rs. 3 to Rs. 4-8-0 per cawnie.

The second—the nature of the soil.—Dry lands in all the villages are again classified as "Blackloam" and "Sand." Sand variety assessed at a lower rate than Blackloam.

The third—the classification of land again as "wet" and "dry." Wet lands are very small in extent being only 49—4—0 cawnies in Ariyalur and 6—4—0 cawnies in Ramalingapuram. There are no wet lands in the other two villages.

The fourth—besides these what is called "kattukuthagai" or "fixed rates" of assessment are obtainable in the majority of holdings in Ariyalur village. These rates depend neither on the major classifications above referred to nor on the kinds of crops raised, though they vary from 8 annas to Rs. 12 according as the lands are wet or dry, blackloam or sand.

The unit of extent is given as cawnie which is equivalent to 1.32 cents.

The rent is not being paid in kind and the existing money rate appear to have been in vogue for a very long time.

Tables of rates—general for all villages—and also in respect of each village under different rates are appended.

- 2. No additional levy of any kind.
- 3. Ariyalur has 36 tanks, Thowthayeekulam one tank and Ramalingapuram one tank. There are no tanks in Seetharamapuram. The irrigation tanks in Ariyalur are—(1) Arasunilayittan, (2) Kurunjan eri and (3) Sitheri.

The first two tanks are in good condition and I have spent a sum of Rs. 2,181-2-3 on them from time to time since my purchase. The main drinking water-supply tank for Arivalur is "Settikulam" for the repairs of which and for its maintenance, I have spent Rs. 3,835-2-7 so far. I am also incurring a recurring expenditure of Rs. 155 annually for its upkeep. I have an idea of constructing an outlet to the tank and I am having necessary data and estimates prepared by my overseer.

The irrigation tank, Sitheri, in Ariyalur is out of repair, now, having been silted up, long before my purchase. I have spent Rs. 555-8-0 on it and would have attended to its repairs had not the repairs of Chettikulam—the main source of drinking water-

supply—claimed my attention in 1935-36 with the result that I had to incur an expenditure of Rs. 3,000 nearly to put it in order. I am however taking steps to restore the Sitheri tank also as early as possible.

A sum of Rs. 694-5-0 has been spent on other tanks in Ariyalur which are in good condition.

The tanks in Thowthayeekulam and Ramalingapuram are rain-fed tanks and are in order. The Samudram eri, the Thamaraikulam and the Vijayasamudram, having been silted with no hope of restoration, the beds have been thrown open for cultivation by my predecessors-in-title. The beds of Thamaraikulam and Vijayasamudram measuring about 5 cawnies were assigned for cultivation and included in the holdings. The Samudram eri bed measuring about 32 cawnies are let out annually for temporary cultivation. The conditions of these tanks were such when I purchased the village in 1923.

- 4. About 5 cawnies in Ariyalur village have been assigned on patta in Ariyalur village and about 2½ cawnies in Thowthayeekulam village since I have purchased the villages.
- 5. The following registers and accounts are maintained. I have had from 1926 a retired Deputy Tahsildar as my manager whose duty it has been to look to the proper maintenance of these registers and accounts:—

The Adangal—showing the holdings, their extents and their assessments.

The cultivation accounts—indicating the different kinds of crops raised on each holding.

The chittah—showing the holding with the description of crops raised and their computed rent.

Pattaberish—showing the excess or deficiency of extents in holdings.

Pattas and muchilikas—showing the holdings and rent for the fasli.

Demand, collection and balance.

Day-book.

Rent receipt books.

Cash chittah.

Deposit register.

(Nos. 1 to 5 prepared with the aid of karnam and the rest are prepared and maintained in office.)

The expenses incurred in instituting suits, execution of decrees, in distress proceedings, etc., incidental to the estate management and collection of rent are set out in the accounts. The office is supervised and controlled by the manager aforesaid who has a power-of-attorney from me authorizing him to appear and act for me in courts and public offices.

- 6. Accounts for faslis 1344 and 1345 are herewith annexed. I have to pay the land-cess both for the melvaram and kudivaram in advance and collect the portion leviable on the kudivaram along with the rent. When the rent falls in arrears, the portion of the land-cess due on rent and which has already been paid by me to the Government, remains unrecovered from the ryots. The ryots have also to pay the amount of money spent for each fasli for recovery of dues by decrees and execution proceedings. This is not exhibited in the statements.
 - 7. The cases of the kind are very rare and none have been brought to notice so far.
 - 8. There are no such cases here.
 - 9. No forests reserved or unreserved in these four villages.
- 10. The extent of private lands in Ariyalur village is about 17 cawnies which are very old and were held previously by the other proprietors, and which are now in my possession by purchase.
- 11. From November 1936, I have been surveying the Ariyalur and other three villages, and I have employed a deputy surveyor and a competent surveyor for the purpose. The cost incurred so far is Rs. 1,370-7-4. I believe the survey of the Ariyalur village will be finished by June 1938.

உடையார்பாளியை**ம் கூடி அ**ரியலூர் சமஸ்தானஞ் சேர்ந்த அரியலூர், தவுத்தாயிகுளம், இராமலி ங்கபுரம், சீத்தாராமபுரம் இராமங்களின் குடிவோரி கோஷ்பாரா.

	0-1-1-1-1-1-1-1-1-1-1-1-1-1-1-1-1-1-1-1				2.6	ires.	ιλ .					ß,	D&(5 14∙				65	சில்பூ	ற க்குடி.			
	நெ ம்ப ரும், விபர மும்.	Ţ	விஸ்	हुं है क	எம்.		Bit	ഞച	$\overline{}$	കിസ	தர் எ	எம்.		Stre	വെ.	_	லிஸ்த	ां लग	ம்.	திர்ன	a).	~	\$27.
	(1)		(2)			1	(3)			(4)			(5)			(6)		(7)		(8)
			47	\$ 51			6 5.	sı.	വെ.	•	145h			. 15	si.	അப.		i de	r.	e 5.	øį.	பை.	,
1	ejuleh		11	1	0		92	0	6	284	11	0		1,496	15	3	162	11	41	588	5	8	
	பண்ணேகுடி					-							Ţ.				29	14	0	157	11	8	
	பவர்கள் உவல்										٠.						11		6	57	8	1	
	கட்டு குத்தகை			٠.				• •			• •				• •		571	12	1	2,004	7	9	
•	<i>மொத்த</i> ம்		11	1	0	_	92	0	6	284	11	0		1,49	3 15	3	775	9	0	2,808	1	0	

Statement showing the description of lands with the prevailing classification of soil of Ariyalur Zamindari villages.

Serial number	Name of village.	Description.		υ	lkud	li.	Pira	kud	ii.		owl aku		Panna; kudi.		Pannai eowl.		K	wal.		Fix rat	ea.		1	ota	1.	3	Rema	rks.
1.	Ariyalur	Nanja lands Karusal Dry	• •		7	3	59 81		9 41	14 17	0 7 1	7 <u>1</u> 101.	29 14	0	11 3	6	1 2		2	75 1 272			191 377	8 : 9	101 11	<i>Gran</i> Ulkud _i	d tota	RS. A.
	•	Manal	••	0	4	9	9	11	6	1	13	9			••					24	4	8	36	2	6	Pirakudi	• •	* 11 1 284 11
		Total	٠.,	4	12	0	150	6	71	33	в	3	29 14	0	11 3	6.	3	6 6		372	3	7 <u>‡</u>	605	4	6	Cowl piraku Pannaikudi		162 11 29 14
2	Ramalingapuram.	Nanja Karusal Dry—	::	5	11	0.	17 19	4 12			9 12	0								28	6.7	 7‡	30 54	8		Pannai cowl Cawal Fixed rate	••	11 3 3 6 568 5
		Manal		0	10	0	35	5	9	7	10	9	••		••					21	4	3	64	14	9	Grand total		1,070 1
•	•	Total		6	5	0	72	6	0	21	0	3	••	_					_	49	10		149	7	0		•	
8	Thawthaikulam.	Nanja Karisal Dry—	e>e			_		12		0	2	0	• •		• •				_	0 17		6 0	3 26	15 2	9			
24 4		Manal	••		• •		34	14	9	б	5	6			••					74	5	3	114	9	6			
Ĵ		Total				_	46	14	9 -	5	7	8		_						92	5	9	144	12	0			
4	Seetharampuram.	Nanja Karisal				_	1	4	9	9	10	71	• •				•		_	•••		_	10		41			
		Dry— Manal			.:		(13	10	₂ 0	93	2	9							:	54	1	41	160	14	11			
		Total	* • • · · · · · · · · · · · · · · · · ·			_	14	14		102	_									54	1	41	171	13	6			

உடையார்பாளேய**ம், அரியலூர் சமஸ்தானஞ் ்சர்ந்த அ**ரிய**லூ**ர் வகையரா இராமங்களின் குடிவ**ரா.** பயிர்வாரி **தீர்வை ரேட்டு** விபரங்கள் ஜாபிதா.

1 நகுகை . உள்குடி	ாணி -ச்கு வை	1-க்கு திர்வை.	е рап.
1 நகுகை உள்ளுடி வந்தது, கம்போடியா பருத்தி. 12 2 நகுகை இருக்கு இருக்கு வருக்கு	(5)	(5)	(6)
1 நகுகை உள்ளுடி வந்தது, கம்போடியா பருத்தி. 12 2 நகுகை இருக்கு இருக்கு வருக்கு	.ee.	5. a. a.	
புக்கை கரிசல் உள்குடி குந். இ. கம்போடியா பருத். இ. 9 1 புக்கை கரிசல் உள்குடி கம்படி, எரி. கட்கே 7 1 நக்கை உள்குடி வரகு, சோனம் கம்பு, எரி. கட்கே 6 வடி பிறக்குடி கம்படி, எரி. கட்கே 6 வடி மிறக்குடி கம்படி, எரி. கட்கே 6 நக்கை உள்குடி கம்படி, எரி. கட்கே 6 பக்கை, மணல் உள்குடி கம்படி, எரி. கட்கே 6 பக்கை, மணல் மிறக்குடி வரகு, சோனம் 6 பக்கை, மணல் பிறக்குடி வரகு, சோனம் 6 பக்கை, மணல் மிறக்குடி வரகு, சோனம் 6 பக்கை, மணல் மிறக்குடி கம்படி, எரி. கட்கே 6 பக்கை, மணல் உள்குடி கொள்ளு 6 பக்கை, மணல் உள்குடி கொள்ளு 6 பக்கை, மணல் உள்குடி கொள்ளு 6 பக்குமை, கரிசல் கன்குடி வரகு, சோனம் 6 நக்கை மிறக்குடி வரகு, சோனம் 6 நக்கை மிறக்குடி வரகு, சோனம் 6 பக்குமை, மணல் கவுல் பிறக்குடி வரகு, சோனம் 6 பக்கை, மணல் கவுல் பிறக்குடி வரகு, சோனம் 6 பக்குகை, மணல் கவுல் பிறக்குடி கொள்ளு 6 பக்கை, மணல் கவுல் பிறக்குடி வரகு, சோனம் 6 பக்கமார் 572 காணிகளுக்கு ஏற்பட்டிருக்குதை இர்வை நிலங்களில் காலல் நிலங்கள் காலன் நிலங்கள் காலன் நிலங்கள் காலன் நிலங்கள் மடி மண்கள் காலன் நிலங்கள் காலன் நிலங்கள் காலன் நிலங்கள் காலன் நிலங்கள் காலன் நிலங்கள் மடி மன் காலன் நிலங்கள் காலன் நிலம் என்கள் காலன் நிலங்கள் காலன் நிலம் என்கள் காலன் நிலம் என்கள் திலங்கள் காலன் நிலம் என்கள் காலன் நிலங்கள் காலன் நிலங்கள் காலன் நிலம் காலக்கள்		12 12 0	அரியதூர் வகை, நான்கு சோர் களுக்கும் பட்ட தீர்வை,
புஞ்சை கரிசல் உள்குடி. கம்பு, எரி. கட்ண் 7 \$ முஞ்சை	•	9 9 2	
\$ புஞ்சை, கரிசல் உள்குடி. கம்பு, எாகி, கட்டூவ 7 \$ நஞ்சை	•	3 4 2	- vag
4 நஞ்சை . உன்குடி . வரகு, சோனம்	15	7 15 9	€ a
் பிறக்குடி கவுல் பிறக்குடி கம்பு, ராதி கட்கே			
் கூர்			
பஞ்சை, மணல் உள்குடி மிறக்குடி கம்பு, சாகி, கடகே மிறக்குடி கம்பு, சாகி, கடக் மிறக்குடி வசகு, சோனம் மிறக்குடி வசகு, சோனம் மிறக்குடி வசகு, சோனம் கவ்பிறக்குடி வசகு, சோனம் கவ்பிறக்குடி வசகு, சோனம் கவ்பிறக்குடி வசகு, சோனம் கவ்பிறக்குடி கம்பு, சாகி, கடக் கவுல் மிறக்குடி கம்பு, சாகி, கடக் மிறக்குடி கடக் மிறக்குடி கம்பு, சாகி, கடக் கிரக் கவுல் மிறக்குடி கம்பு, சாகி, கடக் மிறக்குடி வசக்கு கவுல் மிறக்குடி கொன்னத் மக்கி மிறக்கள் கடல் நிலக்கள் கடக் கவுல் மிறக்குடி கொன்னத் மிறக்கள் கடல் நிலக்கள் கடில் நிலக்கள் கடக் கடில் மிறக்குடி இத்தகை திலக்களில் காவல் நிலக்கள் கடக் கடில் கிரம்பட்டிருக்கிறது.	3	7 3 6	€2¢
\$ புகுகை, கரிசல் பிறக்குடி கம்பு, ராகி, கடிய விழு கொன்ற கண்டு வணல் உன்குடி கம்பு, ராகி, கடிய விழு கோனம் கிறுக்குடி கம்பு, ராகி, கடிய கிற கடிய விழு, கோனம் கிற கடிய விழு, கோனம் கிற கடிய விழு, கடிய கிற கடிய விழு, கடிய கிற கடிய விழு, கடிய விழு கடிய விழுக்குடி கம்பு, ராகி, கடிய விழுக்குடி விழுக்குடி விழுக்குடி விழுக்குடி கடிய விழுக்குடி கடிய விழு, கேர்களம் விழுக்குடி கடிய பாகி, கடிய விழுக்குடி கடிய விழுக்குடி கடிய பிறக்குடி கடிய பாகி, கடிய விழு, கேர்களம் விழுக்குடி கடிய பாகி, கடிய விழுக்குடி கடிய பாகி, கடிய விழுக்குடி கடிய பாகி, கடிய விழுக்குடி விருக்குடி விருக்கிறது. இதன் கிறக்களில் காவல் நிலங்கள் பிருக்குடி கிரியலுரி கிராமத்திற்கு காணி 1-க்கு குத்தகை திலங்களில் காவல் நிலங்களி புகியலுரி கிராமத்திற்கு காணி 1-க்கு குத்தகை கிலங்கக்கில் பணிக்கை கடியல் காறியலும் கானி 1-க்கு குத்தகை கிலங்கக்கில் காவல் நிலங்ககை கடிய என்றும் கணை கிலங்கக்கில் பன்றிக்குடிய கானி நிலங்களில் காவல் நிலங்களுக்கு கடை கிறியலும் கடிய காலியதியின் காவல் நிலங்ககைக்கு கணி கானி நிலங்கக்கில் பன்றிக்கை கடிய என்றியன்றிக்கை கடிய என்றிக்கை கில மன்றிக்கை கடிய என்றிய காக்கில் கடிய என்றிக்கை கில மன்றிக்குடிய காக்கிய கடிய என்றிக்கைக்கில் பன்றிக்கை கில மன்றிக்கைக்கில் மன்றிக்கிய கடிய என்றிக்கிய கடிய என்றிக்கிய கடிய விருக்கிய கடிய விருக்கிய கடிய கடிய கடிய கடிய கடிய கடிய கடிய க	•	• •	
\$ புகுகை, கரிசல் பிறக்குடி கம்பு, ராகி, கடிவ இரு உள்குடி வரகு, சோனம் இரி உள்குடி கம்பு, ராகி, கடிவ இரி உள்குடி கம்பு, ராகி, கடிவ இரி முக்குடி வரகு, சோனம் இரி மிறக்குடி கம்பு, ராகி, கடிவ இரி மிறக்குடி வரகு, சோனம் இரி மிறக்குடி கம்பு, ராகி, கடிவ இரி மிறக்குடி வரகு, சோனம் இரி கடிவ மிறக்குடி வரகு, சோனம் இரி கடிவ மிறக்குடி வரகு, சோனம் இரி கடிவ மிறக்குடி வரகு, சோனம் இரி கடிவ மிறக்குடி வரகு, சோனம் இரி மிறக்குடி வரக்குடிவ கான்கு இரி கடிவ மிறக்குடி கொன்கு கடிவ மிறக்குடி வரக்கு கடிவ மிறக்குடி கொன்கு கடிவ மிறக்குடி கொன்கு கடிவ மிறக்குடி கொன்கு இரி காணி நிலம் கடிவ நிலக்களில் கடிவல் நிலக்களில் மன்கின் கடிவல் நிலக்களில் கடிவல் நிலக்களில் கடிவல் நிலக்களில் கடிவல் நிலக்களில் கடியின்கள் கடிய குறிம்களில் கடியில் திரமாகு திலக்களில் மன்கின்கள் கடிவன் குற்கு கடினை நிலம்களில் மன்கின்கள் கடிவன் குற்கு கடினை நிலம்களில் மன்கின்கள் கடிவ கன்றியிய்கின் கடியல் குறி கடின நிலக்களில் மன்கின்கள் கடிவன் கண்களில் மன்கின்கள் கடிவன் கண்களில் மன்கின்கள் கடிவன் கண்கள் கடியன் கண்களில் மன்கின்கள் கடிவன் கண்களில் மன்கின்கள் கடிவன் கண்கள் கடிவன் கண்கள் கடிவன்கள் கடிவன் கண்கள் கடிவன்கள் கடியன்கள் கடிவன்கள் கடியன்கள் கடியக்கள் கடியன்கள் கடியன்கள் கடியன்கள் கடியன்கள் கடி			
பெர்க்கர், மணல் உள்குடி வாகு, சோவம் 6 நக்கை உள்குடி கம்பு, ராரி, கட்கே			
\$ நஞ்சை . உள்குடி . கம்பு, ராகி, கடக்க			_
தேன்கு உள்குடி பொன்னு பிறக்குடி வாகு, சோனம் பிறக்குடி வாகு, சோனம் பிறக்குடி விரக், கட்கே பிறக்குடி விரக், கட்கே பிறக்குடி விரக், கட்கே பிறக்குடி விரக்குடி விரக், கட்கே பிறக்குடி விரக்குடி விரக்குடி விரக்குட்க விரக்குடி விரக்குட்க விரக்குடி விரக்குடி விரக்குடி விரக்குடி விரக்குட்க விரக்குடி விரக்குடி விரக்குடி விரக்குடி விரக்குட்க விரக்குடி விரக்குட்க விரக்குட்க விரக்குடி விரக்குட்க விரக்குடி விரக்குட்க விரக்குடி விரக்குட்க விரக்குடி விரக்குட்க விரக்குடி விரக்குட்க விரக்குடி விரக்குடி விரக்குடி விரக்குடி விரக்குடி விரக்குட்க விரக்குட்க விரக்குடி விரக்குட்க விரக்குடி விரக்குட்க விரக்குட்க விரக்குட்க விரக்குடி விரக்குட்க விரக்குடி விரக்குட்க விரக்குடி விரக்குட்க விரக்குட்க விரக்குட்க விரக்குட்க விரக்குட்க விரக்குட்க விரக்குட்க விரக்குட்க விரக்குட்க விரக்கி விரக்கி விரக்குட்க விரக்கி வ	Ð	0 0 0	€24
் இடி			
் பிறக்குடி வாகு, சோனம் திர்க்குடி கவுல் பிறக்குடி கம்பு, ராகி, கட்கே திர்க்கி கவுல் பிறக்குடி கம்பு, ராகி, கட்கே திர்க்கி கவுல் பிறக்குடி கம்பு, ராகி, கட்கே திர்க்கி கவுல் பிறக்குடி வரகு, சோனம் கவுல் பிறக்குடி வரகு, சோனம் கவுல் பிறக்குடி கம்பு, ராகி, கட்கே திர்க்கி கவுல் பிறக்குடி கம்பு, ராகி, கட்கே திர்க்கி திர்க்கி கவுல் பிறக்குடி கம்பு, ராகி, கட்கே திர்க்கி			
புஞ்சை, கரிசல் பிறக்குடி			
புகுகை, மணல் பிறக்குடி	6	5 6 7	
7 புகுசை, கரிசல் உள்குடி. கொள்ளு			
டன் பிறக்குடி வாகு, சோனம்			
டன் பிறக்குடி வாகு, சோனம்			
தன்க மணல் உள்குடி கம்பு, ராகி, கடக் இடியுக்க மணல் உள்குடி வரகு, சோளம் வரகு, சோளம் இடியிறக்குடி கம்பு, ராகி, கடக் இடியிறக்குடி கம்பு, ராகி, கடக் இடியிறக்குடி வரகு, சோளம் இடியிறக்குடி கவுல் பிறக்குடி கம்பு, ராகி, கடக் இடியிறக்குடி கவுல் பிறக்குடி வரகு, சோளம் இடியிறக்குடி வரகு, சோளம் இடியிறக்குடி வரகு, சோளம் இடியிறக்குடி கவுல் பிறக்குடி கவுல் பிறக்குடி வரகு, சோளம் இடியிறக்குடி கொள்ளு இடியிறக்குடி கொள்ளு இடியிறக்கிறது. கடியிறத்திற்கு மட்டிக்குத்தகை தீர்வை நிலங்களில் காவல் நிலங்கள் கடியிறக்கும் கடியிறக்கிறது. இடியிறக்குடி நிலங்களில் காவல் நிலங்கள் கடியிறக்கிறது. இடியிறக்கிறது இடிகள் விறுக்களில் காவல் நிலங்கள் கடியிறக்கிறதும் காணி 1-க்கு கு. 3-8-0 கீதமும் நஞ்சை நிலங்களுக்கு காணி நிலம். அரியதிரம் கிராமத்திற்கு கமார் 41 காணி நக்கை நிலங்களில் பண்கிறனம் 3-6-க் காணி நிலம்.			
புகுகை மண்ணம் உள்குடி வரகு, சோளம் கம்பு, ராகி, கட்ணே	13	4 13 0	and a
கேடி பிறக்குடி கம்பு, ராக், கடன்			•
் புக்கை, மணல் கவுல் பிறக்குடி வரகு, சோளம்			
் புக்கை, மணல் கவுல் பிறக்குடி வரகு, சோளம்			
புகுகை, மணல் கவுல் பிறக்குடி தெல்லு, கம்போடியா பருத்தி.) 9 புகுகை, கரிசல் பிறக்குடி கொள்ளு	0	4 0 9	€ag
9 புஞ்சை, கரிசல் பிறக்குடி கொள்ளு	-		
் கவுல் பிறக்குடி வாகு, சோளம்			
புஞ்சை, மணல் உள்குடி கொள்ளு			
டி பிறக்குடி வரகு, சோளம் மிறக்குடி கய்பு, ராகி, கடவே பிறக்குடி கய்பு, ராகி, கடவே பிறக்குடி கய்பு, ராகி, கடவே பிறக்குடி கய்பு, ராகி, கடவே பிறக்குடி கொள்ளு 3 11 புஞ்சை, கரிசல் கவுல் பிறக்குடி வரகு, சோளம் 2 மேடி பிறக்குடி வரகு, சோளம் 2 பிறக்குடி கொள்ளு 2 12 புஞ்சை, மணல் கவுல் பிறக்குடி கொள்ளு 2 13 கட்டுக்குத்தகை திர்வை, எந்த பயிரிட்டாலும் காணி 1-க்கு கு. 0-8-0 முதல் கு. 12 கமார் 572 காணிகளுக்கு ஏற்பட்டிருக்கிறது. 14 அரியலூர் கிராமத்திற்கு காணி 1-க்கு கு. 3-8-0 வீதமும் நஞ்சை நிலங்களுக்கு காணி நிலம். அரியலூர் குர் 9-4-0-ம் ஏற்பட்டிருக்கிறது. இதன் வின்தீர்ணம் 3-6-க் காணி நிலம்.		9 0 0	Δ.
் கவுல் பிறக்குடி கம்பு, ராகி, கடவே	•		€0eş
10 நஞ்சை கவுல் பிறக்குடி கொள்ளு			
11 புகுசை, கரிசல் கவுல் பிறக்குடி கொள்ளு			
புஞ்சை, மணல் கவுல் பிறக்குடி வரகு, சோனம்	0	3 0 6	€2aj
புஞ்சை, மணல் கவுல் பிறக்குடி வரகு, சோனம்			
் பிறக்குடி கொள்ளை	11	2 11 3	€2aş
13 புஞ்சை, மணல் கவுல் பிறக்குடி கொள்ள			
13 கட்டுக்குத்தகை திர்வை, எந்த பயிரிட்டாலும் காணி 1-க்கு ரூ. 0-8-0 முதல் ரூ. 12 சுமார் 572 காணிகளுக்கு ஏற்பட்டிருக்கிறது. 14 அரியலூர் கிராமத்திற்குமட்டில் கட்டுக்குத்தகை தீர்வை நிலங்களில் காவல் நிலங்கள் செய்குக்கிற்கு காணி 1-க்கு ரூ. 3-8-0 வீதமும் நஞ்சை நிலங்களுக்கு காணி ரூ. 9-ம், ரூ. 9-4-0-ம் ஏற்பட்டிருக்கிறது. இதன் விஸ்தீர்ணம் 3-6-6 காணி நிலம். 16 அரியலூர் கிராமத்தில் சுமார் 41 காணி நஞ்சை நிலங்களில் பண்ணே கவுல் என்றும் 1	_		
14 அரியலூர் போமத்திற்குமட்டில் கட்டுக்குத்தகை இர்வை நிலங்களில் காவல் நிலங்கள் ச புஞ்சை நிலத்திற்கு காணி 1-க்கு கு. 3-8-0 வீதமும் நஞ்சை நிலங்களுக்கு காணி கு. 9-ம், கு. 9-4-0-ம் ஏற்பட்டிருக்கிறது. இதன் வின்தீர்ணம் 3-6-6 காணி நிலம். 15 அரியலூர் போமத்தில் சுமார் 41 காணி நஞ்சை நிலங்களில் பண்ணே கவுல் என்றும் 1		3 0 4 12 வரை	
புஞ்சை நிலத்திற்கு காணி 1-க்கு ரூ. 3-8-0 வீதமும் நஞ்சை நிலங்களுக்கு காணி ரூ. 9-ம், ரூ. 9-4-0-ம் ஏற்பட்டிருக்கிறது. இதன் விஸ்தீர்ணம் 3-6-6 காணி நிலம். 15 அரியலூர் கிராமத்தில் சுமார் 41 காணி நஞ்சை நிலங்களில் பண்ணே கவுல் என்றும் !	76it A	7	b 🗪
15 அரியஹார் சிராமத்தில் சுமார் 41 காணி நஞ்சை நிலங்களில் பண்ணே கவுல் என்றும் (1-4	कारी 1-क	3
கும் தன்றும் இரண்டுவிதுறான குழுவயானர் கன்றும் உள்ள பயிக்கக்கொள் கே	් රේක ව	മ പഞ്ഞ്മ	7
)	iteneu eri	b
பட்டிருக்கிறது. பயிர்வாரி விபரம் இதனடியில் குரித்திருக்கிறது :		•	
நஞ்சை பண்ணே கவுல நெல்லு, கம்போடியாபருத்தி. 🔪 🧳	7	7 7 ()
டு பண்ணே குடி			
16 நஞ்சை பண்ணே கவுல் கம்பு, ராகி, கட்டே			
17 வெ பண்ணோகும்	-	5 8 0	
19 ஷெ பண்ணே குடி வரகு, பசாளம்	3	4 8 0	•

உடையார்பாளேயம், அரியலூர் சமஸ்தானஞ் செர்ந்த அரியலூர், தவுத்தாயிகுளம், இராமலிங்கபுரம், சீத்தாராமபுரம் கிராமங்களின் எரி, குளம், குட்டை வகையராக்களுக்கு சிலவு செய்த விவரக் கணக்கு.

தெம்பரும் (விபரமு	ம்.		சங்கியை.	ଶ୍ରୀ ନିଶ୍ୱର କ୍ରୟ			⇔ σπ.
					65	ej.	mu.	•
1 பாசன் ஏர்	••	••	••	5	2,181	2	3	1924-ம்னு முதல் சினவு செய்திருக்கிறது.
2 குடிதண்ணிர் எரி		••	••	3	3,835	2	7	1928-ம்ஸ்) முதல் சிலவு செய்றிருக்கிறது.
3 மற்ற எரிகள்	••	••	••	30	694	5	1	1923-ம்ஸி முதல் சிலவு செய்திருக்கிறது.
							_	
	Qua	த்தம்	••	38	6,710	9	11	

_ உடையார்பாளோய**ம், அ**ரிய**லூ**ர் சமஸ்தானஞ் சேர்ந்த அரியலூர், தவுத்தாயிகு**ளம்,** இராமலிங்கபுரம், சீத்தாராமபுரம் கிராமங்களின் 1342-ம் பசலி முதல் 1345-ம் பசலி டி.சி.பி. கணக்கு.

விசை நெம்பரும்,	ழைவாரை	b.	பசவி.		செலுத்த வேண்டிய பாகுதி,	குடிகள் செலுத்த வேண்டிய செல்.	சமஸ் தொனத்தில் செல்தத வேண்டிய செஸ்.	சமுஸ் தானத்தில் தாலூக்கா வுக்கு செலுத்திய செல்.	ஷ∎ா.
					கு.அ. பை.	ஞ். அ. பை.	ரு. அ. பை.	ரு. அ. பை.	
1 அரியலூர்			1342		824 11 0	45 1 9	45 1 9	90 3 6	
			1343		671 9 5	39 5 7	39 5 7	78 11 2	
			1344		748 5 5	41 14 4	41 14 4	83 12 8	
			1345	٠.	816 6 10	45 11 3	45 11 3	91 6 6	•
2 தவுத்தாயிகுளம்		٠.	1342		12 2 2	0 11 6	0 11 6	170	
F 1.F.F 3			1343		4 5 5	0 3 10	0 3 10	078	
			1344		260	0 2 2	0 2 2	0 4 4	
			1345		15 15 9	0 14 4	0 14 4	1 12 8	
3 இராமலிக்கபுரம்	- •		1342		22 7 1	139	1 3 9	276	
			1343		4 13 0	0 4 5	045	0 8 10	
			1344		28 4 5	193	1 9 3	3 2 6	
			1345		580	0 4 10	0 4 10	0 9 8	
			• •		33 5 2	1 14 0	1 14 0	3 12 0	

Memorandum by M.R.Ry. A. V. Pandarthar Avargal, Zamindar of Palayavanam, dated 26th December 1937.

(Emblem of the British Empire.)

Sanad-I-Milkiat Istimirar or Deed of Permanent Property granted by the Right Hon'ble the Governor in Council of Fort St. George, on behalf of the Right Hon'ble the Secretary of State for India in Council, to Ramachandra Vijaya Arunachala Vanangamudi Pandarattar, Zamindar of Palayavanam.

Whereas for a long series of years your estate of Palayavanam, consisting of the villages hereinafter named, has been held on a terminable tenure by yourself and your predecessor, and whereas the Government have now determined to confer on you a permanent property in it, it is hereby declared that the assessment of your estate has been fixed from the commencement of fasli 1281 at the annual sum of Rs. 3,767–12–0 which said sum of Rs. 3,767–12–0 shall be, and is hereby accordingly declared by this sanad to be the permanent annual jumma of your estate payable in the current coin of the realm, in fixed monthly instalments, agreeably to the separate kistbandi signed by you.

- 2. This permanent assessment of the land-tax on your estate is exclusive of the revenue derived from the manufacture and sale of salt and saltpetre; exclusive of the Sayer, or duties of every description, whether by sea or land, the entire administration of which the Government reserves to itself; exclusive of the abkari or tax on the sale of spirituous liquors and intoxicating drugs; exclusive of the excise which is or may be tevied on commodities or articles of consumption; exclusive of all taxes, personal and professional, as well as of those from markets, fairs, and bazaars; exclusive of lakheraj lands (lands exempt from the payment of public revenue) and of all other alienated lands paying a small quit-rent (which quit-rent, unchangeable by you, is included in the assets of your estate); and exclusive of all lands and roosooms heretofore appropriated to the support of Village and Police establishments. The Government reserves to itself the entire exercise of its discretion in continuing or abolishing, temporarily or permanently, the articles of revenue included, according to the custom and practice of the country, under the several heads stated above.
- 3. You shall regularly pay in all seasons the amount of the permanent assessment above fixed; the remissions which may have occasionally been granted according to the custom of the country on account of drought, inundation, or other calamity of the season shall now cease and never be revived, and if you should fail to discharge your engagements, your estate and your personal property shall be answerable for the consequence of such failure.
- 4. In the event of your failure and as often as you shall fail to pay the amount of your permanent assessment according to the monthly instalments set forth in your kist-bandi hereinbefore referred to, all arrears of revenue due by you shall be recoverable under and in the manner provided for the recovery of arrears of revenue due by defaulters not helding a Sanad-I-Milkiat Istimirar or other similar instrument, by Madras Act Number Two of 1864, entitled an Act to consolidate the laws for the recovery of arrears of revenue in the Madras Presidency, or by any law which may be hereafter enacted for the same purpose.

- 5. You shall be at free liberty to transfer, without the previous consent of Government or of any other authority, to whomsoever you may think proper, either by sale, gift or otherwise, your proprietary right in the whole or in any part of your estate; such transfers of your land shall be valid and recognized by the courts and officers of Government provided they shall not be repugnant to the Muhammadan or the Hindu laws, or to the regulations of the British Government; but unless such sale, gift, or transfer, shall have been regularly registered at the office of the Collector, and unless the public assessment shall have been previously determined and fixed on such separated portions of your estate by the Collector, such sale, gift, or transfer shall be of no legal force or effect, nor shall such transactions exonerate you from the payment of any part of the public land-tax assessed on your entire estate previously to such transfer, but your whole estate shall continue to be answerable for the total land-tax, in the same manner as if no such transaction had occurred.
- 6. In the event of the sale of any part of your estate for the liquidation of arrears of the assessment, or in satisfaction of the decree of a court of judicature, or in the event of the transfer of any part of your estate by gift, sale or otherwise you shall furnish the Collector with true and correct accounts of your entire estate and of the portion of your estate to be so separated for a period not less than the three years preceding such sale or transfer, in order that the due proportion of the public revenue may be fixed thereon. The assessment to be settled on the separated parts of your lands shall always bear the same proportion to the actual produce of the separated portion as the total permanent jumma on your estate bears to the actual produce of the whole estate; so that, if the accounts to be furnished by you should be correct, no partial assessment can happen nor any increase of the fixed jumma be ever made under whatever changes or improvements your interests or your pleasure may lead you to introduce into the estate.
- 7. In order that you may at all times be enabled to comply with the conditions of the sixth article of this sanad, by which you are bound to furnish true and correct accounts of your estate when required by the Collector, you shall support the regular and established number of karnams in the several villages of your estate. The karnams shall be appointed from time to time by you and shall obey all regular orders issued by your authority, but they shall not be liable to be removed from their offices, except by the sentence of a court of judicature, or the order of an officer of Government, as may be determined by law. In the event of your having, or of your under-farmers, tenants, or ryots having cause of complaint against the karnam of any village for a breach of duty, you shall be at liberty to institute at your own peril, a suit in any court of competent jurisdiction for the purpose of bringing such karnam to trial and punishment; but in the event of your dispossessing a karnam of his office without such previous regular process, or without the order of a competent officer of Government, you shall be liable to make such satisfaction for the injury as any court of competent jurisdiction may decree. Where a karnam may be dismissed from his office by the sentence of a court of judicature or the order of an officer of Government, you shall, in the first instance, select a successor from the family of the last incumbent, provided any member of that family shall be capable of the duty of karnam; but if no member of it shall be capable of discharging that duty, you shall exercise your discretion in the appointment of a proper person. The name of the person appointed to succeed shall be reported to the Collector.
- 8. You shall aid and assist the officers of Government in apprehending and securing offenders of all descriptions; and you shall inquire and give notice to the Magistrates of all robbers or disturbers of the public peace who may be found or who may seek refuge in your estate.
- 9. You shall enter into engagements with your ryots for a rent either in money or in kind, and shall, within a reasonable time, grant to each ryot a patta or cowle, clearly defining the amount to be paid by him, and explaining every condition of the engagement, and you shall grant, or cause to be granted, regular receipts to the ryots for all discharges in money or in kind made by them to you or for your account. If after the expiration of a reasonable period of time from the execution of your Caboolet, you shall neglect or shall refuse to comply with the demand of your under-farmers or ryots for the pattas and receipts above mentioned, you shall be liable to be said in any court of competent jurisdiction and you shall also be liable to such damages as may be decreed by such court to the complainant.
- 10. Continuing to conform to the above stipulations, to render allegiance to the British Government, and to obey all the laws and regulations which are now or may be hereafter in force in British India, you are hereby authorized and empowered to hold in perpetuity to your heirs, successors and assigns at the permanent assessment herein named the estate of Palayavanam.

11. List of villages composing the estate of Palayavanam-

(1)	Mannakkudi (sold).
(2)	Yedayankottai (sold).
(3)	Sivapuram (sold.)
(4)	Mannakkudi Ukkadai (inam).
(5)	Subramaniapuram (inam).
(6)	Panamvayal (mortgaged).
(7)	Kunnur (mortgaged).
(8)	Avavaval (inam).

- (9) Pallattivayal (mortgaged).
 (10) Yetticheri.
 (11) Muduvankkudi.
 (12) Kokkumuttai (sold).
- (13) Nangudi (sold).(14) Arunachalapuram (inam).(15) Ariyamarakkadu (inam).
- (16) Mayivayal (inam).(17) Chidambarapuram (inam).
- (18) Shanmugavelayudapuram (inam).
- (19) Gopalapuram (inam).(20) Olakambalpuram (inam).
- (21) Avanam (sold).
- (22) Avadaiyanendal (inam). (23) Vembangudi (sold). (24) Neivattali (sold).
- (25) Neivelinathapuram (inam).(26) Anaivayal (mortgaged).

- (27) Settinendal (inam).
- (28) Perunavalur (sold).
- (29) Karambakkadu.
- (30) Sonaiyakkadu.
- (31) Yokanayakipuram (sold).(32) Tuvadimanai (inam).
- (32) Tuvadmanar (main).
 (33) Kurumbur.
 (34) Navidanvayal.
 (35) Kattavayal.
 (36) Kurichandavayal.
 (37) Venangudivayal (inam).
- (38) Tachanvayal (inam). (39) Kattuthakanvayal (inam). (40) Koravanvayal (inam).
- (41) Toppuvayal (inam). (42) Kudimerivayal (inam). (43) Kurichiveranyayal.
- (44) Kollanvayal (inam).(45) Vasudevapuram (inam).(46) Sittakani (mortgaged).
- (47) Kilavijayapuram (mortgaged).
- (48) Vedinivayal. (49) Kattatur (sold).
- (50) Sinnamangalam (sold).
- (51) Rendani (sold).(52) Karaikkadu (inam).

Given in Fort St. George this Twenty-fifth day of July 1871 by the Right Hon'ble the Governor in Council on behalf of the Right Hon'ble the Secretary of State for India in Council.

(Sd). NAPIER.

A short history of the Palayavanam estate, Tanjore district.

Chakravarthi Karikala Cholan, a descendant of the Chola dynasty, set out for a hunt in the forest as per the custom of the ancient kings. There the said Chola on seeing a girl by name Nagakanni fell in love with her. Under the bower of Athanda creepers the king nuptialized the Nagakanna. After finishing hunt he returned to Palace.

As days went on this girl brought forth a child and brought him up by special care. When the child was seven years old the mother sent him to the king with an Athandi leaves garland round his neck, in remembrance of the marriage under the bower of Athandi. This news reached to the king Karikala Cholan and he was very glad in receiving him with honour. From that day forward the king named the child as "Athandi Chakravarthi" and made him to be the king of Conjeevaram. Day by day the king spread his kingdom in the south of Tanjore. The kingdom was ruled by him and his followers with great fame and reputation.

During the time of Naick Maharajah's dynasty, the descendants of Athanda Chakravarthi were ruling over the country surrounded by the Pambar on the south, Bay of Bengal on the east, Mannargudi Garudakambam stone on the north and Pudukotta State boundary on the west.

During the reign of Mahratta rulers these people were crushed bit by bit and in the reign of His Highness Prathapasinna Maharajah the dynasty of Athandi Chakravarthi were made the king of the Arantangi Nadu along with a title of Vanangamudi and with the special respects of Muthu Kodai, etc.

At that time they had granted about 400 shrotriyams and inams and had done many charitable purposes.

The followers of the above Athanda Chakravarthi were the zamindars of Palayavanam, and the present zamindar M.R.Ry. Andavaraya Vijaya Arunachala Vanangamudi Pandarattar is the hundred and thirty-seventh (137) person in the dynasty.

Memorandum by M.R.Ry. Seshagiri Rao Garu, Mittadar, Khambainallur, dated 4th January 1938.

- i. In Kambainallur estate dry and wet land revenue per acre is not more than one and 5 rupees respectively, except in small area, rich in soil, 2 and 6 rupees per acre respectively. Soils mostly red and gravel mixed. All sorts of food grains, black, green, horsegram, thuvarai and thalani are grown in seasons. There are rain-fed tanks. Rent of lands is not in kinds. Present average rate shown in (list?) exist since 60 or 70 years. Average rent of individual land were fixed when mittas were in Baramahal between 18, 1804 A.D. in Mr. Cock Burn's regime.
 - 2. No customary levy is levied except in karnams meray.
- 3. Seven tanks, all in good conditions. Two recently breached requires repair. Kambainallur tank is noted as breached in ayacut fasli 1211 was not yet constructed by anybody. All tanks except one or two are kept in good conditions by respective dasabandam inamdars. No tank beds were assigned for cultivators.
- 4. Some waste and private lands were converted as ryoti. Gradually during my regency which could be made out by lists of faslis accounts submitted.
- 5. Only revenue register name chitta and Nos. 13, 14, demand collections account are kept.
 - 6. List submitted.
 - 7. Nos. 1 and 7 detail villagewar list numbers submitted.
 - 8. None exist in Kambainallur mitta.
- 9. No actual forest grazing. In some uncultivated rocky area cattles are grazing in mittadars assessed private lands which are in certain good rainy seasons are cultivated for horsegram by ryots for waram. The proprietor's share is two-fifths of corns grown.
- 10. In one majara village private survey by a surveyor who was surveying Government lands in mitta was made three years back. Other villages are unsurveyed.
- 11. Extent of private lands are shown in the lists submitted. They are enjoyed as such immemorially for a long period and are old. No other ryoti lands relinquished or purchased in revenue auctions are acquired as private.

After annexation of Baramahal Balaghat, and Thalaghat to British Government by Mysore Government treaty of Sirangapatam in the year 1792 all havelly lands were cultivated by the then British Government by paid establishment found them unprofitable. By the adviser the then Viceroy, the then Government formed certain villages in blocks named mitta and zamins they were sold in auctions. My family history written by my great-grandfather Krishnagiri Lakshmana Rao who was serving under Tippu Sultan's Government on a monthly pay of Rs. 14 or 15. After annexation he was appointed in British service and gradually he was promoted as Diwan of Sir Thomas Munro, on monthly pay of Rs. 1,400. The estates were formed then. My great-grandfather had some six or seven estates purchased in auction by friends and relations after retirement he purchased from them. Since that time havelly lands were cultivated as private and continued. He and after him his sons K. Balaji Rao felt difficulty of realizing peish-kist amount from the produce of the lands and the prices for kandy 128 M.M. were not more than one rupee. They therefore let some villages for under-tenure lease less than peishkist. About 1860 or so my father Mr. Venkoba Rao who was managing the estates had leases cancelled in court except three or four villages. Lessees enjoyed lands as private. They were auctioned for mesne profit at court auctions 1860 and 1876 and were purchased by my father for valuable considerations.

After I succeeded him I felt much worry and pecuniary troubles in repairing wells. I gradually converted them as ryoti lands by receiving premiums not more than twenty times for acre. Reserving the present lands as private shown in the list.

I am 78 years old. I know personally they were enjoyed and are enjoying as private since more than 65 years.

In conclusion I signed no sanad or copy of it in my office. It is said my father exhibited in court and it went to High Court. My father asked M. Appu Rao of Madras to receive them and was sent by him with some irresponsible person and the sanad and some other record were not traced.

The benign Government may ascertain if any muchilika exist in or some Baramahal records.

Khambainallur Mitta]

LANDHOLDERS' STATEMENTS-PART III

33

QUESTION No. 6.

Kambainallur estate—Faslis 1345 and 1346.

Name of the	village			F, d	emai	nd.	Collecti	Œ,	Remission.	Suits filed,	Balance,
				19.9 ,	Α,	P.	BS. A.	P.			RS, A, P.
Kambainallur	••	• •	• •	145	4	1	145 4	1		• •	• •
Pattagappatti	••			109	3	10	109 3	10	• •		••
Thalave	••	••	• •	382	13	9	382 13	9		•	••
Varadampatti				117	6	1	117 - 6	1	•••	• •	* •
Muthur	• •	• •		70	0	6	70 0	6	••	••	•
Boomisamudran	a	• •	• •	215	14	4	215 14	4		• •	••
Alurappatti	••		• •	203	14	9	203 14	9	••	-	••
Vedarampatti				1,150	10	11	1,143 10	11	• •	•	7 0 0
Malliampatti	• •	• •	• •	624	11	10	624 11	10	• •	• •	••
Pamandapatti			••	192	15	11	192 15	11	••	• •	••
Muzukkampatti	••		••	240	13	7	240 13	7	••	•	••
Sakkandahalli	••			313	10	9	313 10	9	• •	• •	••
Poliampalli			••	604	9	8	604 9	8	••	•	• •
Bomampatti	••		••	726	6	3	726 6	3	• •	• •	••
Marappanaickka	mpati	i	••	294	9	9	294 9	9	• •	• •	•
Jadayampatti	••	• •	••	542	1	7	542 1	7	• •	••	••
Thippampatti le	BSe .	• •	• •	130	0	0	130 0	0	• •		***

Zamin	Chembeineliur
-------	---------------

		B ite	ബെ ആ	இதம்.		e ina									UĽL.	பட்டா	இ ழ்	பட்டா <i>த்</i> த த ரக்கு			
ப ோம த் தென் நெம்பரும் பெயரும் _க		ரக்க 1-க்டு சராக் தர்க	த சரி	விஸ் த சை ம்	ይለ <u>ፈ</u>).	வார குபடி வார வார பங்கு வரம்.	தீர்வை விசிதம் எப்போது எற் படுத்தப்பட்டது.	-	இயின் ஏம்.		தீர்பா ய்ச்சல தாரம்.	भा	விளேவா தான் களி பெய	ing Taga	தாரர் களின் மொத் தம்.	தாரர் களில் பேற் சாகுபடி தார்.	குத் தகை சாகுபடி விஸ்நீர் கோம்.	குத்த ன தாரமா	க 'ல் தப் 'கை'	₫∄	34
(1)		(2))	(3)		(4)	(5)		(6)		(7)		(8)	+	(9)	(10)	(11)	(12)		(13)	
		6 5. அ	. .	. ஏக்க	ħ,												எக்கர்				
67 சம்பைநெல்லூர்		4 4		12.09	•	2/5	களிமண் .	. களிமை	(a)87		वाती		நெல	٠.	18	3	9.00	வ ரரம்		1 தடைந்தது.	
68 <u>ມင်</u> ເຮັບນີ້ເຊີ	::	7 8		4.00		2/5	பைமாஷ் எற்பப் காலத்தில் தீ வை எற்படுத்தி பட்டது.	_ 60g				ອີຄ.	684 1	::	1	2	4.00	હ્ય	• •	தொலில் ஆறு.	
76 பூமிசமுத்திரம்	• •	4 0	0	23.55	;	3/5	• •	യ	•	••	கிணர், ஏரி	٠.	€014	••	18	6	6.50	€04	••	1 தசபந்தம் இரைப் வரி.	l ej
77 முத்தார்															٠,	• •				4.5	S
78 தாலாவ்		49		76-31	. 2	1/5		களிமக			वाती	٠.	தெல்		24	30	60-00	பைரம்		1 தசபந்தம்.	STATE
79 வரதம்பட்டி		3 12		2.91		3/5		வெ	1			٠.	ஷ		1	1	2.91	രു	• •	• •	<u> </u>
102 ஆலறிப்பட்டி		48		13.45		/5		ஷ			இ ரை ர	٠.	60g	• •	25			• •		1 <i>தசபந்த</i> ம் (குடி).	7
119 போளயம்பளவி	• •	58	_	26-95	_	/5		လြ	}		வரி, சிணர்		രു		30	15	16.00	வாரம்	• •	டத்தபந்தம் (இடி)	S
120 பொம்மம்பட்டி		4 10	-	43-30) ;	/3		ஷ	ı	• •	ക്ഷ	٠.	ஷ		43	2	3.20	ஷ	• •		V 3
124 மாறப்பநாயக்கம்பட்டி		3 13		22.10		/3	ையமாஷ் எற்பட்ட	_ ജെ			ജ	٠.	ଲ୍ୟ		4	1	3.00	⊚ i	• •	1 குட்டை.	F
135 ஜடயம்பட்டு		58		12.13		٠. ١	காலத்தில் தி					٠.	രു		35			• •		1 தசபந்தம்.	LAND
126 மல்லியம்பட்டி		5 5	0	67.96	1	./8	வை எற்படுத்து	് ജെ				٠.	ணு		38	30	35.04	வொருட்	• •	2 தசபந்தம்.	>
129 வெதரம்பட்டி		6 0	0	50.62	. 1	/3	IJĊ Ŀ ₿,	ஷ			ஷ	• •	കെ		36	15	26 - 15	ஷ	• •	1 தசபந்தம்.	H
130 பாமாண்டப்பட்டி		4 8	0	13.53]	/3	-	ലെ	1		ஷ		டை	• •	5	4	8-00	ழை	• •	1 தசபந்தம்.	
131 முருக்கம்பட்ட		4 10	0	18.26		· [രു	L		வெ	٠.	Ω ₄		20	- •				1 குட்டை.	AC
132 சாக்காண்டஹன் வி .		5 8	Ō	28-22	1	/3		ക			~ :		രെ		10	10	18-22	வாரம்		2 ஏரி தசபந்தம்.	Ö
இப்பம்பட்ட			-			']			••	•	•••	٠.			••	••	•••			• •	H
. ,	•			புஞ்சை.		,	நஞ் ன	J.F.	•				ர <i>த</i> ார்			படி விஸ்தா					Ö
9 ராமங்களின் பெயர்.		விக	 ம்திர்ன	erub.	31	லை.	விஸ்தீர்ணம்.	Bites	neu.	<u> </u>	களின் மொத்தம்.		ரந் <i>த</i> நபடி		புஞ்சை.		நஞ்சை.		ep	gn.	COMMITTEE
					er.	കാം. അധ		e75.	A. 6			_									Z
1935-ம் பசலி கைபத்து			8 32		4,544	13 9	528 34 0	2,844	7	1	455		14		500 10 4						TT
1315-ம் பசலி கைபத்து	••		8 12	- -		5 2		2,763		_	408		52		768 28	· ——-	3 8 9				[E]
ஷே 2 பசலிக்கும் வித்தியாசம்	• •		0 20	- -		8 7	15 13 13		6 8		47		38		68 18 6		3 2 5				(5)
1344-ம் பசவி	••	3,76	i0 14	12	3,771	11 7	414 18 7	2,087	5	7	576	4	188		36 29 12 31 38 13		3 9 11 3 38 14				
1345-ம் பசலில் சொந்த சாகுபடி	••		••		• •		••	••			••	•	•	•	53 10 5	i 25	3 30 5	• 1345-th to	லி சிப்	ா தாக்கல்.	
1335-ம் பசலி, ஜக்குப்பட்டு		1,50	6 29	13	1,265	9 6	144 32 2	954	1	8 1	புஞ்சை, நஞ்சை	F, 48	ş & 1,65 1	11 10	5 திர்வை	2,219 11	2	அப்பொழு விஸ்தீர்ண 1344-ம் நிலங்கள் ப லாக சொ தவிர கண்	தை இரு த்தை பசலி பட்டா நெத்தி ந்தத்தி ந்தத்தி ந்தத்தி	தனி ரிஜிஸ்டர் ஆனது. ந்த புஞ்சை, நஞ்சை 1318-ம் பசலி முதல் வரையில் சொந்த காருக்கப்பட்டது நீங்க ல் இருக்கிறது. இது ரக்கராவுக்கு மேல்பட்ட அடமானம் செய்யப்	Ebambainallur Zamin

பட்டிருக்கிறது. இந்த ஜக்குப்பட்டு தாப்பு 1836-ம் பசலியில் கு. 35,000-க்கு சிரையம், கடனுக்காக கிரையம் செய்யப்பட்டது. இப்பம்பட்டு இராமம் கு. 180-க்கு குத்தகைக்கு விடப்பட்டிருக்கிறது. இப்பொழுது அனுப்பிய வி**ல்டுகளை அம் ஜனால் ரிப்போர்ட்டாலும் கூடியவரையில்** தகவல்க**ள் சே**கரித்து அனுப்பிக்கொண்டிருக்கிறன். விசேஷ் தகவல்கள் நேரில்தான் தெரிவித்துக்கொள்ள சாத் டியப்பரிம்,

Control of the Contro

Rates of Assessment in the Estate.

(1) Wet.

Prevailin	g rate	8.		Area under each rate of assess- ment.	Area under direct cultivation of	Area cultiva- ted by under- tenants.	Approxi- mate gross produce per acre.	Approximate sale value of ryots interest per acre (based as far possible on sale deeds).	1207-ம் பசலி பைமாஷ் சராசி இர்வை, பூ.மைலி காங்,
(1)	i			(2)	(3)	(4)	(5)	(6)	(7)
, ,					, ,	* -		ரு. அ.பை	
கம்னபதல் லூர் பட்டகப்பட்டி பூமிசமுத் திரம் முத்தூர் தலாவ் வரதம்பட்டி போன்யம்பள்ளி பொம்மம்பட்டி மாறப்பநாயக்கம்பட்டி ஐடயம்பட்டி மல்லியம்பட்டி பொமைன்டப்பட்டி மருக்கம்பட்டி		4 4 4 7 8 4 0		12 3 8 4 0 0 23 21 15 76 11 12 2 36 7 13 17 15 26 37 11 43 11 6 22 3 13 12 13 1 67 36 7 60 24 10 13 21 0 18 10 9	7 1 7 21 1 15 8 34 5 12 6 8 19 0 13 42 22 5 18 29 5 12 13 1 53 38 6 36 30 7 6 12 0 18 10 9	5 2 1 4 0 0 2 20 0 67 17 7 2 36 7 1 11 7 7 36 14 0 29 1 3 14 8 13 38 1 13 38 3 9 9 0	1,500 1,500 1,500 896 1,500 1,500 1,500 1,500 1,500 1,500 1,500 1,500	250 0 0 200 0 0 300 0 0 250 0 0 100 0 0 150 0 0 250 0 0	1 6 0 1 39 14 1 18 13 1 19 18 1 8 27 1 14 62 1 23 78 1 10 60 0 43 55 1 25 33 2 7 6 1 14 62 1 26 34
சாக்காண்டஹன்னி	••	5 8	0	28 8 5	27 2 4	I 6 1	1,500	300 0 0	1 28 73
					(2) Dry.				
திப்பம்பட்டி கம்காதெல் லூர் பட்டகப்பட்டி முத்தூர் தலாவ் வர தம்பட்டி போனயம்பட்டி போனயம்பட்டி மோறப்பநாயகம்பட்டி மல்லியம்பட்டி பாமாண்ட்பட்டி பாமாண்ட்ட்டு பாமாண்ட்பட்டி பாமாண்ட்ட்டு பாமாண்ட்பட்டி சுதரம்பட்டி பாமாண்ட்பட்டி சுகரம்பட்டி பாமாண்ட்ப்பட்டி சாக்காண்டனுள்ளி		0 12 0 13 0 9 1 2 0 11 0 13 0 11 1 0 1 4 1 7 0 15 0 15 0 14	0000000000000000	111 12 12 95 10 0 207 4 10 63 36 14 40 15 12 129 10 6 192 2 3 488 19 13 5167 9 5 461 2 2 285 7 11 548 13 7 133 17 14 159 8 2 175 9 14	57 18 6 54 30 0 167 34 10 61 15 7 105 27 4 162 39 4 460 30 11 517 24 9 134 11 2 461 2 2 258 1 3 502 22 2 2116 27 12 169 8 2 145 37 2	53 34 6 40 20 0 39 10 0 2 11 7 40 15 12 23 23 2 29 2 15 27 29 2 22 38 3 27 6 8 45 31 5 16 40 2 29 12 12	384 384 384 384 384 384 384 384 384 480 384 384 384	50 0 0 0 0 0 0 0 0 0 0 0 0 0 0 0 0 0 0	0 8 10 0 5 751 0 7 7 0 10 16 0 10 6 0 5 57 0 8 661 0 10 791 0 11 21 0 19 62 0 9 74 0 22 17 0 9 8 0 10 11 0 10 56
இ ப்பம்பட்டி	• •	••		••	••	• •	••	••	••
							9	220224022	T D

SESHAGIRI RAO.

Memorandum by the Poligar of Samathur and Kottampatti, Pollachi taluk, Coimbatore district, dated 5th January 1938.

1. There are no wet lands owned by the ryots in the estate.

The rate of rent prevailing in the villages of this estate for dry lands (dry and garden lands) ranges in round figures from rupees three to rupees five per vallam in other words from annas fourteen to one rupee four annas per acre on an average calculating four acres make one vallam. This seems to have been fixed according to the quality of the soil and the crops grown. In dry land without wells, groundnut, cholam, samai, cotton, horsegram and pulses are generally raised. In garden lands cotton, cholam, ragi, thenai and chillies chiefly and tobacco in parts. In these garden lands two crops in a year are raised. This rate is being adopted for many years past probably ever since the Inam Commissioner's settlement and no increase or decrease in the rent has been effected subsequently.

Rent is never paid in kind in this estate.

- 2. Nil.
- 3. There are no sources of irrigation for the ryots, but there is one tank called Elavakkarai and one channel feeding the tank which is the private property of the zamindar. There is a pallam called Uppar in Kottampatti which is solely used by the zamindar and under which the ryots own no lands. No tank-bed lands have been assigned for cultivation.

- 4. Nil.
- 5. The accounts prescribed in the manual of accounts for estates are maintained.
- 6. The total demand and collection from each village in the estate—

				Demands.				
Names of the	est at ei	3,	For lands owned by ryots.	For lands owned by the landholder.	Total.			
Samathur	• •	• •	3,904 12 8	1,269 0 7	5,178 1 3 3			
Kottampatti			8,296 5 1	2,642 15 11	10,939 5 0			

Collection.

There was a heavy balance of arrears of kist accruing for some years past in both the estates; owing to the economic depression and the low level of prices of agricultural produces for the past few years a major portion of the rent due from the ryots to the extent of about twenty thousand rupees was remitted according to the merits of each case and the balance is being collected.

7. Samathur—4 pattadars. Kuttampatti—about 50 pattadars.

Rate of rent realized by the pattadars generally ranges from Rs. 10 to Rs. 15 per acre in dry lands without wells and Rs. 15 to Rs. 20 per acre in garden lands. In garden lands sub-tenants raise two crops in a year.

- 8. Nil.
- 9. There is no forest in the estate.
- 10. The extent of "private land" whether it is old or of a recent origin and if so the nature of acquisition—

				Extent.
				ACS.
				62 These lands have been purchased from the
Kottampatti zamin	 	• •	 ••	168 ryots.

- 11. The estate was surveyed by the Inam Commissioner long ago, but attempts were made to have the estate surveyed by Government four or five years ago, but owing to the exorbitant cost of survey the matter was dropped.
- 11-A. An authenticated copy of sanad is submitted and that pattayam inscribed on copper plate will be submitted as soon as possible. I beg to request I may be permitted to tender my evidence at the *Madura centre* as I am a member of the Southern Districts Landholders' Association, Madura.

Copy of sannad.

Sunnud-I-Milkeut Istimirar or Deed of Permanent property granted by the Right Hon'ble the Governor in Council of Fort St. George on behalf of the Right Hon'ble the Secretary of State for India in Council, to Columbiasamy Vanavaraya Goundar, Zamindar of Cottampatti.

Cottampatti—consisting of the villages hereinafter named has been held on a terminable tenure by yourself and your predecessors, and whereas the Government have determined to confer on you a permanent property in it, it is hereby declared that the assessment of your estate has been fixed from the commencement of fasli 1281 at the annual sum of Rs. 1,860–15–5 which said sum of Rs. 1,860–15–5 shall be and is hereby accordingly declared by the sunnud to be the permanent annual jumma of your estate payable in the current coin of the realm, in fixed monthly instalments agreeably to the separate kistbandi signed by you.

2. This permanent assessment of the land-tax on your estate is exclusive of the revenue derived from the manufacture and sale of salt and saltpetre; exclusive of the Sayer, or duties of every description whether by sea or by land, the entire administration of which the Government reserves to itself, exclusive of the abkari or tax on the sale of spirituous liquors and intoxicating drugs; exclusive of the excise which is or may be levied on commodities or articles of consumption; exclusive of all taxes, personal or professional, as well as of those from markets, fairs and bazaars; exclusive of lakheraj lands (lands exempt from the payment of public revenue) and all other alienated lands

paying a small quit-rent (which quit-rent unchangeable by you is included in the assets of your estate) and exclusive of all lands and rosooms heretofore appropriated to the Village and Police establishments. The Government reserves to itself the entire exercise of its discretion in continuing or abolishing temporarily or permanently, the articles of revenue included, according to the custom and practice of the country, under the several heads above stated.

- 3. You shall regularly pay in all seasons the amount of the permanent assessment above fixed, the remissions which may have occasionally been granted according to the custom of the country on account of drought, inundation or after calamity of the season shall now cease and never be revived and if you fail to discharge your engagements your estate and your personal property shall be answerable for the consequence of such failure.
- 4. In the event of your failure and as often as you shall fail to pay the amount of your permanent assessment according to the monthly instalments set forth in your kist-bandi hereinbefore referred to, all arrears of revenue due by you shall be recoverable under and in the manner provided for the recovery of revenue due by defaulter not holding a Sunnud-I-Milkieut Istimirar or other similar instrument by Madras Act Number Two of 1864, entitled an Act to consolidate the laws for the recovery of arrears of revenue in the Madras Presidency or by any laws which may be hereafter enacted for the same purpose.
- 5. You shall be at free liberty to transfer without the previous consent of Government or of any other authority, to whomsoever you may think proper either by sale, gift, or otherwise your proprietary right in the whole or in any part of your estate, such transfers of your land shall be valid and recognized by courts and officers of Government, provided they shall not be repugnant to the Muhammadan or the Hindu laws or to the regulations of the British Government; but unless such sale, gift, or transfer shall have been regularly registered at the office of the Collector, and unless the Public assessment shall have been previously determined and fixed on such separated portions of your estate by the Collector, such sale, gift or transfer shall be of no legal force or effect, nor each transactions exonerate you from the payment of any part of the public land-tax assessed on your entire estate previously to such transfer, but your whole estate shall continue to be answerable for the total land-tax in the same manner as if no such transaction had occurred.
- 6. In the event of the sale of any part of your estate for the liquidation of the arrears of assessment or in satisfaction of the decree of a court of judicature or in the event of the transfer of any part of your estate by gift, sale or otherwise, you shall furnish the Collector with true and correct accounts of your entire estate and of the portion of your estate to be so separated for a period not less than the three years preceding such sale or transfer, in order that the due proportion of the public revenue may be fixed thereon. The assessment to be settled on the separated parts of your lands shall always bear the same proportion to the actual produce of the separated portion as the total permanent jumma of your estate bears to the actual produce of the whole estate, so that if the accounts to be furnished by you should be correct, no partial assessment can happen, nor any increase of the fixed jumma be ever made under whatever changes or improvements your interests or your pleasure may lead you to introduce into the estate.
- 7. In order that you may at all times be enabled to comply with the conditions of the sixth article of this sunnud by which you are bound to furnish true and correct accounts of your estate when required by the Collector, you shall support the regular and established number of karnams in the several villages of your estate. The karnams shall be appointed from time to time by you and shall obey all regular orders issued by your authority, but they shall not be liable to be removed from their offices except by the sentence of a court of judicature, or the order of an officer of Government as may be determined by law. In the event of your leading or of your under-farmers, tenants or ryots having cause of complaint against the karnam of any village for a breach of duty, you shall be at liberty to institute at your own peril, a suit in any court of competent jurisdiction for the purpose of bringing such karnam to trial and punishment; but in the event of your dispossessing a karnam of his office without such previous legal process or without the order of a competent officer of Government, you shall be liable to make such satisfaction for the injury as any court of competent jurisdiction may decree. Where a karnam may be dismissed from his office by the sentence of a court of judicature, the order of an officer of Government, you shall in the first instance select a successor from the family of the last incumbent, provided any member of that family shall be capable of the duty of the karnam but if no member of it shall be capable of discharging that duty, you shall exercise your discretion in the appointment of a proper person. The name of the person appointed to succeed shall be reported to the Collector.

- 8. You shall aid and assist the officers of Government in apprehending and securing offenders of all descriptions, and you shall inquire and give notice to the magistrates of all robbers or disturbers of the public peace who may be found or who may seek refuge in your estate.
- 9. You shall enter into agreements with your ryots for a rent either in money or in kind and shall within a reasonable time grant to each ryot a patta or cowle clearly defining the amount to be paid by them and explaining every condition of the engagement and you shall grant or cause to be granted regular receipts for all discharges in money or in kind made by them to you or for your account. If after the expiration of a reasonable period of time from the execution of your Caboolat you shall neglect or shall refuse to comply with the demand of your under-farmers or ryots for the pattas and receipts above mentioned you shall be liable to be sued in any court of competent jurisdiction and you shall also be liable to such damages as may be decreed by such court to the complainer.
- 10. Continuing to confirm to the above stipulations, to render allegiance to the British Government and to obey all laws and regulations which are now or may be hereafter in force in British India you are hereby authorized and empowered to hold in perpetuity to your heirs, successors, and assigns at the permanent assessment herein named, the estate of Kottampatty.
 - 11. List of villages comprising the estate of Kottampatti-
 - (1) Kottampatti, (2) Gengamapalayam, (3) Iyyampalayam, (4) Avalchinnamapalayam, (5) Pakkodipalayam, (6) Rangasamudram, (7) Attu Pollachi.

Given in Fort St. George the Twenty-fifth day of July 1871 by the Right Hon'ble the Governor in Council on behalf of the Right Hon'ble the Secretary of State for India in Council.

(Sd.) NAPIER.
[Illegible],
Manager, Samathur zamin.

Memorandum by G. F. F. Foulkes, Esq., Zamindar of Salem, dated 5th January 1938.

Salem zamin.

Rates of rent.

	Number and name of	f willor	7.0				Wet.		_			Gar	den,					Dry	7,		
	Mumber and name of	r Altres	şc.	I	OW	est,	E	Lighe	æt.	L	wes	t.	Hig	hest	•	Lov	vest	. ~	Hig	hout	
	(1)				(2	3)		(3)		(4)		(5	i)		(6)		(7)	
				RS.	A,	P.	RS	. Δ.	P.	RS.	Α.	P.	RS	. Д.	P.	RS.	Δ,	P.	RS,	Ά,	P.
1	Masinaikampatti			. 1	4	0	6	0	0	2	0	0	3	0	0	0	4	0	4	0	0
2	Adhikaripatti	• •	• •	2	7	0	8	9	0	2	11	0	10	15	0	1	3	0	5	3	0_
3	Odayapatti	• •		2	14	0	4	0	0	2	14	0	4	15	0	0	8	4	4	13	6
4	Ammapet	• •		2	5	0	14	13	0	1	6	0	13	14	0	0	7	3	4	15	0
5	Komarasamipatti			8	6	0	16	0	0	2	0	0	6	8	0	2	12	0	6	0	0
6	Maravaneri		• •	1	14	0	11	14	0	2	14	0	5	7	0	0	13	0	4	7	0
7	Periyeri		• •	1	14	0	11	14	0	3	8	0	5	9	0	0	14	0	3	12	0
8	Salem			2	6	0	6	8	0	2	2	0	5	8	0	1	8	0	4	8	Û
9	Erumapalayam	• •		3	3	0	9	5	0	0	15	0	4	0	0	0	6	0	4	0	0
10	Dadagapatti	• •	• •	4	2	0	6	8	0	1	4	0	4	2	0	0	7	0	2	4	0
11	Andipatti	• •	• •		• •			• •			• •			٠.		0	8	0	2	в	0
12	Silivaikanpatti	• •	• •	3	4	0	6	7	0	2	8	0	3	12	0	0	8	0	3	0	0

The above rates have been prevailing in the villages from the time of paimash accounts (தவத் இ) about the year 1800 and before the permanent settlement of 1802. The rent has been fixed particularly with reference to the quality of the soil and the facilities of irrigation.

2. No customary levies or cesses are being collected by the zamindar in this estate except the cess collected from the ryots at 10½ pies in the rupee under section 88 of Local Boards Act of 1920 and the the zamindar pays to Government at Re. 0-1-9 in the rupee.

3. The irrigation sources in this zamin are noted below and they are all in good condition and the amount spent for their maintenance every fash are also given. No tank-bed lands have been assigned for cultivation:—

(a) Names of tanks and irrigation sources.

						Irrigation channel.		Tanks.
	Number and na	me or	village,		Nos.	Name.	Nos.	Name.
1	Masinaikampatt	i			1	Silaveri channel	1	Gundukkallur tank
2	Adhikaripatti				1	Do,		
	A 1 1 1 1 1 1 1 1 1 1 1 1 1 1 1 1 1 1 1				1	Perumalkovil channel		• • • •
		• •	••	• •	3	Gouri Anai channel, Chengal Anai channel and Angaraputhur odai.	2	Silaveri tank and Angara. puthur tank.
5	Komarasamipat	ti		٠.	1	Chengal Anai channel	1	Mookkaneri tank.
			• •				1	Maravaneri tank.
	T					,	1	Periyeri (Chucklari tank).
	0.1	• •	••	• •	••	••••	3	Vellakkuttai, Daduboi- kuttai and Panchantangi.
9	Erumapalayam		• •	• •	2	Sannasigundu odai and Katteri odai.	2	Erumapalayam tank and Katteri tank.
10	Dadagapatti						1	Ammal eri.
	A 1. J							
	Silinaikampatti				••	****		•••

(b) Amounts spent for maintenance of the irrigation sources.

	Fasli,		Corres	ponding	year.	Am	ount	t.
						RS.	Δ,	P.
1341			 1931-32			 541	6	0
1342			 1932-33			 1.881	2	0
1343			 1933-34			 696	3	0
1344		• •	 1934~35			 1.136	7	0
1345			 1935-36			 281	8	Ō
1346			 1936-37		• •	 397	4	Ŏ

4. Nil.

5. The accounts that are kept for Revenue Administration are almost similar to those of Government village accounts:—

Village account.—(1) Adangal, (2) Chitta, Part I, (3) Evangam, Part II, (4) Patta transfer and Powthiwars, (5) Water rate account, (6) Jamabandi abstract, (7) Thandal, (8) Vargu (individual pattadar ledger), (9) chalan, (10) monthly demand, collection and balance account, (11) Rain account, (12) Receipt books in duplicate kept by the village munsifs, (13) Annual demand, collection and balance (A.C.B.) account.

Account maintained in the zamin office.—(1) Current register, (2) Petition register, (3) Disposal register, (4) Consolidated water-rate register, (5) Patta transfer register, (6) Office receipt books in duplicate, (7) Daily cash book, (8) Weekly returns, (9) Monthly accounts, (10) Annual account and budget, (11) Register of land attachment notices and sale proceedings.

Land records.—(1) Survey and settlement registers, (2) Field measurement books, (3) Village plans, (4) Subdivision files.

This estate is managed for the last thirty years through a manager who is a retired Government official possessing vast revenue experience. The collection work is mostly done by the village munsifs. They send weekly remittance of their collections every Tuesday. They give a copy of the weekly thandal to the karnams for incorporation in the vargu (individual pattadar ledger).

The karnams submit their demand, collection and balance accounts to the zamin office on the 5th of every month commencing from December every year. The kist collection for this zamin begins from November and ends in June the instalments being eight. The kist is apportioned for the eight instalments at 5 per cent, 10 per cent, 15 per cent, 20 per cent, 15 per cent, 10 per cent and 5 per cent respectively of the total demand from November to June. After the end of fasli, i.e., by the 15th July, the karnams send the annual A.C.B. accounts to the zamin office to enable the proprietor to take steps to recover the arrears.

The collection work is also done by the zamin office and the intimation of such collections is promptly given to the village officers. The D.C.B. accounts are checked in the office and returned to the karnams before the 15th of every month. The transfer of registry in cases of Powthiwars and alienations is attended to in this zamin upon the recommendations of the village officers as done in Government ryotwari villages. The patta muchilikas are exchanged every fashi in this zamin.

6. The figures taken from the zamin office records are furnished below:—

	F	aali.		Total	dem	and.	Coll	ectio	Δ.	Bal	ançe	
				RS.	▲,	P.	RS.	▲.	P.	P8.	.	P.
1341			 	28,897	3	6	18,860	15	4	10,036	4	2
1342			 	29,087	9	6	20,330	11	5	8,756	14	1
1343			 	29,000	0	0	19,367	0	8	9,632	15	4
1344			 	29,619	0	11	19,917	6	5	9,701	10	6
1345			 	28,839	9	11	19,350	4	$11 \setminus$	9,489	- 5	0
1346			 	28,506	13	8	19.481	13	11	9.023	15	9

The balance of each fasli is collected in the subsequent faslis through legal process.

Total number of pattadars in the estate.	Number of pattadars who	Amount received by the pattadars by such sub-letting. Bate per acre.							
in the estate.	have sublet their lands.	Dry.	Wet.	Garden.					
		es.	RS,	RS.					
3,564	912	14	25	20					

- 8. There are no inams in this zamin.
- 9. There are no forests in this zamin.
- 10. The extent of private lands of ancient origin is 323-20 acres. These are ancestral private lands, none of recent origin.
 - 11. This is an estate surveyed by Government.

G. F. FOULKES, Zamindar of Salem.

Memorandum by the Kadavur Zamindar, dated 30th January 1938.

- 1. In this zamin cash rent is in vogue all along and the rates of rent have been fixed in 1802–1803, with reference to the quality and yielding ability of the soil of each field and under each soilwar there are three classifications with different rates of rent. For a second crop grown on single crop wet, half of the wet assessment is fixed. As regards garden lands, number and nature of crops raised has also been taken into consideration in fixing the rent. Special rates have been fixed for betel, sugar cane and plantain cultivations which will be rare and limited in extent. The rates so fixed still continue without any alteration or dispute between both the tenants and the landholder. Peish-kush has been fixed on the basis of the above rates of rent. A kind reference is solicited to the "Trichinopoly District Gazetteer" and Volume I of the Fifth report of the Select Committee of the Parliament which will throw more light on the subject.—Vide statement No. 1.
 - 2. No customary fee or cess other than the rent is collected from the ryots.
 - 3. Vide Statement No. 2.
 - 4. 3,407 acres, 77 cents.
 - 5. Vide Statement No. 3.
 - 6. Vide Statement No. 4.
 - 7. Vide Statement No. 5.
 - 8. Vide Statement No. 6.
 - 9. Vide Statement No. 7.
 - 10. Vide Statement No. 8.
- 11. Not surveyed under the Survey and Boundaries Act, paimash survey and number, etc., are in vogue.

Note.—Statements 1 to 8 mentioned above are annexed herewith.

General.

I enclose herewith a copy of my Sannad-i-milkiyat Istimrar granted by the Government, duly signed by me.

2. My zamin has been impartible from time immemorial and is included as such under Act II of 1904, and I am a direct descendant of the 39th generation and the zamin has been in possession from the time of my forefathers for over five centuries past. As regards historical documents and titles, etc., I solicit a kind reference to the old Hindubhi and Kanarese records and copper plates, that will be available with the Government. I assumed charge of my zamin from the management of Court of Wards on 1st July 1926.

Kadavur, 30th January 1938.

No. 1. Statement showing the rates of rent prevailing in the estate of Kadavur, Trichinopoly district.

Dry (manavari),						
Taram and quality Rate p of the soil.	er acre					
^f (5)	6)					
KALI PANAM, RS. A	. P.					
sal 1 5 1 1						
. 2 44 1 10	00 71					
d . 144 116						
	7 1 4 2					
al 14 1	7 î					
2 3½ 1	4 2					
lai 1 3½ 1	4 2					
2 3 1	14 45					
1.13	14					
2 21 01	4 5					
	$\begin{array}{cccccccccccccccccccccccccccccccccccc$					

	Nature and	number of orops rale	ed on \	Date since which	Whathan the west twee
Whether rent is paid in kind or in cash,	Wet.	• Garden.	Dry.	the existing rates of rent have been in force and their prior history,	Whether the rent was enhanced and if so, when and how?
(7)	(8)	(9)	(10)	(11)	(12)
In cash from time immemorial.	Paddy Cholam Ragi Betels Plantains Turmeric Sugarcane Cotton Chillies Brinjals Etc.	Tobacco Cotton Chillies Cholam Ragi, Thenai Groundnut Betels Plantains Turmeric Brinjals Onions Sugarcane Sweet root Gingili. (Generally two	Cotton Groundnut All grams Cholam Gingelly Castor seeds Samai Varagu Cumbu Etc.	During Faisal Settlement in the year 1802– 03.	Never enhanced. The same rates fixed in 1802-03 still continue without any change or dispute by both tenants and landholder.
	ar.)	crops and in some cases three crops a year.)	year.)		

No. 2. Statement showing the number of tanks and their condition and extent of ayacut under them in the estate of Kadavur, Trichinopoly district.

Name of tank.	Name of villag in which the ta- is situated.		Present condition		Ayacut area.	Extent assigned in tank beds.	Amount spent for the improvement of tanks shown in column (1).	Remarks.
(1)	(2)		(8)		(4)	(5)	(6)	(7)
					▲08 .	ACS.	BS. A. P.	
1 Kannan kulam	Kilapagudi	••	Good. Out of repair.		6.02	• •	1	
2 Pudur kulam 3 Kavandankulam 4 Anai vaikal, Kana- kankulam.	Melapagudi Varavani Pannapatti	•••	Do. Do. Do.		9-83 6-81 10-42	••	Not available	Tanks, etc., originally formed by the zamin. Supply through jungle streams. Ayacut wet belong to tenants.
 Mullipadikulam Kurumbapatti- kulam. 	Mullipadi Palaviduthi	::	Do. Do.		77·13 16·62	••	5,345 7 0 3,669 14 3	Kudimaramath, Zamin Pannai private
7 Yorithukonpatti and Othapatti(2).	Athenur	••	Do.		32 ·63	• •	8,500 0 0	tanks. Ayacut wet, etc., belong to samin.
Mayathurkulam Sundarapandi- kulani.	Mavathur Kilapagudi	::	Do. In repair	_	26·87 33·78	::	*12,723 12 8 *15,856 13 3	Supply through hill streams anicut channels etc.
10 Velkulam and Chinnakulam (2).	Vellapatti	••	Good. Out of	:	60-44	8-50	2,159 3 2	(* Breaches closed
11 Pudukiam	Do	••	Do. Do.		\$5.85 12 .46	••	2,857 1 10 678 0 4	j

No. 3. Statement showing the particulars of accounts kept for revenue administration in the estate of Kadavur, Trichinopoly district.

In the office. (1) Treasury Branch. 1 Day books (ayan and devasthanam). 2 Bill registers (ayan and devasthanam). 3 Advence register. 4 Book adjustment. 5 Deposit register. 5 Deposit register. 6 Averja posting register. 7 Investment register. 9 Ledger for pannai and other miscellaneous tems. 10 Pannai lease register, 10 Pannai lease register, 11 Cultivation note and account (No. 1). 2 Adangal (No. 1). 3 Sivayijama account (No. 2a). 5 Trea patta sornathyam account (No. 2-c). 5 Transfers in holding (No. 3). 6 Remission account (No. 6). 7 Water-rate account (No. 6). 8 Sivajama account (No. 6). 7 Water-rate account (No. 7). 9 Ledger for pannai and other miscellaneous tems. 10 Pannai lease register. 11 Chitta (No. 10).		
Treasury Branch, 1 Day books (ayan and devasthanam). 2 Bill registers (ayan and devasthanam). 3 Advance register. 4 Book adjustment. 5 Deposit register. 6 Averia posting register. 7 Investment register. 8 Villagewark ist ledger. 9 Ledger for pannaj and other missellaneous tems. 1 Cultivation note and account (No. 2.a). 2 Adapsal (No. 1). 2 Adapsal (No. 2). 3 Sivayiama account (No. 2.a). 4 Tree patta sornathyam account (No. 2.a). 5 Transfers in holding (No. 3). 6 Remission account (No. 6). 8 Villagewark ist ledger. 9 Ledger for pannaj and other missellaneous tems. 1 Cash accounts are checked periodical Disposal system rules a count (No. 2.a). 5 Transfers in holding (No. 3). 6 Remission account (No. 6). 8 Sivajama account (No. 6). 8 Sivajama account (No. 7). 9 Cess accounts are checked periodical Disposal system rules a count (No. 2.a). 5 Transfers in holding (No. 3). 6 Remission account (No. 6). 8 Sivajama account (No. 7). 9 Cess account (No. 9). 1 Cash accounts are checked periodical Disposal system rules a count (No. 7). 5 Register of printed forms. 9 User account (No. 9). 1 Cash accounts are checked periodical Disposal system rules a count (No. 7). 5 Register (No. 1). 6 Adverja posting register. 5 Transfers in holding (No. 3). 6 Remission account (No. 6). 8 Sivajama account (No. 7). 9 Cess account (No. 9). 1 Cash accounts are checked daily and other register. 6 Remission account (No. 7). 9 User account (No. 9). 9 User account (No. 9). 9 User account (No. 9). 1 Cath accounts are checked periodical Disposal system rules a count (No. 7). 9 User account (No. 9). 9 User account (No. 9). 1 User account (No. 9). 2 Village accounts are the count (No. 9). 2 Village account (No. 9). 2 User account (No. 9).		ng.
nam). 25 Petition register. 26 Bill registers (ayan and devastability registers). 27 Dharkast register. 28 Periodical register. 29 Deposit register. 20 Disposal register. 21 Disposal register. 22 Disposal register. 23 Sivay jama account (No. 2-a). 25 Termsfers in holding (No. 3). 26 Transfers in holding (No. 3). 27 Tuvestment register. 28 Stationery register. 30 Index register. 31 Deapatch register. 32 Stationery register. 33 Register of printed forms. 34 Issue of register of kist register of kist register. 35 Ledger for pannal and other register. 36 Averia posting register. 37 Investment register. 38 Register of printed forms. 39 Stationery register. 30 Index register. 30 Index register. 31 Deapatch register. 32 Stationery register. 33 Register of printed forms. 34 Issue of register of kist register. 35 Petition register. 3 Sivay jama account (No. 3). 3 Exemple of Remission account (No. 6). 3 Sivajama account (No. 7). 4 Sivajama account (No. 7). 5 Petition register. 3 Sivay jama account (No. 3). 4 Remission account (No. 6). 5 Village accounts are the oughly checked every ye during jampsandi, (Village jampsandi	• •	
10 Pannailease register. 11 Amanath register. 12 Uncurrent coin register. 13 Written off register. 14 Forest miscellaneous lease register. 15 Forest offence report register. 16 Miscellaneous saic register. 17 Compounding fee register. 18 Nominal value register. 19 Land value register. 19 Land value register. 20 Seigniorage fee register. 21 Pay bills. 22 Acquittance roll. 23 Forest register. 24 Business statement. 25 Rainfall register. 26 House rent register. 27 Default book of the vouchers. 28 House rent register. 29 Register book. 21 Pay bills. 21 Progress report register. 25 Progress report register. 26 House rent register. 27 Default book of the vouchers. 28 House rent register. 29 Register bow holds attachment register. 29 Register showing the grant of house sites. 20 File book of orders. 21 Pay bills. 22 Acquittance roll. 23 Progress report register.	(No. 1). ster. 2 Adangal (No. 2). 3 Sivayijama account (No. 2-a). 4 Tree patta sormathyam account (No. 2-c). 5 Transfers in holding (No. 3). 6 Remission account (No. 6). 7 Water-rate account (No. 6). 1 forms. 8 Sivajama account (No. 6). 9 Cesa account (No. 9). 10 Pul virasu account. 11 Chitta (No. 10). 12 Powthi list (No. 10-a), 12 Powthi list (No. 10-a), 13 Pattas and muchlikas. 14 Kospara (No. 12). 15 Thandal (No. 13). 15A Kist receipt book. 16 Rokka virasu (No. 14). 17 It A, B, C, 18 Irusalinama (No. 15). 18 Litta (No. 16). 19 D.C.B. (No. 16). 19 D.C.B. (No. 16). 19 C.B. (No. 16). 10 Register showing the grant of of house sites.	egisters dically, dies are em and utained Wards g cou- e thor- ry year (Vide

No. 4. Statement showing the demand, collection and balance of rent (kist) from each village in the estate of Kadavur, Trichinopoly district.

					Fasli 1344.		- •	Fasli 1845.		
Number and nam	e of Vi	liage.		Demand.	Collection.	Balance on 1st January 1938.	Demand	Collection	Balance on 1st Jan uary. 1938	
(1				(2)	(3)	(4)	. (5)	(6)	(7)	
1 Mullipadi 2 Palaviduthi 3 Sembianatham 4 Athanur 5 Mavathur 6 Valvanmangalam 7 Kilapagudi 8 Mclapagudi 9 Varavanai 10 Thennalai 11 Pannapatty 12 Keeranur 13 Vellapatti 14 Vadavambody 15 Pappayambody				88. A. P. 3,845 14 0 5,157 15 6 4,823 5 2 3,037 11 6 5,106 1 10 947 2 3 2,754 11 0 4,122 13 2 4,824 4 11 4,059 10 9 4,348 9 6 3,373 8 0 2,462 9 12 2,473 4 2 54,526 7 2	R8. A. P. 3,550	88. A. P. 295 10 9 50 18 1 96 2 0 19 6 2 1 7 11 529 5 3 475 1 10 889 1 4 99 3 9 476 11 11 54 5 6 31 8 7 111 0 6	RS. A. P. 3,858 15 6 5,185 4 9 4,842 10 1 3,064 15 9 5,091 2 10 945 5 2 2,750 12 6 4,125 4 6 4,125 8 1 4,085 10 4 4,085 10 4 3,038 1 0 4,379 5 9 3,374 2 1 2,472 12 2 54,647 3 6	88. A. P. 3,890 14 11 5,083 5 10 4,683 11 0 2,960 4 0 5,077 5 11 861 11 0 1,979 6 9 3,783 0 1 3,946 10 1 3,541 8 8 2,915 2 8 2,915 2 8 2,315 12 0 2,533 12 9 2,322 8 10 50,216 2 11	88. A. P. 468 0 7 101 14 11 158 15 1 104 11 0 13 12 11 83 10 2 771 5 9 842 4 10 891 8 3 524 1 8 122 14 6 558 6 1 80 13 7 150 3 4	
16 D. Edayapatti				10,458 6 10	9,969 9 0	488 13 10	10,484 11 1	9,214 14 0	1,269 18 1	
Number and nam	e of vil	llage.		Demand.	Fasli 1346. Collection. (9)	Balance on 1st January 1938, (10)	Arrear till the end of fasii 1348 as it stood on let January 1938. (11)	Rem		
1 Mullipadi 2 Palaviduthi 3 Sembianatham 4 Athanur 5 Mavathur 6 Valvanmangalam 7 Kilapagudi 8 Melapagudi 9 Varavanai 10 Thennilai 11 Pannapatty 12 Keeranur 13 Vellapatti 14 Vadavambody 14 Pappayambody				88. A. P. 8,881 13 10 5,170 6 8 4,886 1 4 9 5,123 14 9 951 3 4 4,136 9 3 4,844 12 6 4,022 12 1 3,047 9 2 4,417 9 2 4,417 9 2 3,844 5 8 2,610 4 11 2,487 0 0	BS. A. P. 3,143 13 6 4,964 13 7 4,617 12 3 3,049 0 8 5,040 5 11 848 15 0 3,718 10 3 3,718 10 3 3,718 10 3 3,718 10 2,824 1 2 3,38 9 0 3,281 5 0 2,368 4 11 2,152 1 0 47,546 8 4	RS. A. P. 738 0 4 205 9 1 208 5 1 1 83 8 10 102 3 8 1,197 3 8 417 15 0 1,474 4 1 223 8 0 1,078 18 2 103 0 8 251 0 0 334 15 0	R8. A. P. 433 3 10 24 6 1 309 7 10 110 3 11 185 6 2,303 9 1 450 9 5 1,939 12 4 1961 0 7 1,667 0 8 140 12 7 21 15 4 806 0 8	(1) Not even a single is suit or any other suit un the Estates Land Act was filed after my assumpt i.e., since 1st July 1926 vice verse. (ii) Average number of coin which movables trained in a year is ter (iii) Average number of coin which holdings brout to sale is 30. (iv) No interest is collect from the ryots on are of rent as a matter of gr		
16 D. Edayapatti		••	••	10,528 4 8	8,352 11 8	2,170 9 5	842 14 1	Be. 10,595-18-5	.	

Zamin]

No. 5.-Statement showing the number of under-tenants and the amount realized by the pattadars by sub-letting their lands in the estate of Kadavur, Trichinopoly district.

			Wet (1	anks).	Garden	(wells).	Dry (m	navari).
Number and name of village,	Total number of pattadars.	How many pattadars have sub-let.	Number and nature of crops raised.	Amount realized per acre by the pattadar by sub-letting.	Number and nature of crops raised.	Amount realized per acre by the pattadar by sub-letting.	Number and nature of crops raised.	Amount realized per acre by the pattadar by sub-letting.
(1)	(2)	(8)	(4)	(5)	(6)	(7)	(8)	(9)
			4.	BS.		RS.		B8.
1 Mullipadi 2 Palaviduthi 3 Sembinatham 4 Athanur 5 Mavathur 6 Valvanmangalam 7 Kilapagudi 8 Mclapagudi 9 Varavanai 10 Tennilai 11 Pannapatty 12 Keeranur 13 Voilapatti 14 Vadavambody 15 Pappayambody 16 D. Edayapatti	405 411 383 264 359 71 304 402 424 290 323 277 287 190 215 697	575591 511111228	Paddy Cholam Ragi Betel Plantain Turmeric Sugarcane Cotton Chillies Brinjals etc. (Two crops a year).	25 to 40	Tobseco Cotton Cotton Chillies Cholam Ragi Thenai Groundnut Betels Plantain Turmeric Brinjals Onions Sugarcane. Sweetroot Gingili (Two crops and in some cases three crops		Cotton Groundnut Ail grams Cholam Gingili Castor seeds Samai Varagu Cumbu Etc. (One crop a year)	10 to 15.

REMARKS.—Figures shown in column (3) will vary year to year.

No. 6.—Statement showing the rates of rent prevailing in respect of enfranchised whole or minor inam lands comprised in the villages of Kadavur, Trichinopoly district.

Devadaya	m (rate per	acre).	Brahma	dayam (rat	e per acre).	Dharmad	layam (rate	per acre)	Service in	ams (rate	per acr e)_
Wet. (1)	Garden, (2)	Dry. (3)	Wet.	Garden. (5)	Dry. (6)	Wet. (7)	Garden. (8)	Dry. (9)	₩et. (10)	Garden, (11)	Dry (12)
RS, A. P.	28. A. P.	RS. A. P.			BS. A. P.			RS. A. P.	BS, A, P,		RS, A, P
4 13 0	5 0 0		••	**	1 10 0	••	•••	1 10 0	3 8 0	••	1 14 0
_						_			_		

REMARKS, --- Special rates have been fixed for betel, sugarcane and plantain cuitivations which will be rare and limited in extent.

No. 7.-Statement showing the extent of forest in the estate of Kadavur, Trichinopoly district.

Number and name			Grazin	g fees.	Other and the format	
of viliage.	Name of hills.	Extent.	Cattle.	Rate per head per	Other sundry forest fees if any with details.	Bemarks.
(1)	(2)	(3)	(4)	annum. (5)	(6)	(7)
1 Mullipadi	Perumai kombai]	Mulib.		BS, A. P		
1	Panni malai	525 0	Bulls, etc.	0 4 0	Nathi, etc., at Rs. 1-4-0 per cart- load.	
2 Palaviduthi	Mongang kottai Periya malai Usilan karadu	37 8 . 400 0 69 0	Sheep	0 2 0	Fuel at 8 to 6 pies per head-load. Green leaves at 3 pies	shrub jungle. (ii) Average income per year is Rs. 1,000.
3 Sembinatham	Palakaradu Sembinatham malaj Sembinatham malaj Thoppasami malaj Valarumbu Periyamalai Vadugan karadu Perumalkombaj malaj Rast hill Karungaradu Semmalaj Mungi malaj Valamalaj Mudaku malaj	90 \$ 2,818 1 26,250 0 1,050 0 7,500 0 470 0 380 0 185 0 98 12 606 0 4,500 0 4,500 0 459 0 48,731 8 or Ads. 25,801-68	ul la equal t	a fo anat	per head-load,	(iii) Average cost of establishment for conservancy of forests per year is Re 1,656. (iv) No cases were launched against tenants under forest offences.

No. 8.—Statement showing the extent of pannai lands (private lands) in the estate of Kadavur, Trichinopoly district.

Number and name	Name of pannai.	Wet.	Garden.	Dry.	Whether old or recent origin and the nature of	Remarks.
of village.	Name of Pannal.	Extent.	Extent.	Extent.		recuming.
(1)	(2)	(3)	4)	(5)	(6)	(7)
		∆ C8,	ACB,	ACS.		
1 Mullipadi 2 Palaviduthi 3 Athanur 4 Mayathur 5 Keelapagudi 6 Vellapatti 7 D, Eadayapatti.	Mullipadi pannai Kurumbapatti pannai Bruthikonputti and Othapatti (2)* Mavathur pannai Sundarapandi pannai Vellakulam pannai Periya pannai Echankulam pannai Echiunakulam pannai Periya pannai Navakanam, Melaparavu, Chettikulam Pirakarai pannai Chiunakulam pannai Panhai Panhai Chiunakulam pannai	77-13 16-62 32-63 126-37 33-73 60-02 8-09 4-21	16:46 5:36 3:65 0:42 4:35 12:30 3:08 2:26	58-63 174-46 193-52 201-71 107-62 208-27 83-22 191-11 46-53 78-87 154-66 0-52	Ancient from time immemorial tanks, channels and anients formed and jungle shrub lands reciaimed, wells sunk, and brought under cultivation by the zamin several hundred years past at a considerable cost and labour.	Bought-in iands are notifictuded in this state- ruent.

* Given for maintenance to junior members subject to reversionary right to the manin.

Sunnud-i-Milkeut Istimrar, or Deed of Permanent Property granted by the Right Honourable the Governor in Council of Fort St. George, on behalf of the Right Honourable the Secretary of State for India in Council, to Karunaghiry Muttya Naicker, Zamindar of Kadavur in Kullutalai taluk in the district of Trichinopoly.

Whereas for a long series of years your estate of Kadavur consisting of the villages hereinafter named, has been held on a terminable tenure by yourself and your predecessors, and whereas the Government have now determined to confer on you a permanent property in it, it is hereby declared that the assessment of your estate has been fixed from the commencement of fasli 1281 at the annual sum of Rs. 13,410-10-6 which said sum of Rs. 13,410-10-6 shall be, and is hereby accordingly declared by this sunnud to be the permanent annual jumma of your estate, payable in the current coin of the realm, in fixed monthly instalments, agreeably to the separate kistbandi signed by you.

- 2. This permanent assessment of the land tax on your estate is exclusive of the revenue derived from the manufacture and sale of salt and saltpetre; exclusive of the sayer, or duties of every description, whether by sea or land, the entire administration of which the Government reserves to itself; exclusive of the abkari or tax on the sale of spirituous liquors and intoxicating drugs; exclusive of the excise which is or may be levied on commodities or articles of consumption; exclusive of all taxes, personal and professional, as well as of those from markets, fairs and bazaars; exclusive of lakhiraj lands (lands exempt from the payment of public revenue) and of all other alienated lands paying a small quit-rent (which quit-rent, unchangeable by you, is included in the assets of your estate); and exclusive of all lands and roosooms heretofore appropriated to the support of village and police establishments. The Government reserves to itself the entire exercise of its discretion in continuing or abolishing, temporarily or permanently, the articles of revenue included, according to the customs and practice of the country, under the several heads above stated.
- 3. You shall regularly pay in all seasons the amount of the permanent assessment above fixed; the remissions which may have occasionally been granted according to the custom of the country on account of drought, inundation, or other calamity of the season shall now cease and never be revived, and if you should fail to discharge your engagements, your estate and your personal property shall be answerable for the consequence of such failure.
- 4. In the event of your failure, and as often as you shall fail to pay the amount of your permanent assessment according to the monthly instalments set forth in your kistbandi hereinbefore referred to, all arrears of revenue due by you shall be recoverable under and in the manner provided for the recovery of arrears of revenue due by defaulters not holding a Sunnud-i-Milkeut Istimrar or other similar instrument, by Madras Act No. II of 1864, entitled an Act to consolidate the laws for the recovery of arrears of revenue in the Madras Presidency, or by any law which may be hereafter enacted for the same purpose.
- 5. You shall be at free liberty to transfer, without the previous consent of Government or of any other authority, to whomsoever you may think proper, either by sale, gift, or otherwise, your proprietary right in the whole or in any part of your estate; such transfers of your land shall be valid and recognized by the courts and officers of Government, provided they shall not be repugnant to the Muhammadan or Hindu Laws, or to the regulations of the British Government; but unless such sale, gift, or transfer shall have been regularly registered at the office of the Collector, and unless the public assessment shall have been previously determined and fixed on such separated portions of your estate by the Collector, such sale, gift, or transfer shall be of no legal force or effect, nor

shall such transactions exonerate you from the payment of any part of the public land tax assessed on your entire estate previously to such transfer, but your whole estate shall continue to be answerable for the total land tax, in the same manner as if no such transactions had occurred.

- 6. In the event of the sale of any part of your estate for the liquidation of arrears of the assessment, or in satisfaction of the decree of a court of judicature, or in the event of the transfer of any part of your estate by gift, sale, or otherwise, you shall furnish the Collector with true and correct accounts of your entire estate and of the portion of your estate to be so separated for a period not less than the three years preceding such sale or transfer, in order that the due proportion of the public revenue may be fixed thereon. The assessment to be settled on the separated parts of your lands shall always bear the same proportion to the actual produce of the separated portion as the total permanent jumma on your estate bears to the actual produce of the whole estate; so that, if the accounts to be furnished by you should be correct, no partial assessment can happen, nor any increase of the fixed jumma be ever be made under whatever changes or improvements your interests or your pleasure may lead you to introduce into the estate.
- 7. In order that you may at all times be enabled to comply with the conditions of the 6th Article of this sunnud, by which you are bound to furnish true and correct accounts of your estate when required by the Collector, you shall support the regular and established number of karnams in the several villages of your estate. The karnams shall be appointed from time to time by you, and shall obey all regular orders issued by your authority, but they shall not be liable to be removed from their offices, except by the sentence of a court of judicature, or the order of an officer of Government, as may be determined by law. In the event of your having, or of your under-farmers, tenants, or ryots having cause of complaint against the karnam of any village for a breach of duty, you shall be at liberty to institute, at your own peril, a suit in any court of competent jurisdiction for the purpose of bringing such karnam to trial and punishment; but in the event of your dispossessing a karnam of his office without such previous regular process, or without the order of a competent officer of Government, you shall be liable to make such satisfaction for the injury as any court of competent jurisdiction may decree. Where a karnam may be dismissed from his office by the sentence of a court of judicature, or the order of an officer of Government, you shall in the first instance, select a successor from the family of the last incumbent, provided any member of that family shall be capable of the duty of karnam; but if no member of it shall be capable of discharging that duty, you shall exercise your discretion in the appointment of a proper person. The name of the person appointed to succeed shall be reported to the Collector.
- 8. You shall aid and assist the officers of Government in apprehending and securing offenders of all descriptions; and you shall inquire and give notice to the Magistrates of all robbers or disturbers of the public peace who may be found or who may seek refuge in your estate.
- 9. You shall enter into engagements with your ryots for a rent either in money or in kind, and shall, within a reasonable time, grant to each ryot, a patta or cowle, clearly defining the amount to be paid by him, and explaining every condition of the engagement and you shall grant or cause to be granted regular receipts to the ryots for all discharges in money or in kind made by them to you or for your accounts. If after the expiration of a reasonable period of time from the execution of your cabooleat, you shall neglect or shall refuse to comply with the demand of your under-farmers or ryots for the pattas and receipts abovementioned, you shall be liable to be sued in any court of competent jurisdiction and you shall also be liable to such damages as may be decreed by such court to the complainant.
- 10. Continuing to conform to the above stipulations, to render allegiance to the British Government, and to obey all the laws and regulations which are now or may be hereafter in force in British India, you are hereby authorized and empowered to hold in perpetuity to your heirs, successors, and assignees at the permanent assessment herein named the estate of Kadavur.
 - 11. List of villages composing the estate of Kadavur-
 - (1) Mallepadee.
 - (2) Pallividithee.
 - (3) Shembianattam.
 - (4) Authanur.
 - (5) Mauvattur.
 - (6) Valvanamungalam.
 - (7) Keelapagoothee.
 - (8) Melapagoothee.

- (9) Varavanie.
- (10) Thennelie.
- (11) Pannapatti.
- (12) Keeranur.
- (13) Vellapatti.
- (14) Vadavumbadi.
- (15) Paupiambadi.

II Q.P. III-7-A

Given in Fort St. George, this 21st day of November 1871, by the Right Honourable the Governor in Council on behalf of the Right Honourable the Secretary of State for India in Council.

(Signed) Napier.

(True copy)

(Signed) D. D. WARREN,

FORT ST. GEORGE, 7th December 1928.

Revenue Department.

JAMABANDI CHECK MEMORANDUM FOR THE VILLAGES OF KADAVUR SAMASTHANAM. Village number and name.

- 1. Cultivation note and account (No. 1).—(i) Compare this account with that of adangal and note the omissions if any and also compare the jasti and sivajima savalpattis to see if all the items to be brought to assessment have been duly brought to savalpattis (sivajima and jasti).
- (ii) Note if the cultivation of crops has been duly entered every month regularly and whether the karnam has submitted the abstracts to the zamin office regularly every month.
- 2. Adangal (No. 2).—(i) Compare with the last year's adangal and also with the current chitta from first number to the last.
- (ii) See that all wells and 2 C. trees are duly entered in the remarks column against each Pai. No.
- (iii) Note the total number of fields azmoished by the Revenue Inspector against each head noted below:—

				Total num fields.	ber of	In		b / Revenu pector.	ю <u>17</u>
Pul	••								
Dry	• •	• •							
Sivajima			• •						
Pannai lands	• •	• •							
2C. Trees.		• •	• •						
Water rate cases	,	• •	• •						
Jasti cases		•••							
Bought-in lands	• •								
B.—This account sho	uld be very	carefully	comp	ared with	faisal	oluen	account	availahla	wit.k

- N.B.—This account should be very carefully compared with faisal olugu account available with the karnams necessarily by the Revenue Inspector during his camp in the villages concerned.
- 3. Sivajima account (No. 2-A).—(i) Compare all the items carefully with the last year's account and with the current sivajima savalpattis and see whether the assessment has been correctly calculated.
 - (ii) Note the total number of sivajima cases pending disposal.
- 4. Tree patta Sornadhayam account (No. 2-C).—(i) Compare all the items carefully with the last year's 2-C., and with the current year's tree tax and remission savalpattis.
 - (ii) Note the total number of trees brought to tax this year-
 - (a) By the karnams in response to the orders issued from this office.
 - (b) By the surveyors.
 - (c) By the Revenue Inspectors.
 - (iii) Note if all the trees shown in this account have been duly numbered by tar.
- 5. Transfers in holdings (No. 3).—See whether all orders communicated from this office to the karnams have been duly entered in this account and check if the changes as ordered have been duly incorporated in the accounts concerned (viz., Nos. 2, 2-A, 2-C, 5, 10 and pul-virasu).
- N.B.—To be checked by the office with reference to the index and with the original orders wherever necessary.
- 6. Remission account (No. 5).—Verify carefully with reference to orders passed on the remission petitions.
- 7. Water-rate account (No. 6).—Verify with account Nos. 1 and 2 and also with orders passed on savalpattis and see whether the water-rate is correctly calculated.

47

Kadavur

- Zamin]
- 8. Sivajima account (No. 7).—(i) Compare all the items carefully with the last year's account and also with the current year's 2-A and 2-C.
- 9. Cess account (No. 9).—Verify all the items carefully with account No. 7 and see if cesses are correctly calculated.
- 10. Pul-virasu account (No. 10).—Compare all the items carefully with the last year's virasu and with the current year's jasti savalpatti and also see if the calculation of assessment has been correctly made as per taram and rate.
- 11. Chitta (No. 10).—(i) Compare with last year's chitta from beginning to end and also see if the current orders are correctly entered and also compare with account Nos. 2, 2-C, 3, 5, 6, 7, 9 and pul-virasu.
- (ii) A note should be made against each ryot as " 387" If the ryot is dead the word '' பவுத்தி " should be entered.
 - (iii) Serial number should be given for the ryots in the joint pattas.
 - (iv) See if the assessment and cesses have been correctly calculated.
- 12. Powthi list (No. 10-A).—Note the total number of cases for which powthi lists are pending submission by the karnam. What does the karnam say for the non-
- 13. Pattas and muchilkas.—Compare all the pattas carefully with account No. 10. Initials of the officials should be affixed with date in token of having carefully compared them. Note the total number of pattas to be delivered to the ryots.
 - 14. Kospara (No. 12).—Verify with account No. 10.
- 15. Cash accounts—(i) Thandal (No. 13).—Does the entry tally with counterfoil receipts?
- (ii) Ledger (No. 14).—Check if all the items shown in No. 13 are duly posted in this account then and there.
- (iii) Irusalnama (No. 15).—Note if there is any delay in sending remittance every week.
- (iv) Individualwar demand, collection and balance (No. 16).—Check if this account is correctly written up. Reconcile with office demand, collection and balance and ledger.
- (v) Interest account (No. 17).—See that interest is correctly calculated and · collected on the outstanding arrear.
 - (vi) (a) Arrears fasliwar, as it stood on-

Rs.

Fasli 13

- (b) What does the headman say for his slackness in collecting the arrear? His explanation should be got and attached.
- 16. Register showing the grant of house-site.—Does the karnam maintain this register properly? Verify with reference to orders passed granting house-sites.
- 17. File book of orders.—See whether all the orders communicated to the village officers are duly pasted in the file book datewar neatly.
- 18. General—Note.—(i) (a) Total number of tanks solely belonging to the zamin (private tanks).
 - (b) Total number of poramboke tanks.
 - (c) Total number of streams and varis.
 - (d) Total number of sivajima cases disposed of.
 - (e) Total number of cases of bought-in lands disposed of.
 - (f) Total number of patta transfer cases disposed of.
 - (g) Total number of powthi cases disposed of.
 - (h) Total number of fields brought to savalpatti (jasti).
 - (i) Total number of water-rate and fasljasti cases brought to account.
 - (j) Total number of new cases of sivajima brought to account.
- (k) Total number of cases in which excess area was discovered in patta holdings by actual measurement.
 - (1) Total rent of bought-in lands held on patta in the name of the zamin.
 - (m) Total number of cases in which notices under section 112 were sent.
 - (n) Total number of cases in which movables were distrained.
 - (o) Total number of rent suits filed.
- (p) Total number of cases in which pullu concession was granted.
 (q) Total number of fruit-bearing trees to which tax was remitted on collection -of nominal value, etc.

- (7) Total amount of rent written off as irrecoverable.
- (s) Note the total demand of the village (rent).
- (ii) (a) Whether all the religious and service inam lands excluding the service inams of the village officers and menials, are in possession of the holders of inams concerned and whether they perform the required services properly. Note the alienations if any.
- (b) Is there any Co-operative Credit Society and if so, does it run satisfactorily and harmoniously in the interest of all the members concerned?
- (c) Is there a school and if so, is it a private aided one or managed by the taluk or village panchayat board?
- (\hat{d}) Is there a village panchayat duly registered under the Act, and if so, does it work well in the interest of the people concerned?
- (e) Is there a village panchayat court duly registered under the Act and how does it work if there is one?
 - (iii) (a) Was there any epidemic and if so what steps were taken to prevent it?
- (b) Do the villagers keep their premises and village-sites clean? If not, they should be advised to have them clean. Informal panchayats may be organized in each hamlet to look after sanitation and religious affairs.
 - (c) Do the villagers keep the drinking water wells free from contamination?
 - (d) Do the Adi-Dravidas feel any difficulty in getting water for drinking purposes?
 - (e) Are the paths and cart-tracks in good condition?
- (iv) Are there any men of bad character and if so, whether the headman has reported their names to the police officer?
- (v) Note the total number of hamlets attached to the village, the number of houses and population as per last census.
- (vi) Enquire and note if publicity is given in the villages that lands will be assigned free for discharged soldiers who have rendered field services in the past Great War and also for the poor Adi-Dravidas.
- (vii) Note if the old records are duly sent to the zamin office by the village officers and acknowledgment got?
 - 19. Note briefly the general conduct of the village officers and menials.

Memorandum by M.R.Ry. A. M. Ramaswami Kalingarayar Avargal, Poligar of Uttukuli, dated 29th December 1937.

Sunnud-I-Milkeut Istimrar or deed of permanent property, granted by the Right Honourable the Governor in Council of Fort St. George, on behalf of the Right Honourable the Secretary of State for India in Council, to Muthukrishnaswami Kalingaraya Gounder, Zamindar of Uttukuli.

Whereas for a long series of years your estate of Uttukuli consisting of the villages hereinafter named has been held on a terminable tenure by yourself and your predecessors, and whereas the Government have now determined to confer on you a permanent property in it, it is hereby declared that the assessment of your estate has been fixed from the commencement of fash 1281 at the annual sum of Rs. 4,393-0-8 which said sum of Rs. 4,393-0-8 shall be, and is hereby accordingly declared by this sunnud to be the permanent annual jumma of your estate, payable in the current coin of the realm, in fixed monthly instalments agreeably to the separate kistbandi signed by you.

2. This permanent assessment of the land tax on your estate is exclusive of the revenue derived from the manufacture and sale of salt and saltpetre; exclusive of the sayer, or duties of every description, whether by sea or land, the entire administration of which the Government reserves to itself; exclusive of the abkari or tax on the sale of spirituous liquors and intoxicating drugs; exclusive of the excise which is or may be levied on commodities or articles of consumption; exclusive of all taxes, personal and professional, as well as of those from markets, fairs and bazaars; exclusive of lakhiraj lands (lands exempt from the payment of public revenue) and of all other alienated paying a small quit-rent (which quit-rent, unchangeable by you, is included in the assets of your estate); and exclusive of all lands and roosooms heretofore appropriated to the support of village and police establishments. The Government reserves to itself the entire exercise of its discretion in continuing or abolishing, temporarily or permanently, the articles of revenue included, according to the custom and practice of the country, under the several heads above stated.

- 3. You shall regularly pay in all seasons the amount of the permanent assessment above fixed; the remissions which may have occasionally been granted according to the custom of the country on account of the drought, inundation, or other calamity of the season shall now cease and never be revived, and if you should fail to discharge your engagements, your estate and your personal property shall be answerable for the consequence of such failure.
- 4. In the event of your failure, and as often as you shall fail to pay the amount of your permanent assessment according to the monthly instalments set forth in your kistbandi hereinbefore referred to, all arrears of revenue due by you shall be recoverable under and in the manner provided for the recovery of arrears of revenue due by defaulters not holding a Sunnud-i-Milkeut Istimrar or other similar instrument, by Madras Act No. II of 1864, entitled an Act to consolidate the laws for the recovery of arrears of revenue in the Madras Presidency, or by any law which may be hereafter enacted for the same
- 5. You shall be at free liberty to transfer, without the previous consent of Government or of any other authority, to whomsoever you may think proper, either by sale, gift, or otherwise, your proprietary right in the whole or in any part of your estate; such transfers of your land shall be valid and recognized by the courts and officers of Government, provided they shall not be repugnant to the Muhammadan or the Hindu laws, or to the regulations of the British Government; but unless such sale, gift or transfer shall have been regularly registered at the office of the Collector, and unless the public assessment shall have been previously determined and fixed on such separated portions of your estate by the Collector, such sale, gift or transfer shall be of no legal force or effect, nor shall such transactions exonerate you from the payment of any part of the public land tax assessed on your entire estate previously to such transfer, but your estate shall continue to be answerable for the total land tax, in the same manner as if no such transaction had occurred.
- 6. In the event of the sale of any part of your estate for the liquidation of arrears of the assessment, or in satisfaction of the decree of a court of judicature, or in the event of the transfer of any part of your estate by gift, sale, or otherwise, you shall furnish the Collector with true and correct accounts of your entire estate and of the portion of your estate to be so separated for a period not less than the three years preceding such sale or transfer in order that the due proportion of the public revenue may be fixed thereon. The assessment to be settled on the separated parts of your lands shall always bear the same proportion to the actual produce of the separated portion as the total permanent jumma on your estate bears to the actual produce of the whole estate; so that if the accounts to be furnished by you should be correct, no partial assessment can happen, nor any increase of the fixed jumma be ever made under whatever changes of improvements your interests or your pleasure may lead you to introduce into the estate.
- 7. In order that you may at all times be enabled to comply with the conditions of the 6th article of this sunnud, by which you are bound to furnish true and correct accounts of your estate when required by the Collector, you shall support the regular and established number of karnams in the several villages of your estate. The karnams shall be appointed from time to time by you, and shall obey all regular orders issued by your authority, but they shall not be liable to be removed from their offices, except by the sentence of a court of judicature, or the order of an officer of Government, as may be determined by law. In the event of your having, or of your under-farmers, tenants or ryots having cause of complaint against the karnam of any village for a breach of duty, you shall be at liberty to institute, at your own peril, a suit in any court of competent jurisdiction for the purpose of bringing such karnam to trial and punishment; but in the event of your dispossessing a karnam of his office without such previous regular process or without the order of a competent officer of Government, you shall be liable to make such satisfaction for the injury as any court of competent jurisdiction may decree. Where a karnam may be dismissed from his office by the sentence of a court of judicature or the order of an officer of Government, you shall, in the first instance, select a successor from the family of the last incumbent, provided any member of that family shall be capable of the duty of karnam; but if no member of it shall be capable of discharging that duty, you shall exercise your discretion in the appointment of a proper person. The name of the person appointed to succeed shall be reported to the Collector.
- 8. You shall aid and assist the officers of the Government in apprehending and securing offenders of all descriptions; and you shall enquire and give notice to the Magistrates of all robbers and disturbers of the public peace who may be found or who may seek refuge in your estate.

- 9. You shall enter into engagements with your ryots for a rent either in money or in kind, and shall, within a reasonable time, grant to each ryot a patta or cowle, clearly defining the amount to be paid by him, and explaining every condition of the engagement, and you shall grant, or cause to be granted, regular receipts to the ryots for all discharges in money or in kind made by them to you or for your account. If after the expiration of a reasonable period of time from the execution of your kabuliyat, you shall neglect or shall refuse to comply with the demand of your under-farmers or ryots for the pattas and receipts above mentioned, you shall be liable to be used in any court of competent jurisdiction, and you shall also be liable to such damages as may be decreed by such court to the complainant.
- 10. Continuing to conform to the above stipulations, to render allegiance to the British Government, and to obey all the laws and regulations which are now or may be hereafter in force in British India, you are hereby authorized and empowered to hold in perpetuity to your heirs, successors, and assigns at the permanent assessment herein named the estate of Uttukuli.

11. List of villages composing the estate of Uttukuli-

(1) Uttukuli.

(2) Moothoor.

(3) Bodipolliem.

(4) Coolathoor.

(5) Servakaranpolliem.

(6) Rasisettipolliem.

(7) Iyempolliem.

(8) Nulloothoocooly.

(9) Coomarapolliem.

(10) Timmancoothoo.

Given in Fort St. George, this 25th day of July 1871, by the Right Honourable the Governor in Council on behalf of the Right Honourable the Secretary of State for India in Council.

NAPIER.

- I. A statement showing the rates of rent prevailing in each village composing this zamin is enclosed. The rates appear to have been fixed with reference to the quality of the soil, and not with reference to the nature of the crops grown. There are no facilities for irrigation in this zamin. The rent was originally fixed to be paid in money only. The existing rates were adopted at the time of grant of permanent settlement. These rates appear to have been followed in the preparation of the paimash account also. No attempt appears to have been made to increase the existing rates at any time in this zamindari.
- 2. A moiety of the cesses due to the Government is being collected from the ryots and the same is included in the pattas granted to them. No other levy is collected from the ryots.
- 3. There are no tanks or other water sources in this estate. No tank-beds have been assigned for cultivation.
- 4. An extent of 2.91 acres of waste lands in Uttukuli village have been assigned for cultivation since 1908.
- 5. The accounts as per the manual of village accounts for estate villages prepared by the Government have been maintained in all the villages of the zamin. The village officers collect the zamin dues and remit the collections on the 5th and 20th of every month according to orders issued to them. In the zamin office, a cash book is maintained for entering the remittances made by the village officers. The village officers keep two remittance books. They are the thandal and irusal accounts. These accounts will be fully written up and produced in the zamin office at the time of each remittance for being checked. The thandal account would show the particulars of collections from each pattadar at a time. The irusal would show only the lump sum remitted on a day without any reference to the persons from whom the amounts were collected. At the close of every fashi, these accounts are returned to the zamin office for safe custody.
- 6. A statement showing the demand, collection and balance for each village for fashi years 1343, 1344, 1345 and 1346 is enclosed.
- 7. The information required in this paragraph is not available in the zamin office. However, it is understood on enquiry that many of the rich ryots have sublet their ryoti lands to third persons for an annual rental ranging from Rs. 20 to Rs. 25 per acre.
- 8. There are no mokhas, agrabarams or shrotriyams in this zamin. There are no inam villages also. One plot of land in Uttukuli village and another in Bodipalaiyam village have been given as service inams for service in certain temples, for which a quitrent of Rs. 7-10-0 is being collected from the inamdars and remitted to the Government treasury along with the peshkash.

- 9. There are no forests of any kind in this zamin.
- 10. There are no 'private lands' belonging to the zamin.
- 11. The survey of the estate was conducted by the Government seven years ago at the expense of the zamin. No arrangement has been made for the maintenance of the survey marks.
- Kabuliat or instrument of assent and agreement on the part of Muthu Krishnaswami Kalingaraya Goundar, Zamindar of Uttukuli, to the Sunnud-i-Milkeut Istimrar or deed of permanent property granted to him by the Right Honourable the Governor-in-Council of Fort St. George on behalf of the Right Honourable the Secretary of State for India, bearing dated the 25th day of July in the year 1871.
- 1. I, Muthu Krishnaswami Kalingaraya Goundar, Zamindar of Uttukuli, being fully impressed with the beneficient intentions of Government, as distinctly enumerated in the Sunnud-i-Milkeut Istimrar or deed of permanent property conferred upon me by the Right Honourable the Governor-in-Council of Fort St. George, on behalf of the Right Honourable the Secretary of State for India, do by this my kabuliat or instrument of assent and agreement covenant and agree as follows, viz.
- 2. Whereas for a long series of years my estate of Uttukuli, consisting of the villages hereinafter named, has been held on a terminable tenure by myself and my predecessors, and whereas the Government have now determined to confer on me a permanent property in it, and have declared that the assessment of my estate has been fixed from the commencement of fasli 1281 at the annual sum of Rs. 4,393-0-8, which said sum of Rs. 4,393-0-8 is and is hereby acknowledged by me to be the permanent annual jumms of my estate payable in the current coin of the realm, in fixed monthly instalments, agreeably to the separate kistbandi signed by me.
- 3. This permanent assessment of the land tax on my estate, I acknowledge to be exclusive of the revenue derived from the manufacture and sale of salt and saltpetre; exclusive of the sayer, or duties of every description whether by sea or land, the entire administration of which the Government reserve to itself; exclusive of the abkari or tax on the sale of spirituous liquors and intoxicating drugs; exclusive of the excise which is or may be levied on commodities or articles of consumption; exclusive of all taxes, personal and professional, as well as of those from markets, fairs and bazaars; exclusive of lakhiraj lands (lands exempt from the payment of public revenue) and of all other alienated lands paying a small quit-rent (which quit-rent unchangeable by me is included in the assets of my estate) and exclusive of all lands and roosooms heretofore appropriated to the support of village and police establishments. I know also that Government reserve to itself the entire exercise of its discretion in continuing or abolishing, temporarily or permanently, the articles of revenue included, according to the custom and practice of the country, under the several heads above stated.
- 4. I undertake regularly to pay in all seasons the amount of the permanent assessment above fixed and acknowledged by me. I know that the remissions which have occasionally been granted according to the custom of the country on account of drought, inundation, or other calamity of the season will now cease, and never be revived; and if I should fail to discharge my engagements, my estate and my personal property will be answerable for the consequence of such failure.
- 5. In the event of my failure, and as often as I shall fail to pay the amount of my permanent assessments, according to the monthly instalments set forth in my kistbandi hereinbefore referred to, all arrears of revenue due by me shall be recoverable under and in the manner provided for the recovery of arrears of revenue due by defaulters not holding a Sunnud-i-Milkeut Istimrar or other similar instrument by Madras Act No. 2 of 1864, entitled "an Act to consolidate the laws for the recovery of arrears of revenue in the Madras Presidency," or by any law which may be hereafter enacted for the same purpose.
- 6. I am at free liberty to transfer, without the previous consent of Government or of any other authority to whomsoever I may think proper, either by sale, gift, or otherwise, my proprietary right in the whole or in any part of my estate; such transfers of my land will be valid and recognized by the courts and officers of Government provided they are not repugnant to the Muhammadan or Hindu laws, or to the regulations of the British Government; but unless such sale, gift, or transfer shall have been regularly registered at the office of the Collector, and unless the public assessment shall have been previously determined and fixed on such separated portions of my estate by the Collector, such sale, gift, or transfer will be of no legal force or effect, nor will such transactions exonerate me from the payment of any part of the public land tax assessed on my entire estate previously to such transfer, but my whole estate will continue to be answerable for the total land tax, in the same manner as if no such transaction had occurred.

- 7. In the event of the sale of any part of my estate for the liquidation of arrears of assessment, or in satisfaction of the decree of a court of judicature or in the event of the transfer of any part of my estate by gift, sale or otherwise, I promise and agree to furnish the Collector with true and correct accounts of my entire estate and of the portion of my estate to be so separated for a period not less than the three years preceding such sale or transfer, in order that the due proportion of the public revenue may be fixed thereon. The assessment to be settled on the separated parts of my lands will always bear the same proportion to the actual produce of the separated portion, as the total permanent jumma on my estate bears to the actual produce of the whole estate so that, if the accounts to be furnished by me should be correct, no partial assessment can happen, nor any increase of the fixed jumma be ever made under whatever changes or improvements my interests or my pleasure may lead me to introduce into the estate.
- 8. In order that I may at all times be enabled to comply with the conditions of the 7th article of this sunnud, by which I am bound to furnish true and correct accounts of my estate when required by the Collector, I promise to support the regular and established number of karnams in the several villages of my estate. The karnams will be appointed from time to time by me, and will obey all regular orders issued by my authority, but they will not be liable to be removed from their offices, except by the sentence of a court of judicature, or the order of an officer of Government, as may be determined by law. In the event of my having, or any of my under farmers, tenants, or ryots having cause of complaint against the karnam of any village, for a breach of duty, I am at liberty to institute, at my own peril, a suit in any court of competent jurisdiction for the purpose of bringing such karnam to trial and punishment; but in the event of my dispossessing a karnam of his office without such previous regular process, or without the order of a competent officer of Government, I am liable to make such satisfaction for the injury as any court of competent jurisdiction may decree. Where a karnam may be dismissed from his office by the sentence of a court of judicature, or the order of an officer of Government, I will, in the first instance, select a successor from the family of the last incumbent, provided any member of that family shall be capable of the duty of karnam; but if no member of it shall be capable of discharging that duty, I am at liberty to exercise my discretion in the appointment of a proper person. The name of the person appointed to succeed will be reported by me to the Collector.
- 9. I engage to aid and assist the officers of Government in apprehending and securing offenders of all descriptions and to enquire and give notice to the magistrate of all robbers or disturbers of the public peace, who may be found or who may seek refuge in my estate.
- 10. I promise and agree to enter into engagements with my ryots either for a rent in money or in kind, and within a reasonable time to grant to each ryot a patta or cowle, clearly defining the amount to be paid by him, and explaining every condition of the engagement, and I will grant or cause to be granted regular receipts to the ryots for all discharges in money, or in kind, made by them to me, or for my account. If, after the expiration of a reasonable period of time from the execution of this my kabuliyat, I should neglect or refuse to comply with the demand of my under-farmers, or ryots, for the pattas and receipts abovementioned, I shall be liable to be sued in any court of competent jurisdiction, and shall be liable also to such damages as may be decreed by such court to the complainant.
- 11. Continuing to conform to the above stipulations to render allegiance to the British Government, and to obey all the laws and regulations which are now or may be hereafter in force in British India, which I now engage to do, I am authorized and empowered to hold in perpetuity to my heirs, successors, and assigns at the permanent assessment herein named the estate of Uttukuli.

In testimony of all of which I have hereunto affixed my seal and signature in the presence of the acting Head Assistant Collector of Coimbatore, this 23rd day of November in the year 1871.

(1) Uttukuli.

(2) Muttur.

(3) Bodipolliam.

(4) Kolattur.

(5) Servaikaranpolliam.

(6) Rasisettipolliam.

(7) Ayyampolliam.

(8) Nalloottookooly.

(9) Komarapolliam. (10) Timmancoothu.

Zamindar.

(Signed) Muthu Krishnaswami Kalingaraya Goundar,

(Signed) W. Austin,

Acting Head Assistant Collector of Coimbatore.

					Red land. Genes			Red land. மணல்	
ne of	village).		Ĭ.	111	ш	ī	п	ш
(1)				(2)	(3)	(4)	(5)	(6)	(7)
Am	••	••	••	BS, A. P. 1 11 7 1 10 7 1 8 10 1 8 5	1 8 7 1 8 7 1 8 2 1 3 0	RS. A. P. 1 5 6 1 5 6 1 5 6	1 8 8 1 9 11 1 8 8 1 8 6 1 2 2	BS. A. P. 1 5 6 1 5 8 1 5 5 1 0 4	RS. A. P. 1 3 0 1 2 5 1 2 4
ID.	••	••	••	1 11 8 1 11 0	1 8 7 1 5 6 1 0 10	1 8 10 1 2 5 1 0 8 1 0 10	1 8 7 1 2 5 1 2 5	1 '5 7 1 4 1 1 0 10 1 0 4	1 8 7 1 2 5 0 13 9 0 18 10
of vi	llage.			6	arden red land.		•	Thottam.	
(1)				(8)	II (9)	111 (10)	(11)	II (12)	III (13)
yanı m	••			R8. A. P. 4 2 8 4 3 4 8 13 6 4 3 7 3 13 3 4 4 1 4 8 8	RS. A. P. 3 13 2 3 13 2 3 13 2 3 13 6 3 13 6	RS. A. P. 3 2 0 3 7 11 4 3 9 4 3 8	RS. A. P. 3 13 1 3 13 7 3 14 2 3 12 1 3 13 1	BS. A. P. 3 4 2 3 4 4 3 13 7 3 13 1	85. A. P. 3 4 0 3 13 1 2 2 2
	(1) of vi	(1)	of village.	(1)	(1) (2) BS. A. P. 111 7 110 7 1810 185 Am 111 8 111 8 111 0 11 0 11 0 11 0 11 0 11 0 11 0 11 0 11 0 11 0 11 0	(1) (2) (3) BS. A. P. BS. A. P. 110 7 1 8 7 1 10 7 1 8 7 1 8 10 1 8 2 1 8 5 1 8 0 1 8 5 1 8 0 1 10 7 1 8 7 1 11 0 1 8 6 1 0 10 of village. Garden red land. (1) (8) (9) BS. A. P. BS. A. P. 1 11 (8) (9) BS. A. P. BS. A. P. 1 11 (8) (9) BS. A. P. BS. A. P. 1 11 (8) (9) BS. A. P. BS. A. P. 1 11 (8) (9) BS. A. P. BS. A. P. 1 11 (8) (9) BS. A. P. BS. A. P. 1 11 (8) (9) BS. A. P. BS. A. P. 1 11 (8) (9) BS. A. P. BS. A. P. 1 11 (1) (1) (2) (3) (3) 1 11 (3) (4) (4) (4) (4) (4) (4) (4) (4) (4) (4	Control Cont	Company Comp	Thottam. Comparison of village. Compariso

Statement showing the demand, collection and balance for each group of villages in the Uttukuli zamin for the fasli years 1343, 1344, 1345 and 1346.

Name of the group. (1)					Year. (2)		Demand. (3)		Collection. (4)			Balano (5)	Balance. (5)		
							RS.	▲.	P.	RS.	A	₽.	R8.	٨,	P.
Uttukuli group .			• •			1343	4,710	10	8	4,611	7	2	99	3	6
D _A						1344	4,710	10	8	4,710	10	8			
Do, .				• •		1345	4,710	10	8	4,405	0	0	305	10	8
Do				• •		1346	4,710	10	8	4,426	9	8	284	1	0
Bodipalaiyam gro	up					1343	3,323	11	5	3,274	7	5	49	4	_o
Do.	-					13 44	3,323	11	5	2,645		6	678	2	11
Do.			• •	٠,		1345	3,323	11	5	3,154	12	11	168	14	6
Do.				• •		1346	3,233	11	5	3,196	13	11	126	13	8
Ayyampalaiyam g	group	• •			••	1343	2,187	13	5	2,183		8	4	8	9
Do,						1344	2,187	13	5	2,187		5			
Do.						1345	2,187	13	5	2,187	13	5	• •		
Do.						1346	2,187	13	5	1,995	6	6	192	6	11
Thimmanguthu g	roup					1343	3,002	3	1	2,981	15	11	20	3	2
Do.	_					1344	3,002	3	1	2,695	6	11	306	12	2
Do.						1345	3,002	3	1	2,892	5	2	109	13	11
Do,						1346	3,002	3	1	2,752	15	8	249	5	3

History of the Uttukkuli Zamindari.

Uttukkuli, situated two miles west of Pollachi, is a very important village, belonging to the Poligar of Uttukkuli, an illustrious scion of the most ancient and aristocratic family in the district of Coimbatore.

From the available records relating to this poliam, it has become possible to trace its origin with a certain amount of certainty to the times of the Chola King, Authondai Chakravarthi.

The founder of this dynasty of Poligars of Uttukkuli was one Kalingan who was then a petty ruler of Periyanadu Nadumandalam inhabited by 'Vellalars,' a very powerful and independent community in those days. The said Chola King conquered Nadumandalam and with a view to disperse these Vellalars from their stronghold, he sent Kalingan with his followers to Konganadu—a stratagem usually resorted to by the victorious kings in those times—appointed him the chief of Pundurai, one of the twenty-four portions into which this district (mostly covered with dense forest at that time) was divided. Kalingan made Vellodu (still a village of some importance near Erode) his capital and constructed a temple there dedicating it to Padagavalli Nachiar which is still a sacred shrine in those parts. Desiring to convert the dry lands in that part of the district into nanja ones, he constructed a channel in 1100 A.D. (4200 Kaliyuga), from the bed of the river Bhavani up to Kodumudi and called it Kalingan channel (came later to be known as the Kalingan channel which is still the sale source for the irrigation of the wet lands of that portion of the district. The paddy raised on these wet lands, ever since, is known as 'Kalingan paddy.' Next to the anicut near Bhavani, there is a statue of Kalingan which is still worshipped by the people.

After some time, the pattagars of the other divisions became so jealous of him and troublesome that he went to Kavalikkanadu near the Anamalai Hills, built some huts and lived there with his family and cattle. Later, when these parts came under the sway of Deva Rayar who was then the ruler of Pennukonda Vijianagar, he was so much pleased with Kalingan and in recognition of his past glory conferred upon him the title of "Rayar" in perpetuity, made him the chief of Kavalikkanadu and granted him a sannad with all the honours and insignia of royalty to rule over that part of the country. Kalingan cleared the forest, formed a village and called it "Uttukkuli." It took its name from water-pits and springs sunk by his shepherds for his cattle (uttu means spring; kuli means pit). There he built his palace and began to rule the country as the Poligar of Uttukkuli. He built a temple there and consecrated it to his family deity Agathuramman. He reclaimed all the lands in his poliam, dug up wells and channels for irrigation purposes and ruled over his poliam with glory and happiness. It extended at that time forty miles from east to west and twenty miles from north to south and was bounded on the north by Ellaipallam, on the east by Thalakaraipallam of Ponkulikkinadu, on the south by Nallurkkanadu Palar, and on the west by the Kambalathurai Manali river. (This grant by the ruler of Pennukonda Vijianagar was given in the year 1207 A.D. (Kaliyuga, 4308) as evidenced by the Hindi records now available in the office of the Collector of Coimbatore district).

The period from the second to eighth poligar was uneventful. The ninth Poligar Nanjaia Kalingarayar who ruled between 1412 to 1439 pleased Viswanatha Naick, the then king of the Pandiyan country, by defeating some of his rebellious poligars and earned from the Pandian king the title of 'Parakrama' (Valiant). The said Naick appointed him as the commander of the 51st kothalam or fort, and assigned the poliam as a free jaghir. This state of affairs continued till the 18th poligar. The poligars from the 19th to the 23rd were obliged to guard the country below the ghauts which was under the sway of both Madura and Mysore Samasthanams.

The 23rd poligar Nanjia Kalingarayar (1688–1788) was ordered by Immudi Raja Wadayar, the ruler of Mysore, to lead an army and subdue the ruler of Coorg who was then opposing Mysore. He returned victorious and received magnificent presents such as a gold gilt palanquin. The said Raja fixed a peshkash of 750 pns. for the nine villages of the poliam. The poligars had then under them 5,000 footmen and 5,000 horsemen and one kadagam of elephants. They stationed themselves on Anamalai, captured elephants and supplied them to the Mysore Palace. They were guarding Anamalai and Marchinaiken-palaiyam. In consideration of the services they were allowed to levy tolls on goods passing through their country.

The period of the 24th to 28th poligar was disastrous to the poliam. A defeat at the hands of the Raja of Kallikota (Calicut) at Ellapalli during the period (1756 to 1785) deprived them of the right to collect tolls and a huge part of the poliam.

The period of the 29th poligar (1791 to 1821), Kumaraswami Kalingarayar, was the darkest in the history of the poliam, for it was then a prey to the oppression and harassment of *Tippu Sultan*. But, in spite of the troubles and torments of *Tippu Sultan*, the poligar remained loyal to the East India Company, who were pleased to grant him and his heirs in 1805 in recognition of his loyalty, a permanent sannad as the Poligar of Uttukkuli. Since then, the poligars have been in peaceful possession of their poliam.

Muthu Krishnaswami Kalingarayar, the 31st poligar, born in 1832, improved his estate; acquired large tracts of land in Anamalai and Marchinaikenpalaiyam villages and also bought two villages in Cochin territory.

The present Poligar of Uttukkuli, Diwan Bahadur Muthuramaswami Kalingarayar, born on the 24th January 1864, is the 33rd in descent. Having succeeded to the poliam in 1881, he has effected vast improvements in his estate, reconverted the palace so as to suit modern conditions, introduced electric lighting into his estate, and made his poliam very prosperous. It may also be mentioned that he managed the estate of Samathur and Kottampatti poliam during the minority of the Poligar of Samathur and Kottampatti (who subsequently married the daughter of the present Poligar of Uttukkuli). He also managed the zamin of Myvadi during the minority of its zamindar, a close relation of his.

The present poligar, well known for his munificence, philanthropy and public spirit, has earned by his eminent qualities of head and heart the regard of the Government, the love of his people and the esteem of the whole district. He has now practically retired from public life.

The affairs of the poliam are now ably and satisfactorily managed by Sri Agathur Muthu Krishnaswami Kalingarayar, the Kumara Poligar of Uttukkuli. He was the President of the defunct Taluk Board of Pollachi, an elected member of the District Board of Coimbatore and the Chairman of the Pollachi Municipality.

Sri M. R. Nataraja Kalingarayar, the younger son of Diwan Bahadur Muthurama-swami Kalingarayar, is a graduate of the Cambridge University, and until recently, Aide-de-Camp to His Highness the Maharaja of Travancore.

This short sketch on the family history of the Poligars of Uttukkuli was prepared in 1930 in response to the request made then by the Editor of Gazetteers for embodiment in the Coimbatore District Gazetteer. Diwan Bahadur Muthu Ramaswami Kalingarayar was then alive. He passed away on the 1st of May 1931. His elder son, Agathur Muthu Krishnaswami Kalingarayar, who was then managing the affairs of the poliam, succeeded him. While he was the Kumara Zamindar, he took a leading part in the year 1919 in recruitment of men for field service in Mesopotamia. He was appointed Honorary Assistant Recruiting Officer for the Pollachi taluk. He recruited the largest number of men from Coimbatore district, especially in the Pollachi taluk. He was awarded a certificate of merit and a medal for the valuable services rendered in the recruitment of men for field service. The following is a copy of the badge and sannad presented:—

"Recruiting badge awarded to M.R.Ry. Agathur Muthu Krishnaswami Kalingarayar Avargal, Kumara Zamindar of Uttukkuli, and member of the District Board, Coimbatore, for services rendered in connexion with recruiting during the Great War."

(Signed) A. H. BINGLEY,

Major-General.

Secretary to the Government of India, Army Department. 10th December 1919.

The sannad is presented to M.R.Ry. Agathur Muthu Krishnaswami Kalingarayar Avargal, Kumara Zamindar of Uttukkuli, by order of His Excellency the Viceroy and Governor-General of India in recognition of services rendered to the Indian Army during the Great War and as a mark of approbation.

(Signed) A. H. BINGLEY, Major-General.

Simla, Secretary to the Government of India, Army Department.

Dated 3rd August 1920.

His Excellency the Governor of Madras was so much impressed by the zeal and enthusiasm which the Kumara Poligar evinced in the cause of recruitment during the war that His Excellency was pleased to offer him a temporary commission. But unfortunately, the Kumara Poligar could not avail himself of the offer in view of his revered father's retirement from public life and of the burden which he had therefore to bear in the efficient administration of the poliam.

The Kumara Poligar was taking a leading part in public affairs. He had been appointed as Honorary Magistrate of the Coimbatore Bench and elected as a member of the Coimbatore District Board. As a further recognition of his public services he was appointed the first non-official President of the defunct Taluk Board of Pollachi from the 22nd August 1920.

He was a Free Mason of the 'Mount Lodge.' He had subscribed Rs. 300 towards its building fund. In November 1919 he was present on the occasion of the visit of His Excellency Lord Chelmsford to Madras and attended all the public functions held in honour of his visit. He also attended the reception held at the Banqueting Hall to meet Their Excellencies the Viceroy and Vicereine and was presented to them. On the occasion of the visit of His Royal Highness the Duke of Connaught in January 1921, he was present and attended all the various ceremonies and functions that were held in honour of His Royal Highness's visit. He was one of those present at the Senate House on the occasion of the entertainment given to His Royal Highness by the zamindars of the Madras Presidency, and also one of those presented to His Royal Highness as a member of the Madras Zamindars' Association. He attended the Masonic Function at the Banqueting Hall held in honour of His Royal Highness the Duke of Connaught, the Grand Master of the United Grand Lodge of England.

In January 1922, the Kumara Poligar of Uttukkuli was present at Madras during the visit of His Royal Highness the Prince of Wales and took part in all the functions connected therewith.

The Kumara Poligar was taking a keen interest in the Non-Brahman movement. He used to attend all the non-Brahman conferences held at Madras and was one of the members of the Reception Committee.

His simplicity of manners, easy accessibility to the rich and the poor alike, and his popularity in the taluk, were evinced by the fact that in the election held in the Pollachi Taluk Board not only were the members elected without any contest, but also the Vice-President of the Taluk Board and the members to the District Board. He was elected nem con. as the first President of the Hindu Devasthanam Committee, Pollachi. During the visit of His Excellency Lord Irwin, Viceroy and Governor-General of India, to

Ootacamund in 1927, the Kumara Poligar was one of the few zamindars and rajas that formed the deputation which waited on His Excellency and presented an address to him.

In November 1927, in recognition of his valuable services rendered as president of the taluk board, his portrait was unveiled in the Taluk Board Hall by the Hon'ble Dr. Subbarayan, who was then the Chief Minister. In the same year the Government nominated him as the Chairman of the Municipal Council, Pollachi. During the retirement of his father, he was administering the estate with credit to himself and to the great advantage of his tenants. He was the Poligar of Uttukkuli from the year 1931 to 1936. He died on the 13th April 1936. The present Zamindar, Agathur Muthu Ramaswami Kalingarayar is his eldest son. He was registered as the Poligar of Uttukkuli under Regulation XXVI of 1802 in the Coimbatore Collector's order, dated 13th May 1936, Ref. No. 3535/36-B-3. He simply follows the footsteps of his father in the management of his estate.

(By order)
[Illegible],

Manager.

Memorandum by the Zamindar of Sevvalpatti, Sattur taluk, dated 5th January 1938.

Sevvalpatti zamindari once formed portion of the ancient and impartible Polliam of Elayirampannai.

Under the promise never to alter the peshkash, the estate was acquired from the East India Company by one of the ancestors of the present Zamindar in 1803 and ever since it continues to be an impartible estate. At that time the peshkash was so high and it was found very difficult to pay the peshkash.

There is an insinuation from certain quarters against zamindars of the present day and their forefathers, that they had not done anything that was anticipated from them at the time of the permanent settlement. There were many reasons which prevented the zamindars from being more useful to the public than they had been in the past. In the earlier days of the 19th century at least the southern districts of the country were in disorders and the property and life of the people were unsafe. The zamindars had done their best to check the disorders and protect the property and life of the people.

The Zamindar of Sevvalpatti had done his own share by protecting not only the people within his estate but people in neighbouring Government villages against dacoits and others, especially the Brahman Mahajanams who were not then a fighting community. In the Sevvalpatti zamin proper the population in 1803 was sparse with only 2,290 people and the extent of cultivation was small. The zamindar at that time had done his best by colonizing people and founding many villages and hamlets, helping in constructing houses, gave away freely valuable black cotton soil to those people for cultivation, sunk wells and ponds for drinking purposes both for men and cattle and sunk wells for agricultural purposes and helped them in all other ways. Thus the present population is computed to be about 18,000.

It will not be out of place here to mention what are the real grievances of the ryots. So far from my experience of forty years as a zamindar residing mostly in the mufassal as an agriculturist cultivating his pannai lands with his own cattle and hired labour like his ryots, and from my experience of nearly four years as Vice-President of the Ramnad District Board which gave me an additional opportunity of learning about the condition of the agricultural classes in distant parts of the district, I find the grievances of the agricultural class in dry tracts of the zamindari area in Ramnad district and northern portion of the Tinnevelly district concerned, are not the oppression and rack-renting by zamindars. But the real grievances of the ryoti class are, in my opinion, due to—

- (1) The unsuitability of the present system of education imparted to them—a system giving no knowledge to produce additional quantity or more valuable crops in the same plot by the agricultural class but encouraging them for higher style of living instead of the thrifty and simple life as their fathers, unfitting them for hard agricultural work, with an inclination not to work hard as their fathers in agricultural work, but to migrate to town-side if they are able to get any job with small remuneration.
- (2) The grip of the money-lender.—In days gone by, there were stocks of grain in graneries in the villages. Those who were in need, were lent by holders of grain usually at 25 per cent interest to be returned to them in the next harvest. But in cases when the borrowers were unable to repay for number of years, the principal and the interest at compound rate accumulated to many times. But the

money-lenders of those days were not so unsympathetic towards the debtors and exacting as those of the present day. In former days they were sympathetic towards the debtors and the village elders helped them. In villages in those days there were no factions and extreme selfishness as at present. Though without a document or a written cudjan leaf the debtors in those days and their heirs were not then reluctant to admit their liability. According to the unwritten law and custom that prevailed in those days, whatever might be the accumulation of the interest of a period however long, the creditors were morally held to be bound to receive for interest if the loan was in grain, the quantity of grain equal to the principal. If the borrowed principal was in money, the creditor had to receive interest, only half as much as of the principal borrowed, as the old wise saying goes " & phph or unpath of the principal borrowed, as the old wise

At present in numerous cases of borrowing money though the debtors have repaid an amount equal to the principal, the court's decrees are not deterred from decreeing for interest many times as much as the borrowed principal without any consideration of the total value of the debtors' property and the condition of the debtors.

Both in the zamindari and in Government or in ryotwari tracts the lands are passing to the money-lenders. I do not want to dilate on this subject longer. If you ascertain through the Revenue Officers of the Government what the extent of land that passed from the agriculturist to money-lenders (purely money-lending or combined with the agriculture or other professions) within seven or eight years, the proportion of the debtors' lands taken away by the creditors, and the extent held by such money-lenders before that period and now, it will convince you the pitiable state of the agriculturist due to the action of the money-lenders in rural parts.

(3) The apathy of the Government to scientifically examine how the raw agricultural and forest products could be utilized for better use and convert them as highly paying commodity when manufactured.

Villages in the Sevvalpatti Zamin.

	Number and name of	the villa	ge.			District.
1	Sevvalpatti		•••		Ramnad.	
	Ammayarpatti	•••			$\mathbf{D_0}$.	
	Sattrappatti	• • • •	•••	***	Tinnevelly.	
4	Kulasekarankottai		***	***	$\mathbf{D_0}$.	
5	Kulasekaraperi	•••	•••	• • •	$_{-}$ Do.	
6	Thulukkankurichi	***	• • •	•••	Ramnad.	
7	Moorthinayakkanpatti	i	• • •	•••	$\mathbf{p}_{\mathbf{o}}$.	
	Sanankulam		• • •	•••	Do.	
	Kangankulam and U	silankul	ım		Tinnevelly.	
	Nalli	* * **	•••	***	Ramnad.	
		• • •		•••	$\mathbf{D_o}$.	
	Venkatachalapuram		•••	***	Do.	
	Thottilovanpatti	•••	•••	• • • •	Do	
		•••	• • •	•••	Tinnevelly.	
		•••	•••	•••	Ramnad.	
		• • •	•••	•••	Do.	
		•••	• • •	***	$\mathbf{p}_{\mathbf{o}}$.	
	Sivananainjapuram	•••	•••	•••	Do.	
	Perayampatti	•••	• • •	•••	Do.	
	Shunmugapuram	***	•••	•••	Do. '	
	Saminathapuram	***	• • •	***	Do.	
	Karisalpatti	***	***	4.7 %	Do.	
	Pullapatti	•••	• • •	***	Do.	
	Subbinhpuram	•••	•••	•••	Do.	
	Pethureddipatti	***	•••	•••	Do.	
26	Odaipatti	•••	•••	•••	Do.	
	1 No abassa assatassa	:1	1- 1h.	Carmalas	.44:	

1. No sharing system prevails in the Sevvalpatti zamin.

As for rates for dry (punja), garden (vonpayir), and wet (nanja) and nanja melpunja are herewith appended.

The existing rates were confirmed more than ninety years ago by the Collector of Tinnevelly and subsequently reconfirmed by courts about 45 or 50 years ago. The rates of rent (revenue) for the same quality of land prevailing in some of the Government or ryotwari villages are found to be higher than those prevailing in the Sevvalpatti zamin villages in their neighbourhood.

The rates of rent prevailing in villages in Sevalpatti samindari.

Rate per acre.	Soil.	Crops grown,	The date since which the existing rates of rent have been in force and their prior history.	Approximate yield per acre.	Serial number of the villages in which the rates prevail. (N.B.—A separate list showing the names of villages with their serial numbers is herewith attached.)
(1)	(2)	(3)	(4)	(6)	(3)
36, A, P,		DRY LANDS—	Р⊽೫3▲ (புஞ்சை).		
294	Black cotton soil with some wells here and there. Do.	Cotton, blackgram, ground- nut, Bengal-gram, cori- ander, cumbu or sajjalu and varagu. Do.	::) 22,
1 15 11	Do.	Do.	••		1, 3, 5, 6, 18, 19 and 22. 24 and 25.
1 14 10 1 12 7	Do. Do.	Do. Do.	•••	The approximate aver	6. 18.
1 12 4 1 12 0	Do. Do.	Do. Do.	**	age grass yield per acre for dry cultiva- tion ranges from Rs. 18 to 82 owing to the present low value of	18, 10, 11, 12, 18, 16, 18, 19, 22 and 28,
1 11 9 1 8 6	Do. Do.	Do. Do.	••	cotton and grain. If the lands are irrigated	23. 23.
1 8 6 1 8 4 1 8 2	Do. Do.	Do. Do.	::	by private wells of the pattadars, the approxi-	13. 1, 2, 8, 4, 5, 6, 10,
181	Do.	Do.		mate average gross yield per acre ranges from Rs. 80 to 250	1, 2, 3, 4, 5, 6, 10, 16, 16, 18, 19, 20, 22 and 26, 12 and 22,
180	Do. Do.	Do. Do.	::	and the rates of rent of the same continue	11, 24 and 25,
1 6 1	Do. Do.	Do. Do.	::	to be the same as	6 and 19.
1 5 8	Do.	Do.	• •	without a well,	24. 10, 19 and 22.
1 5 2 1 5 1 1 4 9	Do. Do.	Do. Do.	••		12. 11.
1 4 9 1 4 5	Do. Do.	Do. Do.	••		12. 1.
1 4 1 1 8 11	Do. Do.	Do. Do.	• •		13, 15 and 18.
1 3 10 1 3 8	Do. Black cotton and fine.	Do. Cotton, kuthiraivali, in wells	••	The approximate average	19 and 20. 12 and 13.
		irrigátion ragi, áesame, sweet potato, brinjal, blackgram and cholam,		gross yield per acre is Rs. 15. If irrigated with wells the approximate gross yield per acre ranges from Rs. 60 to 180	
1 3 1 1 3 0	Do. Do.	Do. Do.	••	according to crops raised. Do. Do.	3 and 4.
1 3 0 1 2 10	Fine red	Cotton, samai, redgram, blackgram, horsegram and fodder cholam	···	Do. Do.	5, 6, 11, 18 and 23, 13.
1 2 8	Black cotton and fine.	and fodder cholam. Do.		Do.	17, 19 and 20.
1 2 1	Black cotton	Do. Do,	• •	Do. Do.	19. 23.
1 1 7	Do	Do.	••	Do.	20. 22.
1 1 6	Do. Black cotton and red.	Do. Do.	••	Do. Do.	22. 23. 7.
110	Do. Black cotton	Do. Do.	••	Do. Do.	1, 2, 6, 11 and 20, 22 and 25.
1 0 11 1 0 10 1 0 6	Do. Red soil	Do. Cotton, redgram, ground- nut, samai and fodder cholam. Do.	••	Do. Do.	12 and 25. 9.
1 0 3	Black cotton and red.	Do.	••	Do. Do.	15. 16.
1 0 2 0 15 10	Black cotton Black cotton and red soil.	Do. Do,	••	Do. Do.	22. 17.
0 15 5 0 15 4	Do. Black cotton	Do. Do.	••	Do. Do.	11, 18, 16 and 28. 18.
0 15 3 0 15 0	Black cotton and red. Black cotton	Do. Do.	••	Do. Do.	17. 24.
0 14 10 0 14 7	Do Do	Do. Do.	••	Do, Do,	20. 15.
0 14 4	Black cotton and red soil.	Do.	••	Do.	11, 16 and 20.
0 14 3 0 14 2 0 14 0	Do. Black cotton Black cotton and red.	Do. Do. Do.	••	Do. Do.	13. 19,
0 13 4	Do.	Do.	••	Do. Do.	8. 12, 18 and 16.
0 13 3 0 12 2	Sandy and red Black cotton	Do. Do.	••	Do. Do.	8 and 16. 18, 19 and 20.
		GARDEN—VAN PAY	TR —(வான பாமீ	η α).	•
16 4 8	Garden	Chilly, tobacco, castor, sweet potato, onion, brinjal, ragi, cholam, cotton, Cambodia cotton,	••	The approximate gross yield per acre ranges from Rs. 90 to 250 per acre according to the warieties	15.
12 10 7	До	Do. Do.		of the crops grown, Do.	18,
11 12 8 11 7 1	Do Do	Do. Do.	•	Do. Do.	2 2.
11 7 1 10 10 7 10 2 4 10 0 7	Do	Do. Do.	•	Do.	10 and 19.
10 0 7 9 12 6	Do	Do. Do,	••	Do. Do.	10. 10.
950	Do	Do.	••	Do. Do.	18. 16.
9 3 10 8 14 0	Do Do	Do. Do.	••	Do. Do.	15, 16, 17 and 18.
8 9 4 8 4 10	Do Do	Do. Do.	••	Do. Do.	10. 15.
8 4 5	Do	Do. Do.	••	Do. Do.	8. 15.
8 4 0 8 0 1	Do	Do. Do.	••	Do.	3.
7134	<u>D</u> o	Do. Do.		Do. Do.	10. 18 and 10.
7 10 4 7 6 6	Do	Do. Do.	••	Do. Do.	10. 18.

The rates of rent prevailing in villages in Sevvalpatti Zamindari-cont.

			THU	12000 01		b	·	he dute	• • • • • • • • • • • • • • • • • • • •	Serial number of the
	ste son	pei	r	Soil.		Crops grown.	wh exis ha	he date since sich the ting rates of rent ve been force and their	Approximate yield per acre.	villages in which the rates prevail. (N.B.—A separate lish showing the names of villages with their serial numbers is herewith.
				4=1		403	pric	r history.	(5)	attached.)
	(1))		(2)		(3)	_	(4)	-	(6)
						garden—van	PAYIB. (e	ாண் பமிர்)	cont.	
RS.						00.13% A.S	••		The envisate grow	10.
7	5	1	Gardei	a	••	Chilly, tobacco, a aweet potato, brinjal, ragi, ch cotton, Cambodia e gligelly and pumpl	castor, pnion, polam, otton, kin.	••	The approximate gross yield per acre ranges from Rs. 90 to 250 per acre according to the varieties of the crops grown.	
6	15	7	Do.	••	• •	Do.		••	Do.	10.
6	14 13	2	Do. Do.	••	• •	Do. Do.		••	Do.	6. 15 and 18.
6	1/1	Õ	Do.	••	• •	Do.		**	Do.	3.
6	9	ŭ	Do.	**	• •	Do.		• •	Do.	10.
6	ĕ	10	Do.		••	Do.			Do. Do.	15. 1.
6	3	Q	Do.	••	• •	Do . Do.		••	Do.	15,
6 6 5 5	ő	6	Do. Do.	••	• •	Do.		••	Do.	14.
5 3	14	ī	Do.	• • • • • • • • • • • • • • • • • • • •	•••	Do.		••	Do.	10.
5	14 8 4 7	0	Do,	••		Dо			Do.	4 4 0
7	4	8	Do.	• •	••	Do		**	Do. Do.	4 and 6. 15.
5	7	9	Do.	••	••	Do. Do-		••	Do.	îî,
K	5	8	Do. Do.	••	• •	Do.		• •	Do.	18
5 5		ġ	Do.			Do.		••	Do.	11.
5	2	8	Do.	••	••	Do.		••	Do. Do.	8.
5 5 5	i	11	Do.	• • •	••	Do. Do.		• •	Do.	11. 15. 17.
5	1	10 3	Do. Do.			Do.		• •	Do.	î7.
	4	4	Do.	::	::	Do.		**	Do.	1Z.
488888888	ŏ	2 2	Do.	• • • • • • • • • • • • • • • • • • • •	• •	Do.			Do.	16.
8 1	15	2	Do.	• •	٠.	Do.		••	Do. Do.	3 and 15.
8 7	14	Q	Do.	••	• •	Do. Do.		••	Do.	8, 14 and 19, 8.
8 1 8 1	17	4 9	Do. Do.		• • •	Do.		••	Do.	11.
8 1	8	5	Do.	• • • • • • • • • • • • • • • • • • • •	••	Do.			Do.	8. 2.
Š	7	Û	Do.			Do.		**	Do.	2.
2 1	15	2	Do,	• •		Do.		••	Do. Do,	11. 15.
Z 1	14 12	5	Do.	••	• •	Do, Do.		••	Do.	Ĝ.
2,		v	200,	••	• •		Nanjah,	••	,— - -	
9 1		7	Nanja	••	••	Paddy, plantain, suga Cambodia cotton, r kin, kushmandam cucumber.	rcane, nump-	••	The approximate gross yield per acre ranges from Rs. 100 to 250 according to the crops grown.	S, 9, 18 and 16.
9 1 R	11	0	Do, Do,	••	••	Do. Do.		••	Do. Do.	2, 3, 13, 16 and 22
8	ē	7	Do.	••		Do.		::	Do.	2, 3, 13, 16 and 22, 1, 3 and 22, 14.
7	6	6	Do.	• •		Do.			Do.	14.
7.	6	ŏ	Do.	• •	••	Do,		• •	Do. Do.	3. 14.
61	11 8	0	Do. Do.	••	••	Do. Do.		••	Do.	4.
7	4	2	Do.	••	• • •	Do.		••	Do.	10 and 16.
4	0	10	Do,	::	.,	Do.		••	The approximate gross yield per acre ranges from Rs. 30 to 35 according to the crops grown. Do.	2.
٥		11	Do.	••	• •	Do. Do.		••	Do. Do.	2. 7.
9 21	1 12	5 0	Do. Do.	••	•••	Do.		••	Do.	1, 8 and 22,
î î	8	1	Do.	::	::	Do.		•••	Do.	1, 8 and 22, 7. 16.
2 1 1 1 2	5	0	Do.	• • • • • • • • • • • • • • • • • • • •	••	Do.		4.	Do.	16.
1	ă	9	Do.		•••	Do.		••	Do. The approximate gross	14.
×	2	1		cultivation ed wet,	OZ	Cotton, kuthiraivali ir irrigation ragi, sess sweet potato, biblackgram and cho	mum.	••	The approximate gross income per acre Rs. 18 to 82.	10 and 13,
2	1	1		Do.	4	Do.		••	Do.	13.
ī 1	6	ī		Do. Do.		Do.			Do. Do.	1, 2, 3, 10, 13 and.
-	•	•				2741			— - •	

- 2. No cesses are being collected that do not form part of the rent and recognized as such by the Collector and Madras High Court many decades ago.
- 3. Up to about 40 years ago all wet or nanja lands in Sevvalpatti zamindari belonged to the zamindar either cultivated by himself as his pannai lands are given for maintenance of junior members of the predecessors of the present zamindar and other relations and dependents free of rent.

Only in the year 1898 when by rajinama decree of the Sub-Court, Tinnevelly, the wet avacut lands that were in the junior's occupation were confirmed to them a trifle nominal rent was fixed. An extent of other lands was given to maintenance in the year 1898 and in subsequent years to those subsequently entitled for maintenance or allowance for nominal rent. Owing to the sale of some of the lands belonging to those mentioned above and to those given to other dependents of the zamindar were also sold have become patta lands in subsequent years. The rent is too low. The total extent of nanja or wet lands in Sevvalpatti zamindari excluding of the pannai lands of zamindar and those held by the dependents paying rent comes to acres with actual payment of rent Rs.

There are fifteen tanks in the Sevvalpatti zamindari that irrigate wet lands.

A. The five tanks and their channels and dams noted below as A irrigate exclusively pannai lands of the zamindar and they are repaired by the zamindar whenever necessary at his own cost.

- B. The wet lands under B tanks are held by maintenance-holders and are being repaired by them either according to the rajinama decree of the Tinnevelly Sub-Court or under registered deeds and the trees of those tanks are enjoyed by them under the documents referred to.
- C. Large portions of the wet lands under C have become patta lands and are repaired by the zamindar. The Thottilovanpatti tank under C was repaired after the middle of the year 1937 at a cost of Rs. 323-11-2. The other tank under C with patta lands of 4-3/10 acres is being repaired by the zamindar whenever necessary.
- D. The wet lands of Therku Kulam of Chatrapatti were up to some years ago belong to maintenance-holders, to the private manipam of zamindar's dependents, and a portion is still held as pannai lands by the zamindar. According to registered deeds two-thirds of the babul and other trees in the tank belong to the next younger brother of the zamindar and two-thirds of the cost of the repair is borne by him.
- E. The two small tanks irrigating a few acres most of which originally given for private service are repaired either by the zamindar or by the service tenure holders.
- F. One small tank in Sanankulam irrigating a few acres belongs partly to the Sevvalpatti zamindari and partly to the Siva Devasthanam of Sattur. It is being repaired by the cultivator.

Within about three-quarters of the century no tank-bed in Sevvalpatti zamindari was brought under cultivation nor ever before any tank that fed any patta land was converted for cultivation.

- A. (1) Ilandaikulam in Ammayarpatti.
 - (2) Vadakkukulam in Chatrapatti.
 - (3) Palarkandayan in Sevvalpatti.

 - (4) Nalli tank.(5) Kilakulam in Kanjampatti.
- B. (1) Murthinayakanpatti tank.(2) Pusaripatti tank.

 - (3) Karisalpatti tank.
 - (4) Lakkankulam in Kanjampatti.
- C. (1) Veerasamudram in Ammayarpatti.
 - (2) Thottilovanpatti tank.
- D. Therkukulam of Chatrapatti.
- E. (1) Kangankulam.
 - (2) Usilankulam.
- F. Sanankulam.
- 4 Since 1908 the extent of waste land assigned to ryots was 46 acres 69 cents.
- 5. (1) Pulli teervi showing patta number, names of owner of the land, adangal number, extent, rate and rent.
- (2) Olugu or adangal showing continuous numbers of the land and the owners and cultivable waste and porambokes.
 - (3) Thandalvirasu showing the names of pattadar, rent and payments.
- (4) Jamabandi showing the total area of the village, classification of lands, the extent of cultivation, wastes and porambokes.
 - (5) Increase and decrease in rent.
 - (6) Selniluvai—Demand, collection and balance.
- (7) Toppupayiratippu account showing the number of usufruct and other trees belonging to the estate.
 - (8) Reclaimed and surrendered lands.
 - (9) Transfers of holdings.
 - (10) Variyadu showing the rent to be paid by each pattadar in each instalment.
 - (11) List of defaulters and the rent due from them for each fasli.
 - (12) Manipathuhaiyadu—Particulars of manipam.
 - (13) Local fund cess accounts.
 - (14) Kistbandi.
 - (15) Preparation of pattas and muchilkas.

Since the introduction of the salary system to the karnams it is found very difficult to exact work from them in time. Some of them have not prepared some of the accounts for years together. Most of the karnams in this estate are very inefficient. They are dubbed as karnams because they belong to the hereditary class. Such of the accounts as are indispensable for collection of kist are prepared at the cost of the zamin. Karnams when complained against for failures to prepare and submit accounts to the estate, escape punishment on some pretext or other and it is beneath the self-respect of a zamindar to complain against the same karnams again.

- 6. The total 'Demand' and 'Collection' from each village in the Sevvalpatti zamindari is given below:—

The figure under 'Demand' shows the amount to be actually collected to the estate. It excludes the amount of deductions made to certain juniors for maintenance and other allowances according to the decree of the Sub-Court of Tinnevelly in O.S. No. 11 of 1896 and according to certain registered release deeds executed by certain other junior and that on those of the 'Pannai' lands of the zamindar.

	Number an	d name (1)	of the v	illage.	••	•		Demand. (2)	Collection up to 31st Decem- ber 1937. (3)
								RS. A. P.	RS. A. P.
1	Sevvalpatti							1,548 3 10	1,129 7 7
2	Ammayarpatti	• • •	• • • • • • • • • • • • • • • • • • • •	• • •	•••	• • • • • • • • • • • • • • • • • • • •		320 0 0	158 6 1
3	Sattrapatti		• • • • • • • • • • • • • • • • • • • •	• • •	• • •			817 1 8	367 3 10
4	Kulasekarankottai	• • •	• • •	• • •	• • •	• • •	• • •	542 8 6	387 12 1
5	Kulasekaraperi	• • •	• • •			• •	• •	285 1 9	102 14 1
8	Thulukkankurichi	• • •	• • •	• •	• •	• • •	• •	2,939 6 6	2,109 10 6
7	Moorthynayakanpatti		• • •	• •	• •	• • •		164 15 7	_,100 10 0
8	Sanankulam							110 11 2	53 0 0
9	Kangankulam		• •					434 3 5	
10	Nalli							1,111 10 11	982 5 8
11	Venkateswarapuram		• •				٠.	1,086 2 6	986 12 9
12	Venkatasalapuram	٠.		٠.		• •	• •	333 8 9	262 14 10
13	Thottiloavanpatti		• •					1,009 2 4	536 6 7
14	Poosaripatti		• •				٠.	9189	77 0 8
15	Saminattam		• •					1,540 4 9	597 10 5
16	Kanjampatti					• •	• •	1,167 5 10	737 5 10
17	Kanapathipuram	• •		٠.	٠.			442 3 4	304 7 7
18	Sivananinyapuram	• •	• •				••	903 1 1	465 8 9
19	Perayampatti	• •	• •	• •		• •	• •	962 3 8	709 10 2
20	Shanmugapuram	• •				• •		339 1 6	217 12 9
21	Saminathapuram			٠.			• •	377 3 10	259 10 9
22	Karisalpatti			• •	• •			2,430 3 0	1,846 10 10
23	Pullapatti					• •		590 8 4	482 11 3
24	Subbiahpuram		• •	• •				1,400 1 4	1,196 15 5
25	Pethureddipatti	• •	• •	• •	• •		• •	1,241 1 7	1,051 9 6
26	Odaipatti	• •	••	• •	••	••	• •	995 2 6	743 2 10
						Total	••	23,182 14 5	15,767 2 7

7. Sub-letting is not usual in the villages in the Sevvalpatti zamindari. Generally pattadars cultivate their own lands themselves. The money-lenders and those who are absent from the villages usually lease out their lands. Large number of the leases are said to be oral. A list of the leases or sub-letting found below are those ascertained till this day;—

1	Name of		ıge.			Number of pattadars.	Lease per acre.	Extent.	Amount,
	(1)					(2)	(8)	(4)	(5)
							RS. A. P.	ACS.	BS. A. P.
Sevvalpatti						1	6 13 11	48.84	300 O O
Thulukkankuriel	ni			• •	• •	1	6 13 11	72.80	500 O O
Do.		• •				1	8 3 10	80.08	625 G Q
Do.				• •		1	5 2 5	72.80	375 O O
Do.		• •	• •	• •	• •	1	9 1 4	40-04	480 0 0
Kankankulam	• •			• •		18	5 8 Q	74 ·62	410 0 O
Do.	• •		• •		• •	1	383	4 ·55	16 0 0
Do.		• •	• •	• •	• •	1	5 11 5	4.55	26 O O
Do.		• •	• •	• •	• •	4	2 12 0	3.64	10 O O
Do.	• •		• •	• •	• •	1	5 4 5	4.55	24 0 O
Do.		• •			• •	1	5 10 5	6.37	36 O O
Do.				• •		. 1	1, 9 1	3.19	5 0 O
Do.	• •				• •	2	691	7 ·28	12 O O
Do.		• •	• •		• •	2	5 14 3	5·46	32 0 0
Nalli		• •	• •	• •	• •	1	2 11 11	4.55	12 0 0
Do,	• •	••		• •	• •	1	488	2.05	10 0 0
Do	٠.	• •		• •		5	580	13-65	75 O O
Do,			• •			1	696	0.46	3 0 0
Venkateswarapu	ram		• •	• •	• •	1	19 12 6	4.55	90 O O
Do,		• •	• •	• •	٠.	1	7 11 1	2.73	20 O O
Venkatachalapu	ram	• •		• •	• •	1	8 3 10	0.68	5 0 0
Do.		• •		• •	• •	2	5 2 5	7.28	30 O O
Do.			• •	• •	• •	1	580	6.37	35 O O
Do.		• •		• •	• •	1	3 4 9	2.73	9 0 0
Thottiloavanpat	ti	• •	• •	• •	••	2	8 3 10	2.96	40 0 0
Do.		• •		• •		1	13 11 10	5.01	70 0 0
Saminattam	• •	• •	• •	• •		1	464	2.28	14 0 0
Do.				• •	• •	3	11 0 0	6.37	70 0 0
Do.	• •	• •		• •	• •	1	16 7 8	2.73	45 0 0
Do.			• •		• •	1	2 11 11	10.92	30 O O
Do,	• •		• •	• •	- •	1	488	4.10	20 0 O
Do.	••	• •	••	• •	٠,	1	17 13 9	2.73	50 O U

11 Q.P. 111-9-A

. X	& D 10 0	f the viil	Mc.			Number of pattadars	Lease per acre.	Extent.	Amount,
		(1)				(2)	(8)	(4)	(5)
							RS. A. P.	ACS.	RS. A. P.
Saminettam						1	3 4 9	5.46	18 0 0
Do.	• • •	• • •	• • • • • • • • • • • • • • • • • • • •	••	• • •	1	7 6 9	10.92	80 0 0
Do.			• •	• •	• •	1	3 9 2	8.19	30 0 0
Do.	• •	• •		• •	• •	1	4 6 4	4·10	20 0 0
Do.	• •	• •	• •	• •	• •	1	8 3 10 4 1 11	3·64 3·64	30 0 0 15 0 0
Do. Do.	• •	• •	• •	• •	• •	1	4 1 11 13 3 0	1.37	18 0 0
Do. Do.	• •	• •	• •	• •	• •	i	3 4 9	2.28	8 0 0
Do.	• •	• •	• •	• •	• • • • • • • • • • • • • • • • • • • •	î	13 11 11	2.28	36 0 0
Do.	• • •					ī	Ī6 7 8	0.91	15 0 0
Do.	• •					1	2 3 2	12.74	30 0 0
Do.			• -	• •		1	6 2 11	7.28	45 0 0
Do.	••	• •	• •	• •	• •	į	4 1 11	7.28	30 0 0
Ka njampatti	• •	• •	• •	• •	• •	1	8 12 8 7 11 1	4·55 4·55	40 0 0 35 0 0
Do.	••	• •	• •	••	• •	4	5 8 0	12·39	67 8 0
Do. Do.	- •	••	• •	• •	••	1	5 12 4	1.37	7 0 0
.Do. Do.	••	• •	• •	• •	• •	î	3 6 11	7 ⋅28	25 0 0
Do.	••	• •	• • • • • • • • • • • • • • • • • • • •	• • •	• • • • • • • • • • • • • • • • • • • •	Ī	3 4 9	2.28	8 0 0
Kanapathipuram	• • •		• •			1	464	2.73	12 0 0
Do.				• •		1	3 4 9	2.28	8 0 0
Shanmugapuram	• •	• •		• •	• •	3	10 15 8	9.56	105 0 0
Do.	• •	• •	• •	• •	• •	1	9 1 1	1.59	15 0 0
Do.	••	• •	• •	• •	• •	1	6 13 11 6 9 6	4·10 4·55	30 0 0 30 0 0
Do.	• •	••	• •	• •	• •	2 1	488	4·55 2·73	14 0 0
Do. Do.	• •	• •	• •	• •	• •	2	5 8 0	10.92	60 0 0
Saminathapuram	• •	• •	• •	• •	• •	2	11 0 0	6.37	70 0 0
Karisalpatti	••	•••	•••	• •		ī	2 4 4	1.59	5 0 0
Do.	::			••	• •	ĩ	3 9 2	3.64	13 0 0
Do.		• •				1	3 13 5	5· 4 6	21 0 0
Do.		• •				1	4 1 11	8.65	36 O O
Do.		• •	• •	• •	• •	1	4 6 4	4.10	18 0 0
Do.	• •	••	• •	••	• •	2	4 8 8	23.66	117 0 0
Do.	• •	• •	• •	• •	• •	1 2	$\begin{array}{cccc} 6 & 9 & 6 \\ 7 & 2 & 3 \end{array}$	9·10 19·57	60 0 0 150 0 0
Do. Do.	• •	• •	• •	• •	• •	2	7 6 9	6.37	50 0 0
Do. Do.	• •	• •	• •	• • •	••	ĩ	6 2 11	16.58	100 0 0
Do.	• • • • • • • • • • • • • • • • • • • •	•••	• •	•••		ī	6 13 11	3-19	20 0 0
Do.	• •	• •	• •		٠.	5	580	48.23	265 0 0
Do.	• •			• •	• •	7	11 0 0	24.57	270 0 0
Do.	• •	• •	• •	• •	• •	8	8 3 10	67.61	543 0 0
Do.	• •	••	• •	• •	• •	1	7 11 1	3.41	20 0 0
Do. Do.	••	• •	• •	• •	• •	4 2	9 9 10 16 7 8	22·75 2·96	237 0 0 49 0 0
Do. Do.	• •	••	• •	• •	• •	ī	10 7 8	5·92	60 0 0
Do.	• •	• • •	• • • • • • • • • • • • • • • • • • • •	• • •	::	ã	12 5 11	13.88	169 0 0
Do.	• •			• •	••	Ĩ	26 6 0	1.59	42 0 0
Pullapatti				• •		1	16 7 8	1.82	30 0 0
Dō,				• •		1	13 11 10	5.69	80 0 0
Do		• •	• •	• •	• •	Ī	12 1 5	1.82	22 0 0
Do	••	• •	• •	• •	• •	1	19 12 6	2.28	27 0 0
Do	• •	• •	• •	• •	••	4 1	$\begin{array}{cccc} 11 & 0 & 0 \\ 9 & 1 & 1 \end{array}$	26·16 10·92	312 8 0 99 0 0
Do	• •		• •	••	• •	i	8 3 10	10·92 8·19	70 0 0
Do.	• •	• •	• •	••	• •	î	5 8 0	6.37	35 0 0
Do	• •	• • •	• •	• • •	• • •	î	7 6 9	5.46	43 0 0
Subbishpuram		• •		• •		1	16 7 8	3.64	60 0 0
Do.				• •	• •	2 2	6 13 11	10.47	75 0 0
Do,		• •	• •	• •	• •	2	5 8 0	14.56	80 0 0
Pethureddipatti	• •	• •	• •	• •	• •	į	12 1 5	1.82	22 0 0
Odaipatti	••	• •	• •	• •	• •	1	8 0	7.28	40 0 0
Do Do	• •	• •	• •	••	• •	1 1	3 4 9 4 6 4	18·20	60 0 0 200 0 0
Do	• •	• •	• •	• •	• •	r	464	4 5·50	200 V U

- S. There are no mokhasas, inams and other grants in the villages of the estate proper. There are only a few minor inam grants and their rates are generally higher than the rates prevailing in ryoti lands.
 - 9. There are no hilly forests in this estate.

A small extent of land between a river and the zamindar's pannai lands is reserved for grazing of his home farm and milch cattle and goats kept for manuring purpose.

Grass, babul parts, manure leaves, resin and honey in tank-bed lands in Nallahs and other adjoining wastes and certain other wastes are leased out annually. When babul and other trees in tank-bed lands and bunds are sold and felled periodically, the tank-bed lands are tilled and babul seeds are sown and till the babul plants come up to the certain height and the tank-bed lands are not let out for grazing for some years. The ryots' cattle and sheep usually graze in the patta lands when not under crop, the borders of patta lands and small wastes here and there.

Perakuruchi Mitta |

- 10. The total extent of the private pannal lands comes to 586 acres and 9 cents—
 - (1) Of the above extent 450 acres and 43 cents are ancient private pannai lands of
 - (2) 55 acres and 79 cents are lands that once belonging to the predecessors of the zamindar given away for private service and resumed, some of them more than half a century ago;
 - (3) 64 acres and 73 cents are lands reclaimed and they were never before ryoti
 - (4) 8 acres and 37 cents are lands purchased by the zamindar; and
 - (5) 6 acres and 77 cents are lands exchanged for the benefit of a relation of the
- 11. Regular private survey of the Sevvalpatti zamindari was made 96 years ago. There was no other regular survey since then.

Memorandum by the Mittadar, Perakuruchi Mitta, Namakkal taluk, dated 7th January 1938.

மதராஸ் எஸ்டோட் லாண்டு ஆக்ட் கமிட்டியார் அவர்கள் சமுகத்திற்கு. நாமக்கல் தாலாகா, பேருகுரிச்சி மிட்டாதாரிடமிருந்து.

- இந்த எஸ்டேட் தீர்வை பத்து சிராமங்கள். இந்த தீர்வையானது தார்மது வருஷத்து பத்துக் கட்டு அதாவது பைமாஷ் காலத்தில் ஏற்பட்ட தீர்வை வீதம் ரொக்க பணம் வசூலாசி வருசிறது. அதற்கு பிறகு தீர்வை ஒன்றும் அதிகப்படுத்தப்படவில்லே.
- 2. லோகல் போர்டு ஆக்ட் 78, 79-வது பிரிவுப்படி ஏற்பட்டிருக்கும் செஸ்ஸுக்குத் தவிர ்வறு எவ்வி தமான ஸெஸ்ஸுகளும் வசூலிக்கப்படுகிற இல்லே. 3. இந்த மிட்டாவில் ஒரு எரி உண்டு. அது சரியான நிலேமையிலிருந்து வருகிறது. இதை
- மிட்டாதார்தான் பாதுகாத்துவருகளுர்.
 - 4. 1908-ம்ளு)த்திற்கு பிறகு ஜமீன் தருசு ஒன்றும் அடமானம் செய்யப்படவில்லே.
- 5. மிட்டா கணக்குகள் கீழ்கண்டபடி வைக்கப்பட்டிருக்கிறது. சிட்டா, தண்டல், 14-ம் நம்பர் கணக்கு ரசீது புஸ்தகங்கள் வைக்கப்பட்டு வருகிறது.
- 6. டிமாண்டு ரூ. 3,717–12–0. வகுல் ரூ. 3,219–10–6. மீதி பாக்கி ரூ. 498–1–6-ம் இதுகள் சிலாசிலாவாக பின்னிட்ட பசலிகளில் வகுலாகும். பேருகுரிச்சிக்குசேர்ந்த மேலப்பட்டிக்கு ரூ. 32–9–3-க்கு ரூ. 32–9–3 வகுல். குட்ரங்கம்பட்டிக்கு ரூ. 364–10–7-க்கு ரூ. 364–10–7 வகுல்.
- 7. சுமார் 40 மிட்டாதார்கள் கீழ்குத்தகைக்கு விட்டிருக்கிறர்கள். நஞ்சையில் ஏக்ரா 1-க்கு ரூ. 30 மதிப்புள்ள மாகுல், புஞ்சையில் ஏக்ரா 1-க்கு ரூ. 10-ம், தோட்டத்தில் ஏக்ரா 1-க்கு ரூ. 15-ம் கூடைக்கும்.
 - 8. இக்கேள்வி இந்த மிட்டாவுக்கு பாதிக்கிறதில்லே.
 - 9. எவ்வித பாரஸ்ட்டுமில்லே.
 - 10. மிட்டாதார் பண்ணய நிலம் கடையாது.
- 11. இது சர்வே செய்யப்படவில்லே. இந்த மிட்டாவில் சர்வேயில்லாமல் கந்தாயம் வசூலிப்பதற்கு **கஷ்டப்படு ^இு**மும்.

எம். எஸ். வாசுதேவ செட்டி.

Memorandum by Brahadambal, Ammani Rajayee Sahiba Zamindarini of Kallakottai, Tanjore district, dated 9th January 1938.

Sunnud-i-Milkeut Istimrar, or deed of permanent property granted by the Right Honourable the Governor in Council of Fort Saint George, on behalf of the Right Honourable ourable the Secretary of State for India in Council, to Vijaya Raghunatha Tirumalai Singappuliar, Zamindar of Kallakottai.

Whereas for a long series of years your Estate of Kallakottai, consisting of the villages hereinafter named, has been held on a terminable tenure by yourself and your predecessors, and whereas the Government have now determined to confer on you a permanent property in it, it is hereby declared that the assessment of your estate has been fixed from the commencement of fasli 1281 at the annual sum of Rs. 1,701-13-6, which said sum of Rs. 1,701-13-6 shall be, and is hereby accordingly declared by this Sunnud to be the permanent annual Jumma of your estate, payable in the current coin of the realm, in fixed monthly instalments, agreeably to the separate Kistbundy signed by you.

- 2. This permanent assessment of the land tax on your estate is exclusive of the Revenue derived from the manufacture and the sale of salt petre; exclusive of the Sayer, or duties of every description, whether by sea or land, the entire administration of which the Government reserves to itself; exclusive of the Abkari or tax on the sale of spirituous liquors and intoxicating drugs; exclusive of the excise which is or may be levied on commodities or articles of consumption; exclusive of all taxes, personal and professional, as well as of those from Markets, Fairs, and Bazaars; exclusive of Lakheraj lands (lands exempt from the payment of Public revenue) and all other alienated lands paying a small quit-rent (which quit-rent, unchallengeable by you, is included in the assets of your estate); and exclusive of all lands and roosooms heretofore appropriated to the support of Village and Police Establishments. The Government reserves to itself the entire exercise of its discretion in continuing or abolishing, temporarily or permanently, the articles of revenue included, according to the custom and practice of the country, under the several heads above stated.
- 3. You shall regularly pay in all seasons the amount of the permanent assessment above fixed; the remissions which may have occasionally been granted according to the custom of the country on account of drought, inundation, or other calamity of the season shall now cease and never be revived, and if you should fail to discharge your engagements, your estate and your personal property shall be answerable for the consequence of such failure.
- 4. In the event of your failure, and as often as you shall fail to pay the amount of your permanent assessment according to the monthly instalments set forth in your kistbundy hereinbefore referred to, all arrears of revenue due by you shall be recoverable under and in the manner provided for the recovery of arrears of revenue due by defaulters not holding a Sunnud-i-Milkeut Istimrar or other similar instrument, by Madras Act Number Two of 1864, entitled an Act to consolidate the Laws for the recovery of arrears of Revenue in the Madras Presidency, or by any law which may be hereafter enacted for the same purpose.
- 5. You shall be at free liberty to transfer, without the previous consent of Government or of any other authority, to whomsoever you may think proper, either by sale, gift, or otherwise, your proprietary right in the whole or in any part of your estate; such transfers of your land shall be valid, and recognized by the Courts and Officers of Government, provided they shall not be repugnant to the Mahomedan or the Hindu laws, or to the Regulations of the British Government; but unless such sale, with, or transfer shall have been regularly registered at the office of the Collector, or unless the public assessment shall have been previously determined and fixed on such separated portions of your estate by the Collector, such sale, gift, or transfer shall be of no legal force or effect, nor shall such transactions exonerate you from the payment of any part of the public land tax assessed on your entire estate previously to such transfer, but your whole estate shall continue to be answerable for the total land tax, in the same manner as if no such transactions had occurred.
- 6. In the event of the sale of any part of your estate for the liquidation of arrears of the assessment, or in satisfaction of the decree of a Court of Judicature, or in the event of the transfer of any part of your estate by gift, sale, or otherwise, you shall furnish the Collector with true and correct accounts of your entire estate and of the portion of the estate to be so separated for a period not less than the three years preceding such sale or transfer, in order that the due proportion of the public revenue may be fixed thereon. The assessment to be settled on the separated part of your lands shall always bear the same proportion to the actual produce of the separated portion as the total permanent Jumma on your estate bears to the actual produce of the whole estate; so that, if the accounts to be furnished by you should be correct, no partial assessment can happen, nor any increase of the fixed Jumma be ever made under whatever changes or improvements your interests or your pleasure may lead you to introduce into the estate.
- 7. In order that you may at all times be enabled to comply with the conditions of the sixth Article of this Sunnud, by which you are bound to furnish true and correct accounts of your estate when required by the Collector, you shall support the regular

Zamin]

and established number of Curnams in several villages of your estate. The Curnums stail be appointed from time to time by you, and shall obey all regular orders issued by your authority, but they shall not be liable to be removed from their offices except by the sentence of a Court of Judicature, or the order of an officer of Government, as may be determined by law. In the event of your having, or of your under-farmers, tenants, or ryots having cause of complaint against the Curnum of any village for a breach of duty, you shall be at liberty to institute, at your own peril, a Suit in any Court of competent jurisdiction for the purpose of bringing such Curnum to trial and punishment; but in the event of your dispossessing a Curhum of his office without such previous regular process, or without the order of a competent officer of Government, you shall be liable to make such satisfaction for the injury as any Court of competent jurisdiction may decree. Where a Curnum may be dismissed from his office by the sentence of a Court of Judicature, or the order of an officer of Government, you shall, in the first instance, select a successor from the family of the last incumbent, provided any member of that family shall be capable of the duty of Curnum; but if no member of it shall be capable of discharging that duty, you shall exercise your discretion in the appointment of a proper person. The name of the person appointed to succeed shall be reported to the Collector.

- 8. You shall aid and assist the officers of Government in apprehending and securing offenders of all descriptions; and you shall inquire and give notice to the Magistrates of all robbers or disturbers of the public peace who may found or who may seek refuge in your estate.
- 9. You shall enter into engagements with your ryots for a rent either in money or in kind, and shall, within a reasonable time, grant to each ryot a puttah or cowle, clearly defining the amount to be paid by him, and explaining every condition of the engagement, and you shall grant or cause to be granted, regular receipt to the ryots for all discharges in money or in kind made by them to you or for your account. If after the expiration of a reasonable period of time from the execution of your Cabooleat, you shall neglect or shall refuse to comply with the demand of your under-farmers or ryots for the puttahs and receipts above mentioned, you shall be liable to be sued in any court of competent jurisdiction, and you shall also be liable to such damages as may be decreed by such Court of the complainant.
- 10. Continuing to conform to the above stipulations, to render alligiance to the British Government and to obey all the Laws and Regulations which are now or may be bereafter in force in British India, you are hereby authorized or empowered to holding perpetuity to your heirs, successors, and assigns at the permanent assessment herein named the Estate of Kallakottai.
 - 11. List of villages composing the estate of Kallakottai:-

(1) Kallakottai.

(2) Sangamvidudi.

(3) Chokkanpettai.

(4) Vellalanvidudi.

(5) Panduvakkotai.

(6) Kannukudipatti.

(7) Attangaraividudi.

(8) Teruvattanvidudi.

(9) Kolattur.

(10) Naduppatti.

(11) Parukkaividudi.

(12) Siviyarkudikkadu.

(13) Nambiranpatti.

(14) Nattakkulappatti.

(15) Tinnakulam.

(16) Karambamvidudi.

(17) Vellippatti.

Given in Fort Saint George, this twenty-fifth day of July 1871 by the Right Honourable the Governor-Council on behalf of the Right Honourable the Secretary of State for India in Council.

பட்டுக்கோட்டை தாலூகா, கல்லாிகாட்டை ஜமீன், ஸ்ரீ அரமணேக்கு சொந்தமான திவானக்குள் கிராமம்—1346-ம் பசலி கூடுதல் விஸ்தீர்ணம்—தீர்வை—வசூல் — பாக்கி கணக்குகளின் ஸிட்டமெண்டு.

1938ம் வருஷம்.

பட்டா நெம்பர் மொத்தங்கள்.	பா ச்சல் நஞ்க புஞ்	சை, மா. த்சை.	தஞ்சை	,	டி அ ரமி	ு இ	®a GTÜ.	#Gan j	த் திரியம்,			ഖിക്കു	த்ர் வ	எம்.		1346-ம் பசலி தீர்வை கூடுதல்.	தீர்வை கிஸ்தி சில்லரை வரி,	தீர்வைகள் மொத்தம்.	⊌ළඹ.	unë@,
(1)		(2)					(3)						(4)			(5)	(6)	(7)	(8)	(9)
		-										லி. ம	л. (த. செ) .	கு. அ. பை,	. ரு. அ. பை.	ஞ. அ. பை.	ஞ. அ. பை.	ரு. அ. பை.
51	பாச்சல் நஞ்சை				அரமணேப்பண்ணே	• •	••	••	••	• •	••	13	12	10	52	573 12 7	• •	••	• • •	**
	மா. நஞ்சை	••	••		€aş	••	••		••		••	1	1	68 (56	21 3 1	••	••		••
	புஞ்சை	••	••		ஷ	••	• •	••	••	••	••	6	11	74	36	112 4 5	• •	• •	••	••
					மொத்த அரமுணே ப	1 esta 2 essar	நிலக்	கள்	••	••		21	ð	54	16	707 4 1	95 0 3	802 4 4	190 12 3	611 8 1
	பா. நஞ்சை	4: •		••	சுரோத் திரியம்	••	••	• •	••	••	••	2	2	0	0	3 8 10		• •	•••	• •
					ஆக சொந்த குள ஷெ களக்குடி	ா ம் ஊ ரை குளைம்	മ്മി 1	••	••	••	••			0		••	••	•••		• •
						_		. இனம்	2- ≰ 	••	••	10	0	0	0					

காடுகள் இல்லே.

பட்டுக்ிகாட்டை தாலூகா, சல்லாகொட்டை ஜடீன்—1346-ம் பசலி— ஜெயாப்பட்டி பொத்த விஸ்தீர்ண**ம்—தீர்வை—வகுல், பாக்**சி விபரம் காட்டும் ஸ்' டட்டெண்டு.

கண்ணுகுடிப்பட்டி கிராமம்.

		விபரம்) ,					நஞ்சை, புஞ்சை மொத்தம் வெஸ்திர்ணம்.	தீர்வை அயன்.	மிஸ்லேனியஸ் தீர்வை ஜாஸ் நியுள்பட,	ஆக கூடுதல் மொத்தம்.	ഖക്രൂൽ.	പ്രഭർ .
								லி. மா.கு. செ.	ஞ. அ. பை.	கு.அ.ைப.	ஞ. அ. பை.	ஞ. அ. பை.	ளு, அ. பை.
ஜமீனுக்கு மேல்வார ப ஜமீனுக்கு இருவார பா	ாத் தியம் த்தியம்.	•	••	•••		••	••	30 11 39 28 18 12 81 32	625 4 2 433 14 6	139 7 8 189 13 3	764 11 10 623 11 9	251 10 2 119 2 2	513 1 8 504 9 7
கருவைக்காற, பிஞ்சுரு ஐமீனுக்குச் சொந்த இ	விக்காடு கோணிச்சி	 குளை	். ம்கம்	மைவா 	 ஸ் கு	• • வப்பாச	 னம்,	20 0 0 0 25 0 0 0		•••	••	••	
								கல்லா கோட்டை	குராமம்				
ஜமீனுக்கு இருவார பா ஜமீனுக்கு மேல்வார பா	த் தியம் ஈத் தியம்	••	::		<i></i>		••	46 19 53 48 70 16 74 0	1,510 15 8 1,368 8 7	435 2 6 296 2 10	1,946 2 2 1,664 11 5	366 4 0 198 9 2	1,579 14 2 1,486 2 3
புதாக்கொளம் பூகைஷ் ஊாரணி முருகாயி ஊாரணி கொசவன் கொளம் சத் இரம் ஊரணி இவிதேம் கூரோத் இரியம்	•••	••	•••		• •	••	••	32 0 0 0 0 6 0 0 0 6 0 0 0 6 0 0 0 10 0 0 20 0 0					
	ஜமீனுக்கு இருவார பா கரோத்திரியம் இவிதம் கருவைக்காரு, பிஞ்சுரு ஐமீனுக்குச் சொந்த ம மராமத்த செய்யப்பட ஜமீனுக்கு இருவார பா ஜமீனுக்கு மேல்வார ப புதுக்கொளம் புகுக்கொளம் புகுகை ஊரணி முருகாயி ஊரணி கொசவன் கொளம் சத்திரம் ஊரணி	ஜமீனுக்கு மேல்வார பாத்தியம் ஜமீனுக்கு இருவார பாத்தியம். கரோத்திரியம் சினிதம் வகையர கருவைக்காடு, பிஞ்சுருவிக்காடு ஜமீனுக்குச் சொந்த கோனிச்சி மராமத்து செய்யப்பட்டுவருகி ஜமீனுக்கு இருவார பாத்தியம் ஜமீனுக்கு மேல்வார பாத்தியம் பூதுக்கொளம்	ஐமீனுக்கு மேல்வார பாத்தியம் ஐமீனுக்கு இருவார பாத்தியம் சுரோத்திரியம் சிவிதம் உகையரா கருவைக்காடு, பிஞ்சுருவிக்காடு ஐமீனுக்குச் சொந்த கோனிச்சி குள மராமத்து செய்யப்பட்டுவருகிறது. ஆமீனுக்கு இருவார பாத்தியம் ஐமீனுக்கு இருவார பாத்தியம் ஐமீனுக்கு மேல்வார பாத்தியம் புதக்கொளம் புகைஷ் ஊரணி முருகாயி ஊரணி கொசவன் கொளம்	ஐமீனுக்கு இருவார பாத்தியம் கரோத்திரியம் சிவிதம் வகையரா கருவைக்காரு, பிஞ்சுருவிக்காரு ஐமீனுக்குச் சொந்த கோனிச்சி குளம் கம் மராமத்து செய்யப்பட்டுவருகிறது. ஆமீனுக்கு இருவார பாத்தியம் ஆமீனுக்கு மேல்வார பாத்தியம் புதுக்கொளம் புகுகு ஊாரணி முருகாயி ஊாரணி	ஐமீனுக்கு மேல்வார பாத்தியம் ஐமீனுக்கு இருவார பாத்தியம்	ஐமீனுக்கு மேல்வார பாத்தியம் ஐமீனுக்கு இருவார பாத்தியம்	ஐமீனுக்கு மேல்வார பாத் தியம் ஐமீனுக்கு இருவார பாத் தியம்,	ஐமீனுக்கு மேல்வார பாத்தியம் ஐமீனுக்கு இருவார பாத்தியம்	விபரம். விபரம். வியர்க்கும் விலைதிர்ணம். வி. மா. கு. கெ. ஐமீனுக்கு மேல்வார பாத்தியம்	விபரம், வெளத்தம் திர்வை அயன். வில்றிக்கு மேல்வார பாத்தியம்	விபரம், மொத்தம் திளை அயன். திளைய ஆரஸ் திளையை ஆரஸ் திர்வை ஆர்வர் திர்வை ஆர்வர் திர்வை ஆர்வர் திர்வல். கிர்வர் திர்வர் கிர்வர் திர்வர் கிர்வர் திர்வர் கிர்வர் கிர்வர்கள் கிரிவர்கள் கிர்வர்கள் கிர்வர்கள் கிர்வர்கள் கிர்வர்கள் கிர்வர்கள்	விபரம், பொத்தம் இர்வை அயன். இர்வை அயன். இர்வை ஆட்குல் மொத்தம். வி. மா. கு. செ. கு. அ. பை. கு. அ. வை. கு. ஆம்னுக்கு இருவார பாத்தியம்	விபரம், பொத்தம் இர்வை அயன். இர்வை அயன். இர்வை கடிதல் வகுல். வெருத்தம் வில்தீர்மைம். கூறி மாகு விய்தர்மை. கூறி மாகு விய்கு விய்தர்மை. கூறி மாகு விய்கு விய்க்கு விய்கு விய்க்கு விய்கு விய்கு விய்கு விய்கு விய்கு விய்கு விய்கு விய்கு வ

- 1. நெல், வரகு, கேப்பை, சோ**ளம், எள்**, மிளகாய், கம்பு, துவரை, கொள்.
- ^{*}2. வாரமாகவும் **ரொக்க தீர்வை**யாக**வும்.**
- 3. மூன்று குளம். ஜமீன் சொந்த மராமத்து வருடம் ஒன்றுக்கு ரூ. 1,000. விஸ்தீர்ண**ம்** சுமார் 60 வேலி.
 - 4. මූහ්දීන.
 - 5. ஜமாபந்தி சிட்டா, கையடை, ரோஜ்வார், ரசீது புக்கு.
 - 6. கல்லாகொட்டை, கன்னுகுடிபட்டு, தின்னகுளம், சுமார் ரூ. 5,500.

 - 8. தீர்வை இல்லே.
 - 9. මූුබ්ථික.
 - 10. சுமார் 200 வேலி.
 - 11. சர்வேயாகவில்லே.

Memorandum by M.R.Ry. Venkatasubba Meenakshisundara Kalingarayar Avargal, Poligar of Myandi, dated Udamalpet, the 14th February 1938.

QUESTION Nos. 1 AND 7.

Name of village.			R Rate per cre	— B	_	rent.	If waram the share of the produce,	When rates were fixed and their prior his- tory.	Quality of the soil,	Source of irrigation,	Orops usually raised.	Number of pattadars,	Number of under- tenants.	Extent under ouitivation by under-	Average rates paid by under-tenants to	pattadars,
(1)			(2)			(8)	(4)	(5)	(6)	(7)	(8)	(9)	(10)	(11)	(1	2)
		B	J. A.	. P.		ACB.								G	BAIN,	CARE.
Myvadi, dry .	•	1	0	0		6-45	Nu	About fasli 1212, prior history not tra-	மணல் துய்யம் மணல்வல் சுக்கின்		துவறை ' எளம் கை கம்பு-சாமை		••	-•		••
Do	•	0000	12	9 8 1 10 5		1,411-61 91-57 179-90 2,235-48 326-25	Do Do Do Do	osable, Do, Do, Do, Do, Do,	செம்ம ணல் சுக்கான்	Do Do Do Do	உளக்க				::	••
Myvadi, garden Do Do		333	18 7 1	6 4 3	-	4,251·26 248·78 198·11 37·25	NII Do Do	Do. Do. Do.		Wells. Do. Do.	ராக் திணே சோளம் புடை மிலே கட%	ν ``		••	••	••
Total	•				-	484·14 4,785·40					கடவே வரகு பருத்தி.	5				

QUESTION No. 5.

	Number and name of village. (1) [yvadi			Ne	me of	ecount			Particulars.
	(1)				(2)			(3)
Myvadi	• •	••	••	1 Adangai	••	••	••	••	A fieldwar account containing particulars of position, name of the field—nature of the field whether dry, garden or poramboke—nature of the soil—taram, extent, assessment, patta numbers and pattadar's names.
				2 Chitta		••	••	••	A pattwar account containing the numbers of fields comprised in each patta number, names of those fields, taram, extent, assessment, total demand under each patta number including cesses under the Madras Local Boards Act and names of pattadars.
				8 Thandal		••			Account showing collection datewar
•				4 Chitta po		r Villag	e acco	unt	Account showing demand and collection pattawar,
				5 Balance a No. 16,		e villa	ge 800 0	unt	Account showing particulars of arrears pattawar.
				6 Patta trai	usfer re	gister			Register of applications for transfer of revenue registry.
				7 Pavuthi l	a egiste	t	••	••	Register showing the names of deceased pattadars and their next heirs.

QUESTION No. 8.

Serial number and name of agraham	W	et.	Dry	7.	Gard	en.	If waram
inam or mokhasa.	Extent.	Rate.	Extent.	Rate.	Extent.	Rate.	produce.
(1)	(2)	(3)	(4)	(5)	(6)	(7)	(8)
	AOB.	28. A. P.	≜Ø8.	RS. A. P.	ACB	RS, A. P.	
1 Devadayam inam	••	••	6·45 74·78 9·49	1 0 0 0 14 9 0 12 8	9·79 2·75	3 18 0 3 7 4	Nii. Do. Do.
2 Brahmadayam		::	218·10 13·37 81·10 59·33 43·52	0 9 10 0 9 10 0 14 9 0 9 10 0 7 5	10-27 8-84 11-45	3 13 6 8 7 6 8 8	Do. Do. Do. Do.
			456:09		43-11		

QUESTION No. 10.

Number and name	Exter	it of private is	nds.	Whether old or of recent origin.	Nature of acquisition.
of the village.	Wet.	Dry.	Garden,	syntemes one of or 1400mb origin.	14 short At medicatefor.
(1)	(2)	(8)	(4)	(5)	(6)
		ACS.	≜08 ,	•	
Myvadi	•••	381-57	73-60	Old as well as of recent origin	Those of recent origin are by

QUESTION No. 11.

No survey has been made in the estate.

QUESTIONS 2, 3, 4 AND 9.

Nil.

Comparative table of Estate and neighbouring Government rates

Name of v	illage	•	Rate of assessment.	Area under each assessment.	Name of	village.					ate of me	
			RS, A, P,	ACS.		~~			_	B8.	A.	P.
		EST	'ATE.		A X			MEN:	r,	_	_	
Myvadi—					Agrahara	• •	• •	• •	••	1	2	0
Dry .	• •	• •	100	6 ∙ 4 5	Kannadi Puttur	• •	• •	• •	٠.	0		0
**	• •		0 14 9	1,411-61	Puttur	••	• •	• •	• •	0	9	0
33	• •	• •	0 12 3	91.57	Pappankulan							
31	• •	• •	0 11 1	179-90	Dry						٠.	_
**	• •	• •	0 9 10	2,235.48	-	• •	••	• •	• •	1	11 6	0
**	• •	••	0 7 5	326.25	>>	• •	• •	• •	• •	1	2	Ö
				1.071.00	99	• •	• •	• •	• •	0	_	ŏ
				4,251-26	**	• •	• •	• •	• •	0	13	Ö
Garden			0.10.0	0.40.80	**		• •	• •	• •	0	7	Ö
	• •	• •	3 13 6	248.78	"	• •	• •	• •	• •	U	•	v
• • • • • • • • • • • • • • • • • • • •	• •	••	3 7 4 3 1 3	198-11	Kannamanay	vakkanı	F					
,,	• •	• •	3 1 3	37.25	Dry	,	•			1	11	0
				484-14	,	• • •	• • •	• •	• • •	î		
				404.14	,,			• • •	• • •	î	-	
				4,735.40	"		• •		•	ô		
				*,730.40	**		• •	• • •		ŏ		
Thungavi—					"					ŏ		
Dry			1 1 3	10.75						•	•	•
,		• •	1 0 0	94-49	Periakottai-	_						
"	• • •	•	0 14 9	2,105.06	Dry					1	2	0
••		• •	0 12 3	119-56	,,	• •				0	13	0
**		• •	0 11 1	135.08	,,					Ó		
"		• •	0 9 10	2,270-75								
,,			0 7 5	265-97	Tandoni—							
••		•	•		Dry	• •	• •			1	. 2	0
				5,001-66	27							0
					**	• •		• •		•	9	0
Garden	٠.	٠.	4 3 8	8-48								
27			3 13 6	246.39								
,,	• •	• •	374	81.24								
												
				336-11						•		
				5,337.77								
-Jothampatt		•										
			0 14 9									
Dry	• •	• •	0 14 9 0 11 1	• •								
>>	• •	• •	0 7 5	• •								
Garden	••	• • •	4 3 8	• •								
	• • •	• • •	3 13 6	• •								
**		• • •	3 7 4	• •								
"	• •	• •	V . I									
Vedapatti	-											
Dry			0 14 9									
- ,		٠.	0 11 1	••								
••			0 9 10	••								
Garden		٠.	8 13 6	••								
**		• •	3 7 4	• •								
÷-												

Memorandum by the Zamindar of Perayur, Irumangalam taluk, Madura district, dated 8th February 1938.

Statement showing the amounts covered by decrees passed by Revenue Divisional Courts and pending execution.

Serial number.		Fasli	•		COVE	red i	У	
1	1339	••	••		187	3	5)
2	1340				102	3	8	Exclusive of interest and
3	1341		• •		278	5	6	costs.
4	1342				148	10	0	Costs Rs. 630 besides
5	1343	• •		••	484	0	6	cost in execution pro-
6	1344				560	6	9	ceedings.
7	1345	• •	• •	• •	555	10	3_	,
		Re	marks	••	3,046	7	8	

A major portion of the amounts mentioned above are covered by decrees passed in the year 1933 and onwards up to 1937. Execution proceedings were taken in the above decrees except those for the year 1937, but proved unsuccessful. More than § of the amounts are due by two pattadars, one at Velloor and the other at Peraiyur. They are systematically withholding payment owing to litigation among the members of their families and the large extents of debts incurred by them in consequence thereof.

- 2. In the case of Peraiyur—attempts were made on three occasions for arrest hoping that the amounts would easily be recovered, but proved futile. In the case of Velloor; movables were distrained but were forcibly taken away by the wives of one of the defaulters. On the sanction of the Revenue Divisional Officer prosecution was launched by the police. It ended in conviction and sentence. Before launching prosecution every endeavour was made to have the arrears recovered but to no purpose. The defaulter preferred to defend the case and spend about Rs. 400 rather than discharging his dues. At the time when the movables were to be sold, he offered Rs. 70 with a promise to have the arrears cleared two months hence. Though it is now more than eight months, not even a single vie was collected. Pending the passing of the Debt Relief Bill, the further execution proceedings are delayed.
- 3. In the above two cases, though the judgment debtors are well off and can discharge the arrears easily at least in the harvest season their unwillingness to the main cause for non-payment.
 - No. 4-A. Statement showing the decree amounts pending execution proceedings.
- No. 5. Showing the number of under-tenants, and the amount realized by the pattadars by sub-letting their lands in the estate.

Total number of pattadars in the estate as in fasli 1346 .. 4,597 or in round figures 4,600.

Besides these pattadars there are several purchasers in whose names pattas have not been transferred, usufructuary mortgagees and lessees having under-lessees deriving title from them. The informations required are not easily and readily available. The taking of statistics involves enormous labour, and still no correct figure can be obtained. So the answer to question in the Government Memorandum No. 5814-3-37, dated 11th December 1937, may be taken for the purposes of this statement. A copy of answer of this is enclosed.

No. 6. Statement showing the rates of rent prevailing in respect of enfranchised whole or minor inam lands in the estate of Peraiyur, Tirumangalam taluk, Madura district.

Devadayam.			Bn	hmadayam,		Dh	armadayam,	•	Service inam.					
Wet.	Wet. Garden, Dry.		Wet.	Garden,	Dry.	Wet.	Garden.	Dry,	Wet.	Garden.	Dry.			
(1)	(2)	(8)	(4)	(5)	(6)	(7)	(8)	(9)	(10)	(11)	(12)			
									28, A. P.	ES. A. P.	RS. A. P			
									880	4 8 G	Black soil 2 4 0 to 3 8 0 Veppal 1 8 0 to 3 4 0 Red soil 0 6 to 2 0			

No. 7. Showing the extent of forests in the Estate of Peraiyur—Tirumangalam taluk Madura district.

1	Number and name of village.	Name of hills,	Extent.	Grazir Cattle,	Rate per head per annum.	Other sundry forest fees if any with details.
1 2 3 4	(1) 1 Peraiyar 2 Thammanayakkanpatti, 26 Pulkattai 27 Sinnapoolampatti	(2) Thekamalai	226-88 20-08 250-00 102-67 427-23	(4) Nil. Do. Do. Do.	(5) 	Finel fees, 4 pics to 6 pics per head-load. Thatching grass fees, 3 pics per head-load. Tank-beds, As. 1-6 and As. 2 per head-load of babool twigs.

ERMARKS.—Only one or two goats or sheep of medium size per village where flock exists and nothing more.

No. 8. Statement showing the extent of pannai lands (private lands) in the Estate of Peraiyur, Tirumangalam taluk, Madura district.

Serial n	umber; number an	d nam	e of v	illages,	Name of pannal,	Wet. Extent.	Garden. Extent.	Dry. Extent.	Whether old or recent origin and the nature of acquisition.
	(1)				(2)	(3)	(4)	(5)	(6)
						▲08.	ACS.	ACE.	
5 1 7 3 8 1 9 2 10 2 11 2 12 3	1 Peraiyur	inpatti				0.50 11.50 1.00 80.00	0.90 1.00 10.00	112·00 35·15 2·08 4·38 1·00 1·07 1·12 2·15 3·12 1·04 118·00 29·00 97·00	vation,

2. No.

Acres

4. 226.11

11. No survey was made except the one at the time of the permanent settlement.

Answer to queries in Government Memorandum No. 5814-3-37, deted 11th December 1937.

Name of Estate—Peraiyur.

1. (a) (1) Dry land-

Black soil from Rs. 1-12-0 to Rs. 4-11-0.

Garden soil from Rs. 2-14-0 to Rs. 12-5-0.

Red soil from Re. 0-3-5 to Rs. 2-1-0.

Wet soil from Rs. 2-9-0 to Rs. 5-5-0.

Rs. 2-12-0 Black soil.

Re. 1-0-0 Red soil.

Wet Rs. 6-4-0 and Rs. 6-12-0.

- (b) (1) Out of gross outturn—Common expense 20 per cent.
 - (2) Remainder—Cultivator ... •• 👸 Ryot
 - (3) Out of gross outturn—Common expense, 20 per cent.

Remainder—Cultivator Ryot

- 2. (1) Cholam, ragi, cumbu, tobacco, brinjels, chillies, sweet potatoes, groundnut, gingelly, cotton, etc.
 - (2) Cotton, groundnut, gingelly, black cholam and ceres is.
 - (3) Paddy, cotton, cholam, ragi and cumbu.

Out of repair.

3. (1) 32 (2) 18.

2-One in No. 10. Papayapuram the repairs of which are on the ryots. The other Suckirakulum kanmoy in

No. 29 Thulukapatti whose repair is under contemplation by the

Zamindar.

4. No.

5. Rs. 21,200.

- 6. Rs. 11,856-5-6.
- 7. (1) Common expense—20 per cent.
 (2) Remainder—Equal shares, i.e., half.
 (3) Remainder plus Rs. 10 or so as per settlement between them.
- 8. (1) (a) Acres 200.
 - (b) Acres 826.81 or 827.
 - (2) (a) Acres 80.

 - (b) Acres 300.(c) Acres 647.
- (3) One or two goats or sheep of the medium size, per year according to the flock in the village. No fees for cows, etc.
- 9. No survey either by the estate or Government except the one at the time of paimash before the year 1802.

No. 1. Statement showing the rates of rent prevailing in villages in the Estate of Peraiyur,
Tirumangalam taluk, Madura district.

	: soil.			Red soil.				
Serial number and name of village.	1st ta	ram.	2nd tai	am.	3rd tara	ш.	let tar	Bm.
(1)	(2)	(3)	(4)	(5)	(6)	(7)	(8)	(9)
	Rate per sere.	Extent.	Rate per acre.	Extent.	Rate per acre.	Extent.	Rate per aere.	Extent.
	RS. A. P.	ACS.	BS. A. P.	ACS.	RS. A. P.	ACS .	RS, A. P	AOS.
1 Peraiyur	2 11 0	44.77	2 1 0	3249-35		67-34		
2 Thummanayakkanpatti							2 1 0	82.88
3 Papureddipatti	4 10 6	31.78	3 1 6	22.42	2 4 0	16.32	•	
4 Silamalaipatti	4 10	41-23	3 1 6	92.07	2 4 0 2 4 0	79-91	• •	••
5 Pokalapatti	8 9 10				2 4 ŏ	5.17	• • •	• •
6 Sokalingapuram	3 4 (2 5 0	75.82	ī 12 ŏ	47.71		• •
# Q1	3 7 8		2 5 0 2 8 9	81-14			• •	• •
m D		01.66	2 8 0	34.66	• •	• •	• • •	
		8 60.96	2 8 0 2 5 0	39.24	• •		• •	
9 Erramareddipatti			2 0 U		0,, 6		• •	• •
10 Papayapuram	4 2 (152-65	250	79-23		
11 Venkateswarapuram		24.86	2 9 3	8.16	• •	• •	• •	
12 Kumarapuram	8 11 (2 13 6	101-58				
18 Sinnamuthulingapuram	3 1	B 4·39	250	17:64	• •			
14 Godalaburam	• •					• •		
15 Ammapatti	4 9 1	04-92	3 1 6	68.78	262	116-91		
16 Chokampatti	4 10	1.24			2 5 0	35.28		• •
17 Andipatti		26.85	2 5 0	148-40	Ī 11 8	143-48	•••	••
		7 68-26	2 5 0 2 5 0	128-97	î îî š	80.11	• •	• •
		153.68	2 0 0	120 01	1 11 0	00.11	• •	• •
19 Muthukumarapuram			8 1 0	82.42	2 5 6	20.04	• •	• •
20 Subbalapuram						62-64	• •	• •
21 Muthulingapuram		0 21.75		49.86	2 5 0	27.84		
22 Avarampatti		0 63-46	2 5 6	85.94	1 11 5	73-11		
23 Thumbayapuram		0 27.68	2 5 6 2 5 6	39-64	1 12 0	48-12		
24 Kondureddipatti		0 27-90	2 5 6	65.76	1 12 0	69-62		
25 Ponnayapuram	3 4	0 28.81	2 5 6	55.92	1 12 0	15.48		• •
26 Pulkattal	3 4	0 40.04	2 5 6 2 5 6	71.81	1 12 0	78.73		• •
		0 111.95	2 5 6	298.90	î î î ŏ	32.00	• • •	• •
- v		285.18	2 5 6	72.81	Î Î Î	206.12	• •	••
	J						• •	• •
29 Thulukapatti	1 13	6 112-36	• •	• •	••	• •	• •	• •
30 Inam Melaparangiripuram	Y 19	A 112,90	• •	• •	• •	• •		
31 4 Alagapuri Vadimitta Estate,	4 40			HF 00				
Sattur taluk, Ramnad district	. 112 (0 288.06	174	77:09	128	88-41	••	

							\mathbf{Rec}	i soil	cont.				Veppal po	ttal so i
Se	rial number and name	of vills	ago.	21	d ta	ram.	3r	d tar	am.	4t	h tar	am.	1st tar	
				Rate		Extent.	Rate pacre		Extent.	Rate		Extent.	Rate per acre,	Extent
				(10)	(11)	(12))	(13)	(14)	1	(15)	(16)	(17)
				rs, A	. P.	≜08 ,	RS, A,	P,	ACS.	BS. A.	P.	≜08.	ES, A, P.	- 405
1	Persiyur					• •	1 0	6	• •	0 10 0 8		325-17 15-63		
2	Thummanayakkanpai	44		1 7	7 1	85.72	1 0	6	167-56	ŏŏ		128-64	••	• •
	Papureddipatti	·- -	• • •		_		• • •	•	-00	٠		120 02	••	• •
	Silamalaipatti			•			• • • • • • • • • • • • • • • • • • • •		• • • • • • • • • • • • • • • • • • • •	• • • • • • • • • • • • • • • • • • • •		••	••	• •
	Pokalapatti		• • •	•••		•••				• • •		::	1 12 10	21.41
0	Sokalingapuram		••						• •					
	Sinnayapuram		• •	• •		• •			• •			• •		•••
	Ramanathapuram		• •			• •							••	• • •
9	Erramareddipatti	• •		• •		• •	• •		• •			• •	••	
		• •	• •	• •		• •			• •	• •				
11	<u>Venkateswarapuram</u>			• •		• •	• •		• •			• •		
ΪŠ	Kumarapuram	_ • •	• •	• •		• •	• •		• •			• •	• •	• •
18	Sinnamuthulingapure		• •	• •		* *	• •		• •	٠.,	6 8			
īġ	Gopalapuram	••	••	• •		• •	• •		• •	0	0 8	52·19	••	
15	m))	• •	••	• •		• •	••		• •	• •		• •	• •	
16 17		• •	• •	**		••			• •	• • •		• •	• •	
íŔ	MM " 1 1 - 411	• •	• •			• •	••		• •	• • •		• •	• •	• •
18	Thambipatti Muthukumarapuram	• •	• •	• • •		٠.	• • •		• • •			• •	••	
รัก	Subbalapuram	• •	• • • • • • • • • • • • • • • • • • • •	• • • • • • • • • • • • • • • • • • • •		••	••		• • •			••	••	
21	Muthulingapuram	• • •	• • • • • • • • • • • • • • • • • • • •	• • • • • • • • • • • • • • • • • • • •			• •		• • •	• •		• •	• •	• •
2 i	Avarampatti	• • •	• • •	• • • • • • • • • • • • • • • • • • • •		•••	• •		••	• • •		••	••	• •
23			::			••	• •		• • • • • • • • • • • • • • • • • • • •	• •		••	••	
24		::	::	• • • • • • • • • • • • • • • • • • • •		•••	• • • • • • • • • • • • • • • • • • • •			••		• •	• •	• •
25				• • • • • • • • • • • • • • • • • • • •		•••	• • •		••	0 i	3 2	5· 4 8	••	••
	Pulkattai					•••	• • • • • • • • • • • • • • • • • • • •		••	ŏī	ĭ 6	32.673	••	• • •
	z minoconi					••	• • •		••	0 1	6 B	189-29 }	••	••
	Sinnapoolampatti	* *	٠.	0 1	\$ 2	52 · 58 36 · 85	0	3 5	218-70	• • •	•		••	••
	<u>Vellur</u>	• •	• •	• •		• •			• •					
20	Thulukapatti	• •	• •	• •		• •	• •		••	• •		• •	••	••
30	Inam Melaparangirip	orum_		••		• •			••				• •	
21	Alagapuri, Vadimit	ta ne	tato,											
	Sattur taluk, Rami	زعتت محد	LILOU.						• •	0.1	4 0	145-65	••	

			Veppal pottal soil—cont.				Vanpayir or garden land.					
8	erial number and name o	f village.	2nd te	ram	3rd tar	am.	let tar	am	m 2nd taram.			
			Rate per	Extent.	Rate per acre.	Extent.	Rate per acre.	Extent.	Rate per acre.	Extent		
			(18)	(19)	(20)	(21)	(22)	(23)	(24)	(25)		
			RS. A. P.	ACS.	RS. A. P.	ACS.	RS. A. P.	AOS.	RS. A. P.	A05,		
	Peralyur					• •	12 5 0	85-69	10 4 8	8-27		
- 1	Thummanayakkanpatti	٠	••	• •			4 2 0	3.71				
	Papureddipatti		• •				10 4 8	8.28	9 4 8	0-08		
4	Silamalaipatti			• •			9 4 8	2.61		• •		
	Pokalapatti				• •		786	0.88				
•	Sockalingapuram						69 0	1'54				
1	Sinnayapuram			• •								
	Ramanathapuram		• •									
1	Eramareddipatti		•••		• •		••					
10			• • • • • • • • • • • • • • • • • • • •	••			9 4 8	0-06		• •		
ii			• • • • • • • • • • • • • • • • • • • •		••			••				
13			::	• • •	•••	••	7 9 0	0.26		• •		
ii				• • • • • • • • • • • • • • • • • • • •	• • •	• • • • • • • • • • • • • • • • • • • •	8 4 0	0.64				
î			••	• • • • • • • • • • • • • • • • • • • •		• • •	4 2 Ò	1-29				
î			••		2 5 0	2.08	4 12 4	î.08		• • •		
16		••	• •	••	200	200	7 7	7 00				
17		••	• •	••	1 3 2	2 48	6 i1 4	2.601	••	• •		
1.	Andipatti	••	••	••	1 0 2	4 10	0 11 4	1.45	• • •	• •		
	Tib bio addi						6 11 14	5.86				
18		••	••		• •	• •	0 YT 1#	0.90	• •	• •		
19		••	• •	• •	• •	• •	9 8 6	9-27		• •		
20		• • • • • • • • • • • • • • • • • • • •	••	••	••	• •			· •	• •		
21		• • • • •	• •	• •	• •	• •	9 8 10	6-18		• •		
22		• • • • • • • • • • • • • • • • • • • •	• • •	• •	• •	• •	6 5 8	0.32	• •	• •		
23		• • • • •	• •	• •	-11	***	6 9 5	0.19	• •	• •		
24			• •		0 24 0	1.03	6 9 5	2-88		• • •		
25				••	_ • •	**	4 10 4	1.37	4 12 4	1.08		
26				• •	0 14 0	3.00	6 9 5	1.57				
27				• •			8 8 7	2.05				
28	Veliur		• •		1 5 7 1 8 0	1,186-56	7 15 9	4.08	6 3 0	1.92		
29	Thulukapatti				180	458 89	2 14 0	25.87				
30		AID	• •	• •								
	4 Alagapuri, Vadimiti	a Estate.								· •		
	Sattur taluk, Ramnae	l district.	••	• •			319	4.16		••		

				Van	Vanpayir or garden Wet.														
96	rial number and name	of village			3rd	tai	ram.		10	st tar	am.		2nd	tar	am.		3rc	l tan	Am.
			j	Rate acr		r	Extent.	Rat	e [Extent.	Rate		T	Extent.		te p	er	Extent.
				(2	6)		(27)	(28))	(28)	(8	(0)		(81)	(32)		(88)
			1	RS.	A.	P.	A08.	RS.	Ā.	P,	ACB.	RS.	4.	P.	≜08 .	BLS.	Å,	P.	A06,
1	Peraiyur			5	5	9	• •	4	4	8	53-22	3	13	7	44·68 9·04	2	9	2	9.04-
2	Thummanayakkanapat	tti .				,						2	2	4	3.14				
ä	Papureddipatti								::					-			• •		• • • • • • • • • • • • • • • • • • • •
_	Silamalaipatti		•	•	-		••	5	5	10	26.90	4	4	9	23·82 26·11		• •		• • •
	Pokaiapatti Sockalingapuram		•	-			• •	ام	٠.,		14.40	٠.	٠.	_	45				
6 7				•				-	•	9	14 18	8	8	6	16.47		• •		••
	Sinnayapuram Ramanthapuram		•	•			• •		• •		• •	•			• •		• •		• •
ŝ	Erramareddipatti		•	٠			••		٠.		••				- •		• •		• •
			:					3	٠.,	. 0	52.82	•			• •		• •		• •
īĭ	Venkateswarapuram						• • •	_	•	v	02.02	4			• • •				• •
	Kumarapuram						• • •		• •			•			••		• •		••
	Sinnamuthulingapuran								• •		• • •						• •		••
14	Gopalapuram						••	3	· 8	7	14-16	:			• • • • • • • • • • • • • • • • • • • •				٠.
15	Ammapatti							3	ě		17.33						• •		
16	Chockampatti							4	7		3.31	3	5	0	2-13		. ,		
17	Andipatti		-																
18	Thambipatti												•		• •				-
10	Muthukumarapuram		•	•			• •	_	٠.		10.00	•	•		-,		• •		
20	Subbalapuram		•	•			• •	5		0	48-22	÷	•	4	7 - 3				
21 22	Muthulingapuram Avarampatti		• •	•			• •		• •		••	-			••		• •		
22 23	Avarampatti Thumbayapuram		•	•	•				٠.		••		•		• •				• •
24		•••	•				••		• •		••		•		• •				• •
25				:	•		••		• •		• •	•	•		• •		- •		• •
26				3	8	0	0.08	3	i	8 8	20-86	8		10	3·22 2·47	2	9	2	••
27	Sinnapoolampatti	•						5	5	8 6	25-60	4	13	2	27.58	3	7	9	20-56
28	Vellur			4		0	51 68 t	9	: 8	8 0	88.17	_		-	2. 50			•	
29	Thulukapatti.							Š		B Ŏ	26.72				::		• •		••
80	Tnam Melaparangiripu	ram					∷ ₹		`	-					• • • • • • • • • • • • • • • • • • • •				
81	& Alagapuri, Vadimit	ta Kstat	e,				*					•							
	Sattur taluk, Ramn	ad distric	t.	•	•				٠.										

[•] Except Vanpayir or garden lands, 2nd crop is chargeable at half the rate. No charge for the third crop.

General remarks.

- (1) Vanpayir or garden lands are charged at single rate of rent whatever may be the number of crops raised.
- (2) Second crop is charged with half the rate on manavari or rainfed dry also. But this is rare.
 - (3) Crors standing for two seasons such as plantains, etc., are charged with 14 rates.

^{† 41}th taram—5—7 — 77·16.

^{† 41}ft taram—5 / - 7/10.

‡ Vellur—Vanpayir tobacco—
1st taram 7 12 9
2nd taram 6 4 0
3nd taram 4 11 3

‡ All these rates have been upheld in 2nd appeal No. 1807 of 1928, Madras High Court.

Pannal acres 93.50

- (4) Betel cultivation is charged at 60 pons in Peraiyur, 45 in Oninapoolampatti and Pulkuttai and 30 pons in Subbalapuram. In this case, crops stand for three years. The first year is said to be Sadaikal, the second year llangal and the third year Muthukal. This rate of 60 pons has been upheld by the High Court in 2nd Appeal No. 1402 of 1905.
 - (5) The following deductions are made in the case of this cultivation :-

(a) No taram assessment for these three years.

- (b) Velikalivu or deduction in extent between the fence and the creeper is deducted from the entire extent as also the site of the well and places not occupied by creepers.
- (c) Thuppatti kalivu at 2 pons per Kalavirayadi is given away as present or remuneration for the services of the head of the betel growers. The net charge will amount to only three-fourths of the total rent.
- (6) There are no ryotwari lands in any of the villages except in Thulukapati where wars m sharing system is adopted only to the extent of 13 acres. The other lands are pannai lands.

STATEMENT No. I.

* Columns 5 to 8.

- Column (5)—(a) Natives and number of crops raised.—One crop except in well-fed where two crops are raised—Paddy is the chief product. Ragi, cholam and cumbu from the second crop is the majority of cases. Cotton is also grown in consequence of its high price.
- (b) Garden—Bringals, chillies, sweet potatoes and other garden crops from the first crop. Cholam, cumbu and ragi are the main second crops. Tobacco forms the chief in the village of Vellur (No. 28) and in Subbulapuru (No. 20) and Muthulingapuram (No. 21) very rare. In other villages no such case.
- (c) Dry—Cholam, cumbu, maize, kudiruwali, blackgram and other cererals are grown. Groundnut and gingelly forming the commercial crops are also grown according to seasonal rains.

Column (6)—Date since which the rates of rents have been in force.—An examination of the accounts available in the office shows that the existing rates are in force for upwards of 100 years or so.

Their prior history.—No records are available in the office to trace out the origin. This Peraiyur estate originally formed part of the Tinnevelly district at the time of permanent settlement in 1802. It was transferred to Madura district after the year 1860, i.e., at the time of the original survey and settlement.

It is learnt that the original paimash survey was conducted under the orders of the Commissioners of the southern districts whose headquarters were at Trichinopoly. Government officials, estate officials and the leading ryots of the villages joined together, measured the lands and ascertained the extent of every field, classified the soils, fixed rates of rent according to the nature of the soil and submitted report to the Collector of Tinnevelly, in which gross income of the estate, expenditure and other details were given. The Collector seems to have submitted the report to the Commissioner with his remarks. The Board of Revenue and the Government have, with reference to the report of the Commissioners, fixed peshkash on the net income of the estate payable in seven instalments beginning from the 1st of January of every year, allowing one month's time for collection from ryots from 1st December.

A reference to the above report of the Commissioner and the Government Order thereon will be more helpful in ascertaining the original state of things.

Column (7)—Whether rent was enhanced, and if so when and how.—There has been no enhancement since the time of the permanent settlement so far as the records here show. On the other hand there seems to be reduction of rent in famine-sticken years, as may be imagined from the following:—

The gross collection of rent on ryoti lands comes to Rs. 21,200 as at present. Peshkash payable to Government is Rs. 11,856-5-6. Balance roughly is Rs. 9,343-10-6. It is only from this that the charges on account of establishment, maramat proper upkeep of the devasthanam, and other contingencies incidental to administration and maintenance of 'the palace are to be met. So there is hardly any amount left for making any further substantial improvement.

Column (8)-Remarks,-Nil.

No. II-Statement showing the number of tanks and their condition and extent of ayacut under them in the estate of Peraiyur, Tirumangalam taluk, Madura district.

Number and name of tank.	Name of village in which the tank is situated.	Present condition,	Ayacut area.	Extent assigned in tank beds.	Amount spent for the improve- ment of tank shown in column (1) Repairs have been done according to necessity.	Remarks.
(1)	(2)	(8)	(4)	(5)	(6)	(7)
1 Periyakulam 2 Ichikulam	Persiyar Do	Good ::}	ACS. 118-10	NU.	••••	The catchment basin (water spread) even on patta lands lying west to the ayaous area.
S Uthangal	Themmanayakanpatti.	Do	3-14	Do.	****	Repairs are being done according to ne- cessity.
4 Urkavalapankulam 5 Ahilikulam	Silamalaipatti Do	Do. ::}	85-68	Do.	••••	The repairs are being done by the ryots themselves. No kulavettu is levied.
6 Akkakulam	Chokalingapuram	Do	84-50	Do	****	Repairs are being done according to ne-
7 Idumbankulam	Рарауаригат	Breaches not closed,	54-00	į Do.	••••	Repairs are being done by the ryots them- selves. No kula- vettu is levied. Breaches not closed for about seven years.
8 Chockanathakanmai	Gopalapuram	Good	18.00	Do.	****	Repairs are being done according to ne- cessity.
9 Uranjkanmai 10 Chokampatti- kanmai.	Ammapatti Chokampatti	Do, Do,	17·50 18·50	Do. Do.	••••	Do. Do.
11 Nachan Urani 12 Kadambankulam 13 Perumalkulam 14 Valli Madam Uthu, 15 Perumalkulam 16 Utharagal 17 Thathaperumal- kulam 18 Thirumahaleri- kanmai, 19 Veppankulam 20 Sakarikulam	Suppalapuram Do Pulkattai Do, Sinnapoelampatti Do, Velloor Thulukapatti Do, Do	Do	7-00 60-00 28-18 16-50 84-38 36-00 88-17 98-50 18-43 26-72	Do. Do Do. Do. Do. Do. Do.	••••	Do Do, Do, Do, Do, Do, Do Do, Do Do, Do Breached some years ago, Receives supplies from Arjunanathi rivor. Repairs are under sontem-

Kulavettu is levied on wet lands in years of supply to tanks and of yield crops 6 maracals or 24 Madras measures of grain is levied in kind or in cash at the market rate except in No. 28 Velloor village where it is charged at Rs. 1-12-0 per Kalavirayadi or 99 cents. In cases in which kulavettu is levied, repairs are undertaken by the setate.

No. III-Statement showing the particulars of accounts kept for Revenue administration in the estate of Peraiyur, Tirumangalam taluk, Madura district.

Serial number and in the office.	Serial number and in the villages.
(1)	(2)
1 Cash chitta of receipts	1 Monthly cultivation account
2 Ledger showing itemwar receipts.	2 Adangal account
 Ledger showing itemwar expenditure. 	3 Classified abstract of the taram assessment, etc.
4 Villagewar fasliwar demand, col-	4 Register of patta transfers
lection and balance.	5 Statement of remissions
5 Register of patta transfers	6 Register of holdings
6 Register of suits	7 Daily collection account
7 Register of decrees	8 Village account No. 14, individualwar de-
8 Register of leasers	mand and collection.
	9 Village account No. 15. chalan for remittance into the estate treasury.
•	10 Village account No. 16.

System of accounting—Individualwar demand, collection and balance. (Monthwar) insisted on the maintenance owing to importance but the karnams refused. The other accounts relating to birth and death vaccination as required by Government are also maintained. The headmen of villages are generally indifferent in collection and maintaining necessary accounts properly. Many of the karnams ceased to submit the monthly cultivation account and the preparation of adangal in time to facilitate inspection. Their duties are very much neglected notwithstanding the provision contained in Board's Standing Order No. 147, paragraphs 5, 6 and 7 and appendix thereto. Their pica is that they are paid by Government. The headmen of villages are entrusted with collection. They remit the collected amounts with a datewar and individualwar list (village account No. 13) along with chalan No. 15. This account No. 15 is maintained in triplicate. The original is retained in the office. The duplicate is sent to the karnam along with a copy of No. 13. The receipt is granted to the remitter acknowledging receipt of money. (No. 14) maintained by headmen is posted individualwar on the very date of collection. Account No. 14 maintained by headmen is posted individualwar on the very date of collection. Account No. 14 maintained by headmen is posted individualwar on the very date of collection. Account No. 14 maintained by headmen is posted individualwar on the very date of collection.

Balance is struck periodically. Maintaining account No. 16 will be very helpful.

Karnams register crops cultivated every month and submits account on or about the 25th of every month. Adangal is prepared at the beginning of the faell year and crops are entered fieldwar. This course facilitates inspection or over azimaish. Pattas are prepared with reference to account No. 10 and exchanged from April to June. In the realization of rent the provisions in Estates Land Act are strictly followed.

Even second crop cultivation is not properly registered for want of inspection and over azimaish owing to disobedience of the karnams. Thus both the Government and the estate are at a loss. Government losing correct statistics and the estate loss of rept. This requires speedy remedy. Though the karnams were maintaining accounts relating to home farm lands, and are bound under appendix to paragraph 5 of the Board's Standing Order No. 147, this is altogether neglected for a few years, taking advantage of payment of salaries by Government. This also requires remedy.

No. 4.—Statement showing the demand, collection and balance for faslis 1344, 1345 and 1346 in the estate of Peraiyur— Tirumangalam taluk, Madura district.

Ħ			1344,		1845.			1846.		
I Q.P.	Serial number and names of vills (1)	igas.	Demand.	Collection. Balance, (3) (4)	Demand.	Collection. (6)	Balunce.	Demand.	Collection, (9)	Balance (10)
			rs. A. P.	BS. A. P. RS. A. P.	BS. A. P.	128, A. P.	BS. A. P.	' RO. A. P.	RS. A. P.	B5. A. T.
P. III —11	I Perajyur 2 Tummanayakkanpatti 3 Pappureddipatti 4 Silamalaipatti 5 Pokalapatti 6 Sockalingapuram 7 Sinnayapuram 8 Ramanathapuram 9 Erramareddipatti 10 Papayapuram 11 Venkateswarapuram 12 Kumarapuram 13 Sinnamuthulingapuram 14 Gopalapuram 15 Ammapatti 16 Sockampatti 17 Andipatti 18 Thambipatti 19 Muthukumarapuram 20 Subbalapuram 21 Muthulingapuram 22 Avarampatti 23 Thambiyapuram 24 Kondureddipatti 25 Thambiyapuram 26 Kondureddipatti 27 Thambiyapuram 28 Kondureddipatti		2,478 0 3 2,655 15 10 324 8 8 1,081 1 11 328 8 9 548 14 6 406 13 0 309 15 3 300 9 8 1,230 9 3 1,111 6 8 716 7 11 64 8 7 105 9 5 905 8 8 153 14 5 762 14 11 650 1 8 302 14 3 1,114 7 7 411 3 1 573 6 8 288 2 7		2,714 2 4 655 14 5 323 9 7 1,088 2 0 380 3 2 554 10 11 406 12 5 309 15 3 300 9 9 1,231 1 9		· · ·		= =	
	25 Ponniyapuram		258 12 1 696 6 4 1,800 12 4 1 4,375 8 6 3	256 10 9 2 2 2 2 662 7 10 33 14 6 672 6 4 128 6 0 929 14 7 445 9 11	258 8 5 705 1 0 1,714 10 1 4,394 2 7	257 5 3 634 13 8 1,510 14 6 3,354 12 3 866 10 9	1 3 2 70 3 4 203 11 7 1,039 6 4	258 15 10 709 0 9 1,797 14 4 4,468 7 6	232 2 0 533 10 7 1,229 14 3 1,566 7 8	26 13 10 175 6 2 568 0 1 2,901 15 10
	29 Thulukapatti 80 Inam Melaparangiriyapuram 81 Alagapuri, Vadimitta estate, Sattu	ır taluk	872 11 8 238 7 2 810 4 5	855 11 11 16 15 9 210 8 5 27 14 9 673 10 0 136 9 9	909 0 8 237 13 7 813 9 6	201 3 8 540 3 5	42 5 11 36 9 11 273 6 1	900 4 6 240 6 9 811 8 2	813 6 5 192 11 9 459 8 6	86 14 1 47 11 0 351 15 8
		Total	23,284 2 4 21	,243 5 0 2,040 13 4	23,625 5 9	20,255 8 0	3,369 13 9	23,379 12 5	14,553 0 7	8,826 11 10

Memorandum by M.R.Ry. AL. AR. RM. Vellayan Chettiar Avargal, Zamindar of Devakottai, dated 7th January 1938.

ஜவாப்.

1. எஸ்டேட் திராமங்களில் சாகுபடியாகவருதிற நஞ்சை நிலங்களுக்கு விரையடி கலத்துக்கு 6 _ 9 பணம் தீர்வை ரூ. 0-13-0-ம் புஞ்சைகளுக்கு குருக்கம் 1-க்கு 12 பணம் தீர்வை ரூ. 1-8-4-ம் செஸ் நீங்கலாக வசூலித்து வருகிறது. மேல்வாரதாருக்கு இந்த எஸ்டேட் கிடைத்த கால முதல் நஞ்சைக்கு வாரமாக வசூலித்துவருகிறது.

் 2. செஸ்களில் பாதி துகை மட்டும் குடிகளிடம் வசூலிக்கப்பட்டு வருகிற*து*.

3.	கண்மோய்கள் வந்தல் கண்மாய்கள்	••	••	• •	••	29 12
			மொ	த்தம்		41
-	கால்வாய்கள்					37

எல்லாம் நல்ல நிலேமையிலிருக்கிறது. பசலி 1-க்கு ரூ. 2,400 (ரூபாய் இரண்டாயிரத்தி நானூறு) வரை மராமத்துச் சிலவு ஏற்படுகிறது. கண்மாயுள்வாயில் சாகுபடிக்கு நிலங்கள் விடப்படவில்லே.

- 4. சுமார் நஞ்சை விரையடி ரூ. 235-0-0-ம் புஞ்சை குருக்கம் 25-040-ம் விடப்பட்டிருக்கிறது. 5. அடங்கல், ரயத்துவாரி ஐமா வசூல், பாக்கி விபரம் தெரியுக்கூடிய 1-க்கு விரசு புஸ்தகம், சாகுபடிக் கணக்கு, புள்ளிக்கணக்கு, கண்டு முதல் கணக்கு, சொக்கமாக வசூலிக்கப்படும் துகை களுக்குரிய அச்சடி ரசீது, நெல் ரயத்துகள், அளக்கப்பட்டிருப்பதற்கு களஞ்சியம் அச்சடி ரசீது வகையராக்கள்.
 - 6. கணக்கு இத்துடன் சேர்த்திருக்கிறது.
- 7. பட்டாதாரிடமிருந்து உள்புள்ளியாக சுமார் 410 பேர்களுக்கு 395 கல்விரையடி நிலம் விட்டிருக்கிறுர்கள். அந்த வகையில் உள்புள்ளிகள் மூலம் மேல்வாரதாருக்கு தீர்வை ரூ. 537-1-2 வசூலாசிறது.
 - 8. இடையாது.
 - 9. தடையாது.
- 10. பிரைவேட் நிலம் சுமார் 319—9—1—8 கல விரையடியும் 530—11—2 குருக்கமும் முன் காலம் முதல் ஏற்பட்டது.
 - 11. செமுகை கொமம் தவிர மற்ற கிராமங்கள் பூராவும் கவர்ன்மெண்டு சர்வேயாகி இருக்கிறது. தேவகோட்டை ஜமீன் சிராமங்களின் 1346-ம் ஜபா வசூல் பாக்கி கணக்கு.

	•	-	_									•	•				
நெ <mark>ம்பரும் <i>இ</i>ராமம</mark> ும்.								பசலி,	1346- <i>i</i>	ъυ, 2π.	ഴജി.	1937- <i>.</i> நகப்பி முடியக	UŤU	9	i 1/7	# 8 .	
						•			6	94 .	6 0U.	6 . 4	Ŋ, 6	DLJ.	ტ. ₄	¥. •	₽IJ,
1	இரவிசேரி	• •	• •	• •	• •	• •		1346	6,732	15	8	4,472	14	8	2,290	1	0
2	தாளேயூர்	• •		••	••		٠.	Ω u q	1,750	8	1	1,448	11	7	301	12	6
3	இலக்கினி வயல்	• •		• •				രമ	617	14	1	581	8	10	36	5	3
4	சிரடிலிமடை		• •	• •				€00g	291	4	1	257	5	1	33	15	0
5	வடயானேந்தல்		• •	••			• .	Ωaj	65	6	1	63	13	6	1	8	7
6	அதிலாண்டி. வயல்			• •				Ωu _q	28	6	3 .	24	11	11	3	10	4
7	கல் லாண்டிவட்டி	• •		• •			٠.	ஷெ	••								
8	தளக்காவயல்			• •	• •	••	- •	Ωuş	736	15	6	482	12	2	254	3	4
9	தச்சவயல்		• •			• •		Ωs ₄	383	7	1	256	5	0	127	2	1
10	தல்லா ங்கு டி		• •		• •	• •		GZ4	1,378	1	1	1,163	13	11	209	3	2
11	சாத்திகோட்டை			••				Ωaj	840	7	11	637	12	9	202	11	2
12		DL.		٠.				ஷ	1,560	2	11	1,190	1	10	370	1	1
13	கடகம்ப ட் டி			• •	• •	• •		Ω¢.	648	9	0	445	15	10	202	9	2
14	பாப்பானேந்தல்		• •		• •	••		€02g	204	0	6	193	10	7	10	5	11
15	வசந்தனி		• •	• •	• •	• •		ணி	553	9	ø	288	0	3	265	8	9
16	நாகனி		••	• •	• •			€Dag	304	4	10	162	10	4	141	10	6
17	மஞ்சனி				• •			ஷ	469	14	9	326	13	5	143	1	4
18	தானனே ந்தல்	• •	• •	••	• •	••	٠.	Ω u ¢	402	10	8	176	10	6	226	0	2
19		• •		••		• •		Gast .	282	2	2	153	15	9	128	2	5
20		• •	• •	• •		• •	• •	€ Gay	824	8	8	418	3	2	406	5	6
21	சுவ <i>ந்தாங்கோட்</i> டை	•	••	••	••	• •		Ω u q	277	11	6	159	15	3	117	12	3
22	இருமணவயல்	••	• •	• •	••	• •		60sg	3,538	1	9	2,506	13	6	1,031	4	3
23	தெ தானூர்	••	••	• •		••	••	GD14	1,742	3	10	1,485	7	1	256	12	9
34	செஞ்சை	••	••	••	••	••	• •	egyk	2,138	6	3	1,917	1	6	221	4	9
					மொத்	من ع			25,796	11	8	18,815	4	- 5	6,981	7	3
												3.253		_			


AL. AR. RM. VALLAYAN CHETTIYAR. Zamindar.

Memorandum by M.R.Ry. Al. Ar. Rm. Vellayan Chettiyar Avargai, Zamindar of Devakottai, dated 24th February 1938.

No. 1.—Statement showing the rates of rent prevailing in villages in the Devakottai zamin estate of Ramnad district.

				•			· · · · · · · · · · · · · · · · · · ·		_				7					
Wet (Tanks).			ard. Vell			(M	Dry anov		•	- Whether	Nature ar	d number sised on	of crops	wt	ate since hich the listing	Whether the rent		
Taram and qualit of the soil.	Rate per so	re.	Taram and qualit of the soil.	y		ecre			Rat		rent is paid in kind or in cash.	Wet.	Garden.	Dry.	ha in an	rent	was enhanced, and if so, when and how !	Remarks.
	25, A. 1	Pá		19.9	J. A	P,		RS.	A. 1	₽.								
தெல் வகையரு	0 11 8				••		••		•		தான்யம்.	நெல், ராதி		••)			
	<i>សា ថាឃ</i> ប់	.		5	. 3	7	வாகு, ராதி வகையாரு. எல்லா இனக.	11	11	0 0	சொக்கம். ஷ	வகை யரு. ••	கத்திரி, மின்காய் வகையரு. 	 ரோசி, மினகோ வொகு	ύ,	நீடித்த காலமாய் நடந்து வருசேறது,		
														ലതടെയുന്നു.				

No. 2.—Statement showing the number of tanks and their conditions and extent of ayacut under them in the estate of Devakottai zamin, Ramnad district.



No. 3.—Statement showing the particulars of accounts kept for revenue administration in the estate of Devakottai zamin, Ramnad district.

In the office. (1)	In the village. (2)	System of accounting. (3)	Remarks, (4)
சாகுப்டி. புள்ளி விவரப்டி. பதிவு ரிஜிஸ்ட்டர். ஐமாபந்தி போக்கி கணக்கு. ஐமாபந்தி கோஷ் பாரு ரொக்கச் சிட் டா. வளஞ்சியம் சிட்டா. தோம் வசூல் காட்ட கூடிய வசூல் ஜாபிதா. சூட் ரிஜிஸ்டர். ஆக்கிரி நிஜிஸ்ட்டர்,	துமாபந்தி பாக்கி விவரம் கண்ட தெ. 1 நமூஞ ரயத்துவாரி விவை ரப்படி அடங்கல். சாகுபடி புன்னி விவரப்படி கணக்கு பதிவு ரிஜிஸ்ட்டர். சொக்கமாக வசூலிக்கப்படும் துகைக்கு அச்சடித்த ரசீத புக். ஷெ வசூலுக்கு குறிப்பு புக். நெல்லாக அனக்கப்பட்டிருப்பதற்கு களகுடுயம் அச்சடித்த கச்சர் த்தி.		

110. 2.—Distributed showing the demand, collection and balance of rent (kist) from each village in the Devakotta zamin estate, Ramnad district.

		Fasii 1344.			Fasli 1345.			Fasli 1346.		Arrears till the	йД
Number and name of villages.	Demand.	Collection.	Balance.	Demand.	Collection.	Balance. on 1st Jan- uary 1938.	Demand.	Collection.	Balance on 1st Jan- uary 1938.	end of Remarks. Fasl; 1343 as it stood on lat January 1938.	Devakottai Zamin]
(1)	(2)	(3)	(4)	(5)	(6)	(7)	(8)	, ((9)	(10)	(11) (12)	
	BS. A. P.	RS. A. P.	RS. A. P.	PS. A. P.	BS. A. P.	RS. A. P.	BS. A. P.	B8. A. P.	RS. A. P.	B8, A. P.	
1. இர லி சே ரி	4,054 7 3	2,537 9 4	1,516 13 11	6,310 9 11	4,546 0 0	1,764 7 11	6,762 15 8	4,472 14 8	2,290 1 0	4,805 6 0	
2 தாழையூர்	1,162 9 7	945 15 8	216 9 11	1,938 10 2	1,682 3 7	256 6 7	1,750 8 1	1,448 11 7	301 12 6	609 10 5	.
\$ இலக்கணிவயல் 4 சிறுளிமடை	517 4 4	505 6 1	11 14 8	640 13 11	613 14 1	26 15 10	617 14 1	572 1 6 257 5 1	45 12 7	166 7 2	<u> </u>
ந் அரசுரும்படும்	191 2 11 50 2 2	186 14 8 48 14 4	4 4 3 1 8 10	300 10 6 94 7 7	299 10 5 93 5 8	1 0 1 1 1 11	291 4 1 65 6 1	63 13 6	33 15 0 1 8 7	33 10 9 10 1 5	\\\\\\\\\\\\\\\\\\\\\\\\\\\\\\\\\\\\\\
ே அதிலாண்டியமல்	15 2 2	14 15 10	0 2 4	32 15 0	31 8 2	1 6 10	28 6 3	24 11 11	3 10 4	15 2 6	Ö
7 அனுக்கனேந்தல்	165 7 4	165 3 4	0 4 0	171 13 8	170 14 4	0 15 4	129 7 9	113 12 11	15 10 10	26 9 6	H
8 தட்டானவயல்	134 9 4	132 12 5	1 12 11	120 2 1	117 6 7	2 11 6	96 15 5	89 11 11	7 3 6	20 14 2	0
மொத்தம்	6,290 13 1	4,537 11 8	1,753 1 5	9,610 2 10	7,555 0 10	2,055 2 0	9,742 13 5	7,043 3 1	2,699 10 4	5,687 13 11	LANDHOLDERS'
9 தனக்காவயல்	504 2 7	241 10 7	262 8 0	930 6 0	715 3 2	215 2 10	736 15 6	482 12 2	254 3 4	2,177 1 11	1
10 தச்சன்வயல்	394 7 10	296 12 2	97 11 8	378 14 7	310 7 1	63 7 6	383 7 1	256 3 4	127 3 9	δ58 12 11 .	وغ
11 நல்லோன்குடி	452 9 7	181 1 2	271 8 5	1,172 13 3	1,033 8 6	139 4 9	1,373 1 1	1,163 13 11	209 3 2	2,203 11 10	
12 சாத் இக்கோட்டை	373 11 2	124 9 11	249 1 3	1,067 10 0	905 1 2	162 8 10	840 7 11	637 12 9	202 11 2	1,413 1 11	7.5
13 மாகிடு இச்சோட்டை	788 8 8	682 11 1	100 18 2	1,593 11 8	1,419 13 11	173 13 9	1,560 2 11	1,190 1 10	370 1 1	519 4 0	7
14 <u>stsbuig</u>	404 12 11 12 11 4	279 1 7 8 4 3	125 11 4	769 14 0	557 5 1	212 8 11	648 9 0	429 13 3	218 11 9 10. 5 11	2,831 4 8	<u>; </u>
15 பாப்பானேந்தல்	12 11 4	8 4 3	4 7 1	119 0 11	114 7 1	4 9 10	244 0 6	193 10 7	10. 6 11	33 6 4	臣
மொ <i>த்தம்</i>	2,925 15 8	1,814 2 9	1,111 12 11	6,027 6 5	5,055 14 0	971 8 5	5,746 13 0	4,354 3 10	1,392 8 2	9,736 11 7	STATEMENTS-PART
16 வசந்தனி	448 2 11	231 2 8	217 0 3	677 4 10	489 11 0	187 9 10	553 9 0	288 0 3	265 8 9	882 5 0	3
17 நாகணி	225 1 9	129 14 0	95 3 9	600 10 5	426 5 2	174 5 3	304 4 10	162 10 4	141 10 6	309 4 8	27
18 மஞ்சனி	297 1 4	213 10 6	83 6 10	640 11 10	582 3 1	58 8 9	469 14 9	326 13 B	143 1 4	361 11 6	Γ
19 தாழ்ளேந்த ல் 20 ஒட்டேந்தல்	372 9 9 227 1 9	259 5 6 158 3 6	113 4 3	359 9 4	162 4 1	197 5 3 86 9 11	402 10 8 267 5 8	176 10 6 180 11 9	226 0 2 86 9 11	814 1 8	10
20 ஒட்டேந்தன் 21 கோடிக்கோட்டை	505 5 1	158 3 6 252 11 0	68 14 3 252 10 1	267 5 8 860 9 10	180 11 9 673 1 5	187 8 5	824 8 8	418 3 2	406 5 6	364 5 5 757 3 5	~
22 செயந்தாங்கோட்டை.	142 6 2	57 0 9	85 5 5	811 3 7	220 12 10	90 6 9	277 11 6	159 15 3	117 12 3	531 3 2	RT
மொத்தம்	2,217 12 9	1,301 15 11	915 12 10	3,717 7 6	2,735 1 4	982 6 2	3,100 1 1	1,713 0 8	1,387 0 5	4,020 2 10	Ш
23 இருமணவயல்	2,516 4 7	1,571 2 4	945 2 3	4,161 7 7	3,413 10 4	747 13 3	3,538 1 9	2,519 7 0	1,018 10 9	5,942 14 3	
24 செளுகை	517 13 10	450 6 6	67 7 4	653 5 11	602 2 7	51 3 4	525 9 5	367 2 10	158 6 7	323 2 9	
25 செவனூர்	77 4 3	67 14 3	960	82 11 3	62 10 3	20 1 0	69 5 6	26 4 0	43 1 6	26 0 0	
26 புதுக்குறிச்சி	120 0 3	81 14 2	38 2 1	120 7 2	85 1 8	35 5 6	137 3 7	78 5 5	58 14 2	25 4 7	
மொத்தம்	715 2 4	600 2 11	114 15 5	856 8 4	749 14 6	106 9 10	732 2 6	471 12 3	260 6 3	374 7 4	
27 செத்தானூர்	1,004 0 2	987 10 4	16 5 10	1,954 13 11	1,873 18 2	81 0 9	1,742 3 10	1,485 7 1	256 12 9	39 1 3	
28 குறிச்சிவயல்	181 9 5	181 9 5	••	627 13 5	622 11 7	5 1 10	398 8 0	345 12 3	52 11 9	3 1 6	
மொத்தம்	1,185 9 7	1,169 3 9	16 5 10	2,582 11 6	2,496 8 9	86 2 7	2,140 11 10	1,831 3 4	309 8 6	42 2 9	79
ஆகமொத்தம்	15,851 10 0	10,994 7 4	4,857 2 8	26,955 12 0	22,006 1 9	4,949 10 3	25,000 10 7	17,932 14 2	7,067 12 5	25,804 4 8	

No. 5.—Statement showing the number of under-tenants and the amount realized by the pattadars by sub-letting their lands in the Estate of Devakottai zumin, Ramnad district.

					W	et (taı	oks).	ı		Garden (wells.	+	Dry (ma	navari).							
	Number and name of village. (1)			Total number of pattadars.	How many pattadar have sub- let.		nd i	patt by s	ized the adar	•	Number and nature of crops raised.	Amo real; by patt by o	zed the sdara ub-	Number and nature of crops raised.	Amoreal by patt by a lett	ized the ada:	l r	Remarks.				
				(1)				(2)	(3)	(4)		(4	5) ັ	_	(6)	(7	') [~]	(8)		9) Ŭ		(10)
	- 0 00 0												A. 1			BS.	A. P					
	1 இசவிசேரி	• •	• •	• •	• •	••	••	990	450	எள்ளு	8	350	0 0)	வான்பார் கத்திரி,	50	0 0	வாணம் நஞ்சை வாகு புஞ்சை.	300	0	U	
	2 தாழையூர்							150	50	ஷ		35	0 (n	மினகாய் புஞ்சை.	10	0 0	64 64	100	0	0	
	3 இன்க்கணிவு				• • •	•••	• • •	97	40	ကြန		30	ŏò	Š	கூடி புகுவை.		ŏŏ	€4		0	0	
	4 சிரதிரிமடை		• • •	• • • • • • • • • • • • • • • • • • • •	• •		• -	27	12	604			ŏŏ	_	•	_	-	****		••		
	5 உடையானேற		• • •			• •	••	15	5	<i>ि</i> य	• •	5	ŏ		• •	•				•		
	6 அசிலாண்டிப	חוני		• •	• •	• •	• •	17	9	693	••	S	0 0		• •	•		• •		••		
	7 அனுக்கனேற்	- 	٠.	• •	• •	••	• •	8		ent Out		5	0 0		• •	•		• •		•••		
	8 தட்டான்வயத்		• •	• •	• •	• •	• •	5	4	श्रिक श्रुप्त		3	0 0		• •	•		••				
	9 தவக்காவயக்		• •	• •	• •	• •	• •	_	3					_		•		·	100	*	a	
	க கூள்குகாரவ	,	• •	• •	• •	••	• •	124	60	நெல்		25	0 0	J	••	•	•	்பைகு சோதி நஞ்சை.	100	•	•	
,	0 தச்சன்வயல்							87	50	Δ.		10	0 (Λ.				ρω. Ως	150	0	0	
	1 நல்லாள் குடி	-	• •	• •	• •	• •	• •	108		OM OM	• •			-	• •	•		60¢	30	ō	_	
4	1. நல்காங்குமு. 12. சாத்திக்கோட்		• •	• •	• •	• •	• •		65		• •	25		_	• •	•	•		25	ŏ		
1	3 மாவிடு இகோட :3	em!_	• •	• •	• •	• •	• •	63	80	Ωa ₄	• •	10	0 (_	• •	•	•	Ω			ŏ	
		ட்டை	• •	• •	• •	• •	• •	139	70	Ωi¢	• •	25		0	••	•	•	Ωnj .	150		Õ	
1	4 கடகம்பட்டி		• •	• •	• •		• •	88	50	ணு	• •	20	•	0	••	•	•	Ωų		_	_	
1	த் பாப்பானேந்	క్రతు				• •		11	ð	Ωi¢		5		0	••			Ωnj.		0	0	
1	.6 வசந்தனி				• •			72	9	தெல் குருசிவர		4	10 (0	• •			தெல் எடி வாகு	2	1	0	
											த்சை.							நஞ்ண	F.		_	
	7 நாகனி						• •	33	6	ക	_	2	12 (0				€04		11		
1	8 மஞ்சனி							44	8	∞ ¢		ŏ	1 (0				Ωq.		11	0	
1	9 தாழனேந்து	N	.,					60	11	ကြား		0		0				One .		4		
9	10 ஐட்டேந்தல்			• • •			• •	42	8	63¢			_	Ō				€0ug	6	12	0	
	1 கோடிக்கோட்		• • •		• • •			78	11	രാ		3		ŏ	••			Ωnφ.	4	1	0	
3	2 வெந்தாக்கே	ni sal						43	7	Ωu ₁		_		ŏ				Ωu	3	12	0	
Š	3 சித்தாலூர்					• • •	• •	116	50	•		32		ŏ	 புஞ்சை		io 0	Ruj		5		
•	יו שש וופן פקי- טיי	• •		• •	••	••	••	110	•••	• •		u a	• '	v	d @	-4				-	•	•
2	14. குறிச்சிவயல்				• •		••	36		• •					€aq	10	4 0	€0aq				
2	85 திரு.சணவய	si)						287	50			12	3 (0	'		•	a ab (as	91	4	G.	
•	16 செறைகை						• •	80	••	•••					••							
9	7 சென்றுர்		• •	••		• •	• •	46	••	••			••		••			••		٠.		
•	8 பதக்குறிச்சி		•••	••	• •	••		. 35	••	••					••			*				

No. 6.—Statement showing the rates of rent prevailing in respect of enfranchised whole or minor inam lands comprised in the villages of Devakottai zamin, Ramnad district.

Devadayam (Rate per acre). Brahmadayam (Rate per acre			acre).	Dharmad	ayam (Rate per	acre).	Service	Inama (Rate p	er acre.)			
Wet.	Garden. (1)	Dry.	Wet.	Garden. (2)	Dry.	Wet.	Garden. (3)	Dry.	Wet.	Garden. (4)	Dry.	Remarks. (5)
20. A. :	P. BS. A. P.	BS. A. P.	RS. A. P.	BS. A. P. 1	BS. A. P.	RS. A. P.	28. A. P.	BS. A. P.	RS. A. P.	BS. A. P.	RS. A. P.	
						Nil.						

No. 7.—Statement showing the extent of forests in the estate of Devakottai zamin, Ramnad district.

			Grazing tees.	_	
Number and name of village.	Name of hills.	Extent.	Cat.io. Rate per head per annum.	Other sundry forest fees if any, with details.	Remarks.
(1)	(2)	(3)	(4)	(5)	(6)
		ACS.	28, A, P.		

No. 8.—Statement showing the extent of pannai lands (private lands) in the estate of Devakottai zamin, Ramnad district.

Number and name of village. (1) (2) (3) (4) (5) (6) (6) (7) AOS. AOS. AOS. AOS. 1 இரன்செர் முகிஷன்						W	et.	Garden.	Dry.	With Ab.	14	
ACB. ACB. ACB. 1 இரண்டுசி டிகிகள்			Name o	f pann	ai.	Ex	tent.	Extent.	Extent.	recent of	origin nature	Remarks.
1 இரகிசேரி டிகிஷன்	(1)		()	2)			(3)	(4)	(5)	(6))	(7)
\$ வசன்தனி டிலிஷன் பண்ணே 5.76 9.62 மஞ்சனி டிலிஷன் பண்ணே 5.76 9.62 மஞ்சனி டிலிஷன் பண்ணே 5.76 12:10 தானனேந்தல் டிவு 7.30 10:03 பெட்டேந்தல் டிவு 7.30 10:03 பட்டேந்தல் டிவு 3.43 15:90 சிவன்தாய்கோட்டை டிவு 3.43 15:90 சிவன்தாய்கோட்டை டிவு 1:01 15:75 \$ நிருமணிவயல் டிவிஷன் டுஷ 29:53 35:51 \$ சித்தானூர் டிலிஷன் டிவு 29:53 35:51 \$ சித்தானூர் டிலிஷன் டிவு 29:53 35:51 **Answer.** **DITY** **ACRES.** CENT3.** **Yet** **Dry** **Dry** **ACRES.** CENT3.** **277 59 **Dry** **Dry** **Sauricial Committee and Augustian and Augustia						AC	18.	ACS.	ACB.			
\$ வசன்தனி டி. இடின் பண்ணே 5.76 9.62 மஞ்சனி டி. இடின் பண்ணே 5.76 9.62 மஞ்சனி டி. இடின் பண்ணே 5.76 9.62 மஞ்சனி 6. இடின் 6. இடி 6. இடின் 6.	1 இரவிசேரி டிகிஷன்								• •)		
மஞ்சனி . இடி . 0.714 . 12.10 தாளனேந்தல் . இடி . 7.30 . 10.03 பெட்டேந்தல் . இடி	🙎 தளக்காவயல் டிகிஷ	ा रे		• • • •								
தாள்ளேந்தல் ஷெ ா. 7.50 10.03 பெட்டேந்தல் ஷெ	🛢 வசன்தனி முலிஷன்				• •	• •				ļ		
ரெட்டேந்தல்	மஞ்சனி	• •			• •	• •				Į.		
கோடிக்கோட்டை	<i>தாள</i> னேந்தல்				• •	• •	7.20			·		
சிவன் தாய்கோட்டை	செட்டேந் தல்									് സ്വക്ഷ	OOI CANDE .	
4 இருமனிவயல் டினிஷன் இடி	கோடிக்கோட்டை					• • •				\		
5 கித்தானூர் டிலிஷன்	அவள தாய்கோட்டை					• •				1		
Answer. பாநி செஸ் குடிகளிடம் வசூலிக்கப்படுகிறது. Wet	ச நருமன் வெள்ள	P#01								ļ.		
Answer. பாநி செஸ் குடிகளிடம் வசூலிக்கப்படுகிறது. ACRES. CENT3. Wet	5 <i>செத்தாலும்</i> புடிகைன்									j		
ACRES. CENT3. Wet			•			Aı	aswer.			-		
ACRES. CENT3. Wet	பாதி	செ	ஸ் குடிக	னிடம்	ഖര	தலிக	க்கப்படு	இறைது.				
Dry			•					•			_	! 3 .
கவர்ன்மெண்டு சர்வே ஆகியிருக்கிறது. [Illegible],	₩et	• •		•			• •	• •			59	
[Illegible],	$\mathbf{Dr}\mathbf{y}$	• •	•	•	• •		• •	••	••	22	50	
	கவர்	ன்பெ	மண்டு க	ர ிவ	- ₽ Jæ	பிருக்	சிற து	,				
ngen en e											[Ille _l	gible], Agent.

Memorandum by the Mittadar of Elayirampannai, Sattur taluk, Ramnad district.

1. The mitta of Elayirampannai which originally belonged to the Zamindar of Maniyachi, Tinnevelly district, has become divided in pursuance of decrees of civil courts for partition into (9) nine villages which have been separately registered and assessed to peshkash.

2. The total peshkash of Rs. 6,289 charged on the entire mitta is 48.50 per cent of the then total rental value which has not shown any appreciable change till to-day.

3. The Mittadar is the present owner of the following villages by right of purchase in court-auction and by private purchase in the years 1925 and 1936. The rental values of these villages as found by the local revenue authorities when ascertaining the land cess for the triennium of Faslis 1346 to 1348 and the sums fixed for peshkash in respect of each are as under:—

	Renta	l va	lue.	Pest	kas	h.					
						R8.	A.	P.	RO.	▲.	P.
Elayirampannai	10/16 (inc	luding	z Chock	alinga	puram).	. 1,659]5	5	838	15	0
Do.	5/16	•••	• • •			635			392	7	0
Do.	1/3		• •			2,611	9	3	1,288	8	2

4. The rates of rent prevailing in the mitta and the acreage under each class of land are given below:—

ato great solo "			Dry.	Dry on wet.	Wet.	Garden.	
10/16 village—			_				_
Rate per acre	••	••	Rs.	0 9 6 to 1 3 7	Rs. 2 0 0 to 2 12 0	••••	Cropwar rate.
Acreage				1,158-90	25·2 6	••••	77-85
5/16 village—					_		
Rate per acre	• •	• •	Rs.	0 9 6 to 1 3 7	Rs. 2 12 0	• • • •	Cropwar rate.
Acreage	••	• •		360·6 6	8.05	* * * *	37-93
Rate per acre	••	• •	Rs.	0 10 3 to 1 13 10	Ra. 2 I2 0 to 5 12 10	Re. 2 12 0	Cropwar rate.
Acreage	••	• •		1,761-99	5-86	11-68	75-05

5. The cropwar rates charged for garden per acre are :--

Rs. 16-8-0 for tobacco; Rs. 13-12-0 for plantains; Rs. 11 for chillies; Rs. 4-15-0 for ragi; and Rs. 2-12-0 for other varieties.

6. These rates have been prevailing in this mitta from a long time past. The cropwar rates stated above were however questioned by the ryots in suits filed by them in R.S. Nos. 184 to 227 of 1923 on the file of the Sub-Collector, Sivakasi and again in appeals therefrom in A.S. Nos. 408 to 444 of 1927 on the file of the District Court of Ramnad wherein the claims of the land holder to such rates have been upheld in October 1929.

7. Subsequent to the decision in the above suits some of the ryots holding garden pattas came to terms with the mittadar under registered agreements by which a uniform rate of Rs. 11-8-0 per cetah (i.e., Rs. 7-1-4 per acre) is alone payable by them irrespective of the number and nature of crops.

8. The average rates of rent for the above classes of lands in the mitta are worked out below:—

•					Acreage.	Ke	n ta	avera	ge per acre.	k.
•						28.	Δ.	P.	#8. ▲.	P.
Dry .	• •	٠	• •		8,301-55	3,642	13	9	1 1	8
Dry on wet					89-47	98	8	11	28	4
Garden		••	••	• •	190.83	1,038	0	4	57	0
Wet			••	••	11.58	31	14	•	2 12	0

- 9. There has been no survey of the mitta and it is therefore necessary that survey should be made and record of rights prepared at the cost of the Mittadar and the ryots in equal shares.
- 10. There is a small tank which is properly maintained and the present mittadar holds the major portion of the ayacut.

[Illegible],

Memorandum by the Agent, Mitta Arikalvadi, Arkonam taluk, North Arcot district.

I.-Wet Rs. 2-10-1 to Rs. 13-2-6 per acre.

Dry Re. 0-12-0 to Rs. 1-8-0 per acre.

(a) Growing crops.—Dry single crop and wet single crop (sometimes second crop). With the facilities of wells.

Groundnut, gingelly, redgram, ragi and cholam and casurina in dry lands and only paddy in wet lands.

- (b) Quality of the soil.—Sandy black soil.
- (c) Facilities for irrigation.—Chiefly wells and a small tank of two months capacity and two spring channels out of which one main spring channel lies within the boundary of next village (Ilupathandalam) at present not in good order for want of repairs and under litigation pending in the High Court. The other water channel leading from the Kallar river ceases to be in existence since about 30 years.
- (d) Date of existing rent in force and their prior history.—(1) This is a permanently settled village and was originally endowed to one, Manila Chinniah Mudali, along with some four villages nearby and the name of mitta was awarded some hundred years ago and the rates of rent were settled permanently during his time in the 19th century. The rate of peshcash to be paid by the mittadar to the Government is about 50 per cent and the conditions between the zamindar and the ryots are that they must pay a fixed rate of rent as shown above in paragraph 1 irrespective of whether they raise single or double crop or leave the land waste. The rate of rent (about 50 per cent) was fixed by the Government during the time of Mr. Barnard, Head Assistant Collector in the Chittoor district, when the above spring channels and the flood channel of Kallar river were in good condition.
- II. Customary levies or cesses collected.—Collecting in kind "Maries" for totis or otherwise called vettis at the rate of two marakkals of paddy and a bundle of harvesting crop for cawny (133 cents).
 - III (a).—Number of tanks two.
 - (b) Other water sources. Spring channels two.
 - (1) Mettu Kasam (under dispute).
 - (2) Palla Kasam.

Other channels—

Flood channel one.

Vellakal---

River channel from Kallar.

- (c) Conditions of channels.—(1) Mettu Kasam spring channel takes off within the limits of Ilupathandalam village about one mile from this village and is now the subject of litigation pending in the High Court; it is not in good condition at present. The present proprietors, who have come into possession in 1933, have taken steps to restore it to the village.
- (2) Palla Kasam spring channel within the zamin limits is the only source supplying water for three months during the rainy season when there is no failure of monsoon.

- (3) Flood channel coming from the dry lands of Hupathandalam village limits leads directly into the big tank which is not now in use owing to the obstruction within the Hupathandalam limits.
- (4) River channel from the Kallar river in Samudrayampettai limits about three miles from the tank passing through the Ilupathandalam limits flows into the small and big tank of this village. Some 20 years ago there was a *Man-kondam*, viz., mud bund raised across the Kallar river so as to divert the water from the river through this channel into the tank. Now this channel has been obstructed in other two village limits and therefore the supply from the river has been stopped and so it is also not in use.

Conditions of tanks.—(1) Chittery or small tank which is about 8 cawnys or 10.64 acres in extent in good condition; combines with big tank.

- (2) Peri eri or big tank which is about 23½ cawnys or 31 acres in extent has a capacity of about two months supply including chittery supply and it is in good condition.
- (d) Maintenance of sources.—The above tanks were recently repaired by the mittadar at a cost of Rs. 1,674—1—2 as the tanks had not been repaired by any of the previous mittadars for over 40 years and the amount has been spent for the construction of two masonry sluices newly opened by the present proprietors as there were mud sluices in existence before and also towards earth work for the tanks, repairs of Vellakal, Athukal, Palla Kasa Kal and Mettu Kasa Kal.

The mittadar is expected to spend about Rs. 50 for the repairs of tanks only and the petty repairs to the said tanks and to the channels should be done by the tenants according to the conditions or terms of the muchilika; the above repairs were executed by the mittadar specially in the interests of the village as there were no repairs for a long period by the previous mittadars.

(e) Extent of tank beds which has been assigned for cultivation is 3-12-0 cawnys or 5.07 acres.

IV—The extent of waste lands assigned since 1908 is 16-11-0 cawnees or 22:39 acres.

V—Administration of accounts for revenue.—(a) The system of accounting the revenue is a permanent one which never varies or alters as the mitta is a permanently settled village, according to the settled kist bandi.

- (b) The accounts which are kept for Revenue Administration-
 - (1) Daily tandals or collection account book.
 - (2) Ledger and demand, collection and balance accounts.

VI—The total demand and collection of each village in the estate.—This mitta contains only one village.

			Deman	ıd,			Collection
Landr	eve:	nue.	C	9880	8.	Total.	(including cesses).
RS.	A.	P.	RS.	A.	P.	RS. A. P.	RS. A. P.
2,407	1	6	150	8	4	2,557 9 10	2,314 14 2

VII—Rates of sub-lease.—Seven pattadars are subletting their lands and for their dry lands the rate is three times the assessment and for the wet the rate is 8 kalams of paddy or about Rs. 20 per 133 cents (cawny).

VIII—The prevailing rates of rent in inams, etc.—The rates are more or less equal to the zamin rates.

Service inam rates.—Extent 41-3-2 cawnees. Quit rent or jodi Rs. 219-0-1.

IX—About the forest.—There is no reserved forest and there are no fees to collect.

About six cawnees or eight acres of unreserved forest called Mullu thope is in the possession of the mittadars.

X-The extent of private land-

```
Wet .. 15 10 4 cawnys or 20.82 acres.

Dry .. 73 0 11 do. 98.00 ,,

88 10 15 do. 118.82 ,,
```

Out of this old private land is-

Dry .. 23 0 14 cawnees or 30.59 acres.
Wet .. 4 11 0 Do. 6.02 acres.
Of recent origin acquired under revenue sales—
Dry .. 49 15 13 cawnees or 66.05 acres.

Wet ... 10 15 4 Do. 14 05 acres.

XI—About survey.—This is an unsurveyed village. XII—Documents relating to the estate and title.—Nil.

A. APPALASWAMI,

Agent to Mittadars...

Memorandum by M.R.Ry. A. V. K. V. Sakkariah Pandariyar Avargal, Zamindar of Vettavalam.

True copy of the historical document showing the origin of the Vettavalam estate, title and enjoyment thereof.

Vettavalam is an ancient, impartible and inalienable zamindari in the Tiruvannamalai taluk of the North Arcot district, Madras Presidency. It comprises thirteen villages situate in three taluks, namely, Tiruvannamalai, Tirukkoyilur and Villupuram. Its annual revenue is about Rs. 30,000 and the peshkash payable to Government is Rs. 70.

About five hundred years ago, during the days of the Carnatic Kings, the countries between Madura and Tirupati were infested with robbers and binditti, and their depredations could better be imagined than described. The residents of those places who had lost all their resources by the sudden visits of the outlaws removed themselves to far off villages and settled there. The then Royar Ruler sent for the ancestors of the present zamindar of Vettavalam and desired them to rehabilitate the vacant towns and to revive the management of the temple at Tiruvannamalai, and if they did, promised to reward them with the Pargana of Vettavalam and some taluks in Gingi as jaghirs. They devised all means in their power and accomplished their mission. Besides obtaining the jaghirs, they found themselves places as guards over 560 villages in the town of Gingi, Tiruvannamalais, etc. The rule of the Royars was subsequently overthrown and the Mahrattas grew into power. The territory of Gingi then came under their sway. The polygars of Vettavalam rendered yeoman service to the successive rulers and maintained their position with becoming grace and dignity. In the wars between the French and the English, they took a prominent part and helped the latter to an appreciable extent. When the Carnatic was ceded to the British Government, the then polygar of, Vettavalam was in full possession of his palayam, consisting of thirty-five villages of which five were shrotriyams. He paid to the Carnatic Government a peshkash of Rs. 4,000, besides a nazarana of Rs. 1,000 annually. In addition to the palayam of Vettavalam, he possessed the kavalli jurisdiction over and emoluments from 377 sirkar villages amounting in grain and land to above 3,000 pagodas annually.

The palayam was resumed by the Collector, Captain Graham, in 1802, without any authority either from the Revenue Board or Government. On receipt of the letter in which he reported its resumption, the Board desired to know by what authority he had resumed it, and, in reply Captain Graham stated that he had done so of his own motion in order to ascertain and report fully the extent of the resources of the palayam. At the time of its resumption he allowed the polygar to continue in the enjoyment of his kavalli emoluments which together with a tenth of the net revenue of the palayam was paid to him till 1804. The same year his allowance was increased to one-third of the net revenue of the palayam but, shortly after, his kavalli fees were altogether resumed. In 1806, fifteen per cent of these fees was settled upon him as a pension in common with

other Menkavalgars of the district.

The polygar's allowance was sanctioned as a substitute for the revenue of the palayam while under the Collector's management for the purpose of settling the amount of permanent jamma to be assessed. The Government expressly declared their intention at the time of granting the allowance of restoring the estate at a future period to the poly-

gar on zamindari tenure.

The kavali pension was granted to the polygar out of policy with a view to remedy the disorderly state of the district consequent on the sudden abolition of the kavalli system which took the bread off from the mouths of a large body of active enterprising people whose local knowledge and habits eminently qualified them to gain a livelihood by plundering the inhabitants. The pension was not declared hereditary. The allowances continued to be paid up to 1861 when the Board addressed the Government recommending the discontinuance of the kavalli pension on the ground that it was not hereditary and that these fees were the wages of services which were no longer required lunder the new system of police then introduced.

As regards the polygar's allowance, the Board, in the same year, urged on the Government the necessity and justice of redeeming the pledge originally given them of restoring the village on zamindari tenure and of issuing an istimirar sanad and resuming the temporary allowance granted in lieu of the emoluments of the resumed villages. At the same time they directed the Collector to ascertain whether the then polygar was disposed to acquiesce in the proposed arrangement and in communication with him to fix upon such villages as might equal in yearly revenue the average of his polygar pension during the years in which he had received it. The Collector reported that the polygar acquiesced in the Board's wishes in waiving all claims to the palayam on consideration of receiving thirteen villages in lieu thereof whose revenue (amounting to star pagodas 1,419—3—27) should be equivalent in value to the amount of his polygar pension, and that he desired that these villages might be granted to him free of rent. The Government sanctioned these proposals on the 15th July 1816, but no istimirar sanad was then issued.

The zamindar of Vettavalam trace their descent to Vasantha Vanadha Raya Bandariyar. He was succeeded by his own son Periyar. Next came his son, Ponniyar. His successor was Arunachella Vasantha Krishna Vanadha Raya Bandariyar. The zamindar in 1814 was his son Thandavaraya Bandariyar. As he had no male issue he adopted his younger brother Namasivaya Bandariyar who ruled from 1814 to 1830. His adopted son Vasantharaya Bandariyar was in charge of the estate from 1830 to 1855. Arunachella Vasantha Krishna Raya Bandariyar the second grandson of Sakkarayya, the son of the founder of the family, who had been adopted by the former zamindar in 1855 ruled over the estate till 1869. He adopted his nephew, brother's son A. V. K. V. Appaswami Bandariyar who lived till 1883, when his brother Sri A. V. K. V. Sakkaraya Bandariyar Avargal succeeded to the zamin. On his death in the end of 1912 his son Sri A. V. K. V. Tirugnana Sambhanda Bandariyar Avargal was declared zamindar.

During the days of Arunachella Vasantha Krishna Vanadha Raya Bandariyar and his successor, A. V. K. V. Appaswami Bandariyar, the estate improved considerably. They put a stop to the gosha system that was observed in the palace and tool their ladies on pilgrimage to far off places. They were very popular with their tenants and the public, and the successive Collectors of the district held them in great esteem. They took a lively interest in promoting the objects of the Vadalur Enlightenment Sabha, started by Ramalingaswami by granting it money, land, etc.

In communicating the amount of peshkash to be paid by the polygar, Mr. Hyde, Collector, on the 27th July 1817 by mistake fixed it at twenty pagodas or seventy rupees, instead of at ten pagodas. In 1849 on a search being made in the records of the Collector's office for revising the list of estates, the mistake was discovered and reported to the Board by the Collector Mr. Davis. The Board recommended to the Government to sanction the reduction of the peshkash to ten pagodas as originally fixed, but they declined to do so on the ground that the higher rate was formerly communicated to the polygar who raised no objection, and that it had been in force for upwards of fifty years. It was in 1871, that Sannad-i-Milk was granted to Sri A. V. K. V. Appaswami Bandariyar. He was the recipient of the following certificate of honour on the occasion of the Imperial Assemblage at Delhi:—

By Command of His Excellency the Viceroy and Governor-General, "this certificate is presented in the name of Her Most Gracious Majesty Victoria, Empress of India, to M.R.Ry. Arunachella Vasantha Krishna Vanadha Raya Appaswami Bandariyar Avargal, Zamindar of Vettavalam, in recognition of his family claims and the valuable service rendered by his ancestors, in recognition of which the zamindari was bestowed upon his family in 1816."

(Sd.) Buckingham.

1st January 1877.

Whenever the zamindar and his predecessors went out of their place on business or on pilgrimage they were accompanied by all the paraphernalia of royalty such as drum, silver mace, flags, elephant, horse, camel, five-coloured umbrella. etc.

During the minority of Sri A. V. K. V. Sakkaraiya Bandariyar the estate was managed by Mr. Kanakasabhai Pillai. With an aversion to live in the place situated in the Vettavalam fort as almost all the former Polygars had no male issue, the young zamindar had a bungalow built for himself in the village called Veerapandi attached to the Tirukkoyilur taluk and resided there till 1883, when he was married. He remained for a year in the old fort at Vettavalam and then removed himself to the bungalow at Veerapandi. He insisted on his tenants and relations being highly religious and to abstain from all intoxicating beverages. He went on pilgrimage to many religious places. In 1891, a son, the subject of this sketch, was born to him. He laid proper

roads, built bungalows for Government officials on tour, got proper tanks sunk for irrigating his villages, opened river channels, and in this way increased the revenue to an appreciable extent. Under the orders of the Government of Madras he had the privilege to fine to the extent of Rs. 3 in each case such of the village officers of the estate as fell under section 11, Act II of 1894.

The zamindar resided permanently in his bungalow at the Veerapandi village, while his offices were held in the fort at Vettavalam under the departmental heads. He visited the place in his headquarters on festive occasions such as Pongal and Deepavali and held a darbar when a salute of nine guns were fired. He established boarding schools at Veerapandi and Vettavalam and gave scholarships to a large number of poor and deserving students. He built choultries and poor-houses at both the places. For the proper management of the estate the zamindar formed various departments such as revenue, treasury, forest, temple, store, record and irrigation and employed competent men for them. During his time twelve men incapacitated for work were granted pension. He paid decent sums of money every year for the performance of important ceremonies in some of the temples situated at Palni, Kumbakonam, Sri Sankarachari Matam, Tiruvaduthurai Matam, Vriddhachalam, Tirukkoyilur, Chidambaram, Parvatipuram, Tiruvannamalai, etc. He got the wedding ceremonies of many poor Brahman young men celebrated at his cost and gave large grants of lands and money to the Agasteeswaraswami temple at Vettavalam. He made proper arrangements for the education of his son and took him to Chidambaram where the latter attended the Pachiappa's High School for eight years and made good progress in his studies. His wedding was celebrated in 1909 on a grand scale at Tiruvannamalai. Before the death of his father the young gentleman received a good training in the estate management. The present zamindar Sri A. V. K. V. Tirugnana Sambhanda Bandariyar Avargal visited Madras in December 1912 and interviewed His Excellency the Governor of Madras. He has been managing the estate for the last three years with much credit to himself and benefit to his tenants. The former zamindars till the regime of Sri Venkataraya Bandariyar held the management of the famous Arunachaleswarar temple at Tiruvannamalai and when the Government of Madras established district committees to look after the temples, he resigned the office but nevertheless he gave away as gifts to the temple his palace elephant and ten pagodas. The ceremonies instituted by the zamindars centuries ago are still being performed at the temple and their cost is met by the estate.

The estate of Vettavalam is situated to the south of Gingi and to the east of Tiruvannamalai. Its ancient fortress measuring a furlong and a half in length is at the foot of the hills. It has four spacious buildings, three bridges and a fine tank with a large garden of various kinds of trees at its bund. To the west of the fort there is the battlefield. The water in the well at the foot of the hills near the fort was examined by many sanitary officers and pronounced to contain some important mineral properties conducive to health. Two and half miles from Vettavalam there are two hills known as Pakkam and Durgam on which are a fort, large tanks, summer residences of the former zamindars and gardens.

It is traditionally believed that during the days of Ponnaiyar, the third of the Polygars referred to above, the idol of Manonmani Amman brought from Madura to Vettavalam was stolen away that after a time when he proceeded to Arcot to pay his respects to the Nawab, the Goddess appeared to him in a dream and said that she was in the possession of a butcher, that he repaired to the latter, paid him a decent sum of money and brought the idol and that he placed it on the terrace of the palace and got the usual daily ceremonies performed by Brahmans. The present zamindar has a separate temple built for it and has made large grants of land for its upkeep.

The following mystic origin is attached to the land in the midst of the tank at Vettavalam which is parched up at all times of the year. On a festive occasion while the most important tutelary deity of the palace Sri Poovathi Amman was being carried in procession the anklet on one of the feet of the palace horse which had accompanied it dropped on the green plot in the middle of that tank. After the animal had reached the palace the loss of the ornament was discovered and a thorough search for it proved futile. The following day the grass on the whole surface seemed destroyed as if by fire, and the ornament was found lying there. Thenceforward the land has remained in the same state without anything growing on it.

The zamindars of Vettavalam have, from time immemorial, been famous for their piety, charitable disposition and loyalty to the British Throne. All important occasions from the Jubilee celebrations of the illustrious reign of the Queen Empress Victoria to the last Delhi Darbar were commemorated in the estate on a grand scale to bring home to its tenants the importance of and the advantages derived from the British Rule. The zamindars are as a rule strict vegetarians and total abstainers. The present

young zamindar who was trained by his father under his personal supervision bids fair to be a model nobleman. He has many years of useful and active life before him. He has the co-operation and advice of the manager Mr. Appavu Nainar, his brother-in-law, who has acquired a thorough knowledge of the estate affairs having worked for a long time under the former zamindar.

Sunnudi-I-Milkeut Istimrar, or Deed of permanent Property granted by the Right Hon'ble the Governor in Council of Fort St. George, on behalf of the Right Hon'ble the Secretary of State for India in Council, to Appasami Bandari, Zamindar of Vettavalam.

Whereas for a long series of years your estate of Vettavalam consisting of the villages hereinafter named has been held on a terminable tenure by yourself and your predecessors, and whereas the Government have now determined to confer on you a permanent property in it, it is hereby declared that the assessment of your estate has been fixed from the commencement of fasli 1280 at the annual sum of Rs. 70 which said sum of rupees seventy shall be and is hereby accordingly declared by this sunnud to be the permanent annual jumma of your estate, payable in the current coin of the realm, in fixed monthly instalments, agreeably to the separate kistbandi signed by you.

- 2. This permanent assessment of the land-tax on your estate is exclusive of the revenue derived from the manufacture and sale of salt and saltpetre; exclusive of the sayar, or duties of every description, whether by sea or land, the entire administration of which the Government reserves to itself; exclusive of the abkari or tax on the sale of spirituous liquors and intoxicating drugs; exclusive of the excise which is or may be levied on commodities or articles of consumption; exclusive of all taxes, personal and professional, as well as of those from markets, fairs and bazaars; exclusive of lakheraj lands (lands exempt from the payment of public revenue) and of all other alienated lands paying a small quit-rent (which quit-rent unchangeable by you, is included in the assets of your estate) and exclusive of all lands and rosooms heretofore appropriated to the support of village and police establishments. The Government reserves to itself the entire exercise of its discretion in continuing or abolishing temporarily or permanently, the articles of revenue included according to the custom and practice of the country under the several heads above stated.
- 3. You shall regularly pay in all seasons the amount of the permanent assessment above fixed the remissions which may have occasionally been granted according to the custom of the country on account of drought, inundation, or other calamity of the season shall now cease and never be revived, and if you should fail to discharge your engagements your estate and your personal property shall be answerable for the consequence of such failure.
- 4. In the event of your failure, and as often as you shall fail to pay the amount of your permanent assessment according to the monthly instalments set forth in your kistbandi hereinbefore referred to, all arrears of revenue due by you shall be recoverable under and in the manner provided for the recovery of arrears of revenue due by defaulters not holding a Sunnud-i-Milkeut Istimrar or other similar instrument, by Madras Act Number Two of 1864, entitled an Act to consolidate the laws for the recovery of arrears of revenue in the Madras Presidency, or by any law which may be hereafter enacted for the same purpose.
- 5. You shall be at free liberty to transfer, without the previous consent of Government or of any other authority, to whomsoever you may think proper either by sale, gift, or otherwise your proprietary right in the whole or in any part of your estate; such transfers of your land shall be valid and recognized by the courts and officers of Government, provided they shall not be repugnant to the Muhammadan or the Hindu laws or to the regulations of the British Government, but unless such sale, gift or transfer shall have been regularly registered at the office of the Collector, and unless the public assessment shall have been previously determined and fixed on such separated portions of your estate by the Collector, such sale, gift, or transfer shall be of no legal force or effect, nor shall such transactions exonerate you from the payment of any part of the public land-tax assessed on your entire estate previously to such transfer, but your whole estate shall continue to be answerable for the total land-tax in the same manner as if no such transaction had occurred.
- 6. In the event of the sale of any part of your estate for the liquidation of arrears of the assessment, or in satisfaction of the decree of a Court of Judicature or in the event of the transfer of any part of your estate by gift, sale or otherwise, you shall furnish the Collector with true and correct accounts of your entire estate and of the portion of your estate to be so separated for a period not less than the three years preceding such sale or transfer in order that the due proportion of the public revenue may

Zamin]

be fixed thereon. The assessment to be settled on the separated parts of your lands shall always bear the same proportion to the actual produce of the separated portion as the total permanent jumma on your estate bears to the actual produce of the whole estate, so that, if the accounts to be furnished by you should be correct, no partial assessment can happen nor any increase of the fixed jumma be ever made under whatever changes or improvements your interests or your pleasure may lead you to introduce into the estate.

- 7. An order that you may at all times be entitled to comply with the conditions of the sixth article of this sunnad, by which you are bound to furnish true and correct accounts of your estate when required by the Collector, you shall support the regular and established number of karnams in the several villages of your estate. The karnams shall be appointed from time to time by you, and shall obey all regular orders issued by your authority, but they shall not be liable to be removed from their offices except by the sentence of a Court of Judicature or the order of an officer of Government as may be determined by law. In the event of your having or of your under-farmers, tenants, or ryots having cause of complaint against the karnam of any village for a breach of duty, you shall be at liberty to institute at your own peril a suit, in any court of competent jurisdiction for the purpose of bringing such karnam to trial; but in the event of your dispossessing a karnam of his office without such previous regular process, or without the order of a competent officer of Government you shall be liable to make such satisfaction for the injury as any court of competent jurisdiction may decree. Where a karnam may be dismissed from his office by the sentence of a Court of Judicature or the order of an officer of Government, you shall in the first instance select a successor from the family of the last incumbent provided any member of that family shall be capable of the duty of karnam, but if no member of it shall be capable of discharging that duty, you shall exercise your discretion in the appointment of a proper person. The name of the person appointed to succeed shall be reported to the Collector.
- 8. You shall aid and assist the officers of Government in apprehending and securing offenders of all descriptions and you shall inquire and give notice to the Magistrates of all robbers or disturbers of the public peace who may be found or who may seek refuge in your estate.
- 9. You shall enter into engagements with your ryots for a rent either in money or in kind and shall within a reasonable time grant to each ryot a patta or cowle, clearly defining the amount to be paid by him and explaining every condition of the engagement and you shall grant or cause to be granted regular receipts to the ryots for all discharges in money or in kind made by them to you for your account. If after the expiration of a reasonable period of time from the execution of your cabooleat, you shall neglect or shall refuse to comply with the demand of your under-farmers or ryots for the pattas and receipts above mentioned, you shall be liable to be sued in any court of competent jurisdiction, and you shall also be liable to such damages as may be decreed by such court to the complainant.
- 10. Continuing to conform to the above stipulations, to render allegiance to the British Government and to obey all the laws and regulations which are now or may be hereafter in force in British India, you are hereby authorized and empowered to hold in perpetuity to your heirs, successors, and assigns at the permanent assessment hereinnamed the Estate of Vettavalam.
 - 11. List of villages composing the Estate of Vettavalam-

		•	
(1)	Vettavalam.)	
(2)	Kallayi.	Ì	
(3)	Agaram.	1	
(4)	Kaniyampundi.	}	In Trinomalay taluk
	Kannankuppam.		•
(6)	Anakkamalai.	į	•
(7)	Gudalur.	J	
(8)	Alampadi.	ì	T- 37:11 4 3 3
	Malipattu.	ſ	In Villapuram taluk.
(10)	Athichinnur.)	
(11)	Ethirampattu.	{	T_ Mada-1 4-7-7
(12)	Virapandy.	٢	In Trikalore taluk.
	Eravalam.	1	

Given in Fort Saint George, this twenty-fifth day of July 1871, by the Right Hon'ble the Governor in Council on behalf of the Right Hon'ble the Secretary of State for India in Council.

QUESTIONS Nos. 1 AND 7.

Berla) number and name of village.	Rate per rent. Rate per Extent in cawnies.	If varam , share of the produce,	When rates were fixed and their prior history.	Quality of the soil.	Source of irrigation.	Crops usually raised.	Number of patta dam.	Number of under- tenants.	Extent under outlive tion by under-tenants.
· (1)	(2) (3)	(4)	(5)	(6)	(7)	(8)	(9)	(10)	(11)
•	28. A. P.								Cawnies.
1 Vettavalam		o Halfahare.	In paimash	Garden III	. Well	Tobacco plantation	606	150	278 0 0
•	-1 0 0	• 22-1-211-2-1	zu halman	<u> </u>	. 1102 (1 1) (1	Brinjals		•••	
	15 12 0 58 6	14	Do	Wet VI	. Irrigation tank	Vegetables Paddy		••	••
			- ••			Sugarcane		••	
	14 0 0 16 1	0	Do	Wet	. Do	Beatles		••	••
	14 0 0 18 1 11 4 0 5 10	0 1	Do	Th	. Do	b 61- 11-		••	• •
	1086 46	ō ·	Do	Wet XI	. Do			•••	• •
4	2 18 6 609 6	21	Do	T) 17 40/20	5 P	Groundnut			
						Maire		••	••
						Ragi		••	• •
						Cotton		• • • • • • • • • • • • • • • • • • • •	
						Millet		••	••
						Varagu	• ••	••	••
	280 28 2	7	Do	Dry	. Do	Kambu		• •	• •
		i ::		Dry	· · · · · · · · · · · · · · · · · · ·			::	•••
_	1 12 0 8 13	Ŏ	In paimesh	Do	. Do	T			••
		0	••	••	Do			• •	**
		0 :: 1 ::	,, ,	Dry	Do	T		• •	• •
2 Kalloi			1					••	98 O O
z wendi		0 2 1	••	Wet 11	. <u>Eri</u>	Kambu of Vettavalam Do.		20	0 0 0 0
		2 5	••	T)	. Do		• ••	••	••
3 Agaram		•		TT-4 10	10-1	· · · · · · · · · · · · · · · · · · ·		25	87 0 3
a Waterin		3	••	•	. Erl	Gingelly-Vettavalam wet lan produce.	T 103		.,
	2 8 0 284 6	0		Dry	. Manavari	Dry land produce		• •	••
4 Kaniyampundi	8120 192	1	••	Wet 12	. Bri	****	126	32	45 0
	2 1 7 213 8	3.	••		. Manavari		••	••	••
5 Kaniyamkuppam	900 87	0	••	Rri	. Wet	****	60	8	15 O O
		2	••	Wet 12	. <u>E</u> ri	****	• •	••	**
		1	• •	T	. Do		••	• •	••
6 Anakkamalai		υ _.	••			****	••	**	**
THAKKAMBIAI	2 12 0 21 5 7 0 0 34 8	† "	••	TT7 - A 1 A	. Rri Do	15°	244	49	98 0 0
		2	••	Dry	. Do		• •	•••	••
•		ī'	••	There	. Do			••	**
7 Goodalore		14	••	Wet 12	. Rei	Then land madres	400	100	150 9 6
•		8	••	Wet	. Do	Do			•••
		2	••	TT - 4	. <u>D</u> o	. Do		••	••
	600 80 2	Ů	••	A	. Do			••	**
•	700 0 2	ī ::	••	The	. wen		••	••	••
		1	••	Dry	. Manavari		••	• • • • • • • • • • • • • • • • • • • •	••
	7 4 0 42 8	ļ .,	••	••	Ρ α, ,.		••	••	••

QUESTIONS NOB. 1 AND 7-cont.

	Meriai um e	and	name o	r	Ra	te of rent.	If varam,	When rates were fixed	Quality of the soll.	Source of irrigation.	Crops usually raised.	Number of	Number of under-	Extent under cultivation by	min]
Ħ		عهدالا		•	Bate par	Extent in cawnies.	of the produce.	and their prior history.	•	_		patta- dars.	tenants.	under-tenants.	
Q.P.		(1)			(2)	(8)	(4)	(5)	(6)	(7)	(8)	(9)	(10)	(11)	5
Ħ					BS. A. P.									Cawnies.	
	8 Alambodi	• •		••	21 0 0	0 2 8	••	**		Well		299	40	60 0 0	
Ħ					17 8 0	0 0 8	••	••	Th	Do	****	• •	••	••	
					5 4 0 4 8 2	0 5 2 25 1 2	• •	••		Do	••••			••	
-13					3 8 0	78 5 8	•		Dry IX	Ъо	****	''	::	••	-
φ					2 10 9	35 11 2		**		Do	****	••	••		LANDHOLDERS'
					2 1 7	416 18 81 7 6 2		**		Do	****	• •	••	• •	=======================================
					7 0 0 5 4 0	7 6 2 86 14 8	••	••		Kn		••	• •		5
					8 8 0	14 15 8	• • • • • • • • • • • • • • • • • • • •	::		Do	****	• • • • • • • • • • • • • • • • • • • •	::		Ģ
					ī 12 ñ	4 0 0			Wet 16	Do	****			••	—
	• Malliyapati	id.	• •	• •	8 12 0	8 4 8		• ••	Wet 12	Do	****	320	51	75 O O	0
					7 0 0 5 4 0	7 9 1 26 4 0	••	••		Pambai	****	• •	••	••	-
					5 4 0 8 8 0	2 4 3	••	••	TT - 4 - 2		****	••	••	••	È-
					5 12 4	26 5 0	::	• • • • • • • • • • • • • • • • • • • •	TTT . 4		****	• • • • • • • • • • • • • • • • • • • •	::		×
					04 0 0	0 7 8	••	• •		Well	••••	• •	••	••	
					21 0 0 2 10 0 2 8 0	0 2 2	• •	••		Do	••••	• •	• •	••	50
					2 10 0 2 8 0	144 7 84 4 6 2	• • •			Manavari	****	• •		••	vi.
					1 12 0	4 6 2 299 12 2	••	••		Do	****	••	•••	••	P
1	lo Adichancor	•			8 12 ŏ	21 14 24	: ::	•••		Turinjalar channel	****	275	43	35 O O	3
						=				and ori.			_	••	
					7 0 0 8 8 0	18 15 1 48 1 2	• •	••	Wet 13	Do, Manavari	****	• • • • • • • • • • • • • • • • • • • •	:	• •	<u> </u>
					8 8 0 2 10 0	48 1 2 117 14 1	••	••			****	••	* ::	••	2
					2 8 ŏ	3 4 2	• • •	••		Do	••••	•••	::	••	
					ī 12 Ŏ	259 9 2 ₁		•••		Do,	••••		••	•	5
1	1 Bthirampet			••	700	11 2 1		••	Wet 18	Bri	****	114	20	20 0 o	[25]
•-		•			1 12 Ŏ	198 6 1		• • • • • • • • • • • • • • • • • • • •		. Manavari	****	••			Z
1	2 Veerapoond	11			21 0 0	8 11 2			Garden 8	Well	****	494	127	175 O O	STATEMENTS
-		-	••		8 12 0	60 4 2			Wet 12	Eri	••••	•••	• •		S
					7 0 0	111 6 1	• -	••	Wet 18	<u>D</u> o	****		••	• •	- 1
					5 4 0	5 0 1		••		Do	****	• •	••	••	,
					4 6 0 3 8 0	28 12 Ī 1 2 0		••		Do	****	••	••	••	
					2 10 0	1 14 8	• •	* *		Do,	****	::	••	**	-PART
					1 12 Õ	10 13 0	.,			Do		••	••	• •	50
					4 0 0	0 10 1	••	••	Dry	** <u></u>	••••	••	• •	• • • • • • • • • • • • • • • • • • • •	
					2 10 0 2 3 0	224 0 0	• •	••	Dry 10	Do	••••	••	••	••	<u></u>
					2 3 0 1 12 0	10 15 2 533 15 2	• •	• •		Do	****	••	••		Ш
					1 0 0	4 8 1	••	••		Do	****			••	
1	S Hravalam	••	••	••	19 4 Ö	Ō 1 2	::	••		Well	****	222	35	18 0 0	
-	_				1780	1 11 0					••••	• •	••	••	
					10 8 0 8 12 0	6 6 24	••			Eri	****	• •	• •	**	
					8 12 0 7 0 0	17 7 3 1 18 0 2	••	• •		Do		**	• •	••	
					540	15 6 24	•	• •		Do	••••	••	••	••	
					8 8 Ó	4 13 2	::	••		Do	****	• • • • • • • • • • • • • • • • • • • •	::	••	
					4 3 2	85 6 11	• • •		Dry 8	Manavari		••		••	
					8 8 0	105 12 0	• •	••		<u>D</u> o	****	••	••	••	
					2 10 9	14 2 01 284 13 0		••	~ <u> </u>	Do Do	****	••	••	••	
					2 10 9 2 1 7 1 6 5	11 1 0	••	••		Do	****	••	••	**	
						~ · ·	••	••			****	••	••	**	

BREARES.—In tobacco 125 thookoos per cawnie. Half the share of gross produce both in wet and dry. Gross produce of wet 40 kalams of paddy and in dry 40 kalams of groundnuts.

QUESTION No. 2.

		COMPLICH NO. 2.	
	Serial number and name of villages.		Serial number and name of villages.
1	Vettavalam.		Alanbadi.
2	Kallayi.		Mallipattu.
3	Agaram,		Adichanoor.
4	Kaniyampoondi,	11	Ethirampattu,
5	Kaniyamkuppam.	12	Veerapandi,
6	Anukkumalai,	[13	Eravalam.
7	Gudalore.		

7 Gudalore.

REMARKS.—No customary levies are in vogue in any of the villages of this Estate mentioned.

QUESTION No. 3.

	0 -t-1		Names of t	anks o	r oth	er wa	ter so	ources.						Amo			Extent
	Serial number and names of villages.		Tank.		Cat	out i		Assess und ayac (4)	er ut.	t	Condition or other w	on of ater 5)	tank source	spent reps within last 10	ira th	0	of the tank-bed assigned.
	(1)		(4)			(0)				•	•	•,		(8)		_	(7)
	T7-44	**l.					٠,		A , 1	_	Good			RB.			
,	Vettavalam	Perla	uttaieri	• •	$\frac{100}{22}$	9	21 0	2,318 132	10	8	Do.	• • •	• •	1,100 25	0	0,	
		Nalla	thanni kuttai	eri.	20	Ŏ	Ō	120	Ō	Ò	Do.		• • • • • • • • • • • • • • • • • • • •	10	ŏ	ŏl	
		Bang Puth	alow kulam er	i.	8	0	0	40 18	0	0	Do. Do.	• •	• •		-	Ĭ	
			eri ava thoppu ku	lam.	11	6	2	18 34	ö	0	Do. Do.	• •	• •	• •		- 1	
2	Kallayi	Kails	si periya eri		23	Õ	21	165	14	7	Do.	::	• •	35	0	0	-:
			i kuttai nan chunai kut	4	8	0	0	48		Q	Do, Do.	• •	• •	7	Õ	ŏΙ	No land considered formerly to be the tank-bed is sesigned.
9	Agaram	Perix		CHI.	53	2	2	15 857	2	0	Do.	• •	• •	100	o	اه	, in
_		Pera	nthangal eri	• •	18	0	0	120	Ō	ŏ	Do.	• •	• •	100	U	ויי	3
	T-nt	Urku			6	ŏ	0,	.80	Q	Õ	Do.			• •		.	.99
4 6			ya eri udram eri	• •	42 16	2 10	11 3	805 102	8	8	Do. Do.	• •	• •	60 22	Ŏ	Ŏ	뒫
ď			kkumalai eri	• • •	80	13	ĭ	604			Recently	bre	ached.	117	0	8	4
		TT 0							_	_	Under	epai	ns.		•	ľ۱	đ
		Puth	pu kuttai eri	• •	17 4	12 8	0	60 27	0	0	Good Do.	• •	• •	• •		- 1	3
			uli kuttai eri	• •	8	8	ŏ	21	ŏ	ŏ	Do.	• •	• • •	• • •		- 1	4
	Gudalore	Perly			49	7	2	478	8	5	Do,			• • •		- 1	e e
		Papa	nthangal eri	••	26	13	0	204	6	0	Recently	pre	ached.	87	6	0	-
		Puth	ueri		64	11	3	550	8	1	under Good	rep		124	0	0 1	45
			hangal eri		20	10	1	197	6	Ö	Do.	• • •	• • •	17	ŏ	ŏ	- 끝
٥	Alambadi		an kuttai	• •	2	õ	Õ	7	Õ	Õ	Дo.				_	Ť	ã
۰	Alambadi	Perly	yaeri	• • •	63 22	5 0	0	318 68	0	0	Do. Do.	• •	• •	886	0	0	<u>.</u>
9	Mallaipattu		aipattu eri	•••			۰	00		v	Do.	• •	• •	44 538	0	8	d f
		Pamp	pai channel	•••	- 0-	ii				_				•••	٠	ď	Ē
10	Adichanur	Turk	n Pennar kalva nialar kalvai		185	11	3	1,151	11	8	Do. Do.	• •					$\frac{1}{2}$
-			nthangal	• •	21	ö	0	143	o	0	Recently	brei	ched	87	0	0	a
		4 - 1. 7.	- 417		_		_			Ĭ.	Underr	epali	В.	٠.	۰	۳۱	8
		Aznı Periv	njikuttai	• •	7 43	0 13	0 3#	21 369	0 5	8	Good Do.	- • •		:	_		겉
11	Ethirampattu		araikulam	•••	3	04	0	10		Ô	Do.	• •	• •	122	0	0	<u></u>
	T	L.B.			29	15	2	118	1Ĭ	ğ	Do.	• •	• •	117	0	0	يو
12	Veerapoondi	Periy	ya eri Kanthangal		374	5	Ŏ	1,672	10	9	Do.		• • •	1,316	ŏ	ŏ	-
			hangal	• •	12 10	0	0	60 °	0	0	Good	• • • •					-
			mathangal	• •	12	ŏ	ŏ	60		ŏ	Recently	bres	iched	26	0	ا ہ	
		37110	-	-	_	_			_	•	Under	opaji	18.	20	v	٦	
			kulam Ii kuttai	• •	2 1	0 8	0	3 9	12 8	Ŏ	Good		• •			j	
19	Bravalam	Peris		••	82	3	ĭ	507	7	0	Do. Do.	• •	• •	156	^	إر	•
	<u> </u>				-	•	-		•	٧	20.	••	••	190	0	0)	

QUESTION No- 4.

									Waste	lands	aesigned	sino	e 190:	8.		
Number and nam	ies of vill	ages.	•	Year.				Wet.						Dry.		
(1)			(2)		Rate.			tent i			Rate (5)	-		extent cawnic (6)	
] Vettavalam			1909 1910 1911 1912 1913 1914 1916 1916 1917 1918 1919 1923 1924 1925 1926 1927 1928 1929 1931			10 8 (10 8) (10 8 (10 8) (10 8 (10 8 (10 8) (10 8 (10 8) (10 8 (10 8) (10 8 (10 8) (10 8 (10 8)	o o o o	0 0 0 0		0 0 1 0	2 2	A. 0 9 6 13 6 10 13 13 13 13 13 13 10 10 13 10 10		2 0 2 0 0 2 1 0 6 1 19 1 0 0 6 0 0 0 0 0 0 0 0 0 0 0 0 0 0 0 0	0 6 2 13 13 4 11 1 3 4 10 10 0 4 6 13 14 5 2 9 12	0 1 2 3 0 2 0 1 3 3 0 0 0 2 2 0 2 2 3 0
			1933	••	••	••			• •			10	9	ĭ	14	ŏ
								0	10	1	:	: -		51	3	0

QUESTION No. 4-cont.

					Waste lands as	signed since 1908	3.
Number and names of vi	llages.	Year.			Wet.		Dry.
(1)		(2)		Rate.	Extent in cawnie.	Rate.	Extentia cawaje.
\- /		\-/			(4)	(5)	(6)
2 Kalloi	1909			Rs. A. p.		RS. A. P. 2 3 0	9 ~ -
	1910	• •	••	•.	••	2 3 0	$\begin{smallmatrix}2&&5&&1\\0&10&&2\end{smallmatrix}$
	1911 1912	• •		17 8 0	0 3 0	$\begin{array}{cccc} 2 & 3 & 0 \\ 2 & 3 & 0 \end{array}$	2 4 1
	1913	٠.		••	••	2 3 0	$\begin{array}{cccc}0&12&0\\0&8&0\end{array}$
	1914 1917	• •	• •	10 8 0	oʻi i	2 3 0	2 2 21
	1919	•••	• •	10 6 0	• • • •	$\begin{smallmatrix}2&3&0\\2&3&0\end{smallmatrix}$	$\begin{smallmatrix}0&2&1\\0&8&0\end{smallmatrix}$
	1923 1926	٠.		**	4.1	2 3 0	0 12 24
	1820	••	••	••		2 3 0	1 0 0
					0 4 1		11 1 2
D. A	1010				_		
3 Agaram	1910 1911	• •	••	7 0 0	0 0 3	2 3 0	1 14 0
	1912		•••	••	••	••	$\begin{array}{cccccccccccccccccccccccccccccccccccc$
	1913 1914	• •	• • •		••	• •	0 8 0
	1915			••	••	••	$\begin{array}{cccc}0&10&2\\2&7&1\end{array}$
	1916 1917	• •	• •	7		• •	0 3 1
	1918	• •	• •	7 0 0	0 1 0	2 3 0	1 10 0 0 14
	1919	• •	• •	••	••	••	$\begin{array}{ccc}0&14\\0&2&0\end{array}$
	1920 1921	••	• •	• •	••	••	1 12 0
	1922	• •	• •	••	••	••	$\begin{array}{cccccccccccccccccccccccccccccccccccc$
	1923 1925	• •	• •	• •	• •	••	1 4 0
	1926	• •	• •	••	••	••	0 7 0 0 6 0
	1927 1928	• •	• •	• •	••	••	$\begin{array}{cccccccccccccccccccccccccccccccccccc$
	1929	• •	••	• •	• •	• •	180
	1930	••	• •	••	••	••	$\begin{array}{cccccccccccccccccccccccccccccccccccc$
	1931 19 34	• •	•••	• •	••	••	1 7 2
	1935	• • •	• • •	• •	••	• •	$\begin{array}{cccc} 0 & 7 & 2 \\ 0 & 6 & 0 \end{array}$
	1936 1937	• •	• •	• •	••	•••	1 11 0
	1901	**	• •	• •	••	••	0 8 0
					0 1 3		32 1 1
4 Kaniyampundi	1908						
	1910	• •	• •	8 12 0	0 2 0	2 1 7	9 3 14
	1911 1912	••	• • •	• •	••	2 1 7 2 1 7	4 9 3
	1913		• • • • • • • • • • • • • • • • • • • •	••	••	2 1 7 2 1 7 2 1 7 2 1 7	4 9 3 2 2 0
	1915 1919	••	••	8 i2 0		217	1 3 2 1
	1922	• •	• •	8 12 0	0 2 1 1	$ \begin{array}{cccccccccccccccccccccccccccccccccccc$	2 0 1
	1925	••	• •	• •	••	2 1 7	$\begin{array}{cccccccccccccccccccccccccccccccccccc$
					0 4 11		29 8 2
5 Kaniyamkuppam	1914 1917	••		* '	. "	1 12 0	0 0 1
	1920	• •	• •	7 0 0	0 1 0	1 12 0 1 12 0	0 2 2
	1923	• •	• •	7 0 0	0 1 2 0 1 2	l 12 0	0 2 0 0 3 2 0 4 0
*	1926 1929	• • •	• •	7 0 0	0 1 2	1 12 0 1 12 0	0 4 0
			•	••		1 12 0	0 2 0
					0 4 0		0 13 3
	1910	.,	••			1 16 6	
6 Anskkamalai		••	• • •	• •	••	1 12 0 1 12 0	1 6 1 4 0 2
6 Anakkamalai	1912			• •			4
6 Anskkamalai	1913	• •	• •				0 11 1
6 Anskkamalai	1913 1915 1916	•••	••	8 i2 0	0 5 2		0 11 1 2 8 2
6 Anskkamalai	1913 1915 1916 1917	••	• •	8 12 0 8 12 0	0 5 2 0 8 0	1 12 0	2 8 2 14 3 0
6 Anskkamalai	1913 1915 1916		••	8 12 0 8 12 0	0 5 2 0 8 0	1 12 0	2 8 2 14 3 0
6 Anskkamalai	1913 1915 1916 1917 1918	••	• •	8 12 0 8 12 0	0 5 2 0 8 0	1 12 0	2 8 2 14 3 0

п Q.Р. 1п—13-а

QUESTION No. 4-cont.

Number and n	ames of	t villag	.	Y	er.			Wet.				Dry.		
						Bat			xtent		Rate.		xtent	
10 4				•					CRADI				OF AU	6.
(1)				(2)	(3)			(4)		(5)		(6)	,
						RS. A.	P.				RS. A. P.			
7 Gudalore	• •	••	1909	••	{	6 0	0	1 0	0 4	${}_{1}^{0}$	2 13 6	0	8	1
			1910		·	8 12	0	U	*	.,	2 13 6	4	0	3
			1914	••					• •		2 13 6 2 13 6	1	3	0
			1915 1918	• •	• •	••			• •		2 13 6	3 0	5 9	0
			1919		•••	••			• •		2 13 6	0	1	3
			192 2 192 4	• •		• • •			• •		2 13 6 2 13 6	0 4	8 10	1
			1926	••	••		•	^		2	2 13 6	0	12	3
			192 9 1932	• •	• •	8 12	0	0		Z	2 13 6 2 13 6	9	6 8	0
			1937	• •	••	••			• •		2 13 6	0	4	2
								1	13	3		26	13	2
8 Alambodi	••		1909								2 1 7	1	5	2
			1910	••	• •	• •			• •		2 Î 7 2 I 7	0	10	2
			1911 1912	••		• •			• •		4 3 2	30	10 15	1
			1913	••	• •	• •			• •		1 12 0 2 10 9	0 2	2 11	Q
			1914 1923	• •	• •	• •			• •		2 1 7	ĩ	2	0
			1924	••		• •			• •		1 6 5 2 1 7	2 3	10 14.	20
			1926 1927	• •		5 4	0	0	i	0	1 0 0	ő	14.	3
			1936	••	• •	••			••		3 8 0	4	0	0
									<u> 1</u>	<u> </u>		48	2	3
Maliyapattu			1909 1910			5 4	0	0	·i	3	1 12 0 1 12 0	0	4	3
			1911			• •			• •		1 12 0	0	12	1
			1912 1913	• •	• •	• •			• •		1 12 0 1 12 0	1	4	2
			1915	• •	••				••		1 12 0	1	5	(
			1916 1918	• •	• •				• •		$\begin{array}{cccc}1&12&0\\1&12&0\end{array}$	0 2	2 1	3
			1919	••	• •	• •			• •		1 12 0	1	6	- (
			1921 1923	• •	• •				• •		$\begin{array}{cccc}1&12&0\\1&12&0\end{array}$	0	6	3
			1924		• •	••			• •		1 12 0	Ō	10	•
			1925 192 6	••	• •	• •			• •		1 12 0 1 12 0	1	2 12	
			1928	•		• •			• •		1 12 0	l	2	3
			1931	• •	• •	• •			••		1 12 0	0	. 6	_
		5						0	1	3		13	7	
Adichanur	••		1909 1910	••	••	8 12 6 0	0	0	4 3	2	1 12 0 2 4 0	2 2	15 14	2
			1911	•••		•••	•	•		•	200	4	8	- (
			191 2 1913	• •		• •			• •		1 12 0 2 10 0	2 0	1 2	(
			1917	•••	•	• •			•••		200	4	13	1
			1922 1923	• •	• •	• •			••		2 10 0 2 10 0	0	13 2 1	- (
•			1924	••	••	• •			• •		200	1	2	7
			1925 1927	••		• •			••		2 1 7 1 12 0	2 0	7 1	(
				••	••	••	•	0	7	2	1 12 0	21	3	- 1
			1909				•	-			1 10 0	1	10	
1 Ethinsmante		0:0	1910	••	••	••			• •		1 12 0 1 12 0	1	10 8	0
l Ethiramputtu	•••		1910			• •	^	_	• •		1 12 0	1	10	2
l Ethiramputtu	•••		1911	• •		** ^			•	•	1 10 ^	1	Ð	
l Ethiramputtu	•		1911 1917 1924	••	••	7 0	0	0	3	0	1 12 0 1 12 0	1 0	2 2	(
l Ethiramputtu	010		1911 1917 1924 1925	••	••	• •	U	0		0	1 12 0 1 12 0 1 12 0	0	2 2 5	(8
l Ethiramputtu	•••		1911 1917 1924 1925 1929 1930		••	• •	U	O	• •	0	1 12 0 1 12 0 1 12 0 1 12 0 1 12 0	0	2 5 0	•
l Ethiramputtu	e io		1911 1917 1924 1925 1929		••	••	U	0	•••	0	1 12 0 1 12 0 1 12 0 1 12 0	0 0 25	2 2 5	1 0 2 1 0 0 0 0

QUESTION No. 4-cont.

Waste lands assigned since 1908.

Number and names of vill	 50,	Year,				Wet.							
(1)				Rate			Ex	ent in	Rate) .		Extent	
(I)							_	vale.			C	awnle.	•
		(2)		(8)			(4)	(5)			(6)	
				RS. A.	. P.				RS, A	, P.			
12 Vierapondi	. 1909		• •						1 12	0	8	8	1
-	1910	• •		8 12	0	2	10	0	2 10	0	4	12	1
	1910			9••0	0	5	2	3					
	1913		• •	70	0	0 2	6	0	1 12	0	6	2	1
	1914		• •	70	0	2	10	0	1 12	0	17	8	3
	1915		• •	70	0	0	1	1	1 12	0	3	3	3 3 3
	1916								1 12	0	0	14	3
	1917								2 10	0	1	4	1
	1918			70	0	0	8	0	1 12	0	1	1	0
	1923	• •		17 8	0	0	3	0	1 12	0	2	6	3
	1924								1 12	0	0	8	0
	1925			8 12	0	0	10	0					-
	1926								1 12	0	1	3	3
	1928								1 12	0	0	9	0
	1933								1 12	Ò	Õ	6	Õ
	1937								1 12	0	Ō	3	0
					•	12	3	0			48	12	1
13 Eravalam	. 1909						••	•	2 1	7	4	5	U
13 Eravaiam	1910	•••	• •	••					ž î	7	2	4	
	1911	•••	••	2 1	7	3	Ö	ł	\tilde{z} $\hat{1}$	7	29	7	0 2 0
	1912	• • • • • • • • • • • • • • • • • • • •	• •		•	•	•		2 10	ġ	4	13	~
	1913		• •	5 4	0	3	7	1	2 13	6	17	ii	2
	1915	••	••	0 1	v	•		•	2 1	7	2	12	
	1917	••	• •	5 4	0	0	7	3	2 i	7	42	0	1
	1925	• •	• •		•	•	•	•	2 1	7	0	5	2 2 0
	1926	••	• •	••			• •		2 i	7	3	8	2
	1929	••	• •	••			• • •		$\frac{2}{2}$ 4	ó	0	11	3
					-	6	15				107	15	- 1

QUESTION No. 5.

The following registers are maintained with regard to revenue administration:-

- (1) Cultivator's register.
- (2) Adangal.
- (3) Darkhast register.(4) Transfer register.
- (5) Remission register.
- (6) Water rate.
- (7) Unauthorized occupation of land and tree register.
- (9) Cess account.
- (10) Nalear Kethuvari chitta.
- (11) Kathamani.
- (12) Thandal.

- (13) Varagu. (14) Irusal-nama. (15) Vari-yedu. (16) Interest account.
- (17) Land sale register.
- (18) Moveable property distraint register.
- (19) Rain irrigation tanks water level register.
- (13) and (15) Are accounted by responsible village officers (monigars). The rest are being maintained by village karnams.

There are Revenue Inspectors specially employed who supervises the karnams' work through a careful inspection of fields.

After this the Manager is the final inspecting authority who watches and supervises the work of both the Revenue Inspectors and Karnams. A preliminary Jamabandi is held every year about the middle of March and pattas are issued and a final Jamabandi is held at the end of May every year when all the accounts are finally settled.

The Zamindar presides over every Jamabandi.

The collection accounts are then audited by concerned Karnams within the end of July and submit the same for being scrutinized by the Manager and finally by Zamindar.

QUESTION No. 6.

Serial number and r	18 <i>2</i> 110 6 (of villa	igo.	;	Fasii. (2)	Demand. (3) RS. A. P.	Collection. (4) Bs. A. P.	Remission. (5) Rs. A. P.	Suite filed. (6)	Balance. (7) Ba. A. P.
1 Vettavalam	••	••	••	1337 1338 1339 1340 1341 1342 1343 1344 1346		 3,882 6 3 4,149 9 9 4,120 3 2 4,161 11 1 4,156 5 6 4,187 14 10 3,671 1 3 3,844 15 10 3,929 1 11 3,953 11 2	3,879 14 5 4,147 1 9 4,116 11 1 4,147 7 1 4,145 8 2 4,180 12 9 8,653 13 2 8,819 15 3 8,819 15 3 3,156 15 8	519 15 8	::	2 7 10 2 8 0 3 8 1 4 6 0 10 18 6 7 2 1 17 4 1 25 0 5 96 14 11 476 12 8
2 Katloi		••	••	1337 1338 1339 1340 1341 1342 1344 1345 1346		 640 10 9 716 2 0 736 15 4 738 12 10 748 9 7 752 7 11 616 2 8 658 15 7 644 7 4 635 0 6	639 8 1 713 3 0 732 4 6 730 0 10 734 15 8 731 8 4 540 12 1 613 14 0 574 1 11 987 13 2	46 0 0	::	1 7 8 1 15 0 4 10 10 8 12 0 8 9 11 20 15 7 29 5 7 45 1 7 70 5 5 247 8 4
3 Agaram		••	••	1337 1338 1339 1340 1341 1342 1343 1344 1344		 940 4 6 1,274 2 5 1,283 9 9 1,284 15 0 1,305 7 2 9,00 0 3 1,180 2 2 1,126 13 8 1,100 1	940 4 6 1,274 2 5 1,230 13 4 1,283 9 9 1,284 15 0 1,305 7 2 884 13 6 1,131 12 2 1,126 13 8 879 13 0	95 2 9 48 6 0		220 4 0
4 Kaniyampundi	••		••	1337 1338 1339 1340 1341 1342 1343 1344 1345		 905 0 7 950 10 3 937 0 5 908 13 0 928 15 2 936 9 6 824 7 1 760 5 9 801 13 6 660 15 0	905 0 7 950 10 8 937 0 5 897 4 7 891 12 5 881 10 10 548 3 0 671 8 9 654 13 4 447 5 1	217 11 1		9 8 5 35 2 9 54 14 8 58 9 0 88 18 0 147 0 2 213 9 11
5 Kaujankuppam				1937 1938 1389 1340 1341 1342 1344 1344 1345		 177 6 9 223 15 2 240 1 6 250 14 1 6 250 14 2 3 231 1 9 180 9 1 176 11 3 192 14 11 181 15 3	177 6 9 228 15 2 240 1 4 11 234 2 3 231 1 9 172 15 6 176 11 8 192 14 11 147 4 11	 7 9 7 9 14 9		24 11 7
6 Anu		••	••	1337 1338 1339 1340 1341 1342 1344 1345		 1,500 4 3 1,697 2 5 1,815 11 6 1,724 8 9 1,850 4 7 1,770 6 8 1,400 2 7 1,402 18 11 1,284 8 2 1,454 8 10	1,500 4 8 1,697 1 8 1,814 8 7 1,722 13 1 1,843 15 0 1,760 5 5 1,207 2 10 1,349 13 10 1,177 8 5 1,174 14 8	162 15 2 44 12 6 62 1 8 178 18 8	::	0 0 9 1 2 11 1 6 8 6 5 7 10 1 3 30 1 4 8 8 7 44 14 1 105 12 11
7 Gudaloor		••	••	1337 1338 1339 1340 1341 1342 1343 1344 1345		 3,134 14 5 3,427 12 2 3,424 12 4 3,331 9 6 3,430 0 6 3,419 6 8 3,113 1 0 8,277 14 11 8,357 0 4 3,903 15 7	3,123 7 6 3,412 14 6 3,404 4 0 3,297 6 4 3,322 4 2 8,209 10 0 2,166 5 9 2,743 10 11 2,540 0 9 2,160 2 6	743 12 5 85 16 5	::	11 6 11 14 13 8 20 8 4 34 8 8 107 12 4 209 12 4 202 14 10 498 4 7 807 15 7 1,577 3 11
8 Alembadi	••	••	••	1337 1338 1339 1340 1341 1342 1348 1344 1345		 1,899 7 5 1,947 13 0 1,924 8 10 1,924 1 1 1,981 11 5 1,917 1 7 2,014 2 1 1,823 7 7 1,843 6 7 2,080 14 8	1,899 7 5 1,947 13 0 1,924 8 10 1,865 15 11 1,865 2 7 1,778 12 7 1,594 8 10 1,545 10 0 1,381 6 0 1,009 9 10	290 10 6 208 18 11	::	58 1 2 77 9 4 138 5 0 129 3 9 277 18 7 462 0 7 867 6 11
Mallapattu	••	••	••	1337 1338 1339 1340 1341 1342 1343 1344 1345 1346	••	 1,896 7 1 1,833 9 10 1,838 8 7 1,936 4 7 1,856 11 2 1,856 10 8 1,816 4 7 1,837 9 9 1,894 5 5	1,814 14 0 1,741 14 2 1,689 6 6 1,767 6 8 1,662 3 7 1,594 2 7 1,780 12 7 1,530 0 6 1,416 10 10 1,001 9 0		:: :: :: :: ::	81 9 1 91 11 8 114 2 1 168 14 4 229 13 7 262 8 7 299 4 1 286 4 1 380 14 1 892 12 5
J0 Adichancor	••	••	••	1937 1838 1839 1840 1941 1842 1848 1844 1345		 1,575 5 5 1,657 15 5 1,679 14 8 6 1,817 9 1 1,811 15 8 1,597 6 5 1,575 11 5 1,569 11 0	1,575 5 5 1,636 4 4 1,640 10 0 1,614 8 1 1,706 0 11 1,642 4 9 1,421 5 6 1,341 8 8 1,234 4 10 865 6 2			21 11 1 39 4 8 77 0 5 111 8 2 169 10 11 176 0 11 264 12 6 341 6 7 704 10 10

QUESTION No. 6-cont.

Serial number an village. (1)	d names of	Fasii. (2)	Demand. (3) RS. A, P.	Collection. (4) RS. A. P.	Remission. (6) RS. A. P.	Suito filed (6) RS. A. P.	Balance. (7) RS. A. P.
11 Ethirampattu		1337 1338	444 9 8 557 7 8 548 3 7 549 11 10 562 10 10 587 7 9 442 8 2 534 % 7 485 8 11 509 8 7	444 9 8 557 7 8 548 8 7 549 11 10 562 10 10 578 14 3 410 3 3 507 11 4 425 12 7 840 3 9	25 2 2		8 9 6 7 2 9 26 9 3 59 12 4 169 4 10
12 Veerapandi		1337	3,869 11 9 4,356 12 9 4,328 4 6 4,481 10 10 4,413 14 10 4,603 9 9 3,506 10 0 4,100 13 8 8,966 13 10 4,149 12 7	3,869 11 9 4,356 12 9 4,328 4 6 4,431 10 10 4,382 13 5 4,542 3 2 2,652 11 9 3,907 15 1 3,470 2 3 2,655 14 11	689 13 7		31 1 5 66 6 7 164 0 8 192 14 7 1,493 13 8
13 Eravalam		. 1937 1338 1339 	1,658 3 6 1,800 6 4 1,603 8 4 1,700 18 10 1,707 1 5 1,706 6 1 1,708 2 3 1,708 3 1,708 3 1,701 14 1 1,707 13 0	1,658 3 6 1,800 6 4 1,693 3 4 1,672 3 4 1,672 3 4 1,636 14 6 1,359 12 6 663 1 9 1,196 2 9 1,025 2 2 668 6 0	614 10 7		28 10 4 70 2 11 346 9 7 430 5 11 510 1 0 686 11 11 1,044 7 0

QUESTION Nos. 7 and 8-Nil.

QUESTION No. 9.

Number and names of	Extent of			Rates of fo		System of collecting	
village.	Reserved.	Unreserved.	Grazing.	Fuel. (5)	Manure leaves. (6)	Other materials. (7)	forest fees. (8)
			RS, A, P.	RS, A, P.	RS. A. P.		
1 Vettavalam •	1,571 4 1	••	0 12 0	180	1 0 0	N _I I,	The permit is being issued for the parties who require subject to the payment of the fees
2 Anukumalai	160 8 0	••	••	••	••	••	noted, 5. It is per cattle per annum, 6. It is per cart-load, 7. It is per cart load,

^{*} REMARKS.—In certain areas of the reserved forests the tenants are allowed [to graze their cattle freely with the previous permission.

QUESTION No. 10.

Number and		Extent of private lands.								_	Whether old or of second and a			
Mullipet and	waimo /	<i>A</i> (410)	time.		Wet i	n cav	vnjes.	Dry i	n CAV	vnies.		rden Wnie		Whether old or of recent origin.
1 Vettavalam 2 Anukamalai	••			••	80	3	0	48	14 10	0	0	1	0	Ancestral property. Do.
3 Veerapondi 4 Malliyapattu	::	::	::	::	39	9	1	17 0	10 6	0 2	2	15	3	Do. Do.

QUESTION No. 10 (SUPPLEMENTAL).

Number and name of village,		ì	Extent	of lands	personal ted.	Whether old or of recent origin.	Nature of	Remarks.	
				Wet.	Dry.	Garden.		sition.	
1	Vettavalam	••	••	1.79	27.71	••	Acknowledged in title-deed No. 1258, dated 12th June 1908.	••	Tax-free and hereditary.
	Banipundi Kolathur	::	::	18-66 7-51	Ö-24	**	Acknowledged in title-deed No. 1251, dated 9th Octo- ber 1883.	••	Only land revenue is enjoyed and being collected as per Zamin revenue collection.

QUESTION No. 11.

This question requiring information as to whether survey has been made in the estate is answered in the negative. The lands are owned by the several pattadars from a long time with reference to paimash.

A. V. K. V. SAKRAIAH

Memorandum by M.R.Ry. C. V. Rev. Ramaswami Chettiyar Avargal, Proprietor of Konurnadu, Gandarvakottai Zamin, Pattukkottai taluk, Kanadakathan, Ramnad district, dated 27th January 1938.

I am the Proprietor of 8 (eight) villages of Thekkur, Sholapuram, Kakkarakottai, Vadakkukottai, Mandalakottai, Vadakkur, Poyyundakottai and Aravanpatti, comprised originally in the Gandervakottai zamindari of Pattukkottai taluk, but now separately registered in my name. The villages were purchased in court auction for over a lakh of rupees by my father, as assignee—usufructuary mortgagee, in O.S. No. 2 of 1926 and in O.S. No. 18 of 1925 on the file of the District Court, West Tanjore; by virtue of the said sales and subsequent delivery through court, the villages have come into our actual possession and we are in enjoyment thereof collecting melwaram from ryots, and paying peishkash, etc., aggregating to about Rs. 3,000 annually.

1 & 2. The said villages are under amani tenure with its usual rates of waram payable in kind to the Zamindar by the ryots, and the customary cesses and the like, by virtue of decisions of summary courts. But purely as a matter of convenience to both the Zamindar and the ryots, though the ryots are bound to pay rent in kind as under amani tenure, very favourable rates of rent in cash have been periodically fixed to facilitate the easy payment of the same by the ryots. By an engagement entered into between the othidar and the ryots of the villages, ryots are bound to pay rent in cash at the rate of Rs. 18–12–0 per veli of nanja and Rs. 12–8–0 per veli of punja with the stipulation that such rates had to be paid so long as the othi subsisted.

But now since full ownership of the villages has vested in us by reason of the court sales referred to above, we are entitled as a matter of right to revert to amani tenure by demanding payment of rent in kind from the ryots. I wish to mention incidentally in this connexion that the average yield per mah of land in my villages will be about 20 kalams of paddy per acre for wet and 20 kalams of groundnut, varagu and such dry crops per acre for dry lands. The lands in all the villages except Aravanpatti are now fed by the Mettur Project channels and before the advent of the Cauvery-Mettur Project lands were irrigated with tank and rain water.

- 3. There are about 35 tanks in all the villages in good condition and we are the owners of the tanks and other water sources in the estate. As only favourable rates of rent have been settled during the othi period as payable by the ryots, the ryots were bound to keep tanks and other water sources in proper condition whenever they were in need of repair.
- 4. All the waste lands in the estate belong to us and there is no specific assignment of such for cultivation except in small bits occasionally.
- 5. Jamabandi, register of holdings ryctwar, cash chitta and day-book, printed receipt books, ledgers relating to ryots, register of documents, suit registers, register of relating to decrees and executions, rozwari account, demand, collection and balance accounts, the system of pay bills for our establishment—such above accounts are regularly maintained in cur estate.
- 6. Demand and collection for the villages as per the existing favourable cash rents are given below:—

N.B.—It has already been pointed out about that we have always the right to revert to amani tenure according to the terms of the muchilikas executed by the ryots to my predecessors-in-title.

Seria	Demand.	Probable collection in the respective facilis.							
								RS.	RS.
I Thekkur		• •						3,500	2,000
2 Sholapuram		• •		• •	• •			1.420	750
3 Kakkarakottai	• •	• •	• •				• •	1.175	500
4 Vadakkukottai	• •	• •	• •	• •		• •	• •	680	350
5 Mandalakottai	• •	• •						1,190	500
6 Vadakkur	• •	• •	• •	• •	••			3,550	2,000
7 Poyyundakottai	• •	• •	• •					4.160	2,500
8 Aravanpatti	••	• •	• -	• •	• •	••	• •	1,600	500

Pillur]

- 7. No subletting either to our knowledge or with our consent.
- 8. Nil.
- 9. There are small portions of forest lands in some of the villages and we are the owners thereof. There are no fruit bearing trees in such forests. They are mostly over-grown with thorny shrubs. There is no special fee collected for the above forest as they are in the direct enjoyment and possession of our estate.
- 10. There are no pannai lands under our estate's cultivation but there are lands, the occupancy right of which, has been purchased in rent sales through court for arrears of rent, which have been let on lease to tenants for cultivation.
- 11. The paimash account of the villages is in vogue throughout. The Government have surveyed all the villages except small portions in Poyyundakottai and Vadakkur and the entire Aravanpatti, just before the advent of Cauvery-Mettur Project.
 - N.B.—Figures given above are only approximate.

[Illegible],
Authorized Agent.

Memorandum by the Zamindar of Pillur, Namakkal taluk, Salem district, dated 10th February 1938.

Statement showing the rates of rent qualify of the soil and other information regarding Pillur Zamin, Namakkal taluk, Salem district:—

1. Red, black, kalar (εσπή), kambu, cholam, paddy, cotton, chillies, ground nuts and thenai.

Wells and Thirumanimuthu river-

From Re. 0-10-0 to Rs. 2-4-0 for punja lands.

From Rs. 3 to Rs. 6-8-0 for garden lands.

The above rate is computed from time immemorial.

- 2. Nil.
- 3. Thirumanimuthu river.

There was a breach already and it was repaired.

- 4. An exhibit of 0.75 cents was assigned for Rs. 2.
- 5. Chitta and No. 14 account for collection and also a cash chitta for daily receipt and charges and printed receipt books.

				Demend.			Comections.			
				RS.	A.	P.	RS.	A.	P.	
Pillur	• •	• •		3,882	14	0	3,825	2	6	
Villipalayam				2,412	5	5	2,225	14	5	
Jangamanaiokenp	patti	• •		1,652	6	9	1,652	6	9	
Ardharampalayan	n		• •	1,610	12	8	1,610	12	8	
Pillakalathur		• •	• •	1,761	5	3	1,761	5	3	

7. Not known.

8 to 11. Nil.

Statement showing the rates and other particulars regarding Rajampalaiyam mitta in Namakkal taluk, Salem district:—

1. Red and black kalar (களர்).

Kambu, cholam, paddy, cotton, chillies, groundnuts and thenai.

Wells and surplus water from Keerambur tank-

From Re. 0-5-0 to Rs. 2 for punja lands.

From Rs. 3 to Rs. 8-8-0 for gardens.

From Re. 0-12-0 to Rs. 9 for nanja lands.

The above rates are in force from time immemorial.

- 2. Nil.
- 3. Wells and the surplus water from Keerambur tank.
- 4. Nil.

п q.р. ш-14

5. Chitta and No. 14 accounts for collection and also cash chitta for daily receipt and charges.

Demand. Collection.

RS. A. P. RS. A. P.

3,947 14 8 3,630 3 8

6.

7. Not known.

8 to 11. Nil.

Statement showing the rates of rent and other particulars of lands in Keerambur mitta in Namakkal taluk, Salem district:—

1. Red, black and kalar (sont).

Kambu, cholam, paddy, cotton, groundnuts, chillies and thenai.

Wells, ponds and tanks-

From Re. 0-7-0 to Rs. 1-12-0 for punja lands.

From Rs. 3-9-0 to Rs. 7-9-0 for garden lands.

From Rs. 1-10-0 to Rs. 9-14-0 for nanja lands.

Above rates are in force from time immemorial.

- 2. Nil.
- 3. There is one tank. The bund should be repaired.

In the water spread area the extent of 129 acres has been assigned in the name of ex-Zamindar long long ago and out of it 100 acres are being cultivated by him, for a long time. But the water from the tank is irrigated for nanja lands.

- 4. Nil.
- 5. Chitta and No. 14 accounts for collection and also eash chitta for daily receipt and charges.
 - 6. Demand-Rs. 3,836-5-4; Collection-Rs. 3,806-5-4.
 - 7. Not known.
 - 8 to 11. Nil.

S. Padmanabha Sastri, *Manager*.

Memorandum by M.R.Ry. Krishnaswami Koolappa Naicker Avargal, Zamindar of Sandaiyur, 21st February 1938.

Name of estate—1. Sandaiyur Zamindari, Tirumangalam taluk, Madura district.

Rate per acre.

Dry land,

Garden land.

Nanjai tharam punja.

Wet land,

From Re. 0-11-3 to Rupees From Re. 1-6-4 to Rupees From Re. 0-10-3 to From Rs. 5-7-6 to 2-3-0. Rs. 12-8-0.

(No classification of land as manavari.)

N.B.—For second crop in wet land the rent is half the original assessment,

If betel cultivation, from Rs. 95-7-3 to Rs. 127-4-0 for three years for one kotta equal to 1 acre 68 cents.

Rates of assessment prevailing in the nearest ryotwari area on-

Dry land.

Manavari,

Wet land

From Rs. 1-11-0 to Rs. 2-13-0.

Nil.

From Rs. 4 to Rs. 6-12-0

N.B.—For second crop in wet land the rent is half the origina assessment.

Where rent is paid in kind, rate of waram on-

- (i) Dry land ?—Nil.
- (ii) Manavari land ?-Nil.
- (iii) Wet lands ?—Half the net yield after deducting customary cesses.

Sandaiyur]

2. Kanganam and Ayyanar--

							in repair.	Out of repair.
3. (i) Irrigation	channel	s of all	sorts	 	• •	••	7	Nil.
(ii) Tanks	• •	••	• •	 	• •	• •	11	1

Repairs expenses for ten years—Rs. 3,351-6-9.

- 4. What extent of tank-bed has been assigned for cultivation ?-Nil.
- 5. Adangal, Inavali, Pattayam Berishthu, Bairage list, kist of receipts, income and expenses, chitta, collection thandal, collection virasu patta, transfer register, etc.
 - 6. Statement showing the demand, collection of rent (kist) from each village :-

	Number and name of village.					Fasii 1844.					Fasli 1845.				Fasti 1346.								
	Mumber and	(1)	Of AT	refie.		Demand. (2)		Collection.			Demand. (4)		Collection, (5)		L,	Demand, (6)			Collection.				
						RS.	A.	P.	R5.	٨.	P.	RS.	٨.	P.	RØ,	A,	P.	RS.	A.	P.	RS.	A,	P.
1	Sandaiyur			••		877	2	4	*830	4	4	882	15	0	811	0	10	891	1	0	639	0	6
2	Keelapatti	••	••			1,356	7	6	1,289	12	2	1,363	8	0	1,107	8	8	1,406	13	9	914	13	3
8	Parapatti	• •				645	10	9	600	15	6	646	10	10	524	8	0	665	2	6	480	3	6
4	Bundaralingap	lram		• •		808	3	5	772	14	6	810	7	4	761	12	в	814	4	2	663	11	2
5	Arasapatti			••	• •	650	4	2	569	14	11	660	8	10	583	5	8	666	в	5	90	5	10
8	Devanayagapu	ram		••	••	656	1	4	802	4	0	653	11	8	575	11	2	655	6	5	17	11	8
7	Koovalapuram		• •	••	• •	2,286	. 6	2	1,781	15	0	2,465	4	0	2,238	2	0	2,313	11	11	509	в	3
8	Rowthampatti			••	••	687	2	10	596	12	1	680	8	7	398	10	10	639	6	3	99	15	5
9	Lakshimipuran	ù		••	••	184	8	2	184	0	5	135	14	10	127	5	3	183	2	1	8	13	2
10	Melapatti		• •	••	••	721	4	10	676	4	6	726	11	1	685	6	11	728	3	2	578	8	10
11	Kansapuram	• •	• •		••	328	8	10	311	7	7	325	10	11	820	1	5	329	4	1	300	8	2
12	Thambipatti	• •			••	864	11	5	860	12	7	409	12	9	394	3	8	1,532	15	1	1,496	0	5
18	Ruthrappanaic	кепра	tt1			446	12	5	815	12	8	499	18	2	386	8	5	460	5	7	256	14	1
14	<u>Amm</u> apatti					778	Б	5	709	6	2	769	3	4	484	0	3	778	10	4	262	0	7
15	Jari Krishnapu	Pam.	••	• •	••	586	8	8	560	11	7	586	3	8	496	14	0	590	6	0	496	4	1

- 7. Not known.
- 8. Service inams-

Rate per acre.

Garden. Wet. Dry. From Rs. 5-10-0 to Rs. 6-14-0. From Re. 0-12-0. NiL

- 9. Forest area in the estate under—
 - (1) Reserved-Nil.
 - (2) Unreserved—1,095.03 acres.

Is the forest generally-

- (a) timber forest ?--No.
- (b) fuel forest ?—Yes.
- (c) scrub jungle ?-No.

What are the rates of grazing fees?

Only for ryots' domestic consumption—

Four annas per year for a ryot with plough bulls.

Two annas for a ryot without plough bulls.

10. Old pannai dry and wet. 210 acres 70 cents. Pannai purchased 162 acres and 44 cents.

Lands taken in sale under 112 Madras Estates Land Act-53 acres 17 cents.

11. Is the estate surveyed ?—No.

Copy of the old title-deed of Zamin, namely, Isthimirar Sanad has been applied for to Government. It has not yet been received.

> Krishnaswami Koolappa Naicker, Zamindar of Sandaiyur.

Memorandum by Mr. A. Kannuswami Pillai, Zamin Manager, Ammayanayakkanur, dated Rajathanicottai, the 8th January 1938.

- 1. Please vide Form No. 1 enclosed.
- 2. Please vide Form No. 2 enclosed.
- 3. Please vide Form No. 3 enclosed.
- 4. Please vide Form No. 4 enclosed.
- 5. Please vide statement enclosed.
- 6. Please vide Form No. 6 enclosed.
- 7. Please vide Form No. 7 enclosed.
- 8. Please vide Form No. 8 enclosed.
- 9. Please vide Form No. 9 enclosed.
- 10. Please vide Form No. 10 enclosed.
- 11. No survey has been made.

QUESTIONS	Nos.	1	AND	7.

Number and name of village.	Rate or some	(E) Extent. (S)	If waram the share of the produce.	When rates were fixed and their prior History.	S Quality of the soil.	Source of Irrigation,	© Crops usually relaced.	Number of pattadars.	Name of under tenants.	Extent under cultivation by under-tenante.	Average rates paid by
(1)	(2)	(3)	(4)	(0)	(0)	(7)	(6)	(9)	(10)	(11)	(1
	PANAMS.										GRN. C
6 Situmalai 7 Malayakavandanpatty 8 Kullalakundu 9 Mattaparai 10 Thathangulam 11 Ethilodu 12 Pallapatty 13 Saliakulam 14 Kulasekarankottai 15 Thanichiam 16 Sithargalaatham	4 to 20 4 to 20 2 to 12 6 to 25 6 to 17 8 to 25 4 to 25 4 to 12 4 to 12 4 to 12 4 to 25 4 to 25 4 to 25 4 to 15 3 to 25 4 to 20 4 to 15 3 to 25 4 to 20	4,000-08 280-93 2,840-59 2,966-23 8,925-24 1,874-95 2,183-86 1,322-41 2,73-07 2,625-86 3,656-98 2,026-02 2,275-66 1,499-14 504-83		Bates were fixed in fast 1312 and their previous history is not known. These rates were fixed on the basis of quality of soil.	Black, red, karlsal and sandy.	Tenks which are rain-fed.	Paddy, betel lesf, sugarcane, plantein in wet lands by tank water and in garden by well water, dry crops such as cholam, cumbu in dry lands.	1,092 154 901 611 886 886 768 800 416 33 745 839 228 658 170 617 183			

QUESTION No. 2.

Number.	Name of village.	Customary lev collec	ies, if any, ted.
(1)	(2)	Description.	Amount.
	Nn.		

QUESTION No. 3.

Num- ber.	llage,	Name of tank or source	Condition of other water	tank or source.	Amount spent on repairs within the last	Extent of the tank-bed		
(1) (2)		(8)		(4)			(ten) years, (5)	assigned, (6)
		Ayacut.	Assessment under the ayacut,				es.	A08,
Oruthattoo Ammapatty Kullalagundu Pallapatty Mattaparai Thathankulam Kulasekarankotu Thanichiam Vellodn	i	Periakanmoi 123-30 . Nagari kanmoi Pariakulam	7 10 1	Require repairs Do. Good condition Do. Do. Do. Do. Bequire repairs Do. Good condition Do.		**	1,000 500 6,000 12,000 1,000 4,000 4,000 4,000	82·15 76·70 440·00 56·48

QUESTION No. 4.

Waste lands assigned since 1908.										
Name (o f villa	ge.		Year.	V	7et.	I)ry.	Garden.	
					Rate.	Extent.	Rate.	Extent.	Rate.	Extent.
(2	2)			(3)	(4)	(5)	(6)	(7)	(8)	(9)
				PER KULI,	RS, A. P.	ACS.	RS. A. P.	BOA.	RS, A. P.	A08.
Orithattoo	••	••	••	1908 to 1937.	0 18 7 to	17.97	0 6 9 to	349-66	2 2 0	3-40
Ammapatty	••	••	••	Do.	4 4 00	12-71	Ō 18 7	25.94	280	0-45
							1 11 2	64-24		
	tri	• •	••		••	• •		40.07	••	••
Pachamalayan	• •		• •		••	• •	0 0 9			
	••	••	••		••	••	to 5 13 8		••	••
		• •	• •		• •	à'aa	5,500 0 0		• •	••
Malayakavanda					• •		0 13 7			2.50
					• •	10.00	••			
			-		• •	• •	••			••
							• •			••
					1'11 4	N.es	o'is a	ควะกด	-	• • •
		• •	••	·	Y II W	to 189:45	0 10 4		••	••
	tai						••		• •	••
	• •		• •		• •		••	••	••	••
		• •			• •					• •
	L		• •		• •	••		••	••	••
Mettupatty	• •	• •	• •	Do.	• •	••	••	• •	••	• •
	Orithattoo Ammapatty Jambuthuraikot Pachamalayan Vellodu Sirumalal Malayakavanda Kullajakundu Pallapatty Mattaparal Thathankulam Ethilodu Kulasekarankot Sallakulam Thanlchiyam Sithargalnattam	Orithattoo Ammapatty Jambuthuraikottai Pachamalayan Vollodu Sirumalai Malayakavandanpatty Kullajakundu Pallapatty Mattaparai Thathankulam Ethilodu Kulasekarankottai Sallakulam Thanichlyam Sithargalnattam	Orithattoo Ammapatty Jambuthuraikottai Pachamalayan Vellodu Sirumalai Malayakavandanpatty Kullaiakundu Pallapatty Mattaparai Thathankulam Ethilodu Kulasekarankottai Sallakulam Thanichiyam Sithargainattam	Orithattoo Ammapatty Jambuthuraikuttai Pachamalayan Vellodu Sirumalai Malayakavandanpatty Kullalakundu Pallapatty Mattaparai Thathankulam Ethilodu Kulasekarankottai Sallakulam Thanichiyam Sithargainattam	(2) (3) PER RULI, Orithattoo 1908 to 1937. Ammapatty Do. Jambuthuraikottai Do. Pachamalayan Do. Vellodu Do. Sirumalai Do. Malayakawandanpatty Do. Kullajakundu Do. Kullajakundu Do. Antaparai Do. Mattaparai Do. Thathankulam Do. Ethilodu Do. Kulasekarankottai Do. Sallakulam Do. Thathatchiyam Do. Stithargainattam Do. Stithargainattam Do. Stithargainattam Do. Stithargainattam Do. Stithargainattam Do.	Rate. (2) (3) (4)	Rate Extent	Rate. Extent. Rate. Ra	Rate Extent Rate Extent Rate Extent Rate Extent Rate Extent Rate Extent Rate Ra	Rate, Rxtent. Rate, Rxtent. Rate, Rate.

QUESTION No. 6.

		Fasli 1	L337.		Fasli 1338.						
mber and name of the village.	Demand.	Collection.	Suits filed.	Balance.	Demand.	Collection.	Suits filed,	Balance.			
: (1)	(2)	(8)	(4)	(5)	(6)	(7)	(8)	(9)			
	RS. A. P.	RS, A. P.	RS. A. P.	RS. A. P.	BS. A. P.	RS. A. P.	RS. A. P.	BS. A. P.			
Oruthattoo Ammapatty Jambuthuralkottai Pachamalayankottai Vollodu Sirumalai Malayakavandanpatty Kullalagundu Paliapatty Mattaparai Thathankulam Ethilodu Kulasokarankottai Sailakulam Thanichiam Sithatyalantham Mettupatty	7,658 8 3 835 11 6 8,978 6 8 4,799 11 4 6,755 11 3 4,651 5 1 6,848 10 0 8,085 5 7 402 3 11 3,996 10 8 8,755 2 4 1,112 12 11 5,015 8 10 2,046 11 9 679 6 9	6,810 12 8 809 0 4 2 4,726 9 3 6,516 6 5 4,214 16 5 4,368 1 9 10 6,601 0 2 2,844 14 5 402 3 11 3,702 14 3 3,169 10 1 1,103 0 2 5,415 0 6 1,941 0 10 576 9 9	1 4 6 116 8 4	1,342 11 7 26 11 2 339 8 6 73 2 1 239 4 10 336 10 5 561 4 5 247 9 10 190 7 2 293 12 5 583 8 8 9 12 9 200 3 4 105 0 11	7,656 10 4 842 11 5 9,778 6 8 4,804 13 0 6,800 14 9 4,578 12 0 4,920 14 6 3,036 1 11 4,000 6 0 3,479 2 2 1,111 4 1 5,619 3 6 2,052 5 5 6,78 13 5	6,405 5 4 784 13 10 9,687 10 1 4,709 9 1 6,687 1 6 4,100 11 10 4,498 9 7 5,654 11 8 2,985 8 9 332 1 10 8,697 12 5 3,002 1 6,000 15 1 5,404 5 7 1,915 0 8	41 7 6 197 10 11 18 0 10 80 4 11 107 4 5 157 10 4 77 8 10 26 4 6 102 15 4 250 12 7 66 13 8 12 14 2 86 4 0 69 6 3 84 7 4	1,248 5 0 57 13 7 290 12 7 95 4 1 213 13 3 478 0 2 422 5 1 200 2 10 50 9 2 69 15 0 302 9 7 477 0 8 20 5 6 154 13 11 132 12 9			

QUESTION No. 7.

		Fasii 1339,				FasH 1340.				
	_	Demand.	Collection.	Suits filed.	Balance.	Demand.	Collection.	Suits filed.	Balance.	
		RS. A. P.	BS. A. P.	RS. A. P.	RS. A. P.	RS. A. P.	BS. A. P.	RS, A. P.	RS. A. P.	
1 2 3 4 5 6 7 8 9 10 1 1 2 1 3 4 5 1 6 7 1 7 1 7 1 7 1 7 1 7 1 7 7 7 7 7 7		7,728 15 4 878 13 11 8,978 6 8 4,804 9 7 6,708 15 1 4,580 7 4 4,920 7 4 4,920 7 4 4,920 7 4 4,920 7 4 4,920 7 4 4,921 14 0 4,003 9 0 8,718 1 5 1,116 1 11 5,654 4 7 2,036 1 8 679 14 6	6,859 11 9 830 14 2 3,642 13 2 4,695 12 10 6,410 8 0 4,238 5 6 4,509 8 7 6,309 3 11 2,950 15 5 3,73 13 6 3,394 12 10 3,119 16 0 1,080 13 10 5,406 1 11 1,677 3 5 509 7 7	869 0 0 87 5 8 811 5 6 8 811 5 16 113 15 11 47 11 12 25 4 8 124 8 6 431 10 7 63 6 5 24 0 0 0 3 9 6 81 0 4 64 5 8	869 3 7 47 15 7 835 9 6 208 12 9 208 7 1 842 2 10 416 14 11 380 4 19 91 0 3 51 0 6 608 12 2 599 2 5 26 4 1 248 2 8 158 14 3 170 6 11	7,732 10 8 893 4 11 4,026 3 8 4 4,775 8 8 4,6720 13 7 7,617 8 8 4,601 0 0 0 4,590 0 0 5,698 6 0 0 3,048 3 6 440 11 6 4,003 8 11 3,741 2 8 1,114 12 5 5,794 9 9 9 2,048 12 7 670 6 0	6,889 13 0 842 0 0 3,567 14 3 4,650 2 9 6,419 1 2 6,686 14 11 4,203 5 1 5,521 1 0 2,877 5 5 340 10 10 3,529 11 9 3,164 12 9 1,083 6 9 5,394 9 7 1,831 4 0 462 0 7	273 0 7 27 5 8 236 2 0 127 12 7 388 13 9 27 3 10 101 1 8 99 7 9 275 9 9 35 4 5 19 9 5 62 6 4 83 3 8 82 15 3	842 3 8 51 4 10 458 5 0 125 5 7 301 12 5 930 9 9 308 10 11 522 10 9 177 5 0 170 14 1 100 0 8 473 13 2 576 6 8 402 0 2 219 8 5	
		Fasli 1941.				Faeli 1842.				
	_	Demand.	Collection.	Suits filed.	Balance.	Demand.	Collection.	Suits filed.	Balance.	
		RS. A. P.	BS. A. P.	RS. A. P.	RS. A. P.	RS. A. P.	RS. A. P.	RS. A. P.	BS. A. P.	
1234567890112345567890112345567890112345567890112345567890112345789011234578900112345789000000000000000000000000000000000000		7,740 9 11 858 0 8 4 4,044 8 6 4,773 2 5 6,794 15 11 4,608 1 6 4,926 7 6 5,713 6 11 3,048 3 6 440 11 6 4,004 7 8 3,770 8 1 1,111 15 2 5,659 5 1 2,048 12 7 670 6 0	6,540 8 11 814 2 5 8,630 7 8 4,647 8 11 6,340 6 3 4,020 7 1 4,462 14 1 5,343 3 2 2,793 1 0 570 5 2 8,442 13 11 3,131 0 0 1,081 15 2 5,378 4 7 1,785 14 9 2	202 7 7 26 15 54 14 10 243 6 2 139 9 7 175 8 6 182 0 11 138 6 3 105 14 4 62 9 1 7 12 5 23 3 3 149 15 0 146 1 4	1,200 1 0 43 10 3 405 0 10 125 9 6 454 9 8 3,844 15 4 463 9 9 255 2 6 70 6 4 561 9 9 648 2 0 230 1 0 281 0 6 202 13 8 180 12 11	8,275 3 11 884 9 11 4,044 5 3 6,746 11 0 4,613 4 3 4,920 14 3 5,856 5 1 8,032 15 10 4,005 9 8 3,731 7 8 1,109 4 3 5,687 9 3 2,048 12 7 670 6 0	6,979 15 5 866 1 1 3,444 0 0 4,034 2 3 5,943 0 10 4,003 12 10 4,003 12 10 5,352 13 6 2,591 3 9 327 10 9 3143 9 4 3,146 14 1 1,081 15 2 5,386 10 0 1,774 2 0 463 14 0	42 2 2 75 9 1 10 18 1 73 9 8 581 6 7 51 3 0 54 11 8	1,295 4 6 600 8 6 140 13 0 803 10 2 609 7 7 441 12 1 113 0 9 861 15 11 584 9 1 300 15 3 274 10 7 206 8 0	

_		Faali 1848.				Faeli 1844.				
_	-	Demand.	Collection,	Suits filed.	Balance.	Demand.	Collection.	Suita filed.	Balance,	
		28. A. P.	RS. A. P.	RS, A, P.	BS. A. P.	ES. A. P.	RS. A. P.	RS. A. P.	M. A. P.	
12845678910112314415617		7,658 8 3 835 11 6 8 4,799 11 4 6,755 11 8 4,651 6 10 4,941 14 4 5,848 10 0 8,035 5 7 402 3 11 3,996 10 8 3,753 2 4 1,112 12 11 5,615 3 10 2,046 11 9 679 6 9	6,810 12 8 8,639 0 4 8,638 14 2 4,728 9 3 6,516 6 5 4,214 11 5 6,601 0 2 2,844 14 5 402 3 11 8,702 14 3 3,109 10 1 1,103 0 2 5,415 0 6 1,941 10 10 576 9 9	116 8 4	1,842 11 7 26 11 2 839 8 6 73 2 1 239 4 10 336 10 6 581 4 6 247 9 10 190 7 2 293 12 6 583 8 8 9 12 9 200 3 4 102 13 0	7,804 12 6 856 7 8 4,044 8 6 4,766 12 9 6,670 7 7,988 12 9 4,616 3 8 4,944 12 11 5,699 5 11 3,042 2 11 454 6 5 4,010 9 1 3,465 14 11 1,101 8 0 5,687 6 10 2,034 6 0	5,164 6 0 682 1 8 8,176 12 4 4,532 2 0 4,585 11 7 3,731 11 0 2,201 7 11 7 2,332 10 0 2,555 5 9 628 11 11 4,679 9 9 1,622 2 1 391 7 11	335 5 10 .:. 1,194 14 10 1,115 5 7 181 1 6 377 1 0 229 13 3 25 9 9 638 7 8	2,640 6 6 1,74 5 9 867 19 2 234 10 9 2,084 12 0 4,573 2 9 1,824 7 9 1,086 10 11 840 11 10 1,677 15 1 912 9 1 472 7 1 707 13 1 412 288 14 1	
_			Fasli :	1345.			Fasli	1846.		
		Demand.	Collection,	Suits filed.	Balance,	Demand.	Collection.	Suits filed.	Balance,	
		RS. A. P.	RS. A. P.	BS, A. P.	RS. A. P.	RS. A. P.	RS. A. P.		BS. A. P.	
1 2 3 4 5 6 7 8 9 10 11 12 13 14 15 16 17		7,824 9 8 863 11 8 4,044 6 4,775 4 6 6,722 15 5 8,301 5 4,613 2 9 4,924 13 11 5,645 4 1 3,045 13 1 454 6 5 4,008 2 2 8,645 14 11 1,101 3 6 2,034 4 5 625 2 10	4,927 7 2 5,285 5 10 4,271 2 0 8,198 18 2 8,398 3 11 8,294 7 1 8,305 12 8 4,425 13 7 1,705 8 8 1,90 6 4 5,680 12 6 7,92 5 1 4,516 6 5 1,559 9 2 247 12 10	77 1 1 1,120 11 8 25 7 8 201 9 7 305 9 10 252 0 1	2,897 6 1 335 1 10 1,254 2 8 504 2 6 3,522 0 3 4,522 0 10 1,318 11 8 1,219 6 1,340 4 5 258 11 1 2,513 11 9 965 2 5 308 13 10 494 11 3 377 6	7,854 2 1 867 5 8 4,011 8 1 4,791 6 3 6,768 7 1 4,611 11 2 4,682 6 5 5,639 15 8 3,045 13 1 454 6 6 4,039 4 2 8,645 14 11 1,101 3 0 5,703 1 8 2,034 4 5 625 2 10	8,487 7 10 408 7 5 2,250 2 8 8,533 11 5 1,070 7 0 2,483 5 10 1,830 9 8 3,82 6 61 6 61 7 11 633 7 11 600 10 9 1 4000 10 4 7720 3 5 79 14 4		4,866 10 8 458 14 1 1,791 5 1,257 10 10 5,683 1 11 2,128 5 4 8,102 12 9 2,257 9 1 2,259 1 7 892 14 6 8,203 5 10 500 8 8 2,006 15 1,314 1 0 545 4 6	

QUESTION No. 5.

The following accounts are kept :-

- (1) Enavali.—Showing the fieldwar holding of each pattadar.
- (2) Pattayam perist.—Showing the total holdings of each pattadar and rent thereof.
- (3) Rokkavirasu.—Showing the demand, collection and balance.
- (4) Variyadu.—Showing the rent to be paid by each pattadar for his holdings in eight instalments.
- (5) Chitta.—Showing the receipt and expenditure.
- (6) Thandals.—Showing the amount collected datewar from the pattadars.
- (7) Patta.

Serial number.

(1)

(8) Muchilika.

System of accounting.

Pattas are given to the ryots and muchilikas obtained from them. The amount shown in the variyadu are collected in eight instalments by the village munsif who remits the amount into the zamin treasury with thandals for the collection made. Chellan is prepared in duplicate for the acknowledgment of the amount remitted, one to be given to the remitter and the other to be retained in the office.

QUESTION No. 8. Rates. Name of agraharam, inam or mokhasa. Wet. Dry. Garden. of produce. Extent. Rate. Extent. Rate. Extent. Rate. (2) Nil.

		_		QUES'	IION No.	9.		
	Serial number and name of	Extent	Extent of forest.		Rates			
;	the village.	Reserved.	Un- reserved. (3)	Grazing.	Fuel.	Manure leaves. (6)	Other materials.	System of collecting forest fees. (8)
	1 Oruthattoo 2 Ammapatty 3 Jambuthuraikottai 4 Pachamalayankottai 5 Vellodu 6 Sirumalai 7 Malayakavandanpatty 8 Kullalakundu 9 Pallapatty 10 Mattaparai 11 Thathankulam 12 Ethilodu 13 Kulasekarankottai 14 Sallakulam 15 Thanichiyam 16 Sithargalnatham 7 Mettupatti	NII.	4,100 2,000 6,000 2,500 2,200 5,000 1,000	Free.	BS. A. P. 0 0 6 per head- load. 0 8 0 per cart load.	O O S per head- load. O S O per cart load.	1 0 0 For one year for those pattadars who apply for licence for taking fuel, manure leaves and other materials.	The fees are collected by the contractors to whom the rights of collecting the fees is leased out.

REMARKS.—The extent shown in column (3) is other than the patta lands in the forest.

QUESTION No. 10.

Serial number and name of the village,	Exter	t of private la		erold orof	
(1)	Wet. (2)	Dry. (8)		ent origin. (5)	Nature of acquisition. (6)
1 Oruthattoo (zamin village)	10.00	2.07	About 20 About 22	years ago.	Purchased for Rs. 200. Purchased for Rs. 5,000.

Memorandum by Mr. P. T. Devar, B.A., B.L., Dewan, Bodinayakkanur Zamin, dated 10th January 1938.

- 1. A statement showing the rates of rent is separately given. These rents have been in force from the time of settlement without any alteration.
 - 2. No customary levy is collected in the zamindari.
- 3. A separate statement noting the number of tanks and the amount spent for their maintenance is herewith appended.
 - 4. Vide separate statement.
 - 5. Vide separate statement.
 - 6. Vide separate statement.
- 7. Yes. Many pattadars sub-let their patta lands. The pattadar realizes an average income of Rs. 50 per acre for wet land, Rs. 35 per acre for garden land and Rs. 10 per acre for dry land per annum under the existing prices of agricultural produce. The above is a very fair estimate.
 - 8. No such inam in our zamindari.
- 9. There is a large extent of forest in this zamindari. Apart from coffee and cardamom cultivation, all other forest lands are reserved. The rate of forest fees is separately given.
- 10. Vide separate statement. The origin of private land is difficult to give. The private lands of the proprietor have been in existence from time immemorial.
- 11. A Government survey was done in 1875 when this estate was under the management of Court of Wards. But this survey has not been in force. The estate has at present to be treated as an unsurveyed one.

·				.500	ivric	yu	canur,		٠,				
Names of or	rops.		Rate in fanams per kuli. (Kuli: 59 cents).	Rate acr		•	Names of orc	-		Rate in fanams per kull. (Kull: 50 cents).	Rate ac	e pe	•
	Boo	dinavak	anur.				В	oaina	vakanu	r-cout.			
				RS.	Δ. :	P.			•				
Dry							a				RS.	A.	P.
Šamai			3 1	1	4	0	Garden-cont.			•			
Kambu	••	• •	31	I	4	0	Flower garden	• •	• • .	12	4	5	0
Cholam	•••	• •	31		4	Ö	Mango trees	• •	• •	12	4	5	ŏ
Horsegram	•••	• • •	3		ī	š	Jack trees			12	4	5	ŏ
Groundnuts	•••		3		ī	3	Coconut trees			12	4	5	ŏ
Bengalgram		• • •	3	ī	ī	3	Gova trees			12	4	5	ŏ
Redgram		• • •	3	ī	î	š	Silk cotton tree	8		12	4	5	Ö
Coriander			34		â	ŏ	Tamarind trees			12	ā	5	ŏ
Beans	-	• •	3		ī	š					-	·	U
- · · · ·	• •	••	3		î	3	Me	lacho	kkanadi	apuram.			
Cotton Castor seeds	• •	• •	š		î	3	Dry—			_			
		• •	3		î	3	Šamai			31	,		_
Gingelly Wet—	• •	• •	J	1	-	v	Kambu	::	••	31		4	0
W		•	7.	2	8	3	Cholam		• •	31	1	4	0
		} ·	8		3 1		Horsegram	• • .	• •	3	1	4	0
		,	9		3 1	9	Groundnuts	• •	• •	3. 3	1	1	3
D 11-		ļ	11			5	A	• •	• •		1	1	3
Paddy	••				5	_	Wet—	• •	• •	3	1	1	3
		- 1	12	4	5	0	Paddy		_		_	_	_
		- 1	15	5	6	3	raddy	• •	٠٠٠ إ	.9	3	3	9
		- 1	18	6	7	6	Plantains		Ļ	12	4	5	0
		Ļ	20	7	3	4		• •	• • •	12	4	5	0
\mathbf{P} lantains	• •	• •	12	. 4.	5	0	Betels	• •	• •	50	17	15	0
Betels	• •	• •	50	17 1		0	Sugarcane	• •	• •	12	4	5	0
Sugarcane		• •	12	4	5	0	Garden—						
Garden-							Ragi, cholam			7	2	8	3
Ragi, cholam		• •	7	2	8	3	Tobacco	• •	• •	12	4	5	0
Tobacco		••	12	4	5	0	Chillies	• •	• •	10	3	9	8
Chillies	••	• •	10	3	9	8	Roots		••	10.	3	9	8
Roots			10	3	9	8	Onion, brinjala		• •	10	3	9	8
Onion, brinjal			10	3	9	8	Coffee			10	3	9	8
Coffee			. 10	3	9	8	Cardamoms			Rs. 3	5	1	4
Cardamoms		• •	Rs. 3	5	1	4	Cotton			7.	2	8	3
Cotton	• •		7	2	8	3	Plantains	• •		10	3	ğ	š
Plantains	•••	•	12	4 7		ō			% -	1 2	ă.	5	ŏ
													

NORM .-- 16; faname : 3; rupees.

Names of crops.		Rate in fanams per kuli. (Kuli: 59 cents.)	Rate p		Names of grops.		Rate in fanams per kuli. (Kuli: 59 cents).	Rate per acre.
Melachokk	anathap	<i>uram</i> —cont.				_	. •	
Garden-conf.			BS. A	. P	.	Ammapal	ti.	
Flower garden	••	12	4 t	-	Dry—	_		BS. A. P
Mango trees	••	12	4 8	0	Samai	…{	2 <u>1</u> 3	0 14 5 1 1 3
Jack trees	••	12	4 (0	Kambu	٠.	2 <u>1</u>	0 14 5
Coconut trees	{	7 9	2 8		Cholom	٦.	21	0 14 5
7 1		10	3 9			··•[31	1 4 0
Silk cotton trees	••	12	4 6	_	Horsegram	* 1	21	0 14 5
Tamarind trees	••	12	4 (_	Groundnuts	• •	2 1	0 14 5
**************************************			_		Cotton	••	$2\frac{1}{2}$	0 14 5
$M\epsilon$	enakehip	uram.			Wet—			
$\mathbf{D_{r}v}$ —	-					ſ	7 8	2 8 3 2 13 11
Samai	• •	31	1 (4 0	Paddy	∤	ğ	3 3 9
Kambu	• •	3 1	1 4	4 0		Ţ	10 12	3 9 8 4 5 0
Cholam	••	3 1		4 0	Betels	C	50	17 15 0
Horsegram	• •	3 1		1 0	Sugarcane	••	10	3 9 8
Groundnuts	• •	3 1		1 0	Garden—	••		
Cotton	••	31	1 4	ŧ O	Ragi, cholam	••	7	283
₩et—					Tobacco	• •	12	4 5 0
	ſ	9	3 3		Chillies		10	9 8
Paddy		10 12	3 9 4 8		Roots	••	10	3 9 8
	Ĺ	15	5 6		Onion, brinjals		10	3 9 8
Plantains	••	12	4′ 8	0	Cotton	••	7	283
Betels	••	50	17 18		Plantains	••	7	283
Sugarcane	••	12	4 8	6 0	Coconut trees	••	10	3 9 8
Garden					Tamarind trees	••	12	4 5 0
Ragi, cholam	• •	7		3				
Tobacco	••	12	4 (1	asingapu	ram.	
Chillies	••	10		8 9 8	Dry—			
				4 X				
Roots	••	10	3 9	_	Samai	٠. ٢	21	0 14 6
Onion, brinjals	••	10	3 9	8		{	31	1 4 0
		10 7	3 9	8 3	Samai Cholam	…{ …{	3 <u>1</u> 2 <u>1</u>	
Onion, brinjals	••	10 7	3 9	8 3 3 9	Cholam	{ {	3 1 2 1 3 1 2	1 4 0 0 14 5
Onion, brinjals Cotton	 	10 7 9	3 9 2 8 3 8	9 8 3 3 9 9	Cholam Horsegram	{ { {	3 1 2 1 2 2 2 1 2 2 1 2 2 1 2 2 1 2 2 2 1 2 2 2 1 2	1 4 0 0 14 5 1 4 0 0 11 5 0 14 5
Onion, brinjals Cotton Plantains	:: {	10 7 9 12	3 2 2 3 4 4	9 8 3 3 9 6 0 0	Cholam Horsegram Groundnuts	{ { { 	3 1 2 1 3 1 2 2 1 2 1 2 1 2 1 2 1 2 1 2	1 4 0 0 14 5 1 4 0 0 11 5 0 14 5 0 14 5
Onion, brinjals Cotton	:: { 	10 7 9 12 12	3 9 2 8 3 4 8 4 8	8 8 3 3 9 5 0 6 0 0	Cholam Horsegram Groundnuts Redgram	•	3 \frac{1}{2} \fra	1 4 0 0 14 5 1 4 0 0 11 5 0 14 5 0 14 5 0 14 5
Onion, brinjals Cotton Plantains Mango trees Coconut trees	:: { ::	10 7 9 12 12	3 9 2 8 3 6 4 8 4 8	8 8 3 3 9 5 0 6 0 0	Cholam Horsegram Groundnuts Redgram Beans	`	3 \frac{1}{2} \fra	1 4 0 0 14 5 1 4 0 0 11 5 0 14 5 0 14 5 0 14 5
Onion, brinjals Cotton Plantains Mango trees Coconut trees Tamarind trees	:: { ::	10 7 9 12 12 12	3 9 2 8 3 6 4 8 4 8	8 8 3 3 9 5 0 6 0 0	Cholam	`.	3 \frac{1}{2} \fra	1 4 0 0 14 5 1 4 0 0 11 5 0 14 5 0 14 5 0 14 5 0 14 5
Onion, brinjals Cotton Plantains Mango trees Coconut trees Tamarind trees	:: { :: ::	10 7 9 12 12 12	3 9 2 8 3 6 4 8 4 8	8 8 3 3 9 5 0 6 0 0	Cholam	••	3 \frac{1}{2} \fra	1 4 0 0 14 5 1 4 0 0 11 5 0 14 5 0 14 5 0 14 5
Onion, brinjals Cotton Plantains Mango trees Coconut trees Tamarind trees	:: { :: ::	10 7 9 12 12 12	3 9 2 8 3 6 4 8 4 8	8 3 3 9 5 0 5 0 6 0	Cholam		3 \frac{1}{2} \fra	1 4 0 0 14 5 1 4 0 0 11 5 0 14 5 0 14 5 0 14 5 0 14 5 0 14 5
Onion, brinjals Cotton Plantains Mango trees Coconut trees Tamarind trees	{ { 	10 7 9 12 12 12 12	3	8 3 3 9 5 0 6 0 6 0 6 0 6 0 6 0 6 0 6 0 6 0 6 0	Cholam		3 1 2 1 2 2 1 2 2 1 2 2 1 2 2 1 2 2 1 2 2 1 2 2 1 2 2 1 2 2 1 2	1 4 0 0 14 5 1 4 0 0 11 5 0 14 5
Onion, brinjals Cotton Plantains Mango trees Coconut trees Tamarind trees Dry Samai Kambu Cholam	··-{ ··-{ ··- ·· ·· ·· ·· ·ilamalar	10 7 9 12 12 12 12 12 12 12	3 5 2 8 3 6 4 8 4 8 4 8 4 8 6 14 0 14 0 14 0 14	8 8 3 3 9 0 5 0 0 5 0 0 5 0 5 0 5 5 5 5 5 5 5 5	Cholam		3 1 2 1 2 2 2 1 2 2 2 1 2 2 2 1 2 2 2 1 2 2 2 1 2 2 2 1 2 2 2 1 2 2 2 1 2 2 2 2 1 2 2 2 2 1 2	1 4 0 0 14 5 1 4 0 0 11 5 0 14 5 0 14 5 0 14 5 0 14 5 0 14 5
Onion, brinjals Cotton Plantains Mango trees Coconut trees Tamarind trees Dry Samai Kambu Cholam Horsegram	··-{ ··-{ ··- ··- ·· ·· ·· ·· ·· ·· ·· ·· ·· ·· ·	10 7 9 12 12 12 12 12 12	3 5 4 8 4 8 4 8 4 8 6 8 8 8 8 8 8 8 8 8 8 8	8 3 3 3 9 0 0 0 5 5 5 5 5 5 5 5 5 5 5 5 5 5 5 5	Cholam		3 1 2 1 2 2 1 2 2 1 2 2 1 2 2 1 2 2 1 2 2 1 2 2 1 2 2 1 2 2 1 2	1 4 0 0 14 5 1 4 0 0 11 5 0 14 5
Onion, brinjals Cotton Plantains Mango trees Coconut trees Tamarind trees Dry Samai Kambu Cholam Horsegram Groundnuts	{ ?ilamalar	10 7 9 12 12 12 12 12 12 12 12	3 3 4 4 4 4 4 4 4 4 4 4 4 4 4 4 4 4 4 4	8 3 3 9 9 5 0 0 5 5 5 5 5 5 5 5 5 5 5 5 5 5 5	Cholam		3 1 2 1 2 2 1 2 1 2 1 2 1 2 1 1 1 2 1 1 1 2 1 1 1 2 1	1 4 0 0 14 5 1 4 0 0 11 5 0 14 5
Onion, brinjals Cotton Plantains Mango trees Coconut trees Tamarind trees Dry Samai Kambu Cholam Horsegram Groundnuts Cotton	··-{ ···	10 7 9 12 12 12 12 12 12 12 12 12 12	3 3 4 4 4 4 4 4 4 4 4 4 4 4 4 4 4 4 4 4	8 3 3 9 9 0 5 0 0 5 5 5 5 5 5 5 5 5 5 5 5 5 5	Cholam		3 1 2 1 2 2 1 2 1 2 1 1 0 1 0	1 4 0 0 14 5 1 4 0 0 11 5 0 14 5
Onion, brinjals Cotton Plantains Mango trees Coconut trees Tamarind trees Dry Samai Kambu Cholam Horsegram Groundnuts	{ ?ilamalar	10 7 9 12 12 12 12 12 12 12 12	3 3 4 4 4 4 4 4 4 4 4 4 4 4 4 4 4 4 4 4	8 3 3 9 9 0 5 0 0 5 5 5 5 5 5 5 5 5 5 5 5 5 5	Cholam		3 1 2 1 2 1 2 1 2 1 1 0 1 0 1 0	1 4 0 0 14 5 1 4 0 0 11 5 0 14 5
Onion, brinjals Cotton Plantains Mango trees Coconut trees Tamarind trees Dry Samai Kambu Cholam Horsegram Groundnuts Cotton Castor seeds	:{ :	10 7 9 12 12 12 12 12 12 12 12 12 12 12 12 13 21 21 21 21 21 21 21 21 21 21 21 21 21	3	8 3 3 9 9 5 0 0 5 5 5 5 5 5 5 5 5 5 5 5 5 5 5	Cholam		3 1 2 1 2 1 2 1 2 1 2 1 1 0 1 0 7	1 4 0 0 14 5 1 4 0 0 11 5 0 14 5 0 18 5
Onion, brinjals Cotton Plantains Mango trees Coconut trees Tamarind trees Dry Samai Kambu Cholam Horsegram Groundnuts Cotton Castor seeds	··-{ ···	10 7 9 12 12 12 12 12 12 12 12 12 12	3 3 4 4 4 4 4 4 4 4 4 4 4 4 4 4 4 4 4 4	8 3 3 9 9 5 0 0 5 5 5 5 5 5 5 5 5 5 5 5 5 5 5	Cholam		3 1 2 1 2 2 1 2 2 1 2 2 1 2 1 2 1 2 1 2	1 4 0 0 14 5 1 4 0 0 11 5 0 14 5 0 18 5
Onion, brinjals Cotton Plantains Mango trees Coconut trees Tamarind trees Dry Samai Kambu Cholam Horsegram Groundnuts Cotton Castor seeds Wet Betels Garden	··-{ ··· ·· ·· ·· ·· ·· ·· ·· ·· ·· ·· ·· ·	10 7 9 12 12 12 12 12 12 12 12 12 15 50	3	8 3 3 9 0 0 5 5 5 5 5 5 5 5 5 5 5 5 5 5 5 5 5	Cholam		3 \frac{1}{2}	1 4 0 0 14 5 1 4 0 0 11 5 0 14 5
Onion, brinjals Cotton Plantains Mango trees Coconut trees Tamarind trees Samai Kambu Cholam Horsegram Groundnuts Cotton Castor seeds Wet— Betels Garden— Ragi, cholam	··-{ ··- Silamalar	10 7 9 12 12 12 12 12 12 12 12 15 7	3	8 3 3 9 9 0 0 5 5 5 5 5 5 5 5 5 5 5 5 5 5 5 5	Cholam		3 1 2 1 2 1 2 1 2 1 2 1 1 0 1 0 1 0 7 1 2 7 . 2 1 1 1 2 1 1 1 2 1 1 1 2 1 1 1 2 1 1 1 2 1 1 1 2 1	1 4 0 0 14 5 1 4 0 0 11 5 0 14 5
Onion, brinjals Cotton Plantains Mango trees Coconut trees Tamarind trees Dry Samai Kambu Cholam Horsegram Groundnuts Cotton Castor seeds Wet Betels Garden Ragi, cholam Tobacco	{	10 7 9 12 12 12 12 12 12 12 12 12 12 12 12 13 21 21 21 21 21 21 21 21 21 21 21 21 21	3	8 3 3 9 9 0 0 5 5 5 5 5 5 5 5 5 5 5 5 5 5 5 5	Cholam	Pottipuran	3 1 2 1 2 2 1 2 2 1 2 2 1 2 1 2 1 2 1 2	1 4 0 0 14 5 1 4 0 0 11 5 0 14 5
Onion, brinjals Cotton Plantains Mango trees Coconut trees Tamarind trees Dry— Samai Kambu Cholam Horsegram Groundnuts Cotton Castor seeds Wet— Betels Garden— Ragi, cholam Tobacco Chillies	··-{ ··- Silamalar	10 7 9 12 12 12 12 12 12 12 12 12 12 12 12 12	3	8 3 3 9 9 0 0 5 5 5 5 5 5 5 5 5 5 5 5 5 5 5 5	Cholam		3 1 2 1 2 2 1 2 2 1 2 2 1 2 1 2 1 2 1 2	1 4 0 0 14 5 1 4 0 0 11 5 0 14 5
Onion, brinjals Cotton Plantains Mango trees Coconut trees Tamarind trees Dry— Samai Kambu Cholam Horsegram Groundnuts Cotton Castor seeds Wet— Betels Garden— Ragi, cholam Tobacco Chillies Roots	{	10 7 9 12 12 12 12 12 12 12 12 12 12 12 12 13 21 21 21 21 21 21 21 21 21 21 21 21 21	3	8 3 3 9 9 0 0 5 5 5 5 5 5 5 5 5 5 5 5 5 5 5 5	Cholam	Pottipuran	3 1 1 2 2 1 2 2 1 2 2 1 2 1 2 1 2 1 2 1	1 4 0 0 14 5 1 4 0 0 11 5 0 14 5
Onion, brinjals Cotton Plantains Mango trees Coconut trees Tamarind trees Dry— Samai Kambu Cholam Horsegram Groundnuts Cotton Castor seeds Wet— Betels Garden— Ragi, cholam Tobacco Chillies	:{ ::- ::- ::- ::- ::- ::- ::- ::- ::-	10 7 9 12 12 12 12 12 12 12 12 12 12 10 10	3	8 3 3 9 9 0 0 5 5 5 5 5 5 5 5 5 5 5 5 5 5 5 5	Cholam	 	3 1 1 2 2 1 2 2 1 2 2 1 2 2 1 2 2 1 2 2 2 1 2	1 4 0 0 14 5 1 4 0 0 11 5 0 14 5 1 4 0 0 14 5 0
Onion, brinjals Cotton Plantains Mango trees Coconut trees Tamarind trees Dry Samai Kambu Cholam Horsegram Groundnuts Cotton Castor seeds Wet Betels Garden Ragi, cholam Tobacco Chillies Roots Onion, brinjals	:{ :	10 7 9 12 12 12 12 12 12 12 12 12 12 10 10 10	3	8 3 3 9 9 0 0 5 5 5 5 5 5 5 5 5 5 5 5 5 5 5 5	Cholam	Pottipuran	3 1 1 1 2 2 1 1 2 2 1 1 1 2 2 2 1 1 1 2 2 2 2 2 3 1 1 1 1	1 4 0 0 14 5 1 4 0 0 11 5 0 14 5
Onion, brinjals Cotton Plantains Mango trees Coconut trees Tamarind trees Tamarind trees Samai Kambu Cholam Groundnuts Cotton Castor seeds Wet— Betels Garden— Ragi, cholam Tobacco Chillies Roots Onion, brinjals Cardamoms	{ { { { } } } R	10 7 9 12 12 12 12 12 12 12 12 12 10 10 10 10 10 s. 3	3	8 3 3 9 9 0 0 5 5 5 5 5 5 5 5 5 5 5 5 5 5 5 5	Cholam	 	3 1 1 2 2 1 2 2 1 2 2 1 2 2 1 2 2 1 2 2 2 1 2	1 4 0 0 14 5 1 4 0 0 11 5 0 14 5 0 3 9 8 3 9 8 3 9 8 2 8 3 4 5 0 3 9 8 3 9 8 2 8 3 4 5 0 0 14 5 0 14 5

Names of st	ro pa.		Rate in fanams per kuli. (Kuli: 59 cents.)	Rate ;		Names of c	rops.	Rate fanama per kuli. (Kuli: 59 cents.)	Rato per acre.
	Pottipu	ram	cont.			i	Uppuko#a	ricont.	
Wet-	- 041/24	7 (0)76	~~·	2 .5. ▲.	P.	Dry-cont.			RS. A. P .
Paddy		٠. ٢	6	2 2	8 6	Horsegram		$\begin{cases} 1\\3 \end{cases}$	0 5 9 1 1 3
Garden-		1	7	z	3	Tiotegiam	••	31	1 4 0
Ragi, cholam			7	2 8		Groundnuts	••	3 1	1 4 0
Tobacco	••	• •	12 10	4 6		Cotton		-{ 3 3±	1 1 3 1 4 0
Chillies Roots	••	• •	10	3 8	8	Wet		•	
Onion, brinjals			10	3 9 2 8				∫ 5	1 12 10
Cotton Gova trees	••	• •	7 10	3 8		D. dd-		7 9	283 339
Tamarind trees			ĩž	4 8	5 0	Paddy	••	101	3 12 7
•	Sank	araput	Acr #20					12 15	4 5 0 5 6 3
D _r y	Danie	шириг	um.			Plantains		12	4 5 0
Samai		₹	2 24	0 11 0 14		Betels Sugarcane	••	50 12	17 15 0 4 5 0
		}	21	0 11		•	••	12	4 5 V
Cholam	••	٠ ١	21	0 14		Garden— Ragi, cholam		7	283
Horsegram	••	• •	2 21	0 11 0 14	-	Tobacco	•••••	12	4 5 0
Redgram Cotton	• •		$\frac{5}{2}$	Ŏ 14		Chillies	••	10	3 9 8
Garden-			_			Roots Onion, brinjals	•• ••	10 10	3 9 8 3 9 8
Ragi, cholam	• •	• •	7	2 8 4 5		Cotton		7	283
Tobacco Chillies	• •	• •	12 10	3 9		Plantains Flower garden	••	12 10	4 5 0 3 9 8
Roots		••	10	3 9	8	Mango trees	••	10	450
Onion, brinjals		• •	10 7	3 9 2 8	8	Coconut trees		12	4 5 0
Cotton Gova trees	• •	• •	7	2 8		Tamarind trees	••	12	4 5 0
Tamarind trees		• •	12	4 5	0		Kodang	zipatti.	
	Gu	zzanu	•			Dry—			
Dry	-	_				Šamai		31	1 4 0
Samai		{	1 1 2	0 8 0 11		Cholam Horsegram	••	3 1 31	1 4 0 1 4 0'
Chalem		} .	14	0 8		Groundnuts	•• ••	31	1 4 0
Cholam	• •	· [2	0 11		Bengalgram	••	31	1 4 0
Ho segram	• •	··∤	1 1 2	0 8 0 11		Coriander Cotton	••	3 <u>↓</u> 3 <u>↓</u>	1 4 0.
Wet		_		•	=	Wet-			
		(6 9	2 2 3 3		1100		r 9	3 3 9
Paddy		∤	12	4 5	0	Paddy] 12	4 5 0
•		- 1	15	5 6				15 18	5 6 3 6 7 6
Plantains	••	٠. ر	18 12	6 7 4 5	_	Plantains		12	4 5 0
Betels		••	50	17 15	0	Betels Sugarcane	••	50 12	17 15 0
Sugarcane	• •	• •	12	4 5	0	_	••	12	4 5 0
Garden— Ragi, cholam	••	• •	7	2 8		Garden— Ragi, cholam		7	283
Tobacco		• •	12	4 5		Tobacco		12	4 5 0
Chillies Roots	• •	• •	10 10	3 9 3 9		Chillies Roots	••	10 10	3 9 8 3 9 8
Onion, brinjala		••	10	3 9	8	Onion, brinjals		10	398
Cotton Plantains	••	••	7 12	2 8 4 5		Cotton	••	7	283
Flower garden	::	••	12	4. 5		Planteins Mango trees	•• ••	12 12	4 5 0 4 5 0
Mango trees		••	12 12	4 5		Coconut trees		12	4 5 0
Coconut trees Gova trees	••	••	12	4 5 4 5		Gova trees Tamarind trees	••	10 12	3 9 8 4 5 0
Tamarind trees		••	12	4 5		Townsting of GON	••	12	4 5 0
	Um	oukotta	ni.				Agam	alai.	
Dry-	- PI					Dry— Cholom		10 - A C C	
		r	1	0 5		Cholam Thinai	•• ••	Re. 0-8-0 Re. 0-8-0	0 13 7 0 13 7
Samai	•••	⋯⊀	21						
		``}	3≟ 3	1 4 1 1		W-+_			0.10
Samai Kambu	•••	··{ ··{	3 j	1 1 1 4	3	Wet— Paddy	••	12	
		} }	3 3 1	1 1 1 4 0 5	3 0 9	Paddy	••	12	4 5 0
		} }	3 3 1 2 2	1 1 1 4 0 5 0 11 0 14	3 9 5 5		•• ••	1 2 8	
Kambu	••	: \ . : \	3 3 1 2	1 1 1 4 0 5 0 11	3 9 5 5 3	Paddy Garden—			4 5 0

QUESTION No. 3.

Statement showing the number of Tanks and other Water sources in the villages of the Bodinayakanur Zamindari.

Serial	Name of village	•	Name of Tank and Anicut	·•	Name of Water-source.
I	Bodinayakkanur	• •	1. Vangaruswami Tank and Anio	2t	Vangaruswami Tank Chan, nel,
			2. Sankarappa Naicken Tank		Do,
			3. Puthukulam Tank and Anicut	••	Sinnar.
			4. Marimoor Tank and Anicut	••	Do,
			5. Sinna Ottu Kanmoi	••	
			6. Peria Ottu Kanmoi	••	
			Nos. 5 & 6 under Kudimaramat.		
m	Melachokkanathapur	am	Sankarappa Naicken Tank	••	l. Kottagudi Ar.
- -					2. Koovalinga Ar.
					Muthukombai Sinnar.
III	Meenakshipuram	• •	1. Dhasu Chetti Kulam	••	Vangaruswami Tank Chan- nel.
			2. Chetti Kulam.		•
			Nos. 1 & 2 under Kudimaramat.		
IV	Ammapatti		 Meenakahi Ammal Tank 	••	Kottagudi River.
			2. Vyraya Goundan kulam		Sutha Gangai River,
			3. Kavandan kulam	••	Do.
			Nos. 1 to 3 under Kudimaramat.		
v	Pottipuram		Eranan kulam (Kudimaramat	••	
VI	Guzzanur		Suruli Ar and Anicut		Suruli Ar. Channel,
VΙΙ	Uppukkottai	• •	Do	••	Do.
VIII	Kodangipatti		I. Sippilicheri Kanmoi	••	Kottagudi river.
			2. Ottukkanmoi	••	Do.
			3. Kanagan kulam	••	Do.
			4. Sirukkulam	••	Do.
			Nos. 3 & 4 under Kudimaramat.		

Statement showing the amount of expenditure incurred by the Proprietor on the majutenance of Tanks and Water sources in the villages of the Bodinakandnr Zamindari.

Serial	F	Period,		Tank Anjeut of Bodinayakanur village. Total expenditure towards repairs for the Uppukkottai Suruli Ar. Anjeut. Total expenditure incurred towards repairs for the Guzzanur Suruli Ar. Anjeut.	Amount.					
number.					Bø,	A,	P,			
1	1925	••	• •	Total expenditure incurred towards repairs for the Vangarusami Tank Anjout of Bodinayakanur village.	1,225	0	0			
2	1925 to	1928	• •	Total expenditure towards repairs for the Uppukkottai Suruli Ar. Anicut.	6,300	12	9			
3	1925 to	1936	••	Total expenditure incurred towards repairs for the Guzzanur Suruli Ar. Anicut.	1,559	14	0			
4	1934 to	1935	• •	Total amount of expenditure incurred towards repairs for the Vangarusami Tank of Bodinayakkanur village.	4,600	0	0			
				Total	13,685	10	9			

QUESTION No. 4.

Statement showing the assignment of waste and Ekasal lands in the villages of the Bodinayakanur Zamindari from faslis 1334 to 1346.

	Dry.		; Garden,		Wet.	Total of dry, garden and wet.
Scriel number and names of villages.	Exten	t.	Extent.		Extent.	Extent.
	Kulis.	Acres.	Kulis,	Acres.	Kulis. Acres.	Kulis. Acres.
	RS. A. P.		RS. A. [P.		ES. A. P.	RS. A. P.
1 Bodinayakkanur 2 M. lachokkanathapuram 3 M.cunakhipuram 4 Silamalai 5 Ammapatti 6 Rai-Ingapuram 7 Potripuram 8 Sankarapuram 9 Guzzanur 10 Uppukkottai 11 Kodangipatti 12 Agamalai	1,109 9 8 430 3 1 41 14 2 584 15 2 25 3 0 390 3 3 226 4 0 48 12 2 226 9 0 7 3 3 67 6 2	654'34 253 82 24'20 345'13 14'86 230'24 133'49 28'77 133'67 4'27 39'77	483 8 1 166 9 1 8 15 0 5 12 2 5 14 3 8 1 3 2 6 0 5 10 0 2 12 0 541 4 0	285·27 98·28 2·32 8·40 3·49 4·49 1·40 3·32 1·61 819·84	32 15 1 19 9 10 0 5 4 6 12 0 3 5 11 9 3 6 19 15 2 5 8 16 3 0 9 7 0 10 0 0 0 2 12 11 1 1 1 1 1 1 1 1 1 1	38 806 6 2 857.78 36 49 4 8 28.76 588 14 2 847.45 57 87 11 2 22.28 35 407 12 1 240.58 48 12 2 28.77 37 11 2 1 240.58 48 12 1 240.58 48 12 3 24.77 3 245 7 0 144-80 3 7 96
	8,158 5 2	1,862.66	1,225 18 2	728 22	116 1 1 684	6 4,500 4 1 2,664'24

NOTE.—The account of the Zamin is on the basis of kull.

1 kuli - 59 Cente.

QUESTION No. 5.

Statement showing the accounts which are kept for Revenue Administration in the villages of the Bodinayakanur Zamindari.

- 1. Adangal account.
- 2. Inavali account.
- 3. No. 12 account showing the total beriz of each village.
- 4. Land attachment register under the Estates Land Act.
- 5. Summary Suit Register.
- 6. Collection Register (Demand, Collection and Balance).
- 7. Shroff Chitta, showing the daily receipts and disbursements.
- 8. Register showing the transfer of registry.
- 9. Land Assignment Register.

QUESTION No. 6.

Statement showing the Demand and Collection on each village of Bodinayakanur Zamindari.

		Bo	dinay	akan	ur Za	mindari.		
Serial number an	d name	of vil	lage.			Fasli.	Demand.	Collection.
							RS. A. P.	es, A. P.
l Bodinayakkanur	• •		• •	• •	• •	1337	18,596 12 8	15,140 2 11
						1338	18,914 9 6	13,130 13 11
						1339	19,709 14 5	11,173 12 8
						1340	19,735 8 3	14,095 9 2
						1341	19,051 10 2	10,220 7 8
						1342	19,692 13 8	13,356 1 10
						1343	19,598 6 9	13,859 1 8
						1344	19,443 2 4	14,159 6 8
						1345	20,424 10 3	13,959 12 9
						1346	20,769 15 4	1,884 10 2
2 Melachokkanathapuram						1337	8,084 13 11	6,628 5 8
_						1338	8,328 14 6	6,145 15 3
						1339	9,477 0 2	4,883 9 6
,						1340	7,893 4 10	5,172 4 6
						1341	7,854 10 6	5,129 7 3
						1342	7,226 15 5	5,302 0 1
						1343	7,763 15 7	5,030 6 11
						1344	7,646 3 10	5,287 9 2
						1345	7,629 9 8	5,114 9 8
						1346	2,762 0 10	165 14 1
3 Meenakshuram		• •				1337	3,909 2 9	3,233 3 2
						1338	3,922 2 3	3,076 0 7
						1339	3,979 5 9	2,354 1 1
						1340	4,210 12 10	2,894 9 11
						1341	4,076 15 0	2,840 8 10
						1342	3,955 10 8	2,485 4 3
						1343	3,615 11 2	2,728 13 9
						1344	3,547 13 10	2,820 8 8
						1345	3,646 7 10	2,334 11 1
						1346	3,676 14 4	43 1 5
4 Silamalai		••				1337	5,997 14 7	4,490 15 11
						1338	6,307 9 2	3,826 9 5
						1339	6,122 7 4	3,691 9 11
						1340	5,671 2 0	2,519 13 10
						1341	5,178 13 3	2,051 11 6
						1342	4,939 8 5	3,576 13 9
						1343	4,821 11 2	3,751 10 11
						1344	4,804 11 6	3,743 5 1
						1345	5,473 0 6	3,509 7 0
						1346	5,543 0 9	
5 Ammapatti						1337	7,454 8 6	6,213 7 8
• •						1338	7,529 8 1	5,755 5 9
						1339	7,607 7 3	5,125 11 3
						1340	7,566 3 5	4,261 3 11
•						1341	7,453 0 0	4,574 5 7
						1342	7,351 14 4	4,826 6 2
						1343	6,929 13 3	5,490 5 7
77 O P 177							•	

			_	Zamin
Serial number and n	ame of village.	Fasli. D	emad.	Collection.
5 Ammapatti—cont.		ns.	A. P.	RS. A. P.
		1344 7,52	8 2 2	5,664 12 4
		1345 7,42	0 3 5	5,514 2 3
		-	19 10 10	611 7 1
6 Rasingapuram	• • • • • • • • • • • • • • • • • • • •	1337 6,41		4,873 1 2
			9 15 10	3,723 11 1
		1339 6,43		3,648 14 11
		1340 6,35 1341 6,18		2,812 4 5
		1342 5,96		3,803 9 2 4,029 13 7
			4 14 9	4,865 11 1
	. •	1344 5,86		4,636 6 9
		1345 5,98		3,978 7 9
		1346 5,88	1 8 9	223 1 1
7 Pottipuram		1337 4,91	6 9 4	4,193 14 1
		1338 4,91	9 0 9	4,109 14 6
		1339 4,92		2,947 9 10
		1340 4,69		3,442 5 7
			9 15 7	3,441 12 4
2		=	7 15 10	3,871 0 5
		-, -	5 14 7 0 13 7	3,850 12 8
*.			5 14 8	4,106 13 8 3,420 12 8
		•	987	3,420 12 8 95 4 7
8 Sankarapuram		•	94 8 0	2,165 3 2
· · · · · · · · · · · · · · · · · · ·		•	80 13 11	1,714 0 8
•			7 15 4	2,115 14 6
			195	2,677 7 8
			9 5 5	2,066 7 11
		1342 2,78		2,587 12 9
		1343 2,77		2,526 8 11
		1344 2,78		2,334 7 3
		1345 2,82 1346 2,86		2,271 13 11
9 Guzzanur		1346 2,86 1337 4,09		119 2 8 3,086 4 0
		•	21 11 2	3,086 4 0 3,012 12 11
		•	73 6 8	2,674 0 6
			8 8 7	2,952 13 7
			6 4 2	2,751 13 9
			4 9 5	3,019 1 10
			2 7 8	3,176 4 6
			79 15 10	3 ,324 9 7
			5 6 10	3,187 0 10
10 Uppukkottai			7 11 9	1,673 1 7
to opposition	•. •• •• ••		37 6 5 72 11 7	5,161 6 3
		1339 5,58		4,607 12 3 3,982 3 11
		· ·	22 12 8	4,598 8 1
		•	21 0 3	4,239 15 9
			8 2 8	3,909 0 9
			1 2 3	4,286 3 4
		1344 5,43	0 5 7	4,188 0 3
			1 1 4	3,958 6 8
11 Wadawsimatti			3 13 4	124 14 11
11 Kodangipatti	•• •• •• ••		9 3 7	9,017 6 8
			6 13 10	8,794 4 6
		•	5 10 7	7,614 6 11
			5 12 2 9 15 10	8,934 10 5 8,930 8 5
		•	7 12 3	8,770 2 11
		•	5 12 6	8,762 13 7
		•	6 2 0	8,376 0 5
		-	8 14 2	7,647 10 2
		1346 10,29	5 6 10	355 14 5

	Serial n	umber	and ne	me of	village	•		Fasli.	Demand.	Collection.
									RS. A. P.	RS. A. P.
12 Agamalai		• •			• •			1337	1,464 15 3	888 6 11
								1338	1,476 4 1	944 2 5
								1339	1,513 2 3	853 11 4
								1340	1,771 10 0	966 1 2
								1341	1,719 14 10	250 15 3
								1342	1,898 10 10	935 8 1
								13 43	1,885 6 8	1,201 12 11
							••	1344	4,267 0 9	1,512 13 6
								1345	3,592 9 3	1,648 11 5
								1346	4,059 7 2	116 7 1

QUESTION No. 9.

Statement showing the rates of forest fees which are in force in Bodinayakkanur Zamindari.

		rtioulars	-	каниг	Zamı	Ra	a. ite p adlo	er ad.	R Ca	ate p artio	er ad.
			•			RS		A. P.		A,	P,
Road Metal (##)	லிக்கஸ்)								0	5	6
Building materi	கி (அரவே	ಕ್ಷಕಳು)			••				0	6	6
Do.	(கல்தி	₩ (9)			• •				0	8	6
Do.	(வரிக்க	&)	٠.	• •					0	13	0
Bamboos (தப்பை	٠. (د		• •						4	8	0
Bamboos .						0	6	0			
Fire wood .									3	0	0
Do. per r	nale	• •				0	0	6			
	emale					0	0	3			
Logs. Vasambu	nari .								14	0	0
Do. Kongu (12	0	0
Do. Ordinary		•							8	0	0
Thorns, ordinar					••				1	8	0
Do, Karau (••	• • •	0	2	0	•	•	•
Do. Handai				• • • • • • • • • • • • • • • • • • • •		0	3	0	-		
Manure leaves,			• • •	• • • • • • • • • • • • • • • • • • • •	• • • • • • • • • • • • • • • • • • • •	•		•	1	8	0
Do.	Kolunji	•	•••	•••					1	12	0
Do. Do.	Avarai				• •		••		3	0	0
Do.	Pungu	• •	••	••	••		•••		_	8	_
- ·	Vellai pu		• •	••	••		••		3 2	0	0
Do,	_		••	••	••		• •		2	U	U
Varichu (cuffes)		••	• • • • • • • • • • • • • • • • • • • •			0	4	0			
Pothakkallipatt					am)	U	4	0			
	Minor Fo	rest Pro	duce.								
சம்பை						o	1	0			
பூரைமார்				• •		0	2	0			
ടൺണിവെധിക്കും						. 0	1	0			
அளிஞ்சிமார்		<i>.</i>				0	2	0	•	•	
புச்சைக்கோண்டு						. 0	2	'O		•	
கருங்கொடி						0	2	0			
பூலாக்கிறங்கு						0	2	0		•••	
புழுக்கைப்பட்டை	••					^	2	0		••	
நன் <i>ஞ</i> ரிவேர்	•••					^	2	0			
நக்குள்கள் கொடுவலி வேர்	••					^	2	0		••	
கல்பாசம்	••		-			•	2	0		••	
		•				^	2	0		••	
ூபப்புடல் காய்ந்த கோரை	••		• •		•	_	4	0		••	
	• •		• •	••	••		4	•		••	
வைம்புரி நார் கர்ட்டுப்பலாக்காய்	••	••	•	••	•	_	3	0		••	
தோட்டுப்பலாக சாய் வேழ்பாடம்பட்டை	• •		•		• •	_	4	0		••	
	• •		•		• • •		2			••	
இனாக்காய்	ه د ان جرم شو				• •	_	0	0 6		••	
கண்டக்காய், முன்			•		••			-		• •	
கானல் வாழை	••			••	• ••		1	0		••	
காட்டு எலம்	••		•	••	• ••	. 0	8	0		••	
காட்டு மாங்காய்	* *		•		• •	_	3	0		••	
போதைப்புல்	••		•		•	_	1	0		• •	
சுருவல்லி	••	•• •	•	••	•		4	0		- •	
-നയിക്ക് ∙ ∙ ∙ ∙ ∙ ∙ •	• •	•• •	•	••		0	1	^		••	

QUESTION No. 10.

Statement showing the extent of Pannai lands in the villages of the Bodinayakanur Zamindari.

•				D	Ŋ.			G	arde	n.			Wo	t				nt of
Berial number and of village.	l nan	ne#		Kx	ten	L		E	cte mi			E	tten	L	ту,		cten	and Wet.
OI ATTIMES.			Kul	iz,		Acres.	Kul	ie.		Acres.	K	Щe,	,	Acres.	Ku	Щø.		Acres.
1 Bodinayakkanur			1,748	0	2	1,081.84	248	4	2	146-49	901	. 8	0	631*70	2,897	8	0	1,709.58
2 Silamalai.			50	10	1	20.88					82	7	8	19-16	88	2	0	49 04
8 Pottipuram .			869	8	3	217.85	•				119	6	1	65.18	488	10	0	282.95
4 Guzzanur		•••				••	•		15	0.22	0	14	1	0.2	1	13	1	1.08
5 Uppukkettai			8		1	2.11					2	9	8	1.54	6	8	0	3.67
6 Kodangipatti .			216	12	2	127:89	17	5	8	10.24	34	4	1	20.22	268	6	2	168'85
7 Agamalai .		••	•			••	5	0	2	2.07	••			••	5	0	2	2.97
T	otal		2,388	4	1	1,409.07	271	9	8	160.25	1,000	13	1	638-27	8,750	11	1	2,207:59

Note.--The account of the Zamin is on the basis of Kuii. 1 kuli = 59 cents.

P. T. DEVAR,
Diwan.

Memorandum by M.R.Ry. N. PL. Vr. Muthiah Chetti Avargal, Proprietor of Chatrapatti, Palani taluk, dated 31st December 1937.

1. There is no Varapathu land in the whole of Chatrapatti village which originally formed part of the Mitta known as Velur Mitta consisting of 8 villages but has since been out off under a partition and has been separately assessed to peish cist.

There is no crop-war assessment prevailing in the village. The lands have been classified as nanja and punja and poramboke and the nanja lands have been further classified according to the quality of the soil and the facilities for irrigation into two kinds and have been assessed accordingly at the rates of 10 Panams and 12½ Panams per Kuli. The Punja lands have been classified into 7 different categories according to the soil and they have been assessed at rates varying from one Panam to 7 Panams per Kuli. This kind of classification and assessment seems to have been adopted in or about the year 1802 known as the Fisal Fasli. 1 Panam equals Rs. 0-3-4 and one Kuli equals 60 cents.

- 2. No customary levies are made or collected from the tenants by the proprietor.
- 3. There is only one tank known as the Karungulam tank and it forms the sole source of supply for the whole of nanja lands situate in the Chatrapatti village. The undersigned is not aware of the repairs effected by the previous proprietors as he is not in possession of antecedent records of the Zamindary. But after his purchase, the undersigned has in 1936-37 spent about Rs. 2,928-3-4 in effecting improvements to the tank such as excavation, building of the kalingula and the irrigation sluices, strengthening the tank bund, etc.

As regards the extent of tank bed, it is not possible now to say as to what was the original extent of the tank bed. It so happens that while the tank water irrigates only the lands of the Chatrapatti village and the tank bund is situate wholly within the recognized limits of the Chatrapatti village, the water spread area appears to be within the limits of the adjoining village of Pudukotah which after the partition in the original Zamin family went over to different hands. It further also appears that the capacity of the tank has been diminished by unauthorized assignments for cultivation by the previous proprietors of Pudukotah. About 300 kulis have been so unauthorizedly assigned for cultivation between 1926 to 1930. But only a small extent alone is attempted to be cultivated. Steps are now, being taken for restoring the tank to its original capacity.

- 4. Nil.
- 5. There is an Olugu known as Paimash Olugu showing the several paimash numbers, their extent and the rates of assessment with reference to the revenue administration, the following accounts are being maintained:—
 - (a) Inavali.
 - (b) Rokkavarasu.
 - (c) Thandal.
 - (d) Trusal namas.
 - (e) Duplicate receipt books.
 - (f) Account showing the Annual Demand, Collection and Baiance.
- (g) Accounts with reference to proceedings taken in Revenue Courts for recovery of rent.
- 6. The total demand for the Chatrapatti village is Rs. 3,843 and cesses to be collected under the Local Boards Act come to about Rs. 183. The average annual collection for each fashi will be about Rs. 30,300. There will always be a balance of about Rs. 500 to 700 unrealized or unrealizable for various reasons. The peish cist payable to the Government including the cesses is Rs. 2,090-8-4.
 - 7. I have no information.
- 8. There are about 212 kulis of land which are free of assessment, they having been in ancient times constituted as either service inams for the several village officers or devadayam inams for support of the local deity and its priest, etc.
- 9. Chatrapatti village does not own anything in the nature of a forest, reserved or unreserved.

10. No.

N. PL. VB. MUTHAIAH CHETTI,

11. No.

Proprietor.

Memorandum by M.R.Ry. Rao Sahib A. Ramanujachariar Avargal, B.A., Diwan, Ettiyapuram, dated 4th January 1938.

Etaiyapuram Zemindary.—Etaiyapuram is one of the earliest of Palayams in Southern India. Its antiquity is established beyond doubt. The forefathers of the present zemindar who is the fortieth in the land have been great warriors. In Orme's History of Hindustan, there is reference on pages 237, 294, 420, 561 and 705 as to the part played by them in the Military activities of the British in the years 1756-57. In the Panchalankuruchi war in 1801-1802, the kind of assistance given by them to the Birtish is widely known to all.

The present town of Etaiyapuram was constructed in the year 1567. The zemindar through his own military adventures went on acquiring village after village from adjacent Polygars. In the year 1802 when the permanent settlement of the Estate was made 106 villages were found to have been in his occupation and enjoyment. In recognition of the services rendered by the zemindar in the Panchalankuruchi rebellion, Government granted another 79 villages. Thus in all 185 villages details of which are given in the Malkeut Istmirar Deed of Permanent Property to the zemindar of Etaiyapuram constituted the zamindary proper.

Later other villages were acquired from time to time by the Estate mostly by thrifty savings from the estate funds. The Estate as now constituted has villages in three districts, Tinnevelly, Ramnad and Madura and the total number ir each is 328, 47 and 15 respectively.

The Honorable Mr. Forbes in his speech in introducing the original Estate Land Act of 1908 has made the following observation:—

"The Ancient zemindars are being displaced by new men who have no traditional connection with the soil and whose action will be guided solely by commercial or selfish motives and who will strain the Law to its utmost limits."

Whatever may be said of other zemindaris in the Presidency so far as Etaiyapuram is concerned, the observation of the Honorable Member is not applicable in whole or even in part. On the other hand, the zemin which is an Impartible Estate has retained its best traditions even uptodate.

A. RAMANUJACHARIYAR,

Diwan.

Memoarndum by M.R.Ry. Rao Sahib A. Ramanujachariar Avargal, B.A., Diwan, Ettiyapuram, dated Camp Kunukkusalai, 22nd January 1938.

ETTAIYAPURAM ZAMINDARI.

Vallanadi Sub-division in the Madura District.

Dry rates vary from Rs. 0-5-9 to Rs. 3-9-4. Wet rates from Rs. 2-2-4 to Rs. 4-8-0 and Garden rates from Rs. 1-4-0 to Rs. 4-4-9.

When special crops such as plantains, sugarcane and tobacco are raised, an additional assessment at Rs. 1-7-0, 1-12-5 and 2-9-1 per acre or half of the taram assessment are levied according to the nature of soil and facilities for irrigation now prevailing.

No collection of rent is made in kind. The rates have been in force for a very long time.

A fee of Rs. 1-1-0 is levied on each case of transfer of registry of patta. No other special fees are collected.

There are 16 tanks in the subdivision, all rainfed. They are in fairly good condition except two, Seepalakottai and Thadicheri, which have breached and for which estimates have been sanctioned for the closure. The maramat staff maintained in the estate is looking after their maintenance. The average annual expenditure for their repairs amounts to Rs. 2,000 to Rs. 3,000.

No tankbed assignments.

Waste lands assigned since 1908 is 171.7 acres.

Village manual of accounts and taluk accounts X and XII are maintained.

Demand and collection-Separate statement attached.

No information is available as to the number of the pattadars who sublet their lands.

But the sub-lease fetch on dry lands Re. 1 to Rs. 5 per acre.

Wet lands Rs. 10 to Rs. 20 per acre and Garden lands Rs. 10 to Rs. 20.

No rent is collected on minor inam lands and there are no whole inams villages.

No reserved forests.

Unreserved lands-800 acres.

Quarrying allowed on the fees noted below :--

RS. A. P.

Rough stones .. 0-1-0 per cartload.

Cut stones .. 0-2-0 per cartload.

Private land-315 acres-all of old origin.

All villages have been surveyed by Government survey party

மதுரை ஜில்லாவில் **எட்டயபுரம் ஜமீனுக்கு பா**த்தியப்பட்ட **வள்ளல் நதி சப்-டி**விஷன் இலாகா கிராமங்களில் டிமா**ன்**டு, வசூல், லிபரம்.

								14:5:	35. 3).		
· -	சூ பவ்வு வாலி	ம் பெ	யரும்.		1937-ம்@ வேமீ 1 1346-ம் முடிய எர அரியர்ஸ் ம	டை 6 பச(றபட்	กับ คงใ - L	1347-ம் ப 1937-ம்டு ம்பர்மி வரை பெ டிமாண்டி	ஞ≀ 30∉ வத்	நவ் உ த	மொத்தம்.	1347-ம் பசலியி ல் 1937-ம்ஞ்ல நவ ம்பர்மீ 30 ட முடிய வசூல்
					ளு. ⊶	છા.	വെ.	⊕	<i>9</i> 1.	പെ.	65. ച . ചൈ.	ஞ. அ. பை.
								••				
1	த டைப்பட்டி.		• •		19,205	8	11	1,017	14	6	20,223 7 5	3,748 11 7
2	<i>செ</i> ப்பாலக்கோட்டை		• •		89,843	13	0	1,253	0	0	91,096 13 0	3,217 11 9
3	வேப்பம்பட்டி				11,006	15	9	309	1	2	11,316 0 11	1,428 1 5
4	பூமலேக்குண்டு			٠,	57,313	2	0	1,015	13	2	58,328 15 2	1,703 5 1
5	_				35,595	3	1	753	0	8	36,348 3 9	3,082 12 3
6	த ப்புக்குண்டு				4,356	6	4	273	9	1	4,629 15 5	1,218 6 2
7					7,023	7	ı	372	3	1	7,395 10 2	2,053 14 3
8	கொடுவிலார்பட் டி				35,623	11	5	997	8	3	36,621 3 8	4,305 1 4
9	கோலிந்தநகரம்				11,650	1	7	545	1	1	12,095 2 8	2,402 0 10
10	வ ள் ள ல்நதி				57,555	14	6	1,269	7	5	58,825 5 11	2,662 13 7
11	ம ரிக்குண்டு				6,844	1	4	455	8	10	7,299 10 2	1,855 2 11
12					5,847	9	0	174	14	3	6,022 7 3	162 10 1
13	ராஜதானி	٠.			13,063	15	10	422	9	1	13,486 8 11	774 8 11
14					5,171	9	1	356	9	10	5,528 2 11	720 11 2
15		••	• •	• •	11,518	5	3	443	7	8	11,961 12 11	2,034 4 9
	ஆக இ	மாத்	தம்		3,71,519	12	2	9,659	12	1	3,81,179 8 3	31,370 4 1

No. 84.

Sunnud I. Milkeut Istimirar of deed of permanent property granted by the Right Honorable Edward Lord Clive Baron Clive, of Walcot in the County of Salopand, Baron Plassy of the Kingdom of Ireland, Governor in Council of Fort St. George on the part of the Honorable the United Company of merchants of England trading to the East Indies, to Ettappah Naick, zemindar of Ettiapur.

It is known to the zemindars, talukdars, merasidars, ryots, and all cultivators of land in the Territories subject to the Government of Fort St. George that from the earliest until the present period of time, the public assessment of the land revenue, has never been fixed; but that according to the established practice of Asiatic Government, the assessment of land revenue has fluctuated without any fixed principles for the determination of the amount, and without any security to the zemindars or other persons for the continuance of a moderate land tax. On the contrary, frequent enquiries have been instituted by the ruling power, whether Hindu or Muhammadan, for the purpose of augmenting the assessment or the land revenue, and it has been customary to regulate such augmentations by the enquirers and opinions of the local officers appointed by the ruling power for the time being. In the attainment of an increased revenue on such foundations, it has been usual for the Government to deprive the zemindars and to appoint persons on its own account, to the management of the zemindars; thereby reserving to the ruling power the implied right and the actual exercise of the proprietary possession of all lands whatever. It is obvious that such a mode of administration must be injurious to the permanent prosperity of the country, by obstructing the progress of agriculture, population and wealth; and destructive to the comfort of individual persons by diminishing the security of personal freedom and of private property.

2. The British Government impressed with a deep sense of the injuries arising to the State and to its subjects from the operation of such principles, has resolved to remove from its administration so fruitful a source of uncertainty and disquietude; to grant to zamindars and other landholders, their heirs and successors a permanent property in their land in all time to come; to fix for ever a moderate assessment of public revenue on such lands, which shall never be liable to change under any circumstances; to institute Courts of Judicature for the protection of these valuable rights: and to secure to every description of its native subjects under the operation of fixed and defined laws, the free exercise of the religious institutions and domestic usages of their ancestors.

- 3. In conformity to these principles the assessment of your zemindary has been fixed from the commencement of fasli 1212 at the annual sum of star Pagodas (19041) nineteen thousand and forty-one, which said sum of star Pagodas (19,041 nineteen thousand and forty one shall be fixed and is hereby accordingly declared by this Sunnud to be the permanent annual Jammah of your Zemindary payable in the current coin of the province in fixed monthly instalments agreeably to the separate kistubandy signed by you.
- 4. This permanent assessment of the land tax on your zemindary is exclusive of the revenue derived from the manufacture and sale of salt and saltpetre; exclusive of the Sayer or duties of every description whether by sea or land, the entire administration of which the Government reserves to itself. Exclusive of the Abkari or tax on the sale of spirituous liquors and intoxicating drugs; exclusive of excise which is or may be levied on commodities or articles of consumption; exclusive of all taxes, personal and professional, as well as of those from markets, fairs and bazars; exclusive of Lakhery-lands (lands exempt from the payment of public revenue) and of all other alienated lands paying a small quit rent (which quit-rent unchangeable by you is included in the assets of your zemindary) and exclusive of all lands and Russooms heretofore appropriated to the support of Police establishments. The Government reserves to itself the entire exercise of its discretion in continuing or abolishing temporarily or permanently, the articles of revenue included according to the custom and practice of the country under the several heads above stated.
- 5. You shall regularly pay in all seasons the amount of permanent assessment above fixed. The remissions which have occasionally been granted according to the custom of the country on account of drought, inundations, or other calamity of the season, shall now cease and never be revived, and if (which God forbid) you shall fail to discharge your engagements, your zemindary and your personal peoperty shall be answerable for the consequence of such failure.
- 6. In this event, your personal property will be liable to attachment in the first instance; and your lands will ultimately be liable to be sold and transferred from you for ever for the payments of the public revenue. But under the moderate terms of the assessment on your zemindary this event can never happen except in consequence of your own default; for the Court of Judicature will protect you against such an injury, unless warranted by your failure.
- 7. You shall be at free liberty to transfer without the previous consent of Government or of any other authority to whomever you may think proper, either by sale, gift, or otherwise, your proprietary right in the whole or in any part of your zemindary; such transfers of your land shall be valid and recognized by the courts and officers of Government provided they shall not be repugnant to the Mahomedan or the Hindu laws or to the regulation of the British Government; but unless such sale, gift or transfer shall have been regularly registered at the office of the Collector, and unless the public assessment shall have been previously determined and fixed on such separated portions of your estate by the Collector, such sale, gift or transfer shall be of no legal force or effect, nor shall such transaction exonerate you from the payment of any part of the public land tax assessed on your entire zemindary previously to such transfer; but your whole zemindary shall continue to be answerable for the total land tax in the same manner as if no such transaction had occurred.
- 8. In the event of sale of any part of your zemindary for the liquidation for arrears of the assessment; or in satisfaction of the decree of a Court of Judicature or in the event of the transfer of any part of your zemindary by gift, sale, or otherwise, you shall furnish the Collector with true and correct accounts of your entire zemindary and of the portion of your Zamindary to be so separated for a period of not less than three years preceding such sale or transfer, in order that the due proportion of the public revenue may be fixed thereon. The assessment to be settled on the separated parts of your lands shall always bear the same proportion to the actual produce of the separated portion as the total permanent Jammah on your zemindary bears to the actual produce of the whole zemindary. So that if the accounts to be furnished by you should be correct, no partial assessment can happen; nor any increase of the fixed Jammah be ever made under whatever changes or improvements your interests or your pleasure may lead you to introduce in the zemindary.
- 9. Although you shall have free right and liberty to transfer by sale, gift or otherwise any part of your zemindary not repugnant to the regulations of Government, yet it shall not be competent for you nor for any zemindar to form any part of your lands into a separate estate paying its Jammah directly to Government unless the public assessment on such separate estate shall amount to the annual sum of Star Pagodas Five hundred and upwards.
- 10. In order that you may at all times be enabled to comply with the conditions of the 8th Article of this Sunnud by which you are bound to furnish true and correct accounts of your Zemindary when required by the Collector, you shall support the regular and established number of curnams in the several villages of your zemindary. The curnams shall be

appointed from time to time by you and shall obey all fegular orders issued by your authority, but they shall not be liable to be removed from their offices except by the sentence of a Court of Judicature. In the event of your having, or of your under-farmers, tenants, or ryots, having cause of complaint against the carnam of any village for a breach of duty, you shall be at liberty to institute at your own peril a suit in the Adalut of the zillah for the purpose of bringing such carnam to trial and punishment, but in the event of your dispossessing a carnam of his office without such previous regular process, you shall be liable to make such satisfaction for the injury as the Adalut Zillah may decree. Where a carnam may be dismissed from his office by the sentence of a Court of Judicature you shall in the first instance, select a successor from the family of the last incumbent, provided any member of that family shall be capable of the duty of carnam, but if no member of it shall be capable of discharging that duty, you shall exercise your discretion in the appointment of a proper person. The name of the person appointed to succeed shall be reported to the Collector.

- 11. The Government having charged itself with the maintenance of the Police of the country will defray the entire expense of that establishment, you shall nevertheless aid and assist its officers in apprehending and securing offenders of all descriptions, and you shall enquire and give notice to the Magistrates of all robbers or disturbers of the public peace, who may be found or who may seek refuge in your zeminda y.
- 12. You shall enter into engagements with your ryots either for a rent in money or in kind and shall within a reasonable time grant to each ryot a Pattah or Cowle clearly defining the amount to be paid by him and explaining every condition of the engagements and usually grant or cause to be granted regular receipts to the ryots for all discharges in money or in kind made by them to you or for your account. If after the expiration of a reasonable period of time from the execution of your Cabooleat you shall neglect or shall refuse to-comply with the demand of your underfarmers or ryots for the Pattahs and receipts above mentioned you shall be liable to be sued in the Adalut of Zillah and you shall also be liable to such damages as may be decreed by the Adalut to the complainant.
- 13. The foregoing conditions contain an abstract of the obligations and duties which. you shall incur and of the rights which you have acquired under the new constitution erected for the security, protection and prosperity of the subjects of the British Government. But for the enlargement of that constitution and for the improvement of the condition of the people, the Governor in Council will continue from time to time to enact such regulations. as experience may suggest or the progress of human affairs render necessary; such regulations will be administered by independent Judges in constituted courts of Judicature governing their decisions by the Laws only. The decrees of those courts will be founded on the Regulations of Government printed, published and translated for the information and security of its subjects; and on the institutes of the Hindu and Mahommedan Lawswhich are also open to the enquiry of all persons, the proceedings of the Adalut will be held in open Courts accessible to persons of every description; all parties will be at liberty to attend to their own interests by their presence in the courts during such proceedings or to employ their vakils with such instructions regarding the mode of prosecution or defence as may appear to be most eligible to themselves. The sentences of the Courts will be pronounced in some public manner, and executed by civil authority without the interposition of military force; the Collectors and other public servants of Government will be compelled to appeal to the Courts of judicature for the adjudication of all cases in which by virtue of their offices they may be parties, and finally the greatest practicable degree of security has been extended to the native subjects of the British Government by the establishment of a gradation of Appeal from the Zillah Court to Provincial Court, and from the Provincial court to the Court of Sadar Audalut at the Presidency; and in the last resort from the courts of Saddar Audalut to the Governor General in Council, Bengal.
- 14. Being therefore sensible of the benefits conferred on you by these institutions and confident of enjoying the fruits of your industry, you shall be punctual in your engagements with Government; you shall conduct yourself with good faith towards your ryots, whose prosperity is inseparably connected with your own; you shall treat them with tenderness; encourage them to improve and extend the cultivation of the land, and lay the foundations of your own happiness in the permanent prosperity of your Zemindary.
- 15. Continuing to perform the above stipulations and to perform the duties of allegiance to British Government its Laws and Regulations, you are hereby authorized and empowered to hold in perpetuity to your heirs, successors and assigns at the permanent assessment herein named the Zemindary of Ettiapore.

Given in Fort St. George this 22nd day of April 1803 by and in the name of the Right-Honorable the Governor in Council.

(Signed) Clive
,, W. Petrie
,, John Chamier

Entered in the Secretary's office by order of the Right Honorable the Governor in Council.

(Signed) Eden C. Greenway Secretary to Government.

Names of the villages composing the Zemindari of Ettiapore.

TAS	imes of	une	vіпя й еа	COI	mbosing the Semingari of Pittabote.	
Casbah Ettiapore				1	Pulavarpatti	1
Naduvupatti		- •	• •	1	Uthupatti	1
Chithayanaickenpatt	ti]		••	1	Kurumalai	1
Chenaiayapuram	ſ	• •	••		Melaparaipatti	1
Mettupatti	• •	• •	• •	1	Kechilapuram	1
Velidupatti	• •	• •	• •	Į	Kalangarapatti ∫	•
Pillaiyarnattam	• •	• •	• •	ļ	Mudukumindanpatti	1
Perliovenpatti	• •	• •	•••	I	Pudupatti	_
Vagathavoo	· · ·	- •	• •	1	Vanarmutty	
Thalaikattupuram	}		• •	1	Sangaralingapuram	1
Thangammalpuram Pudupatti				1	Veilukandapuram Ramalingapuram	•
Venkateswarapuram		• • •		î	Kattarangulam	
Sinthalakarai	• • •	• • • • • • • • • • • • • • • • • • • •	• •	ī	Ramanathapuram	
Nagalakampatti	• • •		•	ī	Avudaiapuram >	7
Kareiadipatti		• •	• •	ī	Akasavirappanpatti	•
Chinnamalaikunroo	• •		۹.	1	Akilandapuram	
Valayaputti			••	1	Kalampatti	1
Menatchipuram \				1	Madathupatti	ī
Malapatti ∫	• •	• •	• •	1	Kurivinatham	ī
Kumaranaicken Kot	ttur			1	Thithampatti	ī
Thippanoothu	• •		• •	1	Sevalpatti	1
Woosoolampatti		• •	• •	1	Kalugumalai-Ketchilapuram	1
Elumpunam			• •	1	Suttavilathipatti	1
Kolatoolvoypatti	• •	• •	• •	1	Kalugumalai)	
Chottoonaickenpatti		• •	• •	1	Velur	
Pidapuram	• •	• •	• •	1	Kumaragiri	
Soraykoypatti	• •	• •	• •	1	Kattalampatty \	1
Terkusemmapudur	• •	• •	• •	1	Subramaniapuram	1
Vadukoosemmapudu		• •	• •	1 1	Vallinayakapuram	
Attikinaroo Vadaku Attikinaru	alias i	 Shor	muga-	1	Velayudapuram	-
–		эцыл	_	1		1
puram	• •	••	• •	1		1
Kamanaickenpatti	• •	• •	. • •	1	8	1
Poongavarnatham	• •	• •	• •	1		1
Sakkamadevipatti	e e Andromatt		•••	1	Usilangulam Elundaikulam	1
Kumaricolam alias P Ettinaickenpatti	-		• •	1	FIII - 44 44*	1
Odaipatti alias Kum	·· Orowire¥		• •	1	7/:1	1
Atchankulam 1	or o buror	ш	• •			ī
Kovindampatti	• •	•••	• •	1		ĩ
Kottayoor						ī
Sevalapatti	• •	046		1		1
Kannaikatti		-		1		1
Sholapuram		• •	• •	ī		1
Manjanaickenpatti		•••	• •	1		1
Kilairai 1		• •		_		1
Arunachalapuram	• • •	• •	• •	£	Kolingipatti	1
Melairal				1	Kumarapuram	1
Valampatti				1	Transportation of the second s	1
Padanthapuli		• •		1	Vadugampatti alias Managopalanaicken-	
Nakkalakatti	• •	• •	• •	1	parel	I
Kodukanparai }				1	B-FF-F	1
Visiapathi f	••	••	4 *	-	Cara tallia para a constant a con	ł
Karisalkulam)				_	Naluvasankottai }	l
Seventhipatti	• •	••	••	1	Aulangulam f	
Kumarapuram					Sauthurappaniatexemparts	1
Kilavipatti)				1	Jagaveerapuram	1
Shenbagaperi f		- •	• •	•	Elandaikulam	1

Ettiyapuram Zamin]	LANDH	OLDE	RS'	STAT	TEMENTS—PART	III	119
Arunkulam				1	Vandanam		1
Subramaniapuram	ำ -				Vadaku Vandanam	••	. ř
Velliapuram				7	Suppaiapuram	••	1
Velayuthapuram	1	• •			Mangalam	••	1
Pudupatti	بر,			1	Melamangalam		. Ī
Vellinaiken patti ali	as Kumar	agiri	••	1	Mulluvangipatti	••	Î
Kuthanurani				1	Kuppanapuram	••	1
Vadukupatti alias		ıram	•••	. 1	Subramaniapuram	••	1
Sengalapada:	-			1			i i
Tirunadapuram alia				ī	Kuderigulam	•• ••	
Kamalapuram			 .	ī	Adanur	•• ••	: 1
Mavilodai		••	•••	ī	Vadiyelapuram		ī
Boothalappapuram		••	••	_	Bommayapuram	• • • • • • • • • • • • • • • • • • • •	1
Servaikarenpatti	` <u> </u> "				Menatchipuram		. 1
Pokanpatti	į			1	Sakkamapuram		•
Sangarappanpatti	ſ	••	••	•	Vittilapuram	** **	
Pethankudumbanp	ettë i				Melakunatham	••	
Sinnur	are J			1	Kattanaickenpatti	••	1
Noothalakarai	••	••	••	ì	Eppodumvendran	••	1.
Veerapandiapuram				-	47 (1) 1 (1)	• • • • • • • • • • • • • • • • • • • •	
	கால என்	• •		-4		••	•••
ram Sivagnanapuram	• •	• •	• •	Ĭ	Tholavaypuram	••	
Ramanuthu)	• •	• •	.* *			•• •• .	1
Venkiteswaram	• ••	• •		1	Kollamparambu	••	1
Bommayanaickenp	atti			1	Pudoor Melaseithalai	**	1.
Pachappanaicken k	avu . Adanginal	eti.	••	î		• •	1
Lacus h harrance en a	odang ipa	,ńt	• •		Kilaseithalai	•• ••	1.
				106	Iyanpatti	••	1
					Veerapandiapuram	••	1
			•	· 	Moolloor	**	, L
Panjalamkurichy	• •		• •	.1	Muthukumarapuran	•	1
Vellaram		• •	• •	1	Pattanamarudur	* * * *	1.
Thalavoypuram		• • `	• •	. 1	Tharuvaikulam		1
Kumarapuram .		• •	• •	1	Ananjamadanpatti		1.
Kakkarampatti		••	•		Arasadi	• • • • • •	1
Sirunatham		• •	• •	1	Pulia Marattarasadi		1.
Meenatchipuram		• •	• •	1	Kila Arasadi	• • • • • •	1
Jegaveerapandiapu	ram	• •	• •	Ţ	Oamikulam	••	., 1.
Vadakuveerapandia		• •	• •	ī	Nallampatti	••	1
Mudiman	• •	• •	•.•	Ţ	Outhunpadiapuram	••	· . Į.
Melamudiman	• •	• •	• •	1	Valasirpanaram	••	<u>İ</u> .
Puthianputtur	• •	• •	• •	. 1	Kumarapuram	••	1
Mukilampachari	• •	••	• •	ļ	Melamarudoor	• •	1
Melavirapondiapura	am.	• •	• •	1	Vaduampatti	••	1
Saminatham	• •	• •	• •	1	Thalampuram	•• •• .	1
Sillavarnathan	• •	• •	• •	. 1	Pungampatti	• • • •	<u>I</u>
Nainapuram		• •	• •	1	Jakkammapuram:	••	1
Nadukuvurichi		***	• •	1	Terkukalmadoo	••	1
Tharkuveerapindis	puram	• •	• •	1	Vadakukalmadoo	••	1
Sendalakattai	• •	• •	• •	1	Oandiapuram	•• ••	1
Perianatham .	• •	• •	• •	1	Veppalodai	••	1
Shunmugapurim	• •	• •	• •	1 -			
Pondiapuram,			• •	1		Total	79
Latchimipuran		F	• •	1		77 ()	
Tiruviraindapiram	• •}		• •	1		Total villages	185
Kodiankulam		•	• •	ŀ		/G: *\ ~ -	
Pasuvandanai			••	1		(Signed) G. P.	
Bommayapuram /	• •	• •	• •	1		Collector of	Kamnad.
√ٰد			N	o. 85.	•		
		-			On a stamp of th	he value of 8 an	nas.
7	Ťn	the S	how	ateath	Court, Tinnevelly.		•
1. 1	3.10			~1500	· · Creat do ' Transis à Carla . '		

In the Subordinate Court, Tinnevelly.

M.R.Ry, legaveeraramakumara Ettappa Naicker Avargal, Zamindar of Ettiapuram,
Ottapilaram taluk—Plaintiff.

Ramasimy Pandian Avargal, son of ryot, residing at Ettiapuram, in the said aluk—Defendant.

Plaint resented under section 6 of the Code of Civil Procedure on behalf of the Plaintiff aforesaid.

- 1. The defendant incurred loss in some transactions carried on for his own benefit and ran into heavy debts in consequence. He therefore requested the plaintiff to give him loan to discharge the same.
- 2. Thereupon, from regard to the defendant being the Plaintiff's junior uncle the Plaintiff advanced loans to him on several occasions from the Seruthettu fund (his own pocket money) and from some other resources nearly Rs. 10,000 on his own responsibility.
- 1. The information is furnished in a separate note Enclosure I. Nowhere rent is collected in kind. The existing rates of money rent have been in force for the past over 60 years, except in one place known as Golvarpatti where rent in kind has been commuted into cash about 20 years ago.
 - 2. The following customary levies are collected in this estate:-
 - (a) 'Sandippu 'at 12 annas per cent on the actual rent collections of the year.
- (i) In a portion of the estate known as Nagalapuram Division, instead of Sandip; u two items of levies are collected:—
 - (i) 'Rusumu 'at 4 ; ies in the rupee, and
 - (ii) 'Vattam' at 1 to 2 pies in the rupee on the actual collections made.
 - (c) For every case of transfer of registry of patters a fee of Rs. 1-1-0 is levied.
- 3. There are 95 tanks in this estate and all of them are rainfed. The tanks are generally in good condition and repaired by the maramat officers of the estate maintained for the purpose. The average annual expenditure is about Rs. 10,000, and similar provision has been provided in the budget for fasli 1347.
 - 4. The extent of waste land that has been assigned from 1908 is about 1,400 acres.
- 5. Village accounts, as per Manual, are maintained in villages Taluk Accounts X and XII are maintained in the Treasury Office. The system of accounting is in accordance with Manual instructions.
 - 6. The information is furnished in the Enclosure II.
- 7. The information as to the number of pattadars who sublet for cultivation is not available. But such of the ryots who are unable to cultivate their holdings sublet them, for dry lands at Re. 1 to Rs. 5 per acre, and for wet lands at Rs. 10 to Rs. 25 per acre. These occur mostly in the case of absentee pattadars.
- 8. In the case of minor inams, quit-rents are paid to Government and nothing is paid to the estate. In whole inam villages to which the zamindar himself is the inamdar, the usual assessment as in estate ayan villages, as referred to in question No. I supra, is collected.
- 9. The area of the unreserved forest lands is 32,300 acres. Green minure is either leased out or issued on permits; but grazing is allowed free.
- 10. The area of the reserved forests where supervising establishment is maintained is 7,400 acres. The forest area consists of pasture lands and lands in which ordinary fuel trees are available. They are being carefully preserved and wherever possible they are improved by forest plantation, etc. Pasture areas are leased out every year to contractors or worked departmentally. The scale of fee charged is one rupee for a seson for bulls, cows and buffaloes. Calves are charged half fee. Sheep are charged 4 innas a head. Goats are not admitted. Seigniorage fees for quarrying are charged as under

- 11. The extent of "private land" is 12,400 58 acres. All of them are of old origin. They are the ayan pannai lands of the zamindar.
- 12. All villages but six have been surveyed with triangular su survey party in the year 1865 or so.

QUESTION No. 1.

The following are the rates of rent prevailing in this Estate:-

7 5	Kodikal ment in	Special crop assessment excluding taram rate.	337. A	G	7 5.—
Dry rate.	sessment Doraisamipuram neluding and Muthandi- ram rate. puram villages in Ramnad district.	Tobacco, Plantains, Sugarcane,	 Wet rate.	Garden rate.	
(1)	(7) (8)	(4) •• (5) (6)	(3)	(2)	(1)
	RS. A. P.	· ·	BS, A. P.	rs. A. P.	
of rent range from As, 5–8 to Rs, 2–1–6.	59 10 0 Tobacco— 60 12 3 Rs. 16-8-Q. 72 13 10 Plantains— 77 15 6 Rs. 13-11-1Q, 82 8 0 Chillies— 95 9 4 Rs. 11. 95 9 5 Ragi— 198 9 8 Rs. 4-14-8, 98 9 10 Thinai and 99 13 7 Rs. 3-12-Q. 119 3 10 Other varieties 119 3 11 —Rs. 2-12-0. Is the rate er cottah. The above rate is charged for the second and third year. The average of a year is two-third of the shows rates.	1	0 9 5 1 8 0 3 3 11 3 12 6 4 0 0 4 1 5 4 5 2 4 13 10 5 9 7 5 10 9 6 7 8 6 12 1 7 8 0 7 8 10	1080503922047344001689018679119 8421177224699011889018679119 111182288113288119 111182119 1118219 111821 111821 111821 111821 111821 111821 111821 111821 111821 111821 1	of rent range from As, 5–8 to
	Is the rate of cottah. Is the rate of cottah. The above rate is charged for the second and third year. Is rent is charged for the first year is two third of the show	2 12 0 7 15 0 7 2 15 1 8 4 7 3 0 7 9 14 4 8 3 1 8 10 4 3 1 3 7 0 11 14 0 4 3 7 3 13 4 0 8 10 3 10 1 9 3 10 8 1 3 10 8 4 2 0 4 2 1 4 4 2 8 4 6 10 4 9 6 4 9 10 4 10 1 4 10 3 4 13 0 4 13 0 4 13 0 4 13 0 4 13 0 5 1 1 0 5 11 0 5 11 0 5 11 0 5 11 2 5 11 0 5 11 2 5 11 0 5 11 2 5 11 0 5 11 2 5 11 0 5 11 2 5 11 0 5 11 2 5 11 0 5 11 2 5 11 0 5 11 2 5 11 0 5 11 2	5 0 0 5 9 7 5 10 0 6 7 8 6 12 1 7 0 4 7 8 0 7 8 10 8 1 9 22 8 4 in one case in Theruku- vanda- nam	9 9 9 9 9 9 9 9 9 9 9 9 9 9 9 9 9 9 9	

	கோம நம்பகும் பெய்கும்.		1937-ம்ஞ்) ஜூவேம் 1 உயில் பசலி 1346 வரைக்கும் அரியர்ஸ்,	1937-ம் இ) நவம்பர்ப 30கூ பசலி 1347 வரைக்கும் கரண்டு டிமாண்டு.	து மொத்த முமா ண் டு	
		,	ആ. എ. അ⊔.	ளு. ஆ. பை.	ტი. ⊸ა.	பை. கு. அ. பை.
1	புதுவெங்கடேசுரபுரம்	.	1,465 6 5	157 8 8	1,622 14	7.
2	வடக்குச்சின்னயபுரம்	•	1,295 6 2	97 14 8	1,393 4	10 32 14 7
3	புதுச்சின்னயபுரம் .		423 13 10	51 9 10	475 7	8 9 11 1
	ழகவீரபரம்		1,601 3 5	124 10 2	1.725 13	7 91 4 3
- 5	சோவைக்காரன்பட்டி .		719 3 2	70 3 6	789 6	8 3 9 6
6	கந்தசாமிபுரம்		613 4 3	158 12 6	772 Q	9 : 172 12 6
	சரவணபுரம்		466 2 2	57 9 O	523 11	2 50 8 8
8	<i>துரை எர்ஜபுரம்</i> ஆட்டி		258 3 2	38 10 1	296 13	3 47 13 6
9	குமாரபுரம்		638 9 2	71 6 5	709 15	7 5 10 10
10	கப்பிரமணிய ரசிம் .		248 4 6	30 10 7	278 15	1
11	auouustb		999 8 10	76 15 10	1,076 &	8 23 6 8
19	சின்னூர்		2,214 14 8	190 9 0	2,405 7	8 85 2 3
13	ஐகவீரபுரம்		3,570 0 5	263 14 10	3,833 15	3 104 8 4
14	சங்கரப்பநாயக்கர்பட்டி		82 1 4	43 7 5	125 8	9 10 0 0
15	பூதலப்புசம்		5,389 8 1	29 9 11 5	5,689 3	6 207 3 11
16			956 7 8	122 12 10	1,079 4	6 115 8 9
17	நூத்தலக்கமை		676 10 5	73 1 3 4	750 6	
18			-558 10 1	72 6 2	631 0	
19	கழுகாசல்புரம்		427 10 6	59 3 7	486 14	1 32 13 2
20			6,962 14 11	2 75 7 3	7,238 6	2 190 14 6

இ ராம தம்பகும் பெயகும்.	1937-ம் இர் ஜீல் மீ 1 உயில் பசலி 1346 வரைக்கும் அரியர்ஸ், கு. அ. பை.	1937-ம் இல நவம்பர் 30 உ பசலி 1347 வரைக்கும் தரண்டு டிமாண்டு. கு. அ. பை.	பிசீ 193 மொத்த டிமாண்டு. கு. ∤அ. பை.	7-ம்ஞி நவம்(படி) 30க. பசலி 1347 வரைக்கும் வகுக்,
21 துரைச்சாமிபுரம்	6,385 13 11	286 8 0	6,678 5 11	56 154.3
22 கும்நெருட்டயபுரம்	3,644 2 0	165 0 0	3,809 2 0	21 0 6
23 உத்தனைப்புரம்	282 0 1 495 7 6	32 10 11 223 8 10	314 11 0 719 0 4	20 13 3
25 இடைச்சியூருணி	557 10 8	174 12 0	782 6 8	2 7 4
26 கரிசற்குளம்	585 13 5	134 14 4	730 11 9	• •
32 மடத்துப்பட்டி	975 5 10	85 12 5	1,043 2 3	75 9 10
33 சின்னயபுரம் 🕌	1,425 4 4	97 13 0	1,523 0 4	71 15 6
34 வெங்கபேசுரபுரில்	1,005 7	105 11 11	1,111 3 6	46 3 0
35 சென்னம்பட்டி	1,154 7 3 2,445 10 6	97 4 6 193 4 3	1,251 11 9 2,638 14 9	105 4 7
டை 1 லெக்சியிபுரம்	721 10 1	96 4 8	817 14 9	18 15 6 6 12 9
37 மாதலப்புரம்	1,824 4 11	187 4 7	1,991 9 6	
38 துரைச்சாமிபுசம் 🦠 🐍	1,087 10 5	119 8 9	1,207 3 2	5 0 4
356 குமாரச்சக்கணபுரம் 🥳	622 6 8	56 7 8	678 14 4	••
367 மாதராஜபுரம்	81 15 1 1.050 15 6	62 6 1 97 5 5	144 5 2	19 15 7
358 சுந்தாப்பச்சயபுரம்	1,050 15 6	97 5 5	1,148 4 11	• •
ஆக பிற்கா மொத்தம்	53,897 0 11	4,533 12 2	58,430 13 11	1,746 4 3
AA Opening and the	20 15 0	104 6 6	125 5 6	E
44. வெங்கடேசுரபுரம்	1,096 4 6	104 6 6 64 7 3	125 5 6 1.160 11 9	57 O B
81. இழ சுரால்	1,775 5 6	483 4 9	2,258 10 3	286 5 1
82. மேல ஈரால்	4,676 11 1	408 9 9	5,085 4 10	538 3 3
83. வாலம்பட்டி	644 2 6	122 0 5	766 2 11	74 7 9
84. அருணுசலபுரம்	225 10 2	46 13 3	274 7 5	18 14 9
94. சீலாங்குளம் 96. சத்திரப்பட்டி	7,113 9 3 344 9 2	125 5 6° 9 11 4	7,238 14 9 354 4 6	38 3 6
96. சத்தரப்பட்டி 97. வெற்கடேவைரபுரம்	2,245 14 7	39 2 4	2.285 0 11	6 7 2 28 9 11
98. புங்கவாநத்தம்	5,768 2 8	482 15 6	6,251 2 2	685 O I
100. கண்முகபுரம்	10,363 2 11	272 6 5	10,635 9 4	415 0 10
101. செமப்புதூர்	32,855 11 1	696 13 10	38,552 8 11	480 11 7
102. எட்டுநாயக்காபட்டி	1,797 0 11	105 14 9	1,902 15 8	661 14 8
103. காமயநாயக்காபட்டி 104. செவல்பட்டி	5,700 5 6 345 13 8	295 11 11 57 6 11	5,996 1 5 403 4 7	250 14 9
105. அச்சங்குளம் ஆட்ட	1,642 4 9	188 3 2	1,830 7 11	24 10 5
106. கோட்டையூர்	2,300 1 11	170 5 2	2,470 7 1	181 4 10
107. ஆத் திக்கிணர்	7,409 11 7	145 6 2	7,555 1 9	156 13 11
197. சரைக்காய்பட்டி	861 9 8	317 15 10	1,179 9 6	151 1 11
198. சோற்றுநாயக்கர்பட்டி	10 6 7 152 6 6	1 6 0 92 5 6	11 12 7 244 12 0	20.10
198-1. சணசூசெட்டுநாய க்கர்பட்டி 199. பிதப்புரம்	189 4 7	98 8 7	289 13 2	86 10 3 21 12 3
200. எட்டயபுரம் நடுவிற்பட்டி	5,158 9 2	543 4 2	5,701 13 4	1,338 3 5
201. குமாரபுரம்	395 14 7	200 10 0	596 8 7	31 14 6
202. திந்தலக்கரை	572 11 5	178 6 6	751 1 10	25 O O
203. துரைச்சாமிபுரம்	78 6 I	75 11 14	154 1 5	79 13 2
204. நாவலக்கம்பட்டி	5,061 15 1 3,826 5 10	133 8 6 113 13 5	5,195 7 7 3,940 3 3	62 13 3 98 6 2
205. வலேயபட்டி	792 9 11	26 3 10	818 13 9	22 0 10
207. கரையடிப்பட்டி	1,515 2 0	42 10 11	1,557 12 11	17 9 5
208. மீலப்பட்டி குமாரெட்டயபுரம்.	227 3 7	107 5 6	334 9 1	59 3 10
209. மீனுக்ஷிபுரம்	81 11 2	148 1 3	229 12 4	5 4 10
210. சென்னமீலக்குன்னு	12,108 12 6 474 12 0	250 8 10 81 14 8	12,359 5 4	220 8 4
211. கானசாபுரம் 212. இளம்பனம்	474 12 0 1,268 8 2	81 14 8 135 7 8	556 10 8 1.403 15 10	105 O 9 60 7 2
212. இளம்புனம் 213. சத்திரப்பட்டி	87 14 6	8 2 10	96 1 4	16 2 8
214. குளத்துள்வாய்பட்டி.	50 1 7	124 8 5	174 10 0	122 5 11
215. குமாரசிரி	749 1 7	142 14 8	892 0 3	152 13 8
216. உசிலம்பட்ட	1,043 15 0	25 9 10	1,069 8 10	5 13 10
217. திப்பனுற்று	1,177 11 3 2,212 0 9	114 9 8 273 11 7	1,292 4 11	113 0 0
209~1. அய்யாகோட்டூர் 89, எத் இலப்பநாயக்கர்பட்டி	•	273 11 7 36 0 0	2,485 12 ·4 36 0 Q	*
89, எத்துல்ப்பநாயக்காப்படி	• •	106 0 11	106 0 11	•
354. கோவிந்தம்பட்டி	**	32 13 0	32 13 0	Ÿ.
• • • • • • • • • • • • • • • • • • • •	1345)			•
Poruppu (arrear faslis 1343 to		450	1 615 50 5	
புலிவாடுநாயக்கன்பட்டி 🔹 🔹	1,434 8 11	479 1 3	1,913 10 2	**
மஞ்சயநாயக்கன்பட்டி • • • • •	805 11 7	269 13 9	1,075 9 4	••
போடப்பநாயக்கள்பட்டி	428 1 8	142 15 4	571 1 0	••
எத்திலப்பநாயக்கள்பட்டி	1,493 13 0	499 2 6	1,992 15 6	••
கோவிலிசின்னமநாயக்கன்பட்டி.	969 5 10	323 8 10	1,292 14 8	
· · · · · · · · · · · · · · · · · · ·	283 9 5			••
எர்கா முநாயக்கன்பட்டி • • • •			378 4 6	••
் கோடங்கிபட் டி	745 5 2	249 0 8	994 5 10	••
ஆோம்மு அ நாயக்கன்பட்டி	873 0 6	291 9 10	1,164 10 4	••
இமாத்தம் —	1,31,456 2 4	9,583 5 5 1	,41,039 T 9	6,590 12 11/

, Zamin] சோம தம்பரும் பெயரும்.	1987-ம் இர் ஐஃவமீ 1 உயில் பசலி 1346 வரைக்கும் அரியர் ஸ் ,	` 1937-ம் (சூ.) நவம்ப 30 உ ப சவி 1347 வரைக்கும் சரண்டு டிமாண்டு.	ர்மீ″ 195 மொத்த டிமா ன் டு.	37- ம்ஞ ்) நவம்பர் யீ 30ஓ பசலி 1347 வரைக்கும் வசூல்
^ - 1	ரு. அ. பை.	கு. அ. பை.	ල. அ. ബ.	_
218. சென்னயம்பட்டி	289 8 6	180 1 2	469 9 8	493 14 1
219/4L a	1,483 10 3	387 1 9	1,870 12 0	372 15 5
220 வரதம்மட்டி	1,288 8 6	108 7 5	1,396 15 11	35 14 1
221. ஊமத்தம்பட்டி	197 6 10	117 1 11	314 8 9	53 9 10
222. கப்புசெட்டிபட்டி	3,215 4 11	89 4 0	3,304 8 11	53 15 5
223. ஜகனீரபுரம்	177 10 5	56 1 7	233 12 0	4 11 7
224 . சுப்பிரமணியபுரம் ,	201 6 6	74 7 4 75 3 7	275 13 10	27 15 3
226. முத்துசாமிபுரம்	3,370 11 5 2,868 12 4	146 12 10	3,445 15 0 3.015 9 2	161 12 7 196 5 5
. 227. പ്രികളുപ്ഥ	1.915 14 2	153 1 2	2,068 15 4	119 7 8
228. உருள்குடி	4,275 15 5	134 4 7	4,410 4 0	194 14 5
229. வள்ளிநாயகபுரம்	509 7 0	234 4 7	749 11 7	1 4 2
230. கட்டராமன்பட்டி	130 3 9	146 9 4	276 13 ^1	3 6 6 1
231. விங்கம்பட்டி	1,868 10 2	193 1 5	2,061 11 7	477 5 5
் 232. கமுகாசபையும்	177 1 1	114 1 0	291 2 1	86 1 1
233. குலசேகரபுரம்	372 13 10	1 3 5 8 7	508 6 5	143 5 9
233-1. சம்புலிங்கபுரம்	730 1 5	245 1 2	975 2 7	248 7 9
234. ஈதமபாபுரம்	5.079 5 10	233 4 11	5,312 10 9	198 1 11
236. ஐகவீரபுரம்	1,757 8 5	69 9 10	1,827 2 3	55 15 6
237. ஈராச்சி	7,591 12 10	· 469 0 0	8,060 12 10	698 8 1
238. தித்தப்பட்டி	12,081 5 0	344 5 4	12,425 10 4	296 1 11
239. துரையூர்	12,078 9 7	320 5 6	12,398 15 1	552 11 11
244. கரிசற்குளம்	3,092 3 9	169 13 2	3,262 0 11	135 10 4
245. குமராபுரம்	1,050 14 8 1,150 13 0	81 2 4 69 0 8	1,132 1 0 1,219 13 8	70 4 4
் 246. ஐகன்புரம்	2,823 6 1	153 4 3	2,976 10 4	35 11 10 /111 13 9
248. கொடுக்கம்பாணர்	6,102 8 5	211 10 I	6,314 2 6	291 15 4
். 249. தரைச்சாமிபுரம்	1,534 2 2	75 7 9	1,609 9 11	66 2 9
250. செண்பகப்பேரி	2,017 3 7	45 8 9	2,062 12 4	.,
261. இழவிபட்டி	5,621 15 7	239 0 1	5,860 15 8	100 13 2
252. ஊற்றுப்பட்டி	1,710 12 5	107 3 1	1,817 15 6	/
253. கவண்டன்பட்டி	213 3 8 548 15 4	42 10 10 58 6 3	255 14 6 607 5 7	1 2 1 9 4 7 11
255. குமாரபுரம்	358 1 1	52 7 7	410 8 8	1 4 7 11 4 5 6
256. குருமலே	3,956 15 3	708 8 0	4,665 7 3	1,606 15.0
. 256-1. சுந்தரேசுரபுர ம்	339 7 3	92 9 5	432 0 2	16 15 9
் 257. கழுகாசலபுரம்	31 3 10	22 5 9	53 9 7	28 5 9
258. கெச்சிலாபுசம்	358 5 1	98 6 3	451 11 4	55 0 3
259. மாரைப்பட்டி	805 7 0	53 O 6	53 0 6	040.45
326. இசாமநாதபுரம்	2,465 8 5	266 7 10 97. 3 9	1,971 14 10 2,562 12 2	\$49 15 1 56 11 8
327. சேர்வைகாரன்பட்டி	4,111 0 2	115 8 2	4,226 8 7	51 0 4
. \$28. தரைச்சாமிபுரம்	9,675 4 3	173 13 9	9,849 2 0	51 8 2
329. முத்தான் ஷயபுரம்	998 1 0	94 3 2	1,092 4 2	83 11·10
. 330. நல்லம்முத்தம்பட்டி	5,402 5 10	406 15 6	5,809 5 4	273 9 10
ஆக பிர்கா மொத்தம்	1,16,029 10 0	7,457 0 2	1,23,486 10 2	7,847 1 6
் 289. முடுக்குமிண்டான்பட்டி	8,841 7 3	190 4 0	9,031 11 3	45 5 10
. 190. கோபாலபுரம்	4 11 9	58 5 2	68 0 11	••
291, வானாமுட்டி	2,393 8 5	448 15 5	2,842 7 10	98 15· 2
292. முத்துசாமிபுரம்	8 8 3	55 10 5	64 2 8	*:
293. இராமலிங்கபுரம்	436 14 3	67 2 1	504 0 2	0 12 0
294. சங்கரலிங்கபுரம்	125 11 5 30 11 7	113 7 3 124 0 5	239 2 8	23 3 5 56 15 10
் 295. வெயிலுகற் தபுரம் , 296. குமாரெட்டப்பு ரம்	127 15 3	147 15 11	154 12 0 275 15 2	56 15 10 4 7 5
397. காலாங்கரைப்பட்டி	5,179 10 8	327 4 7	5,506 15 3	1,855 3 4
298. கற்ளுழம்பட்டி	142 8 4	48 5 3	190 13 7	3 5 0
299. அசிலானாடபுரம்	71 10 9	36 6 1	108 0 10	••
300. சுப்பிரமணியபுர ம்	75 0 8	88 15 6	164 0 2	7 12 0
301. கமுகாசப்புரம்	7 0 6	88 3 4	95 3 10	10 8 0
் 302. வள்ளிநாயகபுரம்	37 15 6 3,392 9 1	62 4 5 291 8 7	100 3 11 3,684 1 8	 619 4 16
303. காடிகுளம்	3,392 9 1 301 6 11	291 8 7 27 15 6	3,684 1 8 329 6 5	813 3 10
. 305. வேலாயு தபுரம்		32 15 4	32 15 4	••
306. தெற்குக்கழுகும்	782 7 7	157 4 10	939 12 5	i2 4 0
307. கந்தசாமிபுசம்	49 3 8	63 14 0	113 1 8	67 10 4
308. கழுகுமலே	4,139 2 3	277 11 1	4,416 18 4	451 10 1
. 309. கோயில்வடகாற	193 13 8	53 15 0	247 12 8	39 5 4
310. துரைச்சாமிபுரம்	189 0 0 564 9 2	64 13 5 115 15 5	253 13 5	253 13 5
311. குமாரபுரம்	1,103 14 3	115 15 5 147 1 7	680 8 6 1,250 15 10	142 7 4 621 12 4
312. வெறைகள்	6 14 1	11 8 7	18 6 8	18 6 8
314. சரவணபுசம்	1,483 7 6	69 9 1	1,553 0 7	144 10 2
315. கைசியிபுசம்	354 1 1	70 7 11	424 9 0	213 10 7
316. இராமநா கபுரம்	349 5 5	68 9 5	417 14 10	205 0 0
317. ஆலக்குளம்	685 3 7	159 10 5	844 14 0	82 10 8
\$18. நால்வாச ங்கோட்டை	5,952 6 6 633 15 6	128 5 3	6,080 11 9	218 1 7
319. செட்டிகுனம்	633 15 6 9,113 8 10	16 10 3 96 10 11	650 9 9 9,212 3 9	24 15 5 29 4 0
320. உசிலங்குளம்	1,535 4 7	197 2 5	1,732 7 0	744 O 2
ം 360, എഗ്രട്വെലുൻ	189 9 10	74 1 2	263 11 0	70 0 0
361. நாச்சியார்பட்டி	141 4 10	45 9 8	186 14 6	80 0 0
362. நாரணபுரம்	1 9 8	5 1 7	6 11 3	• •
363. வீரப்பநாயக்கர்பட்டி	13 12 1	1 5 5 10	29 11 11	• •
கட்டாலக்குளம்	2,705 12 1	120 11 9	2,826 7 10	4.
ஆக பிர்கா மொத்தம்	51,365 12 9	4,172 8 10	55,638 5 7	6,329 5 11
And meriane and the Marie 10	,			.,

ப ோம நம்பரு ம் பெ யரும்.	1937-ம்ஸ் ஜூல்மீ 1 வயில் பசனி 1346 வரைக்கும் அரியர்ஸ்,	1937-ம்ஞி நவம் 30க_ பசலி 1347 வரைக்குப் சரன்டு டிமாண்டி	மொத்த புமாண்டு.	7-ம்னு தவம்பர்மீ 30உ பசலி 1347 வரைக்கும் வகுல்,
	ஞ. அ. பை.	<i>ஞ. அ.</i> பை.	் ஞ. அ. பை <u>.</u>	街、44、4 0以。
260. கருப்பளுசாரிபட்டி	516 3 8	83 11 0	599 14 8	••
261. தூரக்கபட்டி	2,012 9 10	206 2 7	2,218 12 5	20 🐧 6
262. சுந்தரலிங்கபுரம்	1,399 7 9	102 2 10	1,501 10 7	11
263. வேப்பிலேபட்டி	46,304 9 10 2,334 5 1	463 14 10 123 14 5	46,768 8 8 '2,458 3 6	34 10 5
264, சக்கம்மான்புரம்	2,334 5 1 170 2 10	31 2 10	201 5 8	31 9 5
286. கோயிற்புலிகுத்தி	1.117 8 6	70 7 8	1,188 0 2	27 7 1
267. கோபாலபுசம்	571 9 8	34 3 3	605 12 11	65 12 11
268. குமாலிங்கபுரம்	2,7 52 12 2	148 8 7	2,901 4 9	328 13 10
269. மணிப்பார்பட்டி	2,525 10 5	188 3 5	2,713 13 10	141 14 6
270. நடுவிற்பட்டி	1,753 5 10	133 6 2	1,886 12 0	. 13 1 11
271. முத்தலிங்கபுரம்	1,929 11 2 4,103 5 3	141 14 4 121 6 3	2,071 9 6 4,224 11 6	284 14 10
272. எட்டுரவட்டம் 273. இராமலிங்கபுரம்	2,734 7 2	133 2 10	2,867 10 0	800 13 6 170 11 2
273. இராமலங்கபுரம் 274. நூக்குமிஞ்சி	1.157 3 6	65 7 11	1,222 11 5	95 15 8
275. குமாசெட்டயபுசம்	1,062 14 6	73 10 6	1,136 9 0	23 7 1
276. அம்மாபட்டி	21,569 8 5	37 1 6 4	21,946 14 9	26 9 9
277. நல்லாஞ்செட்டிபட்டி	90,684 4 3	488 4 1	91,172 8 4	10 15 11
278. கோலவார்பட்டி	3,54,984 12 6	1,858 12 8	3,56,843 9 2	141 12 3
279. விஜயராமப்பேரி	21,230 7 5 7,032 13 4	163 14 6 242 8 4	21,394 5 11	159 4 7
280. புதப்பட்டி	6,039 2 5	197 6 10	7,275 5 8 6,236 9 3	27 13 10
281. அப்பயநாயக்காபட்டி	2,953 0 5	157 10 2	3,110 10 7	• •
283. ஷண்முகபுரம்	550 14 11	59 15 3	610 14 9	12 15 1
284. Ganimuut	3,810 12 2	203 12 3	4,014 8 5	196 14 10
285. வீராருபட்டி.	1,930 5 3	137 10 0	2,087 15 3	99 12 4
286. பொம்மயபுரம்	3 ,165 0 6	153 8 7	3,318 4 1	26 14 2
287. வெங்கடேசுரபுரம்	765 7 10	48 10 3	814 2 1	
288. கோயில்லாருபட்டி	2,026 10 2 233 14 6	124 3 3 44 14 0	2,150 13 5	128 1 7
288-1. மீளுக்ஷிபுரம் 364. குலசேகரபுரம்	2,612 5 11	106 2 5	278 12 6 2,718 8 4	89 15 6
364. குலிச்கரபுரம் 365. சந்தையூர்	2,022 7 11	104 8 5	2,127 0 4	• •
366. காலபெருமாள்பட்டி.	3,074 6 2	85 7 1	3,159 13 3	• •
367. முத்துலிங்கபுரம்	2,968 15 1	115 9 11	3,084 9 0	••
368. வஃபைபட்டி	1,860 0 8	132 6 10	1,992 7 6	112 3 4
ஆக பிற்கா மொத்தம்	6,01,961 5 0	6,917 13 7	6,08,879 2 7	2,562 9 6
184. சந்திருகிரி	142 0 0	276 14 8	418 14 8	142 0 0
139. இழச்செய்த்தனே	400 0 7	220 10 3	620 10 10	305 0 11
140. ஐயர்பட்டி	795 8 6	146 6 9	941 15 3	124 2 2
141. மீரைபாண்டியபுரம்		358 5 7	358 5 7	854 14 8
142 . முள்ளார்முத் துக்குமாரபுரம்	1,745 8 10	304 15 1	2,050 7 11	750 10 8
143. கொல்லனப்றம்பு	2,549 11 8 431 2 6	348 7 10 94 7 1	2,898 3 6	234 14 5
144. வெள்ளிநாயகபுரம்	381 9 2	93 8 9	525 9 7 475 1 11	95 6 0 103 2 3
146. வேடநத்தம்	4,145 3 6	308 11 4	4,453 14 10	232 13 5
147. சத்திரங்காடு	899 10 10	91 5 5	991 0 3	10 7 10
148. வெக்டேசாபுரம்	563 7 10	138 6 0	701 13 10	309 10 7
149. வேப்பிலாடை	7,251 12 10	230 4 11	7,482 1 9	835 4 11
160. வடக்குக்கல்மடு	10,609 7 2	461 9 0	11,071 0 2	851 3 9
151. தெற்குக்கல்மடு	18,934 10 7 2,986 9 3	534 15 10	19,469 10 5	221 11 3
152. புகழிபட்டி துரைச்சாமிபுரம்	2,986 9 3 148 9 10	273 10 11 33 6 4	3,260 4 2 182 0 2	395 13 0 51 1 8
153. கழுகாசலபுரம்	8,875 9 11	500 6 0	9,375 15 11	861 9 6
166. தளவாபுரம் சக்கம்மாள்புரம்	1,714 11 4	158 4 5	1,872 15 9	146 10 4
156. கொசிமிபுரம்	380 9 9	129 8 0	810 1 9	82 11 0
157. சண்முகபுரம்	545 4 1	212 15 5	758 3 6	14 13 .4
159. மேலமருதார்	1,172 15 9	232 9 4	1,405 9 1	14 12 0
160. குமாரபுரம்	346 13 I	172 4 3	519 1 4	, ARA C -
161. தரவைக்குளம்	21,936 5 0 4,569 9 5	812 0 4 530 6 2	22,748 5 4 5,099 15 7	1,076 3 6 942 5 1
162. இழ அரசடி	1,636 1 3	357 5 2	1,993 6 5	175 6 10
164. ஜகவீரபுரம் 🐔	325 6 7	204 5 6	529 12 1	147 4 5
165. புதூர்பாண்டிய்புரம்	129 3 6	128 7 8	257 11 2	64 14 0
166 வெங்கடேசுரபுசம்	27 2 9	15 10 4	42 13 1	11 7 4
ஆக பிற்கா மொத்தம்	93,644 13 6	7,370 4 4	1,01,015 T 10	9,056 7 0
TOO Crowd Only in 200	999 11 6	221 4 8	1 601 0 6	EOE O O
138, மேலச்செய்த்தவே	608 3 7	221 4 8 129 5 3	1,221 0 2 737 8 10	595 0 8 23 11 6
168. வாலசமுத்திரம்	1,351 5 1	336 0 7	737 8 10 1,687 5 8	99 0 10
168. கழுகாசலபுரம்	651 5 4	150 12 5	802 1 9	835 15 1
169. சம்புலிங்கபுரம்	2,027 10 10	245 1 5	2,272 12 3	224 4 6
170. வெள்ளிநாயகபுரம்	212 3 1	62 11 2	274 14 3	280 12 1
171. மேலனீரபாண்டியபுரம்	1,451 14 3	141 3 7	1,593 1 10	84 7 7
172. சாஜனின்கோயில்	133 8 7	74 5 6	207 14 1	53 7 0
173. புதியம்புத்தூர்	482 9 0 9 147 19 5	126 6 10	608 15 10	556 1 4
174. சாமந்ததம்	2,147 12 5 553 12 8	506 6 3 356 4 4	2,654 2 8 910 1 0	312 15 10 717 10 0
175. சில்லாநத்தம்	1,111 15 1	149 4 4	910 1 0 1,261 3 5	39 19 11
177. குமாரகிரி	489 12 3	180 12 5	670 8 8	45 7 11
177-1. இன்னயபுரம்	217 2 6	76 10 4	293 12 0	79 13 7
178. இந்தக்கட்டை	1,900 10 11	242 13 1	2,143 8 10	136 2 9
179. பெரியநத்தம்	1,442 4 11	156 3 8	1,598 8 7	105 7 4
180, சுப்பிரமணியபுரம் • • • • •	893 0 4 877 7 2	203 12 5	1,096 12 9	62 4 10
181. வேளையுதபுரம்	877 7 3	81 10 11	959 2 2	110 3 2

இராம நம்பரும் பெ யரும்,	1937-ம் இல்லம் 1 உயில் பசலி 1346 வரைக்கும் அரியர்ஸ்.	1937-ம்ஞி நவம் 30உ பசவி 1347 வரைக்கும் கரண்டு டிமாண்டு	மொத்த ந் டிமான் ரு. இ.	. மஞி தவம்பர்ப ி 30 உ பசவி 1347 வரைக்கும் வகு ல்.
100 Carrier at a series and a series and	65. 44. 60 <i>1.</i>	ரு. அ. பை.	67PI. 60U.	6. 4. au.
182. மேலப்பாண்டியபுரம் ஷண்முகபுரம். 183. கொடியங்குளம்	1,696 8 9 1,347 4 2	444 6 10 185 9 4	2,140 15 7 1,532 13 6	555 7 6 58 13 8
185. குமாரபுரம்	2,262 2 10	196 11 7	2,457 14 5	86 3 Or
186. கக்கரம்பட்டி	1,885 10 3	143 13 8	2,002 7 11	59 1 11
187. மீரைக்கிபுரம்	877 6 1	142 12 8	980 2 9	37 5 5
188. அகிலாண்டபுரம்	20,641 13 10	932 5 7 390 4 9	21,514 3 5	320 2 2·
189. தனைபாப்புரம் 190. ஜெகலீரபாண்டியபுரம்	2,366 8 10 •• 821 0 7	390 4 9 205 11 5	2,756 13 7 1,026 12 0	255 9 4 220 8 8
191. சுப்பிரமணியபுரம்	269 5 7	166 2 10	435 8 5	124 5 4
192. இவள்ளைசம்	13,066 1 4	424 1 11	13,490 3 3	1,117 14 11
193. கெவுன்கிரி	17,572 5 3	250 15 0	17,923 4 3	202 6 3
194. (p.u. com	7,670 9 1 532 2 9	608 2 11 277 3 10	8,278 12 0 812 6 7	1,366 14 9
195. துரைச்சாமிபுரம் 196. வெற்கடேசரபுரம்	364 2 9	128 2 10	812 6 7 492 5 7	85 11 1 766 0 10
ஆக பிற்கா மொத்தம்	88,900 7 8	7,997 10 4	96,898 2 0	9,620 3 1
- -				
109 பொம்மயபுரம்	18,572 7 9	215 6 5	18,787 14 2	403 4 2
110 நாகம்பட்டி	2,982 6 8 13,468 0 1	326 15 7 442 4 0	3,309 6 3 13.910 4 1	129 3 9
111 தெற்குவண்டானம் 112 வடக்குவண்டானம்	461 14 2	283 8 4	13,910 4 1 745 6 6	320 6 6 [;] 196 13 10 [;]
113 கப்பயபுரம்	185 5 8	32 8 10	217 14 6	17 5 0
114 குமாரபுரம்	5,595 8 3	247 10 8	5,843 2 11	341 9 7
115 குமாரெட்டயபுரம்	1,620 2 4	135 7 0	1,755 9 4	56 2 8
116 குதிரைக்குளும் 117 சம்புலிக்கபுரம்	3,738 2 7 2,025 6 10	149 6 1 127 11 11	3,887 8 8 2,143 2 9	207 13 '9- 79 5 6
118 சப்பம்மானபுரம்	964 9 0	172 5 7	1.136 14 7	187 5 0
119 சாவணபுரம்	456 14 5	220 3 1	677 1 6	178 14 2
120 சில்லாங்குனம்	658 6 11	161 15 7	820 6 6	200 1 2
121 வெங்கடேசாபுரம் 122 குப்பணுபுரம்	2,848 4 3 6,793 1 6	183 10 11 141 7 5	3,031 15 2 6,934 8 11	78 14 5 234 3 2
123 மங்கலம்	10,876 0 7	304 7 1	11,180 7 8	64I 13 2
124 கழுகாசல்புரம்	1,198 9 6	113 8 1	1,312 1 7	179 8 5
125 பசுவந்தனா	16,404 1 2	488 9 2	16,892 10 4	681 4 7
126 மீளுகூழிபுரம் 127 விட்டிலாபுரம்	1,819 11 5 1,585 5 5	218 14 5 117 2 2	2,038 9 10 1,702 7 7	66 13 10 77 0 0
12: សាយុសារដូចថេ	306 10 10	63 9 9	370 4 7	77 0 0 3 14 10-
129 வெள்ளேக்கோயில் தளவாய்புரம்.	1,423 3 10	200 7 0	1,623 10 10	228 12 10-
130 குமாரெட்டயபுரம்	770 4 4	354 0 0	1,124 4 4	318 2 6
131 எப்போதுவென்றுன் 132 கமுகாசலபரம்	1,158 8 0	361 9 6 128 13 5	1,520 1 6	264 14 4
100	333 10 0 2,330 13 10	128 13 5 390 5 7	462 7 5 2.721 3 5	75 2 6- 891 14 1.
134 ஆதனூர்	7,976 10 7	466 1 4	8,442 11 11.	268 10 1
135 பொம்மயபுசம்	2,522 6 9	161 6 11	2,683 13 8	96 14 1
136 சக்கம்மான்புரம்	2,129 12 10	207 4 2 94 7 1	2,337 1 0	52 3 1
187 மினகுநத்தம் 240 குருகிநத்தம்	1,827 12 11 841 6 4	94 7 1 151 13 9	1,922 4 0 993 4 1	90 9 0- 125 10 7
241 இலந்தைப்பட்டி	403 11 2	108 13 7	512 8 9	103 0 8
242 தீத்ரன்பட்டி	5,955 3 8	284 1 9	6,239 5 5	69 10 5
243 சோளபுரம்	2,534 2 2	272 6 9	2,806 8 9	245 10 10
72 சப்பிரமணியபுரம்	1,424 14 3 1,503 15 6	99 9 3 187 8 4	1,524, 7 6 1,691 7 10	12 9 1 26 6 4 5
108 போடுபட்டி	10,359 2 0	215 6 8	10,574 8 8	208 5 3
ஆக பிற்கா மொத்தம்	1,36,046 11 4	7,830 15 2	1,43,877 10 6	7,600 3 3
		······································		
39 பேரிலோவன்பட்டி	2,788 15 10	243 0 0	3,031 15 10	132 14 8
40 வாகைத்தரவு	2,304 7 5	198 0 0	2,502 7 5	461 5 O
41 குமாசகப்பிசமணியபுசம்	1,093 6 7	64 0 0	1,157 6 7	79 15 8
43 தங்கம்மான்புரம்	690 11 4 1,960 11 1	82 0 0 135 0 0	772 11 4 2,095 11 1	62 8 2 36 2 7
45 இராம நூற்று	4,822 1 11	619 0 0	5,441 1 11	214 14 11
46 படத்தபுளி	8 8 4	138 0 0	146 8 4	100 0 0
47 கழுகாசல்புரம்	5 0 3	87 0 0	87 O O	
48 கெச்சிலாபுரம்	10 7 5	85 0 0 69 0 0	95 7 5 69 0 0	• •
50 புதுப்பட்டி	1,415 9 3	96 0 0	1,511 9 3	35 12 1
51 த ^இ லக்காட்டுபுரம்	11,493 8 4	241 0 0	11,734 8 4	193 15 9
52 சங்கரலிங்கபுரம்	550 13 7	107 0 0	657 13 7	140 12 9
53 தித்தயநாயக்கர்பட்டி	3,721 1 0 212 12 8	275 0 0 243 0 0	3,996 1 0 455 12 8	211 10 11 1 0 0
55 கழுகாசபைரம்	1,041 12 5	183 0 0	1,224 12 5	79 9 4
56 குமாசெட்டயபுசம்	1,251 0 2	150 0 0	1,401 0 2	114 10 5
57 சம்புலிங்கபுரம்	541 13 10	67 0 0	608 13 10	54 11 🕏
58 துரைச்சாமிபுரம்	14 5 11	146 0 0	160 5 11	0 15
60 புதப்பட்டி 41 ஜிரெக்கபுளம்	2,036 4 9 1,510 14 11	534 0 0 97 0 0	2,570 4 9 1,607 14 11	216 15 0
п Q.Р. пп—18	ejvev it ii	J, V		••

9ராம நம்பரும் பெயரும்.	1937-ம்ளு ஜூஃப்சீ 1 உழில் பசலி 1346 வரைக்கும் அரியாஸ்.	1937-ம்ஞு நவம் 30 உ பசவி 1347 வரைக்கு ப கரண்டு முமாண்டு	் மொத்த மாண்டு,	7-ம்ஸ்) நவர்பர்பீ 30உ பணி 1347 வரைக்கும் வசூல்,
	ரு. அ. பை.	ஞ. அ. பை.	ளு. அ. பை	<i>.</i> . ரு.அ.ைப.
62 குமாருசி	2,970 10 3	173 0 0	3,143 10 3	
43 வெள்ளோயம்மனவர்கள்புரம்	1,513 9 5	195 0 0	1,708 9 5	92 10 4
64 அதிலாண்டபுரம்	514 9 11	118 0 0	632 9 11	• •
65 இன்னயபுரம்	1,222 4 8	88 0 0	1,310 4 8	20 13 1
66 கூத்தனூருனி	1,103 2 5	183 0 0	1,286 2 5	65 14 9
66-1 புதக்குமாரெட்டயபுரம்	487 4 8	84 0 0	571 4 8	23 12 7
67 செங்கற்படை	5,274 10 6	249 0 0	5,523 10 6	••
68 ஐகலீரபுரம் கந்தசாமிபுரம்	1,789 5 8	127 0 0	1,916 5 8	
69 மாத்தாண்டம்பட்டி	3,906 11 2	369 0 0	4,275 11 2	226 9 11
70 வள்ளிநாயகபுரம்	307 11 8	120 0 0 50 0 0	427 11 8	27 15 9 17 15 5
71 வெங்கடேசாபுரம்	210 15 10 1,056 13 7	50 0 0 138 0 0	260 15 10 1.194 13 7	11 10
73 நடிகிவாயபுரம்	594 3 5	104 0 0	698 3 5	32 10 8
74 துரைச்சாமிபுரம் 75 அருங்குளம்	4,046 8 3	213 0 0	4,259 8 3	 42 14 3
76 வேலாயுதபுரம்	220 14 10	82 0 0	302 14 10	
77 குமாரெட்யபுரம்	920 14 8	106 0 0	1,026 14 8	137 15 10
78 சுப்பிரமணியபுரம்	1,888 8 4	86 0 0	1,974 8 4	304 B 6
79 சிவஞானபுரம்	440 14 2	509 0 0	949 14 2	17 3 4
80 சண்முகபுரம்	1,326 5 11	122 0 0	1,448 5 11	100 11 0
321	1,312 0 11	132 0 0	1,444 0 11	102 4 3
\$22 குமாரெட்டயபுரம்	1 607 4 0	000 0 0	1.016 4.0	500 0 0
323 பிள்ளயோர்நத்தம் ∫	1,627 4 0	289 0 0	1,916 4 0	300 0 0
324 சொக்கலிங்கபுரம்	184 1 11	126 0 0	310 1 11	61 14 10
\$55 கமலாபுரம்	••	275 15 1	275 15 1	••
88 ஜெகனீரபுரம்	610 0 0	31 0 0	641 0 0	7 0 0
91 முகவாடுநாயக்கர்காடு	386 2 5	11 0 0	397 2 5	4 15 5
-ஆக பிற்கா மொத்தம்	71,385 3 4	7,839 15 1	79,225 2 5	3,723 9 3
27 கோடாங்கிபட்டி	11,857 0 1	457 6 4	12,314 6 5	108 9 6
28 மகராஜபுரம்	199 10 5	35 1 2	234 11 7	14 9 7
29 இழக்கல்லூறணி	879 0 4	137 0 9	1,016 1 1	
30 மேலக்கல்லூறணி	735 3 6	134 7 7	869 11 1	••
31 ஸ்ரீரெங்கபுரம்	1,255 12 1	306 5 5	1,562 1 6	3 0 0
331 நாகலாபுரம்	15,128 13 1	769 11 1	15,898 4 0	217 0 0
\$32 புதுப்பட்டி	2,461 15 11	226 6 11	2,688 6 10	57 12 0
\$33 வெளவால்தொத்தி	4,629 8 10	281 1 4	4,910 10 2	119 1 3
334 சின்னமநாயக்கர்பட்டி	535 14 2	163 1 5	698 15 7	••
335 சேதுபுரம்	353 7 6	78 7 0	431 14 6	••
336 முத்துசாமிபுசம்	495 15 1	190 1 6	686 0 7	.167 10 2
337 மேலக்குமாரசக்கணபுரம்	1,101 10 10	86 3 6	1,187 14 4	407 15 9
338 தவசிலிங்கபுரம்	467 1 7	126 0 6	593 2 1	443 0 6
339 பலானிபுரம்	117 5 9	113 9 2	230 14 11	
340 மேல் அருளுசலபுரம்	493 13 0	95 15 8	589 12 8	100 0 0
341 சங்கரலிங்கபுரம்	274 2 8 35 15 8	190 2 4	464 5 0	175 6 10
342 சல்லிசெட்டிபட்டி	35 15 8 925 4 10	26 8 10	62 8 6	22 6 8
343 செகுராமபுரம் 344 செங்கோட்டை	925 4 10 11,288 10 8	114 0 3 499 4 9	1,039 5 1 11,787 15 5	48 0 4 295 9 11
345 வடக்கு முத்தையபுரம்	342 9 10	189 5 0	531 14 10	
346 மணியகாரன்பட்டி	693 10 5	227 4 3	920 14 8	219 7 4 143 1 5
347 ஜெகநாதபுசம்	124 11 7	88 0 4	212 11 0	
348 சாமலிங்கபுசம்	111 4 11	65 0 7	176 5 6	••
349 வன்னிப்பட்டி	290 11 5	87 10 0	378 5 5	
350 சொக்கமுப்பன்பட்டி	474 2 6	66 4 3	540 6 9	243 3 3
351 சொக்கலிங்கபுரம்	324 6 1	42 7 5	336 13 6	169 3 8
532 அம்யம்பட்டி	713 13 2	43 9 11	757 7 1	31 5 2
ஆக பிற்கா மொத்தம்	56,311 11 11	4,840 5 1	61,152 1 0	2,986 7 4
				

Zamin]

Memorandum by Sri Saraswathi Bai, Zamindarini of Melamandai, Tinnevelly, dated 26th December 1937.

2 பணம்	y.
தாம்	
இயல் புகுசை சக்கிலி 1-க்கு 15\$ பணம். 1 76 கடி	
8 பணம்	
2,591 14 4 பணம் 233 51 பின், புகுசை தானியம் கிடி 6 பணம் 173 70 5 பணம் 233 87 60 டென்றம் 246 14 புகுசை தானியம் மழை ஐலம் 246 14 புகுசை தானியம் மழை ஐலம் 251 30 60 டெரட்டல் சுக்கிலி 1-க்கு 8 பணம் 1,182 20 புகுசை தானியம் மழை ஐலம் 251 30 டெரட்டல் சுக்கிலி 1-க்கு 8 பணம் 1,182 20 புகுசை தானியம் மழை ஐலம் 251 8 மணம் 251 6 6 மன்றத்தில் கிடி 6 கிடி 6 மன்றத்தில் கிடி	
6 பணம்	
\$ பணம்	
72 அண்	
3,277 60	
வெப்பல் புகுசை சக்கிலி 1-க்கு— 14 பணம்	
14 பணம்	
14 பணம்	
11 பணம்	
பொட்டல் சங்கிலி 1-க்கு 8 பணம் . 1,182 30 புஞ்சை தானியம் . மழை இலம் பொட்டல் தாவை புஞ்சை சங்கிலி 1-க்கு— 8 பணம்	
பொட்டல் சங்கிலி 1-க்கு 8 பணம்	
பொட்டல் தாவை புகுசை சக்கிலி 1-க்கு— 8 பணம்	
8 பணம்	
8 பணம்	
\$1 பணம்	
\$ பணம்	
2 பணம்	த்துக்கு எ த காலத்
3 பணம்	ருந்து மே
பணல் புஞ்சை கோட்டை 1-க்கு— 371 பணம்	திர்வை நிர்வை
மணல் புஞ்சை கோட்டை 1-க்கு— 371 பணம்	டுகள் ஏற் வந்திருக்- ஃசிலகா
37½ பணம்	ոտին ֆու
51 பணம்	
15 64	
மணல் புஞ்சை சங்கிலி 1-க்கு-	•
6 பணம்	
வடவிகளும் தென்னே வகையரு விருக்ஷங்க ளும்.	
\$ பணம் 8 8 வெடி வெடி	
4 ussrub	
2 பணம்	
3,178 84	
- Land Cody (Advance Address) 1.4 American	
நஞ்சை மேல் புஞ்சை சங்கிலி 1-க்கு 16 பணம்	
9 (1) Schement out	

^{2. (1)} பின்னோயார் வரி.

^{் (3)} ஜமீந்தார் நிலத்தை ஒப்புக்கொண்டதற்காகவும் அதன் அத்தாக்ஷியாகவும் ஏற்படுத்தப்பட்ட ஆதி காலத்து வரி. 3.

குளங்களின் பெயர்கள்.								கோ. ம. ப.			
(1) செங்குளம்				• •		23	10	2	34	81	
(2) பொய்யாங்குளம்				• •	• •	16	0	Ô	25	32	
(3) சம்பாக்குளம்					• •	25	9	2	41	77	
(4) திவராமப்பேரி	• •	• •		• •		13	7	2	21	62	
்(5) அனேமாவேக்குளம்			• •	• •		5	1	ł	8	19	
(6) தொச்சிக்குளம்	• •	• •		• •	- •	22	11	6	36	55	
(இனம் நஞ்சை).	_	_		_							
(1) இவபரங்குன்றம் ச	த் திரம்	இரை	நஞ் ன	x+ Gen	ப்பங்	4	13	5	7	52	

ஷரு.—டை கண்மாய்கள், நஞ்சைகள் பூராவும் ஐமீனுக்கு பாத்தியம். குளங்கள் சீர் திருத்தத்திற்காகவும், குடி. மராமத்திற்காகவும் குறைவாக கட்டுக்குத்தைகைபாட்டத்துக்கு விட்டு, குத்தகைதார்கள் ஷெ ரிப்பேர் செய்**து வரவேண்**டியது அந்தப்படி ஒப்பந்தங்கள் எற்பட்டு வழக்கமாய் நடந்துவருகிறது.

⁽²⁾ ரு. சு. மு.

⁽¹⁾ ஆதியில் ஒர்ந்து ஜமீன்தாரால் நீர்வை ஏற்படுத்தி குடிகளுக்கு நிலத்தை பட்டாக் கொடுக்கையில் ஷே இந்து தேவதையின் பேரால் போடப்பட்ட ஆதிகாலத்து வரி.

^{4. 1908-}ம் வருஷத்திலிருந்து சுமார் 5,000 ஏக்கர் வரை பண்ணேக்கு பாத்தியப்பட்டதை குடி. களுக்கு பட்டா மூலம் கொடுக்கப்பட்டிருக்கிறது.

^{5. (1)} புள்ளி ரிஜிஸ்தர். (2) வாரீசு ரிஜிஸ்தர். (3) நில அடங்கல்.

⁽⁴⁾ பினே அடங்கல்.

п Q.Р. Ш-18-А

```
(5) நீர்நிலே திட்டக் கணக்கு.
(6) சாகுபடிக கணக்கு.
(7) புள்ளித் தீர்வை
(8) புள்ளித் தீர்வை கோஷ்பாரு.
(9) ஜமாபந்தி தகை பேடு.
(10) மொத்தம் கோஷ்பாரு.
(11) அயன் பேரீசு ஜாப்தா.
(12) அமான பேரீசு ஜாப்தா.
 (13) பட்டா முச்சலிக்கா.
 (14) அயன் வசூல் சிட்டா.
 (15) அமான வசூல் சிப்டா.
 (16) அயன் வசூல் தண்டல்.
(17) அமான வசூல் தண்டல்.
 (18) வவுச்சர்கள்.
 (19) பாக்கி ஜாப்தா.
 (20) கஜானு வரவு சிலவு சிட்டா.
(21) 1 முதல் 14 வரை கைபீத்துகள்.
                   த்தில் 14 வண் கைப் ததிக்கை
கண்டுமுதல் ரிப்போர்ட் (1).
திவு ரிப்போர்ட் (2).
பண்ணே எல் ரிப்போர்ட் (3).
                   பண்ணே சாகுபடி ரிப்போர்ட் (4).
வஜா ரிப்போர்ட் (5).
                   கம்பி, ஜாஸ்தி தீர்வை கைப்பீத்து (6).
நஞ்சையிலிருந்து புஞ்சைக்கு வரவு ரிப்போர்ட் (7).
புஞ்சையிலிருந்து நஞ்சைக்கு வரவு ரிப்போர்ட் (8).
ரொக்க மானிப ஸ்டேட்மென்ட் ரிப்போர்ட் (9).
                    சுவாயிஜமா ரிப்போர்ட் (10).
                   புரம்போக்கு சாகுபடி ரிப்போர்ட் (11).
வாட்டர் ரேட் ரிப்போர்ட் (12).
அதிக வசூல் ரிப்போர்ட் (13).
களிவு பனே கைபீத்து (14).
```

வகையரு அடங்^{தியது}.

6.	ெ	Q,	பேரிக்,									
	•										sı.	பை.
	1 கஸ்பா மேல்மாந்	தை								1,890	12	2
	2 மாதராசுபுரம்					••		P-9		303	15	10
	3 குமாறசக்கணுபுர	. مُن						• •		663	1	9
	4 சிலபரங்குன்றம்	:				• •	• •			1,495	4	. 2
	5 வேம்பார்				••	• •		• •		2,801	4	õ
	6 பசசையாபுரம்	• •		• •		• •	• •			967	7	1
	7 வேலாயுத்புரம்	• •	• •	• •	• •	• •		••	• •	412	10	8
										8,534	8	1

T,		் நெ ம்ப	ரும் இ	on Lorisa	மொத்தம் பட்டாக் கள் ,	பட்டாதார்கள் கட்டி குத்தகைக்கு விடம் பட்டிருப்பது.			
1	1 50	கஸ்பா மேல்மாந்தை			 	••		286	125
	2 ю	ர <i>தராகபுரம</i> ்			 			105	50
	3 (5)	மாறசக்கணுபுர	ڼ		 			121	50
	4 B	வபரங்குன்றம்			 			158	100
		வம்பா ர் .			 			365	200
	6 uá	கையாபுரம்			 			148	50
	7 G	வலாயு தபுரம்			 	••	• •	67	20
									
								1,250	595

- 8. இரைம் பூயிகளே தீர்வையன்னியில் அனுபவிக்கிருர்கள்.
- 9. தற்சமயம் ஜமீன் பண்ணேயில் அதிகமாய் ரிசர்வ் காடுகள் இல்லே.

10. G	்தம்பா.	பிரைவேட்	லா <i>ன்</i> ருட்.
-------	---------	----------	--------------------

									யமை.
1	பெனா?ணை பட்டா நிலம்								216.51
2	பெண்ஜீணை கண்மொய்கள்	• •	• •	• •				••	131.71
3	பண்ணே கட்டுக்குத்தகை	ипіц ў	ந ஞ்சைக	ள்	••	••	• •	• •	91.80
4	பெகாரிணோ, அமைறைணி, திட்(8 , \$96	ல், பாக	_{ЭБ} , (2	காயில்,	மயான	ாம், ம	ضا	316·34 1
	வகையார்.								_
									

11. 1883-ம் வருஷம், ஜமீன் ஒருபாகம் இருபாகம் பிரிவினேக் காலத்தில் கவர்ன்மென்ட் மூலப் **ச∄ே**வ செய்யப்பட்டிருக்கிறது.

> SRI SARASVATI BAI, P. A., Zamindarini of Melamandai. "Melamardai House", Tinnevelly

756.37

Memorandum by M.R.Ry. T. M. T. Muthiah Mudaliar Avargal, Mittadar of Veerarippu, Tinnevelly, dated 28th December 1937.

வீரியிருப்பு மிட்டா ஜமீன் விபரம் காட்டிய கணக்கு.

1. புஞ்சை—தோட்டக்கால், சிவல், கரிசல், மண்.

புஞ்சைகளுக்கு ஏற்பட்ட சங்கிலி 1-க்கு தீர்வை சு. 1-14-7 வீதம் ஆதிமுதல் ஏற்பட்டுவருகிறது. வே புஞ்சைகளில் கிணர் வெட்டி எவ்வித மாசூல்களும் சாகுபடி செய்தாலும் மேலேகண்ட தீர்வை படியே செய்துவருகிறது.

தோட்டக்கால் கிணத்தீர்வை, ராகி மாசூலுக்கு விரை கோட்டை 1-க்கு தீர்வை ரூ. 2-3-8-ம் சோனம் விரை கோட்டை 1-க்கு ரூ. 1-7-9-ம் சில்லரை தினு சு மாசூல்களுக்கு விரை கோட்டை 1-க்கு ரூ. 1-2-8 வீதமும் தீர்வை வசூலாசிறது. இவைகளில் இரண்டாம் போகம் சாகுபடியானுலும் மேலேகண்ட விதமாக தீர்வை யேற்பட்டு வசூலாசிறது. இதில் புகையிலே மாசூலுக்கு விரை கோட்டை 1-க்கு ரூ. 4-7-4 தீர்வை வீதம் ஏற்பட்டிருக்கிறது. இதிவரை புகையிலே மாசூல் செய்யவுமில்லே. தீர்வை ஏற்படுத்தவுமில்லே.

நஞ்சை—சிவல், வண்டல், கரிசல், மண்.

நஞ்சையில் பசலி 1-க்கு சாஸ்வதக் கட்டுக்குத்தகை விரை கோட்டை 1-க்கு ரூ. 15 வீதமும் கட்டுக்குத்தகை நஞ்சை தவிர மீதமுள்ள நஞ்சைகளுக்கு எவ்வித தினு சுகள் பயிர் இட்டாலும் வினேந்து கண்டு முதலானதில் பொதுவில் சிலவுகள்போக மீதம் கண்டு முதலில் ரயத்துகளுக்கு வாரம்போக மேல்வாரம் பாதியும் குளம் வெட்டுக்கு குடிவாரத்தில் விரைகோட்டை 1-க்கு 6 மரக் கால் வீதம் எடுத்துக்கொள்கிறதும் வழக்கமாய் நடந்துகொண்டுவருகிறது. ஷெ நஞ்சைகள் ஆதி சொக்கம்பட்டி ஜமீன் காலமுதல் வாரமாய் நடந்துவருகிறது. ஷெ சாஸ்வதக் கட்டுக்குத்தகை மட்டும் சுமார் பதினேந்து வருஷ காலமாக ஏற்பட்டு நடந்துகொண்டுவருகிறது. ஷெ வரும்படிகள் மிட்டாதார்க்கு சேர்ந்தது.

- 2. ஷெ மிட்டா ரயத்துகளால் ஷெ மிட்டாதார்களுக்கு புஞ்சை, தோட்டக்கால் **தீர்வை ரூ. 1-க்கு** செஸ் பைசா 10 வீதமும் நஞ்சை விரை கோட்டை 1-க்கு ரூ. 0–12–6 வீதமும் நாளது பசலி முதலில் ரெவினியு டிவிஷனலாபீசர் அவர்கள் கோர்ட்டில் ராஜிநாமா மூலமாய் ஏற்பட்டிருக்கிறது.
- 3. வீரிருப்பு மிட்டாவுக்கு பெரியகுளம், சின்னகுளம் ஆக குளம் இரண்டு இருக்கிறது. இது குளத்துக்கு மரஞ்சாங்கால் வழியாயுள்ள ஜலமும் தீவவன்கோட்டை ஜமீன் பேக்குளம் குருக்கள் குளம் மருகால் ஜலமும் பெரிய குளம் வந்து பெருசி சின்ன குளம் வந்து அத்துடன் அயன் அரியூர் மீல ஓடை தண்ணீரும் வந்து சின்னகுளம் பெருசி அயன் காகநரி ஆத்துக்கு போய் சேருகிறது. இடி குளம் கால்வாய்களுக்கு இடி மிட்டாதாரே அப்போதுக்கப்போது மராமத்து சிலவு செய்துகொள்வது வழக்கம். இடி குளம் நீர்பிடி நிலங்களில் சாகுபடியாவது அனுமதியாவது கொடுக்கப்படவில்லே.
 - 4. 1908-ம் வருஷத்து முதல் தருசு நிலம் பூச்சியம் கொடுக்கப்படவில்லே.
- 5. பசலிதோரும் ஏற்பட்ட துகையை அந்தந்த பசலி ஆகயருக்குள் வசூலிக்கப்படும் ஒவ்வொரு பசலிகளிலும் 1, 2, 10, 12, 13, 14, 20- நெம்பர் கணக்குகள் வைக்கப்பட்டிருக்கிறது. இது தவிர நஞ்சை விளந்த காலங்களில் வாரகனநடை நம்பரேடு தயார் செய்துவருகிறது.
 - 6. வீரியிருப்பு மிட்டாவுக்கு 1346-ம் பசலிக்கு மொத்தம் டிமாண்டு ரூ. 2,000.
- 7. மொத்தம் பட்டா 150. அதில் சாயிண்டு பட்டாதார்களும் சேர்ந்துயிருக்கிருர்கள். ஷை கிராம மொத்த நிலங்களில் சாஸ்வத கட்டுக்குத்தகைக்கு மிட்டாதார்கள் விடப்பட்ட நஞ்சைகளுக்கு மட்டும் அவரவர்கள் இஷ்டப்படிவிடுசிறது எங்களுக்கு தகவல் தெரியாது.
 - 8. இந்த மிட்டாவில் இல்2ல பூச்சியம்.
 - 9 இந்த மிட்டாவில் இல்லே பூச்சியம்.
- 10. ஷ பிட்டாவில் பண்ணே நிலம் சுமார் விரை கோட்டை நான்கு இருக்கிறது. அது மத்திய காலத்தில் சொந்தமாய் கிரையம் வாங்கி அனுபோகம் இருந்துவருகிறது.
 - 11. ஆதியிலிருந்து மேலேகண்ட விபரப்படி சர்வே அன்னியிலே நடந்துகொண்டுவருகிறது.

சர்க்காரால் ஆதி சொக்கம்பட்டி ஜமீன்தாருக்கு கொடுக்கப்பட்ட சன்னதுகள் கைவசம் இல்**கே.** ஹே. மிட்டா எங்கள் முன்னேர்களால் இரையத்துக்கு வாங்கி அனுபவிக்கப்பட்டது**. டை கிரைய** த**ை**தாவேஜ் கைவசமீல்லே.

தி. மு. முத்தயா முதலியா**ர்,** மிட்டாதார்.

Memorandum by M.R.Ry. Rao Sahib M. V. E. Kasi Sami Nadar Avargal, Mittadar of Malleswarapuram, Tuticorin, dated 23rd December 1937.

1. Malliswarapuram, Ramasamipuram and Thathaneri villages—

(a) Rate for wet with dry—

First quality—5‡ panams per kottah per year. Second quality—6 and 9/16 panams per kottah per year.

- (b) Dry land—
 - (1) 8 panams per chain (sangili) per year.
 - (2) 11 panams per chain (sangili) per year.
 - (3) 19 panams per chain (sangili) per year.

Ariyanayagapuram mitta-

Pottal, dry land-

- (1) 12 panams per chain (sangili) per year.
- (2) 16 panams per chain (sangili) per year.
- (3) 19 panams per chain (sangili) per year.

Dry, veppal land-

(4) 20 panams per chain (sangili) per yesr.

Dry, karisal land-

(5) 28 panams per chain (sangili) per year.

Lakshmipuram mitta-

Karisal dry-

(1) 14 panams per chain (sangili) per year.

Dry veppal-

- (2) 19 panams per chain (sangili) per year.
- (3) 20 panams per chain (sangili) per year.

1 panam = 3 annas 4 pies. 1 chain or sargili = 3 acres 62½ cents.

The above rates are in existence since the last settlement. There is no wet land crops. The other main crops are cotton, coriander, millets, fodders, kambu, chillies, vegetables, onions, etc., in wet with dry lands.

- 2. The customary levies and cesses collected except the above rents are rusumu at 4 pies, road cess at 6 pies, railway cess at 2 pies, education cess at 2 pies per rupee of the rent.
- 3. There was a tank at Thathaneri village. It was long ago breached. There are wells also for drinking purposes. There are tanks in Ariyanayagapuram, Lakshmipuram, Malliswarapuram, Reddiapatti, one in each village. They are not used for agricultural purposes but used for drinking water.
 - 4. I purchased the four mittas from 1919. No waste land has been assigned by me.
 - 5. The following accounts are maintained :-
- (1) Adangal contains particulars of patta numbers, adangal numbers, extent and rent of each land; it includes nattam, temple, tank, waste, rudrapoomi, pathways, etc.
 - (2) Pulli theervai contains particulars of all pattadars, their lands and rent.
 - (3) Thandal contains particulars of demand, collection and arrears of pattadars.
 - (4) Chittas and receipt books.
 - 6. Total demand of each village per year is given below :--

35 36		•	,0			RS. A. P.
(1) Malliswarapuram mitta-					•	
Malliswarapuram village	• •	. • •	••		• •	646 6 2
Thathaneri village	• •	, ••		• •	• •	1,071 4 2
Thiruvambalapuram	• •	• •	• • .			488 0 5
Ramanathapuram	• •	• •			• •	573 4 7
(2) Ramasamipuram mitta-				•		
Ramasamipuram	• •		• •		5 16	104 7 9
Thathaneci			• •		• •	123 11 6
Anantharamapuram	• •			• •	• •	183 8 5
(3) Ariyanayagapuram mitt	a					
Ariyanayagapuram	• •		••			1.413 0 4
Reddiapatti	• •		4-4		• •	543 7 0
Ramasamipuram	• •		• •		• •	76 6 4
(4) Lakshmipuram mitta.	• •	• •	••	• •	• •	1,719 11 10

There are usually arrears to the extent of about Rs. 500 per year and the balance is collected every year.

- 7. In each village some pattadars sublet their lands and get from Rs. 20 to Rs. 40 per chain of land, i.e., 3 acres 62½ cents per year.
 - 8. Nil.
 - 9. Nil.
- 10. We got some "private land" for the seller and some lands got in revenue sales sold for arrears of rent.
 - 11. There was neither Government nor private survey in the villages.

I regret that I am unable to send copies of my sale-deed and sanad as they are not now with me and the purchase was 18 years ago and I understand that these mittas are ancestral properties of my predecessor-in-title. No other history of the mitta is now available.

M. V. E. KASI SAMI NADAR, Mittadar.

Doddappanayakkanur Zamin]

Memorandum by M.R.Ry. N. Ramabadhra Nayak Avargal, Zamindar of Doddappanayakkanur, Periyakulam, dated 7th January 1938.

- 1. I have annexed a tabular statement as Annexure No. 1 which indicates the rates of rent prevailing in the villages of my estate calculated according to acre—vide column 3. The rent is not fixed on the basis of the crops grown. The rent is fixed according to the nature of soil—vide column 7. The same column shows wherever the standard rate for the acre is doubled or trebled. In all other cases only the rates as indicated in column 3 is charged. Nor does the rent depend upon the facilities for irrigation. Whenever water belonging to the land holder is utilized, a water-rate is charged as permitted by the Act. There is no payment in kind throughout the estate. My records show that these rates of rent have been in vogue from the commencement of fasli 1281. I am not able to state anything about the previous history as regards the fixation of these rates of rents, as I am not enabled to obtain any information as regards the fixing of the rates of rents earlier than the fysal and the fysal rates have been uniformally in vogue up to date.
 - 2. There are no customary levies or cesses collected in my zamindari.
- 3. There are four irrigation reservoirs in my estate, viz., Sempatti tank, Matharai Vyapuri tank, Ammakulam and Koraikulam and a spring called Kamureddi theppam. There is also a channel source called Koraikulam channel which is the feeder to the tank of that name. All these sources are in a state of good repair and subserve their purposes fairly well—vide Annexure No. 2. In column 5 the aggregate expenditure on the maintenance of these irrigation sources during the past ten faslis is indicated as Rs. 9,634–7–2. Column 6 of the same annexure shows that an extent of 22 acres and 84 cents has been assigned out of the tank-beds.
- 4. Vide Annexure No. 3, column 7 of this statement shows the extent of waste lands assigned in the two villages Nakkalpatti and Doddappanayakkanur.
- 5. The following accounts are maintained in accordance with the provisions contained in the revised form of Village Accounts:—
 - (1) Account No. 2 called adangal which is an annual statement of occupation and cultivation field by field. This account is intended to give all particulars required for azmaish and jamabandi.
 - (2) Account No. 6 is one which shows all dry fields chargeable with a separate waterrate.
 - (3) Account No. 10 is a statement with regard to each individual holding giving the fieldwar particulars and the particulars of settlement relating to each field. The pattas issued to the ryots correspond to the entries in this account.
 - (4) Account No. 13 is Thandal account which shows the daily collections in the village.
 - (5) Account No. 14 called Virasu has a page for each holding into which the collections shown in account No. 13 are posted holdingwar. This account shows the total demand also and therefore this is an account which shows the demand, collection and balance of each individual ryot.
 - (6) Account No. 12 is an abstract of the settlement for the whole village showing in tabular form the total demand of the village under each item as per patta and the account for each patta as finally closed at the end of the fash. The system of accounting is by the ascertainment of the demand due on each holding for every respective fash. The supervision of the work of the village officers is entrusted to a Manager who is also an authorized agent. All important papers such as petitions from ryots and official correspondence are dealt with by the Zamindar direct. An yearly jamabandi is held during which in addition to the exchange of pattas and muchalikas, the accounts maintained during the year are checked and audited and the special grièvances of the ryots, if any, are investigated by the Zamindar direct.
 - 6. Vide Annexure No. 4.
- 7. No cases of any sub-letting have been brought to the notice of the landholder in this reamin.
- 8. Vide Annexure No. 5 which shows the extent of the inams in each village and the quit-rents and block rate due on these inam lands. No rates of rent could be shown as all these inam lands are under the direct enjoyment of the inamdars. The other kinds of inams specified in the question do not exist in my zamindari.

- 9. Vide Annexure No. 6 which shows the extent of the forests in each village. Most of these extents are hill forests. The rights of enjoyment over these forests possessed by the ryots have been settled and regulated by a compromise in O.S. No. 326 of 1913 on the file of the District Munsif of Tirumangalam. The fees payable by the ryots for the exercise of these rights have also been settled by the compromise. Vide Annexure 6 which shows these rates also. The entire forest area is reserved by the establishment of a forest staff.
- 10. Vide Annexure No. 7. These private lands have been such from the fysal times. They have not been added to afterwards.
 - 11. No survey has been made till now.

I have also enclosed herein an authenticated copy of my Is-ti-murar Sanad and also a copy of the court sale certificate in O.S. No. 3 of 1901 on the file of the Court of the District Judge of Madura under which my father became the Zamindar of Doddappanayak-kanur by right of purchase.

QUESTION No 1.

Doddappanayakkanur zamin, Tirumangalam taluk, Madura district.

Dodda			of rent.	TÉ	When			,		MOUTUU.	
Number and name of village.	Rat per acre	r	Extent.	waram the share of the produce.	rates were fixed and their prior history.	Quality soil	ot en o I.	Source irrigati	of on,	Crops usually raised,	Number of pattadars,
(1)	(2)	}	(8)	(4)	(5)	(6))	(7)		(8)	(9)
I Sembatti	RS. A. 0 11	P. 5	a?5. 19∙66	No	Fasli	as en fr	3	Tanks	٠.	Paddy	188
# #		_		waram.	1281.	e ប្រើការ	*3				100
2 Nahkalpatéi	0 14	4	514-96			क्य दक्षा कला हे ्	* 2}	Channe	is	Cholam	420
3 Doddappanayakkanur	1 1	2	2 ,424-0			மணல் சएका ह्यांग	3 2 1	Wells	••	Samal	648
	1 4	1	1,022-81			மணல் சரளே செவல்	2 1 3	River	••	Valy	1,240
	1 6	11	1,132-05			படுக்கை மணல் செவல்	1 }			Cotton.	
	1 9	9	322-68			படுக்கை செவல்	2 \ 1 f			Grams.	
	1 12		36-78			படுகை சரிசல்	1 8 }			Chillies.	
	1 15		93-24			கரிசல்	2			Onions.	
	2 2	3	40-64			கரிசல்	1			Sweet pota-	
	2 13 1		13-29			மணல் சரவே	² Two times.			1002	
	2 11	0	1-61			சரவே களர்	Three times.			•	
	2 13 7	10	30-55			படுகை மனைல்	3) Two				
		_				செவல்	ilmes.				
	3 3	6	19-48			மணவ்	3 Three				
						5 6 1111	Z / times.	,			
			.			## den	2,				
		2	2.86			படுகை செவல்	2 Two 1 times.				
	3 12	3	20-41			படுகை	1 Two				
		_				கரிசல்	3∫times,				
	3 14	5	0-88			மணல்	2] Three				
						<i>करा वैद्या</i>	1 }times.				
	4 4	9	82-07			செவ சு கரிசல்	8.j 2 Tw⇔				
	4 13	3	19-01				times.				
•						படுகை மணல்	Three 1 times.				
	. .	_				செவல்	2 j				
	5 5	9	3-58			படுகை	2 \ Three				
	5 14	0	4-20			செவல்	1 stimes.				ē
						படுகை சரிசல்	1 Three 3 times.				
	6 6	9	2.79			கரிசல் கரிசல்	2 Three				
	4 10	5	126-42				times.				
Nakkalpatti, wet						கரிசல்	1 Do.				
Doddappanayakkanur village, wet	1 11	7	11-22								,

QUESTION No. 2.

Doddappanayakkanur zamindari—Tirumangalam taluk, Madura district.

Number and name of village.		Assessment under the ayacut.	Condition of tank or other water-source.	Amount spent on repairs within the last ten years.	Extent of tank-bed assigned.	Remarks.			
(1)	(2)	(3)	(4)	(5)	(6)	(7)			
1 Sembatti tank 2 Nakkalpatti— (1) மாதரை வையா	ACS. 31-09 46-70	RS. A. P. 116 5 10 225 13 0		RS. A. P.	ACS.	From fasii 1337 to 1346.			
புரிக் கால்வாய் அம்மாக்குளம் (2) கோசைகுளம் (3) காமுசெட்டி தெப் பம் (4) கோரைகுளம்	38·57 14·35 26·79	197 3 6 69 1	• ", ••	* 9,634 7 2	2·92 4·58 15·34	* Repairs— (1) Tanks 5,580 8 2 (2) புறவு வாய் 3,240 4 1 க்கால் வேடி மராமத்து. (3) Wells 813 10 11			
கால். etc.,			Ź		22-94	(3) Wells 813 10 11 Total 9,634 7 2			

QUESTION No. 3.

Doddappanayakkanur zamindari—Tirumangalam taluk, Madura district.

Waste lands assigned since 1908.

	Waste lands assigned since 1908.								
Number and name of village.	Year.	Wet.		D	ry.	Garden.			
(1)	(2)	Rate. (8)	Extent. (4)	Rate, (5) RS. A. P.	Extent. (6) CULIS.	Rate. (7)	Extent. (8)		
1 Nakkalpatti	1910 }	••	• •	0 10 2	30 12 0	••	1 10		
2 Doddappanayakanur.	1910 1911 }	••	••	0 10 2	262 5 1	• •	1.6		

QUESTION No. 4.

Doddappana			dari—'	Tirum	angalam	taluk, Mad	lura	district.
Num	ber and name (1)	of village.	. Fasii, (2)			Dems (Collection.	
							Å. P.	
l Sembatti		• •	• •	• •	1337	1,140	15 9	910 7 2
					1338	1,141	0 4	1,110 1 9
					1339	1,205	2 6	937 7 4
					1340	1,308	9 1	753 0 11
					1341	1,204	0 1	1,074 1 1
					1342	1,301	0 0	1,240 15 5
					1343	1,271	4 3	1,048 9 8
					1344	1,137	8 5	1,130 5 7°
					1345	1,135	13 8	1,115 8 9
					1346	1,140	6 2	76 1 10
2 Nakkalpatti		••	••	• •	1337	3,465	2 7	1,916 8 6
					1338	3,361	2 3	1,658 0 3
					1339	3,399	14 0	2,358 9 0
					1340	3,494	5 2	3,032 11 9
					1341	3,450	13 6	2,616 8 1
					1342	3,459	0 10	2,554 2 8
					1343	3,469	11 8	2,573 11 1
					1344	3,323	10 7	3,148 0 0
					1345	3,343	12 0	2,926 3 10
					1346	3,386	8 0	75 4 8
3 Doddappanayakkanur		•			1337	4,291	7 8	2,802 5 8
					1338	4,267	2 0	3,447 6 2
					1339	4,274	5 9	3,073 12 2
					1340	4,492	15 3	3,764 15 3
					1341	4,376	l 4 11	3,343 0 1
					1342	4,436	7 0	3,150 9 9
					1343	4,517	10 1	3,060 6 0
					1344	4,262	14]	3,707 11 9
					1345	4,260	7 10	3,371 14 3
					1346	4,285	7 5	41 2 3,
77.0 9 177	10							

QUESTION No. 5. Doddappanayakkanur zamindari—Tirumangalam taluk, Madura district.

		Rates.											
Serial number and name of	_	Wet	t.	Dry.		Garde	n,						
agraharam, inam or mokhasa, (1)		Batent.	Bate, (3)		Rata (5) Quit : RS.	ren		Butent. (6)	Rate. (7)				
1 Sembatti			••	••				• •	• •				
2 Nakkalpatti (1) கோவில்மானியம் (2) ஊழிய இளும்	••	••	••	61·19 130·11	*1 1	6 8	6 0	Per acre. Per acre.					
Doddappanayakkanur— (1) கோவில்மானியம் (2) பஞ்சாங்கமானியம் (3) ஊழியஇரும்	- 	• •	••	74·44 \ 25·55 } 126·76	*1	5 8	6	Per acre. Do.					

QUESTION No. 6. Doddappanayakkanur zamindari—Tirumangalam taluk, Madura district.

	Extent of forest.		Rates of forest fees.				System of collecting	Bemarks.		
Number and name of the village.	Reserved.	Un-	Graz- ing.	Fuel,	Manure leaves.	Other mate-	forest fees,			
(1)	(2)	served. (3)	(4)	(5)	(6)	riale. (7)	(8)	(9)		
1 Sembatti 2 Nakkalpatti 3 Doddappana- yakanur.	AC8. 1,460-68 8,991-75 8,058-10	::	•	RS, A. P. O 0 6 O 1 0 for each head-losd.	2 0 0 per cart- load.	::	• Graving fees. One woat for each flock. † Right to take necessary agricultural implements and fuel, stc. Six marakals of grain for each well and one hen for these who have no wells but who owns a house. † Padiy growers. Three marakals of grain for the right to take manure leaves.	Other materials. Bates per cart-load. 85 A. F. Rubbles, i.e., road metal* 2 Rough stones 0 2 6 3 Chistled stones 0 8 0 5 Do. chistled and dressed stones. 1 0 0 3 Soot stones, dressed 0 10 6		

QUESTION No. 7.

Doddappanayakkanur zamindari-Tirumangalam taluk, Madura district.

	T	xtent of private lan	ds.	Whether old	Nature of sequisition.		
Number and name of the village, . (1)		₩et. (2)	Dry. (8)	Garden. (4)	or of recent origin. (5)	(6)	
		GULIS.	GULIS.	QULIS.			
l Sembatti	••	53 0 1 173 12 0 19 10 0	9 14 0 100 11 0 486 15 3	$\begin{bmatrix} 10 & 7 & 0 \\ 42 & 13 & 0 \end{bmatrix} $	Old,		

Sunned-I-Milkeat Istimrar, or Deed of Permanent Property, granted by the Right Honourable the Governor-in-Council of Fort Saint George on behalf of the Right Honourable the Secretary of State for India in Council.

Whereas for a long series of years your estate of Thoddappanaickanur, consisting of the villages hereinafter named, has been held on a terminable tenure by yourself and your predecessors, and whereas the Government have now determined to confer on you a permanent property in it, it is hereby declared that the assessment of your estate has been fixed from the commencement of fasli 1281 at the annual sum of Rupees 2,179–2–8 which said sum of Rupees 2,179–2–8 shall be, and is hereby accordingly declared by this Sunnud to be the permanent annual Jumma of your estate, payable in the current coin of the realm, in fixed monthly instalments agreeably to the separate Kistbundy signed by you.

2. This permanent assessment of the land-tax on your estate is exclusive of the revenue derived from the manufacture and sale of salt and saltpetre; exclusive of the Sayer, or duties of every description, whether by sea or land the entire administration of which the Government reserves to itself; exclusive of the Abkary or tax on the sale of spirituous liquors and intoxicating drugs; exclusive of the excise which is or may be levied on commodities or articles of consumption; exclusive of all taxes personal and professional, as well as of those from markets, Fairs and Bazaars; exclusive of Lakheraj lands (lands exempt from the payment of public revenue) and of all other alienated lands paying a small quit-rent (which quit-rent, unchangeable by you, is included in the assets of your estate); and exclusive

of all lands and roosooms heretofore appropriated to the support of village and police establishments. The Government reserves to itself the entire exercise of its discretion in continuing or abolishing, temporarily or permanently, the articles of revenue included, according to the custom and practice of the country, under the several heads above stated.

- 3. You shall regularly pay in all seasons the amount of the permanent assessment above fixed; the remissions which may have occasionally been granted according to the custom of the country on account of drought, inundation or other calamity of the season shall now cease and never be revived, and if you should fail to discharge your engagements, your estate and your personal property shall be answerable for the consequence of such failure.
- 4. In the event of your failure, and as often as you shall fail to pay the amount of your permanent assessment according to the monthly instalments set forth in your kistbundy hereinbefore referred to, all arrears of revenue due by you shall be recoverable under and in the manner provided for the recovery of arrears of revenue due by defaulters not holding a Sunnud-i-Milkeut Istimrar or other similar instrument, by Madras Act Number 2 of 1864 entitled an Act to consolidate the laws for the recovery of arrears of Revenue in the Madras Presidency, or by any law which may be hereafter enacted for the same purpose.
- 5. You shall be at free liberty to transfer, without the previous consent of Government or of any other authority, to whomsoever you may think proper, either by sale, gift or otherwise, your proprietary right in the whole or in any part of your estate; such transfers of your land shall be valid and recognized by the Courts and Officers of Government, provided they shall not be repugnant to the Muhammadan or the Hindu laws, or to the Regulations of the British Government; but unless such sale, gift or transfer shall have been regularly registered at the office of the Collector, and unless the public assessment shall have been previously determined and fixed on such separated portions of your estate by the Collector, such sale, gift or transfer shall be of no legal force or effect, nor shall such transactions exonerate you from the payment of any part of the public land-tax assessed on your entire estate previously to such transfer, but your whole estate shall continue to be answerable for the total land-tax, in the same manner as if no such transaction had occurred.
- 6. In the event of the sale of any part of your estate for the liquidation of arrears or the assessment, or in satisfaction of the decree of a Court of Judicature, or in the event of the transfer of any part of your estate by gift, sale or otherwise, you shall furnish the Collector with true and correct accounts of your entire estate and of the portion of your estate to be so separated for a period not less than the three years preceding such sale or transfer, in order that the due proportion of the public revenue may be fixed thereon. The assessment to be settled on the separated parts of your lands shall always bear the same proportion to the actual produce of the separated portion as the total permanent Jumma on your estate bears to the actual produce of the whole estate; so that if the accounts to be furnished by you should be correct, no partial assessment can happen, nor any increase of the fixed Jumma be ever made under whatever changes or improvements your interests or your pleasure may lead you to introduce into the estate.
- 7. In order that you may at all times be enabled to comply with the conditions of the 6th article of this sunnud by which you are bound to furnish true and correct accounts of your estate when required by the Collector, you shall support the regular and established number of curnams in the several villages of your estate.

The curnam shall be appointed from time to time by you, and shall obey all regular orders issued by your authority, but they shall not be liable to be removed from their offices except by the sentence of a Court of Judicature or the order of an officer of Government, as may be determined by law. In the event of your having, or of your under-farmers, tenants or ryots having cause of complaint against the curnam of any village for a breach of duty, you shall be at liberty to institute, at your own peril, a suit in any court of competent jurisdiction for the purpose of bringing such curnam to trial and punishment; but in the event of your dispossessing a curnam of his office without such previous regular process, or without the order of a competent officer of Government you shall be liable to make such satisfaction for the injury as any court of competent jurisdiction may decree. Where a curnam may be dismissed from his office by the sentence of a court of Judicature, or the order of an officer of Government, you shall, in the first instance, select a successor from the family of the last incumbent, provided any member of that family shall be capable of the duty of curnam; but if no member of it shall be capable of discharging that duty, you shall exercise your discretion in the appointment of a proper person. The name of the person appointed to succeed shall be reported to the Collector.

8. You shall aid and assist the officers of Government in apprehending and securing offenders of all descriptions and you shall enquire and give notice to the Magistrate of all robbers or disturbers of the public peace who may be found or who may seek refuge in your estate.

- 9. You shall enter into engagements with your ryots for a rent either in money or in kind, and shall within a reasonable time, grant to each ryot a patta or cowle, clearly defining the amount to be paid by him, and explaining every condition of the engagement, and you shall grant, or cause to be granted, regular receipts to the ryots for all discharges in money or in kind made by them to you or for your account. If after the expiration of a reasonable period of time from the execution of your Cabooleat you shall neglect or shall refuse to comply with the demand of your under-farmers or ryots for the pattas and receipts abovementioned you shall be liable to be sued in any court of competent jurisdiction, and you shall also be liable to such damages as may be decreed by such court to the complainant.
- 10. Continuing to conform to the above stipulations to render allegience to the British Government, and to obey all the Laws and Regulations which are now or may be hereafter in force in British India, you are hereby authorised and empowered to hold in perpetuity to your heirs, successors and assigns at the permanent assessment herein named the Estate of Thoddappanaikenur.
 - 11. List of villages composing the estate of Thoddappanaikenur.
 - (1) Thoddappanaikenur.
 - (2) Shempatti.

Given in Fort Saint George this Seventh day of November 1871 by the Right Honourable the Governor in Council on behalf of the Right Honourable the Secretary of State for India in Council.

(Signed) NAPIER.

(True copy)

(Signed.) W. A. Krishnamachari, Acting Assistant Secretary, Revenue Department.

N. RAMABHADRA NAYAK, Zamindar of Doddappanayakkanur.

CERTIFICATE OF SALE OF LAND.

IN THE COURT OF THE DISTRICT JUDGE AT MADURA.

Ordinary suit No. 3 of 1901.

Execution Petition No. 12 of 1906.

Sabapathi Chettiar, son of Devakottai P. L. S. Arunachalam Chettiar, residing at Jadamuni Koilstreet, to the south of South Avanimoola Street, Madura—Decree-holder.

- V. Ramabhadra Nayudu, Zamindar, son of Venkataswamy Nayudu, Zemirdar, residirg at Vadagarai village, Periakulam taluk, Madura district—Assignee Decree-holder.
 - (1) Kathirayaswamy Naicker, zamindar, son of Thumbiasami Thoddappa Naicker, residing at Dhoddappanaickanur, Tirumangalam taluk; (2) Doraiswamy alias Thoddappa Naicker; (3) Thoddappa Naicker (undivided minor sons of the 1st defendant) represented by guardian Bommi Naicker, son of Chinthalu Bommi Naicker, residing at Kalluthu, Tirumangalam taluk; (4) Nallakamu Pillai, son of Parcemeera Alagu Pillai, residing at the said Thoddappanayakkanur; (5) Velayutha Nadan, son of Sinnappa Nadar, residing at Nakkalapatti attached to the said zamin; 5th deferdant died and his legal representatives Periya Aiya alias Chokkalirga Nadan ard Sirrappa Nadan were brought on record as defendants 6 and 7 as per order on C.M.P. No. 75 of 1901, dated 6th March 1901. The 2nd defendant died on 14th January 1904 kaving defendants (1) and (3) as his heirs. The 1st defendant also died on 15th November 1904 leaving as his heirs. The 3rd defendant, his son already on record, ard at other son (Respondent No. 8) Kathirayasami Naicker (minor) represented by his guardian Bommuthayammal, mother of the said defendants Nos. (3) and (8)—Defendants.

This is to certify that Mr. T. Aiyaswami Ayyar, vakil, on behalf of Mr. Ramabhadra Nayudu, assignee plaintiff, has been declared the purchaser at sale by public auction on the 22nd day of April 1907 of the property described in the sub-joined schedule in execution of decree in this suit, and that the sale has been duly confirmed by the court on the 1st day of July 1907.

உபகிராமங்கள் உள்பட மேற்படி தொட்டப்ப நாய்க்கனூர் ஜமீன் தாரிக்குச் சேர்ந்த கண்பா தொடப்பநாய்க்கனூர் கிராமத்தில் அயன் புஞ்சை தோட்டம் குளி 8,311-2-2-ம் அயன் புத்தூர் எல் கைக்கும் கிழக்கு ஆரியப்பட்டி எல்கைக்கும் தெற்கு, அம்பட்டபட்டி எல்கைக்கும் மேற்கு வேப்பனூத்து கிராம எல்கைக்கும் வடக்கு இதற்குள்பட்ட செம்பட்டி கிராமத்தில் அயன் புஞ்சை தோட்டம் குளி 1,161-0-3-ம் மேற்படி ஜமீன் தாரிக்குச் சேர்ந்த உப கிராமங்கள் சகிதமாயுள்ள மேற்படி கிராமங்களும் அவைகளில் 1-வது பிரதிவாதிக்குள்ள யாவத்து பாத்தியதையும் ஷே பிரதிவாதியின் லிக்கை ரெப்ரசெண்டேடிவ்களாக அடைந்திருக்கிற 1-வது பிரதிவாதியின் மக்களான டைலனர் 3-வது பிரதிவாதிக்கும் மற்தொரு மககுனை 8-வது பிரதிவாதி மைனர் கதிரையசாயி நாய்க்கருக்கும் பாத்தி

Doddappanayakkanur Zamin

யமாயும் மேற்படியார்கள் அனுபவத்திலிருக்கிற பண்ணே நிலங்கள் முழுவதும் சகல வித விருக்ஷ ஜாதிகளும் மேற்படி ஜமீந்தாருக்கு சேர்ந்த மாவடை மறவடை திட்டுத்திடல் மலே, குன்று, தோட் டம், வகையராவும் தருசு புரம்போக்கு வகையராவும் மேற்படி ஜமீந்தாருக்குச் சேர்ந்த யாவற்று சம்பத்துக்களும் அடங்கிய வரும்படிகளும் யாவத்து பாத்திய சுதந்தரங்களுக்கும் கிஸ்தி ரூ. 2,179–2–8 மேற்படி சொத்துக்கள் அடியிற்கண்ட வில்லங்கங்களுக்கு உள்படுத்தி ரூ. 70,250-க்கு எலம்.

Given under my hand and the seal of the Court this 25th day of July 1907.

வில்லங்கங்கள்.—(1) 1338/25—2—1905. ஷ தொட்டப்பநாய்க்கனூர் கஸ்பா கிராமத்தில் 1-ம் நெம்பர் பண்ணேக்கு சேர்ந்த புஞ்சைக்கு மால்:—பொன்னம்பலம் செட்டி புஞ்சைக்கும் மேற்கு, அய் யமூப்பன் தோப்புக்கும் வடக்கு, வெள்ளேய பிள்ளே புஞ்சைக்கும் தெற்கு, சூமராண்டி செட்டி புஞ்சைக்கும் இதக்கு இதற்குள்பட்ட ஐமீன் பைமாஷ் புஞ்சை 1148 நெம்பர் களர் 1 தரம் குளி 9-0-3 இதுவும் ஓடைக்கும் மேற்கு மைனர் 3, 8 பிரதிவாதிகளுக்காக ஷ மைனர்களின் தாயார் பொம்முத்தாயம்மானால் 25-0-1925-ல் தா. மாசாணக்குடும்பனுக்கு ஒத்தி வைத்திருக்கும் தோட்டத்துக்கும் வடக்கு, லக்ஷமண நாருயணய்யர் புஞ்சைக்கும் இழக்கு, சாமிகண்ணு நாய்க்கன் புஞ்சைக்கும் ஊரணிக்கும் தெற்கு, இதற்குட்பட்ட ஐமீன் பைமாஷ் தோட்டம் 88 நெம்பர் செவ்வல் 1 தரம் குளி 6-ல் வடபுரம் குளி 3-ம் அதிலிருக்கிற கணரும் இவைகளே ஷ பொம்முத்தாயம்மானால் கஸ்பா தொட்டப்ப நாய்க்கனூரிலிருக்கும் பரிமேல் மகு பிள்ளே மகன் நல்ல காமு பிள்ளேக்கு வருஷம் 5-க்கு ரூ. 400-க்கு ஒத்தி.

- 2. 1343/25—2—1905. ஷே தொட்டப்பநாய்க்குனூர் கிராமம் ஷெ 1-ம் நெம்பர் பண்ணேக்கு சேர்ந்த புஞ்சை தோட்டத்திற்கு மால்:— ஓடைக்கும் மேற்கு, மேல் கண்டபடி நல்ல காமு பிள்ளேக்கு ஒத்திவைக்கப்பட்டிருக்கிற தோட்டத்திற்கும் தெற்கு, கணபதிக்கோன் புஞ்சைக்கும் கிழக்கு பிரம்பு கல்படப்படி நிலத்துக்கும் வடக்கு, இதற்குள்பட்ட பைமாஷ் நெ. 88 செவ்வல் 1 தரம் புஞ்சை தோட்டம் குளி 3-ம் அதிலிருக்கிற கிணற்றையும் ஷெ பொம்முத்தாயம்மாளால் ஷெ தொட்டப்ப நாய்க்கனூரிலிருக்கும் காட்டிருளகுடும்பன் மகன் மாசாணக்குடும் இக்கு வருஷம் 5-க்கு ரூ. 300-க்கு ஒத்தி.
- 3. 1351/25-2-1905. டை 1-ம் நெம்பர் பணிணக்கு சேர்ந்த புஞ்சை தோட்டத்துக்கு மால்:— ஓடைக்கும் கிழக்கு, பள்ளர் கிணற்றிற்கும் தெற்கு, மா. கோடாங்கி குடும்பன புஞ்சைக்கும் கருவாயன் சுப்பன் புஞ்சைக்கும் மேற்கு, கோட்டைக்கும் வடக்கு, இதற்குள்பட்ட பைமாஷ் நெ. 1264 சானே முதல் தாம் புஞ்சை தோட்டம் குளி 4-12-0-ம் நெ. 1263 டி தரம் குழி 0-2-0-ம் அதைச் சேர்ந்த பிரம்புகளடத்திலிருக்கிற தெப்பத்தின் தண்ணீரும் சிறுகுளம் கரைக்கும் கிழக்கு, ஓடைக்கும் தெற்கு, முத்து ருவுத்தன் நிலத்துக்கும் மேற்கு, நல்ல காமு பின்னே புஞ்சைக்கும் வடக்கு இதற்குள் பைமாஷ் நெ. 222 கரிசல் இரண்டாந்தரம் புஞ்சை குழி 2-8-0 கோபால் நாய்க்கன் தோட்டத் திற்கும் தெற்கு-மேற்கு, ஓடைக்கும் வடக்கு, வன்னிய நாடான் புஞ்சைக்கும் கிழக்கு இதற்குள் பைமாஷ் நெ. 222 கரிசல் 2-ம் தரம் புஞ்சை குழி 1, டி ஓடைக்கும் தெற்கு ஐடீன் பண்ணே புஞ்சைக்கும் மேற்கு, முத்து முவுத்தர் புஞ்சைக்கும் வடக்கு-கிழக்கு, இதற்குள் பைமாஷ் நெ. 222 கரிசல் 2-ம் தரம் புஞ்சைக்கும் வடக்கு-கிழக்கு, இதற்குள் பைமாஷ் நெ. 222 கரிசல் 2-ம் தரம் புஞ்சைக்கும் வடக்கு-கிழக்கு, இதற்குள் பைமாஷ் நெ. 222 கரிசல் 2-ம் தரம் புஞ்சைக்கும் வடக்கு-கிழக்கு, இதற்குள் பைமாஷ் நெ. 222 கரிசல் 2-ம் தரம் புஞ்சைக்கும் வடக்கு-கிழக்கு, இதற்குள் பைமாஷ் நெ. 222 கரிசல் 2-ம் தரம் புஞ்சைக்கும் வடக்கு-கிழக்கு, இதற்குள் பைமாஷ் நெ. 222 கரிசல் 2-ம் தரம் புஞ்சைக்கும் வடக்கு தெழக்கு இதற்குள் கூறாய்க்க னூரி லிருக்கும் குமராண்டி தேவன் ராமத் தேவனுக்கு வருக்கும் 5-க்கு கூ. 600-க்கு ஒத்தே.
- 4. 1342/25-2-1905. டி நெ. 1 பண்ணேக்கு÷சேர்ந்த புஞ்சைக்குமால்:—நந்தவனத்தக்கும் வடக்கு, வண்டிப்பாடைக்கும் பேற்கு, சென்ன ஸ் டிக்குடும்பன் பஞ்சுசக்கும் தெற்கு கிலிரை டக்கும் இழக்கு இதற்குள் ஐமீன் பைமாஷ் புஞ்சை நெ. 1253 செவ்வல் இரண்டாந்தரம் குழி 3-8-0-க்கு மொலுக்குள் நெ. 1252 மணல் 3-ம் தரம் விநாயகர் மானிபம் குழி 6-8-0 இவைகளே டி பொம் முத்தாயம்மானால் ஷே தொட்டப்பநாய்க்கனூரிலிருக்கும் குருவி என்ற இபுருகிம் ருவுத்தர் மகன் வெள்ளேய்ய ருவுத்தருக்கும் கு. 150-க்கு ஒத்தி.
- 5. 1350/25-2-1905. ஷ நெ. 1 பண்ணேக்கு சேர்ந்த புஞ்சை மேல் நஞ்சை தோட்டத்திற்கு மால்:— ஓடைக்கும் தெற்கு, சு. பழனியாண்டி தோட்டத்திற்கும் கிழக்கு, சாமிக்கோன் புஞ்சைக்கும் வடக்கு, முத்துபின்னே புஞ்சைக்கும் பாதைக்கும் மேற்கு இதற்குள் தெ. 395 களர் 1-ம் தரம் குழி 2-8-0, நெ. 396 கரிசல் 1-ம் தரம் குழி 5-11-0 ஆக குழி 8-3-0 அதிலிருக்கிற கணறும் இவைகளே ஷெ பொம்முத்தாயம்மாளால் ஷெ தொட்டப்பநாய்க்கனூரிலிருக்கும் காதர் பாச்சா ருவுத்தர் மகன் அரபுசா முவுத்தருக்கு வருஷம் 5-க்கு ரூ. 550-க்கு ஒத்தி.
- 6. 1352/26-4-1905. ஷ நெ. 1 பண்ணிக்கு சேர்ந்த தோட்டத்திற்கு மால் :—பாதைக்கும் கிழக்கும் தெற்கும் பண்ணே புஞ்சைக்கும் தில்லே நாச்சியாயி புஞ்சைக்கும் மேற்கு, பண்ணே புஞ்சைக்கும் வடக்கு, இதற்குள்பட்ட தோட்டம் பைமாஷ் நெ. 225 கரிசல் 1-ம் தரம் குழி 2-5-0. ஷ நெம்பர் ஷே தரம் குழி 0-6-0 ஆக குழி 2-11-0 அதிலிருக்கிற கிண றும் இவைகளே ஷ பொம்முத்தா யம்மானால் ஷெ தொட்டப்பநாயக்கனுமிலிருக்கும் மீருக்கன்னி ருவுத்தர் மகன் காதர் ருவுத்த ருக்கு வருஷம் 5-க்கு 200 ரூபாய்க்கு ஒத்தி.
- 7. 1357/25-4-1905. ஷ தொட்டப்ப நாய்க்கனூர் ஐமீன் அய்யம்பட்டி கிராமம் புலத்தில் ஐமீன் பண்ணேக்குச் சேர்ந்த அம்மாகுளம் கண்மாய் நஞ்சை,புஞ்சை தரிசுக்கு மால்:—நல்லமாபட்டி க. முத்தணத் தேவன் தோட்டத்துக்கும் நக்கல்பட்டி அருஞ்சைல நாடான் தோட்டத்துக்கும் காழு ரெட்டி தெப்பத்துக்கும் மேற்கு, மலய நாடான் நஞ்சைக்கும் வச்சுமண தேவர் புஞ்சைக்கும், ராம மூப்பன் புஞ்சைக்கும் வடக்கு, சோணேத்தேவன், த.ப. சுப்பநாசாரி, சவுரி மூப்பன், வண்ணூர சாத்தான வகையரு புஞ்சை தோட்டங்களுக்கும் கிழக்கு, ரஸ்தாவுக்கும் புதுக்கோட்டை கொத்தசரளத்துக்கும் மலய நாடான் வகையரு புஞ்சை தோட்டத்திற்கு தெற்கு, இதற்குள்பட்ட மைமாக்க நெ. 3,063 படுகை 2-ந்தரம் பிரகரை நஞ்சை தோட்டத்திற்கு தெற்கு, இதற்குள்பட்ட மைமாக்க நெ. 3,063 படுகை 2-ந்தரம் பிரகரை நஞ்சை தோட்டம் புஞ்சை தருசுகள் உள்பட குழி 66-11-0 கண்மாய் நீர் பிடித் தரு நெ. 3092 படுகை 1-ம்தரம் குழி 26-5-1. ஷி கண்மாய்க்கு வருகிற பாப்பஞசாரி விடித் தனு நெ. 3092 படுகை களில் ஓடைத்தண்ணீராலும் நஞ்சை நிலங்கள் சாகுபடி செய்து கொள்ளுகிற பாத்தியமும் இவைகளே ஷி பொம்முத்தாயம்மானால் தொட்டப்பநாய்க்கனுர் வகை யரு ஜமீன் சேகரம் அய்யம்பட்டியிலிருக்கும் மாயாண்டித் தேவன் மகன் தொட்டப்பநாய்க்கனுர் வகை யறு ஐமீன் சேகரம் அய்யம்பட்டியிலிருக்கும் மாயாண்டித் தேவன் மகன் கெருப்பன தேவன் (1), (2) அங்க தேவன், (3) அம்மட்சி தேவன், (4) ஓச்சப்ப தேவன், (5) ஷெயூர் பெருமாள் தேவன் மகன் கருப்பண தேவன், (6) ஷெயூர் சொக்கலிங்கமாசாரி மகன் சங்கரலிங்கமாசாரி, (7) பேச்சி யம்மன்கோவில்பட்டி மாய தேவன் பெருமா தேவன், (8) நல்லமாபட்டி கன்னி தேவன் மகன் முத்தண தேவர் பேர்களுக்கு 1-வது லக்கதாரிடம் கு. 300-ம், 2-வது லக்கதாரிடம் கு. 200-ம்,

- 3-வது லக்கதாரிடம் ரூ. 300-ம், 4-வது லக்கதாரிடம் ரூ. 300-ம், 5-வது லக்கதாரிடம் ரூ. 300-ம், 6-வது லக்கதாரிடம் ரூ. 300-ம், 7-வது லக்கதாரிடம் ரூ. 400-ம் 8-வது லக்கதாரிடம் ரூ. 400 மாக பெற்றுக்கொண்ட ரூ. 2,500-க்கு வருஷம் 6-க்கு ஒத்தி.
- 8. 1345/25-2-1905. ஷ தொட்டப்பநாய்க்கனூர் கிராமம் நெம்பர் 1-ம் பண்ணேக்கு சேர்ந்த புகு சைக்கு மால்:—பைமாஷ் நெ. 203, கரிசல் 2-ந்தரம் குழி 15-9-0-ல் முத்துக்கருப்ப கோஞர் புஞ்சைக் கும் மேற்கு, ஷ பொம்முத்தாயம்மாளால் கெணபதி கோஞருக்கு ஒத்தி வைத்திருக்கிற புஞ்சைக்கும் வடக்கு, கணமாய் கரைக்கும் கிழக்கு, ஷ பொம்முத்தாயம்மாளால் கரம்பை கோனுக்கு ஒத்தி வைத்தி ருக்கிற புஞ்சைக்கும் தெற்கு இதற்குள் புஞ்சை குழி 6-1-2. இதை ஷ பொம்முத்தாயம்மாளால் ஷ தொட்டப்பநாய்க்கனூர் ஐமீன் சேகரம் புதுப்பட்டியிலிருக்கும் முனியாண்டி கோஞர் மகன் முத் துக்கருப்ப கோனுக்கு வருஷம் 5-க்கு கு. 200-க்கு சத்தி.
- 9. 1339/25-2-1905. ஷ திராமம் ஷ 1 ம் நெம்பர் பண்ணேக்கு சேர்ந்த புஞ்சைக்கு மான் :— பைமாஷ் 203-ம் நெம்பர் கரிசல் 2-ம் தரம் குழி 15-9-0-ல் ராமசாமி நாய்க்கன் புஞ்சைக்கும் மேற்கு-வடக்கு, கண்மாய் கரைக்கும் கிழக்கு, ஷ பொம்முத்தாயம்மாளால் முத்துக்கருப்ப கோனுக்கு ஒத்திவைத்திருக்கிற புஞ்சைக்கும் தெற்கு, இதற்குள் புஞ்சை குழி 6-4-2 இதை ஷ பொம்முத் தாயம்மாளால் ஷ தொட்டப்பநாய்க்கனுர் ஐமீன் புதுப்பட்டியிலிருக்கும் அய்யண கோஞர் மகன் கெணபதி கோனுக்கு வருஷம் 5-க்கு ரூ. 200-க்கு ஒத்தி.
- 10. 1355/25-2-1905. ஷ தொட்டப்பநாய்க்கனூர் கிராமம் புலத்தில் ஜமீன் 1-: நெம்பர் பண்ணேக்குச் சேர்ந்த புஞ்சைக்கு மால்:—பைமாஷ் ஷ 203-ம் நெம்பர் கரிசல் 2-ம் தரம் குழி 15-9-0-ல் முத்துகருப்ப கோன் புஞ்சைக்கும் மேற்கு, ஷ யானுக்கு ஷ பொம்முத்தாயம்மாளால் 25-2-05-ல் ஒத்திவைத்திருக்கிற புஞ்சைக்கும் வடக்கு, கண்மாய் கரைக்கும் கிழக்கு, முருக கோன் புஞ்சைக்கும் தெற்கு, இதற்குள் புஞ்சை குழி 3-2-0 இதை ஷ பொம்முத்தாயம்மாளால் ஷ தொட்டப்பநாய்க்கனூர் ஜமீன் புதுப்பட்டியிலிருக்கும் கருப்ப கோன் மகன் கருப்ப கோனுக்கு வருஷம் 5-க்கு ரூ. 100க்கு ஒத்தி.
- 11. 1349/25-2-1905. ஷ கிராமம் ஷ 1-ம் நெம்பர் பண்ணேக்கு சேர்ந்த புஞ்சைக்கு மாஸ் :— கோட்டாண்டி புஞ்சைக்கும் கிழக்கு, ரஸ்தாவுக்கும் தெற்கு, கருகட்டா ஓடைக்கும் கொட்டாண்டி புஞ்சைக்கும் கிழக்கு, ரஸ்தாவுக்கும் தெற்கு, கருகட்டா ஓடைக்கும் கொட்டாண்டி புஞ்சைக்கும் மேற்கு, ஜமீன் பண்ணே நிலத்துக்கும் வடக்கு, ஜமீன் பைமாஷ் நெ. 1176 மணல் 1-ம் தரம், குழி 1-7-2 ஷே மாலுக்குள் நெ. 1178 மணல் 1-ம் தரம், குழி 0-5-2 ஷ மாலுக்குள் நெ. 1179 மணல் 1-ம் தரம், குழி 1-14-1 ஷ மாலுக்குள் நெ. 1180 மணல் 1-ம் தரம், குழி 1-13-3 ஷ மாலுக்குள் நெ. 1181 1-ம் தரம், குழி 8-0-0 இவைகளே ஷ பொம்முத்தாயம்மானால் ஜமீன் கஸ்பா தொட்டப்பநாய்க்க னூரிலிருக்கும் சுப்ப தேவன் மகன் பழனியாண்டி தேவனுக்கு வருஷம் 5-க்கு ரூ. 220க்கு ஒத்தி.
- 12. 1340/25-2-1905. ஷ சிராமம் ஷ 1-ம் நெம்பர் பண்ணேக்குச் சேர்ந்த புஞ்சை தோட்டத்துக்கு மால்:—செங்குளத்துக்கும் மேற்கு, சிழமேல் பானதக்கும் வடக்கு, ஓட்டக்கோவில் பாரைக்கும் சிழக்கு, விநாயகர் கோவில் மானியம் ஜமீன் உளவுக்கும் தெற்கு, இதற்குள் புஞ்சை தோட்டம் நெ. 1251 மணல் 3-ம் தரம், குழி 2-6-0 அதிலிருக்கிற கிணரும் ஷ நிலத்திலிருக்கிற மாமரம் கொய்யா மரங்களில் வருகிற மககுலிலுள்ள பேர்பாதி பாத்தியமும் இவைகளே ஷ பொம்முத் தாயம்மானால் ஜமீன் கஸ்பா தொட்டப்பநாயக்கனூரிலிருக்கும் அ. முத்த தேவன் அம்மமுத்து தேவனுக்கு வருஷம் 5-க்கு ரு. 100க்கு ஒத்தி.
- 13. 1354/9-3-1905. ஷ சிராமம் 1-ம் நெம்பர் பண்ணேக்கு சேர்ந்த புஞ்சைக்கு மால்:— சு. பழனியாண்டி தேவன் புஞ்சை தோட்டத்திற்கும் மேற்கு, கட்டுகால் பாதைக்கும் தெற்கு, வாழை சிணற்றுக்கும் கொடிக்கால் பண்ணே புஞ்சைக்கும் சிழக்கு, கணக்கு மானியத்துக்கும் வடக்கு, இதற்குள்பட்ட பைமாஷ் புஞ்சை நெ. 266 மணல் 2-ம் தரம், குழி 3-9-2 ஷ மாலுக்குள் நெ. 265 கரிசல் 1-ம் தரம், குழி 3-14-1-ல் கீழ்புரம் குழி 0-14-1 ஆக் நெ. 2-க்கு குழி 4-7-3 இவைகளே ஷ பொம்முத்தாயம்மானால் கஸ்பா தொட்டப்பநாய்க்கனூரிலிருக்கும் சுப்ப தேவன் மகன் கந்தசாமி தேவனுக்கு வருஷம் 5-க்கு ரூ. 150க்கு ஒத்தி.
- 14. 1341/25-2-1905., ஷ கிராமம் ஷ 1-ம் நெம்பர் பண்ணேக்குச் சேர்ந்த புஞ்சைக்கு மால்:— கட்டுக்காலுக்கும் மேற்கு, ஒ. ரெங்கன் பட்டய புஞ்சைக்கும் வடக்கு, அருணுசலம் பிள்ளே உளவுக்கும் கட்டாப்புக்கும் கிழக்கு, சேவுக ராமன் புஞ்சைக்கும் தெற்கு, இதற்குள்பட்ட புஞ்சை பைமாஷ் நெ. 1656 மணல் 2-ம் தரம், குழி 4-4-0 திண்பேரில் ஷ கஸ்பா தொட்டப்பநாயக்கனூரிலிருக்கும் வீரிய மணியகாரன் மகன் சுப்பய மணியகாரருக்கு வருஷம் 5-க்கு ரூ. 40க்கு ஷ பொம்முத்தா யம்மாளால் ஒத்தி.
- 15. 1348/25-2-1905. ஷி கிராமத்தில் ஷெ 1-ம் நெம்பர் பண்2ணக்கு சேர்ந்த புஞ்சைக்கு மால்:—வெள்ளய கோன் புஞ்சைக்கும் வடக்கு, பாதைக்கும் கிழக்கு, கொடிக்காலடிக்கும் தெற்கு, தில்2 நாச்சியம்மாள புஞ்சைக்கும் மேற்கு, இதற்குள் பைமாஷ் புஞ்சை நெ. 258 களர் 1-ம் தரம், குழி 2-9-1 ஷெ பொம்முத்தாயம்மாளால் தொட்டப்பநாய்க்கனூர் ஐமீன் புதுப்பட்டியிலிருக்கும் கருப்பண செட்டி மகன் சோலே செட்டிக்கு வருஷம் 5-க்கு ரூ. 50க்கு ஒத்தி.
- 16. 1347/9-3-1805. ஷ சிராமத்தில் ஷ 1-ம் நெம்பர் பண்ணேக்குச் சேர்ந்த புஞ்சைக்கு மால்:— வெள்ளேபட்டரை ஓடைக்கும் வடக்கும், கிழக்கும், மாணிக்க நாடான் புஞ்சைக்கும் தெற்கு, லெச்சும் அரசன் புஞ்சைக்கும் மேற்கு, இதற்குள் பைமாஷ் புஞ்சை நெ. 903 மணல் 2-ம் தரம், புஞ்சை குழி 3-4-0 ஷே மாலுக்குள் நெ. 904 மணல் 3-ம் தரம், புஞ்சை குழி 33-2-1 ஆக நெ. 2-க்கு குழி 36-6-1 இதை கஸ்பா தொட்டப்பநாய்க்கனூரில் இருக்கும் கருப்பண சாம்பான் மகன் ஆண்டி சாம்பானுக்கு ஷெ பொம்முத்தாயம்மானால் வருஷம் 5-க்கு ரூ. 150க்கு ஒத்தி.
- 17. 1423/9-3-1905. ஷ சிராமத்தில் ஷ 1-ம் நெம்பர் பண்ணேக்குச் சேர்ந்த தோட்டத்துக்கு மால்:—வயிரவ தேவன் புஞ்சைக்கு மேற்கு, வீர தேவன் நிலத்துக்கும் வடக்கு, மெய்யன் பெரியணன் புஞ்சைக்கும் சிழக்கு, ஓடைக்கும் தெற்கு, இதற்குள் தோட்டம் நெ. 562 மணல் 2-ம் தரம் குழி 6-1-0 ஷே மாலுக்குள் நெ. 563 ஷே தரம் குழி 0-4-0 அதிலிருக்கிற கிணறும் இவைகளே ஷெ பொம்முத்தாயம்மாளால் ஷெ தொட்டப்பநாய்க்கனுர் ஐமீன் சடயாண்டிபட்டியிலிருக்க கும் பெரியகருப்ப தேவன் மகன் ஒச்சா தேவனுக்கு வருஷம் 5-க்கு ரூ. 100க்கு ஒத்தி.

- 18. 1346/10-3-1905 ஷ கிராமத்தில் 1-ம் நெம்பர் பண்டீணக்குச் செர்ந்த புஞ்சைக்கு மால்:— சாமிக்கண்ணு நாயக்கர் புஞ்சைக்கும் தெற்கு, பாதைக்கும் மேற்கு, வீரம்மாளுக்கு ஷ பொம்முத் தாயம்மாளால் ஒத்திவைத்திருக்கிற புஞ்சைக்கும் வடக்கு, கோபால் நாயக்கர் புஞ்சைக்கும் கிழக்கு, இதற்குள் பைமாஷ் புஞ்சை நெ. 147 செவ்வல் 1-ம் தரம் குழி 13-6-2-ல் வடபுறம் குழி 5-9-0 இதை ஷ பொம்முத்தாயம்மாளால் தொட்டப்பநாய்க்கனூர் ஐமீன் புதுப்பட்டியிலிருக்கும் பெரிய கருப்ப கோன் மகன் முத்துமுருக கோளுருக்கு வருஷம் 5-க்கு கு. 200க்கு ஒத்தி.
- 19. 1424/25-2-1905 ஷ கிராமத்தில் ஷ 1-ம் நெம்பர் பண்ணேக்குச் சேர்ந்த புஞ்சை தோட்டத் திற்கு மால்:—கண்மாய் கரைக்கும் கிழக்கு, மூக்க நாடான் புஞ்சைக்கும் தெற்கு, மேற்படியான் புஞ்சைக்கும் வண்டிப்பாதைக்கும் மேற்கு, ஓடைக்கும் வடக்கு, இதற்குள் பைமாஷ் நெ. 1232 களர் 1-ம் தரம் புஞ்சை குழி 20-ல் மேற்புறம் புஞ்சை தோட்டம் குழி 10-ம் அதிலிருக்கிற கிணறும் இவைகளே ஷ பொம்முத்தாயம்மாளால் கஸ்பா தொட்டப்பநாயக்கனூரிலிருக்கும் மதார் ராவுத்தர் மகன் சிக்கந்தர் ராவுத்தருக்கு வருஷம் 5-க்கு ரூ. 350க்கு ஒத்தி.
- 21. 1350/25-2-1905 ஷ சொமத்தில் 1-ம் நெம்பர் பண்ணேக்குச் சேர்ந்த புஞ்சை தோட்டத்துக்கு மால்:—கண்மாய் கரைக்கும் கிழக்கு, மூக்க நாடான் புஞ்சைக்கும் தெற்கு, ஷெ யார் புஞ்சைக்கும் வண்டிப்பாதைக்கும் மேற்கு, ஓடைக்கும் வடக்கு, இதற்குள் புஞ்சை தோட்டம் பைமாஷ் நெ. 1232 களர் 1-ம் தரம் குழி 20-ல் கீழ்புரம் குழி 10-ம் அதிலிருக்கிற கிணரும் இவைகளே ஷெ பொம்முத் தாயம்மானால் கஸ்பா தொட்டப்பநாய்க்கனூரிலிருக்கும் மீரு உசன் ராவுத்தர் மகன் கதுவான் ராவுத்தர் மகன் புதூர் ராவுத்தர் 2 பேர்களுக்கு ரூ. 350க்கு வருஷம் 5-க்கு ஒத்தி.
- 22. 1244/25-2-1905 இ. கிராமத்தில் ஷ 1-ம் நெம்பர் பண்ணேக்குச் சேர்ந்த புஞ்சைக்கு மால் :— அரண்மின பண்ணே நிலத்துக்கும் வாய்க்காலுக்கும் கிழக்கு, தெற்கு, மேற்கு தில்லநாச்சியம்மான புஞ்சைக்கும் வடக்கு, இதற்குள் பைமாஷ் புஞ்சை நெ. 264 கரிசல் 2-ம் தரம் குழி 2-10-0 அதைச் சேர்ந்த புறம்போக்கில் வாழை கிணத்து தெப்பத்துத் தண்ணீரும் இவைகளே ஷ பொம்முத் தாயம்மானால் கஸ்பா தொட்டப்பநாய்க்கனூர் உள்கடை புதுப்பட்டியிலிருக்கும் செருவ கோஞர் மகன் நாட்டாமை கிராம முனிசீப் பெரியசாமி செருவகோனுக்கு வருஷம் 5-க்கு ரூ. 150க்கு ஒத்தி.
- 23. 1356/25-2-1905 ஷ திராமத்தில் ஷ 1-ம் நெம்பர் பண்ணேக்குச் சேர்ந்த புஞ்சைக்கு மால்:—
 பூவன தேவன் தோட்டத்துக்கும் மேற்கு, ஷெ யான் புஞ்சைக்கும் தெற்கு, 25-2-1905-ல் காதர்
 மொய்தீன் ராவுத்தருக்கு ஷ பொம்முத்தாயம்மாளால் ஒத்திலைத்திருக்கிற புஞ்சைக்கும் கிழக்கு,
 வீரண தேவன் வ. சுப்பிரமணிய தேவன் புஞ்சைக்கும் வடக்கு இதற்குள் பைமாஷ் நெ. 1116
 மணல் 1-ம் தரம் புஞ்சை குழி 10-14-2 ஷ நெம்பர் ஷ தரம் புஞ்சை குழி 3-14-2 ஆக
 புஞ்சை குழி 14-13-0 இதை ஷெ பொம்முத்தாயம்மாளால் ஷெ கஸ்பா தொட்டப்பநாய்க்கனுரி
 லிருக்கும் சுப்பிரமணிய மூப்பன் மகன் கருப்பண மூப்பனுக்கு வருஷம் 5-க்கு ரூ. 350க்கு ஒத்தி.
- 24. 1497/25-4-1905 ஷ சொமம் ஷ 1 நெம்பர் பண்ணேக்குச் சேர்ந்த புஞ்சை தோட்டத்துக்கு மால்:—வாழைக்கிணறு காட்டுக்கும் மேற்கு, தருசுக்கும் வடக்கு, கட்டுக்கால் பாதைக்கும் கிழக்கு, ராம தேவன் தோட்டத்துக்கும் தெற்கு, இதற்குள்பட்ட பைமாஷ் நெ. 261 கிசல் 2-ம் தரம் குழி 1-3-1 ஷ நெம்பர் களர் 1-ம் தரம் குழி 1-4-0 ஷ நெம்பர் மணல் 2-ம் தரம் குழி 0-9-0 ஆக குழி 3-0-1 அதற்குள்ள தெப்பத்து தண்ணீர் பாத்தியமும் இவைகளே ஷ பொம்முத்தாயம்மானால் திருமங்கலம் தாலூகா சிக்கம்பட்டியிலிருக்கும் சின்னப்பெருமாள் கோணுன் மகன் வீரண கோணுக்கு வருஷம் 5-க்கு கு. 404க்கு ஒத்தி.
- 25. 1353/9-3-1905 ஷ கிராமம் ஷ நெம்பர் பண்ணேக்குச் சேர்ந்த புஞ்சைக்கு மால்:— அய்ய மூப்பன் தோப்புக்கும் கிழக்கு, கட்டுக்கால் பாதைக்கும் இருளக்குடும்பன் புஞ்சைக்கும் தெற்கு, நா. கருப்பண மூப்பனுக்கு ஷ பொம்முத்தாயம்மானால் ஒத்திவைத்திருக்கிற புஞ்சைக்கும் மேற்கு, கில்லோடைக்கும் வடக்கு, இதற்குன்பட்ட பைமாஷ், புஞ்சை நெ. 1116 மணல் 1-ம் தரம் குழி 7 இதை ஷ பொம்முத்தாயம்மானால் கஸ்பா தொட்டப்பநாய்க்கனூரிலிருக்கும் கின்னய்யா ராவுத்தர் மகன் காதர் மொய்தீன் ராவுத்தருக்கு வருஷம் 5-க்கு ரு. 100க்கு ஒத்தி.

(Signed.) ARTHUR F. PINTEAI,

District Judge.

Stamped. District and Sessions Court, Madura. Received 22nd and 26th July 1907. (Initialed) D. S., Sheristadar. Return. District and Sessions Court of Madura. Returned to Petitioner's vakil as per order on M.P. No. 134 of 1907. (By order) (Initialed)—Not clear, for Sheristadar, 17th September 1907. C.C. No. 4 of 1907. Exhibit A, dated 18th January 1908. Stamped—District Munsif's Court, Tirumangalam. Received, dated 7th September 1909. Gl. No. 4022, 14/I. Filed. District Munsif's Court of Tirumangalam. O.S. No. 302 of 1909. Produced on the 7th September 1909 by defendant and filed on the 9th December 1909 as Exhibit I. (Initialed) Not clear, District Munsif.

Return. District Court, Madura. Returned to petitioner's vakil, Mr. T. A. Ayyaswami Ayyar, as per order on M.P. No. 381 of 1914, dated 12th August 1914. (By order) (Initialed)—Not clear, for Sheristadar, dated 15th August 1934. Stamped. District Munsif's Court, Tirumangalam. Received, 27th July 1934. (Initialed) R.A., Head clerk. G.L. No. 6246.

(True copy)

Memorandum by M.R.Ry. C. Vemba Ayyar Avargal, Mittadar, Vairavankulam, Tenkasi taluk, dated 3rd January 1938.

The mittadar and the ryots have by mutual understanding come to an agreement that a permanent average rent of Rs. 11 (rupees eleven) per acre of land should be levied taking into consideration the fertility, the classification of the lands and the fource and means of irrigation of the lands and the parties are hitherto conducting themselves as stated above, i.e.,

Rs. 15 per acre for No. I lands.

Rs. 12 per acre for No. II lands.

Rs. 10 per acre for No. III lands.

The mittadar and the ryots came to the above understanding in 1906 without any difference of opinion and it is being strictly adhered to by both the parties. There is no room rather no necessity in this mitta to have the paddy cultivated in the lands to be divided among the mittadar and the ryots. Before the said agreement, it was the custom to divide the produce of the land into two equal parts, the mittadar teking one part and the ryot the other. Since after 1906 money rent has been fixed no division of produce was effected till now.

- 2. The road-cess levied by the Government is being paid half by the mittadar and the other half being contributed by the ryots proportionately. Besides this as per the usual custom the neerganti fees, thotti fees and barber fees is collected from the ryots at Rs. 2 per acre. In addition to the above, two marakals of paddy per 1½ acres of land is being given to the pusari of Amman Sastha temple.
- 3. There are eight tanks and three channels in this mitta for irrigation purposes. It is the usual custom in this mitta to repair the said irrigation sources whenever necessary and to collect the cost of the same from the ryots. The same will amount to Rs. 200 per annum. No lands in the water catchment area are allowed to be cultivated.
 - 4. After 1908, lands measuring 2 acres and 38 cents are allowed to be cultivated.
- 5. The rent is being collected from the ryots by No. 10, Kethwari accounts and No. 14, Thandal Varuz accounts. These two accounts are the most important.
- 6. The total amount of rent to be collected is Rs. 9,201-1-2. The actual amount of rent collected is Rs. 8,401-1-2.
- 7. About 10 pattadars only of about 535 pattadars have leased their lands at 6 kottas of paddy per acre of nanja.
- 8. Quit-rent per acre is As. 14-2. Srothriam (responsibility rent) is Rs. 2-12-0 per acre.
- 9. The area of such lands is 4 acres. The total area of the mountain is about 2,000 acres. Since the previous mittadars have cut down the whole forest, the whole of the mountain area is at present reserve.

Usual rate.

						DO.	Α.	P.
Every head-load of firewood	• •		••	• •	• •	0	1	0
Every cart-load of firewood	• •	• •		***		1	0	0
Every head-load of green leaves		• •				0	1	0
Every head-load of sticks and wo	od for	r agricu	ıltural	purpos	es	0	6	0

Besides woods are charged according to measurement at 12 annas per foot. 10.—

•			ACS.
Own pannai nanjai lands	• •	 	124.94
Punjai lands including gardens		 	101:47

This is under the private enjoyment of the mittadars from time immemorial. The self same practice is now being continued.

11. No survey either by Government or by the mittadar is being done till now.

This Viuravankulam mitta is included in the Chokkampatti zamin. It was divided into 18 mittas and put to auction for arrears for credit of Chokkampatti Zamindar. One Ramasamy Chettiyar, Devakottah, Ramnad district, took this Vairavankulam mitta in auction. The same was sold to Lakshmanan Chettiyar of Devakottah on 18th September 1879 and he in his turn sold it to Puduvai Adiappa Annusami Mudaliyar on 31st January 1882. He enjoyed it and after his death his sons (1) A. Thambiappa Mudaliyar and (2) A. Mariadas Mudaliyar got it as per partition award, dated 7th November 1896. They enjoyed it till recently. They sold it on 30th June 1937 to one Vemba Ayyar, son of Chidambaram Ayyar of Trivandrum and he is in enjoyment of the same as per the saledeed. Sanad is given for the whole of Chokkampatti zamin. A copy of the same is herewith enclosed.

Vairavankulam Mitta]

The annual peshkash due to the Government is more than Rs. 5,000 which we pay regularly without any default. We first pay our dues to Government and then issue pattas to the ryots, collect the rents from them giving them indulgence and accommodating them, though the rents are more than two years in arrears. The rents paid by the ryots are not more than the rates prevailing in the neighbouring ayan lands. To wipe off the arrears therefore for the following faslis (1344 and 1345) is unjust. We therefore pray that having regard to the peshkash we have to pay to Government no loss may be caused to us, and justice rendered.

20th February 1905.

Sunnud-i-milkiat istimrar, or Deed of permanent settlement granted by the Governor in Council of Fort Saint George to Carunaliah Valangapuli Tevar, Zamindar of Chokkampatti.

It is known to the zamindars, talukdars, mirasdars, ryots and all cultivators of land in the territories subject to the Government of Fort Saint George, that from the earliest period of time, the public assessment of the land revenue was never fixed; but that according to that established practice of Asiatic Governments, the assessment of the land revenue fluctuated without any fixed principles for the determination of the amount; and without any security to the zamindars, or other persons, for the continuance of a moderate land tax. On the contrary, frequent enquiries were instituted by the Ruling Power, whether Hindu or Muhammadan, for the purpose of augmenting the assessment of the land revenue: and it was customary to regulate such augmentations by the enquiries and opinions of the local officers appointed by the Ruling Power for the time being. In the attainment of an increased revenue on such foundations, it was usual for the Government to deprive the zamindars, and to appoint persons on its own account to the management of the zamindaris, thereby reserving to the Ruling Power the implied rights that such a mode of administration must be injurious to the permanent prosperity of the Country by obstructing the progress of agriculture, population, and wealth, and destructive to the comfort of individual persons by diminishing the security of personal freedom, and of private property.

2nd. The British Government, impressed with a deep sense of the injuries arising to the State and to its subjects, from the operation of such principles, resolved to remove from its administration so fruitful a source of uncertainty and disquietitude to grant to zamindars and other landholders, their heirs and successors, a permanent property in their land in all time to come; to fix for ever a moderate assessment of public revenue on such lands which should never be liable to change under any circumstances to institute Courts of Judicature for the protection of these valuable rights; and to secure to every description of its native subjects, under the operation of the fixed and defined laws the free exercise of the religious institutions and domestic usages of their ancestors.

3rd. In conformity with these principles, the zamindari of Chokkampatti was permanently assessed and conferred on your ancestors; but unhappily it became necessary through the default of your late father to sell the said estate, which was then purchased and has since been retained by the British Government.

It has now pleased the Government of Her Majesty the Queen to restore the said estate to you, and in conformity with this intention the Honourable the Governor in Council confers on you this Sannud-i-milkiat istimrar or deed of permanent settlement, subject to the conditions of which you shall henceforth hold the said zamindari.

4th. The assessment of your zamindari has been fixed at the same sum as was annually payable by your late father, viz.; Kar Pagodas 7,300 and this sum is hereby accordingly declared by the Sunnud to be the permanent annual jumma of your zamindari.

5th. This permanent assessment of the land tax on your zamindari is exclusive of the revenue derived from the manufacture and sale of salt, and saltpetre, exclusive of the sayer, or duties of every description whether by sea or land the entire administration of which the Government reserves to itself; exclusive of the abkari or tax on the sale of spirituous liquors and intoxicating drugs; exclusive of the excise which is or may be levied on commodities or articles of consumption; exclusive of all taxes, personal and professional as well as those from markets, fairs and bazaars; exclusive of Lakheraj lands (lands exempt from the payment of public revenue) and of all other alienated lands paying a small quitrent (which quit-rent unchargeable by you is included in the assets of your zamindari) and exclusive of all lands and roossooms heretofore appropriated to the support of the police establishment. The Government reserves to itself the entire exercise of its discretion in continuing or abolishing, temporarily or permanently, the articles of revenue included, according to the custom and practice of the country, under the several heads above stated.

6th. You shall regularly call in all seasons the amount of the permanent assessment above fixed; the remissions which have occasionally been granted according to the custom of the country on account of drought, inundation, or other calamity of the season shall now cease, and never be revived and if, which God forbid, you should fail to discharge your engagements, your zamindari and your personal property shall be answerable for the consequence of such failure.

7th. You shall be at free liberty to transfer, without the previous consent of Government, or of any other authority, to whomsoever you may think proper either by sale, gift, or otherwise, your proprietary regent in the whole, or in any part of your zamindari such transfers of your land shall be valid, and recognized by the courts and officers of Government, provided they shall not be repugnant to the Muhammadan or the Hindu laws, or to the Regulations of the British Government; but unless such sale, gift, or transfer, shall have been regularly registered at the office of the Collector and unless the public assessment shall have been previously determined, and fixed on such separated portions of your estate by the Collector; such sale, gift, or transfer, shall be of no legal force or effect; nor shall such transaction exonerate you from the payment of any part of the public land tax assessed on your entire zamindari previously to such transfer; but your whole zamindari shall continue to be answerable for the total land tax, in the same manner as if no such transaction had occurred.

8th. In the event of sale of any part of your zamindari for the liquidation of arrears of the assessment; or in satisfaction of the decree of a court of judicature or in the event of the transfer of any part of your zamindari by gift, sale or otherwise; you shall furnish the Collector with true and correct accounts of your entire Zamindari, and of the portion of your zamindari to be separated, for a period not less than the three years preceding such sale or transfer, in order of the due proportion of the public revenue may be paid thereon. The assessment to be settled on the separated parts of your lands, shall always bear the same proportion to the actual produce of the separated portion, as the total permanent jumma on your zamindari bears to the actual produce of the whole zamindari; so that, if the accounts to be furnished by you should be correct no partial assessment can happen; nor any increase of the fixed jumma be ever made under whatever changes or improvements your interests or your pleasure may lead you to introduce into the zamindari.

9th. In order that you may at all times be enabled to comply with the conditions of the 8th article of this sunnad, by which you are bound to furnish true and correct accounts of your zamindari when required by the Collector you shall support the regular and established number of karnams in the several villages of your zamindari. The karnams shall be appointed from time to time by you, and shall obey all regular orders issued by your authority, but they shall not be removed from their offices except by a sentence by a court In the event of your having or of your under farmers, tenants or ryots having cause of complaint against the ka:nam of any village, for a breach of duty, you shall be at liberty to institute, at your own peril a suit in the adalat of the zilla, for the purpose of bringing such karnam to trial and punishment, but in the event of your dispossessing a karnam of his office without such previous regular process, you shall be liable to make such satisfaction for the injury as the adalat of the zilla may decree. a karnam may be dismissed from his office by the sentence of a court of judicature you shall in the first instance, select a successor from the family of the last incumbent, provided any number of that family shall be capable of the duty of the karnam, but if no number of it shall be capable of discharging that duty, you shall exercise your discretion in the appointment of a proper person. The name of the person appointed to succeed shall be reported to the Collector.

10th. The Government having charged itself with the maintenance of the police of the country, will defray the entire expense of that establishment, you shall nevertheless did and assist its affairs in apprehending and securing offenders of all description; and you shall enquire and give notice to the Magistrates of all robbers or disturbers of the public peace, who may be found or who may seek refuge in your zamindari.

11th. You shall enter into engagements with your ryots either for a rent in money or in kind; and shall, within a reasonable time, grant to each ryot, a putta or cowle, clearly defining the amount to be paid to him, and explaining every condition of the engagement; and you shall grant, or cause to be granted regular receipts to the ryots for all discharges in money or in kind made by them to you, or for your account. If after the expiration of a reasonable period of time from the execution of your cabooleat, you shall neglect or shall refuse to comply with your demand of your under-facmers, or ryots, for the puttas and receipts above mentioned, you shall be liable to be sued in the Udalat of the zilla, and you shall also be liable to such damages as may be decreed by the Udalat to the complainant.

12th. And whereas during the period your zamindari was in the possession of Government, various rights and benefits have been acquired by the ryots under settlements with the officers of Government, and outlay has been made by ryots in the expectation that the Zamindari would continue in the possession of Government and it is just and necessary that rights and interests thus acquired should not be affected by the restoration of the Zamindari to you, it is further a condition of this sannad that you shall scrupulously respect and preserve all such rights, interests and benefits acquired as aforesaid, and be answerable to the constitutent tribunals for any infringement of them.

13th. The foregoing conditions contain affabstract of the obligations and duties which you shall incur, and of the rights which you have acquired under the constitution erected for the security, protection, and prosperity of the subjects of the British Government, but for the enlargement of that constitution and for improvement of the condition of the people the Governor in Council will continue from time to time enact such Regulations, as experience may suggest, or the progress of the human affairs render necessary. Such regulations will be administered by an independent Judge in constituted Courts of Judicature, governing their decisions by the Laws only. The decrees of these courts will be founded on the Regulations of Government printed, published, and translated, for the information and security of its subjects; and on the institutes of the Hindu or the Muhammadan laws which are also open to the enquiry of all persons; the proceedings of the Udalat will be held in open courts accessible to persons of every description; all parties will be at liberty to attend to their own interest by their presence in the courts during such proceedings, or to employ their vakils with such instructions regarding the mode of prosecution, or defence, as may appear to be most eligible to themselves, the sentences of the Courts will be pronounced in the same public manner and executed by Civil authority, without the interposition of Military force; the Collectors, and other public servants of the Government, will be compelled to appeal to the Courts of Judicature for the adjudication of all cases, in which by virtue of their offices they may be parties; and finally the greatest practicable degree of security has been extended to the Native subjects of the British Government by the establishment of a gradation of Appeals.

14th. Being therefore sensible of the benefits conferred on you by these institutions, and confident of enjoying the fruits of your industry, you shall be punctual in your engagements with Government, you shall conduct yourself with good faith towards your ryots, whose prosperity is in separably connected with your own; you shall treat them with tenderness; encourage them to improve and extend the cultivation of the land, and lay the foundations of your own happiness in the permanent prosperity of your Zamindari.

15th. Continuing to perform the above stipulations and to perform the duties of allegiance to the British Government, its Laws and Regulations, you are hereby authorized and empowered to hold in perpetuity to your heirs, successors, and assigns, at the permanent assessment herein named, the Zamindari of Chokampatti.

Given in Fort St. George this the first day of August by and in the name of the Honourable the Governor in Council.

Seal.

Mitta]

```
(Signed) C. E. Trevelyan.
      ) Patrick Grant.
         Walter Elliot.
```

Entered in the Secretary's Office.

By order of the Honourable the Governor in Council.

(Signed) J. D. Bourdellon, Secretary to Government.

(True copy)

(Signed) [Not legible], Under Secretary to Government.

Zamin

Memorandum by Mr. G. A. Barber, lessee, Gandamanayakanur zamindari, dated 6th January 1938.

Statement showing the rate of rent prevailing villages with particulars reference to crops grown etc., cesses, etc., tanks and water-sources, etc., waste land, accounts, demand and collections subletting of patta lands, inams, etc., nature of forest, etc., extent of provide land, etc., and about the survey in Gandamanayakkanur estate, Periyakulam taluk, Madura district.

about the	survey in Ganda	шападаккана	restate, re	TIYAKUTAMI VAI		TRELICE.
Names of villages.	The rates of rent prevailing in villages in the estates with particular reference to crops grown and the quality of the soil and facilities for irrigation. In cases where refer is			levies or cesses collected by the Zamindar or Pro- prietors. The number of tanks and other water-sources in the estates, and		The extent of water land that has been assigned for cultivation since 1908.
(1)		(2) 1 panam = Re. 0-	3_4	(8)	(4)	(5)
Warasingapuram	The prevailing rate of rer per kuli. The crops combodia cotton, Sal land is five panams Black soil. Irrigated also wells dug in dry is raised. The assess Four panams is levier vation over and above is paid in kind. The estince 1875.	nt for dry main is two raised are cereal co ady soil. The rent per kuli. Paddy is by tank water. Ti land. Chillies, chois cent is six panams 1 i per kuli for tobac e the tharam rate.	panams and cess for wet as raised. cess here are of t. hm, etc., man her kull. by co culti- No rent	and two pies of the Educational state in the rupee he total de-in discollected the Proprie-kul Es. No.	are six tanks. All hem are in a ruined he not worth undering repairs. There inly one tank which gates over 250 less for a single crop, a maintenance and airing charges for a tank amounts to 100 per annum, assignment of tank has been made.	97—12—1 kulid of Iyan wasi land have bee assigned,
Thepparpatti	The rate of rent for dry and the crops raised an cotton. Sandy oil. I land and cholam, ch assessment is six pana; levied per kull for to above the tharam rate received in kind. The force since 1875.	re cereal corns and control there are wells dug dillies, etc., is raise ms per kuif. Four probacco cultivation of No wet land. No existing rate of re-	ombodia in dry d. The marne is ver and prent is nt is in	Do. No ta	nk in this viilage.	13—10—3 kulic of waste lan have bee assigned,
Palacombai	The rate for dry land is The crops raised are c combodia cotton, etc. wet land is 12 and 15 paddy is raised. Blac being to a natural st flows six months in th dug in dry land and assessment being 8 ar rent is received in k per kuli for tobacco the tharam rate. The	ereal corns ground r Sandy soil. The panams per kuil, B k soil. Source of ir ceam called Nagala e year. There are al garden crops raise dd 10 panams per k ind. Four panams i cultivation over an	uts and rate for agi and rigation r which so wells d. The uli. No s levied i above	na; Na six No by the	anks. There is a curst stream called galar which flows months in the year, expense is incurred the Proprietors for repairs or upkeep the above stream.	13—15—2 kuli of Ayan was land have bee assigned.
	force since 1875. The rate of rent for dry Crops raised are cereal etc. Sandy soil. They and garden crops raise 8 panams per kuli, panams is levied per ku rate. No wet land. I The existing rate of ren	corns and combodia re are wells dug in c ed. The rate of rer For tobacco cultiv il over and above the No rent is received t is in force since 18	cotton, iry land it being ation 4 tharam in kind, 75.		nk in this village.	No waste land habeen assigned.
The accounts which for the kept for the for the for the for the formula the system of accounting.	The total demand and collection of from each village in the satates.	Whether and if so how many of the pattadars aublet their patta lands and the rate or the amount the pattadars realize by such sub-letting.	The prevailing rates of rent in Mok-basss, Insuns, Agralisams and Shrotryams within the Estates.	The nature of the forest the extent of the reserved and unreserved of forest fees which are in force.	The extent of "Private land": whether it is old or origin and if so origin and if so the acquisition.	Whether survey has been done in the Estates and if survey was in a private or a Government enree.
Account Nos. 1, 1-A, 2, 2-A, 2-C, 2-D, 3, 4, 5, 6, 7, 10, 10-A, 12, 13, 14, 14-A, B, C and 16. Maintained as per village Manual of Accounts.	Demand, Collection, RS, A. P. RS, 17,475 10 3 8,308	No subletting of patta land by pattadars.	(-)	Some good and poof forest. No portion is reserved. A unreserved fores that is one ann in the rupee of the total demand of the village. The area of the fores is above 140 so	r No private land n in the vil- lage. t a e f	Survey was mad in 1875 an plans furnishe by the Govern ment to th Village officers.
Do.	4,845 8 10 8,600	Do,	Do.	miles. No forest in the vil- lage,	Do,	Survey was mad in 1876 am plans furnishe by the Govern ment.
D 0,	4,288 1 0 3,280	Do.	Do.	Do.	Do,	Do,
Do,	1,053 10 4 825	Do.	Ъо	Do.	Do.	Do,

- KABULIAT OR INSTRUMENT OF ASSENT AND AGREEMENT on the part of Thirumalai Ramakrishna Appa Naicker, Zamindar of Gandamanayakanur, Periyakulam taluk, Madura district, to the Sannad-i-Milkeat Istimrar, or Deed of Permanent property, granted to him by the Right Honourable the Governor in Council of Fort Saint George, on behalf of the Right Honourable the Secretary of State for India, bearing date the 24th day of January in the year 1893.
- 1. I, Thirumalai Ramakrishna Appa Naicker, Zamindar of Gandamanayakanur, being fully impressed with the beneficient intentions of Government, as distinctly enumerated in the Sannad-i-Milkeat Istimrar of Deed of Permanent Property conferred upon me by the Right Honourable the Governor in Council of Fort Saint George, on behalf of the Right Honourable the Secretary of State for India, do by this my Kabuliat or Instrument of Assent and Agreement covenant and agree as follows:—Viz.
- 2. Whereas for a long series of years my Estate of Gandamanayakanur, consisting of the villages hereinafter named, has been held on a terminable tenure by myself and my predecessors, and whereas the Government have now determined to confer on me a permanent property in it, and have declared the assessment of my estate has been fixed from the commencement of fasli 1302 at the annual sum of Rs. 13,414–13–3, which said sum of Rs. 13,414–13–3 is and is hereby acknowledged by me to be the permanent annual Jumma of my estate payable in the current coin of the realm, in fixed monthly instalments, agreeably to the separate kistbundy signed by me.
- 3. This permanent assessment of the land-tax on my estate I acknowledge to be exclusive of the revenue derived from the manufacture and sale of salt and saltpetre, exclusive of the sayer, or duties of every description, whether by sea or land, the entire administration of which the Government reserves to itself, exclusive of the abkari or tax on the sale of spirituous liquors and introxicating drugs, exclusive of the excise which is or may be levied on commodities or articles of consumption exclusive of all taxes, personal and professional, as well as of those from markets, fairs and bazaars, exclusive of Lakheraj lands (lands except from the payment of public revenue) and of all other alienated lands paying a small quit-rent (which quit-rent unchangeable by me is included in the assets of my estate), and exclusive of all land and roosooms heretofore appropriated to the support of village and police establishments. I know also the Government reserves to itself the entire exercise of its discretion in continuing or abolishing, temporarily or permanently, the articles of revenue included, according to the custom and practice of the country under the several heads above stated.
- 4. I undertake regularly to pay in all seasons the amount of the permanent assessment above fixed and acknowledged by me. I know that the remission which have occasionally been granted according to custom of the country on account of drought, inundation or other calamity of the season will now cease, and never be revived, and if a should fail to discharge my engagements, my estate and my personal property will be answerable for the consequences of such failure.
- 5. In the event of my failure, and as often as I shall fail to pay the amount of my permanent assessment according to the monthly instalments set forth in kistbundy hereinbefore referred to, all arrears of revenue due by me shall be recoverable under and in the manner provided for the recovery of arrears of revenue due by defaulters not holding a Sannad-i-Milkeat Istimrar or other similar instrument by Madras Act No. 2 of 1864, entitled "An Act to consolidate the Law for the recovery of arrears of revenue in the Madras Presidency", or by any law which may be hereafter enacted for the same purpose.
- 6. I am at free liberty to transfer, without the previous consent of Government or of any other authority, to whomsoever I may think proper, either by sale gift or otherwise, my proprietary right in the whole, or in any part of estate, such transfers of my land will be valid and recognized by the Courts and officers of Government, provided they are not repugnant to the Muhammadan or Hindu Laws or to the Regulations of the British Government, but unless such sale, gift, or transfer shall have been regularly registered at the office of the Collector and unless the public assessment shall have been previously determined and fixed on such separated portions of my estate by the Collector such sale, gift or transfer will be of no legal force or effect nor will such transactions exonerate me from payment of any part of the public land-tax assessed on my entire estate previously to such transfer by my whole estate will continue to be answerable for the total land-tax in the same manner as if no transaction had occurred.
- 7. In the event of the sale of any part of my estate for the liquidation of arrears of the assessment, or in satisfaction of the decree of a Court of Judicature, or in the event

of the transfer of any part of my estate by gift sale or otherwise, I promise and agree to furnish the Collector with true and correct accounts of my entire estate and of the portion of my estate to be so separated for a period not less than the three years preceding such sale or transfer in order that the due proportion of the public revenue may be fixed thereon. The assessment to be settled on the separated parts of my lands will always bear the same proportion to the actual produce of the separated portion, as the total permanent Jumms on my estate bears to the actual produce of the whole estate, no partial assessment can happen nor any increase of the fixed jumma be ever made under whatever changes or improvements my interests or my pleasure may lead to introduce into the estate.

- 8. In order that I may at all times be enabled to comply with the conditions of the 7th Articles of this Sannad, by which I am bound to furnish true and correct accounts of my estate when required by the Collector, I promise to support the regular and established number of karnams in the several villages of my estate. The karnams will be appointed by me from time to time, and will obey all regular orders issued by my authority but they will not be liable to be removed from their offices, except by the sentence of a Court of Judicature, or the order of an officer of Government as may be determined by law. In the event of my having, or any of my under-farmers, tenants, or ryots having cause of complaint against the karnam of any village for a breach of duty, I am at liberty to institute, at my own peril, a suit in any Court of competent jurisdiction for the purpose of bringing such karnam to trial and punishment, but in the event of dispossessing a karnam of his office without such previous regular process, or without the order of a competent officer of Government, I am lie ble to make such satisfaction for the injury as any court of competent jurisdiction may decree. Where a karnam may be dismissed from his office by the sentence of Court of Judicature, or the order of an officer of Government, I will, in the first instance. select a successor from the family of the last incumbent provided any member of that family shall be capable of duty of karnam, but no member of it shall be capable of discharging that duty I am at liberty to exercise my discretion in the appointment of a proper person. The name of the person appointed to succeed will be reported by me to the Collector.
- 9. I engage to aid and assist the officers of Government in apprehending and securing offenders of all descriptions and to inquire and give notice to the Magistrate of all robbers or disturbers of the public peace who may be found or who may seek refuge in my estate.
- 10. I promise and agree to enter into engagements with my ryots either for a rent in money or in kind, within a reasonable time to grant to each ryot a patta or cowle clearly defining the amount to be paid by him and explaining every condition of the engagement, and I will grant, or cause to be granted, regular receipts to other ryots for all discharges in money or in kind, made by them to me or for my account. If after the expiration of a reasonable period of time from the execution of this my Kabulist I should neglect or refuse to comply with the demand of my under-farmers or ryots, for the pattas and receipts above mentioned I shall be liable to be sued in any court of competent jurisdiction, and shall be liable also to such damages as may be decreed by such Court to the complainant.
- 11. Continuing to conform to the above stipulations, to render allegiance to the British Government, and to obey all the Laws and Regulations which are now or may be hereafter in force in British India, which I now engage to do, I am authorized and empowered to hold in perpetuity to my heirs, successors and assigns at the permanent assessment herein named the estate of Gandamanayakanur.

In testimony of all which I have hereunto affixed my seal and signature in the presence of Leslie C. Miller, Esquire, Acting Sub-Collector, this 11th day of March in the year 1893.

List of villages composing the estate of Gandamanayakanur:—(1) Jangalpatti, (2) Kanavoipatti, (3) Kodivilarpatti, (4) Kottapatti, (5) Kottuluthu, (6) Marikundu, (7) Narasingapuram, (8) Odaipatti, (9) Palacombai, (10) Palayacottai, (11) Poomalakundu, (12) Rajadani, (13) Ramakrishnapuram, (14) Seepalacottai, (15) Sittarpatti, (16) Thadichari, (17) Thappukundu, (18) Theppampatti, (19) Usilampatti, (20) Vallanadh and (21) Veppampatti.

(Signed) Not known.

Executed before me.

(Signed) LESLIE MILLER,

Acting Sub-Collector.

Form of permanent sunnad.

Sunnad-i-Milkeat Istimrar or Deed of Permanent Property, granted by His Excellency The Right Hon'ble Reilly Baron Wenlock, G.C.I.E., Governor in Council of Fort St. George on behalf of the Right Honourable the Secretary of State for India in Council, to Therumalai Ramakrishna Appa Naicker, Zamindar of Gandamanaickanur, Periyakulam taluk, Madura district.

Whereas for a long series of years your estate of Gandamanayakkanur consisting of the villages hereinafter named, has been held on a terminable tenure by yourself and your predecessors, and whereas the Government have now determined to confer on you a permanent property in it, is hereby declared that the assessment for your estate has been fixed from the commencement of fasli 1302 at the annual sum of Rs. 13,414-13-3 which said sum of Rs. 13,414-13-3 shall be, and is, hereby accordingly declared by this sunnad to be, the permanent annual jumma of your estate, payable in the current coin of the realm, in fixed monthly instalments agreeably to the separate kistbundy signed by you.

- 2. This permanent assessment of the land tax on your estate is exclusive of the revenue derived from the manufacture and sale of salt and saltpetre exclusive of the sugar or duties of every description, whether by sea or land, the entire administration of which the Government reserves to itself, exclusive of the abkari or tax on the sale of spirituous liquors, and intoxicating drugs; exclusive of the excise which is or may be levied on commodities or articles of consumption; exclusive of all taxes, personal and professional as well as of those from markets, fairs and bazaars exclusive of Lakheraj lands (lands exempt from the payment of public revenue) and of all other alienated lands paying a small quit-rent (which quit-rent unchangeable from you is included in the assets of your estate) and exclusive of all lands and roosooms heretofore appropriated to the support of village and Police establishments. The Government reserves to itself the entire exercise of its discretion in continuing or abolishing temporarily or permanently the articles of revenue included according to the custom and practice of the country, under the several heads above stated.
- 3. You shall pay regularly in seasons the amount of the permanent assessment above fixed, the remissions which have occasionally been granted according to the custom of the country on account of draught inundation, or other calamity of the season, shall now cease and never be revived and if you should fail to discharge your engagements, your estate and your personal property shall be answerable for the consequence of such failure.
- 4. In the event of your failure and as often as you shall fail to pay the amount of your permanent assessment according to the monthly instalment set forth in your kistbundy hereinbefore referred to, all arrears of revenue due by you shall be recoverable under and in the manner provided for the recovery of arrears of revenue due by defaulters not holding Sunnad-i-Milkiat Istimirar or other similar instrument by Madras Act number of Two of 1864 entitled an Act to consolidate the laws of the recovery of arrears of revenue in the Madras Presidency or by any law which may be hereafter enacted for the same purpose.
- 5. You shall be at free liberty to transfer, without the previous consent of Government or of any other authority to whomseever you may think proper, either by sale, gift, or otherwise your proprietary right in the whole or in any part of your estate; such transfers of your land shall be valid and recognized by the Courts and Officers of Government, provided they shall not be repugnant to the Muhammadan or the Hindu Laws, or to the Regulations of the B itish Government, but unless such sale, gift, or transfer shall have been regularly registered at the office of the Collector, and unless the public assessment shall have been previously determined, and fixed on such separated portions of your estate by the Collector such sale, gift, or transfer shall be of no legal force or effect nor shall such transactions exonerate you from the payment of any part, of the public land tax assessed on your entire estate previously to such transfer but your whole estate shall continue to be answerable for the total land tax in the same manner as if no such transaction has occurred.
- 6. In the event of the sale of any part of your estate for the liquidation of arrears of the assessment or in satisfaction of the decree of a Court of Judicature, or in the event of transfer of any part of your estate by gift, sale, or otherwise, you shall furnish the Collector with true and correct accounts of your entire estate and of the portion of your estate to be separated for a period not less than the three years preceding such sale or transfer in order that the due proportion, of the public revenue may be fixed thereon. The assessment to be settled on the separated parts of your lands shall always bear the same proportion to the actual produce of the separated portion as the total permanent jumma of your estate bears to the actual produce of the whole estate, so that, if the accounts to be furnished by you should be correct, no partial assessment can happen nor any increase of the fixed jumma be ever made under whatever changes or improvements your interests or your pleasure may lead you to introduce into the estate.
- 7. In order that you may at all times be enabled to comply with the conditions of the 6th article of this sannad, by which you are bound to furnish true and correct accounts of your estate when required by the Collector, you shall support the regular and established

number of karnams in the several villages of your estate. The karnams shall be appointed from time to time by you, and shall obey all regular orders issued by your authority but they shall not be liable to be removed from their offices except by the sentence of a court of judicature or the order of an officer of Government as may be determined by law. In the event of your having or if your under-farmers, tenants, or ryots having cause of complaint against the karnam of any village for a breach of duty, you shall be at liberty to institute at your own peril a suit in any court of competent jurisdiction for the purpose of bringing such karnam to trial and punishment, but in the event of your dispossessing a karnam of his office without such previous regular process or without the order of a competent officer of Government, you shall be liable to make such satisfaction for the injury as any court of competent jurisdiction may decree. Where a karnam may be dismissed from his office by the sentence, of a court of judicature or the order of an officer of Government, you shall in the first sentence select a successor from the family of the last incumbent provided any member of that family shall be capable of the duty of karnam, but if no member of it shall be capable of discharging that duty, you shall exercise your discretion in the appointment of a proper person. The name of the person appointed to succeed shall be reported to the Collector.

- 8. You shall aid and assist the officers of Government in apprehending and securing offenders of all descriptions and you shall inquire and give notice to the magistrater of all robbers and disturbers of the public peace who may be found or who may seek refuge in your estate.
- 9. You shall enter into engagements with your ryots either for a rent in money or in kind and shall within a reasonable time grant to each ryot a patta or cowle clearly defining the amount to be paid by him, and explaining every condition of the engagement and you shall grant or cause to be granted regular receipts to the ryots for all discharges in money or in kind made by them to you or for your account. If after the expiration of a reasonable period of time from the execution of your cabuliyat, you shall neglect, or shall refuse to comply with the demand of your under-farmers, or ryots, for puttas and receipts above mentioned, you shall be liable to be sued in any court of competent jurisdiction, and you shall also be liable to such damages as may be decreed by such court to the complainant.
- 10. Continuing to confirm to the above stipulation, to render allegiance to the British Government, and to obey all the laws and regulations which are now or may be hereafter in force ir British India, you are hereby authorized and empowered to hold in perpetuity to your heirs, successors, and assigns at the permanent assessment here in named the estate of Gandamanaickanur. Given in Fort St. George this Twenty-fourth day of January 1893 by the Right Honourable the Governor in Council on behalf of the Right Honourable the Secretary of State for India in Council.

(Signed) Wenlock.

List of villages.

1 Jangalpatti. 12 Rajadani. 2 Kanavaipatti. 13 Ramakrishnapuram. 3 Koduvilarpatti. 14 Sippalakottai. 4 Kottapatti. 15 Sittarapatti. 5 Kottulluttu. 16 Tadicheri. 6 Macikkundu. 17 Teppukundu. 7 Narasingapuram. 18 Teppampatti. 8 Odapatti. 19 Usilampatti. 9 Palakombai. 20 Vallanadi. 10 Palayakottai. 21 Veppampatti. 11 Pumalakundu. (Signed) Registrar. (True copy)

REVENUE DEPARTMENT.

Petition from M.R.Ry. N. Rajagopalachari, Vakil for the Zamindarni of Gandamanaickanur, dated 24th October 1906.

Endorsement No. 4162-A of 1906, dated 6th November 1906.

A copy of the sanad granted to the Zaminder of Gandamaneickanur in January 1893, is forwarded to the petitioner with reference to his petition, dated 24th October 1906.

(By order)
(Signed) ————,
Registrar.

To the petitioner with a copy of sanad.

Memorandum by Mr. S. V. R. A. K. M. Gopalan, Zamindar, Singavanam, dated 8th December 1937.

1. இந்த சிங்கவனம் எஸ்டேட்டுக்கு சொந்தமான கிராமங்கள் (1) கருவூர், (2) சிங்கவனம், (3) தனிக்கோட்டை, இதில் கருவூர் கிராமத்தில் சாகுபடியாகக்கூடியது வெ. சம்பா, கை. சம்பா, வா. கார், க. கார், உ. கார், அ. குருவை, ம. பருசு, நெல் தினுசுகள். மண் கரிசல் நிரம். சிங்கவனம், தனிக்கோட்டை கிராமங்களில் சாகுபடியாகக்கூடியது கை. சம்பா, வா. கார், க. கார், உ. கார், அ. குருவை, நெல் தினுசுகள். மண் செவ்வல் நிரம். ஷே கிராமங்களுக்கு வாரம் நெல் சரிவாரம் முன்னேர்கள் காலமுதல் நடந்துவருகிறது.

் 2. குடிகளிட்டிருந்து வசூலிக்கக்கூடியது ரோட் வரி. ஷெ வரிக்காக மூன்று கிராமங்களிலும்

வசூல் வருஷவாரி கு. 330.

3. கருவூர் திராமத்திற்கு தண்ணீர் பாயக்கூடியது ஒரு பெரிய எரி. இரு சிறிய எறி என்று சொல்லக்கூடிய எரிகள். கிராமங்களுக்குள் அநேகம் சிறு குட்டைகள். சிங்கவனம் திரா மத்திற்கு ஒரு பெரிய எரி, ஒரு சிறிய எரி. தனிக்கோட்டை திராமத்திற்கு ஒரு எரி. 4. Nil.

5. ரெவினியூ டிபார்ட்மெண்டுக்கு வைக்கப்பட்டிருக்கும் கணக்குகள்—(1) புள்ளி கணக்கு, இது நார்ப்பிரிவு கணக்கு.

- (2) வாரப்பிரிவு கணக்கு. 6. கருவூர் கிராமத்திலிருந்து வருஷவாரி வருமானம் சுமார் நெல் கலம் 2,000. சிங்கவன த்திலிருந்து வருஷவாரி வருமானம் நெல் கலம் 500. தனிக்கோட்டை கிராமத்திலிருந்து வருஷ வாரி வருமானம் நெல் கலம் 200.
- 7. கருவூர் கிராமத்தில் பட்டாதார்கள் 80 பேர்கள். தனிக்கோட்டை கிராமத்தில் பட்டாதார்கள் 10 பேர்கள். சிங்கவனம் கிராமத்தில் பட்டாதார்கள்—இல்லே.
 - 8. Nil.
 - 9. NII.
 - 10. சிங்கவனம் திராமம் சொந்தம். திராமம் விஸ்தீர்ணம் நஞ்சை, புஞ்சை எக்ரா 141.
 - 11. Nil.

எஸ். வி. ஆர். எ. சே. எம். கோபாலன், ஜயீன்தார்.

இங்கவனம், 1937-ம்ளு டிசம்பர்மீ⁷ 27_டை.

Istimrar Sanad.

Kabuliat or instrument of assent and agreement on the part of Savvaji Vijia Raghunatha Maharaja Mekka Gopalar, Zamindar of Singavanam in the Pattukkottai taluk of the Tanjore district, to the Istimrar sanad-i-milkent istimrar or deed of permanent property granted to him by the Right Honourable the Governor in Council of Fort Saint George, on behalf of the Right Honourable the Secretary of State for India, bearing date the Tenth day of May in the year 1881.

- 1. I, Savvaji Vijia Raghunatha Maharaja Mekkan Gopalar, Zamindar of Singavanem in the Pattukkottai taluk of the Tanjore district, being fully impressed with the beneficient intentions of Government, as distinctly enumerated in the sanad-i-milkent istimrar or deed of permanent property conferred upon me by the Right Honourable the Governor in Council of Fort Saint George, on behalf of the Right Honourable the Secretary of State for India, do by my kabuliyat or instrument of assent and agreement-covenant and agree as follows, viz.—
- 2. Whereas for a long series of years my estate of Singavanam consisting of the villages hereinafter named, has been held on a terminable tenure by myself and my predecessors, and whereas the Government have now determined to confer on me a permanent property in it, and have declared that the assessment of my estate has been fixed from the commencement of fasli 1291 at the annual sum of Rs. 3,261-9-10 which said sum of Rs. 3,261-9-10 is and is hereby acknowledged by me to be the permanent annual jumma of my estate payable in the current coin of the realm in fixed monthly instalments, and agreeably to the separate kistbandi signed by me.
- 3. This permanent assessment of the land tax on my estate I acknowledge to be exclusive of the revenue derived from the manufacture and sale of salt and saltpetre; exclusive of the sayar, or duties of every description whether by sea or land, the entire administration of which the Government reserves to itself; exclusive of the abkari or tax on the sale of spirituous liquors and intoxicating drugs; exclusive of the excise which is or may be levied on commodities or articles of consumption, exclusive of all taxes personal and professional, as well as those from markets, fairs, and bazaars; exclusive of lakhiraj lands (lands exempt from the payment of public revenue) and of all other alienated lands paying a small quit rent (which quit rent in changeable by me is included in the assets of my estate); and exclusive of all lands and rusums heretofore appropriated to the support of village and police establishments. I know also that Government reserves to itself the entire exercise of its discretion in continuing or abolishing temporarily or permanently the articles of revenue included, according to the custom and practice of the country, under the several heads above stated.

- 4. I undertake regularly to pay in all seasons the amount of the permanent assessment above fixed and acknowledged by me. I know that the remissions which have occasionally being granted according to the custom of the country on account of drought, inundation of other calamity of the season, will now cease, and never be revived; and if I should fail to discharge my engagements, my estate and my personal property will be answerable for the consequence of such failure.
- 5. In the event of my failure and as often as I shall fail to pay the amount of my permanent assessments according to the monthly instalments set forth in my kistbundy hereinbefore referred to all arrears of revenue due by me shall be recoverable under and in the manner provided for the recovery of arrears of revenue due by defaulters not holding a sanad-i-milkent istimirar or other similar instrument by Madras Act number two of 1864, —entitled "An act to consolidate the laws for the recovery of arrears of revenue in the Madras presidency," or by any law which may be hereafter enacted for the same purpose.
- 6. I am at free liberty to transfer, without the previous consent of Government or of any other authority to whomsoever I may think proper, either by sale, gift or otherwise, my proprietary right in the whole, or in any part of my estate; such transfers of my land will be valid and recognized by the Courts and officers of Government, provided they are not repugnant to the Muhammadan or the Hindu laws or to the regulations of the British Government. But unless such sale, gift or transfer shall have been regularly registered at the office of the Collector and unless the public assessment shall have been previously determined and fixed or such separated portions of my estate by the Collector, such sale, gift or transfer will be of no legal force or effect nor will such transactions exonerate me from the payment of any part of the public land tax assessed on my entire estate previously to such transfer but my whole estate will continue to be answerable for the total land tax in the same manner as if no transaction had occurred.
- 7. In the event of the sale of any part of my estate for the liquidation of arrears of the assessment or in satisfaction of the decree of Court of Judicature or in the event of the transfer of any part of my estate by gift, sale or otherwise I promise and agree to furnish the Collector with true and correct accounts of my entire estate and of the portion of my estate to be so separated for a period not less than the three years preceding such sale or transfer in order that the due proportion of the public revenue may be fixed thereon. The assessment to be settled on the separated parts of my lands will always bear the same proportion to the actual produce of the separated portion, as the total permanent jumma on my estate bears to the actual produce of the whole estate, so that, if the accounts to be furnished by me should be correct, no partial assessment can happen, nor any increase of the fixed jumma be ever made under whatever changes or improvements my interests or my pleasure may lead me to introduce into the estate.
- 8. In order that I may at all times be enabled to comply with the conditions of the 7th article of this sanad, by which I am bound to furnish true and correct accounts of my estate when required by the Collector, I promise to support the regular and established number of karnams in the several villages of my estate. The karnams will be appointed from time to time by me, and will obey all regular orders issued by my authority, but they will not be liable to be removed from their offices except by the sentence of a Court of Judicature or the order of an officer of Government, as may be determined by law. In the event of my having or any of my under-farmers tenants, or ryots having cause of complaint against the karnam of any village for a breach of duty, I am at liberty to institute at my own peril a suit in any court of competent jurisdiction for the purpose of bringing such karnam to trial and punishment; but in the event of dispossessing a karnam of his office without such previous regular process or without the order of a competent officer of Government, I am liable to make such satisfaction for the injury as any court of competent jurisdiction may decree. Where a karnam may be dismissed from his office by the sentence of a Court of Judicature or the order of an officer of Government I will, in the first instance, select a successor from the family of the last incumbent provided any member of that family shall be capable of the duty of karnam but if no member of it shall be capable of discharging that duty I am at liberty to exercise my discretion in the appointment of a proper person. The name of the person appointed to succeed will be reported by me to the Collector.
- 9. I engage to aid and assist the officers of Government in apprehending and securing offenders of all descriptions and to entire and give notice to the Magistrates of all robbers or disturbers of the public peace who may be found or who may seek refuge in my estate.
- 10. I promise and agree to enter into engagements with my ryots either for a rent in money or in kind, and within a reasonable time to grant each ryot a patta or cowle clearly defining the amount to be paid by him, and explaining every condition of the engagement, and every condition of the engagement and I will grant, or cause to be granted regular receipts to the ryots for all discharges in money, or in kind, made by them to me

or for my account. If after the expiration of a reasonable period of time from the execution of this my Kabuliat, I should neglect or refuse to comply, with the demand of my underfarmers or ryots, for the pattahs and receipts above mentioned I shall be liable to be sued in any court of competent jurisdiction and shall be liable also to such damages as may be decreed by such court to the complainant.

11. Continuing to conform to the above stipulations to render allegiance to the British Government and to obey all the Laws and Regulations which are now or may be hereafter in force in British India which I now engage to do, I am authorized and empowered to hold in perpetuity to my heirs, successors and assigns at the permanent assessment herein named the estate of Singavanam. In testimony of all of which I have herein affixed my seal and signature in the presence of Assistant Collector of Tanjore, this tenth of May in the

1. Karakkottai. 2. Kambarakoil. 3. Omakkavayal. 4. Thiruvappadi. 5. Kollanvayal. 6. Vettivayal. 7. Kutthangudy. 8. Singayanam. 9. Thalikkottai. 10. Dharmarajanvayal.

11. Vinaithirthagopalapuram.

12. Krishnajipatnam.

13. Karvoor.

14. Marayakkudy.

15. Elampavayal.

16. Pappakudy.

17. Sirukottayur.

18. Naranamangalam.

19. Vennathur.

20. Periakottayur.

21. Kothamangalam.22. Vettivayal.

23. Eduthanur.

24. Thiruvaranthavayal.

25. Valayanvayal,

26. Perandavayal.

Signed and sealed in my presence this tenth day of May eighteen hundred and eighty-one.

(Signed) Assistant Collector.

(True copy)

(Signed) ---Deputy Collector,

S. V. R. A. K. M. GOPALAN. Zamindar.

Memorandum by M.R.Ry. Akkulammal Avargal, Zamindarni, Erasakkanayakanur, dated 6th January 1938.

1. In the Erasakkanayakanur zamindari, rents have been collected in money according to rates which vary with the crops actually grown. Thus, there is no fixed money rent for each field or holding.

The rates of rent which were prevalent in this zamindari at the time of the faisal (i.e., fasli 1212-1802 A.D.) were settled accordingly to the quality and productive capacity of lands. The dry lands were classified under five heads with rents at 3, 4, 6, 8 and 10 panams per kuli respectively. A panam equals to Re. 0-3-5 and a kuli equals to 59\frac{1}{2} cents. Garden lands were charged at 2 pons equals to 20 panams per kuli, i.e., Rs. 6-15-8 per acre. Subsequently to the faisal, however, owing to the pevara famine which visited the zamindari then and partly with a view to encourage the ryots to bring the waste lands under cultivation and to convert dry lands under cultivation into garden lands by sinking wells, the then zamindarni Sinnammal Avargal was pleased to reduce the punja rates to 4 panams per kuli in case of kadir (cereals) thanyams and 2 panams per kuli in case of kai (pulses) thanyams throughout the zamindari and the garden rates to 8 panams per kuli in the case of all garden lands of Kanniyampatti and Muttalapuram and also in the case of some fertile lands in Kannaisevaipatti and cusba Erasakkanayakanur whatever might be the crops raised thereon and to 8 panams for tobacco and 6 panams for other crops in respect of the garden crops of other villages. It seems that these change of rates took place about the year 1850 and continue as such up till now. It may also be stated here that kai thanyam (காய்தானியம்) consists of cotton, bengalgram (mochi), gram (காறம்), groundnut (வேற்கட்டில்), castor seeds (ஆமணக்கு) and other kai crops grains and kadir thanyam (கதிர் தாணியம்) consists of samai, thinai, ragi, cholam and other hard crops grains.

The peculiar characteristics of the zamindari villages is that all the ryoti lands are dry and all the wet lands are pannai (borne farm lands) belonging to the zamin excepting a very few acres which have been assigned to certain individuals for services rendered by them for the benefit of the estate.

- 2. No customary levies or cesses are collected by the zamin excepting road and educational cesses which are included in the pattas and collected along with the rent at the rate of 9 and 21 pies in the rupee respectively.
- 3. All the tanks in this zamin constitute the private or pannai property of the zamindarni and the ayacut irrigated by them are also pannai as stated in paragraph 1 supra. The tanks are therefore maintained and repaired at the cost of the private funds of the zamindarni. The extent of tank-beds which have been assigned for cultivation is about 82 acres.

These assignments seem to have been made subject to submergence about 70 years ago.

- 4. The extent of waste land that has been assigned for cultivation since 1908 is 2.75 acres.
- 5. The accounts specified hereunder are kept for revenue administration. They are prepared every year and jamabandy conducted at the end of each fasli.

Nature of accounts maintained.

தவணே, அடங்கல் இனைனி, தருசுகணக்கு, கம்மிஜாஸ்தி பட்யம் பெருப்பது.

- 6. A statement showing the total demand and collection for each village in the estate from faslis 1343 to 1346 is submitted. The demand for fasli 1347 will be definitely known in the month of May or June 1938 when jamabandy will be conducted after preparation and completion of all the village accounts mentioned in paragraph 5. The collection for fasli 1347 will be made in the next succeeding fasli, i.e., fasli 1348.
- 7. Most of the pattadars are themselves the cultivators. There are only few pattadars who sub-let their lands. In such cases, the pattadars get one-third of the produce and the cultivators take the remaining two-thirds.
 - 8. There is no mokhasas, inams, agraharams, or shrotriyams within the estate.
- 9. The extent of the forest will be approximately seven square miles. An extent of 742 acres has been given on patta for cultivation of coffee and cardamom. 185 acres of lands have also been given on temporary patta for cultivation of cardamom, etc., for a period of 35 years. There are sufficient grounds for pasturage and the ryots are allowed free grazing of their cattle kept for domestic or agricultural purposes. Those who rear sheep or goats in large numbers for sale are used to give one sheep or goat yearly to the zamin.

Fuel, timber and other forest produce, etc., are allowed to be taken on payment of forest fees. A list showing the rates of forest fees collected in the zamin is also submitted herewith. The Forest Act is not in force in this zamin. The hill pattadars have no right over the trees.

10. The extent of private or pannai lands is 684.46 acres as detailed below and they are all of old origin :-

								ACS.
Dry lands		• •	• •	 • •			 	426.41
Garden lands		• •	• •	 ••	• •	• •	 	39.23
Wet lands				 			 	218.22

- 11. Government survey has been done in the estate but the works connected with the settlement of rents are still under operation.
- 12. Regarding the origin of the estate, my title and enjoyment thereof, I may state that one Chinna Arulaswamy Naicker was the zamindar of Erasakkanayakanur after the permanent settlement and prior probably to 1840. After his death without male issue, his widow Sinnammal became zamindarni and continued to be so till 1858 when the estate was sequestrated by the Government and remained in their management till 1863. In the next year Sinnammal's step-daughter, Veerakannu Ammal, succeeded to the estate under a decision of the Privy Council and held is till 1881 after which her son, Mr. Kathirveluswami Naicker, my husband, became zamindar and was such till his death which took place three or four years afterwards. As there was no male issue to him I succeeded as the zamindarni and continue to be such till now.
- 13. The documents asked for are not now available as they have been filed in Government, etc., offices. Steps are being taken to get back the same.

S. K. KATHIRVELSWAMY, Agent for Zamindarni.

List showing the rate of forest fees collected in the Erasakkanayakkanur Zamindari, Madura district.

			Zitilli	maar	і, ша	am	e chet.	IGC.			i
	Serial number and m	ature o	r name of	the art	icies or	prodi	106.			Rat	
_							-			٠ ٨.	
	விரை வண்டி 1	. ••	•• '		• •	• •	· • • • • • • • • • • • • • • • • • • •	• ••	1	4	0
	தொட்டு வண்டி 1	••	•••	• •	••	•	••;		1	4	0
	முன்னு வண்டி 1	••	• •	• •	• •	• •		:•	1 1L	4	0
	போதைப்புல் வெண்டி 1	••.	• •	• •	• •	• •	• •	• •	Ţ	Q.	0
-5	உடைகல் வண்டி 1	••	• •	• •	•;	. ; ;	• •	• •	0	4	0
6	தோண்டுகல் வண்டி 1	• •	••	• •	••	•	••,	••	. 0	2	0
7	பட்டியல் கல் வண்டி. 1	••	. ••	*.*	••	••	• •	••	, 0	8	0
	கல்சால் வண்டி I	• •	• •	• •	••	• •	• •	• •	.0	8	0
9	கயிலேக்கால் நீட்டுக்கல் வண்டி.	1	••	• •	••	••	• •	••	0	.8	0
10	பந்தல்காஜுக்கு கல் கால் 1	• •	••	•	• •	4.	• • •	••	0	2	0
11	அரணேக்கல் வண்டி 1	• •	• •	••	• •	. .	. • • ;	• •	0	2	Ō
	சாஜீணக்கல் வண்டி. 1	• •	• •	••			••	••	0	2	0
13	பண்டைக்கம்பு வண்டி.1	• •	• •	• •	• •	••	• • :	• •	• •1	4	0
14	பண்டை வளேக்கம்பு வண்டி. 1	••	• •	•• .	•• .	. ::	: : • •	• •	. 1	4	0
16	ஊழிக்கால் சுமை 1	••	• •	7.5	••	1.5		. ••	0	4	O
_	உருட்டுபாச்சு சுமை 1	••	• •	••	••	••	, •• ·	. ••	.0	4	0
	கைமைரம் சமைபை	• •	• •	••	• •	••	**	••	'0	4	0
	தாவார உருட்டுவள் சுமை 1	• •	• •	••	••	••		••	0	4.	0
	பண்ண∟வளே சுமை l	••	••	••	••	• •	• • •	• •	:0	4	0
	முக்கட்டுவனேசுமை 1	••	• •		• •	••	••:	• •	0	4	0
	அரிசசங்திரம் சுமை 1	• •	••	• •	••	• •	••;	••	,0	4	0
	கூந்தப்பீன சமை l	• •	• •	• •	• •	••	• • •	••'	0	2	Ö
	அரப்பூ சுமை 1		•• .	• •	••	• •		• •	0	1	0
24	கருங்கொடி சுமை 1	••.	• •	• •	••	**	••.	• •	.0	3	0
	வரிச்சுக்கட்டு சுமைை 1	• •	••	••	••	••	• • •	••	, 0	3	0
	பந்தல்கால் சுமை 1	• •	••	••	••	••	••:	••	.0	4.	0
	கம2வ கால் நீட்டும் ரம் 2	• •	• •	• •	••	••	• • .	• •	0	8	0
	கமில் குத்துக்கால் சுமை 1	٠.	• •	• •	• •	••	•	• •	0	4	0
	கம்வே சிரகு ஜோடி I	••	••	1 •	••	• •	• •	• •	0	2	0
	கம ீ ல பந்தல் மோம் 1	• •	••		••	• •	* ***	• •'	0		.0
31	மூங்கில் பாச்சு சுமை 1	••	• •	••	• •	• •	• • .	••	,0	4	0
-	கூலப்பை சுமை 1	••		••	• • .	••	••	••;	. 0	4	0
	வர்க்கால் தடி சுமை 1	••.	••	• •	• •	: •	, ••.	• • *	.0	4	0
-34	மேழி சுமை 1	• •	••	••	• •	••	, *•.	••	0	4	0
	(மேக்கால் சுமை I	••	• •	••	• •	• •	••,	••	0	4	0
	பந்தலகால் சுமை 1	•	• •	**	••	•.•	• •	••	0	2	0
	உசிலந்தொட்டு சுமை 1	••	• •	**	• •	• •	* * *	••	.0	2	0
	முள்ளுக்கைய சுமை 1	••	• •	••	• •	••	• • •	• • •	0	1	0
	விரகு சுமை 1 (தவே)	••	• •	••	**	• •	••	••	. 0	0	6
	கவைக்கம்பு சுமை 1	••	••	••	••	••	••	•.•	. 0	4	0
	ஈருவல்லி மரம் சுமை 1	••	• •		••	••	•	••	0	4	-
	கைமாம் சுமை!	• •	••	* *	••	**	••		0, .	4	0
43	மண்வெட்டி கணே சுமை 1	••	• •	••	• •	• •	• • •	••	0	4,	0
	பொத்தக்கள்ளிப்பட்டை சமை 1	••	••	••	••	••	••	••	.0	2	0
	மூங்கில் சுமை 1	••	• •	• •	• •	: •	• • ,	••	. 0	4	0
	மூங்கில தப்பை சுமை I	••	••	: .•	• •	•	4.	••	0	4.	0
	தாவாரக்கால் சுமை 1	••	• •	••	• •	• :	••;	••	0	4.	0
	போதைப்புல் சுமை 1	••	••	• •	• • • •	••	•••	••	. '0	1,	0
	சஞ்சசுமைப்	••	••	•••	••	• •	••	••	0		.0
	கவுனிக்கால் சுமை 1	• •	• •	••	•• :	• •	••.	••	0	4	0
	கரி சுமை 1	• •	• •	• •	• •	••	••	••	0	6	0
	குருஞ்சிவளே சுமை 1	• •	• •	••	· •	<u>.</u> .	••	• •	0 آم		0
	பண்டைமாம் சமை 1	••	••		• •	• •	• • •	••	.0		0
	இழுவைக்கால் சுமை 1	••			4.	<i>.</i>	••,	• •	0		O
55	நெல்லிக்காய் சுமை 1	••	:		••	••	••.	••	0	2	0
56	மாங்காய் சுமை 1	••	• •	• •	••	•	••	••	_		0
	மாங்காய் வடு குமை l	••	•	••	••	••	••	••			0
	கோரை கமை 1	••	•,•	••	••	• •	• • *	••		1	0
	வாழை இவே கமை 1	••	••	••	• •	••	• •	••			0
60	விரகு-கழுதை சுமை 1	•••	• •	•	••	•••	**	••	0	3	0

^{*} It was collected at the rate of one anna per head-load, but coundering the unfavourable season, it is reduced to 6 pies per head-load as a temporary measure.

Memorandum by M.R.Ry. Varaguna Rama Pandia Chinnathambiar Avargal, Zamindar, Sivagiri, dated 5th January 1988.

Statement showing the demand, collection and balance for each village of the Erasakkanayakkanur Zamindari,
Madura district, for fasli 1343 to fasli 1346.

Serial number and name of village.	Fasli 1348.	Fael; 1344.	Faeli 1845.	Facil 1346.
seliei namnet end neme or amere.	Demand, Collection, Balance, Rs. A. P. Rs. A. P. Rs. A. P. Rs. I. P.	Demand. Collection. Balance. RS. A. P. RS. A. P. RS, A. P.	Demand. Collection. Balance, RS. A. P. RS. A. P. RS. A. P.	Demand, Collection, Balance, RS. A. P. RS. A. P. RB. A. P.
1 Rayappanpattl	8,651 2 7 8,429 D 11 222 1 8	3,651 10 6 (3,428 (2 (8) 228 7 10	3,660 10 8 3,484 7;11 176 2 9	3,588 8 1 717 10 7 2,965 18 6
2 Mallingapuram	3,291 13 9 3,184 3 2 157 10 7	3,476 12 7 3,285 14 1 210 14 6	8,870 7 2 8,176 10 5 198 12 9	3,350 2 8 500 0 0 2,850 2 8
8 Muttalapuram	8,349 15:11 8,184 0 8 165:15: 8	3,291 4 0 8,164 15 4 125 4 8	8,291 0 8 3,044 18 11 246 2 4	8,216 7 4 628 10 7 2,631 12 9
4 Chinna Ovalapuram	2,999 5 4 2,628 6 10 870 14 6	2,979 1 9 2,462 6 8 516 11 6	2,937 11 5 2,488 11 4 454 0 1	2,933 8 11 260 0 0 2,678 8 11
5 Erasehkanayakkanur	6,471 1;11. 8,556 0 7 2,915 1.4.	5,251 9 1 8,542 12 3 1,708 12 10	5,657 5 9 4,048 11 4 1,618 10 5	5,815 6.10 206 7 1 5,518 16 9
6 Kannuservaipatti	1,858 1 8 1,446 13 0 411 4 8	1,444,11 10 1,297 6 2 147 5 8	1,463 8 1 1,275 6 10 188 1 8	1,542 5 5 27 12 8 1,514 9 8
7 Alaga puri	2,915 10. 0 2,250 6 11 665 8 1	2,710 6 4 1,684 0 5 1,026 5 11	2,796 8 5 1,931,15 8 864 8 9	8,098 7 0 982 6 2 2,166 0 10

N.B.—The demand for fasii 1847 will be settled during the month of May or June 1988 when the Jamabandi will be conducted. The collection for fasii 1847 will also be made early from fasii 1848.

iåfan vammi	QUESTION No. 1.										
*	Rate of rent.	Rate Extent,	If waram	When rates were	Quality	Source	Стора				
miumber and name of village,	Rate per Extent. acre, wet.	per acre. dry.	share of the pro- duce.	fixed and their prior history.	of the oil.	of irrigation.	raised. Usually				
(I)	(2) (3)	(4) (6)	(6)	(7)	(8)	(9)	(10)				
migranathaperi	RS, A. P. A08.	RS. A. P. AOS.									
rsPeriakulam 1-zengulam 0-Royamperi 1-Sumpodai 1-Valivilli	20 12 8 20 1 7 12 3 9 11 3 0 22 1 7 6 7 7 6 18 2	0 12 4 0 10 6 0 10 5 0 9 3 0 7 10	•	Waram was in force from the time of isthimirar up to fasil 1927. Then rates of rent were fixed by Honorary Deputy Collector	•• ·	Tank water.	Paddy in wet lands and cholam, ragi, gin- gelly, etc., in dry lands.				
Hvagiri villa ge—	5 2 10 Thirval. 4 8 6 3 14 2 3 8 9	0.10.42		from fasli 1327.							
Uruvatti Pullandurai Selanadhi Tenkai	17 0 11 12 9 6 17 6 0 26 9 11 Waram. 702-98	0 12 4 0 10 6 0 10 5 0 9 3	· ••	Do. ,.	(••.	Ďď.	Do.				
v Vijayarengaperi + Sinnavidaiperi y Perjavidaiperi	22 7 1 29 6 3 27 11 4 67 7 5 13 2 5 2 10 Thirval.					Seller de la	#180 - 187 #2				
8 8	4 8 6 984-65 \$ 14 2 \$ 8 9				;	41					
idoyagiri village— . Audankulam . Keclapannandhi	16 4 8 10 8 7	0 12 4 0 10 6 0 10 5 0 10 5 1,578-91		•			•				
Karunkulam Muthurkulam Rasingaperi	9 14 7 Waram. 14 13 11 1,115 86 22 12 8 13 10 11	0 10 5 1,578-91 0 9 2	. ••	De.	••.	"Do.	Do.				
Kadamakulam	13 10 11 7 7 7 7 5 13 2 5 2 10 4 8 6 1,548-02 3 14 2 3 8 9	·									
Melurduralsamipuram-	8.78 9) 10 6 1)	0 12 4)			•						
i Kalathur Kannirandhan Puthukulam Poovanikulam Kalpuravu	12 11 2 10 8 3 17 15 0 328 20 14 10 1 6 7 7	0 10 6 6 611 85 0 10 5 0 9 3 5	••	Do.	••	Do.	Do.				
	5 18 2 5 2 10 Thirval. 4 8 6 8 14 2 8 8 9					·	i"				
Tenmalai village Edayankulam Kannachampal	8 11 11 8 0 11 8 14 5	2 0 11 1 0 6 0 9 3 4,008:27		Do.	••	Do.	Do.				
3 Karisalkulam	8 10 11 8 14 5 Waram. 8 14 5 1,236 12 7 7 5 7 7 12 5 7 12 5 5 13 2 5 2 10 Thirvat.	0 	•				: .*4				
	5 13 2 5 2 10 Thirvai. 4 8 6 3 14 2 3 3 9			'	•		· · · · · · · · · · · · · · · · · · ·				
Nallamangalam village— i Nallamangalamkulam. Paruyakudi village—	4 8 6 Thirval. 8 14 2 134-91	21 1 11 1 1 7 0 13 0 112-78	••	Do.		Do.	Do.				
i Oppinalapuramkulam. Paruvakudikulam . Britiserikulam .	4 6 7 Waram. 4 6 10 120 20 8 0 4 6 7 7 4 8 6 7 7 4 8 6 3 9 Thirvai.	2 0 11 1 6 3 0 9 3 0 8 8		Do.		Do.	De.				
Pandapuli viliage— 1 Muliuthiruthikulam 2 Pandapulikulam 8 Palvannanathaperikulam.	3 1 11 Warsm 4 7 1 194-27 6 5 9 Thirms	1 i2 0 } 2 7 10 2 0 11				•	· · · · · · · · · · · · · · · · · · ·				
•	5 2 10 7 8 98	1 12 0 2 7 10 2 0 11 1 13 11 1 6 10 1 6 0 1 5 8 1 4 4 1 0 10 1 0 6 0 18 2 0 9 3)	Do.	••	Do.	Do.				
Perumalpatti village— 1 Periakulam	10 0 0 9 0 0 3 12 6 Waram. 2 0 3 4 8 6 5 1 0 5 2 10 4 8 6 7 10 Tidrval. 3 14 2 162-14	2 4 3 2 0 11 1 11 5 1 4 1 0 13 7 0 13 8 0 12 3	i	Do,	••	Do.	Do.				
	4 8 6 Tidrval, 3 14 2 162 14 8 8 9	0 13 8 0 12 3 0 10 10 0 6 7 0 6 6 6 1 1 6 0 5									

Number and name of village.	Rate per acre, wet.	Rxtent.	Rate per acre.	Extent. dry.	If waram the share of the pro- duce.	When rates were fixed and their prior history.	Quality of the soil.	Source of Irrigation,	Crops thously rated.
(1)	(2)	(8)	(4)	(5)	(6)	n	(8)	(9)	(10)
10. Kottatyur villago	25. A. P.	AOB.	RS. A. P.	A08.					
1 Arugank ilam	6 11 2 15 1 6 18 8 8 4 13 8 14 5 8 10 6 11 6 7 7 4 8 6	LThirval.	0 18 2 6 13 0 0 9 4 0 5 8 0 4 8	1,642-80		Waram was in force from the time of isthimirar up to fasil 1327. Then rates of rent were fixed by Honorary Deputy Collector		Tank water.	Paddy in lands cholam, 2 gingelly, 4 in dry lan
II. Mashimyaran vampo			1 0 10 2 8 11 1 15 1 1 12 0 1 6 10 1 6 6 1 1 5 0 14 0	· 8,551·69	••	from fasti 1327. Do,	<i>;</i> *	Do.	Do,
12. Kongankulam village— 1 Narjankulam	1 12 8	Waram. 2-55	1 12 8 1 6 3 1 1 1	\$00°56		Do.	••	Do.	Do.
13. Rengasamudram village	••	••	2 7 11 1 11 2 1 9 0 1 6 10 1 2 9	550*18	••	Do.	••	Do.	Do.
14, Madurapuri village- 1 Kurukatkulam	7 0 0 4 18 8	Waram. 18-17 Thirval. 32-80	2 0 11 1 7 4 1 4 6 0 15 0 0 11 4	346-69	••	Do,		Do.	Do.
15. Chinnathambiapuram villa	ge	••	1 9 6	1,062.61		Do.	••	Da.	Do.
16. Kundairuppu villaga	••	••	2 8 11 1 14 8 1 6 10 1 1 5 0 11 11	2,462'98	••	Do.	••	Do.	Do.
17. Surarpatti village	••		0 9 3 1 2 8 11 1 1 6 10 }	834-68		Do.		Do.	Do.
18. Kananjampatti village	••	••	1 1 5) 2 8 11 1 12 8 1 6 10 } 1 1 5 0 18 0	1,802.77		Do.	••	Do.	Do.
19. Vijayarengapuram viljage- 1 Kottajkulam	4 8 4	Thirvai. 83-89	1 7 0 1 0 8 1 6 10 0 12 6 0 8 4	722-81	••	Do.	••	До.	Do.
20. Vijayakarisalkulam village			2 0 11 1 12 11			_		.	De.
			2 0 11 1 12 11 1 6 10 1 1 5 0 13 0 0 11 5	891.50	••	Do.	••	_ , D o.	Do.
21. Nattampatti village— 1 Peranallurkulam 2 Kottarakulam 3 Kilavikulam 4 Muthanadhi	9 0 0	•	2 7 10 2 2 1 1 7 1 1 6 9 1 6 3 1 0 10 0 14 1	1,677-52	••	Do.		Do.	Do.
22. Mamsapuram—	5 2 10 1 4 8 6	Thirval. 11-94	0 14 1 0 11 5						
1 Valankulam	3 14 2	Waram. 91.86	$\left.\begin{array}{cccc} 2 & 3 & 3 \\ 1 & 6 & 0 \\ 1 & 3 & 0 \end{array}\right\}$	245'65	••	Do.		Do.	Do.
40 37	4 8 6	Thirva l 19·16	1 0 10 7						
23. Namascarithanpatti	••	••	$ \begin{bmatrix} 1 & 2 & 10 \\ 0 & 14 & 4 \\ 0 & 12 & 1 \\ 0 & 9 & 4 \end{bmatrix} $	629:28	••	Do.	••	Do.	Da.
1 Sithankulam	4 8 6 8 0 0	Waram. 49-07	$ \begin{bmatrix} 0 & 9 & 10 \\ 0 & 7 & 11 \\ 0 & 5 & 7 \end{bmatrix} $	1,072.82	••	Do,	**	- Do,	De.
2 Puthukulam	3 8 9	Thirvai. 33·12						•	
puram village	••		1 9 10 1 6 10 1 8 7 1 1 5 0 18 1	635-66	••	Do.	••	Do.	Do.

OTTESTION	NT.	۰

		_111		Customary	levies, if any, lected.	Remark
		mber and name of village.		Description.	Amount.	
(1)				(2)	(3) ES , A, P,	(4)
1 Visvanathaperi					942 7 11	
2 Sivagiri					876 0 9	
3 Royagiri					1,468 6 2	
4 Melurduraisamipur	am	• •		• •	327 3 0	
5 Tenmalai			. • •	• •	662 14 7	
6 Nallamangalam			• •		54 13 5	
7 Paruvakudi		• •		• •	124 5 5	
8 Pandalpuli					318 13 2	
9 Perumalpatti				• •	262 4 3	
0 Kottaiyur			• •		261 10 1	
1 Lakshmipuram				• •	235 15 10	
2 Kongankulam					26 1 9	
3 Rengasamudram				• •	43 2 6	
14 Madurapuri					30 9 4	
5 Chinnathambiapur	am		• •		57 1 7	
l6 Kundairuppu			• •		164 7 7	
l7 Surarpatti		• •	• •		57 6 9	
18 Kananjampatti		••	• •	• •	105 6 1	
19 Vijayarengapuram	٠.	• •	• •	••	38 10 2	
20 Vijayakarisalkular	n	••			66 9 3	
21 Nattampatti	• •	••	••	••	192 8 3	
22 Mamsapuram	• •	••	• •	• •	63 13 1	
23 Namascarithanpat	ti	• •			58 2 9	
24 Arasiarpatti		• •	••	• •	35 12 7	
25 Koilsenthattiapur	am	**	• •		39 0 4	
			Total	• •	6,513 10 7	

QUESTION No	D. 3.
-------------	-------

		GOTOTI	ON N	O. O.		
Number and name of village.	0	of tank rother -sources.		Condition of tank or other Water-source.	Amount spent in repairs within the last (ten) years.	the tank
(1)	Ayacut,	(2) Assessme under t ayacut	he	(8)	(4)	4.83 igned, (6)
1 Visvanathaperi—	.eoa.	BS. A.	P.			ACS,
Periakulam, Senkulam, Royamperi, Sambodai and Valivilli,	1,479.83	17,293 4	1 2	Vadakku Tala- yanai Ar,	Rs. 3,176-9-11 (Rupees three thousand one hundred and seventy six, annas nine and pies eleven only for fasli 1346).	
2 Sivagiri— Uruvatti, Pullandorai Sola- nadhi, Vadakal, Vijayaren- gaperi, Sinnavidaiperi and Periavidaiperi.	1,687·63	21,551	6 0	Kombai Ar	••••	ნ ∙00
3 Royagiri— Aundankulam, Keelapannan- dhi, Karunkulam, Muthur, Rasingaperi and Kadama- kulam.	2,664-48	31,415	7 1	Therkku Talaya- nai Ar.	••••	9*62
4 Melurduraisamipuram— Kallathur, Kannirandhan, Puthukulam, Poovani and Kalpuravu.	582 ·92	5,713	8 9	Vadakku Tala- yanai Ar.	****	••
5 Tenmalai— Edayankulam, Kannachampal, Karisalkulam, Tenmalai, Vadamalai, Arugankulam and Brahmanankulam. 6 Nallamangalam—		10,445	9 3	Therkku Tala- yanai Ar. and Kombai Ar.	••••	3.00
Nellamangalamkulam	134.91	786	6 3	Vadakku Tala- yanai Ar.	****	• •
7 Paruvakkudi— Oppiniapuram, Paruvakkudi and Ettiseri.	165•63	962	5 10	Therku Talaya Ar.	Bai	••
8 Pandapuli village— Mulluthiruthi, Pandapuli and Palvannanadhaperi.	203-20	885	2 2	Vadakku Talayan	si	••

п q.р. тт—22

QUESTION No. 3-cont.

	401	201201 1101	0— 00181 .		
Rumber and name of village.		of tank other sources.	Condition of tank or other water-source.	Amount spent in repairs within the last (ten) years.	Extent of the tank bed
(1)	(2)	(8)	(4)	Basigned, (5)
\-',	Ayacut.	Assessment under the syacut.		.,	(4)
O Demonstrate	∡ CØ.	RS. A. P.			ACS.
 Perumalpatti— Periakulam, Sirukulam and Mangudi, 	592·39	2,811 12 9	Vadakku Talayans	i	
10 Kottaiyur— Arugankulam, Athuvalli, Kal- puravu, Rajagopalaperi, Thuluvarkulam and Puthu- kulam,	627-55	6,304 14 11	Karuppi Ar	••••	
11 Lakshimipuram		•*	••••	****	
12 Kongankulam— Nariankulam · · · · · · · · · · · · · · · · · · ·	2.55	13 5 2	Punalkulam	Rs. 8,176-9-11 (Rupees three	9
			·	thousand one hundred and seven type; annas nine and pies eleven only for fasli 1346).	i x, i
13 Rengasamudram	• •	• •		****	• •
14 Madurapuri— Kurukkalkulam and Varaguna- ramapuramkulam,	50-97	308 14 9	Punalkulam	••••	• •
15 Chinnathambipuram	• •	• •			• •
16 Kundairuppu		••			• •
17 Surarpatti	• •	• •		• • •	
18 Kanajampatti	33.39	147 7 0	Punalkulam		• •
19 Vijayarangapuram and Kottai- kulam	30 30	141 1 0	T GHOUR	• • • •	• •
20 Vijayakarisalkulam	• •		••••		••
Peranallur, Kottarakulam, Kilavikulam, and Mutha-	222-87	2,015 14 6	Punalkulam	••••	• •
nathi. 22 Mamsapuram and Valam- kulam.	111.02	479 11 0	Do.	••••	••
23 Namascarithanpatti	• •	••	••••	• • • •	• •
24 Arasiarpatti— Chithankulam and Pudu- kulam,	82:19	360 6 10	Kayakkudi Ar	****	• •
25 Ayankoilsenthattiapuram	••	••		••••	••

QUESTION No. 4.

					Waste lands assigned since 1908,								
Kumber and I	lama Of	villag	a .	Year.	We	t.	Dry	7.	Ga	rden,			
	(1)	, v	••	(2)	Rate. (3)	Extent.	Rate. (5)	Extent, (6)	Rate.	Extent, (8)	Remarks.		
1 Visvanathap	eri			••	12 3 9	ACS.		ACS.		ACS.			
-					20 12 8 20 1 7 6 7 7 5 13 2	22-10	0 10 5	8-25	••	••			
2 Sivagiri	••	••	••	••	12 8 9 20 12 8 20 1 7 7 5 13 2 5 2 10 17 0 11 12 9 6 8 16 8 10 3 7	ا	0 10 5	8-82		••			
3 Royagiri	٠٠.	••	••	••	16 4 8 10 3 7 14 18 11 5 2 10 3 3 9	49.50	0 10 5	151-67	••				
4 Melurduraiss	mipur	m	••		13 10 11] }							
					12 11 2 10 6 1 10 8 3 17 15 0 14 10 1 8 3 9	89.08	0 10 5	12.31	••	••			
.5 Tenmalai	••	••	••	••	8 3 9 8 8 9	9.74	2 0 11 1 0 6 0 9 8	791-18	••	••			
4 Nallamangal	am	••	••	••	••	••	0 18 9 2 11 11 }	32-63	••				
7 Paruvakudi	••	••	**	••	••	••	1 1 7 2 0 11 1 1 6 8 1 0 0 3 1	20-58	••				
8 Pandapuli	••	••	••	••	6 6 9 5 2 10	} ⁷⁻⁴⁴	2 0 11 1 0 6 8 0 13 9 2 11 11 1 6 8 2 7 10 1 6 10 2 0 9 3 2 4 3 0 13 7	121-07	••				
9 Perumalpati	s	••	••	••	10 0 0 5 1 0 2 0 8 3 14 2 8 8 9	\$ 40.04 L	2 0 11 1 0 6 8 0 13 9 2 11 11 2 0 13 1 0 9 3 2 7 10 0 13 2 0 13 7 0 10 10 0 6	119-08	••	••			

QUESTION No. 4-cont.

				&CD.		Waste	lands assigned	l since 1908			
Number and name of	village	.	Year.	-	Vet.		Dry.			rden.	
(1)			(2)	Rate.	_^	Extent.	r.Rate. (5)	Extent.	Bate. (7)	Extent. (8)	Remarks.
			•			AOS.	• •	ACB -	•••	AOS.	(-)
10 Kottaiyur	••	••	••	••		••	0 13 2 0 9 4 0 5 8 0 4 8	112-08	**	••	
11 Lakshimipuram	••	••	••	••		**	2 8 11 1 0 10 0 14 0	14-85	••	••	
12 Kongankulam				1 12	8	0.01	1 12 8	0.20	••		
18 Rengasamudtam	••	••	••	••		**	2 7 11 1 6 10 1 2 9	27-59	••	••	
14 Madurapuri		••	••	4 18	8	0.96	2 0 11 1 4 6 0 11 4	12-84	* *	••;	
15 Chinnathambiapurar	n		••	••		••	1 9 6	8-48	••	••	
16 Kundalruppu	••	••	••	••		••	$ \left\{ \begin{array}{ccc} 2 & 8 & 11 \\ 1 & 6 & 10 \\ 0 & 9 & 3 \end{array} \right\} $	51-82	••	••	
17 Surarpatti	••	••	••	••		••	$ \left\{ \begin{array}{ccc} 2 & 8 & 11 \\ 1 & 6 & 10 \\ 1 & 1 & 5 \end{array} \right\} $	33-52	••	••	
18 Kananjampatti	••	••	••	••		••	$ \left\{ \begin{array}{ccc} 2 & 8 & 11 \\ 1 & 6 & 10 \\ 1 & 1 & 5 \\ 0 & 13 & 0 \end{array} \right\} $	19-16	••	••	
19 Vijayarengapuram	••		f	••		••	$ \left\{ \begin{array}{ccc} 1 & 7 & 0 \\ 1 & 6 & 10 \\ 1 & 0 & 8 \\ 0 & 12 & 4 \\ 0 & 8 & 4 \end{array} \right\} $	19-01	••	••	
20 Vijayakarisalkulaua	••	••	••	••		••	2 0 11 1 12 11 1 6 10 1 1 5 0 18 0 0 11 5	29.84	,.		
21 Nattampatti		••	••	••			2 7 10 2 2 1 1 7 1 1 6 3 1 6 9 0 14 1 0 11 5	86-23		••	
22 Mamsayuram 28 Namaskarithanpatti	••		••	4 8	6	19-16	$\left\{ \begin{smallmatrix} 2 & 8 & 8 \\ 1 & 6 & 0 \\ 1 & 8 & 0 \end{smallmatrix} \right\}$	24-25		••	
24 Arasiarpatti	••	;	••	4 8 8 0	6 }	14.24	$\left\{ \begin{smallmatrix} 0 & 9 & 10 \\ 0 & 7 & 11 \\ 0 & 6 & 7 \end{smallmatrix} \right\}$	121-49	••		
25 Ayankofisenthattiap	iram.	••	**	••		••	\[\begin{pmatrix} 1 & 9 & 10 \\ 1 & 6 & 10 \\ 1 & 3 & 7 \\ 1 & 1 & 5 \\ 0 & 15 & 1 \end{pmatrix} \]	\$0.00	••		

QUESTION

Cash disbursements of the Sivagiri Zamin

Charge heads.	31	bly.		Augus	E.	September,	October,	November,
	R6,	A 1	P.	28. A. ³	P,	28. A. P.	RS, A. P.	34 A 2.
1. Establishment for management and contigencies— a. Salary of Diwan and office establishment	200	0	0			400 0 0	••	200 0 4
b. Process establishment c. Forest establishment	• •			••		••		
d. Non-forest establishment				••		• •	••	••
f. Granary establishment	• •			•••		••	••	••
g. Temporary establishment			_	••*	_	••	• •	••
(i) Ordinary	28 281	14 14	8	89 14	•	13 13 0 100 0 0	10 14 6 285 4 0	26 11 g
i. Travelling allowance	150	5	0	141 7	0		55 14 0	124 4 0
s. (i) Buildings—								
(a) New works	•••	,		••		••	••	••
(ii) Irrigation— (a) New works			_	••				
(b) Repairs (iii) Roads and communication	2,725	0	0	••		• •	••	**
(iv) Forest works (fencing, line clearing, erection cairns, etc.).						••		••
(v) Other improvements	•••			• •			••	••
c. Travelling allowance of catablishment	•			••		••	. • •	
d. Contingencies and miscellaneous 3. Government and other public dues—	••			••		••	5 8 Q	••
g. Government demand on the estate— (1) Peshkash	5,167	2	8				••	195 10 4
(ii) Cesses (iii) Assessment water-tax and quit-rent				••		• •	::	62 18 8
(iv) Interest on the above, if any	21	8	6	••			0 18 6	··
 Miscellaneous public dues— 	122		0	••		7	••	29 I G
(i) Income-tax (ii) Municipal and union taxes	788	8	Ö	ġ, a	0	168 0 0	8 [°] 11 0	12 8 g
(iii) Other assessments (iv) Interest on the above, if any						••	••	
4. Government commission 5. Maintenance and other expenses relating to the ward—		•		••		••	••	**
a. Maintenance b. Pocket money	2,800	0	0	5,600 0	0	3, 000 0 0	2, 000 0 0	1,885 0 0
c. Establishment and contingencies—				••		••	••	••
 (i) Establishments (ii) Contingencies (house-rent, stationery, lighting, 	••			••		••	••	• •
d. Carriage-hire and repairs to carriages. vehicles,	••			••		••	••	••
harness, etc. c. Clothing and petty purchase	::			••		••	••	••
 Ordinary ceremonies and festivals Special ceremonies such as marriages, etc., covered 	••	•		••		••	::	4 5 9
by special sanction	2,825	0	0	1,568 0	0	782 0 O	278°0 0	
6. Special purchases, such as motor cars, horses, carriages and other animals or articles of value for the	_,	•	•	2,000	•	702 0 0	278 0 0	1,047 0 Q
use of the ward	a -4÷.	٠	_	·	_			
j. Remittance to Zamindar k. Other charges (to be specified)	2,545 60		Ů	3,9 52 0 60 0	0	22,908 9 0 60 0 0	808 6 0	2,114 11 5 60 0 6
6. Allowance to other members of the family— 6. Maintenance allowance								00 0 0
7. Repayments of debts— a. Principal [other than item (c) below]						••	••	••
b. Interest	•••			563 [°] 11	۵	86.816 8 O	0.04 to 0.00	
8. Investments— 6. Investment in Government promissory notes or	••			000 II	•	26,816 3 0	8,245 12 6	046
other securities								
 Furchase of lands or houses Loan on mortgage of immovable property 	••			••		••	••	••
9. Other miscellaneous disbursements— A. Service heads—							••	••
a. Law charges (including those incurred in conne- zion with summary suits)—								
(i) Fixed allowances of vakils and pay of vakil's establishments, if any (vakil fees)	51	Δ.	0	0E 0	^	15 0 0		
(ii) Other charges (witness batta, etc.) b. (i) Pension and other similar fixed payments	273		Ŏ	25 0 632 9	0	15 0 0 199 10 0	80 0 0 147 14 6	70 0 0 389 12 9
(such as allowances or bhafatams to Velamas.								
allowances to pandits, etc.) (ii) Gratuitles and other similar payments spe-	••			••		••	**	••
clally sanctioned	• •			••		••		••
direct management of the zamin (including revenue yielding gardens)—								
(i) Establishment (ii) Miscellaneous	٠.			2°8	0		::40 -	••
d. Miscellaneous expenditure on forests other than establishment and works (such as cost of depart-	••			2 0	•	••	4 10 0	••
mental fellings, conveyance of timber and sundry								
 Upkeep of schools, dispensaries or other public 	••			••		••	• •	
charitable institutions— (i) Establishment								
(ii) Miscellaneous Expenditure on account of temple and mute	••			**		••	••	••
having no account of their own— (i) Establishment								
(ii) Ordinary charges connected with the daily worship (including regularly recurring	••			••		••	**	••
monthly festivals) (iii) Expenditure connected with occasional	4	3	6	4 5	9	4 5 9	4 8 6	
festivals (other than regularly recurring		_	_	_	_			* -
monthly festivals) (iv) Miscellaneous	15	0	0	245 0	0	••	••	166 1 9
g. Water pandal establishment h. Market establishment	• •			•••		::	••	**
(Allowances to village officials				••		••	••	••
E. Refunds (to be specified) Charges relating to the execution and registration	••			••		••	••	••
of documents	••			••		••	••	••
								J.

No. 5. for fashi 1346 (from July 1936 to June 1937).

December.	January,	February.	March.	April	May.	June.	Progressive total up to the end of
BS, A. P.	25, A, P.	BS, A. P.	BS, A. P.	BS. A. P.	RS. A. P.	118. A. P.	the fasii. BS. A. P.
••	••		••	700 0 🚱	100 0 0	100 0 0	1,700 0 0
••	••	::	::	::	::	::	::
••	••	••	••		••	••	••
••	••	••	••	••	• •	80· 0 0	Š <u>Ū</u> 0 0
74 7 0 881 0 0 208 10 0	77 1 6 61 0 0 259 9 6	187 12 6 271 8 0 630 4 U	289 7 9 391 6 9	160 6 0 151 12 0 326 1 2	82 1 8 496 14 5	24 5 6 48 0 0 486 14 8	960 12 6 1,576 6 8 8,467 15 6
••	••	::	•••	10 0 0	••	**	10 0 0
••	••	85i 9 11	••	••	••	••	3 ,176 9 11
••	••	••	••	••	••	120 0 0 268 1 8	120 0 0 268 1 3
••	В 0 0 44 15 0	••	••	••	••	••	••
		••	••	••	••	••	**
	4,888 9 6 418 0 4	8,719 0 13 4,471 2 0	8,598 10 3 8,985 9 2	9,949 5 7 4,156 11 8	7,818 5 10 3,830 10 7	8,012 18 11 588 12 0	52,333 11 0 17,463 11 0
•••	48 12 0	36 0 11 105 10 0	37 14 9 105 9 0	48 15 4 76 7 0	4i 12 11 76 7 0	9 15 7 85 1 4 424 2 0	9 15 7 265 15 3 817 5 0
112 6 0	1i 0 0	0 9 0 24 5 0	 11 8 0	iš 0 0	::	 184 3 4	122 12 0 1,061 14 0
••	••	24 5 0 ::	11 8 0	`2 15 O	••	6 8 5	219 11 4 9 7 5
-4,650 0 0	8,880 0 0	4,800 0 0	11,216 4 0	5,885 0 O	6,775 0 0	9,600 0 0	65,101, 4 0
••	••	••	••	••	••	••	••
••	••	••	••	••		••	••
••	••	**	•••	••	••	••	 4 5 9
·2,458 0 0	914 0 0	1,828 0 0	1,487 2 0	1,065 8 0	1,890 0 0	940 15 0	16,478 9 0
9,214 4 8 60 0 0	2,708 14 0 60 0 0	7,857 6 8 60 0 0	19,349 6 6 60 0 0	8,823 13 0 60 0 0	14,550 8 8 60 0 0	4,017 14 9 60 0 0	98,846 3 8 720 0 0
80 0 0	240 0 0	291 9 10	1,830 0 0	440 0 0	940 0 0	780 0 0	4,101 9 10
••	••	446 8 8	••	••	••	••	446 8 8
5 00 0	8,801 18 7	1,770 2 0	8,450 0 0	2,087 12 8	848 0 7	465 11 6	53,595 3 11
••	••	::	985 4 0 	76 15. 0 ••	\$32 13 0 	907 11 0 	2,30ž 11 0
				•			•
17 0 0 616 14 9	521 8 0 581 0 0	880 0 0 702 5 9	45 0 0 228 8 0	840 0 0 421 6 6	33 0 0 178 10 0	70 8 0 155 12 0	2,448 4,322
••	••	••	••	••	••	••	••
••	••	••	••	••	••	••	••
.51 14 O	รับ 0 0	95 10 0	::	•••	. g 10 0	20 18 0	220 1 0
••	••	**	••	••	••	••	••
••	**	::	••	::	••	••	••
••	••	••	••	••		••	••
4 8 6	29 1 4	\$1 9 1	8 15 0	4 5 9	••	8 9 8	98 1 8
4 10 8	10 9 5	••	••	••	šò o o	iš 12 o	441 5 11 68 12 0
••	•••	•••	••	••	**	••	**
**	**	••	**	:: 3 4 0	••	••	••
#8 5 0 0	•••	101 0 0	••		••	••	189 4 0
••	••	••	••	••	••	••	••

Cash disbursements of the Sivagiri Zamin for

Charge heads.		Ju	ly.	A	ngu	et.	Set	temb	er. O	ctober	. Novem	ber.
	•		. D	70			7.0		7.			
A Other plantleman, disherance and		3 . ,	A .P.	RS.	▲.	P.	145 .	A. P	. Br.	A. I	P. 188. A	. P.
9. Other miscellaneous disbursements—cont. A. Service heads—cont.												
m. Expenses incurred in connexio nwith the x covery of rent under Madras Act I of 1908 (oth	er											
than those incurred in respect of summary au under the Act)	6	0 12	1 6	1,232	6	6	87	8 (0 646	10 6	3 268 8	8 8
s. Subscriptions and donations to charitable institutions or for public objects							•	•	107	8 (
o. Contribution to the Local Fund Board (n debitable under any other head)	ot 										•	
p. Survey expenses	•	5 O	0								::	
r. Extraordinary charges not provided for abo- (in detail)	ve			•							•	
B. Adjusting heads— a. Repayment of deposit—										'	••	
(t) Oci basa as a long of the Aba arranged facility	67	0 10	0 0	521	٠ ،	0	859	0 (18 385	0 Q		. 0
b. Advances-					•	Ť	-	•	, 000		, 10	, ,
(ii) Imprest advance	 aa	ó 12	, n	472	. 8	0	740	8 (1,872	98		
 (iii) Any other advance Debit adjustment to the credit of another estation (to be described in detail quoting authority). 	te		. 0	5,080		0	6,000		-,			-
(to be described in decan drowns suchority).	. 50		•	0,000	٠	·	0,000	•	, 100	0 (0 60 0	0
	~					1						
	C	ash	re	ceipts	of	th	e Sive	gir	ı Zami	a for	r fasli 13	46
Cash balance B.F	. 68	7 0	8	8,238	18	0	880	2 (980	1 4	1,841 7	7
Land Revenue	. 9,65	8 1	8	9,609	2	8	18,690	12 6	4,846	12 4	2,725 16	ī
II. Forest Revenue		0 15		0	8	0	600	0 0		10 0		
b. Miscellaneous		96	0	279	5	u	245	7 0	494	12 0	10 0	0
Total of head .	•	• •		••			••		••		••	
II. Miscellaneous Revenue— a. Interest on arrears of rent	. 514	4 11	7	578	2	0	1,214	1 9	859	4 8	180 3	9
b. Process-fee and costs recovered under Madras Act of 1908		l 8	2	569	12	1	602	8 5	840	3 8	140 8	2
c. (1) Recovery of costs incurred in Civil Suits for arrears of rent	er .			•	_	_	••		•••			
(2) Recovery of costs incurred in Revenue Suits d. Rent on buildings	. 14	. 0	0	77	0 8	0	18	0 0	18	12 0		5
f. Income from markets				• • • • • • • • • • • • • • • • • • • •			• • •		••		**	-
g. Income from lands devoted to other non-agricultural uses		10	0				87	0 0				
h. Fishery rents	. 1,261	L 8	0	832	0	0	16	0 0	5	4 0	•	
g. Principal				• • • • • • • • • • • • • • • • • • • •			••		••		••	
c. Recovery of costs incurred in connexion with suit											••	
V. Interest on Government promissory notes, Municips Debentures and other securities	ıl										••	
VI. Sale-proceeds of grain		3 0	0	42	8	0	•••		136	8 0	::	
a. (1) Sale-proceeds of immovable property and com pensation for land taken up for public purposes	459	6	۵	1.134	4	ĸ	27.507	4 0	528		1 600 11	
(2) Premium b. Bought in lands			•	100	ő	ŏ	150	õõ	•••	• •	1,596 11 250 0	ŏ
c. Sale-proceeds of movable property (of the nature of capital)	r ·	•					••		••		•••	
d. Sale-proceeds of Government promissory notes of other securities	·	•		••			••		••		••	
VIII. Amount borrowed— s. Ordinary loans	•	•		••			••		••		1 +	
IX. Other miscellaneous receipts—	•	•		••			••		**		••	
A. Revenue heads— a. Sale-proceeds of articles (not of the nature of	r											
capital) such as Receipt books, survey plans settlement registers, cattle manure, Sankaranti o	·											
Dassara surplus supplies b. Witness or other batta received from Courts	ż	12	0		Q ·	<u>o</u>	<u>:</u> :		2 1		••	_
 Miscellaneous fines penalties and compensation. Lapsed or forfeited deposits 		:		7	8	U		0 0	11	0 0	1 0	0
 Nagadi lasti (cash found on the assumption of management or excess or unaccountable cash 	1											
found in the Treasury at any time) f. Extraordinary items not filling under any of the		•		••			••		••		••	
above heads (to be specified in detail) g. Remittance from zamindar		•				_	••	_		5 8	••	
(1) Tope rent (2) Sale of trees	228 577	10	0	982	6			0 0	72	4 0	602 8	0
(3) Non Forest (4) Recovery of cost of subdivision in survey	27 8	0	0	25 22		0		0 0		0 0	25 8 70 0	Ö
B. Adjusting heads— a. Deposits	1,541	8	0			0 1		0 0	1 1		78 11	0
b. (1) Recovery of advance current fash	15		0	245	0 1	0	•	_	150		54 7	š
(2) Recovery of previous faslis (3) Recovery of overpayment (4) Refund of unexpended amount			0	20	5	0			2i'1	-	i 8	0
 Adjustments from another estate (authority to be quot ed) 			0		0 (•	6,000	0 0		0 0	1,700 0	0
#maifin\	.,000	v	•	A,000		-	9,000 (-,100	, ,	1,100 0	•

fasli 1346 (from July 1936 to June 1937)—cont.

December.	January.	February.	March.	April.	Мау.	June.	Progressive total up to the end of the fast!
RS. A. P.	RS. A. P.	RS. A. P.	RS. A. P.	RS. A. P.	RS. A. P.	RS. A. P.	28. A. P.
8,298 14 0	1,078 12 0	2,262 18 0	••	••	••	2,400 0 0	1,281 3 9
•	••	••	••	**	20 8 0	••	128 0 g
••	••	••	••		••	::	' o o
::	••	••	••	••	••	••	
••	••	••	••	••	••	••	••
6.40 0	223 4 0	8,749 15 6	::	••	iż 4 0	4,238 8 0	12,666 9 6
1,611 8 0	1,616 9 0	1,47i 12 0	4,260 0 0	 1,512 0 0	 1,127 0 0	1,690 7 6	17,561 10 2
700 0 0	2,510 0 0	5,500 0 0	8,100 0 0	16,250 0 0	10,910 0 0	20,848 0 1G	76,498 0 10
		•	•	·	•	Grand total	4,51,210 5 1
(from July	1936 to J	une 1937).					
726 11 1	1,919 6 5	808 12 9	1,011 8 1	858 10 4	887 0 8	27 9 1	••
11,910 11 8	11,976 6 8	25,270 12 8	26,998 18 6	28,811 18 11	18,868 4 8	26,631 5 11	1,89,494 1 2
200 0 0 81 12 0	118 6 0 188 0 0	5,775 18 6 59 2 0	66 10 0 49 12 0	13 0 0 48 11 0	56 4 0 49 6 0	4,165 2 0 5 0 0	10,900 0 4 1,515 9 6
••	••	••	••	• •	••	••	••
760 18 6	629 10 11	1,154 7 4	1,886 9 6	1,808 14 11	928 6 0	1,533 11 9	10,494 1 8
877 2 8	488 15 B	491 9 7	688 9 5	898 1 11	569 1 8	837 12 9	6,935 9 8
	 21 A	 	 	 o	••		.;
5 8 0 	5 11 0	850 O O	5 0 0 	• •	 1i5 0 0	400	168 7 5 350 0 0 115 0 0
 1 12 0	••	28 12 0 15 12 0	2 5 0 0	89 4 0	10 0 0	 15 0 0	221 6 0
a\$ 0 0	59 O O	15 12 0	15 12 0	4,219 0 0	176 4 0	70 8 Ó	6,754 0 0
•••	••	••	::	••	••	••	••
••			••	••	••	••	••
á' 0 0	••	••	••	••	••	*7 8 0	234 8
1,277 2 8	2,850 0 0	2,198 2 4	18,205 0 0	3 ,109 0 0	1,571 14 3	1,267 2 6	61,204 4 5
885 0 0 89 5 5	176 5 8	200 0 0	iš 8 0	550 0 0 59 2 4	250 0 0	••	1,835 0 0 840 5 0
**	••	••	••	**	••	••	••
**	••	••	• •	••	••	••	••
••	••	••	••	••	••	••	••
3'-a a	š`12 O	••	••	*	••	••	34
2 12 0	8 12 0 20 0 0	64 0 0	8 14 0 	8 12 0 	••	5 0 0	iš 12 0 117 1 0
••	••	••	••	••	••		••
••	 0 12 0	••	••	••	••	••	
98 8 0		 82`0 0	 ii1 0 0	 373 0 0	692 18 O	1,700 0 0 619 8 0	28 1 8 1,700 0 0 8,359 6 0
4, 771 8 0	115 0 0 80 0 0	4,990 6 0 351 2 0	1,109 11 0 8 0 0	1,536 14 0	1,163 12 0	2,499 4 0 11 2 0	18,453 3 0 598 14 0
44 0 0		56 0 0	28 0 0	20 0 0	22 0 0		404 0 0
28 8 0 500 0 0	35 0 0 327 3 0 80 0 0	802 8 8 1,859 6 0	59 8 0 77 18 0	825 8 8 270 0 0 80 0 0	12,039 0 0 125 0 0	1,114 11 6 261 3 0 100 0 0	\$3,778 14 10 2,975 0 8 570 0 0
10°00	59. O O	18 8 O	22 14 0	iė 2 0	* i 0 3	20 14 11	205 9 2
4,250 0 0	9,500 0 0	5,100 0 0	14,900 0 0	15,880 0 0	12,875 0 10	15,745 0 0	97,860 0 10
	•					Grand total	4,50,688 8 0

QUESTION No. 6.

Land revenue demand, collection and balance statement of Sivagiri Zamindari for fasli 1346.

	Number and name of t	be village.		Dej	nan	L,	Collectic 31st Dec			Remission granted.	Suits filed.	Balan	ee,	
				R8.	A.	P.	R8.	▲.	P.			R8,	A.	2
1	Visvanathaperi			26,512	5	10	5,567	5	2			20,945	0	1
2	Sivagiri			26,927	7	11		14	0		• •	21,488	ğ	1
3	Royagiri	• •		42,611	4	9		14	2			37,071	6	7
4	Melurdurasamipuram			8,815	7	2	3,598	1	7	• •		5,217	5	
5	Tenmalai			15,720	5	5	1,706	1	9	••		14,014	3	
6	Naliamangalam		٠.	1,170	1	5	-,		11	• •		87	5	1
7	Paruvakudi			2,856	7	2		14	3	• •		2,515	8	1
8	Pandapuli			6,516	13	5	1,579	7	2	• •	• •	4,937	6	-
9	Perumalpatti			5,123	0	3	1,070	7	8	• •		4.052	8	
10		• •		7,954		2	2,157	3	4		• •	5,797	7	1.
11	Lakshimipuram			4,777	15	1	1,075	I	7	• •		3,702	13	
12	Kongankulam			539	0	5	487	15	5	••		51	ì	
13				919	5	1	208	4	2	• •		711	Ö	1
14	Madurapuri		٠.	789	4	в	95	7	1			693	13	_
15	Chinnathambiapuram	• •	• •	1,179	11	11	979	7	5	• •	••	200	4	
16	Kundairuppu			3,461	15	7	2,103		11	• •		1,358	0	
17	Surarpatti			1,102	8	2	528	10	6	• •		573	13	
18	Kananjampatti			2,035	9	1	866	4	9	••	• •	1,169	4	
19	Vijavarengapuram			810	14	11	447	5	4			363	9	
20	Vijayakarisalkulam			1,365	11	0	377	9	4	••		988	1	
21	Nattampatti		٠.	4,653	2	0	1,388	11	7			3,264	6	
22	Mamaaburam		٠.	1,149	14	10	340	7	8	••		809	7	
23	Namaskarithanpatti	• •		782	0	10	58	10	5	• •		723	в	
24	A-osiovnatti			1,187	6	3	529	6	6	• •		657	15	
25		am	٠٠.	805	_3 	0	484	2	4	<u></u>	••	321	0	
		Total		1,69,767	11	2	38,052	7	7	••		1,31,715	3	_
														

QUESTION No. 7.

Number of pattadars.	Number of under-tenants.	cultiva	t under tion by tenants.	pa:	Averag ld by u	nde	r-te	n-		Re	mark).
(1)	(2)	Wet. (3)	Dry. (4)	•	Cash. (5)	•	3rai (6)				(7)	
		ACS.	ACS.	BS.	A. I	. :	K,	M.				
19,000	500	800	1,500	12	0	0	4	0	Columns (2)	to	(5)	8

Columns (2) to (5) are mention approximately, for the accura figure is not easily traceable.

Column (5)—Grain per acre, one kotta is equal to 126 Madras measures.

Cash per acre.

QUESTION No. 8.

Serial number and				Ra	tes.				
	Serial number and name of agrahatam, or mokkasa.	nam		Vet.	Ď	гу.	O	arden.	If waran share of produce
	or mokkasa.		Extent.	Rate. (3)	Extent.	Rate. (5)	Extent.	Rate.	(8)
			ACS,	BS, A, P.	ACS,	RS. A. P.			
1	Visvanathaperi		• •		53.75		••		
3	Royagiri								
	Karisalkulam		78 95	6 5 10 (a)					
	Pattankualm		70.20	8 2 6 (b)					
16	Kundairuppu				165.35	1 4 6 (c		••	
	(a) Rs. 6-5-10	per kar	al of 6 acres 7	cents. (b) F	s. 8–2–6 per :	karai of 5 acres 4	O cents.	(c) Be, 1-4-6 per	acre,

QUESTION No. 9.

	Extent of	forest.		Rate of fo	rest fees.		Bystem of	Domesto
Number and name of the village.	Reserved.	Unre- served.	Grazing.	Fuel.	Manure	Other	collecting forest fees.	Remarks.
(1)	(2)	(8)	(4)	(5)	leaves. (6)	materials. (7)	(8)	(9)
1 Sivagiri	Acs. 18,259	••	R8, A. P. O 4 O	BS. A. P. 0 8 0	B8, A. P. O 1 O	88, A. P. 0 2 0 to 1 0 0	The coupes and other produces are being leased out annually. The leases will collect fees from persons who remove materials.	The unreserved lam classified as pors boke. A separ account is be maintained by lage officers, I forest is abund in teak and ot valuable trees, is divided into the belts. Ever grand deciduous a semi abola gratype. The forest being worked un a working-plan a tem.

N. B .- The rates are charged per headload.

QUESTION No. 10.

¥	nber and name o	e e e e	Extent	of private	e lande.		Old origin		*			Nature
МШ	village.	I WIO	Wet waram,	Wet thirval.	Garden and dry.		oug origin			cent ori	gui,	of sequi- sition,
	(1)		(2)	(8)	(4)	(5)	(6)	(7)	(8)	(9)	(10)	(11)
2 Sivage 3 Roya 4 Meiuu 5 Tenm 6 Nalla 7 Paru 8 Pand 9 Peru 10 Kott 11 Laks 12 Kong 13 Reng 14 Madu 15 Chimi 16 Kuna 17 Sura 18 Kaua 19 Vijay 20 Vijay 21 Natu 22 Mam 23 Namu 24 Arasi	dri duraisamipuran dalai mangalam vakudi alpuli malpatti alyur nimipuram asamudram asamudram arapuri arruppu		22-50 8-57 25-76 17-22 105-64 1-44 66-97 83-54 88-23 30-44 28-81 	27'75 39'79 10-97 9-45 4'77 0-58 	176-57 55-85 44-44 16-03 878-50 288-07 194-29 22-75 107-03 252-50 1-60 1-60 250-77 72-81 200-44 232-71 87-42 13-46 116-02 32-14 54-34 216-57	22-33 1-41 16-93 17-22 97-44 	27.76 89.74 8.20 6-15 	81.32 7.63 8.32 202.89 92.36 58.37 5.00 55.29 12.42 8.56 4.83 115.86 41.80 17.41	0.17 2.10 8.88 8.20 1.44 1.47 0.77 6.28 0.30	0.05 2.77 8.80 4.77 0.53 		ďBI,
											Zam	indar.

QUESTION No. 11.

Sannadi Milkiat Istimirar to Varagunarama Pandia Chinnathambiar.

Government survey was done in this estate in the year 1913 by the Government.

Sunnud-i-Milkeut Istimrar or Deed of Permanent Property granted by the Right Honourable-John Lord Elphinstone, Governor-in-Council of Fort Saint George on the part of the East India Company to Varagunarama Pandia Chinnathambiar Zamindar of Sivagiri in the district of Tinnevelly in renewal of the original Sannadi Milkiat Istimirar or Deed of Permanent Property granted to his ancestor Varagunarama Vannian, Zamindar of Sivagiri, bearing date the twenty-second day of April in the year of Christ 1802 or 18th of Zihnage of the Muhammadan Hijri 1816 or Fasli 1211, corresponding with the 12th of Chittrai of the year Dundubi of the 1723 year of Salivahana Šakabdam or 977 year of the Andu, which Sannadi Milkiat Istimirar or Deed of Permanent Property was officially represented to Government through the Board of Revenue to have been destroyed and is therefore out of existence.

1. The assessment of your zamindari composed of 102 villages hereinafter named and situated in the district of Tinnevelly will continue fixed at the amount established in Fasli 1212, viz., the annual sum of Star Pagodas (16,000) Sixteen thousand which said sum of Star Pagodas (16,000) Sixteen thousand shall be fixed, and is hereby accordingly declared by this Sannad to be the Permanent Annual Jama of your zamindari, payable in the current coin of the Province in fixed monthly instalments, agreeably to the separate kistbandi signed by you.

2. The following are the names of the villages included in the zamindari of Sivagiri:—

1 Cusba Sivagiri. Devipatanam.

Subramania puram.

Duraisamipuram.

2 Visvanathaperi.

3 Rajagiri.

4 Chattram.

5 Paruvakudi.

6 Oppanaiyapuram.

7 Vadugapatti.

8 Chokanadanpudur. Mailavurpatti.

9 Minashipuram.

10 Nallamangalam.

Malagadivellam.

11 Servaigaranpatti Kîpredenamam Parapatti.

Tenmalai.

12 Karisalkulam.

Koilpatti.

- 13 Uchenkulam.
- 14 Kistnaperi.
- 15 Kannachambal.
- 16 Edayankulam,
- 17 Etticheri.
- 18 Sendattiapuram.
- 19 Nachiarpatti.
- 20 Kurugurpacheri.
- 21 Arugankulam.
- 22 Solaiseri.

Palavannanandapuram.

- 23 Panthapuli.
- 24 Reddiapatti.
- 25 Vijayarengapuram.
- 26 Sendattiapuram.
- 27 Mudivalangan.
- 28 Avadiapuram.
- 29 Sankarapandiapuram.
- 30 Nachiapuram.
- 31 Varagunaramapuram.

- 32 Valavaudapuram.
- 33 Mangudi.
- 34 Karisalkulam.
- 35 Vadamalaiapuram.
- 36 Sendattipuram.
- 37 Gopalapuram.
- 38 Vasudevanallur Ullurpat.

Kipredenamam.

Kottaiyur.

Sundarsurapuram.

Arunachalapuram.

39 Vijayarengapuram.

Malasankarapandiapuram.

- 40 Thombamadukistnaperi.
- 41 Lakhmipuram.
- 42 Varaguraramapuram.
- 43 Madurapuri.
- 44 Vijayarengapuram.
- 45 Kulayandiapuram.
- 46 Minakshipuram.
- 47 Sendattiapuram.
- 48 Kannarenjenpatti.
- 49 Chattrapatți.
- 50 Madattupatti.
- 51 Vanamurthipuram.
- 52 Perianaikenpatti.
- 53 Kondiapuram.
- 54 Chinnathambiapuram.
- .55 Vadamalapuram.
- 56 Surarpatti.
- 57 Mailayandiapuram.
- 58 Vellampatti.
- 59 Kilanallampatti.
- 60 Varagunaramapuram.
- ôl Kundairuppu,
- 62 Ramadanampatti. Mutalingapuram. Subramaniapuram. Sundararajapuram.
- 63 Malakudi.
- 64 Minakshipuram.
- 65 Kottamadakki.
- 66 Kullamanaikenpatti.
- 67 Kandiapuram.
- 68 Nattampatti. Chatrapatti.

Paliasungampatti.

Minakshipurampatti.

- 69 Kurichiarpatti.
- 70 Muttaneri.
- 71 Kalanikulam.
- 72 Sankaralingapuram.
- 73 Ramalingapuram.
- 74 Vangikulam.
- 75 Appanur.
- 76 Vadamalapuram.
- 77 Varagunaramapuram.
- 78 Devarayanpatti.
- 79 Vengalamadiarpatti.
- 80 Sundankulam.
- 81 Pulvaipatti.

Lakshimipuram.

- 82 Sevalaperi.
- 83 Kilakarisalkulam. Melakarisalkulam.
- 84 Odapankulam.
- 85 Kammaipatti.
- 86 Chokalingapuram.
- 87 Arachipatti.

Nandavanapatti.

Edayankulam.

Chattrapatti.

- 88 Valankulam.
- 89 Namaskarithanpatti.
- 90 Duraisamipuram.
- 91 Kolungaperi Kipredenamam,
 - Varagunaramaperi.
- 92 Narayankulam. 93 Kongankulam.
- 94 Pallarpatti.

Rengasamudram.

- 95 Sendattiapuram. Minakshipuram.
- 96 Nattikulam.
- 97 Sendattipuram.
- 98 Minakshipuram.
- 99 Veppankulam. Ullurkettieuttu.
- 100 Mahamadyyakupuram.
- 101 Arasiarpatti.
- 102 Muttulingapuram.
- 3. This permanent assessment of the land tax on your zamindari is exclusive of the revenue derived from the manufacture and sale of salt, and saltpetre; exclusive of the sayer or duties of every description, whether by sea or land, the entire administration of which the Government reserves to itself exclusive of the Abkari or tax on the sale of spirituous liquor and intoxicating drugs; exclusive of the excise which is or may be levied on commodities or articles or consumption; exclusive of all taxes personal and professional as well as of those from markets, fairs and bazaars; exclusive of Lakhiraj lands (lands exempt from the payment of public revenue) and of all other alienated lands paying a small quit-rent (which quit-rent unchangeable by you, is included in the assets of your zamindari) and of all lands and Russooms or fees neretofore appropriated to the support of Police establishment. The Government reserves to itself the entire exercise of its discretion in continuing or abolishing temporarily or permanently the articles of revenue included according to the custom and practice of the country, under the several heads above stated.
- 4. You shall regularly pay in all seasons the amount of the permanent assessment above fixed; and no remission shall be granted on account of draught, inundation or other calamity of the season and if (which God forbid) you should fail to discharge your engagements your zamindari and your personal property shall be answerable for the consequence of such failure in the manner prescribed in the Regulations.

- 5. You shall be at free liberty to transfer without the previous consent of Government. or of any other authority to whomsoever you may think proper, either by sale, gift or otherwise, your proprietary right in the whole or in any part of your zamindari and such transiers of your land shall be valid and recognized by the courts and officers of Government, provided they shall not be Laws or to the Regulations of the British Government and provided also that such sale, gift or transfer shall have been regularly registered at the office of the Collector and that the separated portion of the estate be not less than one entire village or dependant hamlet, with defined boundaries, and that the amount of permanent land tax assessed thereon shall have been fixed by the Collector according to the rules contained in the Regulations and Acts of Government and confirmed by the authority of the Board of Revenue signified in writing, otherwise such sale, gift, or transfer shall be of no legal force or effect nor shall such transaction exonerate you from the payment of any part of the public land tax assessed on your entire zamindari previously to such transfer; but your whole zamindari shall continue to be answerable for the total land tax, in the same manner as if no such transaction had occurred.
- 6. In the event of the sale of any part of your zamindari for the liquidation of arrears of the assessment or in satisfaction of the decrees of a court of judicature, or in the event of the transfer of any part of your zamindari by gift, sale, or otherwise, you shall furnish the Collector with true and correct accounts of your entire zamindari and of the portion of your zamindari to be so separated, for a period not less than the three years immediately preceding such sale or transfer in order that the due proportion of the public revenue may be fixed thereon. The assessment to be settled on the separated parts of your lands, shall always bear the same proportion to the actual produce of the separated portion as the total permanent jamma on your zamindari bears to the actual produce of the whole zamindari, so that if the accounts to be furnished by you should be correct no partial assessment can happen; nor any increase of the fixed jamma be ever made, under whatever changes or improvements your interests or your pleasure may lead you to introduce into the zamindari.
- In order that you may at all times be enabled to comply with the conditions of the 6th article of this Sannad by which you are bound to furnish true and corrrect accounts of your zamindari when required by the Collector, you shall support the regular and established number of karnams in the several villages of your zamindari. The karnams shall be appointed from time to time by you, and shall obey all regular orders issued by your authority but they shall not be liable to be removed from their offices, except by the sentence of a court of judicature. In the event of your having, or of your under-farmers, tenants or ryots having, cause of complaint against the karnams of any village for a breach of duty you shall be at liberty to institute at your own peril a suit in the adalat of the Zilla, for the purpose of bringing such karnam to trial and punishment but in the event of your dispossessing a karnam of his office without such previous regular process, you shall be liable to make such satisfaction for the injury as the Adalat of the Zilla may decree. Where a karnam may be dismissed from his office by the sentence of a court of Judicature, you shall in the first instance select a successor from the family of the last incumbent provided any member of that family shall be capable of the duty of karnam but if no member of it shall be capable of discharging that duty, you shall exercise your discretion in the appointment of a proper person. The name of the person appointed to succeed shall be reported to the Collector.
- 8. The Government having charged itself with the maintenance of the Police of the country will defray the entire expense of that establishment; you shall nevertheless aid and assist its officers in apprehending and securing offenders of all description, and you shall enquire and give notice to the Magistrates of all robbers or disturbers of the public peace, who may be found, or who may seek refuge in your zamindari.
- 9. You shall enter into engagements with your ryots either for a rent in money or in kind, and shall within a reasonable time grant to each ryot a patta, or cowle clearly defining the amount to be paid by him and explaining every condition of the engagement; and you shall grant, or cause to be granted regular receipts to the ryots for all discharges in money or in kind made by them to you, or for your account. If after the expiration of a reasonable period of time from the execution of your kabuliyat you shall neglect, or shall refuse to comply, with the demand of your under farmers or ryots for the pattas and receipts above mentioned you shall be liable to be sued in the Adalat of the Zilla; and you shall also be liable to such damages as may be decreed by the Adalat to the complaint.
- 10. Being sensible of the benefits conferred on you by this Sannad and the Regulation of Government and confident of enjoying the fruits of your industry, you shall be punctual in your engagements with Government; you shall conduct yourself with good faith towards your ryots whose prosperity is inseparably connected with your own; you shall treat them with tenderness, encourage them to improve and extend the cultivation of the land, and lay the foundations of your own happiness in the permanent prosperity of your zamindari.
- 11. Continuing to perform the above stipulations, and to perform the duties of allegiance to the British Government, its Law and Regulations, you are hereby authorized and

empowered to hold in perpetuity to your heirs, successors, and assigns at the permanent assessment herein named, the zamindari of Sivagiri.

Given in Fort Saint George the (24) twenty-fourth day of September (1841) one thousand eight hundred and forty-one by and in the name of the Right Honourable the Governor-in Council.

Entered in the Secretary's Office.

By order of the Governor-in-Council.

(Signed) ELPHINSTONE, (,,) C. M. LUSHINGTON. (,,) JOHN BIRD.

(Signed) WALTER ELLIOT,
Acting Secretary to Government.

(True copy)

(Signed) L. M. Wynch, Secretary

Memorandum by Mr. T. A S. Raghunatha Das Pandiyar, Zamindar of Melakottai.

- 1. தீர்வை விசிதங்கள் கிராம வாரியாக 4-க்கு சேர்க்கப்பட்டிருக்கின்றன. நீர் பாய்ச்சல் வசதி— ஆற்றுக்கால் பாய்ச்சலும் கண்மாய் தண்ணீர் பாய்ச்சலும். பூர்வீகமாகவே தீர்வை அமுலிலிருந்து வருகிறது. ரொக்கமாக தீர்வை வகுலிக்கப்படுகிறது.
- 3. கண்மாய்க்கு திருமங்கலம் கண்மாய் க**ளிவு தண்ணீரும் மழை ஐல**மும், மேற்படி கண் **மாய்** மேலக்கோட்டை ஐமீனுக்கும் நடுக்கோட்டை ஜமீனுக்கும் பாத்தியமுள்ளது.

ஆற்றுக்கால் பாய்ச்சலுக்கு நடுக்கோட்டை, மேலக்கோட்டை, கீழக்கோட்டை ஜமீன்களுக்கும் அயன் கிரியக்கவண்டன்பட்டிக்கும் பாத்தியப்பட்டு வருகிறது. கண்மாய்க்கு மாத்திரம் வருஷம் 1-க்கு ரூபாய் சுமார் 200 வரை மராமத்து செய்துவரப்படுகிறது.

- 4. நாளது தேதி வரை புஞ்சையில் குளி 33—8—2-ம் நஞ்சையில் காணி 5—4-3-ம் ஜாரி செய்யப் பட்டிருக்கிறது.
 - 5. நம்பர் 1 முதல் 18 நம்பர் கணக்கு வரை.
- 6. முதல் கேள்விக்குப் பதில் எழுதப்பட்டிருக்கும் காகிதத்திலேயே இக்கேள்விக்கு பதில் எழுதப் பட்டிருக்கிறது.

 - 8. මූබ්දීක.
 - 9. මූබ්ථිබ.
- 10. புஞ்சையில் குளி 78-12-2-ம் நஞ்சையில் காணி 7-9-3-ம் பரம்பரை பாத்தியமாக இருந்து வருகிறது.
 - 11. ஜமீனுக்கு சர்வே இல்வே.

T. A. S. RAGHUNATHA DAS PANDIYAR,

Zamindar of Melakottai.

Sunnud-i-Milkeut Istimrar or Deed of Permanent Property, granted by the Right Honourable the Governor-in-Council of Fort Saint George, on behalf of the Right Honourable the Secretary of State for India in Council, To Surappa Gounder, Zamindar of Melacottai.

Whereas for a long series of years your Estate of Melacottai, consisting of the villages hereinafter named, has been held on a terminable tenure by yourself and your predecessors, and whereas the Government have now determined to confer on you a permanent property in it, it is hereby declared that the assessment of your estate has been fixed from the commencement of fasli 1281 at the annual sum of Rs. 939-14-6 which said sum of Rs. 939-14-6 shall be, and is hereby accordingly declared by this sunnud to be the permanent annual Jumma of your estate, payable in the current coin of the realm, in fixed monthly instalments, agreeably to the separate kistbundy signed by you.

2. This permanent assessment of the land tax on your estate is exclusive of the revenue derived from the manufacture and sale of salt and saltpetre; exclusive of the Sayer, or duties of every description, whether by sea or land, the entire administration of which the Government reserves to itself; exclusive of the Abkari or tax on the sale of spirituous liquors and intoxicating drugs; exclusive of the excise which is or may be levied on commodities or articles of consumption; exclusive of all taxes, personal and professional, as well as those from markets, fairs, and bazaars; exclusive of Lakheraj lands (lands exempt from

the payment of public revenue) and of all other alienated lands paying a small quit-rent (which quit-rent unchangeable by you, is included in the assets of your estate); and exclusive of all lands and roosooms heretofore appropriated to the support of village and Police establishments. The Government reserves to itself the entire exercise of its discretion in continuing or abolishing, temporarily or permanently, the articles of revenue included according to the custom and practice of the country, under the several heads above-stated.

- 3. You shall regularly pay in all seasons the amount of the permanent assessment above fixed; the remissions which may have occasionally been granted according to the custom of the country on account of draught, inundation, or other calamity of the season shall now cease and never be revived, and if you should fail to discharge your engagements, your estate and your personal property shall be answerable for the consequence of such failure.
- 4. In the event of your failure, and as often as you shall fail to pay the amount of your permanent assessment according to the monthly instalments set forth in your kistbundy hereinbefore referred to, all arrears of revenue due by you shall be recoverable under and in the manner provided for the recovery of arrears of revenue due by defaulters not holding a Sunnud-i-Milkeut Istimrar or other similar instrument, by Madras Act 2 of 1864, entitled an Act to consolidate the Laws for the Recovery of Arrears of Revenue in the Madras Presidency, or by any Law which may be hereafter enacted for the same purpose.
- 5. You shall be at free liberty to transfer, without the previous consent of Government or of any other authority, to whomsoever you may think proper, either by sale, gift, or otherwise, your proprietary right in the whole or in any part of your estate; such transfers of your land shall be valid and recognized by the Courts and Officers of Government, provided they shall not be repugnant to the Muhammadan or the Hindu laws, or to the regulations of the British Government, but unless such sale, gift or transfer shall have been regularly registered at the Office of the Collector, and unless the public assessment shall have been previously determined and fixed on such separated portions of your estate by the Collector, such sale, gift, or transfer shall be of no legal force or effect, nor shall such transactions exonerate you from the payment of any part of the public land tax assessed on your entire estate previously to such transfer, but your whole estate shall continue to be answerable for the total land tax, in the same manner as if no such transaction had occurred.
- 6. In the event of the sale of any part of your estate for the liquidation of arrears of the assessment, or in satisfaction of the decree of the Court of Judicature, or in the event of the transfer of any part of your estate by gift, sale, or otherwise, you shall furnish the Collector with true and correct accounts of your entire estate and of the portion of your estate to be so separated for a period not less than the three years preceding such sale or transfer, in order that the due proportion of the public revenue may be fixed thereon. The assessment to be settled on the separated parts of your lands shall always bear the same proportion to the actual produce of the separated portion as the total permanent Jumma on your estate bears to the actual produce of the whole estate; so that, if the accounts to be furnished by you should be correct, no partial assessment can happen, nor any increase of the fixed Jumma be ever made under whatever changes or improvements your interests or your pleasure may lead you to introduce into the estate.
- 7. In order that you may at all times be enabled to comply with the conditions of the 6th Article of this Sunnad, by which you are bound to furnish true and correct accounts of your estate when required by the Collector, you shall support the regular and established number of Curnams in the several villages of your estate. The Curnams shall be appointed from time to time by you, and shall obey all regular orders issued by your authority, but they shall not be liable to be removed from their offices, except by the sentence of a Court of Judicature, or the order of an Officer of Government, as may be determined by law. In the event of your having, or of your under-farmers, tenants, or ryots having cause of complaint against the Curnam of any village for breach of duty, you shall be at liberty to institute, at your own peril, a suit in any Court of Competent Jurisdiction for the purpose of bringing such Curnam to trial and punishment; but in the event of your dispossessing a Curnam of his office without such regular previous process or without the order of a competent Officer of Government, you shall be liable to make such satisfaction for the injury as any Court of Competent Jurisdiction may decree. Where a Curnam may be dismissed from his office by the sentence of a Court of Judicature, or the order of an officer of Government, you shall in the first instance, select a successor from the family of the last incumbent, provided any member of that family shall be capable of the duty of Curnam; but if no member of it shall be capable of discharging that duty, you shall exercise your discretion in the appointment of a proper person. The name of the person appointed to succeed shall be reported to the Collector.

- 8. You shall aid and assist the Officers of Government in apprehending and securing offenders of all descriptions; and you shall inquire and give notice to the Magistrate of all robbers or disturbers of the public peace who may be found or who may seek refuge in your estate.
- 9. You shall enter into engagements with your ryots for a rent either in money or in kind, and shall, within a reasonable time, grant to each ryot aputtah or cowle, clearly defining the amount to be paid by him, and explaining every condition of the engagement and you shall grant, or cause to be granted, regular receipts to the ryots for all discharges in money or in kind made by them to you or for your account. If after the expiration of the reasonable period of time from the execution of our Cabcoleat, you shall neglect or refuse to comply with the demand of your under-farmers or ryots for the puttahs and receipts above mentioned, you shall be liable to be sued in any Court of Competent Jurisdiction, and you shall also be liable to such damages as may be decreed by such Court to the complainant.
- 10. Continuing to conform to the above stipulations, to render allegiance to the British Government, and to obey all the Laws and regulations which are now or may be hereafter in force in British India, you are hereby authorized and empowered to hold in perpetuity to your heirs, successors, and assigns at the permanent assessment herein named the Estate of Melacottai.
 - 11. List of villages composing the Estate of Melacottai-
 - 1 Melacottai.
 - 2 Alampatti.
 - 3 Thayanery.
 - 4 Minatchipuram.

Given in Fort Saint George this thirtieth day of April 1872 by the Right Honourable the Governor in Council on behalf of the Right Honourable the Secretary of State for India in Council.

þ					வி பாக்கிகள்.	பச	•						
28 mm	ப விர்.	திராம் மொத்த டிமாண்டு,	1346	1345	1344	1343	1342	பண்த்திற்கு	பணம்.	தரம்.	புஞ்சை குளி.	ந ஞ்சைபேல் புஞ்சை. காணி.	நெம்பகும், சராம பெயரும்.
		ரு.அ.வப.	கு.அ.பை.	ளு.அ.பை.	ர ு.அ.பை,	ஞ.அ.பை.	ரு.அ.பை.	கு.அ.பை.		கு.அ.பை.			
ருக் கி .	சோனம், கம்பு, வரகு, பருத்தி							0 13 7	4 8 0	0 மணைப்.	1 0		மேலக்கோட்டை.
TEGOS.	கடவே, உளுந்து, மொச்டை								3 8 0	<i>G</i> 2q 2			
கமி ∂வ .	அவரை, கொள்ளு, புகையில்				• •	• •			3 0 0	6ag 3			
•	மிளகாய்.						• •	0 15 3	4 8 0	<i>பொட்ட</i> ல் 1.			
			• •		• •	• •			4 0 0	வை 2			
			• •			• •		0 11 11	3 8 0	வை 3			
			• •	• •	• •	• •	• •		5 0 0	வெப்பல் 1			
		• •	• •	• •	• •	• •	• •		4 8 (வெடி 2			
		• •	• •	* *	• •	• •	• •		4 0 0	வை 3			
		• •	• •	• •	• •	• •	• •		5 8 C	கக்கரை 1 வெ 2			
		• •	• •	• •	••	• •	• •		480	വെ 2 വെ 3			
		• •	• •	• •	• •	••	• •		15 0 0	மூகால் 1.		1 0 0	
	சாகி, சோளம், வாவி,	• •	• •	• •	• •	• •			12 8 0	© 2 2	• •	1 0 0	
	பாக, சானம், வால்.	• • •	••	••		• •			10 0 0	കെ 3			
		• •	••	••	• •				10 0 0	களர் 1			x :
		• •		••	• •	• • •	••		7 8 (Ωq 2	•		
		• • •	••	••		• • • • • • • • • • • • • • • • • • • •		_	6 0 0	Ωας 3			
				• •			• • •		20 0 (வெப்பல் 1.			
		••	• • • • • • • • • • • • • • • • • • • •	••			•••		17 8 0	<i>6</i> 04 2			
	:	••		• • •	••		• •		15 0 (6a¢ 3			
5	5	••						- •	17 8 (பொட்டல் 1.			
				••				3 2 11	15 0 0	<i>6</i> 24 2 €			
				• •				2 11 5	12 8 (യെ; 3			
	நெல், ராகி, சோளம், வாவி.							7 6 10	35 0 0	மணல் 1.		: 0 0	
								6 5 10	30 0 0	வெ 2			
						• •		5 4 11	25 0 0	മെട്ട 3			
			• •				• •		25 O C	களர் 1.			
			• •						20 0 0	Ωnq 2			
			• •						15 0 (ക 3			
		••	• •	• •	• •	• •	• •		26 4 (வெப்பல் 1.			
		• •	• •	• •	• •	• •	• •		22 8 0	ω ₄ 2			
		•, •.	• •	• •	• •	••	••		18 12 (வெ 3			
		• • .	• •	• •	• •		• •	8 7 10	40 0 0	பொட்டல் 1.			
		• •	• •	• •	• •	• •	• •		35 0 0	<i>⊗</i> . 2			
	_		* •	• •			••	6 5 10	30 O O	வை 3			
	Ī	1,067 10 11	520 10 2	365 3 8	266 5 0	241 0 11	104 2 8	ா ண் படும்	மாத்த டி.ம	சலி பாக்கிகளும், செ			
	Caracia situ			 ·				0.19 7	4 0 0	0	1 /		
υπ ε λί,	சோளம், கம்பு, வரகு, வாக	• •	••	• •	• •	••	••	0 13 7	4 0 0		1 (• •	e. தாயனேரி.
6)10:17	பருத்தி, கடவே, உளுந்து, மெ		••	••	• •	• •	••	0 11 11 0 10 2	3 8 0	<i>⊙</i> 14 2 •24 3			
புகை	ச்சை, துவரை, கொள்து, புக மிஜே, மிளகாய்.	•	• •		••	• •	• •	0 10 2	480	ன்டி 3 பொட்டல் 1.			
	യായു വേഴിയില്.	• •	••	• •	* *	• •	• •	0 13 7	400	ஷ 2			
		• •	• •	• •	• •	• •	• •	0 10 1	3 V V	way 2			

							பசலி பா க்!	இதன்.				1 3
நெம்பரும், ^இ சாம பெயரும்.	நஞ்சைமேல் புஞ்கை. காணி.	புஞ்சை குளி.	தாம். பணம்.	ப ண த் தி ற்கு	1342	1343	1344	1345	1346	கோம மொத்த டிபாண்டு.	பயிர்.	
			கு.அ.பை.	ரு.அ.பை.	ரு.அ.பை.	രു. ച .വൈ.	ளு.அ.பை.	ரு.அ.பை.	ஞ.அ.பை.	ரு.அ.பை.		
		•	பொட்டல் 3 380	Ö 11 11	O ,			<u> </u>	• • •	•		
			வெப்பல் 1 500	1 1 0		• •	• •	• •	• •			
			esq 2 4 8 0	0 15 3		• •	• •	• •	• •	• •		
			കെ 3 4 0 0	0 13 7	- •		• •	• •	••	• •		
			கக்கரை 1 5 8 0	1 2 8	• •	• •	• •	• •	••	• •		
			604 2 500 604 3 480	1 I 0 0 15 3	• •	• • •	• •	• •	••	••		
	1 0 0		ஷை 3 4 8 0 பொட்டல் 2 18 12 0	3 15 8	• •	• •	••	••	• •	• •	ராகி, சோளம், வாலி, நெல்.	1
	1 0 0	••	Sug 3 15 0 0	3 2 11	• •	••	••	••	• •	• •	பாக, சானம், வாஸ்டி முற்க.	Š
			முணல் 3 12 8 0	2 10 5		••			•••	• • •		7
												- [7
			பசலி பாக்கிகளும், மொத்த டி	மா ண் டும்	23 9 5	26 1 7	35 8 8	83 0 3	123 15 11	233 9 11		ESTATES
3 மே. மீளுக்ஷிபுரம்.	••	1 0	0 மணல் 1 4 0 0	0 13 7			••	• •			சோனம், கம்பு, வரகு, வாலி,	
			Ge4 2 3 8 0	0 11 11	• •	• •	• •	• •	••		பருத்தி, கடவே, உளுந்து, மொ	À
			See 3 3 0 0	0 10 2			• •	• •	• •	• •	ச்சை, துவரை, கொள்ளு.	LAND
			பொட்டல் I 4 8 0 வை 2 4 0 0	0 15 3 0 13 7	• •	• •	• •	• •	• •	••		D
			624 2 4 0 0 624 3 3 8 0	0 13 7	• •	• •	• •	• •	• •	• •		
			வெப்பல் 1 500	1 1 0	• •	• •	• •	• •	••	• •		ACT
			ω ₄ 2 4 8 0	0 15 3	• • •	• • •		••	• • •	• •		Ä
			® 3 4 0 0	0 13 7	• •			• • •				
			கக்கரை 1 5 8 0	1 2 8		• •			.,			5
			Ω ₂₄ 2 5 0 0	1 1 0								2
			െമ്3 4.80	0 15 3						• •		5
			பசலி பாக்கிகளும், மொத்த டி.	மா ண் ரும்	30 8 0	25 12 0	42 4 0	25 2 0	60 12 0	625 7 2	•	COMMITTEE
							<u>_</u>				-	3
4 மே. ஆலம்பட்டி.	• •	1 0	0 மணல் 1 400	0 13 7	• •	• •	• •	• •	• •	• •	சோனம், கம்பு, வரகு, வாலி,	<u> </u>
			Ω ₄ 2 3 8 0 Ω ₄ 3 3 0 0	0 11 11 0 10 2	• •	••	• •	••	• -	••	பருத்தி, கடலே, உளுந்து, மொ	65
			பொட்டல் 1 4 8 0	0 15 3	••	• •	••	• •	• •	• •	ச்சை, துவரை, கொள் ரு .	
			Ga 2 4 0 0	0 13 7	••	••	•	••	• •	• •		
			6m 3 3 8 0	0 11 11	••	• • •	• •	• • •		• • • • • • • • • • • • • • • • • • • •		
			வெப்பல் 1 5 0 0	1 1 0		• •	• •	• •	• •			5
			<i>⊙</i> nq 2 480	0 15 3								뚩
			ஷ 3 4 0 0	0 13 7								<u></u>
			கக்கரை 1 580	128		••		• •		• •		유
			⊗ ₄ 2 5 0 0	1 1 0	• •	• •	• •	• •	• •	• •		5
			രെ 3 4 8 0	0 15 3		• •	• •		• •	• •		
			பசலி பாக்கிகளும், மொத்த மு	விராண்டை	10 0	0 15 0 0	12 0 0	15 0 0	20 0		7	[Melakottai Zamin
								- -;			'T	탈

Memorandum by the Diwan of Sivaganga Samasthanam, dated 7th January 1938.

1. Lands on which money rents are levied are known as 'tirwapat lands' while those on which rent is levied in kind are 'warapat and varisaipat lands.'

Tirwapat lands form about 75 per cent of the estate. The rates on wet lands vary from Rs. 25 to Re. 1 per acre while on dry lands they vary from Rs. 4 per acre to two annas per acre. These rates were fixed on a consideration of the nature and description of the lands and not with reference to the crops grown. The lands in the villages have been classified with reference to their fertility and facilities for irrigation, lands of similar fertility and with similar facilities of irrigation and situated in a compact block being grouped into a separate block each block of land forming a separate taram in each village and having a separate rate of rent.

For warapat lands, one half of the net produce, i.e., after deducting such common charges as kanganam, kulavettu, swathanthram and mahamai, is levied as rent where the crop grown is paddy, when dry crops are grown on wet lands, one-third of the estimated yield is levied as rent. For dry lands in warapat areas, money rents are charged in ayan villages with reference to the crops raised and such rates vary from Re. 0-3-9 to Rs. 2-5-4 per kurukkam of 56 cents. In devasthanam inam villages warapat dry lands are charged with one-third of the estimated yield in kind. For warisaipat lands, the landholder's share in respect of wet lands is a specified quantity of paddy, viz., 10-7-14/16 kalams to 11-1-5-37/64 kalams * per unit of

*One kalam being equivalent to 54 Madras measure. chey (1—75 acre) where paddy is cultivated. For other grains either a cash rent or a specified share of gross produce is taken. For dry lands, i.e., lands fit only for dry, a money rent or a share of the net produce is levied according to the nature of the crop. Where a specified quantity of paddy is taken such levy is made every time a harvest is reaped. Similarly where a share of the produce is taken, such share is levied at each harvest.

The existing rates of rent in the tirwapat area have been in force since fasli 1332 (1922-23) while the other rates have been in force from time immemorial.

- 2. Customary levies such as swathantharam (payment to village artisans) kulavettu (cess for repairs to tanks), kanganam (cost of collection and supervision of harvest) and mahamai (contributions to religious and charitable institutions) are collected. Of these, kanganam and kulavettu are applicable only to warapat lands, while the others relate to both warapat and tirwapat lands. The ryot's share of the local cesses is also recovered.
- 3. The irrigation of the wet holdings in the Samasthanam is carried out mostly from tanks. The number of tanks owned by the Samasthanam inclusive of minor endals is 2,312. Most of these about 70 per cent are rain-fed and the rest receive supply in addition from river, minor streams and drainage courses through supply channels. The chief river in the zamindary is the Vaigai. Amongst the more important of the minor streams and drainage courses, are the Manimuthar, the Palar, the Uppar, the Sarugani river, the Virusalayar, the Thenar, the Grithamal and the Gundar. There are some spring channels from the Vaigai which can directly irrigate a portion of the wet ayacut under the respective tanks which are fed by the Vaigai. These spring channels are only supplemented to irrigation tanks. A few tanks about 53 in number lying in the south-eastern borders of the Government Melur taluk with an ayacut of about 1,200 acres under them are eligible for supply from IXth and XIth Distributaries of the twelfth branch channel of the "Periyar system" whenever water is available in the delta and can be spared by the Executive Engineer. The Samasthanam with a view to help the ryots in these areas collects only one-half of the cost of water-rate and cesses charged by the Government and meets the other half from its own funds, though strictly the entire water-rate and cesses are payable by the ryots. To facilitate Periyar supply to the Samasthanam and further help the ryots the Samasthanam has paid the entire cost of improving and repairing the first two miles in Government limits of the Periyar channel from sluice No. 22 of the IXth distributary and of improving the sluice itself amounting to Rs. 7,756 and the work was completed by Government only last year.

The amount spent on the repairs to tanks and channels on construction of sluices, weirs, revetments and other improvements to the tanks which are relatively of greater importance from faslis 1329 to 1346 (inclusive) works out to Rs. 29,82,932.

The condition of most of the tanks and channels is fair and even in the small percentage of tanks where they cannot be said to be fair, such tanks are only tanks of minor importance and are still able to hold enough water for the cultivation of the ayacut thereunder.

The expenditure abovementioned includes the sum of Rs. 7,756 spent on improvements to Periyar channel in Government limits mentioned above and also an expenditure of Rs. 58,000 on an irrigation scheme called the "Shield-Kal Scheme" which was carried out to utilize the surplus of Samathanam Athinipatty tank to supplement and improve the supply to about 62 zamin tanks. The scheme was undertaken as a protective measure to insure the ayacut under these tanks against failure as rainfall in that area is comparatively less than in other places of the Zamin. It may thus be seen that the Samasthanam

has being doing all it can to maintain the irrigation sources and improve them wherever possible, realizing full well that on the proper maintenance of the irrigation sources lies the prosperity of the ryots and the Samasthanam ultimately.

Tank beds are not assigned as such.

4. The estate was regularly surveyed only during the years 1920—24. Till then, there were no reliable records showing the area of lands newly assigned for cultivation. Reliable figures can be given only from fasli 1336 (1926–27) when the new survey was introduced. According to the survey records which are maintained in the estate, the area under occupation has undergone a decrease during the years from faslis 1336 to 1346, of

A:	rea u	<u>nder occupati</u>	on.
Fasli 1336 Fasli 1346	••	WET. A.C. 167717-28 163564-18	Dry. A.c. 175537-76 172051-69
Lecrease	••	4153-10	3486-07

4,153 acres under wet lands and 3,486 acres under dry lands as shown in the margin. This means that there have been more relinquishments than assignments during the period in question. The net result is a decrease in area and a consequent decrease in revenue due to the Zamindar.

- 5. The system of accounts for purposes of the administration of the estate is the same as in force in Government tracts. The estate is divided into eight taluks, each under a Tahsildar and each taluk into several Inspectors' ranges and each range into several divisions, each division consisting of one or more villages in the charge of a division peishkar whose duties are analogous to those of village officers in Government tracts. Regular demand, collection and balance accounts are maintained as well as individual ledgers for each village. Regular accounts of receipts and expenditure are maintained, and the transactions watched with reference to the budget prepared for each year. The general control of receipts and expenditure is exercised from the headquarters office of the estate where the necessary accounts are maintained. The system of accounting is the same as in Government offices.
- 6. Statements showing the demand, collection and balance of fasli 1346 in each of the 927 villages of the Estate are appended. The preparation of such statements for a series of years is a colossal task, and cannot be undertaken within the short time at my disposal.
 - 7. No information is available.
- 8. There are only devsathanam inam villages in the estate. The rates in force are the same as those referred to in the answer to question (1).
- 9. A copy of the Government notification reserving the forests in the estate is enclosed. Further formalities for the introduction of reservation are under correspondence with the District Collector of Ramnad.
- 10. The total extent of 'private land' (pannai lands) in this estate is 2,499.63 acres (wet and 468.40 acres dry). All of them are old cases.
- 11. A survey by the Government survey party was conducted in this estate during the years 1920-24 and the new survey areas were introduced in 1926-27. The cost was borne by the landholder and the ryots in equal halves.

R. M. SUNDABAM, Diwan.

APPENDICES

(1) Fort St. George, June 22, 1937.

No. 452.—Whereas the Zamindar of the Sivaganga Estate in the Ramnad district has, under clause (c) of section 32 of the Madras Forest Act, 1882 (Madras Act V of 1882), represented in writing to the Collector of the said district his desire that the provisions of section 26 of the said Act be applied to the forests and waste lands in the said estate, being lands owned by him the Provincial Government are hereby pleased, in exercise of the powers conferred by the said section 32, to extend the provisions of the saic section 26 to the said lands.

No. 453.—In exercise of the powers conferred by sections 26 and 32 of the Madras Forest Act, 1882 (Madras Act V of 1882), the Provincial Government are hereby pleased to make the following rules to regulate the management of the forest and waste lands in the Sivaganga Estate in the Ramnad district, which includes devasthanam and chatram as well as ayan lands comprised therein.

Rules to regulate the management of the forests and waste lands in the Sivaganga Estate in the Ramnad district.

- 1. These rules shall be subject to all rights legally vested in any individual or community on the date of their publication.
- 2. Forests and waste lands in the Sivaganga Estate and at the disposal of the zamindar thereof shall, for the purpose of these rules, be classified into—
 - (a) reserved lands consisting of all lands constituted as such under rule 3; and
 - (b) unreserved lands consisting of all other lands.

- 3. Subject to the sanction of the Chief Conservator of Forests the Collector may by order in writing to be duly notified in the district gazette select any areas within the said estate and may constitute them "reserved lands" and may subject to the same condition add to the list of such lands from time to time. Upon the limits of any such area being notified in the district gazette it shall be unlawful for any person to fell, remove, girdle, mark, lop, tap, uproot, burn or strip off the bark or leaves from, or otherwise damage, any tree within such area or use, injure, or remove any forest produce found thereon unless he is authorized to do so by the Collector or by some one duly authorized by him to grant such permission.
- 4. The forest officer may, for such period and subject to such conditions as he thinks fit, grant a patta for, or a lease of, a reserved land in any portion thereof, for cultivation or for any other purpose and no clearance shall be made on such reserved land or any portion thereof, unless such patta or lease has been obtained.

Provided that a patta or lease granted under this rule shall not by itself, confer on the person to whom it is granted the right to fell or otherwise interfere with reserved trees without obtaining the permit referred to in rule 7.

- 5. On all unreserved lands in any village in the estate the grazing of cattle, the cutting of grass, the collection of dry wood, thorns and leaves of trees not included in the list of reserved trees referred to in rule 7 and of shrubs and the felling of trees not included in such list, will be permitted free of charge provided that the grass, wood, thorns, leaves of trees, are required by the inhabitants of that or of neighbouring villages for agricultural or domestic purposes. Heads of villages will be held responsible for seeing that the above privileges are not abused, and, in the case of disputes, the Collector will decide which are neighbouring villages within the meaning of this rule.
- 6. (1) The Collector may, by notification in the district gazette, constitute any area situated in a reserved land as a fuel or fodder reserve or as a grazing ground, or may direct such area to be placed under special fire protection.
- (2) Where any area is so notified, no person shall, within the limits thereof, except at such places and subject to such conditions as may be specified in the notification, wilfully or negligently—
 - (a) set fire to any tree, timber, grass or other forest produce; or
 - (b) kindle or keep burning any fire; or
 - (c) graze cattle or permit cattle to trespass.
- 7. (1) Trees of the species included in the following lists are reserved trees, whether they stand on reserved or on unreserved lands:—

List of reserved trees.

		The of testing	ow vic	νο.					
Serial number and botan	nical name.	Local name.		Prevalence.					
1 Chloroxylon swictenia		Porasu	••	Seen in Maruthangudi forest and in Karisa- pattu, Pulangurichi and Velangudi. Very common in forests of Sakkottai and Eluvankottai.					
2 Acacia arabica		Karuvelam		Chiefly in tank-beds.					
3 Acacia leucophlosa		Velvelam		Very general.					
4 Acacia sundra	••	Karungali	•••	Restricted to dry places.					
5 Melia indica		Veppam or Vembu		Everywhere.					
6 Albizzia Lebbek		Vagai	• • •	Do.					
7 Albizzia amara		Timilar		Found everywhere.					
8 Acacia planifrons		Ode:	• •	Very general.					
	••	7	• •	Not your common Con N					
9 Strychnos nux vomica	••		• •	Not very common. Generally near streams.					
10 Gmelina asiatica	• • • • • • • • • • • • • • • • • • • •	Kumula	• •	Found only in Velangudi and Pulangurichi.					
11 Holoptelea integrifolia	••	Avimaram	• •	Fairly general.					
12 Mimosops hexandra	••	Palai	: •	Seen in Velangudi, Panangudi and Karisa- pattu forests.					
13 Dichrostachya cinerea		Vidathai		Found everywhere.					
14 Terminalia arjuna		Velaimaruthu		Found generally cultivated near coranies in					
				the reserve and also as avenue trees on old Trichinopoly road.					
15 Tamarindus indica		Puliyamaram		Everywhere.					
16 Sepindus trifoliatus		Neikottan		Pretty common.					
17 Holarrhena anthysenter	TVOS	Vepalai		Velangudi, Pulangurichi and Karisapattu.					
18 Hemicyclia sepiaria		Veeral	•	Very common.					
19 Dalbergia Lanceolaris	••	Katuvagai	•••	Rare, found only in Sakkottai.					
-		-		· · · · · · · · · · · · · · · · · · ·					
/53 \ \A/i4h 4ha 7	ANATHAMA	IOTATION OF THA (h	Conservator of Toronta 41 . O 31 .					

- (2) With the previous sanction of the Chief Conservator of Forests, the Collector may, by notification in the district gazette, add to, or modify, the list of reserved trees specified in sub-rule (1).
- (3) Reserved trees shall not be felled or otherwise interfered with except on a permit granted by the Forest Officer or an official of the State authorized by the Collector in this behalf and on such conditions as may be notified by the Collector in the district gazette.
- 8. On reserved lands and, save as provided in rules 5, 7 and 9, on unreserved lands also, the felling, conversion and removal of other forest produce and the use of the pasturage shall be effected in one or other of the following ways and in no other:—
 - (a) Departmentally, that is, by the officers employed in the Forest department of the estate or by persons acting under the immediate superintendence, control or orders of such officers;

- (b) by persons holding permits granted by the forest officer or an official of the estate authorized by the Collector; and
- (c) by persons holding pattas or leases granted by the forest officer.

Note.—For the purposes of this rule and rule 3 above the expression "forest produce" shall not include minerals including limestone, and laterite, gravel, stone or earth.

- 9. (1) The Collector may, by notification in the district gazette-
 - (a) authorize any official of the estate, by name or by virtue of office, to grant permits under the foregoing rules or to recover such permits; and
 - (b) fix tanahs or places at which timber or other forest produce shall be brought for examination and where permits shall be checked or recovered.
- (2) Permits shall be obtained before any felling, conversion, collection or removal is commenced.
- (3) A permit holder shall comply with the conditions specified therein and with the regulations of the Estate Forest Department.
- 10. The Collector may, by notification in this district gazette, direct that no person shall boil catechu, distil wood-oil or burn lime or charcoal in any reserved or unreserved land except at such places as may be specifically set apart for the purpose by the Forest Officer
 - 11. The Collector shall, by notification in the district gazette-
 - (a) fix the fees on payment of which permits may be issued for the removal of timber, unreserved trees or other forest produce and for the grazing of cattle; and
 - (b) specify the areas within which such fees shall be in force:

 Provided that such fees shall not exceed the maxima prescribed for Government lands in the Ramnad district.
- 12. The Collector may, by notification in the district gazette, form a forest panchayat to manage any reserved land constituted as such under rule 3.
- 13. Whoever infringes any of these rules shall be punishable with imprisonment for a term which may extend to one month or with fine which may extend to Rs. 200 (two hundred rupees) or with both.
- 14. Any power conferred by these rules to issue any notification or order may be exercised, from time to time as occasion requires, and any notification or order so issued may be cancelled or modified by the authority issuing the same.
- 15. In the above rules, the expression "Forest Officer" means the Zamindar of the Sivaganga Estate.
- No. 454.—Whereas by notification No. 452, dated 22nd June 1937, the Provincial Covernment have extended the provisions of section 26 of the Madras Forest Act, 1882 (Madras Act V of 1882), to the forests and waste lands in the Sivaganga Estate in Ramnad district;

And whereas by notification No. 453, dated 22nd June 1937, the Provincial Government, in exercise of the powers conferred by sections 26 and 32 of the said Act, made certain rules in respect of the said lands and authorize the zamindar of the said estate to exercise certain powers for carrying out the provisions thereof.

Now, therefore, in exercise of the powers conferred by section 2 and clause (d) of section 59 of the said Act, the Provincial Government are hereby pleased to authorize the said zamindar to accept compensations under section 55 of the said Act for offences punishable under the said rules.

(2)
Statement showing the Demand, Collection and Balance of fasli 1346.

Serial number and name of village.							$\mathbf{D_{emand}}$.			Collection.			Balance.			
	Sivaganga Taluk.															
							B 8.	A.	P.	R8.	▲.	P.	rs.	▲.	r.	
1	Kanjirangul	••		••	••	••	5,038	8	7	2,386	7	2	2,652	1	6	
2	Mela Vaniyangudi	• •	• •	• •	• •		2,530	6	2	352	0	11	2,178	5	3	
3	Huppakudi					• •	1,141	5	7	710	10	1	430	11	6	
	Pillaivayal	• •	• •	• •	• •	• •										
	Thayillapallam	- •	• •		• •	• •	108	1	8	40	0	0	68	1	8	
6	V. Sannathi Ullur	• •	• •	• •		• •	23	7	9	0	7	5	23	0	4	
7	Vadakku Chattram	• •		• •			J41	8	0	- 88	8	0	53	0	0	
8	Thirula Udappu Pud	ur					75	0	0	60	0	0	15	0	Ó	
9	Manovirthi						503	10	0	308	12	0	194	14	0	
10	Kathatti		• •	• •			1,428	15	1	1,081	4	9	347	10	4	
11	Mudikandam		• •				6,537	2	б	1,230	10	7	5,306	7	11	
12	Karumbavur		• •	••	• •		3,254	б	6	590	9	6	2,663	13	0	
13	Meenakshipuram						503	15	7	122	9	8	381	5	11	
14	Mudikandam Ulkada	i	• •				68	11	5	19	9	8	49	1	9	
15	Chithalur			• •			2,294	1	8	486	3	5	1.807	14	3	
	Komberiyendal		• •	• •	••		101	11	9				101	11	9	
17	Periyakathalam pann	s i	• •	••			11	2	9				11	2	9	
īġ	Vettukulam				• •		352	Ō	7		12	8	321	3	11	
	Arasani	• •		••	• •	••	2,471	8	11	697	2	4	1,774	6	7	

.

Statement showing the Demand, Collection and Balance of fasli 1346-cont.

	Огающени	рПОМ	TITE OF	TA TA	шапа	, con	ACMOR	SHC DSISHOO	OT 19911 1940	-cont.
	Serial nun	nber ar	ad nam	e of vi	llage.			Demand.	Collection.	Balance.
					SIVAG	ANGA	TALUK-	-cont.		
					*-			RS. A. P.	700 4 70	
								·	RS. A. P.	RS. A. P.
	Mattukkulam Mattukkulam	• •	• •	• •	••	• •	• •	2,137 13 7 3,323 3 10	687 2 9	1,450 10 10
21 22	Thukkal Manakudi	• •	••	••	• •	••	• •	3,323 3 10 500 0 0	563 12 11	2,759 6 11
	Pomakulam	• •	••	• •	••	••	••	3,585 11 1	693 8 0	500 0 0 2,892 3 1
_	Kiladari	• •	••			••		5,587 1 1	876 7 10	2,892 3 1 4,710 9 3
	Eluppakudi	• •	••		••	••	••	4,029 3 0	981 9 10	3,04, 9 2
26	Tamarakki divis	ion vill		lease	• •			8,000 0 0	8,000 0 0	
27	Nalukottai					٠.		6,145 9 10	3,083 4 4	3,062 5 6
28	Periakottai				• •	• •	∴ๅ		·	,
29	Valuthani		• •	• •	• •					
	Thambiravarni		• •	• •	••	• •	} ·	2,750 0 0	. 250 O O	2,500 0 0
31	Kannimarmadai		• •	• •	• •	• •	••			
	Malligaimadai (le		• •	• •	• •	• •	. J	44 0 1	3 2 0	4.
	Konthaganendal Erumbukudi par		• •	••	••	• •	••	44 6 1 0 12 0	3 2 0	41 4 1
	Therkuvadi	TTO 1	• •	• •	••	••	••	566 10 0	160 8 4	0 12 0 406 1 8
	Mangudi (ayan)	••	• •	• •		• •	::	1,290 11 3	531 15 4	406 1 8 758 11 11
	Koneri	••		••	••	••		772 8 6	45 5 4	727 3 2
384	Vanakkaruppu							521 1 3	140 3 0	380 14 3
38	Tirumanjaleri pa	unna i	• •					48.63		48 6 3
	Thukkal	• •		• •	• •	••		391 15 10	271 1 0	120 14 10
	Kanjipatti	• •	• •	• •	• •	••	• •	1,026 6 10	540 8 3	485 14 7
41	Meppal	• •	• •	• •	• •	• •		7 0 0	110 10 11	7 0 0
42	Kandampatti Pillankarai	• •	••	• •	• •	••	••	134 . 7 8 J3 II 1	112 13 11	21 9 9
43 44	Pillankarai Saravayal	• •	• •	• •	••	• •	••	580 0 2	10 3 1 223 8 6	3 8 0
	Keeranur	• •		• •	••	• •	••	252 13 3	171 12 7	356 7 8 81 0 8
	Kollengudi	••	••	••	••	• •	••	1,653 5 11	1,170 10 2	482 11 9
	Muthur		• •					4,300 10 7	2,141 6 4	2,159 4 3
48	Dev. Panangudi	• •		• •				2,307 5 0	479 1 10	1,828 3 2
49	Kovinipatti	• •	• •	• •	• •	••	• •	1,143 5 7	290 7 5	852 14 2
50	Thiruthipatti		• •	• •	• •	• •		1,716 0 1	782 0 11	933 15 2
51	Mummu-lisampa		• •	• •	• •	• •	**	2,088 2 10	939 1 10	1,149 1 0
52	Ayan Panangudi		••	• •	• •	• •	4.4	8,447 9 6 1.514 4 0	2,931 7 10	5,516 1 8
53 54	Kandangipatti Okkupatti	••	••	••	••	• •	•.•	1,514 4 0 2,572 1 5	644 1 5 1,743 10 5	870 2 7
	Alagachipatti	• •	• •	••		• •	• •	1,412 11 8	800 10 11	828 7 0 612 0 9
	Malampatti							2,341 14 4	1,542 15 9	612 0 9 798 14 7
57	Kutturavupatti	••					• •	1,071 2 1	700 7 5	370 10 8
58	Paganeri					• •		12,961 7 10	6,864 3 3	6,097 4 7
-59	Sholapuram	• •	• •	• •	• •	••	• •	7,230 14 10	3,135 5 6	4,095 9 4
60	Karungulakkudi		• •	• •	• •	• •	• •	2,353 7 6	1,775 1, 10	578 5 8
61	Kadaneri	• •	• •	• •	• •	• •	- •	4,581 2 4	1,910 1 0	2,671 1 4
62 63	Nagarampatti Kallurani	••	••	••	• •	••	• •	6,949 15 3 12,245 15 2	3,016 5 0	3,933 10 3
64	Tirumanendal	• •	••	••	••	••		2,540 9 0	7,621 14 2 1,134 14 6	4.624 1 0
	Kalainayagurum	balam	• •	••	••	• •		133 0 0	98 4 6	1,405 10 6 34 11 6
	Mulakkulam par						•••	70 0 0		34 11 6 70 0 0
	Alagurthirukkan						•.•	410 10 0	105 0 6	305 9 6
68	Kanur							3,521 11 1	2,123 15 4	1,397 11 9
	Vallaneri	• •	• •	• •	• •	• •	••	1,017 15 8	222 10 6	795 5 2
	Kadambangulan	7	• •	• •	• •	• •	• ,•	3,913 14 3	1,135 8 7	2,778 5 8
	Kattikulam	• •	• •	• •	• •	• •	••	1,331 3 5	251 4 9	1,079 14 8
	Udayanapuram Vallaneri Ulkada	.:	• •	• •	••	••	•,•	2,234 0 4 9 I2 3	138 12 5	2,095 3 11
	Keela Vellangi	•1	••	••	••	••	•,•	234 13 3	$\begin{array}{cccc} 3 & 0 & 0 \\ 40 & 12 & 7 \end{array}$	6 12 3
	Utharappuli	••	·•	• •	• •	••	**	62 12 11	4 3 3	194 0 8 58 9 8
	Paganeri Ulkada	ú			••		. *,*	596 10 10	173 0 11	58 9 8 423 9 11
	Ammanpatti	• •					• •	1,848 7 6	1,096 7 2	752 0 4
78	Kuttamadappuli							1,488 5 4	497 12 7	990 8 9
79	Kottamadappuli		••	• •	••	••	• •	2,184 11 11	1,056 8 7	1,128 3 4
	Usilanendal		• •	••	• •	••		10 1 2	6 6 9	3 10 5
	Ammanpatti Ull		• •	• •	• •	• •	• •	129 14 1	26 14 10	102 15 3
	Eiandamangalan Mangattupatti	9	••	••	• •	• •	• •	591 1 9	126 9 3	464 8 6
	Kadaneri Ulkada	ri Li	••	• •	••	••	••	322 14 1 21 10 5	37 0 0 9 6 11	285 14 1
	Edayamelur	~ :.	••		••	••	• •	5,355 8 1	1,572 4 5	12 3 6
	Pudupatti		• •	••	••		•••	2,778 8 10	631 15 1	3,783 3 8 2,146 9 9
87	Saloor	• •						1,790 10 7	1,063 0 2	727 10 5
88	Maruthoniendal		• •					91 12 6	73 J 0	18 11 6
	Pudur	• •		••	• •	• •	• •	6,078 3 7	4,845 5 11	1,232 13 8
	Ayan Mangalem		• •	• •	••	• •	• •	1,950 3 5	1,554 4 7	395 4 10
	Dev. Mangalam		• •	• •	• •	• •	• •	403 5 6	314 3 6	89 2 0
92 93	Pandimarendal Kanakkanenda!	••	••	• •	••	••	••	225 4 4 504 11 8	150 4 9	74 15 7
	Kelamangalam	• •	••	• •	••	••	• •	594 11 8 3,160 8 7	407 6 8	187 5 0
	Nemmeni	• •	••		• •	• •	••	612 5 4	2,420 2 5 85 1 8	740 6 2
	Pillur		••		••	••	• •	3,706 13 1	992 1 0	527 3 8
	Kevanur			••		••		5,817 14 7	768 10 4	2,714 11 4 5,049 4 3
	Sannathi punjai		••	•••	••	• •		51 11 11	***	5,049 4 3 51 11 11
99	Pappamadai		••		• •	••		2,720 12 9	. 323 6 3	2,397 6 6
100			• •	• •	• •	• •	• •	2,611 .0 10	603 10 8	2,007 6 2
	Mutharasan	• •	• •	• •	• •	• •	• •	1,044 0 3	.336 10. 7	707 5 8
	Kuda: jadi M. Ausmarkula:	· ·	• •	• •	••	••		892 8 8	429 11 5	462 13 3
103 104	M. Ayyanarkulai Darmasanam		••	• •	••	••	• •	3,209 13 1 17,010 5 1	1,904 9 8 9,767 10 3	1,305 3 5
105	Kulakulam	••	• •	• •	• •	• •	••	478 10 10	185 10 7	7,242 10 10 293 0 3
106	Pirandaikulam	••	••	••	••	•••		1,789 4 4	1,036 14 2	293 0 3 7 52 6 2
-								· · ·-		4 4

Statement showing the Demand, Collection and Balance.

	Stat	tement	BDOM	ing u	10 M	SINSING			_	Dange Lov.			
	Serial number	and nam	ae of ⊽	illage.			Den	3 811 (i.	Collection	0,	Bal	B-DOG
				SIV.	AGAN	ga Taku	K—cont.						
							R8.	A,	P.	RS. A.	P.	R8,	A. ,
107	Sennalakkudi						2,124	9	0	1,136 4	8	988	4
108	Allur	••	••			• •	3,373	5	6		IJ	2,048	9
109	Pannaikerkkai	• •	••	• •	• •	• •	1,095 19	9 12	7 11	523 1 8 10	0 3	572 11	8 2
110		••	• •	• •	• •	• •	71		îì	52 14	ì	18	2 5]
111	Ambalakudi	nnai	••	••	• •	• • • • • • • • • • • • • • • • • • • •	8	2	4	8 2	4	•	٠,
$\frac{112}{113}$	Vijaj amanikkam pa Nattarasankottai	4.7	•••	••	• •	• •	5,982	12	6	4,562 3	7	1,420	8 1
210				TI	UKOS	HTIYUE	TALUE,						
	Bachmanamnatti						9,692	8	7	4,059 2	3	5,653	6
1 2	Brahmanampatti Thevarampoor	••	•••	••		• •	2,520	8	3	743 15	8	1,776	8
3	E. Thanipatti	• •		• •	• •	• •	38	12	7	21 13	5	16	15
4		• •	• •	• •	• •	• •	2,136 253	0 5	8 6	986 14 246 4	7 6	1,149 7	2 1
5	Brahmanampatti Pa	nnai	• •	• •	• •	• •	4,584	ĕ	8	1,964 0	9	2,620	5
6 7	Thanipatti Nattarmangalam	••	• •	• •	• • •	••	2,072	3	8	906 6	ì	1,165	13
8	Thirnvadvapatti	• •			• •	• •	1,761	_	10	955 0	3	808	9
9	Nattarmangalam Th	irsaival P	annai	• •	• •		55 248	12 9	1 11	<i>5</i> 5 12	1	949	9)
	Madavarayanapatti	• •	• •	• •	• •	••	441	12	9	296 12	7	248 145	9 } 0
11 12	Krishnampatti Karuppur	• •	• •	• •	• • •	• • •	3,639	ĩ	4	1,910 1	ì	1,929	ŏ
13	Karuppur Thiraikav			• •		• •		10	5	50 0	0	57	10
14	Kottaiyeruppu	• •	• •	• •	• •	• •		13	5	1,736 13	8	4,444	15
15	Mathur	• •	• •	• •	• •	• •	3,660 2,446	10	10 0	1,139 3 1,586 12	3 6	2,521 859	7 3
16		••	• •	• •	• •	• • • • • • • • • • • • • • • • • • • •	2,784	3	7	454 8	ŏ	2,329	11
17 18	A. Melur	• •	• •	••	• •		10,459		10	6,486 3	8	3,973	7
	Uthivayal	••		• •	• •	• •		11	8	7 11	8	400	
20	D. Eriyur	• •	• •	• •	- •	• •	1,043 3,050	14 12	1 9	552 6 1,029 5	0	491 2,021	8 7
21	Kallarathinipatty Thirumalai	• •	• •	• •	• •	• •	3,278	2	2		10	2,091	ó
22 23	Kuttanipatty	••	••			• •	2,728	4	4	43 11	5	2,684	4.1
24	Alagamanagari	• •		• •	• •		10,343	15	3	2,016 15	9		15
25	Jayankondamalai		• •	• •	• •	• •	3,460 2,534	15 4	9 10	814 12 1,240 1	3 2	2,646	3
26	A. Vadavanpatty	• •	••	• •	• •	••	682	3	3	168 6	4	1,294 513	3 12 1
27 28	D. Do. Mallakottai Ayan	• •	• •	• •	• • •	• • •	3,636	9	6	1,486 13	8	2,149	ii i
29	Do, Devasta			• •		• •	344	15	7	194 14	3	150	1
30	Nanapatty	• •	• •		• •	•• .	1,070	Õ	8	240 13	1	829	.3
31	Ammachipatty	••	• •	• •	••	••	2,184 156	8 5	6 7	684 8 41 4	7 10	1,499 115	15 1 0
32 33	Thaduthalai Madagupatty	• •	• •	• •	•••	• • •		ıĭ	6	1,233 5	7	1,082	51
34	Namanur	•••	••		• •			12	9	3,153 7	4	11,008	5
35	Perungudy				• •	• •			10	_ *	11	1,932	0 1
36	Abaranalloor	• •	• •	• •	••	• •	6,010 972	12 7	3 9	2,463 8 330 13	1 5	3,547 641	4 10
37 38	Velanipatty Pannithuruthi Devas	tanam	• •	• •	• •	• •	Ī	ź	ž	0 11	2	041	7
39	Mulapattamangalam			• •		• •	458	4	4	170 11	11	387	8
40	Pattamangalam ulka		• •	• •	• •	• •	6	3 2	4. 3	70 7		165	.3
41	Do. Dev Perichikovil ulkdai	astanam	• •	• •	• •	• •	238 752	11	0	70 7 253 8	3 8	167 499	11 2
42 43	Kulapattamangalam	••	• •	• •	• •	• • •		14		3,664 5	4	4,441	9
44	Melapattamangalam		••	• •		• •		11	9	1,719 11	0	1,831	0
45	A. Pannithiruthi	• •	• •	• •	• •	• •	2,551	_	11		11		10
	Karungulam Karlangan mida	••	• •	• •	• •	• •	2,898 6,448	9	6 11	2,273 13 4,218 3	7 6	624 2,229	11 1 5
47 48	Keelapoongudy	••	••	• •	··	••	4,359	9	2		1Ì	1,830	3
49	North Mampatty	••	••	••	••	••	7,080	9	0	3,455 6	5	3,605	2
	South Mampatty	• •	• •	• •	• •	••	7,259		9	2,559 7	4	4,700	5
51 52	Devaswam Mampatt Vyravanpatty	у	• •	• •	••	• •	1,356 3,156	9 12	4 2	427 7 1,367 2	0 3	929 1.789	2 9 1
	Kuttambur Pannai	••	••	• •	• •	• •	277	ã	8	73 2	ĭ	204	4
54	Olakkudy	••	• •		• •	••	3	6	5	:: 0		3	6
55	A. Kakkatiruppu	• •	• •	• •	• •	• •	61	4	1	46 0	5	15	3
56 57	D. Karuvakurichi Vadamavali	• •	• •	• •	• •	• •	510 5,870	5 6	1 7	307 11 3,204 8	6 1	202 2,665	9 ' 14
58	C. Sullangudy	• • •	• • •	•••	• • • • • • • • • • • • • • • • • • • •	• • •	27	7	10	26 11	õ		12
59	Kuttambur	• •	• •	• •	• •		3,516	0	5	1,801 1	8	-,	14 1
60	Silanthangudypatty	• •	• •	• •	• •	••	1,767	4	3	77777	11	657	
61	Kolinjipatty Tirukostiyur	• •	• •	• •	• •	• •	3,405 6,284	9	10 0	1,522 7 2,775 7	5 4	1,882 3,509	13
62 63	Kalliput	• •	• •	• •	• •	• •	6,041	2	ì	2,607 2	4	3,434	ōì
	Keelakottai	••	••	••	••	••	3,787	2	10	1,261 12	8	2,525	6 1
65	Odambiyendal	••	••	• •	• •	• •		13	1	143 6	9	341	7]
	Kannangudy Aralikattai	• •	••	• •	• •	• •	705 669	l R	9 10	340 6 180 0	9	364 489	11 (
	D. Kathapatti	••	• •	• •	• •	• •	1,892	4	6	644 4	9		15 E
	Kuthapat		••	• •	••	••	3,801		6	2,519 5	Ō	1,282	8 6
	-					ATTUR T	•						
1	A. Kalapoor						5,878	6	6	1,133 5	9	4,745	0 9
	Devasthanam Kalapo	or	•••	••			281	2	8	39 10	5	241	8 2
3	Sivapuri	••	••	••	••	••	3,535	3	3	370 9	7	3,164	9 8
4	Sivapuri ulkadai Kalancar ulkadai	••	• •	• -	• •		2,410	8 11	11 1	182 4 5 7	3 10	2,228 26	4 8 3
5 6	Kalapoor ulkadai Kandavirayanpatti	••	• •	••	• •	• •		14	7	1,706 10	6	661	4 1
7	Sirugudalpatti	•••	• •	••	• •	••	1,478	9	4	392 13	5	1,085	11 11
_8	Shenbagan pettai	• •	• •	• •	• •	• •	1,613	3	1	900 14	2	712	4 11

Statement showing the Demand, Colloction and Balance-cont. Collection. Serial number and name village. Demand. Balanca. KANDADERI TALUE--cont. 26. A. P. BS. A. P 562 6 6 812 7 1 324 12 8 2,419 15 3 282 12 8 237 9 10 392 7 10 29 Ocrivayal 2,812 392 389 30 671 14 10 2 - -. . 757 13 11 ,284 7 11 349 13 1,878 12 408 Kudikadu Kilamalai •• 0 32 3.284 2 1,405 11 33 3 2 2,867 11 1,676 5 7 2 8 2 2 . . 34 Kodakudy . . 1,191 2 26 3.680 9 1,948 •• . . 1,732 0 35 Puthoorani 3 36 Kulapidi ... 37 Pandali ... •• 1.921 274 1,647 37 Pandali ... 38 Sinisakkaivayal (Sakkai) ٠. 7.260 7 g 2 7 5,309 1,951 0 • • 186 4 17 12 3,497 6 56 10 164 12 17 12 099 2 39 Periavalayanyayal 40 Sakkai ulkadai . . 7 5 4 21 •• ••• 40 Sakkai ulkadai 41 Kallangudi 42 Kallangudi ulkadai 43 Karnakudi 44 Peekotavayal Kallangudi 45 Mathakudi 46 Manjaneenkadi 47 Sirugavayal 48 Ambakudy 49 Pooshanikadu 50 Pukkudy 0 6 1,398 3 9 2,099 56 10 335 2 361 9 • • 335 2 8 624 4 9 421 3 11 ٠. 649 425 . . 25 0 11 ••• 44 4 0 28 11 10 421 261 289 11 10 ••• • • Ō 785 15 4,377 4 1,329 9 274 263 6 2 1 1 4 9 4 511 4,114 473 •• 856 • • . . ٠. 8 10 257 4 315 12 2,559 8 . . 1,962 1,705 Pukkudy ... Palavayal . . 50 5 2 9 10 9 0 224 1,739 .. 540 8 10 51 2,559 8 1,029 14 4,298 •• • • •• 52 Periakottai 5 1 9 0 2 1,848 818 10 11 53 54 Vellipatti . . Kalathur . . Kandadevi . . 498 15 279 4 6 2,293 3 10 219 10 2,624 0 330 12 4 •• 55 1,738 11 1,407 15 188 8 2,206 4 8 0 2 . . 385 1,353 Kandadevi ulkadai ٠. . . 56 Kandadevi ... Iruvanivayal ... 76 124 2 3 1,331 12 57 124 4 11 803 13 9 • • 8 64 58 5 1,402 59 60 Sirumaradur 5 6 9 10 2,405 54 . . ٠. 9,183 3 11 6,778 Veerai ... Sathurkadu . . 99 45 4 2,192 15 • • •• 6Î Б 4 7 8 9 3 3 1 5 6 4,259 2,066 3 0 62 63 Thirani ... Karkudy ... ••• • • 309 169 139 13 Tiruvelangudy ... 2,048 686 3,173 1,125 1 355 13 ••• 0 7 3 64 1,042 5 Arcod Neppukapatti Kallanjipalli • • • . . 65 . . 2,809 320 4 23 1,180 12 1,628 66 67 255 9 992 2 196 13 Kallanjipalli Kadambayanam Sooragudy • • 64 10 1,553 6 11 56I 68 5 5 1 6 5 11 1 Nangaipatty Malayittar Kanadukathan ulkadai No. 6 . . 832 635 69 249 110 182 70 71 72 . . 3 8 139 208 10 6 26 ٠. Madhavakondan Enathivayal Kothamangalam Chinnavadagudipatti Vethukadu-Chettiyarendal 7 78 674 7 6 8 78 409 8 ٠. 265 • • 6 9 285 5 9 6 6 1σ 121 164 74 280 2 3,074 13 1,091 2 4 10 • • 216 64 75 76 77 78 79 43 6 4,164 7 10 543 11 7 1,087 9 427 Athangudi ... Sonadukottai ... • • • 8 4 4 4 7 11 1,243 5 85 14 1.831 1.005. . Periakottagudi ... 1,744 251 2,419 15 292 6 .. 5 5 2 10 292 6 796 15 Alamangulam ... ••• 290 80 81 Avanam Sirukkanavayal 75 14 2,005 10 681 6 1 10 346 3,107 15 0 3,321 11 10 796 2 8 506 1 7 ••• 1,102 2,640 Mithravayal .. 82 83 84 Nattuchery Enjavayal 5 406 į 390 . . ••• 0 85 Banavayal 296 209 549 5 1,908 7 1,163 614 Sengathangudy ... 5 86 87 0 Jayankondan ... Maniangudi ... 42 4,964 5 3,055 11 ٠. 10 12 10 12 133 15 Maniangudi 173 307 - 5 8 Kombukaranendal •• 89 Vettinayal D. Vettivayal Sengalchoolaivayal and Vanjulannavayal 2,011 10 5 90 337 1,674 ٠. 2,264 11 58 11 91 92 93 4,132 14 10 401 14 7 0 2 1,868 343 • • 56 194 15 85 13 11 109 ••• Kottavayal Nachangulam 418 4 3,790 5 10 1,137 4 3 408 2 7 3 95 96 2.653 • • 1,460 Thennirvayal •• 3,800 13 0 11 2,340 12 466 11 2,826 14 97 Pudukottai 3,293 9 • • 72 Pirandaivayal 8 7 98 . . 597 2 3 R R 588 11 Periakarai Veppangulam 6,319 . 6 1,462 13 4,856 • • 99 • • 9 . . ,602 2 720 13 10 142 9 1 7 0 0 2,575 10 10 457 6 4 3,602 1,026 100 101 Pagadi ... 102 Nagavayal 6 4 5 10 263 6.3 115 • • • 27 103 Perungulam •• . . 104 Sathamangalam ... 105 Visalankottai ... •• 35 0 35 0. 0 ٠. 107 Kurumuthangudi 108 Aleman 965 468 ••• 4,482 12 2,863 9 3.153 12 6 2 1.329 Ō ,863 9 10 166 0 0 Alampat ... D. Pulikutti 1,636 8 1,227 •• 5. 4 8 . 57 108 109 110 Kusukkudy 111 Sundamadai ••• 111.4 53.0 109 15 0 0 0. 7 ĸ Õ. 53 • • 111 112 Thevapat 2,530 1,066 5 1,464 113 Kallal ... 114 Veerandi .1 1,338 11 0 .264 6 10 1,174 6 187 14 186 2,513 114 Veerandi 115 D. Siruvayal **4** 5

452 1,406 15

616 15.11

. .

٠.

Statement showing the Demand, Collection and Balance—cont. THEUVEGAMPET TALUK.

				7	TETTVEG	AMPET	TALUK.		
	Serial numbe	er and	l name o	f villag	е.		Demand.	Collection.	Balance.
				_			RS. A. P.	RS. A. P.	RS. A. P.
	Eraviyamangalam						4,383 5 5	2,537 4 7	1,846 0 10
2		•	• ••		••	• •	1,385 6 1	667 6 0	718 0 1
3		ıai) .		• •			104 5 3	38 7 6	65 13 9
4	Kavathukudi	٠.			• •	• •	4,061 2 5	2,696 I 11	1,365 0 6
5	, , , , , , , , , , , , , , , ,			• •	• •	• •	3,758 5 4	1,752 1 7	2,006 3 9
6	- HALLO OF IN CONTACTOR	•	• ••	• •	• •		73 2 II 3.201 2 4	907 10 7	73 2 11
7 8	Dans	•	-	• •	• •	• •	3,201 2 4 1,668 1 6	827 10 7 177 4 10	2,373 7 9 1,490 12 8
9		:		• •	• •	• •	3,323 13 7	1,485 14 6	1,490 12 8 1,837 15 1
10	Kattukulam	:	-	• • • • • • • • • • • • • • • • • • • •	• • •	••	681 3 2	182 13 2	498 6 0
11	Thuver						1,516 10 11	467 8 11	1,049 2 0
12	Thuvar Ulkadai				• •		170 12 9	45 0 9	125 12 0
13	Siruvakudy Pudur				• •	• •	3,398 1 0	1,114 15 3	2,283 1 9
14) .		• •	• •	• •	13 13 4 457 13 11	13 13 4 55 12 11	400 1 0
15 16	Pappanendal	•		• •	• •	• •	457 13 11 9,547 14 1	55 12 11 3,534 1 11	402 1 0 6,013 12 2
17	Gumaniendal	:			• •	• •	8,952 4 1	2,147 15 10	6,804 4 3
18	Vethiyur	:		• • •	• • •	• •	5,388 7 10	5,173 15 4	214 8 6
19	Peruvenji .				• •	• •	3021 14 7	2,801 9 9	220 4 10
20	Malakandan			• •	• •	• •	2,866 10 6	2,200 14 0	665 12 6
21	Vethiyur (pannai)			• •	••	• •	108 11 9	108 11 9	
22	Malakandan (panna			• •	• •	• •	$\begin{array}{cccccccccccccccccccccccccccccccccccc$	$\begin{array}{cccccccccccccccccccccccccccccccccccc$	10 0 0
23 24	Keela Vathiyur Ponnathi	•		**.	• •	• •	632 8 3	441 1 3	47 10 2 191 7 0
25	Kothandai	•		• • •	• • •	• •	400 11 6	133 1 4	267 10 2
26	Elangudy pannai	•		• • •	• • •		24 4 8	15 0 0	9 4 8
27	Maruthanendal				• •	• •	49 13 11	25 0 0	24 13 11
28	Ilangudi						1,467 4 5	438 4 6	1,029 0 10
29	Pattavayal			• •		• •	277 8 6	181 7 6	96 1 0
30	Pappanvayal			• •	• •	• •	436 0 1	171 10 2	264 5 11
31 32	Sendalai Karkudi		-	• •	• •	• •	$\begin{array}{cccccccccccccccccccccccccccccccccccc$	29 9 3 40 0 0	181 14 2
	Damarrath:	• •		••	••	• •	1,523 12 9	387 13 10	$\begin{array}{cccccccccccccccccccccccccccccccccccc$
14	Chithur	• • •	-	• • •	• • •	• •	945 10 8	671 0 5	274 10 3
35	Karendal pannai			• • •	• •	••	34 14 0		34 14 0
36	Peruvethi pannai					• •	20 6 11	• •	20 6 11
37	Chithoor pannai				• •		35 11 11	35 10 I	0 1 10
38	Sendalai pannai	٠,		• •	• •	• •	10 8 6	6 0 0	4 8 6
39	Vadabhu perhudi		• • • •	• •	••	• •	257 5 7 1.033 5 4	85 1 3 461 9 5	172 4 4
10	Siruvethi Ponnathi pannai	• •		• •	••	• •	1,033 5 4 $19 6 6$	• •	571 11 11 19 6 6
12	Therku porkudi pan	nai		• • •	• •	••	23 8 6	900	14 8 6
13	Siruvethi pannai		-		• • •		23 4 0	10 0 0	13 4 10
14	Naduvivazal					• •	86 I 9	24 1 10	61 15 11
15	Vellurpudur			• •	• •		56 0 1	10 13 2	45 2 11 76 5 4
16	Therku porkudi			••	• •	• -	405 9 10	329 4 6	
17	Karendal	• •		• •	••	• •	450 12 1 1,812 0 4	$\begin{array}{cccccccccccccccccccccccccccccccccccc$	121 11 7
	Thuthakudy Panangulam	• •		• •	••	• •	3,367 4 11	1,176 8 11	1,504 11 6 2,190 12 0
	Nedodai	• •		• • •	• • •	• •	284 13 5	278 2 8	6 10 9
51	Thittukottai		•	• •			898 8 3	287 4 10	611 3 5
	Kodikulam						837 0 7	399 5 10	437 10 9
53				• •	• •	• •	372 10 10	96 15 5	275 15 5
	Seenamangalam .	• •	• • •	• •	• •	• •	2,284 7 3	1,034 11 2	1,249 12 1
55 56	Palanivayal Uruthikottai Ulkad		-	• •	••	••	$\begin{array}{cccccccccccccccccccccccccccccccccccc$	162 6 I 9 8 4	45I 3 9
	77-11:144:			••	••	• •	1.640 11 3	974 7 0	$\begin{array}{cccccccccccccccccccccccccccccccccccc$
	Ettiseri			••	• •	•••	1,896 9 7	1,038 9 3	858 0 4
	Sunderapandiyapat			• • •	• • •	• • •	939 14 5	6 0 0	933 14 5
30	Kalianagari						1,141 3 4	652 0 1	489 3 3
	Merunjur			• •	••	• •	4,353 7 8	2,997 3 4	1,356 4 4
	Ettiyakudy	• •		• •	• •	• •	2,046 9 1	726 7 5	1,320 1 8
34	Manakudy Mattalangudy			• •	• •	• •	4,104 0 10 1,091 12 4	$1,389 5 0 \\ 182 3 7$	2,714 11 10 909 8 9
35	Kattanur	• •			• •	• •	2,784 10 11	658 10 6	909 8 9 2,186 0 5
	Vannikudy	•		• • •	• • •	• •	1,089 9 10	217 8 5	872 1 2
37	Ithukudy	•					494 14 2	77 1 5	417 12 9
88	K. Parakhulam			••			1,460 8 7	420 1 7	1,040 7 0
89	Peruvelengudy	•		• •	• •	• •	1,133 12 7	406 7 5	727 5 2
70	Keelamarungur	•		• •	• •	• •	2,704 14 5	671 9 0	2,033 5 5
71 72	Kamanikarai				• •	• •	$\begin{array}{cccccccccccccccccccccccccccccccccccc$	87 15 8 119 12 2	56 0 8
73	Paluvur pannai (De Paluvur pannai (Ay				• •		$\begin{array}{cccccccccccccccccccccccccccccccccccc$	119 12 2 155 0 0	132 4 0 269 4 0
74		ur)		• •		••	4,413 1 10	1,504 14 7	2,908 3 3
75	Vadavayal	•		• • • • • • • • • • • • • • • • • • • •	• • •	••	409 10 6	223 10 9	185 15 9
	Kulathur			• • •		• •	753 0 6	531 5 3	221 11 3
77	Pudupatnam	•		• •		• •	58 12 11	••	58 12 11
78	Keelakaikudi	•		• •	• •	• •	0 4 3	100 0 0	0 4 3
79	Mullumunai			••	• •	••	171 13 9	160 0 0	11 13 9
80 81	Sembilangudy (Dev Arumbur and Keelk			••	• •	••	110 0 0 130 7 7	$\begin{array}{cccccccccccccccccccccccccccccccccccc$	••
O.L	**************************************	rady I	harmia)	••	••	••	12 12 3	10 11 2	2 1 1
82	Arumbur				••	• •	5,352 0 11	2,923 4 3	2,428 12 8
83	Keelkudi	•		••		• •	1,483 5 3	704 3 9	779 I 6

Statement showing the Demand, Collection and Balance—cont. TRUVEGAMPET TALUE—cont.

					TIRUV	BGAMPET	TAL	UK-cont.			
	Se	rial nu	mber and	l nan	ne of vi	llage.		Dei	mand.	Collection.	Balance.
						•		RS.	A. P.	RS. A. P.	
											RS. A. P.
	Mavur		• •	• •	• •		٠.	1,627		972 4 5	655 10 10
-	Pinnalankotte	ы.	• •	• •	• •		• •	3,509 112	7 4 2 3	915 8 U	2,593 15 4
86	Vettivayal		••	• •	••		• •	_	2 8 15 4	8 2 6	113 2 3
87	Kathalankott		••	• •	• •		• •	1,455	4 7		0 12 10
	Pudukottai	••	••	••	••	••	• •	_*	10 0	676 0 11 1,789 10 3	779 3 8
89 90	Ponnalikuttai Pananchayal		• •	••	• •	••	• •		13 7	2,659 10 0	1,763 15 9
91	Agaravayal	••	••	•••	• • •	• •		759	3 i	392 3 3	2,103 3 7
92	Mallanur	• •	••	• • •	•••	•••		2,722	9 10	793 5 3	366 15 10 1,929 4 7
93		nannai						103	0 0	42 3 4	
94	Mallanur pan					• •		84	39	30 0 0	
95			,	• •				411	11 4	61 12 7	54 3 9 349 14 9
	Sengulanvaya	1			• •	••	٠.	1,718	60	583 5 6	1,135 0 6
97	Radanur					- •		14,948	11 3	2,806 5 2	12,142 6 1
98	Chithalur par	nai			• •	• •	• •		15 8	27 9 6	60 6 2
99	Nagar Umbal						• •		15 6		42 15 6
100	Aliakoneri	• •		• •			• •	644	95	45 8 11	599 O 6
101	Paracheri Vas	al	• •		• •		• •	927	5 1	230 15 3	696 5 10
102	Chithelur	• •	• •	- •	• •	• •	• •	713	8 7	596 5 6	117 3 1
	Marathur		••	••	• •	• •	• •	2,668	2 4	683 14 4	1,984 4 0
	Mangulam Va			• •		• •	• •		13 9	1,063 15 2	2,801 14 7
	Marathur and	Maniy	ramgudi j	pann	ai	• •	٠.		13 7	.22	60 13 7
	Puliyurani	• •	••	• •	• •	••	• •	1,022	2 10	371 7 11	650 10 11
_	Aniyavayal	••	• •	• •	• •	- •	• •	1,164	8 0	294 5 1	870 2 11
108			• •	• •	••	• •	• •	1,312	9 4	849 1 5	463 7 11
	Kurumanenda		••	• •	••		• •	1,083	9 11	317 1 6	766 8 5
	Andarendal p		• •	• •	• •		• •	18	7 11	050 0	18 7 11
	Marakkathur	••	••	• •	• •		••	3,498 2,275	53 56	979 9 11	2,518 11 4
112	Tiruvegampet			••	••	••	• •	141		1,483 0 2	792 5 4
113	Vilangattur p Thiruvegampe	e (Thic	estervel m	··	··		• •		15 4	64 2 3 218 15 4	77 8 5
	Anthakudi					••	• •	3.407	6 9	1.036 1 11	0.000
	Vilangattur	••	• •	••	• •		• •	4,288	ĭš	943 2 11	2,371 4 10
	Somanathams	ngalan	a	••	••		••	4,418	5 5	2,508 8 5	3,344 14 4
118	Seekoviam	тем		• • • • • • • • • • • • • • • • • • • •	•••		••	617	8 9	499 8 9	1,909 13 0
	Kattendal Sul	anoore		•••				1,828	8 Î	1,145 13 1	118 0 0 682 11 0
	Nethiudappu	•••	·	•••	• •				12 6	59 9 9	
	Pallivayal Ku				• •			2,513	8 4	287 15 1	354 2 9 2,225 9 3
	Valavai							2,864	13 0	779 14 0	2,084 15 0
123	Nemam					••		5,826	11 0	1,639 11 2	4,186 15 10
124	Rakkinakotta	i			• •			5,645	12 8	497 1 8	5,148 11 0
						• • •		-,		401 4 0	
								-	•	±01 4 G	0,140 11 0
,	Sullanoud:				M	ANAMADU	BAI !	TALUK.	_		
1	Sullangudi Kaliyanandal	••				ANAMADU:	BAI !	TALUK. 7,105	5 4	765 3 3	6,340 2 1
2	Keliyanendal	•••	• •	••	 ∷	ANAMADUI 	BAI !	TALUK. 7,105 2,624	5 4 0 8	765 3 3 362 15 10	6,340 2 1 2,261 0 10
2 3	Kaliyanendal Killukudi	••	• •		 	ANAMADUI 	BAI !	TALUK. 7,105 2,624 2,568	5 4 0 8 15 6	765 3 3 362 15 10 405 6 7	6,340 2 1 2,261 0 10 2,163 8 11
2 3 4	Keliyanendal Killukudi Vilathur	••	••		 	ANAMADU	BAI !	TALUK. 7,105 2,624 2,568 6,675	5 4 0 8 15 6 6 6	765 3 3 3 362 15 10 405 6 7 583 5 11	6,340 2 1 2,261 0 10 2,163 8 11 6,092 0 7
2 3 4 5	Kaliyanendal Killukudi Vilathur Narikudi	••	••		 		BAI !	7,105 2,624 2,568 6,675 903	5 4 0 8 15 6 6 6 9 1	765 3 3 3 362 15 10 405 6 7 583 5 11 252 6 7	6,340 2 1 2,261 0 10 2,163 8 11 6,092 0 7 651 2 6
2 3 4 5 6	Keliyanendal Killukudi Vilathur	••	••		 		BAI !	TALUK. 7,105 2,624 2,568 6,675	5 4 0 8 15 6 6 6	765 3 3 3 362 15 10 405 6 7 583 5 11 252 6 7 106 12 6	6,340 2 1 2,261 0 10 2,163 8 11 6,092 0 7 651 2 6 513 10 4
2 3 4 5 6	Kaliyanendal Killukudi Vilathur Narikudi N. Edayanku	lam	••		 	**************************************	RAI!	7,105 2,624 2,568 6,675 903 620 166	5 4 0 8 15 6 6 6 9 1 6 10 2 5	765 3 3 3 362 15 10 405 6 7 583 5 11 252 6 7 106 12 6 2 4 0	6,340 2 1 2,261 0 10 2,163 8 11 6,092 0 7 651 2 6 513 10 4 163 14 5
2 3 4 5 6 7	Keliyanendal Killukudi Vilathur Narikudi N. Edayanku Thalikulam	lam	••		 		RAI!	7,105 2,624 2,568 6,675 903 620 166	5 4 0 8 15 6 6 6 9 1 6 10 2 5 13 6	765 3 3 362 15 10 405 6 7 583 5 11 252 6 7 106 12 6 2 4 0	6,340 2 1 2,261 0 10 2,163 8 11 6,092 0 7 651 2 6 513 10 4 163 14 5 11 13 6
2 3 4 5 6 7 8	Kaliyanendal Killukudi Vilathur Narikudi N. Edayanku Thalikulam Sethurayanen	lam dal	••	•••		ANAMADU:	RAI!	7,105 2,624 2,568 6,675 903 620 166	5 4 0 8 15 6 6 6 9 1 6 10 2 5 13 6 8 2	765 3 3 362 15 10 405 6 7 583 5 11 252 6 7 106 12 6 2 4 0	6,340 2 1 2,261 0 10 2,163 8 11 6,092 0 7 651 2 6 513 10 4 163 14 5 11 13 6 10 8 2
2 3 4 5 6 7 8	Kaliyanendal Killukudi Vilathur Narikudi N. Edayanku Thalikulam Sethurayanen Maraiyur	lam dal	••		 	ANAMADU:	RAI	TALUK. 7,105 2,624 2,568 6,675 903 620 166 11	5 4 0 8 15 6 6 6 9 1 6 10 2 5 13 6 8 2	765 3 3 362 15 10 405 6 7 583 5 11 252 6 7 106 12 6 2 4 0	6,340 2 1 2,261 0 10 2,163 8 11 6,092 0 7 651 2 6 513 10 4 163 14 5 11 13 6 10 8 2 12 12 3
2 3 4 5 6 7 8 9	Kaliyanendal Killukudi Vilathur Narikudi N. Edayanku Thalikulam Sethurayanen Maraiyur Kangayapura Singanathapu Olakkudi	lam dal			 	ANAWADU:	RAI!	7,105 2,624 2,568 6,675 903 620 166 11 10	5 4 0 8 15 6 6 6 9 1 6 10 2 5 13 6 8 2 12 3	765 3 3 362 15 10 405 6 7 583 5 11 252 6 7 106 12 6 2 4 0 89 13 7	6,340 2 1 2,261 0 10 2,163 8 11 6,092 0 7 651 2 6 513 10 4 163 14 5 11 13 6 10 8 2 12 12 3 55 4 10
2 3 4 5 6 7 8 9 10 11 12 13	Kaliyanendal Killukudi Vilathur Narikudi N. Edayanku Thalikulam Sethurayanen Maraiyur Kangayapura Singanathapu Olakkudi Irunjarai	lam dal			 	ANAMADU	RAI	7,105 2,624 2,568 6,675 903 620 166 11 10 12	5 4 0 8 15 6 6 6 9 1 6 10 2 5 13 6 8 2 12 3 2 5 7 1	765 3 3 362 15 10 405 6 7 583 5 11 252 6 7 106 12 6 2 4 0 89 13 7	6,340 2 1 2,261 0 10 2,163 8 11 6,092 0 7 651 2 6 513 10 4 163 14 5 11 13 6 10 8 2 12 12 3 55 4 10 1 2 1
2 3 4 5 6 7 8 9 10 11 12 13 14	Kaliyanendal Killukudi Vilathur Narikudi N. Edayanku Thalikulam Sethurayanen Maraiyur Kangayapura Singanathapu Olakkudi Irunjarai Ayan Manur	lam dai m			• • • • • • • • • • • • • • • • • • •	ANAMADU	RAI!	7,105 2,624 2,568 6,675 903 620 166 11 10 12 145	5 4 0 8 15 6 6 9 1 0 2 5 13 6 8 2 12 3 2 5 7 1 12 8 1	765 3 3 362 15 10 405 6 7 583 5 11 252 6 7 106 12 6 2 4 0 89 13 7 20 5 0	6,340 2 1 2,261 0 10 2,163 8 11 6,092 0 7 651 2 6 513 10 4 163 14 5 11 13 6 10 8 2 12 12 3 55 4 10 1 2 1 5,839 12 1
2 3 4 5 6 7 8 9 10 11 12 13 14 15	Kaliyanendal Killukudi Vilathur Narikudi N. Edayanku Thalikulam Sethurayanen Maraiyur Kangayapura Singanathapu Olakkudi Irunjarai Ayan Manur D. Manur	lam dai m			 	ANAMADU:	RAT !	7,105 2,624 2,568 6,675 903 620 166 11 10 12 145 21 11,172 1,516 846	5 4 0 8 8 15 6 6 9 1 0 2 5 13 6 8 2 12 3 2 2 5 1 12 8 12 11	765 3 3 362 15 10 405 6 7 583 5 11 252 6 7 106 12 6 2 4 0 89 13 7 20 5 0 5,333 0 7 389 7 0 200 5 7	6,340 2 1 2,261 0 10 2,163 8 11 6,092 0 7 651 2 6 513 10 4 163 14 5 11 13 6 10 8 2 12 12 3 55 4 10 1 2 1 5,839 12 1
2 3 4 5 6 7 8 9 10 11 12 13 14 15	Kaliyanendal Killukudi Vilathur Narikudi N. Edayanku Thalikulam Sethurayanen Maraiyur Kangayapura Singanathapu Olakkudi Irunjarai Ayan Manur D. Manur Perkankurich	lam dal m			 	ANAMADU:	RAT !	7,105 2,624 2,568 6,675 903 620 166 11 10 12 145 21 11,172 1,516 846 606	5 4 8 15 6 6 9 1 6 10 2 5 1 8 2 12 3 2 5 7 1 8 12 11 10 2	765 3 3 362 15 10 405 6 7 583 5 11 252 6 7 106 12 6 2 4 0 89 13 7 20 5 0 5,333 0 7 389 7 0 200 5 7 365 4 5	6,340 2 1 2,261 0 10 2,163 8 11 6,092 0 7 651 2 6 513 10 4 163 14 5 11 13 6 10 8 2 12 12 3 55 4 10 1 2 1 5,839 12 1 1,126 10 8
2 3 4 5 6 7 8 9 10 11 12 13 14 15 16	Kaliyanendal Killukudi Vilathur Narikudi N. Edayanku Thalikulam Sethurayanen Maraiyur Kangayapura Singanathapu Olakkudi Irunjarai Ayan Manur D. Manur Perkankurich Andiyendal	lam dal m			 	ANAMADU	HAT !	7,105 2,624 2,568 6,675 903 620 166 11 10 12 145 21 11,172 1,516 606 1,799	5 4 8 15 6 6 9 1 6 10 2 5 6 8 2 12 3 2 5 7 1 12 8 1 12 11 10 2 3 0	765 3 3 362 15 10 405 6 7 583 5 11 252 6 7 106 12 6 2 4 0 89 13 7 20 5 0 5,333 0 7 389 7 0 200 5 7 365 4 5 570 13 9	6,340 2 1 2,261 0 10 2,163 8 11 6,092 0 7 651 2 6 513 10 4 163 14 5 11 13 6 10 8 2 12 12 3 55 4 10 1 2 1 5,839 12 1 1,126 10 8 646 7 4
2 3 4 5 6 7 8 9 10 11 12 13 14 15 16 17 18	Kaliyanendal Killukudi Vilathur Narikudi N. Edayanku Thalikulam Sethurayanen Maraiyur Kangayapura Singanathapu Olakkudi Irunjarai Ayan Manur D. Manur Derkankurich Andiyendal Pattamangala	lam dai m ram			 	ANAWADU	HAT !	7,105 2,624 2,568 6,675 903 620 166 11 10 12 145 21 11,172 1,516 846 606 1,799 2,166	5 4 8 15 6 6 9 10 2 2 5 1 12 8 8 12 11 10 2 0 4 2	765 3 3 362 15 10 405 6 7 583 5 11 252 6 7 106 12 6 2 4 0 89 13 7 20 5 0 5,333 0 7 389 7 0 200 5 7 365 4 5 570 13 9 371 13 11	6,340 2 1 2,261 0 10 2,163 8 11 6,092 0 7 651 2 6 513 10 4 163 14 5 11 13 6 10 8 2 12 12 3 55 4 10 1 2 1 5,839 12 1 1,126 10 8 646 7 4 241 5 9
2 3 4 5 6 7 8 9 10 11 12 13 14 15 16 17 18	Kaliyanendal Killukudi Vilathur Narikudi N. Edayanku Thalikulam Sethurayanen Maraiyur Kangayapura Singanathapu Olakkudi Irunjarai Ayan Manur D. Manur Perkankurich Andiyendal Pattamangala Nayanendal	lam dal m ram	*** *** *** *** *** *** *** *** *** **		 	ANAWADU	BAI !	7,105 2,624 2,568 6,675 903 620 166 11 10 12 145 11,172 1,516 846 606 1,799 2,166 1,557	5 4 8 15 6 6 9 10 5 13 8 2 12 12 12 11 10 2 0 4 6 1	765 3 3 362 15 10 405 6 7 583 5 11 252 6 7 106 12 6 2 4 0 89 13 7 20 5 0 5,333 0 7 389 7 0 200 5 7 365 4 5 570 13 9 371 13 11 308 7 6	6,340 2 1 2,261 0 10 2,163 8 11 6,092 0 7 651 2 6 513 10 4 163 14 5 11 13 6 10 8 2 12 12 3 55 4 10 1 2 1 5,839 12 1 1,126 10 8 646 7 4 241 5 9 1,228 5 3
2 3 4 5 6 7 8 9 10 11 12 13 14 15 16 17 18 19 20	Kaliyanendal Killukudi Vilathur Narikudi N. Edayanku Thalikulam Sethurayanen Maraiyur Kangayapura Singanathapu Olakkudi Irunjarai Ayan Manur D. Manur Perkankurich Andiyendal Pattamangala Nayanendal Kulakonnaku	lam dal m ram				ANAMADU	RAY	7,105 2,624 2,588 6,675 903 620 166 11 10 12 145 21 11,172 1,516 846 606 1,799 2,166 1,557 2,280	5 4 8 15 6 9 10 6 10 5 13 8 2 12 12 11 10 2 0 2 14 4	765 3 3 362 15 10 405 6 7 583 5 11 252 6 7 106 12 6 2 4 0 89 13 7 20 5 7 389 7 0 200 5 7 365 4 5 570 13 9 371 13 11 308 7 6 855 15 3	6,340 2 1 2,261 0 10 2,163 8 11 6,092 0 7 651 2 6 513 10 4 163 14 5 11 13 6 10 8 2 12 12 3 55 4 10 1 2 1 5,839 12 1 1,126 10 8 646 7 4 241 5 9 1,228 5 3 1,794 6 3 1,248 14 7 1,424 3 1
2 3 4 5 6 7 8 9 10 11 12 13 14 15 16 17 18 20 21	Kaliyanendal Killukudi Vilathur Narikudi N. Edayanku Thalikulam Sethurayanen Maraiyur Kangayapura Singanathapu Olakkudi Irunjarai Ayan Manur D. Manur Perkankurich Andiyendal Pattamangala Nayanendal Kulakonnaku K. Dharani	lam dai m ram				ANAMADU	RAT !	7,105 2,624 2,568 6,675 903 620 166 11 10 12 145 21 11,172 1,516 846 606 1,799 2,166 1,557 2,280 508	5 4 8 15 6 9 1 0 2 2 5 1 8 2 2 12 11 10 3 0 0 4 6 1 4 7	765 3 3 362 15 10 405 6 7 583 5 11 252 6 7 106 12 6 2 4 0 89 13 7 20 5 0 5,333 0 7 389 7 0 200 5 7 365 4 5 570 13 9 371 13 11 308 7 6 855 15 3 223 11 2	6,340 2 1 2,261 0 10 2,163 8 11 6,092 0 7 651 2 6 513 10 4 163 14 5 11 13 6 10 8 2 12 12 3 55 4 10 1 2 1 5,839 12 1 1,126 10 8 646 7 4 241 5 9 1,228 5 3 1,794 6 3 1,424 14 7 1,424 3 1 284 6 5
2 3 4 5 6 7 8 9 10 11 12 13 14 15 16 17 18 19 20 21 22	Kaliyanendal Killukudi Vilathur Narikudi N. Edayanku Thalikulam Sethurayanen Maraiyur Kangayapura Singanathapu Olakkudi Irunjarai Ayan Manur D. Manur Perkankurich Andiyendal Pattamangals Nayanendal Kulakonnaku K. Dharani Velaneri	lam dal m				ANAWADU	RAI !	7,105 2,624 2,568 6,675 903 620 166 11 10 12 145 21 11,172 1,516 846 606 1,799 2,166 1,557 2,280 508 3,383	5 4 8 15 6 6 9 1 0 2 2 5 6 1 1 2 1 2 1 2 1 1 1 1 1 2 0 2 4 6 2 1 7 2 0	765 3 3 362 15 10 405 6 7 583 5 11 252 6 7 106 12 6 2 4 0 89 13 7 20 5 0 5,333 0 7 389 7 0 200 5 7 365 4 5 570 13 9 371 13 11 308 7 6 855 15 3 223 11 2 353 6 2	6,340 2 1 2,261 0 10 2,163 8 11 6,092 0 7 651 2 6 513 10 4 163 14 5 11 13 6 10 8 2 12 12 3 55 4 10 1 2 1 5,839 12 1 1,126 10 8 646 7 4 241 5 9 1,228 5 3 1,794 6 3 1,248 14 7 1,424 3 1 284 6 5 3,029 11 10
2 3 4 5 6 7 8 9 10 11 12 13 14 15 17 18 19 20 21 22 23	Kaliyanendal Killukudi Vilathur Narikudi N. Edayanku Thalikulam Sethurayanen Maraiyur Kangayapura Singanathapu Olakkudi Irunjarai Ayan Manur D. Manur Perkankurich Andiyendal Pattamangala Nayanendal Kulakonnaku K. Dharani Velaneri Mullikudi	lam dai m ram				ANAWADU	RAI !	7,105 2,624 2,568 6,675 903 620 166 11 10 12 145 21 11,172 1,516 846 606 1,799 2,166 1,557 2,280 508 3,383 2,221	5 4 8 8 15 6 9 10 5 6 2 2 1 2 1 1 2 1 1 2 0 2 4 4 7 0 0	765 3 3 362 15 10 405 6 7 583 5 11 252 6 7 106 12 6 2 4 0 89 13 7 20 5 0 5,333 0 7 389 7 0 200 5 7 365 4 5 570 13 9 371 13 11 308 7 6 855 15 3 223 11 2 353 6 2 1,119 5 3	6,340 2 1 2,261 0 10 2,163 8 11 6,092 0 7 651 2 6 513 10 4 163 14 5 11 13 6 10 8 2 12 12 3 55 4 10 1 2 1 5,839 12 1 1,126 10 8 646 7 4 241 5 9 1,228 5 3 1,794 6 3 1,248 14 7 1,424 3 1 284 6 5 3,029 11 10 1,101 14 9
2 3 4 4 5 5 6 6 7 8 9 100 111 12 13 14 15 16 17 18 19 20 21 22 23 24	Kaliyanendal Killukudi Vilathur Narikudi N. Edayanku Thalikulam Sethurayanen Maraiyur Kangayapura Singanathapu Olakkudi Irunjarai Ayan Manur D. Manur Perkankurich Andiyendal Pattamangala Nayanendal Kulakonnaku K. Dharani Velaneri Mullikudi Puthur	lam dai m ram			 	ANAMADU)	RAI !	7,105 2,624 2,568 6,675 903 620 166 11 10 12 145 1,516 846 606 1,799 2,166 1,557 2,280 508 3,383 2,221 4,962	5 4 8 8 15 6 9 10 5 6 2 12 2 7 1 8 8 12 12 11 10 3 4 4 7 0 0 0 14 4	765 3 3 362 15 10 405 6 7 583 5 11 252 6 7 106 12 6 2 4 0 89 13 7 20 5 0 5,333 0 7 389 7 0 200 5 7 365 4 5 570 13 9 371 13 11 308 7 6 855 15 3 223 11 2 353 6 2	6,340 2 1 2,261 0 10 2,163 8 11 6,092 0 7 651 2 6 513 10 4 163 14 5 11 13 6 10 8 2 12 12 3 55 4 10 1 2 1 5,839 12 1 1,126 10 8 646 7 4 241 5 9 1,228 5 3 1,794 6 3 1,248 14 7 1,424 3 1 284 6 5 3,029 11 10 1,101 14 9 3,163 14
2 3 4 4 5 5 6 6 7 8 9 100 111 12 13 14 15 16 17 20 21 22 23 24 25	Kaliyanendal Killukudi Vilathur Narikudi N. Edayanku Thalikulam Sethurayanen Maraiyur Kangayapura Singanathapu Olakkudi Irunjarai Ayan Manur D. Manur Perkankurich Andiyendal Pattamangale Nayanendal Kulakonnaku K. Dharani Velaneri Mullikudi Puthur Koonangulam	lam dai m. ram				ANAMADU)	RAI !	7,105 2,624 2,588 6,675 903 620 166 11 10 12 145 21 11,172 1,516 846 606 1,799 2,166 1,557 2,280 508 3,383 2,221 4,962 355	5 4 8 8 15 6 9 10 5 6 2 3 5 1 8 8 12 12 12 12 12 12 14 7 0 0 4 4 4 15	765 3 3 362 15 10 405 6 7 583 5 11 252 6 7 106 12 6 2 4 0 89 13 7 20 5 7 389 7 0 200 5 7 365 4 5 570 13 9 371 13 11 308 7 6 855 15 3 223 11 2 353 6 2 1,119 5 3 1,799 0 0	6,340 2 1 2,261 0 10 2,163 8 11 6,092 0 7 651 2 6 513 10 4 163 14 5 11 13 6 10 8 2 12 12 3 55 4 10 1 2 1 5,839 12 1 1,126 10 8 646 7 4 241 5 9 1,228 5 3 1,794 6 3 1,248 14 7 1,424 3 1 284 6 5 3,029 11 10 1,101 14 9 3,163 14 4 355 15
2 3 4 4 5 5 6 6 7 7 8 9 10 11 12 13 14 15 16 17 20 21 22 23 24 25 26	Kaliyanendal Killukudi Vilathur Narikudi N. Edayanku Thalikulam Sethurayanen Maraiyur Kangayapura Singanathapu Olakkudi Irunjarai Ayan Manur Perkankurich Andiyendal Pattamangala Nayanendal Kulakonnaku K. Dharani Velaneri Mullikudi Puthur Koonangulam P. Edangulan	lam dal m ram				ANAMADU)	RAI !	7ALUK. 7,105 2,624 2,568 6,675 903 620 166 11 10 12 145 21 11,172 1,516 846 606 1,799 2,166 1,799 2,166 1,557 2,280 508 3,383 2,221 4,962 355	5 0 4 8 8 15 6 9 10 5 6 2 1 8 2 2 5 1 8 8 8 12 12 11 10 3 4 6 2 2 1 4 4 7 0 0 0 4 4 4 1 6 3	765 3 3 362 15 10 405 6 7 583 5 11 252 6 7 106 12 6 2 4 0 89 13 7 200 5 7 365 4 5 570 13 9 371 13 11 308 7 6 855 15 3 223 11 2 353 6 2 1,119 5 3 1,799 0 0 88 9 8	6,340 2 1 2,261 0 10 2,163 8 11 6,092 0 7 651 2 6 513 10 4 163 14 5 11 13 6 10 8 2 12 12 3 55 4 10 1 1 2 1 5,839 12 1 1,126 10 8 646 7 4 241 5 9 1,228 5 3 1,794 6 3 1,248 14 7 1,424 3 1 284 6 5 3,029 11 10 1,101 14 9 3,163 14 4 355 15 4 166 12 7
2 3 4 4 5 5 6 6 7 8 9 100 111 12 13 14 15 16 17 20 21 22 23 24 25	Kaliyanendal Killukudi Vilathur Narikudi N. Edayanku Thalikulam Sethurayanen Maraiyur Kangayapura Singanathapu Olakkudi Irunjarai Ayan Manur D. Manur Perkankurich Andiyendal Pattamangale Nayanendal Kulakonnaku K. Dharani Velaneri Mullikudi Puthur Koonangulam	lam dal m ram				ANAMADU	RAI !	7.105 2,624 2,568 6,675 903 620 166 11 10 12 145 21 11,172 1,516 846 606 1,799 2,166 1,557 2,280 3,383 2,221 4,962 355 1,519	5 0 8 6 6 1 0 5 6 6 2 3 5 1 8 8 11 2 0 2 1 4 4 7 0 0 4 4 4 15 6 8 3	765 3 3 362 15 10 405 6 7 583 5 11 252 6 7 106 12 6 2 4 0 89 13 7 20 5 0 5,333 0 7 389 7 0 200 5 7 365 4 5 570 13 9 371 13 11 308 7 6 855 15 3 223 11 2 353 6 2 1,119 5 3 1,799 0 0 88 9 8 739 9 8	6,340 2 1 2,261 0 10 2,163 8 11 6,092 0 7 651 2 6 513 10 4 163 14 5 11 13 6 10 8 2 12 12 3 55 4 10 1 2 1 5,839 12 1 1,126 10 8 646 7 4 241 5 9 1,228 5 3 1,794 6 3 1,248 14 7 1,424 3 1 284 6 5 3,029 11 10 1,101 14 9 3,163 14 4 355 15 4 166 12 7 779 14 7
2 3 4 4 5 5 6 6 7 8 8 9 100 11 12 13 14 15 16 17 18 20 21 22 23 24 25 6 27	Kaliyanendal Killukudi Vilathur Narikudi N. Edayanku Thalikulam Sethurayanen Maraiyur Kangayapura Singanathapu Olakkudi Irunjarai Ayan Manur D. Manur Perkankurich Andiyendal Pattamangala Nayanendal Kulakonnaku K. Dharani Velaneri Mullikudi Puthur Koonangulam P. Edangulam P. Edangulam Sathiseri	lam dai m ram				ANAWADU	RAI	7,105 2,624 2,568 6,675 903 620 166 11 10 12 145 21 11,172 1,516 846 606 1,799 2,166 1,557 2,280 508 3,383 2,221 4,962 355 1,519 2,738	5 0 4 8 8 6 1 10 5 6 2 2 1 2 7 1 8 8 1 1 2 0 0 4 4 4 3 3 5 5 1 8 8 1 5	765 3 3 362 15 10 405 6 7 583 5 11 252 6 7 106 12 6 2 4 0 89 13 7 20 5 0 5,333 0 7 389 7 0 200 5 7 365 4 5 570 13 9 371 13 11 308 7 6 855 15 3 223 11 2 353 6 2 1,119 5 3 1,799 0 0 88 9 8 739 9 8 1,393 13 3	6,340 2 1 2,261 0 10 2,163 8 11 6,092 0 7 651 2 6 513 10 4 163 14 5 11 13 6 10 8 2 12 12 3 55 4 10 1 2 1 5,839 12 1 1,126 10 8 646 7 4 241 5 4 1,228 5 3 1,794 6 3 1,228 5 3 1,794 6 3 1,248 14 7 1,424 3 1 284 6 5 3,029 11 10 1,101 14 9 3,163 14 4 355 15 4 166 12 7 779 14 7 1,344 4 2
2 3 4 4 5 5 6 6 7 8 9 100 111 12 13 14 15 16 17 18 19 20 21 22 23 24 25 26 27 7 28 29	Kaliyanendal Killukudi Vilathur Narikudi N. Edayanku Thalikulam Sethurayanen Maraiyur Kangayapura Singanathapu Olakkudi Irunjarai Ayan Manur D. Manur Perkankurich Andiyendal Pattamangala Nayanendal Kulakonnaku K. Dharani Velaneri Mullikudi Puthur Koonangulam P. Edangulam Sathiseri D. Kulkinavo	lam dai m ram				ANAMADU)	RAI !	7,105 2,624 2,568 6,675 903 620 166 11 10 12 145 1,516 846 606 1,799 2,166 1,557 2,280 508 3,383 2,221 4,962 355 1,519 2,738 10,207	5 0 8 6 6 1 0 5 6 2 3 5 1 8 8 8 1 2 2 7 1 8 8 8 1 2 1 2 1 2 4 4 4 4 3 3 3 5 7	765 3 3 362 15 10 405 6 7 583 5 11 252 6 7 106 12 6 2 4 0 89 13 7 20 5 0 5,333 0 7 389 7 0 200 5 7 365 4 5 570 13 9 371 13 11 308 7 6 855 15 3 223 11 2 353 6 2 1,119 5 3 1,799 0 0 88 9 8 739 9 8 1,393 13 3 3,781 7 0	6,340 2 1 2,261 0 10 2,163 8 11 6,092 0 7 651 2 6 513 10 4 163 14 5 11 13 6 10 8 2 12 12 3 55 4 10 1 2 1 5,839 12 1 1,126 10 8 646 7 4 241 5 9 1,228 5 3 1,794 6 3 1,248 14 7 1,424 3 1 284 6 5 3,029 11 10 1,101 14 9 3,163 14 4 355 15 4 166 12 7 779 14 7 1,344 4 2 6,425 15 7
2 3 4 4 5 5 6 6 7 8 9 100 111 12 13 14 15 16 17 18 19 20 21 22 23 24 25 26 27 7 28 29	Kaliyanendal Killukudi Vilathur Narikudi N. Edayanku Thalikulam Sethurayanen Maraiyur Kangayapura Singanathapu Olakkudi Irunjarai Ayan Manur D. Manur Perkankurich Andiyendal Pattamangala Nayanendal Kulakonnaku K. Dharani Velaneri Mullikudi Puthur Koonangulam P. Edangulan Sathiseri D. Kulkinavo Manamadura	lam dal m ram lam				ANAMADU)	RAI !	7,105 2,624 2,568 6,675 903 620 166 11 10 12 145 21 11,172 1,516 846 606 1,799 2,166 1,557 2,280 508 3,383 2,221 4,962 355 1,519 2,738 10,207 567	5 0 8 6 6 1 0 5 6 2 3 5 1 8 8 8 1 2 2 7 1 8 8 8 1 2 2 1 2 4 4 4 4 3 3 5 5 7 9	765 3 3 362 15 10 405 6 7 583 5 11 252 6 7 106 12 6 2 4 0 89 13 7 20 5 0 5,333 0 7 389 7 0 200 5 7 365 4 5 570 13 9 371 13 11 308 7 6 855 15 3 223 11 2 353 6 2 1,119 5 3 1,799 0 0 88 9 8 739 9 8 1,393 13 3 3,781 7 0 351 12 11	6,340 2 1 2,261 0 10 2,163 8 11 6,092 0 7 651 2 6 513 10 4 163 14 5 11 13 6 10 8 2 12 12 3 55 4 10 1 2 1 5,839 12 1 1,126 10 8 646 7 4 241 5 9 1,228 5 3 1,794 6 3 1,248 14 7 1,424 3 1 284 6 5 3,029 11 10 1,101 14 9 3,163 14 4 355 15 4 166 12 7 779 14 7 1,344 4 2 6,425 15 7 215 12 10
2 3 4 4 5 5 6 6 7 8 9 100 111 122 13 14 15 16 17 22 23 24 25 26 27 28 29 30 31	Kaliyanendal Killukudi Vilathur Narikudi N. Edayanku Thalikulam Sethurayanen Maraiyur Kangayapura Singanathapu Olakkudi Irunjarai Ayan Manur D. Manur Perkankurich Andiyendal Pattamangala Nayanendal Kulakonnaku K. Dharani Velaneri Mullikudi Puthur Koonangulam P. Edangulan Sathiseri D. Kulkinavo Manamadura Arasanendal	lam dal m ram lam				ANAMADU)	RAI !	7,105 2,624 2,588 6,675 903 620 166 11 10 12 145 21 11,172 1,516 846 606 1,799 2,166 1,557 2,280 508 3,383 2,221 4,962 355 1,519 2,738 10,207 3,885	5 0 8 6 6 1 0 5 6 9 10 5 6 2 3 5 1 8 8 8 1 2 2 7 1 2 8 8 1 1 2 0 2 1 4 4 4 3 3 3 5 7 9 0 10 6 10 6 10 6 10 6 10 6 10 6 10 6	765 3 3 362 15 10 405 6 7 583 5 11 252 6 7 106 12 6 2 4 0 89 13 7 20 5 7 389 7 0 200 5 7 365 4 5 570 13 9 371 13 11 308 7 6 855 15 3 223 11 2 353 6 2 1,119 5 3 1,799 0 0 88 9 8 739 9 8 1,393 13 3 3,781 7 0 351 12 11 738 1 3	6,340 2 1 2,261 0 10 2,163 8 11 6,092 0 7 651 2 6 513 10 4 163 14 5 11 13 6 10 8 2 12 12 3 55 4 10 1 2 1 5,839 12 1 1,126 10 8 646 7 4 241 5 9 1,228 5 3 1,794 6 3 1,248 14 7 1,424 3 1 284 6 5 3,029 11 10 1,101 14 9 3,163 14 4 355 15 4 166 12 7 779 14 7 1,344 4 2 6,425 15 7 215 12 10 3,147 8 9
2 3 4 4 5 5 6 6 7 8 9 100 111 122 13 14 15 16 17 22 23 24 25 26 27 28 29 30 31	Kaliyanendal Killukudi Vilathur Narikudi N. Edayanku Thalikulam Sethurayanen Maraiyur Kangayapura Singanathapu Olakkudi Irunjarai Ayan Manur D. Manur Perkankurich Andiyendal Pattamangala Nayanendal Kulakonnaku K. Dharani Velaneri Mullikudi Puthur Koonangulam P. Edangulam Sathiseri D. Kulkinavo Manamadura Arasanendal D. Kulamelku	lam dal m ram lam				ANAMADU)	RAI	7,105 2,624 2,568 6,675 903 620 166 11 10 12 145 21 11,172 1,516 846 606 1,799 2,166 1,557 2,280 508 3,383 2,221 4,962 355 1,519 2,738 10,207 567 3,885 5,290	5 0 6 6 1 0 5 6 2 3 5 1 8 8 8 1 2 2 7 2 1 4 4 7 0 0 0 4 4 4 3 3 5 7 9 0 0 10 3 4 6 2 1 2 4 6 8 1 6 9 9 0 10	765 3 3 362 15 10 405 6 7 583 5 11 252 6 7 106 12 6 2 4 0 89 13 7 200 5 7 365 4 5 570 13 9 371 13 11 308 7 6 855 15 3 223 11 2 353 6 2 1,119 5 3 1,799 0 0 88 9 8 739 9 8 1,393 13 3 3,781 7 0 351 12 11 738 1 3 1,632 8 6	6,340 2 1 2,261 0 10 2,163 8 11 6,092 0 7 651 2 6 513 10 4 163 14 5 11 13 6 10 8 2 12 12 3 55 4 10 1 1 2 1 5,839 12 1 1,126 10 8 646 7 4 241 5 9 1,228 5 3 1,794 6 3 1,248 14 7 1,424 3 1 284 6 5 3,029 11 10 1,101 14 9 3,163 14 4 355 15 4 166 12 7 779 14 7 1,344 4 2 6,425 15 7 215 12 10 3,147 8 9 3,658 1 9
2 3 4 4 5 6 6 7 8 8 9 100 11 12 13 14 15 16 17 18 20 21 22 23 24 25 6 27 28 8 29 30 0 31 32	Kaliyanendal Killukudi Vilathur Narikudi N. Edayanku Thalikulam Sethurayanen Maraiyur Kangayapura Singanathapu Olakkudi Irunjarai Ayan Manur D. Manur Perkankurich Andiyendal Pattamangals Nayanendal Kulakonnaku K. Dharani Velaneri Mullikudi Puthur Koonangulam P. Edangulam P. Edangulam Sathiseri D. Kulkinavo Manamadura Arasanendal D. Kulamelku Athanur	Jam dai m ram lam dai				ANAMADU)	RAI	7,105 2,624 2,568 6,675 903 620 166 11 10 12 145 21 11,172 1,516 846 606 1,799 2,166 1,557 2,280 508 3,383 2,221 4,962 355 255 1,519 2,738 10,207 567 3,885 5,290 3,993	5 0 15 6 9 10 5 6 2 3 5 1 8 8 1 2 0 2 1 4 7 0 0 0 4 4 3 3 5 5 7 9 0 3 0 10 8 10 10 8	765 3 3 362 15 10 405 6 7 583 5 11 252 6 7 106 12 6 2 4 0 89 13 7 200 5 7 365 4 5 570 13 9 371 13 11 308 7 6 855 15 3 223 11 2 353 6 2 1,119 5 3 1,799 0 0 88 9 8 739 9 8 1,393 13 3 3,781 7 0 351 12 11 738 1 3 1,632 8 6 1,597 0 0	6,340 2 1 2,261 0 10 2,163 8 11 6,092 0 7 651 2 6 513 10 4 163 14 5 11 13 6 10 8 2 12 12 3 55 4 10 1 2 1 5,839 12 1 1,126 10 8 646 7 4 241 5 9 1,228 5 3 1,794 6 3 1,248 14 7 1,424 3 1 284 3 5 3,029 11 10 1,101 14 9 3,163 14 4 355 15 4 166 12 7 779 14 7 1,344 4 2 6,425 15 7 215 12 10 3,147 8 9 3,658 1 9 2,396 8 0
2 3 4 4 5 6 6 7 8 9 100 111 12 13 14 15 16 17 18 19 20 21 22 23 24 25 26 27 28 30 31 1 32 33	Kaliyanendal Killukudi Vilathur Narikudi N. Edayanku Thalikulam Sethurayanen Maraiyur Kangayapura Singanathapu Olakkudi Irunjarai Ayan Manur D. Manur Perkankurich Andiyendal Pattamangala Nayanendal Kulakonnaku K. Dharani Velaneri Mullikudi Puthur Koonangulam P. Edangulam Sathiseri D. Kulamedura Arasanendal D. Kulameku Athanur Kilangattur	Jam dai m ram lam dai				ANAMADU)	RAI	TALUK. 7,105 2,624 2,568 6,675 903 620 166 11 10 12 145 1,516 846 606 1,799 2,166 1,557 2,280 508 3,383 2,221 4,962 355 1,519 2,738 10,207 567 3,885 5,293 1,053	5 0 15 6 9 10 5 6 2 3 5 1 8 8 8 1 2 0 2 1 4 7 0 0 0 4 4 4 3 3 5 7 9 0 0 3 0 1 1 1 1 1 1 1 1 1 1 1 1 1 1 1 1	765 3 3 362 15 10 405 6 7 583 5 11 252 6 7 106 12 6 2 4 0 89 13 7 200 5 7 365 4 5 570 13 9 371 13 11 308 7 6 855 15 3 223 11 2 353 6 2 1,119 5 3 1,799 0 88 9 8 739 9 8 1,393 13 3 3,781 7 0 351 12 11 738 1 3 1,632 8 6 1,597 0 0 278 3 6	6,340 2 1 2,261 0 10 2,163 8 11 6,092 0 7 651 2 6 513 10 4 163 14 5 11 13 6 10 8 2 12 12 3 55 4 10 1 2 1 5,839 12 1 1,126 10 8 646 7 4 241 5 9 1,228 5 3 1,794 6 3 1,248 14 7 1,424 3 1 284 6 5 3,029 11 10 1,101 14 9 3,163 14 4 355 15 4 166 12 7 7,74 13 7
2 3 4 4 5 5 6 6 7 8 9 100 111 12 13 14 15 16 17 18 19 20 21 22 23 32 24 25 26 27 28 8 32 33 33 34 35 36	Kaliyanendal Killukudi Vilathur Narikudi N. Edayanku Thalikulam Sethurayanen Maraiyur Kangayapura Singanathapu Olakkudi Irunjarai Ayan Manur D. Manur Perkankurich Andiyendal Pattamangala Nayanendal Kulakonnaku K. Dharani Velaneri Mullikudi Puthur Koonangulam P. Edangulam Sathiseri D. Kulkinavo Manamadura Arasanendal D. Kulamelku Athanur Kilangattur D. Mangaiyen Kalpiravu Kalpiravu Uli	lam dal m ram lam lam dal dal				ANAMADU)	RAI	7ALUK. 7,105 2,624 2,568 6,675 903 620 166 11 10 12 145 1,516 846 606 1,799 2,166 1,557 2,280 508 3,383 2,221 4,962 355 1,519 2,738 10,207 3,885 5,290 3,993 1,053 19	5 0 15 6 9 10 5 6 2 3 5 1 8 8 1 2 0 2 1 4 7 0 0 0 4 4 3 3 5 5 7 9 0 3 0 10 8 10 10 8	765 3 3 362 15 10 405 6 7 583 5 11 252 6 7 106 12 6 2 4 0 89 13 7 200 5 7 365 4 5 570 13 9 371 13 11 308 7 6 855 15 3 223 11 2 353 6 2 1,119 5 3 1,799 0 0 88 9 8 739 9 8 1,393 13 3 3,781 7 0 351 12 11 738 1 3 1,632 8 6 1,597 0 0 278 3 6	6,340 2 1 2,261 0 10 2,163 8 11 6,092 0 7 651 2 6 513 10 4 163 14 5 11 13 6 10 8 2 12 12 3 55 4 10 1 2 1 5,839 12 1 1,126 10 8 646 7 4 241 5 9 1,228 5 3 1,794 6 3 1,248 14 7 1,424 3 1 284 6 5 3,029 11 10 1,101 14 9 3,163 14 4 355 15 4 166 12 7 779 14 7 1,344 4 2 6,425 15 7 7134 4 2 6,425 15 7 7134 4 2 6,425 15 7 7134 4 2 6,425 15 7 7134 8 9 3,658 1 9 2,396 8 0 774 13 7 19 10 2
2 3 3 4 4 5 5 6 6 7 8 8 9 100 11 12 13 14 15 16 17 18 19 200 22 23 24 25 6 27 28 30 31 32 33 34 35 5 36 37	Kaliyanendal Killukudi Vilathur Narikudi N. Edayanku Thalikulam Sethurayanen Maraiyur Kangayapura Singanathapu Olakkudi Irunjarai Ayan Manur D. Manur Perkankurich Andiyendal Pattamangale Nayanendal Kulakonnaku K. Dharani Velaneri Mullikudi Puthur Koonangulam P. Edangulan Sathiseri D. Kulkinavo Manamadura Arasanendal D. Kulamelku Athanur Kilangattur D. Mangatyur Kalpiravu Kalpiravu Kalpiravu Kulamelkudi	lam dai m ram lam o dai cadai				ANAMADU)	RAI	7,105 2,624 2,588 6,675 903 620 166 11 10 12 145 21 11,172 1,516 846 606 1,799 2,166 1,557 2,280 508 3,383 2,221 4,962 355 1,519 2,738 10,207 567 3,885 5,290 3,993 1,053	5 0 8 6 6 1 0 5 6 2 3 5 1 8 8 8 1 2 2 7 1 8 8 8 1 2 2 0 2 1 4 4 4 4 3 3 5 5 7 9 0 0 3 0 1 1 2 4 6 2 1 2 4 4 4 5 6 8 1 6 6 9 10 0 8 1 10 2 10 10 8 1 10 2 10 10 10 10 10 10 10 10 10 10 10 10 10	765 3 3 362 15 10 405 6 7 583 5 11 252 6 7 106 12 6 2 4 0 89 13 7 20 5 7 389 7 0 200 5 7 365 4 5 570 13 9 371 13 11 308 7 6 855 15 3 223 11 2 353 6 2 1,119 5 3 1,799 0 88 9 8 739 9 8 1,393 13 3 3,781 7 0 351 12 11 738 1 3 1,632 8 6 1,597 0 0 278 3 6	6,340 2 1 2,261 0 10 2,163 8 11 6,092 0 7 651 2 6 513 10 4 163 14 5 11 13 6 10 8 2 12 12 3 55 4 10 1 2 1 5,839 12 1 1,126 10 8 646 7 4 241 5 9 1,228 5 3 1,794 6 3 1,248 14 7 1,424 3 1 284 6 5 3,029 11 10 1,101 14 9 3,163 14 4 355 15 4 166 12 7 779 14 7 1,344 4 3 166 12 7 779 14 7 1,344 4 2 6,425 15 7 215 12 10 3,147 8 9 3,658 1 9 2,396 8 0 774 13 7 19 10 2 70 1 7
2 3 3 4 4 5 5 6 6 7 8 8 9 100 111 12 13 14 4 15 16 17 18 19 200 21 12 22 32 42 25 26 27 28 32 33 34 35 36 36 37 38	Kaliyanendal Killukudi Vilathur Narikudi N. Edayanku Thalikulam Sethurayanen Maraiyur Kangayapura Singanathapu Olakkudi Irunjarai Ayan Manur D. Manur Perkankurich Andiyendal Pattamangala Nayanendal Kulakonnaku K. Dharani Velaneri Mullikudi Puthur Koonangulam P. Edangulam Sathiseri D. Kulkinavo Manamadura Arasanendal D. Kulamelku Athanur Kilangattur D. Mangaiyen Kalpiravu Uli Kulamelkudi Kulapasalai (ulapasalai)	lam dai m m lam dai dai dai dai dai cadai				ANAMADU)	RAI	7,105 2,624 2,588 6,675 903 620 166 11 10 12 145 21 11,172 1,516 846 606 1,799 2,166 1,557 2,280 508 3,383 2,221 4,962 355 1,519 2,738 10,207 567 3,885 5,290 3,993 1,053 1,053	5 0 8 6 6 1 0 5 6 2 3 5 1 8 8 8 1 2 2 7 1 8 8 8 1 1 2 0 2 1 4 4 4 4 3 3 5 7 9 0 3 0 1 1 2 7 1 1 1 1 1 1 1 1 1 1 1 1 1 1 1 1	765 3 3 362 15 10 405 6 7 583 5 11 252 6 7 106 12 6 2 4 0 89 13 7 20 5 7 389 7 0 200 5 7 365 4 5 570 13 11 308 7 6 855 15 3 223 11 2 353 6 2 1,119 5 3 1,799 0 0 88 9 8 739 9 8 1,393 13 3 3,781 7 0 351 12 11 738 1 3 1,632 8 6 1,597 0 0 278 3 6 0 4 6	6,340 2 1 2,261 0 10 2,163 8 11 6,092 0 7 651 2 6 513 10 4 163 14 5 11 13 6 10 8 2 12 12 3 55 4 10 1 2 1 5,839 12 1 1,126 10 8 646 7 4 241 5 9 1,228 5 3 1,794 6 3 1,248 14 7 1,424 3 6 1,248 14 7 1,424 6 5 3,029 11 10 1,101 14 9 3,163 14 4 355 15 4 166 12 7 779 14 7 1,344 4 2 6,425 15 7 215 12 10 3,147 8 9 3,658 1 9 2,396 8 0 774 13 7 19 10 2 70 1 7 43 8 0
2 3 4 4 5 6 6 7 8 9 100 111 12 13 14 15 16 17 18 19 20 21 22 23 24 25 26 27 30 31 32 24 35 36 37 8 39	Kaliyanendal Killukudi Vilathur Narikudi N. Edayanku Thalikulam Sethurayanen Maraiyur Kangayapura Singanathapu Olakkudi Irunjarai Ayan Manur D. Manur Perkankurich Andiyendal Pattamangala Nayanendal Rulakonnaku K. Dharani Velaneri Mullikudi Puthur Koonangulam P. Edangulam P. Edangulam P. Edangulam P. Edangulam P. Edangulam P. Kulamelkudi D. Kulamelkudi D. Kulamelkudi D. Kulamelkudi Kulapasalai (Kulapasalai (Kulapasalai (Kulapasalai (Kulapasalai)	dai m ram lam lam dai m dai	annai)			ANAMADU)	RAI	7,105 2,624 2,568 6,675 903 620 166 11 10 12 145 21 11,172 1,516 846 606 1,799 2,165 7,2280 508 3,383 2,221 4,962 355 1,519 2,738 10,207 567 3,885 5,290 3,993 1,053	5 0 6 6 1 0 5 6 2 3 5 1 8 8 8 1 2 2 7 2 1 8 8 1 1 2 0 2 1 4 4 4 3 3 3 5 7 9 0 3 0 1 2 7 6 10 10 8 1 0 1 1 1 1 1 1 2 7 6	765 3 3 362 15 10 405 6 7 583 5 11 252 6 7 106 12 6 2 4 0 89 13 7 20 5 7 389 7 0 200 5 7 365 4 5 570 13 9 371 13 11 308 7 6 855 15 3 223 11 2 353 6 2 1,119 5 3 1,799 0 0 88 9 8 739 9 8 1,393 13 3 3,781 7 0 351 12 11 738 1 3 1,632 8 6 1,597 0 0 278 3 6 0 4 6	6,340 2 1 2,261 0 10 2,163 8 11 6,092 0 7 651 2 6 513 10 4 163 14 5 11 13 6 10 8 2 12 12 3 55 4 10 1 2 1 5,839 12 1 1,126 10 8 646 7 4 241 5 9 1,228 5 3 1,794 6 3 1,248 14 7 1,424 3 1 284 3 5 3,029 11 10 1,101 14 9 3,163 14 4 355 15 4 166 12 7 779 14 7 1,344 4 2 6,425 15 7 215 12 10 3,147 8 9 3,658 1 9 2,396 8 0 774 13 7 19 10 2 70 1 7 43 8 0 386 3 9
2 3 4 4 5 6 6 7 8 9 100 111 12 13 14 15 16 17 18 19 20 21 22 24 25 26 27 30 31 32 2 33 34 35 36 37 38 8 39 40	Kaliyanendal Killukudi Vilathur Narikudi N. Edayanku Thalikulam Sethurayanen Maraiyur Kangayapura Singanathapu Olakkudi Irunjarai Ayan Manur D. Manur Perkankurich Andiyendal Pattamangala Nayanendal Kulakonnaku K. Dharani Velaneri Mullikudi Puthur Koonangulam P. Edangulam Sathiseri D. Kulamadura Arasanendal D. Kulamadura Arasanendal D. Kulamelku Athanur Kilangattur D. Mangaiyen Kalpiravu Kalpiravu Kalpiravu Kulamelkudi Kulapasalai (Kulapasalai (Sanadhivasal	dal m ram lam lam dal m	annai)			ANAMADU)	RAI	TALUK. 7,105 2,624 2,568 6,675 903 620 166 11 10 12 145 21 11,172 1,516 846 606 1,799 2,166 1,557 2,280 508 3,883 2,221 4,962 355 1,519 2,738 10,207 567 3,885 5,290 3,993 1,053 19 70 43 386 169	5 0 15 6 9 6 10 5 6 2 3 5 1 8 8 1 2 0 2 1 4 4 7 0 0 0 4 4 3 3 5 5 7 9 9 0 3 0 1 2 7 6 9 10 10 1 2 7 6 9	765 3 3 362 15 10 405 6 7 583 5 11 252 6 7 106 12 6 2 4 0 89 13 7 20 5 7 389 7 0 200 5 7 365 4 5 570 13 11 308 7 6 855 15 3 223 11 2 353 6 2 1,119 5 3 1,799 0 0 88 9 8 739 9 8 1,393 13 3 3,781 7 0 351 12 11 738 1 3 1,632 8 6 1,597 0 0 278 3 6 0 4 6	6,340 2 1 2,261 0 10 2,163 8 11 6,092 0 7 651 2 6 513 10 4 163 14 5 11 13 6 10 8 2 12 12 3 55 4 10 1 2 1 5,839 12 1 1,126 10 8 646 7 4 241 5 9 1,228 5 3 1,794 6 3 1,248 14 7 1,424 3 1 248 3 5 3,029 11 10 1,101 14 9 3,163 14 4 355 15 4 166 12 7 779 14 7 1,344 4 2 6,425 15 7 215 12 10 3,147 8 9 3,658 1 9 2,396 8 0 774 13 7 19 10 2 70 1 7 43 8 0 386 3 9
2 3 4 4 5 6 6 7 8 9 100 111 12 13 14 15 16 17 18 19 20 21 22 24 25 26 27 30 31 32 2 33 34 35 36 37 38 8 39 40	Kaliyanendal Killukudi Vilathur Narikudi N. Edayanku Thalikulam Sethurayanen Maraiyur Kangayapura Singanathapu Olakkudi Irunjarai Ayan Manur D. Manur Perkankurich Andiyendal Pattamangala Nayanendal Rulakonnaku K. Dharani Velaneri Mullikudi Puthur Koonangulam P. Edangulam P. Edangulam P. Edangulam P. Edangulam P. Edangulam P. Kulamelkudi D. Kulamelkudi D. Kulamelkudi D. Kulamelkudi Kulapasalai (Kulapasalai (Kulapasalai (Kulapasalai (Kulapasalai)	dal m ram lam lam dal m	annai)			ANAMADU)	RAI	TALUK. 7,105 2,624 2,568 6,675 903 620 166 11 10 12 145 21 11,172 1,516 846 606 1,799 2,166 1,557 2,280 508 3,883 2,221 4,962 355 1,519 2,738 10,207 567 3,885 5,290 3,993 1,053 19 70 43 386 169	5 0 15 6 9 10 5 6 2 3 5 1 8 8 1 2 0 2 1 4 4 4 4 3 3 5 5 7 9 0 0 3 0 1 2 7 6 9 10 10 8 1 10 1 12 3 2 11	765 3 3 362 15 10 405 6 7 583 5 11 252 6 7 106 12 6 2 4 0 89 13 7 200 5 7 365 4 5 570 13 9 371 13 11 308 7 6 855 15 3 223 11 2 353 6 2 1,119 5 3 1,799 0 0 88 9 8 739 9 8 1,393 13 3 3,781 7 0 351 12 11 738 1 3 1,632 8 6 1,597 0 0 278 3 6 0 4 6	6,340 2 1 2,261 0 10 2,163 8 11 6,092 0 7 651 2 6 513 10 4 163 14 5 11 13 6 10 8 2 12 12 3 55 4 10 1 2 1 5,839 12 1 1,126 10 8 646 7 4 241 5 3 1,794 6 3 1,248 14 7 1,424 3 1 284 8 5 3,029 11 10 1,101 14 9 3,163 14 4 355 15 4 166 12 7 779 14 7 1,344 4 2 6,425 15 7 215 12 10 3,147 8 9 3,683 19 2,396 8 0 774 13 7 19 10 2 70 1 7 43 8 0 386 3 9 169 2 11

Statement showing the Demand, Collection and Balance cont. Manamadural Talux—cont.

						MANAE	[ADURA]	TAI	LUK-cont.		
		Serial	number	r and r					Demand.	Collection,	Balance.
									R8, A. P.	B8. A. P.	
j	42	Pirasai							394 4 6		RS. A. P.
į.	43		••	••	••	• •	• •	• •	4,148 14 6	244 5 I 1.958 15 1	149 15 5 2,189 15 5
13	44	Thaduthalankot	tai	• •	••	••			5,624 6 4	2,209 10 0	2,189 15 5 3,414 12 4
1	45		• •	• •			• •	••	3,788 3 2	2,265 6 11	1,522 12 3
1	46		••	• •	• •	••	••	• •	151 10 1	46 13 10	104 12 3
	47 48	Sonadukondan Sottamuri	• •	• •	• •	• •	• •	• •	428 7 3 2,376 2 11	69 8 0	358 15 3
Ĵ.	49		••	• •	• •	••	••	_	. 2,376 2 11 3,363 11 7	1,358 8 4 1,811 4 6	1,017 10 7
÷	50	Andukondan	••		••	• •	••	• •	1,601 5 9	547 11 5	1,552 7 1 1,053 10 4
	51	Marnad	• •			• •			6,075 1 2	1,652 9 2	4.422 8 0
	52		••	• •	••	• •	• •		2,430 0 1	375 5 9	2,054 10 4
	53	Aladinatham		• •	• •	••	••	٠.	2,506 7 3	252 7 0	2,254 0 3
i	54 55	Sungamadai Kuttiapillaiyend		• •	• •	• •		• •	318 3 10 885 0 0	10 14 0	318 3 10
	58	Thanjakur		• •	• •	• •	• •	<u>.</u> .	885 0 0 5,000 0 0	13 14 2 1,127 3 6	871 1 10 3,872 12 6
	57	Avarangadu		••			••	• •	4,740 3 8	706 7 7	4.033 12 1
	58	Sirukudi		• •		••	• •	٠.	2,866 4 0	755 9 0	2,110 11 0
	59	Ponvanendal	• •	• •	• •	• •		٠.	20 2 4	••	20 2 4
	60	Anniyendal	<u>.</u> : %	• •	• •	••	• •	• •	26 1 3	14 1 3	12 0 0
	61 62	Velur Ani panna Thuthikulam		• •	••	• •	• •	• •	72 14 0 10 10 11	18 1 2	54 12 10
	63	Alagastriyendal		••	• •				25 3 4	••	10 10 11 25 3 4
	64	Kirungakottai		••	••		' - '	••	9.298 14 4	1,621 3 11	7,677 10 5
	65	Anniyendal	• •					• •	3,938 p 10	1,025 11 7	2,912 5 3
	66	Vagudi	• •	• •	••			• •	5,154 9 0	1,625 7 7	3,529 1 5
	67	Chettikulam D. Vales		• •	• •	• •	••	• •	1,106 9 4	138 8 3	968 1 1
	68	D. Velur Muthanendal		• •	• •	• •		••	2,259 12 9	790 1 11	1,469 10 10
	69 70	Kattikulam		• •	••	• •		• •	1,897 9 11 10,376 8 11	382 0 2	1,515 9 9
	70 71	Theethanpettai		• •	• •	••		••	7,868 12 7	2,602 13 1 1,867 10 5	7,773 11 10 6,001 2 2
	72	Mullikulam			• •	••		• •	3,156 7 1	739 0 6	2,417 6 7
	73	Kundamaniyend			٠.			• •	307 10 5	100 0 0	307 10 5
	74	Milaganur panna	i	• •	• •		• •		393 5 6	81 6 7	311 14 11
	75	Pudukulam	• •	• •	• •	• •	• •	• •	3,101 10 3	475 11 6	2,625 14 9
	76	Mosukudi Seegangulam:	••	• •	• •	• •		• •	5,189 10 6	1,543 0 6	3,646 10 0
	77 78	Perungarai Pann		• •	• •	• •		• •	1,364 10 4 125 0 0	675 13 11	688 12 5
	79	Panickkanendal			• •	• •		• •	125 0 0 528 14 11	5 3 0 5 3 0	119 13 0
	80	Anushtanendal		• •	• •	••		• •	217 7 0	25 2 10	523 11 11 192 4 2
	8Ĭ	Kothangulam		•••				• •	1,132 3 1	376 6 7	755 I2 6
	82	Kulandapuri			• •				7,586 12 10	1,397 1 9	6,189 11 1
	83	Enathikottai	• •	• •	••	• •	• •	٠.	2,710 13 10	889 14 0	1,820 15 10
	84	Soodivur		• •	• •	• •	• •	• •	889 11 9	259 8 10	630 2 11
	85 86	Karisaikulam Melaparthipanur		• •	• •	• •		• •	706 11 0 6,319 3 11	268 3 0	438 8 0
	87	Kilaparthipanur		••	• •	• •	••	• •	6,319 3 11 5,771 6 3	2,867 4 1 2,035 10 9	3,451 15 10
	88	Avimandapam p		• •	••		••	••	184 5 6	2,000 10 9	3,735 11 6 184 5 6
	89	Vannikudi Ulkac	Ja:	• •					89 4 8	20 0 0	69 4 8
	90	Maravettiendal:		• •	• •	• •	••	٠.	311 7 5	135 8 6	175 14 11
	91	Chinnakarisal		• •	• •	• •	••	٠.	180 0 2	34 13 8	J45 2 6
	92 93	Puluthikulam	••	• •	• •	• •		٠.	76 2 6 27 1 1	*:	76 2 6
	93 94	A. P. Ulkadai		••	••	••		• •	27 1 1 20 8 2	4 0 0 10 8 0	23 1 1
	95	Kuttalangulam		• •	• •	••	••	• •	595 14 4	134 9 8	10 0 2 461 4 8
	96	Seikalathur		••	••	• •			4,810 11 0	2,490 12 1	2,319 14 11
-	97	Velangulam:						٠.	308 5 7	12 11 9	295 9 10
	98	தெ. Karisalkular	m.	• •	• •	• •		• •	271 3 9	_::	271 3 9
	99	Kalkurichī Vellakiluvanenda	.1	• •	• •	••	• •	• •	464 3 9	304 14 2	159 5 7
_	00 01	Pundari Muriya		• •	• •	• •		• •	10 5 6 9 0 2	••	10 5 6
				• •	• •	• •		• •	380 12 1	• •	9 0 2 380 12 1
		Athikarai panna			••	• •		• •	7 7 10	2 0 0	380 12 1 5 7 10
1	04	Chandranendal		• •	••		••		480 6 4	73 1 9	407 4 7
		Athikarai	••	• •	• •	• •	••	• •	705 1 1	137 5 3	567 11 10
_		Kandakuluvan Venenina	• •	• •	• •	••		• •	822 10 10	23 9 2	799 1 8
_		Vengulur Velangudi		• •	• •	• •		• •	5,563 14 3	1,880 2 0	3,683 12 3
		Madanthai		••	• •	• •	••	• •	731 8 9 2,276 5 10	328 9 9 913 14 2	402 15 0 1.362 7 8
		N. Pethanendal		••	::	••	••	••	496 2 4	181 14 7	1,362 7 8 314 3 9
ī	11	Poduvakudy		••			••		2,032 15 9	847 10 6	1,185 5 3
		Pirandakulam	• •				• •		629 10 11	262 9 1	367 1 10
		Nilmadur Kulling Ja		• •	• •		• •	••	5,604 11 9	1,678 0 5	3,926 11 4
		Kullikudi Nallur			••	••	••	• •	5,222 1 8	1,834 5 7	3,387 12 1
		Melamelkudi		• •	••	• •	••	• •	793 8 7 2,732 14 1	247 8 1 803 13 9	546 0 6
_		Rajukambiram		• •	• •		••		10,942 6 1	803 13 9 3,285 4 11	1,929 0 4 7,657 1 2
		Perumbacheri		• •	••			• •	6,472 9 2	2,716 13 4	3,755 11 10
ī	19	Pappumadai	• •		•••	• •	••		3,218 4 1	942 5 11	2,275 14 2
		Soodiyur Kallise	ri	• •		• •	• •	• •	3 4 11	**	3 4 11
	21	Eleyanavakkan	• •	• •	٠.	• •	• •	••	25 12 0	• •	25 12 0
		Elenthakulem		• •	• •	• •	• •	• •	32 9 2	• •	32 9 2
		Ayanur Pannai Konnaku		• •	• •		••	• •	10 8 6 13 0 9	• •	10 8 6
		Chatram Konnal		••	• •		••	• •	9 13 11	• •	13 0 9 9 13 11
	26			Ulloor	• •	••	••	• •	19 6 0	`i 8 0	17 14 0
	27	Veeralagar Sann			• •	••	••		17 3 2		17 3 2
1	28	Marathalai	••	• •	• •		••	• •	5 33 15 8	81 15 4	452 9 4
				_							

Statement showing the Demand, Collection and Balance—cont. MANAMADURAL TALUE—cont.

Serial num	oer az	d name	of vil	lage.			Den	18T	d.	Coll	eati	on.	Bal	anc	8.
							R.9.	▲.	P.	BS.	▲.	P.	R8.	٨.	P.
129 Pudukulam							647	9	4	293	4	8	354	4	8
130 Sevvaloor Ulka	dai	• •					53	2	6	12	13	8	40	4	10
131 V. Kalliseri							37	6	8	11	9	1	25	13	7
132 Vannankulam							268	4	4	154	10	4	113	10	Ó
133 Moongiloorani							120	10	2	56	1	6	64	8	8
134 Mangalam							496	_6	11	230	6	0	260	0	11
135 Nadamiendal					• •	••	528	11	4	309	12	10	218	15	4
136 V. Kulayanur			••	• •	• •		126	0	6	89	6	9	36	9	9
137 Silayan			• •		• •	• •	323	2	5	100	0	3	223	2	2
138 Melapidavoor					• •		2,642	2	9	1,555	3	8	1,086	15	3
139 Poolangulam			• •	• •	• •	• •	1,108	8	9	519	7	11	589	0	10
140 Sannadipudukt	ılam		• •		• •		1,104	1	5	601	_4	3	502	13	2
141 Vilakulam	• •			• •	• •	• •	115	6	8	28	12	3	86	10	5
142 V. Alagapuri			• •	٠.		• •	516	9	6	263	6	3	253	3	3
143 Siyyalur	• •				• •	• •	1,341	9	3	820	. 9	6	520	15	9
144 Soorakulam			• •	• •	• •	• •	2,230	7	3	1,407	12	Ō	822	11	3
145 K. Kalayanur			• •			• •		13	.8	598	5	11	452	7	9
146 Parayankulam		• •	• •	• •	• •		809	10	11	421	,2	6	388	8	5
					Total	••	2,83,834	13	3	89,136	2	5	1,94,698	10	10

ELIANGUAN TALUK

					H	ELIANGU	лоч Л	CALUK.		
1	Athapadaki							7,612 1 3	768 1 0	6,844 0 3
2	Solavandan							2,487 6 3	308 0 5	2,179 5 10
3	Pottavayal							6,320 7 11	603 4 10	5,717 3 1
4	Ariandipuram				• •			4,899 3 0	2,853 4 8	2,045 14 4
5	Valayanendal	• •		• •		• •		2,143 13 10	1,011 1 1	1,132 12 9
6	Aranayur			• •	• •			3,758 4 2	1,319 7 11	2.438 12 3
7			• •	• •	• •	• •		3,772 15 8	789 15 6	2,983 0 2
8	Eliangudy, North	l	• •	• •	• •	• •	• •	6,697 11 4	2,282 2 8	4,415 8 8
9	D. Sathiendal	• •	• •		• •	• •	• •	547 14 3	140 4 11	407 9 4
10		• •	• •	• •	• •	• •	• •	467 8 1	189 13 4	277 10 9
11 12	Kallurani	• •	• •	• •	• •	• •	• •	$15 9 9 \\ 1.141 1 7$	000 0 10	15 9 9
13	Tiruvadyapuram Eliangudy, South		• •	• •	• •	• •	• •	1,141 1 7 8,829 8 11	200 8 10 1.951 10 6	940 8 9
14	Mallal	•	• •	• •	• •	• •	• •	10,238 11 3	1,951 10 6 1.879 6 7	6,877 14 5
15	** 1 . *			• •	• •	• •	• •	3,435 7 10	194 5 4	8,359 4 8 3,241 2 6
16	Pillathi (Ayan)			• •	• •	• •	• •	806 13 11	49 12 9	3,241 2 6 757 1 2
17	M 11					• • •		23 1 10	10 14 8	23 1 10
18	Sembanur							117 12 9	• •	117 12 9
19	Ayan Vijayangud	ly						5,347 9 7	660 2 5	4,687 7 2
20	Munaivendri .					• •		3,970 6 11	2,292 7 7	1,677 15 4
21	Devasthanam Vi	jayang	gudy					209 0 7	4 0 0	205 0 7
22	Thondaiyur							872 3 10	294 13 3	577 6 7
23	N. Valayanendal							620 1 0	239 4 3	380 12 9
24					• •			6,233 15 11	1,883 2 2	4,350 13 9
25			• •	• •	• •	• •		3,236 11 7	783 6 11	2,453 4 8
26	g	• •	• •		• •	• •	• •	842 10 6	307 8 7	535 1 11
27 28		• •	• •	• •	• •	• •		2,045 7 3	598 14 5	1,446 8 10
29 29	6. 41	• •	• •	• •	• •	• •	• •	3,290 12 8	669 14 6	2,620 14 2
30	6.1	• •	• •	• •	• •	• •	• •	2,234 7 11	547 9 3	1,686 14 8
31	NT as to Alberta	• •	••	• •	••	• •	• •	297 0 10	45 4 8	251 12 2
32	17 al		••	• •	• •	• •	• •	3,337 0 1 4.411 13 5	883 10 5 980 3 7	2,453 5 8
33	Veeraoorani		••	• •	••	• •	• •	4,411 13 5 139 14 7	980 3 7 34 4 5	3,431 9 10 105 10 2
34	D. Seevilanvayal	• •			••	••		38 15 10	34 4 0	38 15 10
35					•••	• • •	• • •	5.481 0 11	1,322 4 6	4,158 12 5
36	Emeneswaram				••		• • •	4,428 5 5	2,326 13 3	2,101 8 2
37	Keelayakudy						• •	4,243 12 4	1.304 10 11	2,939 1 5
38								2,701 2 6	1,558 12 0	1,142 6 6
39		• •						5,387 14 2	1,988 2 8	3,399 11 6
40		• •	• •		• •			27 6 6	5 1 10	22 4 8
41	Nagappachetti ch	attrar	n.		• •	• •		874	6 10 0	1 13 4
42		• •	• •	• •	• •	• •	• •	3,619 12 3	2,832 3 4	787 8 11
43	Kanjiram A Keelakattani	• •	• •		• •		• •	1,955 10 10	796 10 7	1,159 0 3
44	T31	• •	• •	• •	• •	• •	• •	72 2 9		72 2 9
45	36-11:	• •	• •	• •	• •	• •	• •	4,230 12 2	1,717 15 4	2,512 12 10
46	T044: :	• •	• •	••	••	• •	• •	2,646 3 3	288 9 4	2,357 9 11
47	Kuruchiendal		• •	• •	• •	• •	• •	34 3 4	22 4 2	11 15 2
48	Ettiseri (two-thir	d port	ion)		• •	• •		139 4 0 57 6 0	••	139 4 0 57 6 0
49	Uthamanur Ulka	dai (D	evasth		nection	n\.	• •	18 8 4	• •	18 8 4
50						, ·	••	155 1 6	56 0 2	99 1 4
51	Panaikulam					• •	• •	1,276 11 5	137 14 8	1,138 12 9
52			• •			• • •	• •	1,048 1 7	368 4 1	679 13 6
53	Pidaranendal	• •				• •	• •	246 5 3	56 1 4	190 3 11
54	Periavandalai	• •	• •			••		384 1 0	65 15 8	318 1 4
55	Nagamuthangudy	7	• •		• •			2,115 14 10	336 5 11	1,779 8 11
56		•	• •	• •	• •			4,935 11 10	1,252 15 8	3,682 12 2
57	• .• .		• •	• •	• •			4,787 10 2	967 1 6	3,820 8 8
58	Velarendal .	•	• •	• •	• •	• •		5,297 1 9	1,773 4 3	3,523 13 6

Statement showing the Demand, Collection and Balance—cont. ELIANGURY TALUE—cont.

					ELL	ANGUDY	Talu	K-cont.		
	Serial numbe	er and	l name	e of villa	ge.			Demand.	Collection.	Balance.
,i								RS. A. P.	RS. A. P.	ES. A. P.
759	Pukkuli						• •	730 1 7	130 10 4	599 7 3
l: 60		• •	• •	• •	• •	• •	• •	643 10 0	366 9 0	277 1 0
161	Mochiendal Melathurajyur	• •	• •		• •	• •	• •	347 7 9 3,006 6 5	$\begin{array}{cccccccccccccccccccccccccccccccccccc$	219 7 3
	Karakulam	• •	• •	••	• •	••	• •	3,731 13 0	1,859 9 7	1,707 6 2 1,872 3 5
	Vani		••			••		1,914 9 10	671 11 11	1,242 13 11
	Siruvalai	• •	• •	• •	• •	••	• •	2,694 4 8	926 10 8	1,767 10 0
165	Kottaiyur Peethambaranen	da)	• •	•• ,	• •	• •	• •	2,947 13 3 511 11 11	1,562 15 10 79 6 6	1,384 13 5
	Andakkudy		• •	• •	• •	••	• •	3,684 4 6	1.718 13 6	432 5 5 1,956 7 0
	Karaikudy							2,350 11 1	711 13 10	1,638 13 3
70	Kochadai	**		• •	• •	• •	• •	570 4 5	194 6 6	375 13 11
71 72	Veladimadai (Ay Chinnathevarend		• •	• •	• •	* *	• •	2,165 7 9 Nil.	1,176 0 4 Nil.	989 7 5
	Sethanendal		• •	• • •	••	••	• •	18 7 4		Nil. 18 7 4
	K. Alangulam	• •		• •	• •	••		11 9 8	• •	11 9 8
75	Pallamittan	; .	• •	• •	• •	• •	• •	458 12 0	• •	458 12 0
76 77	Kunjukaranenda Therkuchandanu		• •	• •	• •	• •	• •	77 2 4 182 10 8	101 10 3	77 2 4
78	Koothagudy		• •	••	• •	•••	• •	55 2 2	101 10 9	81 0 3 55 2 2
79	Eluncothimangal	lam ()						548 2 3	52 0 10	496 1 5
80	P. Alangulam (D				• •	• •	• •	662 3 2	238 2 0	424 1 2
81	Puthanendal (De			*	• •	• •	• •	468 8 11	107 7 2	361 1 9
82 83	Ganapathiendal (Mamthanganallu		ram)	••	• •	••	• •	550 9 6 4,793 2 5	212 6 9 1,899 4 8	338 2 9 2.893 13 9
84			•••	••	••	••	• • •	2,956 3 11	2,143 0 10	2,893 13 9 813 3 1
85	Kalakulam	• •		• •				3,910 5 1	2,229 9 0	1,680 12 1
86	Kannamangalam		• •	• •	• •	• •	• •	4,735 12 10	2,450 12 8	2,285 0 2
	** '	• •	• •	• •	• •	• •	• •	1,204 2 8 555 13 1	768 2 6	436 0 2
89	errit .	• •	• •	• •	••	• •	• •	5,379 14 0	288 12 6 2,437 7 5	267 0 7 2,942 6 7
90	Kalangathankott				• •	•••	• •	4,351 0 4	1,031 3 1	3,319 13 3
91	Aranmanaikarai			• •	• •	• •	• •	1,789 10 3	604 14 0	1,184 12 3
92	Pudukulam (No.		• •	• •	• •	• •	• •	36 12 2		36 12 2
93 94	Vallakulam (No. Ochanthattu	3×)	• •	••	• •	• •	• •	90 2 1. 75 2 11	10 7 5	90 2 1 64 11 6
	South Keeranur			• • •		• • • • • • • • • • • • • • • • • • • •	• •	2,213 6 0	1.343 7 1	64 11 6 869 14 11
96	North Keeranur			•••			***	4,492 1 6	2,263 12 8	2,228 4 10
97	Melanettur	• •	• •	• •	• •	• •	• •	4,966 10 7	2,444 4 1	2,522 6 6
98 99	Nettoor Ulkadai Naripalai Puduer	fahr	•••	• •	• •	• •	• •	1,213 15 6 178 3 6	467 7 9	746 7 9
	Karunganniendal				• • •	• •	• •	438 2 9	225 4 3	178 3 6 212 14 6
	Keelanettur	••						4,792 2 6	1,573 13 1	3,218 5 5
102	Kuruchi	• •	••	• •	••	••	• •	7,140 3 11	4,533 12 3	2,606 7 8
	V. Pethanendal D. Kamanur	• •	• •	••	• •	••	• •	1,190 4 5 265 11 4	340 9 4 100 3 1	849 11 1
	Thadaimangalam		• •	•••	::	• •	• •	1,308 7 10	356 7 4	165 8 3 952 0 6
	Thachanendal	• •		••			• •	2,075 12 9	947 5 7	1,128 7 2
	Kallikudi	••	• •	• •	• •	• •	• •	1,453 7 0 771 6 1	655 5 7	798 1 5
100	Ithiyendal Mayali	• •	• •	• •	• •	• •	• •	771 6 1 181 2 3	369 9 10 107 2 9	401 12 3
	1	• •	• •		• •	•••	• •	1,774 1 5	577 0 4	73 15 6 1,197 1 1
	Sembar	• •				••		2,834 11 2	1,385 8 6	1,449 2 8
									·	•
	•				Tu	BUPPUVA	NAM	TALUK.		
	Dudue					•			9.110 = 4	0.100 =
2	Pudur Valayanendal	• •	• •	••	::	••	• •	6,305 8 2 1,649 8 8	3,119 5 <u>4</u> 880 3 10	3,186 2 10 769 4 10
	Panayanendal	••	• • •	• • •	•••	••	• •	1,239 8 9	258 4 1	769 4 10 981 4 8
_	Sirukulam	• •		• •	• •			831 14 7	13 13 0	818 1 7
	Koraipallam Theethiyapacheri	: -	••	• •	••	• •	••	962 3 9 1,927 7 7	470 5 2	491 14 7
7	PRI 1 -1 1		• •	••	• •	• •		670 12 5	1,353 1 4 226 11 9	574 6 3
-	Arayanendal		•••	• • • • • • • • • • • • • • • • • • • •		• • •	::	95 4 8	220 11 5	444 0 8 95 4 8
9	Thuthikulam		• •					146 12 0		146 12 0
	Chellappanendal		• •	• •	• •	• •	• •	48 0 0	43 0 0	5 0 O
12 12		• •	• •	••	••	• •	• •	646 9 9 3,480 0 9	158 13 10 472 3 5	487 11 11
	Nelmudikarai	• •	• •	• •	• •	• •	• •	9,638 10 10	472 3 5 5,789 10 10	3,007 13 4 3,849 0 0
	Irukkumadai	• •	• •			• •	• •	667 13 3	156 3 4	3,849 0 0 511 9 11
15				1	••		• •	2,908 8 8	1,012 9 7	1,895 15 1
16 17	A. Edurmarichan Devasthanam Ed				onler	n · ·	••	21 15 8 69 7 10	en # >0	21 15 8
18		···	TOTTOTET	r. ruti Agr	Rater	п.	• •	8,920 6 11	69 7 10 5,004 7 5	3.915 15 6
19	Theli		• • • • • • • • • • • • • • • • • • • •		••	•••	••	1,348 13 4	206 5 11	1,142 7 5
20		• •	••	• •	• •			721 0 5	181 15 9	539 0 8
21 22	D. Sannathi Ullu		• •	• •	••	• •	••	1,640 5 11	1,539 4 6	101 1 5
	Angadimangalan Chattram Puvan		• •	• •	• •	• •	• •	$\begin{array}{cccc} 175 & 0 & 0 \\ 2 & 0 & 0 \end{array}$	$\begin{array}{cccc} 175 & 0 & 0 \\ 2 & 0 & 0 \end{array}$	••
	Thappaliyendal			• •	•••	••	• •	424 14 1	141 1 10	283 12 3
25	Chattram Sanna	di UU		•••	••			174 7 1	153 5 7	21 1 6
	Manalur	- •	••	• •	• •	• •	• •	1,955 4 4	4,513 14 2	2,441 6 2
	Kalukerkadai Athikarai	••	••	••	• •	• •	• •	2,719 9 8 2,086 12 3	1,726 14 5	992 11 3
29			• •	• •	• •	• •	• •	2,086 12 3 1,623 5 2	1,189 10 8 360 13 8	897 1 7 1,262 7 6
30				••	•••	••	• •	68 4 4	68 4 2	0 0 2
									· · · · · ·	

[•] No cultivation.

Statement showing the Demand, Collection and Balance—cont.

TIBUPPUVANAM TALUE-cont.

					TIBUPI	WANAV US	TAT.	Ju-cont.		
	Serial numbe	er and	name	of '	village.			Demand.	Collection.	Balance.
								BS. A. P.	RS. A. P.	RS. A. P.
31	Idayankulam							240 13 5	8 6 9	232 6 8
32	Vullur		• •		• •	• •	• •	4,947 6 5	1,638 10 7	3,308 11 10
33	Orusirangamada i	i	• •	• •	• •	••	••	1,787 8 4 2.636 15 4	547 14 7 194 14 8	1,239 9 9
34		• •	• •	• •	• • •	••	• •	673 6 6	194 14 8 185 13 11	2,442 0 8 · 487 8 7
35 36	Vaikkangudi Kaliyandur	• •	• •	• •	• • •	••	• •	3,559 7 11	1,176 0 6	487 8 7 2,383 7 5
37	61 44 44 4		••					3,204 11 5	819 10 6	2,385 0 11
38	TZ (1 3 / / 4)				• •	- •	• •	2,867 10 10	2,052 8 9	815 2 1
39	-		• •	• •	• •	• •	• •	1,758 8 9 1,595 9 4	1,349 5 5	409 8 4
40		• •	••	• •	••			1,421 15 5	676 6 6 1,091 11 4	919 2 10 330 4 1
41 42	T) 44 1	• •	• •		• • •			1,426 11 8	612 7 10	330 4 1 814 3 10
43	T01 - 5 1 - 5	• •	• •					1,027 4 4	858 7 5	168 12 11
44	(TT) 1				• •	• •	• •	504 15 7	159 1 10	345 13 9
45		• •	• •	• •	• •	• •	• •	38 10 4 846 14 0	27 4 4	11 6 0
46	Karisalkulam	• •	••	• •	• •	••	• •	236 15 2	846 14 0 113 6 8	123 8 a
47 48	Neerethan Vadakarai	• •	• •	• • •	• • •			18 10 7	110 0 0	123 8 8 18 10 7
49	Δ . D.							29 1 0	13 3 3	15 13 9
50							• •	13 0 3	8 4 2	4 12 1
51	Kochadai		• •	• •	• •	• •	• •	20 1 7 140 0 9	20 1 7	••
52	Kiladi (Devastha Echaneri	nam)		• •	• •	••	• •	4 14 10	140 0 9	4 14 10
53 54	~		• •		• • •	••		5565 9	325 6 7	4 14 10 230 15 2
55					• •			35 6 11	12 15 1	22 7 10
56	Kallumadai	• •	• •	• •	• •	• •	• •	1,125 6 2	844 5 6	281 0 8
57		• •	• •	• •	• •	••	• •	1,370 9 7 1,223 10 5	542 8 6	820 14 10
58	Kalathur S. Nangur	• •	- +	• •	• •		• •	1,562 12 10	784 8 6 836 4 2	439 1 11 726 8 6
59 60	- 1 · i	• •	••		• •	• • •	••	994 8 11	704 8 0	726 8 6 290 0 11
	77 - 44 1	••	••	• •	• •			57 13 5	9 7 1	48 6 4
62	Odaikanjirangula	m	••			• •		37 9 3	••	37 9 3
		• •	• •	• •	• •	• •	• •	93 4 8	8 6 8	84 14 0
64	T 1 1	• •	• •	• •	• •	• •	• •	582 3 0 212 5 11	218 3 9 119 8 2	363 15 3 92 13 9
	Karisalkulam	• •	• •	••	••	••	••	402 9 1	157 5 6	92 13 9 245 3 7
	70 3-1	• •	••		••	••	4.	95 F 7	25 3 2	70 6 5
68	Thamaraikulam.		••		••	• •	• •	47 5 8	••	47 5 8
69	Thambikalanend	al	• •	• •	• •	• •	••	116 1 9 38 13 1	4 12 0	111 5 9
70 71	Karuvakudi Melarangiyam	• •	• •	••	•••	••	٦	38 13 1	31 5 6	777
72	Kilarangiyam	••	:.	• • •	::	•••				
73		••	••		••		}	350 0 0	350 0 0	
74	, all Land	• •	••	• •	• •		[
75		••	••	• •	• •	• •	J	33 12 6		
76 77	Othuvarsengulan Nalvedangulam	ш	••	• •	••	••	• •	5 0 0	o o	33 12 6
78	A 1 (1)	••		•	••	••	•••	1,724 8 4	991 1 8	733 6 8
	~.							912 14 4	737 0 7	175 13 9
80		• •	• •	• •	• •		• •	1,315 4 8	721 10 7	593 10 1
81	Pirangulam	• •	• •	• •	• •	• •	• •	633 13 3 505 4 4	255 9 3 393 4 10	378 4 0
82 83	Vagaikulam Nandukachi	• •	••	• • •	••	• •	• •	365 0 8	393 4 10 66 3 7	111 15 6 298 13 1
84	T) 44- 11	• •	••	• •	• • • • • • • • • • • • • • • • • • • •	••	• •	650 7 11	455 9 3	194 14 8
85	A						• •	958 11 8	704 0 8	254 11 0
86	Puliyangulam	••	• •	• •	• •	• •	••	• •	••	••
87	(III). * *-3 11	• •	••	• •	• •	••	• •	·· 7 11 3	••	
88 89	en 1 1 1 1	• •	• •	••	• •	••	• •	7 11 3 180 6 5	ii o o	7 11 3 167 6 5
90	= - ' '	••		••	• •		• •	15,721 5 9	7,121 15 6	8,599 6 3
91			••	• •	• •	• •	• •	659 1 3	17 12 0	641 5 3
92		• •	••	• •	• •	• •	• •	1,481 7 9 52 3 5	376 5 11	1,105 1 10
93	36 17 1 —	• •	• •	••	• •	••	• •	52 3 5 2,757 3 6	41 3 5 2.014 9 5	11 0 0 742 10 1
95		• •	••	••	••	••	• •	2,814 4 7	1,370 10 5	1.443 l0 2
96								2,378 14 0	1,016 12 9	1,362 1 8
97			••	• •	••	• •	••	748 15 7	353 5 5	395 10 2
98			• •	• •	••	••	• •	1,817 2 8	1,434 0 3	383 2 5
99 100	Thuvarapathi Kuravakulam	••	••	• •	• •	• •	• •	522 9 0 1,211 14 2	306 0 0 658 13 7	216 9 0 553 0 7
101	Kattalangulam				••	• •	••	49 6 5	20 0 0	29 6 5
102	Ayan Pappankul	am.	• •		• •	• •	• •	8 1 5		8 1 5
	Kundukulam	••	••	• •	•• '	••	• •	1,887 10 6	721 1 3	1,166 9 3
	Vandavasi V. Pudukulam	• •	••	••	••	••		97 1 9 342 0 3	32 12 7	64 5 2
105 106		• •	• •	• •	••	••	••	342 0 3 28 10 9	60 10 6 4 0 0	281 5 9 24 10 9
	Pulvaikarai	••	••	•	•••	••	• •	4,169 5 9	3,280 12 0	888 9 9
108	Erumaikulam	• •	••	•••	• •	••	••	1,155 6 2	788 8 8	366 13 6
	Surangulam	• •	• •	• •	• •	• •	••	722 7 11	570 7 8	152 0 3
110		••	• •	• •	••	••	••	1,481 12 10	1,267 9 9	214 3 1
111 112	Kottaikarai Nedungulam	• •	••	••	••	••	• •	828 7 3 543 2 9	439 11 3 164 9 11	388 12 0 378 8 10
113	Thimmspuram	••	•••	••	• •	••	••	1,826 8 6	913 10 6	912 14 0
114	Meetherendal	••	••	••	••	••	• • • • • • • • • • • • • • • • • • • •	39 3 3	3 10 2	35 9 I
115	Sennavalpallem	••	• •	• •	• •	••	••	426 0 8	189 8 10	236 7 10
116	Avarangulam	• •	••	••	• •	••	••	25 8 9	••	25 8 9

Statement showing the Demand, Collection and Balance—cont. THUPPUVANAM TALUK—cont.

Santal	_e		PUVAN.	AM TAL	CK-cont.	a 11	
Serial number and name	OI AIII	age.			Demand.	Collection.	Balance.
					BS. A. P.	RS. A. P.	RS. A. P.
117 Muniyanendal	• •	• •		• •	88 12 10	50 4 2	38 8 8
118 Mallokottai	• •		• •	• •	82 6 10	61 14 6	20 8 4
119 Rakkangulam	• •	••	• •	••	469 10 5 314 6 2	56 13 11	412 12 6
120 Komberiyendal	• •	•••	• •	••	3.006 6 9	32 5 6 1,833 9 3	282 0 8
122 Siganendal	••	•••	• • •		389 0 4	226 0 10	1,173 13 6 162 15 6
123 Thoduvampatti	• • •	••			538 5 10	191 3 1	347 2 9
124 Kadambangulam		• •	• •	• •	439 2 3	197 2 8	241 15 7
125 Uppilikundu	• •		• •	• •	1,177 7 5	419 14 4	757 9 1
126 Kurandi	• •		••	• •	3,913 1 3	3,015 10 9	897 6 6
127 Arasakulam	• •	• •	• •	• •	2,491 15 8	1,392 0 11	1,099 14 9
128 Mangalam 129 Allarendal	••	••	••	• •	564 15 1 454 12 10	357 9 7 172 11 11	207 5 6
130 Pullur		• •	••	• •	354 0 11	171 14 4	282 0 11 182 2 7
131 Maniyapillai	•••	••	• • •	•••	521 10 11	58 5 10	463 5 1
132 Tiruvirundapuram					539 11 9	112 10 10	427 0 11
133 Kurukkulam		• •		• •	116 15 11	••	116 15 11
134 Idayankulam Taraganendal	• •		• •		138 0 3	138 0 3	
135 Pichampatti Puliyankulam	• •	• •	• •	• •	48 9 6	30 14 3	17 11 3
136 V. Nangur	• •	• •	• •	• •	4,440 7 7	1,779 7 4	2,661 0 3
137 Sirambur	• •	••	• •	••	330 3 4 70 4 5	239 8 8	90 10 8
138 Nalvedangulam	••	• •	••	••	2 13 6	4 4 3 0 8 0	66 0 2 2 5 6
139 Lapatniyendar	•••	••	•••	•••	- 10 0	V 8 V	
141 Amaipirakki		••	••	••	734 8 5	303 4 8	431 3 9
142 Pallavarendal					1048 11 6	475 0 10	573 10 8
143 Pappanam		• •	• •	• •	4,059 8 10	1,469 7 9	2,590 1 1
144 Arasappanendal	• •	••	• •	• •	428 7 11	112 0 9	316 7 2
145 Kambikudi		• •	• •	• •	12,377 5 9	6,645 3 11	5,732 1 10
146 Kallupatti	• •	••	••	••	717 0 10 389 7 0	566 8 1 379 5 11	150 8 9
147 Ariyanendai	••	••	••	••	368 / U	919 D TT	10 1 1
149 Melapanaivetti	•••		•••	•	6 2 1	2 10 2	3 7 11
150 Kilapanaivetti	••	••	••	••	0 13 9	0 9 0	0 4 9
151 Mukkudi	••	• •			2,716 5 10	790 7 2	1,925 14 8
152 Vadugangulam	• •	• •	• •	• •	1,399 6 4	557 3 9	842 2 7
153 Singulam	• •	• •	••	••	1,075 0 11	247 14 1	827 2 10
154 Kenjirangulam	• •	• •	- •	• •	1,901 12 9 955 2 0	1,277 11 6	624 1 3
155 Karungalakudi	••	••	••	• •	955 2 0 116 6 11	363 0 2	592 1 10
157 Mulliodai	••	••	•••	•••	223 9 5	67 9 6	116 6 11 155 15 11
158 Surampatti	••		••	• •	42 10 1	20 0 0	22 10 1
159 Musittakurichi			••		1,741 5 6	1,254 9 8	486 11 10
160 Naganendai	••	• •			654 15 2	301 10 7	353 4 7
161 Pethanendal	• •	••	• •	••	968 8 2	483 6 4	485 1 10
162 Kilakallangulam	••	• •	• •	• •	473 10 6	221 15 6	251 11 0
163 Madichanendal	• •	• •	• •	• •	186 5 10 2,149 5 3	112 2 2 699 5 5	74 3 8
165 K. Alangulam	••	•••	••	••	1,461 4 0	839 7 1	1,449 15 10 621 12 11
166 Maragathavalli	•••		•••	•••	613 10 6	409 4 10	204 5 8
167 Designmendal					853 14 6	604 0 4	249 14 2
168 Nayar Puliyangulam	• •				95 11 8	50 0 0	45 11 8
169 North Tiruppachethi		• •		• •	4,873 0 0	4,873 0 0	
170 South Tiruppachethi	• •	• •	• •	• •	2,683 0 0	2,683 0 0	
171 Sembarayanendal	••	••	• •	••	115 0 0 685 0 0	115 0 0 685 0 0	••
172 Devasthanam Tiruppachethi 173 Kothangulam	••	••	• •	• •	685 0 0 1,509 0 0	685 0 0 1,509 0 0	• •
174 Saluppanodai	• •	• •	••		206 0 0	206 0 0	* *
175 T. Alangulam	::		• • •	••	917 0 0	917 0 0	• •
176 Kilachorikulam	• •			••	532 0 0	532 0 0	••
177 Pichaipillaiyendal	• •	• •			311 0 0	311 0 0	
178 Piramanur	••	••	• •	• •	4,083 0 0	4,083 0 0	
179 Piramanur Ulkadai	• •	• •	• •	• •	195 0 0	195 0 0	4.4
180 Piramanur Darmasanam	••	• •	• •	• •	287 0 0	287 0 0	
181 Sembarayanendai	••	• •	• •	••	59 0 0 11 0 0	59 0 0	
182 Pichaipillaiyendal 183 Kilachorikkulam	• •		••	••	34 0 0	11 0 0 34 0 0	• •
for witnesser		• •	• •	• •	~~ v v	0 1 0 0	••

Memorandum by the Mittadar, Thirumalainaickenpudukudi Mitta (Camp Palamcottah), dated 7th January 1938.

திரும**ீல** நாயக்கன் புதுக்குடி மிட்டா ஜமீன் திராமம். திருநெல்வேலி ஜில்லா.

சங்கர நயினர்கோவில் தாலூகா.

சென்னே சட்டசபை பார்விமெண்டுக் கமிட்டியார் அவர்கள் கேட்டிருக்கும் **பாயிண்டுக**ளுக்கு ஸ்டேட்மெண்டு :—

^{1.} இந்த பிட்டாவிலுள்ள நெம்பர் நிலங்கள் 1289-ம் பசலிவரை வாரப்டத்து நிலங்களாக இருந்து வந்தது. அதர்க்குப்பின் அநேக நிலங்கள் வாமிதாக்குரிப்பிட்டு தர்க்காலக்கட்டுக்குத்தகை யாகவும் சொர்ப்ப நிலங்கள்மட்டும் வாரப்பிரிவு நிலங்களாகவும் 1323-ம் பசலிவரை இருந்து வந்தது. அதை மாற்றி 1324-ம் பசலி முதல் ஜெ நிலங்களில் எத்த2ன போகம்பயிர் சாகுபடி

செய்தாலும் என்ன மாசூல் சாகுபடி செய்தாலும் அதர்க்கு சாஸ்பதமான தீர்வை யேர்ப்படுத் நிக கொடுக்கவேண்டுமென்று குடிகள் மீட்டா தாரவர்களிடம் கேட்டுக்கொண்ட தின்பேரில் அவர்களும் சம்ம நித்து இருவர்களும் ஒன்றுசேர்ந்து நீர்ப்பாசனங்களேக் கவனித்தும் நிலத்தின் தாரதம்மியங்களேக் கவனித்தும் அந்தந்த நிலங்களுக்கு தக்காப்போல் சாஸ்பதமான தீர்வை விதித்து ஷெ தீர்வையை வருஷந்தோரும் நிருட்சேபீணயாய் செலுத்திவரவேண்டுமென்று ரிஜிஸ்டர் தஸ்தோவேஜுகள் முடித்து அந்தப்படி குடிகள் மீட்டாதாரவர்களுக்கு தீர்வை செலுத்திவருகிறுர்கள்.

குள	ரங்களின்	பெய	π .			விஸ்தீர்னம்.	Bre	ඛැයි∂ නක	தின் 1 ஜு ரேட் 1 க் கு
						ஏ . செ.	ჟ.	øį.	വെ.
(1) பெரியசடையனேரிகுளம்	• •	. •	• •	• •		418-72	11	2	0
(2) சின்னச்சடையனேரி			• •			83.44	5	11	10
(3) காஞ்சுரபத்திக்குளம்						70-46	14	11	9
(4) சமுத்திரம்குளம்						161-27	12	10	8
(5) கருப்பங்குளம்						96-36	9	11	10
(6) கட்டகளக்குளம்						57-88	6	10	8
(7) சொக்கன்பேரிக்குளம்					٠.	46.42	7	11	5
(8) தாதன்பட்டிக்குளம்				. •	• •	24.12	7	8	0
(9) சூரியநாராயணப்பேரி						26.43	6	14	0
(10) தொண்டமன்ஞர்குளம்						52 06	5	8	3
(11) சப்போடைக்கால்						6-27	12	5	8
(11) 00000000000000000000000000000000000			_						
			கி க மெ	ளத்தம்	• •	1,043-43			

- கவர்ண்மெண்டிலிருந்து அப்போதைக்கப்போது ஏற்படுத்தும் செஸ்களில் பாதி குடிகளிடம் வகுல்செய்தும் பாதி பிட்டாதாரவர்கள் சொந்தத்திலிருந்தும் செலுத்திவரப்படுகிறது.
- 3. இந்தக் கிராமத்தில் பெரியசடையனேரிக்குளம் சின்னச்சடையனேரிக்குளம் இந்தக்குளங் களுக்கு கோட்டையில் ஆறு, வாழையில் ஆறு இவைகளிலிருந்து தண்ணீர் வருகிறது. காஞ்சுருத்திக்குளம், சமுத்திரம்குளம், கருப்பங்குளம், கட்டிக்குளம், சொக்கன்யேரிக்குளம் இந்தக்குளங் களுக்கு வாழையில் ஆற்றிலிருந்து தண்ணீர் வருகிறது. தாதன்பட்டிக்குளம், சூரியநாராயணப் பேரிகுளம் இந்தக்குளங்களுக்கு சொக்கம்பட்டி ஐமீன் கர்ப்பக நாக்கிமுந்தல் மில் ஓடைகளிலிருந்தும் மாளுமாரி ஓடைகளிலிருந்தும் தண்ணீர் வருகிறது. தொண்டமன்குள் குளத்துக்கு மில்விலிருந்து வரப்பட்ட ஓடைகளிலிருந்து தண்ணீர் வருகிறது சம்போடைக்கால் பாசனத்துக்கு கோட்டையில் ஆற்று தண்ணீர்பாய்கிறது. குளங்களின் ஸ்திதிகீள கவனித்து அதற்கு தக்கபடி மருமத்துகளும் கால்வாய்களில் வருஷந்தோரும் செய்யவேண்டிய மருமத்துகளும் பிட்டாதாரவர்களால் ஒவ்வொருகுளத்திலிருந்து கிடைக்கிற வரும்படியிலிருந்து சுமாராக 10-ல் 1-பங்குவரை செல்வு செய்து வரப்படுகிறது. கண்மாய் நீர்ப்பிட்டி நிலத்திலிருந்து 68 செண்டு நிலம் மட்டும் சாகுபடிக்கு மாற்றிக்கொடுக்கப்பட்டிருக்கிறது.
 - 4. 1908-ம் வருஷத்திலிருந்து புரம்போக்கு நிலங்கள் ஒன்றும் சாகுபடிக்கு மாற்றப்படவில்லே.
- 5. ஜமீன் மானியூல்படி 1-ம் நம்பர் கணக்கும் அயன் 10-ம் நம்பர் கணக்கை அனுசரித்து. புள்ளித்தீர்வைக்கணக்கும் மற்றும் அயன் கணக்குகளே அனுசரித்தும் பணவசூல் கணக்குகளும் வைக்கப்பட்டிருக்கிறது.
- 6. இந்த மிட்டாவில் (1) திருபவ நாயக்கன் புதுக்குடிக்கிராமம், (2) மஜரு அய்யபுரம் கிரர் மம். இந்த இரண்டு கிராமங்களுக்கும் தனித்தனி கணக்கு கிடையாது. ஒரே மொத்தமாய் கணக்கு வைக்கப்பட்டிருக்கிறது. 1346-ம் பசலிக்கு மொத்தம் டிமாண்டு ரூ. 14,328–3–8. இதை பூருவும் வசூலாய் வருகிறது.
- 7. பட்டா தார்கள் நஞ்சை நிலங்களே சிலர் சொந்தமாய் சாகுபடி செய்கிருர்கள். சிலர் பயிர் சாகுபடிக்கு சமுசார்களுக்கு அடைத்து நிலத்தின் நைப்பு திப்புகளே கவனித்து சில இடங்களில் மாசூலே மேல்வாரத்துக்கு 3 பங்கும் குடிவாரத்துக்கு 1 பங்கும் சிலயிடங்களில் மேல்வாரத்துக்கு இரு பங்கும் குடிவாரத்துக்கு இரு பங்கும் கிலயிடங்களில் மேல்வாரத்துக்குப் பாதியும் குடிவாரத்துக்கு பாதியுமாகவும் பிரித்துக்கொள்கிறுர்கள். சிலர் பாட்டத்துக்கு அடைத்து நிலத்தின் நைப்பு திப்புகளே கவனித்து ஒரு கோட்டை விரைப்பாடு அதாவது 1 எக்கர் 62 செண்டு நிலத்துக்கு நெல் சுமார் 5 கோட்டை முதல் 10 கோட்டைவரை மேல்வாரத்துக்கு கொடுக்கும்படி. பாட்டத்துக்கு அடைக்கி முர்கள்.
 - 8. இந்த பிட்டாவில் இல்லே.
- 9. இந்த பிட்டாவில் பாரெஸ்ட்டு 1,615 எக்கர் வரையிருக்கிறது. ஷை பாரெஸ்டை இருபங்காக பிரித்து ஒரு பங்கை 6 பாகங்களாகவைத்து வருஷந்தோறும் ஒரு பாகத்தை வெட்டிக்கொன்னும்பட்டி பிட்டாதாரவர்களால் கட்டுக்குத்தகைக்கு விடப்பட்டிருக்கிறது. இது முடிந்தபின் மறு பங்கை இதே மாதிரி பாகம் வைத்து கட்டுக்குத்தகைக்கு விடப்படுகிறது. கட்டுக்குத்தகை மெடுத்து அந்தந்த வருஷம் வெட்டுகிற காட்டில் மட்டும் பலசாதி மரங்களில் பட்டாதார்களுக்கு மட்டும் விபசாயத்துக்குரிய உள வேத்தினம் குளே முதலிய சாமான்களுக்கும் ஒவ்வொரு வாரமும் வியாழக்கிழமை தோறும் த**ேவத்**

ரு. அ. பை.

LANDHOLDERS' STATEMENTS-PART III Jothilnayakanur **Zamin**

்கமை படுகை விறகு பெடுத்துக்கொள்வதற்கும் பிட்டாதாரவர்களிடம் இணும் பெர்பிட் வாங்கி யெடுத் துக்கொள்கிருர்கள். ஷெ கட்டுக்குத்தகையில் ஷெ இணும் பாஸ் நீங்கலாக கட்டுக்குத்தகைக்கு விடப்பட் டிருக்கிறது. வெட்டுகிற பாகம் தவிர மற்ற பாரெஸ்டுயிடங்களில் யாரும் பிரவேசிக்கக்கூடாது. கட்டு குறுக்குறது. கூடிப்படிற்றக்காலங்களில் தவேச்சுமை விரகுக்கு சுமை 1-க்கு அரை அணு முதல் 1 அணு வரை தீர்வை வசூல் செய்சிருர்கள். பாரெஸ்ட்டு கூப்பு தவிர மற்ற யிடங்களில் ஆடு மாடுகள் மேய்வதற்கு மாடுகளுக்கு உருப்படி 1-க்கு 4 அணுவும் ஆடுகளுக்கு உருப்படி 1-க்கு ரூ. 0-1-6 தீர்வை **யும்** வசூலிக்கப்பட்டுவரு இறது.

- 10. பண்ணே நிலங்கள் இல்லே.
- 11. சர்வே செய்யப்படவில்லே. பைமாஸ் ஆயக்கட்டு வுழுகு கணக்குப்படி கணக்குகள் சரியா**ம**் வைக்கப்பட்டிருக்கிறது.

இந்த மிட்டவை 188**2-ம் வருஷத்தில் அ.** ராமசாமி செட்டியார் **இடமிருந்து** தி**ரு**நெல்வேவி' ஜிஸ்லா, நேமான் கத்தோலிக் மிஷியனுக்காக சுப்பீரியர் ரெவரென்ற எல். வொடியர் சுவாமீ **யவ**ர்களா**ல்** கினரயத்துக்கு வாங்கப்பட்டது.

Memorandum by the Zamindar of Jothilnayakanur.

மதுரை ஜில்லா, திருமங்கலம் தாலூகா, ஜோத்தில்நாயக்கனூர் ஜமீன்தார் குருநாதசாமி ஜோத்தில் நாயக்கரவர்கள் எழுதலான ஸ்டேட்டுமெண்டு.

சமுகம் ஆபீஸ் கான்பிடென்ஷியல் நெ. 74/37 G, 1937-ம்ஞு டிசம்பர்**மீ 8டை யுள்ள** உத்திரவுக்கு நான் தெரிவித்துக்கொள்ளுகிற பதில் விபரமாவது.

1. புஞ்சை விஸ்தீர்ணம் குளி 1-க்கு அதாவது 60 செண்டு நிலத்திற்கு அடியில்கண்ட தாரஃண வீதம் தீர்வை அனுஷ்டானத்திலிருந்து வசூலிக்கப்பட்டு வருகிறது. எவ்வித புஞ்சை பயிர் சாகுபடி செய்யப்பட்டாலும் கீழ்கண்ட தீர்வை அனுஷ்டானத்திலிருந்து வருகிறது. சாகுபடி க்கு வசதி மழை ஜலம்.

					,	
(a) புஞ்சை,	குளி 1-க்கு	மணல் 1 தரம் தீர்வை பணம் 4-க்கு			0 13	7
	௸	மணல் 2 தரம் தீர்வை பணம் 31-க்கு			0 11 3	10
	ணி	மணல் 3 தரம் தீர்வை பணம் 3-க்கு			0 10	2
(b) புஞ்சை,	குளி 1-க்கு	சாளே 1 தரம் தீர்வை பணம் 31-க்கு			0 11	10
	ஷ	சரின் 2 தரம் தீர்வை பணம் 3-க்கு	••		0 10	2
	ஷ	சரளே 3 தரம் தீர்வை பணம் 21-க்கு			0 8	5
(c) புஞ்சை,	குளி 1-க்கு	களர் 1 தரம் தீர்வை பணம் 3-க்கு			0 10	2
	ஷ	களர் 2 தரம் தீர்வை பணம் 2½-க்கு			0 8	5
	ஷ	களர் 3 தரம் தீர்வை பணம் 2-க்கு			0 6	9
(d) புஞ்சை,	குளி 1-க்கு	படுகை 1 தரம் தீர்வை பணம் 5-க்கு			1 1	0
	ழை	படுகை 2 தரம் தீர்வை பணம் 41-க்கு			0 15	3
	ஷ	படுகை 3 தரம் தீர்வை பணம் 4-க்கு			0 13	7
(e) புஞ்சை,	குளி 1-க்கு	கரிசல் 1 தரம் தீர்வை பணம் 6-க்கு			14	4
	ஷ	கரிசல் 2 தரம் தீரவை பணம் 51-க்கு			1 2	8
	രു	கரிசல் 3 தரம் தீர்வை பணம் 5-க்கு			1 1	0
இ ம்கண்ட இர்வை	வீகம் காண	ரி 1-க்கு அதாவது 135 செண்டு உ	ன்ன நஞ்சை	கண்ப	ו ב מוח	ாச ன
கிலக்கிற்கு அடியி	ிற்கண்ட கீர்க	வை எற்பட்டு அனுஷ்டானத்திலிருந்த	து வருகிறது.	W 2001. Z		
			,		e =	77
(4) நஞ்சை		படுகை 1 தரம் தீர்வை பணம் 30-க்கு	••	• •	_	11
(1)	<i>60</i> 44	படுகை 2 தரம் தீர்வை பணம் 26-க்கு	••	• •	5 8	4
(0) நஞ்ணை		கரிசல் 1 தரம் தீர்வை பணம் 30-க்கு	••	• •		11
	624 C	கரிசல் 2 தரம் தீர்வை பணம் 221-க்கு	• •	• •	4 12	3
i.	624	கரிசல் 3 தரம் தீர்வை பணம் 18-க்கு	• • • •	• •	3 13	1
(c) நஞ்சை,		களர் 1 தரம் தீர்வை பணம் 121-க்கு	••	• •	2 10	5
	ஷ	களர் 2 தரம் தீர்வை பணம் 10-க்கு	• • • •	• •	2 1	10
	70 · .	0				~

தானிய ரூபமாக தீர்வை வகுலிக்கப்படுவதில்லே. மேல்கண்ட தீர்வை வீதங்கள் ஞாபகத்திற்கு **எட்டாத வெகு** காலமாய் **அனுஷ்டானத்**திலிருந்து வருபிறது.

- 2. இந்த ஜெமீனில் பட்டாதார்கள் செலுத்துகிற தீர்வைக்கு ரூபாய் ஒன்றுக்கு லாண்டு சென்-பை 9 வீதமும் வித்தியாவரி ரூபாய் ஒன்றுக்கு 2½ பை வீதமும் விதித்து வசூலாகி வருகிறது.
- 3. ஜோத் தில் நாயக்கனூர் ஜமீன் எஸ்டேட்டில் ஒரு கண் மாய் இருக்கிறது. அதன் கண்மாய் கரை, மடை வகையரு நல்ல நிலமையில் இருக்கிறது. ஷே கண்மாய் சிறு கண்மாயானபடியால் அப்போதைக்கப்போது ஜமீன் தாரவர்களால் செய்யப்படவேண்டிய ரிப்பேர் பாதுகாப்பை ஜமீன் தார் நேரில் ஆள் விட்டு வேலே செய்து ரிப்பேர் செய்யப்பட்டுவருகிறது. ஷெ சிலவு சராசரி வருஷம் ஒன்றுக்கு சுமார் கு. 35-0-0, முப்பத்தி ஐந்து ரூபாய் சிலவாகும். ஷெ கண்மாய் நீர்பிடி (அடித் தரை) நிலத்தை சாகுபடிக்கு ஒருவருக்கும் விடப்படுவதில்லே.
- 4. ஜோத்தில்நாயக்கனூர் ஜமீனில் 1908-ம் இருத்திலிருந்து புஞ்சை, குளி 85—12—2 எண் பத்தி ஐந்தேமுக்காலுக்கும் அரை வீசம் குளி நிலம் தருசிலிருந்து விவசாயத்திற்கு விடப்பட்டிருச் சிறது. நஞ்சையில் தருசிலிருந்து காணி 0—4—1 காலும் கால்வீசம் விவசாயத்திற்கு விடப்பட் டிருக்கிறது.

- 5. இராம அடங்கல், சிட்டா, 6 நெ. கணக்கு பட்டயம் பேரீஸ்த்து, வரியேர், தண்டல், ொக்க விரசு வகையருவும் வைக்கப்பட்டு கணக்கெடுத்துவரப்படுகிறது.
- 6. ஜோதில்நாயக்கனூர் எஸ்டேட்டுக்குச் சேர்ந்த நெ. 1 ஜோதில் நாயக்கனூர் சிராமத்தில் ஜமீன் பண்ணே தவிற டிமாண்டு ரூ. 1,089-13-5. ஷே சிராமத்தில் வசூல் ரூ. 1,043-9-7. ஷெ ஜமீன் நெ. 2 எறுமாற்பட்டி சிராமத்தில் பண்ணே தவிற டிமாண்டு ரூ. 1,071-10-1. ஷெ சிராம வகுல் ரூ. 1,025-8-1.
- 7. இந்த ஜெமீன் பட்டாதார்கள் தாங்களே தங்கள் நிலங்களே சொந்த சாகுபடி செய்கிறூர்கள். குத்தகைக்கு விடுவதில்லே. எதாவது சில பட்டாதார்கள் தங்கள் நஞ்சை புஞ்சையை வாரத்திற்கு விடுவார்கள். அதன் மகசூலில் பாதி பட்டாதார்களுக்கு கிடைக்கும்.
- 8. எஸ்டேட்டுகுள்ளிருக்கிற செட்டிலானதும் கவர்ன்மெண்டாறுல் சர்வே செய்யப்பட்டு தனித்தனி சர்வே நம்பர் ஏற்படுத்தி கவர்ன்மெண்டாறுல் தீர்வை ஏற்படுத்தி சுவர்ன்மெண்டார் தீர்வை வசூ லித்துவருகிற கணக்கு மானிபம், நாட்டாண்மை மானிபம், காவல் மானிபம் வகையறுவு த அடி யில் கண்டபடி பலவிதமான தீர்வை வீதம் கவர்ன்மெண்டார் வகுவித்து வருகிறுர்கள்.

ஜோத்தில்நாயக்கனூர் எஸ்டேட்டில் சர்வேயாகி செட்டிலான புஞ்சை—

					ளூ. அ. பை.
(a) புஞ்சை, மானியம்,	மணல் 2 தரம் எ க்கர் 1-க்கு தீ ர்வை			٠.	180
(b) 4 (c) (c) (d) (d) (d) (d) (d) (d) (d) (d) (d) (d	மணால் 3 தரம் ஏக்கர் 1-க்கு தீர்வை	• •			1 4 0
வை	மணல் 3 தரம் ஏக்கர் 1-க்கு தீர்வை				160
வெ	மணல் 3 தரம் ஏ க்கர் 1 -க்கு தீர்வை				1 3 0
(b) புஞ்சை, மானியம்,	கரிசல் 2 தேரம் ஏக்கர் 1-க்கு தீர்வை	٠.			2 10 3
രൂ '	காரிசல் 3 தரம் ஏக் கர் 1-க்கு தீர்வை	• •			2 5 0
ക്ഷ്	கரிசல் 3 தரம் எக்கர் 1-க்கு தீர்வை	• •			270
ஷ	கரிசல் 3 தரம் வக் கர் 1-க்கு தீர்வை	• •		• •	2 12 O
ஷ	கரிசல் 3 தரம் ஏக்கர் 1-க்கு தீர்வை	• •		• •	2 10 8
(c) பஞ்சை, மானியம்,	படுகை 2 தரம் ஏக்கர் 1-க்கு தீர்வை	• •			2 4 0
രെ	படுகை 3 தரம் எக்கா 1-க்கு தாவை	• •		• •	1 1 1 0
(ம்) புஞ்கச, மானியம்,	களர் 1 தரம் ஏக்கர் 1-க்கு தீர்வை	• •	• •	• •	1 4 0

கவர்ன்மெண்டார் தீர்வை வசூலித்துவருகிற செட்டிலான சர்வேயான மானிய நஞ்சைக்கு அடியில் கண்ட தீர்வை வீதம் கவர்ன்மெண்டார் வசூலித்து வருகிருர்கள்.

ஜோத்தில்நாயக்கனூர் எஸ்டேட்டில்—

									ლ.	. 9≀.6	തധ.
(a) நஞ்சை,	கரிசல்	1 தரம்	ஏக்கர்	1-க்கு	<i>தீர்வை</i>	 		 	5	10	0
வெ	கரிசல்	2 தரம்	ஏக் கர்	I-க்கு	<i>தீர்</i> வை	 	• •	 	4	8	0
(b) ந <i>ஞ்சை</i> ,	படுகை	1 தரம்	ஏக்கர்	1-க்கு	தீர்வை	 	• •	 	5	3	4

- 9. ஜோத்தில்நாயக்கனூர் ஜமீன் மீல பாரஸ்ட்டு ரிசர்வ் செய்யப்பட்ட மீல விஸ்தீர்ணம் குளி 4,995—7—0 நாலாயிரத்தி தொளாயிரத்து தொண்ணூர்ற்றி அஞ்சேகாலே முண்மாகாணி குளி (குளி 1-க்கு செண்டு 60 வீதம்) ரிசர்வ் இல்லாத மீல இல்லே. இந்த மீலேகளின் சில்லரை மகசூல் (குளே, தரகு, பட்டவிறகு) குத்தகைக்கு விடப்பட்டுவருகிறது. வேடி குத்தகைதாரருக்கு தீர்வை கொடுத்து ஷெ சாமான்கள் எடுத்துக்கொள்வார்கள். ஆடுகள் வெடி மீலேயில் மேய்ந்தால் துண்டத் திற்கு ஒரு ஆட்டுக்கிடாய் கொடுப்பார்கள். மாடுகள் மீலக்குப் போவதில்லே. கல், சாளே, பச்சை மரங்கள் ஜமீன் ஆபீசில் லேசன்ஸ் வாங்கி எடுத்துக்கொள்வார்கள்.
- 10. ஜமீன் பண்ணே நிலத்தின் விஸ்தீர்ணம் புஞ்சை, குளி 191—8—3. நஞ்சை காணி 12—5—2. இந்த பண்ணே நிலங்கள் புருதீனமாய் வெகுகாலமாய் இருந்துவருகிறது.
- 11. இந்த எஸ்டேட்டில் சொந்த சர்வேயாவது, அல்லது கவர்ன்மெண்டு சர்வேயாவது கிடையாது. தவிறவும் இத்துடன், இந்த எஸ்டேட்டுக்கு கொடுக்கப்பட்ட சன்னத்னுடைய காப்பி ஒன்று அனுப்பியிருக்கிறேன். இந்த எஸ்டேட்டு ஞாபகத்திற்கெட்டாத வெகு காலத்திற்கு முன் உண்டானது. என் முன்னேர்களே இந்த ஊரைஸ்தாபித்து அவர் பெயருல் ஜோத்தில்நாயக்கனுர் என்று பெயர் வைத்திருக்கிருர்கள். மதுரை ஜில்லாவிலுள்ள ஜமீன்தார்களில் பெரும்பாலும் நாயக்கர் என்ற வகுப்பார் பிரதானமாய் இருக்கிறது. அந்த ஜெமீன்கள் ஸ்தாபிக்கப்பட்ட காலத்திலேயே இந்த ஜெமீன்யும் என் முன்னேர்கள் ஸ்தாபித்து ஆண்டு வம்ச பரம்பரை பாத்தியதையாய் "இம்பார்ட்ட பிள்" எஸ்டேட் வாரீஸ் பாத்தியதைப்படி ஆண்டு அனுபவித்து வருகிறேன்.

மேல்கண்ட விபரங்கள் யாவையும் நான் பூர்ண கவனம் செலுத்தி எழுதியிருக்கிறேனென்ற விபரம் தெரிவித்துக்கொள்ளுகிறேன்.

Sunnud-i-Milkeut Istimrar, or Deed of Permanent Property, granted by the Right Honorable the Governor in Council of Fort Saint George, on behalf of the Right Honorable the Secretary of State for India in Council.

To Muthuswamy Jothilanaiker Zamindar of Jothilanaikenur.

Whereas for a long series of years your Estate of Zothilanaikenur, consisting of villages herein after named, has been held on a terminable tenure by yourself and your predecessors, and whereas the Government have now determined to confer on you a permanent property in it, it is hereby declared that the assessment of your estate has been fixed from the com-

mencement of fasli 1281 at the annual sum of Rs. 1,070-3-11 which said sum of Rs. 1,070-3-11 shall be, and is hereby accordingly declared by this Sunnud to be the permanent annual Jumma of your estate, payable in the current coin of the realm, in fixed monthly instalments, agreeably to the separate Kistbundy signed by you.

- 2. This permanent assessment of the land tax on your estate is exclusive or the revenue derived from the manufacture of sale of salt and saltpetre; exclusive of the Sayer, or duties of every description, whether by sea or land, the entire administration of which the Government reserves to itself; exclusive of the Abkari or tax on the sale of spirituous liquors and intoxicating drugs, exclusive of the excise which is or may be levied on commodities or articles of consumption; exclusive of all taxes, personal or professional, as well as of those from Markets, Fairs, and Bazaars; exclusive of Lakhraj lands (lands exempt from the payment of public revenue) and of all other alienated lands paying a small quit-rent (which quit-rent, unchangeable by you, is included in the assets of your estate); and exclusive of all lands and roosooms heretofore appropriated to the support of Village and Police Establishments. The Government reserves to itself the entire exercise of its discretion in continuing or abolishing, temporarily or permanently, the articles of revenue included, according to the oustom and practice of the country, under the several heads above stated.
- 3. You shall regularly pay in all seasons the amount of the permanent assessment above fixed; the remissions which may have occasionally been granted according to the custom of the country on account of drought, innundation, or other calamity of the season shall now cease and never be revived, and if you should fail to discharge your engagements, your estate and your personal property shall be answerable for the consequence of such failure.
- 4. In the event of your failure, and as often as you shall fail to pay the amount of your permanent assessment according to the monthly instalments set forth in your kistbundy hereinbefore referred to, all arrears of revenue due by you shall be recoverable under and in the manner provided for the recovery of arrears of revenue due by defaulters not holding a Sunnudi-i-Milkeat Istimrar or other similar instrument, by the Madras Act Number Two of 1864, entitled an Act to consolidate the Laws for the recovery of arrears of revenue in the Madras Presidency, or by any law which may be hereafter enacted for the same purpose.
- 5. You shall be at free liberty to transfer without the previous consent of Government or of any other authority, to whomsoever you may think proper, either by sale, gift, or otherwise, your proprietary right in the whole or in any part of your estate, such transfers of your land shall be valid and recognized by the Courts and officers of Government, provided they shall not be repugnant to the Mahomedan or the Hindu Laws, or to the regulations of the British Government; but unless such sale, gifts, or transfer shall have been regularly registered at the office of the Collector, and unless the public assessment shall have been previously determined and fixed on such separated portions of your estate by the Collector, such sale, gift or transfer shall be of no legal force or effect, nor shall such transactions exonerate you from the payment of any part of the public land tax assessed on your entire estate previously to such transfer, but your whole estate shall continue to be answerable for the total land tax, in the same manner as if no such transaction had occurred.
- 6. In the event of the sale of any part of your estate for the liquidation of arrears of the assessment, or in satisfaction of the decree of a Court of Judicature, or in the event of the transfer of any part of your estate by gifts, sale, or otherwise you shall furnish the Collector with true and correct accounts of your entire estate and of the portion of your estate to be so separated for a period not less than the three years preceding such sale or transfer, in order that the due proportion of the public revenue may be fixed thereon. The assessment to be settled on the separated parts of your lands shall always bear the same proportion to the actual produce of the separated portion as the total permanent Jumma on your estate bears to the actual produce of the whole estate; so that, if the accounts to be furnished by you shall be correct, no partial assessment can happen, nor any increase of the fixed Jumma be ever made under whatever changes or improvements your interests or your pleasure may lead you to introduce into the estate.
- 7. In order that you may at all times be enabled to comply with the conditions of the 6th article of this Sunnud, by which you are bound to furnish true and correct accounts of your estate when required by the Collector, you shall support to the regular and established number of curnums in the several villages of your estate. The curnums shall be appointed from time to time by you, and shall obey all regular orders issued by your authority, but they shall not be liable to be removed from their offices, except by the sentence of a Court of Judicature, or the order of an Officer of Government, as may be determined by law. In the event of your having, or of your under-farmers, tenants, or ryots having cause of

complaint against the curnum of any village for a breach of duty, you shall be at liberty to institute, at your own peril, a suit in any Court of competent jurisdiction for the purpose of bringing such curnum to trial and punishment; but in the event of your dispossessing a curnum of his office without such previous regular process, or without the order of a competent officer of the Government, you shall be liable to make such satisfaction for the injury as any Court of competent jurisdiction may decree. Where a curnum may be dismissed from his office by the sentence of a Court of Judicature, or the order of an officer of Government, you shall in the first instance, select a successor from the family of the last incumbent, provided any member of that family shall be capable of the duty of curnum; but if no member of it shall be capable of discharging that duty, you shall exercise your discretion in the appointment of a proper person. The name of the person appointed to succeed shall be reported to the Collector.

- 8. You shall aid and assist the officers of Government in apprehending and securing offenders of all descriptions; and you shall inquire and give notice to the Magistrate or all robbers or disturbers of the public peace who may be found or who may seek refuge in your estate.
- 9. You shall enter into engagements with your ryots for a rent either in money or in kind, and shall, within a reasonable time, grant to each ryot a puttah or cowle, clearly defining the amount to be paid by him and explaining every condition of the engagement, and you shall grant or cause to be granted; regular receipts to the ryots for all discharges in money or in kind made by them to you or for your account. If after the expiration of a reasonable period of time from the execution of your Cabooleat, you shall neglect or shall refuse to comply with the demand of your under-farmers or ryots for the puttahs and receipts abovementioned, you shall be liable to be sued in any Court of competent jurisdiction, and you shall also be liable to such damages as may be decreed by such Court to the complainant.
- 10. Continuing to conform to the above stipulations, to render allegiance to the British Government and to obey all the Laws and Regulations which are now, or may be hereafter in force in British India, you are hereby authorized and empowered to hold in perpetuity to your heirs, successors and assigns at the permanent assessment herein named the Estate of Zothilanaikenur.
 - 11. List of villages composing the estate of Zothilanaikenur.
 - 1. Zothilanaikenur.
 - 2. Yeramarpatti.

Given in Fort Saint George this seventh day of November 1871 by the Right Honorable the Governor in Council on behalf of the Right Honorable the Secretary of State for India in Council.

(Signed) Napur.

(True copy)

OURDNATHASWAMI JOTHIL NAYAKAR,

Zamindar.

Memorandum by the Zamindar of Idaiyakottai, Madura district, dated 30th January 1938.

- 1. In this camin cash rent is in vogue from time immemorial and the rates of rent have been fixed during the time of settlement of Dindigul Palayams with reference to the quality and fertility of the soil of each field taking into account the number and nature of crops grown on garden lands and the same rates still continue without any change or dispute between both tenants and landholder. For a second crop grown on a single crop wet half of the taram wet assessment is fixed. Peishkash has been fixed on the basis of the above rates of rent. A kind reference is solicited to the Madura District Gazetteer which will throw more light as to how the rates of rent were fixed. Volume I of the Fifth Report of the Select Committee of the Parliament may also be kindly perused. Vide statement No. 1 enclosed.
 - 2. No customary fee other than the rent is collected from the ryots.
 - 3. Vide statement No. 2.
 - 4. 884 acres, 33 cents.

- 5. Vide statement No. 3.
- 6. Vide statement No. 4.
- 7. Vide statement No. 5.
- 8. Vide statement No. 6.
- 9. Vide statement No. 7.
- 10. Vide statement No. 8.
- 11. Asmoish survey has been made in fasli 1316 when this zamin was under the management of Court of Wards. Plotted Field measurement books, key maps, and land registers then prepared, are kept up.

General.

I enclose herewith a copy of my Sannad-I-MILKIYAT ISTIMBAR granted by the Government in the year 1871, duly signed by me.

2. My zamin has been impartible one from time immemorial and is also included in the schedule of Act II of 1904, and I am a direct decendant and the zamin has been in possession from the time of my forefathers for over four centuries past. As regards the historical documents and titles, I solicit a kind reference to the old Hindubi and Kanarese records that will be available with the Government. I assumed charge of may zamindari from the management of Court of Wards in the year 1909. The estate is being administered with the hearty co-operation of my tenants without any suits being filed either by the estate or by the ryots ever since the date of my assumption.

[Illegible], Zamindar.

QUESTION No. 1.

Statement showing the rates of rent prevailing in villages in the estate of Idaiyakottai, Madura district.

Wet (tanks).							Garden (wells).						Dry (manavari).							
	Tai	am at	d qual	ity		Rat per ac		T		nd qualit e soil.	y	R. per	ate acr	ъ.	Ta	ram an of the	d qual	lity		ate acre.
		C	L)			(2)			(3)			(4	l)			(5)		(6	J)
						B.S. 4	. P.					RS.	▲,	P.					RS.	A. P.
6 P	anams			••		2 2	9	2 P	anams		••	0 1	1	7	1 P	anam		• •	0	5 10
71	**	••	••	••		2 11	Б	4	**	••		1	7	1	2	26	••		0 1	1 7
10	**	••	••	••	••	8 9	10	6	23		••	2	2	9	3	**	••		1	1 4
121	**	••	••	••	••	4 8	6	8	,,	••	••	2 1	4	3	4	33		••	1	7 1
		Per 1	culi,				P	10 er kull.	**			3	9 1		5 100 H	21		••	1 1	2 11

Wets.—One Panam is equal to Re, 0-3-4 per kuli and one kuli is is equal to 59 cents.

Whether rent is paid in kind or in	Nature	e and number of crops rai	Date since which the existing rates of rent have been in force	Whether the rent was enhanced and if so, when and		
oash.	Wet.	Garden.	Dry.	and their prior history.	how?	
(T)	(8)	(9)	(10)	(11)	(12)	
In each from time immemorial.	Paddy Cholam. Bagi. Betels. Plantains. Turmeric. Sugarcans. Cotton, Etc.	Tobacco Cotton. Chillies. Cholam. Ragi. Thenai. Groundnut. Betels. Plantains. Turmeric. Brinjairs. Onions. Sugarcane. Sweet root. Gingelly, Etc.	Cotton Groundnut, All grams. Cholam. Gingelly. Castor seeds. Samsi. Varagu. Cumbu, Etc.	During the time of Settlement and from time imme- morial.	Never enhanced. The rates fixed during the time of settlement continue without any change or dispute by both tenants and landholder.	

(Two grops a year.) (Generally two grops and in some cases three grops a year.)

QUESTION No. 2.

Statement showing the number of tanks and their condition and extent of ayacut under them in the estate of Idaiyakottai, Madura district.

Name of tank.	Name of village in which the tank is situated.	Present condition.		Ayacut area.	Extent assigned in tank beds.	Amount spent for the improvement of tanks shown in column (1).	Remarks,
(1)	(2)	(3)		(4)	(5)	(6)	(7)
				ACB.	∆CB.	BS. A. P.	
1 Appasamudram 2 Pudukulam	Idaiyakottai.	Good	• •	20.28	••		Sources from channel and Nankanji river streams anicut. (Wholly Private).
Channel from N	an- Do.	**		94'84	••	10,415 1 1	(Wholly Private).
kanji river. 3 Melakulam	Do.	11		29'18	• •	J	
4 Ammachikulam	Do.	**	••	19'61	8'28	••	Tank formed originally several. years ago by the samindars Ayacut lands belong to ryots and landholder. (Bainfed and streams).
5 Periyakulam	Javvadupatti	. "	••	107'52	••	5,854 4 10	Do. Sources from channel by means of anicut.
6 Senkulam		••	••	84'99	••	4,208 7 6	Devasthanam (rainfed and Jungle stream).

QUESTION No. 3.

Statement showing the particulars of accounts kept for revenue administration in the estate of Idaiyakottai, Madura district.

In the office.	In the village.	System of accounting.
(1)	(2)	(8)
Treasury branch— Treasury Branch 1 Daily receipt chitta. 2 Treasury receipt chitta. 3 Disbursement register. 4 Demand collection and balance of kista register. 5 Pannal lease register. 6 Forest lease register. 7 Investment register. 8 Acquittance roll. 9 Pay bill register.	1 Cultivation account. 2 Adangal account. 3 Inavali account. 4 Pattayam-beriz account. 5 No. 12 account. 6 Sornadayam account. 7 No. 16 Register. 8 Pattas and muchilikas. 9 Thandal (13). 10 Bokka virasu (14). 11 Irusalnama (15).	 Office cash accounts are checked daily other accounts and registers are che periodically, and Administration re is prepared every year. Disposal system rules are being foild Willage accounts are fully checked disparable. (Vide check memo, enclose)
General Branch. 10 General current register. 11 Petition register. 12 Patts transfer register. 13 Darghast register. 14 Disposal register. 15 Land attachment register. 16 Boughtin lands register. 17 Record register. 18 Casual leave register. 19 Village officers mirasi register. 20 Fine register (village officers). 21 Immovable properties register. 22 Arms register. 23 Register of road trees. 24 Movable attachment register 25 Despatch register. 26 Court fee register.		

Devasthanam.
27 Trust receipt chitta.
28 Receipts and disbursement register.
29 Trust lease register.

QUESTION No. 4.

Statement showing the demand collection and balance of rent (kist) from each village in the estate of Idaiyakottai, Madura district.

				Faslt 1844,			Fasli 1845.	
Number and name of village. (1)			Demand.	Collection.	Balance on 1st January 1938. (4)	Demand.	Collection.	Balance on 1st January 1938. (7)
Idaiyakottai Kaliupatti Puliyamarathukottai Kethaiyurambu Johipatti Athappampatti Kuthulippai Vadipatti Raghavanaickaupatti Chinnakampatti Naranappanaickaupatti			BS. A. P. 3,402 8 7 479 12 10 5,989 12 10 5,080 8 2 2,957 8 7 1,264 8 5 1,742 9 8 2,903 7 11 365 15 7 1,588 0 4 1,486 14 1	86. A. P. 8,137 9 4 475 5,821 7 9 8,669 12 1 2,852 1 7 11 1,735 3 8 1,231 8 1 4 359 12 8 1,536 8 9 1,657 11	88. A. P. 264 10 8 *48 8 5 1 110 7 1 105 7 4 194 63 0 6 7 5 12 7 6 12 7 6 3 4 1 7 7 29 8 4	RS. A. P. 3,400 10 2 479 8 9 5,985 8 9 8,099 14 8 2,063 10 3 1,266 6 4 1,746 3 11 2,941 8 395 5 4 1,556 6 4 1,468 14 2	RS. A. P. 3,031 11 0 466 7 9 9 5,637 3 9 5,506 2 4 2,989 1 9 1,220 5 3 1,718 7 2 2,761 15 6 361 15 7 1,507 15 7 1,397 6 11	85. A. P. 428 15 2 18 3 2 2 348 5 0 193 12 4 164 8 6 320 15 3 46 1 1 27 12 9 179 3 2 33 5 9 48 6 11
Valayapatti	∷ Total	::	1,582 9 11 82,016 8 0	1,482 2 1 30,955 13 9	1,060 5 8	1,532 8 8 32,161 12 1	1,419 6 0 30,156 9 1	87 7 3 113 2 8 2,005 3 0

				Fasli 1346.		Arrear till the end of fasli 1348	
Number and name of village.		Demand.	Collection.	Balance on let January 1938.	as it stood on lst January 1938.	Remarks.	
			(8)	(9)	(10)	(11)	(12)
			BS. A. P.	ES. A. P.	RS. A. P.	RS. A. P.	
Idaiyakottai Kallupatti Puliyamarathukottai Kethalyurambu Johipatti Javvadupatti Athappampatti Kuthullupat			8,474 8 5 482 4 2 6,105 10 8 8,720 14 4 2,975 7 5 4,701 13 0 1,278 9 9 1,763 13 10	2,705 4 8 451 9 6 5,282 6 2 3,281 15 1 2,621 11 1 4,085 3 8 1,188 15 4 1,792 13 6	768 14 9 80 10 8 828 4 1 438 15 3 853 12 4 616 9 4 89 10 5 81 0 4	312 1 5 135 9 9 139 9 1 255 6 10	 Written off. (i) No interest is collected from the ryots on arrear of rent as a matter of grace. ii) No suits were filed against the tenants for the past two decades and
Kutuuippai Vadipatti Baghavanaickanpatti Ohinnakampatti Naranappanaickanpatti Vajayapatti		::	2,952 8 5 400 3 4 1,597 14 3 1,506 7 9 1,632 10 8	2,511 2 1 955 7 4 1,514 1 10 1,411 12 0 1,306 14 10	441 6 4 44 12 0 83 12 5 94 11 0 225 11 5	18 8 1	more and vice versa. (iii) Average number of cases in which holdings brought to sale is 10. (iv) No movables were distrained ever since 1
	Total	• •	82,492 8 2	28,449 5 I	4,043 8 1	1,334 13 11	Assumed charge of my

QUESTION No. 5.

Statement showing the number of under-tenants and the amount realized by the pattadars by sub-letting their lands in the estate of Idaiyakottai, Madura district.

			Wet (tanks).		Garden	(wells).	Dry (manavari).		
Number and name of village.	Total number of pattadars,	How many pattadars have sub-let.	Number and nature of crops raised.	Amount realised per acre by the pattadar by sub-letting.	Number and nature of crops raised.	Amount realised per acre by the pattadar by sub-letting.	Number and nature of crops raised,	acre by the pattadar by	
(1)	(2)	(8)	(4)	(5)	(6)	(7)	(8)	sub-letting. (9)	
Idaiyakottai Kaliupatti Puliyamarathukottai Kethaiyurambu Johipatti Javvadupatti Athappampatti Kuthulippai Vadipatti Raghavanaiekaupatti Ohinnakkampatti Naranapanaiekenpatti. Valayapatti	225 54 286 285 208 227 78 184 27 96 90	50 2 9 54 22 45 21 18 17 6 12	Paddy Cholam. Ragi. Betel. Piantain. Turmeric. Sugarcane Cotton. Etc. (Two crops a year).	88. 30 to 40		RS. S5 to 70 S aud in some	Cotton Groundnut All grams Cholam. Gingelly. Castor seed. Samai. Varagu. Cambu. etc (One crop a year)	10 to 15	

QUESTION No. 6.

Statement showing the rates of rent prevaling in respect of enfranchised whole or minor Inam lands comprised in the villages of Idaiyakottai, Madura district.

Devadaya	m. (Rate pe	r acre.)	Brahmada	yam. (Rate	e per acre).	Dharmad	Ayam. (Bat	te per acre.)	Service Inams, (Rate per sere.).		
Wet.	Garden.	Dry.	Wet.	Garden.	Dry.	Wet.	Garden.	Dry.	Wet.	Garden,	Dry,
(1)	(2)	(3)	(4)	(5)	(6)	(7)	(8)	(9)	(10)	(11)	(12)
28. A. P.	RS A. P.	25, A. P.	BS. A. P.	MS. A. P.	RS. A. P.	RS. A. P.	R6, A. P.	28, A. P.	RS. A. P.	BS. A. P.	28, A. P.
4 8 0	2 10 0	1 18 0		8 10 0	1 18 0		8 10 0	1 18 0		8 10 0	1 12 A

QUESTION No. 7.

Statement showing the extent of hill forests in the estate of Idaiyakottai, Madura district.

	Name of hills.	Extent.	Grazi	ng fees,	Other sundry furest	Damada
Number and name of village.	Name of thes.	materit,	Cattle.	Rate per head per annum.	fees, if any, with details	Remarka.
(1)	(2)	(3)	(4)	(5)	(6)	(7)
		KULIS.		RS. A. 1	P ,	
1 Idaiyakottai 2 Kallupatti 3 Puliyamarathu- kottai. 4 Kethaiyurambu 5 Johipatti 6 Javvadupatti 9 Vadipatti	Karumalai	60 18 177 95 500 0 21 68 267 35 9 92 34 81 47 56 18 27 100 0	Cow, bull, etc.	0 2 0	Fuel at 3 to 6 pies per head-load. Green leaves at 3 pies per head-load. Stones for building As. 4 per cart-load.	(i) Not reserved under the Act, Fuel and- shrub jungle, (ii) Average income per year is Rs. 600, (iii) Average cost of establishment for conservancy of forests per year is Rs. 400. (iv) No cases were launched against the tenants for the past
11 Chinnakkampatti.12 Valayapatti	Sellappan Karadu 1 Villi Karadu 2 Kanumar Malai 3 Mottal Karadu Karumalai	14 75 10 40 5 31 606 81				two decades and more under foreset. offences.
		1,869 99				

QUESTION No. 8.

Statement showing the extent of pannai lands (private lands) in the estate of Idaiyakottai, Madura district.

Number and name of		o.F	Name of Pannai.	Wet.	Garden.	Dry.	Whather II is worth
village.			Nume of Family	Extent.	Extent.	Extent.	Whether old or recent origin and the nature of acquisition,
(1)			(2)	(8)	(4)	(5)	(6)
				ACS.	A08.	ACS.	
1 Idaiyakottai Do. Do. Do. Do. Do. Do. Do. Do. S Johipatti 6 Javvadupatti 12 Naranappanai 13 Valayapatti		 	Nandavanam Pannai Ammachikulam Pan- nai, Periya Pannai Kida Pannai Melakulam Pannai Pudukulam Pannai Anaivayai Pannai Appasamudram Pannai Chinna Pannai Kethalyurambu Pannai Therku Pannai Periyakulam Pannai West Pannai	1'62 29'18 94'34 20'28	525 5'40 13'26 4'74 2'53 21'41 12'70 27'76	1.71 1.16 67.46 55.22 108.90 51.40 9.83 65.39 6.33 84.10 147.24 137.79	Ancient from time immemo- rial. Tanks, channels, anicut, etc., formed and jungle lands reclaimed, wells sunk, and brought under cultivation by the zamin several hundred years past at a consider- able cost and labour.

REMARKS.—Bought-in lands are not included in this statement.

Sunnud-i-Milkeut Istimrar, or Deed of Permanent Property granted by the Right Honourable the Governor in Council of Fort Saint George, on behalf of the Right Honourable the Secretary of State for India in Council.

To Muthuvenkidathiri Naicker, Zamindar of Edayacottai.

Whereas for a long series of years your Estate of Edayacottai, consisting of the villages energinafter named, has been held on a terminable tenure by yourself and your predecessors, and whereas the Government have now determined to confer on you a permanent property in it, it is hereby declared that the assessment of your estate has been caxed from the commencement of fasli 1281 at the annual sum of Rs. 7,000 which said to mum of rupees seven thousand shall be, and is hereby accordingly declared by this Sanad to be the permanent annual jumma of your estate, payable in the current coin of the reslm, in fixed monthly instalments, agreeably to the separate kistbandi signed by you.

- 2. This permanent assessment of the land tax on your estate is exclusive of the revenue derived from the manufacture and sale of salt and saltpetre; exclusive of the sayer, or duties of every description, whether by sea or land, the entire administration of which lthe government reserves to itself; exclusive of the abkari or tax on the sale of spirituous liquors and intoxicating drugs; exclusive of the excise which is or may be levied on commodities or articles of consumption; exclusive of all taxes personal and professional, as well as of those from markets, fairs, and bazaars; exclusive of lakheraj lands (lands exempt from the payment of public revenue) and of all other alienated lands paying a small quit-rent (which quit-rent, unchargeable by you, is included in the assets of your estate); and exclusive of all lands and rooscoms heretefore appropriated to the support of village and police Establishments. The Government reserves to itself the entire exercise of its discretion in continuing or abolishing, temporarily or permanently, the articles of revenue included according to the custom and practice of the country, under the several heads above stated.
- 3. You shall regularly pay in all seasons the amount of the permanent assessment above fixed; the remissions which may have occasionally been granted according to the custom of the country on account of drought, inundation, or other calamity of the season shall now cease and never be revived, and if you should fail to discharge your engagements, your estate and your personal property shall be arswerable for the consequence of such failure.
- 4. In the event of your failure, and as often as you shall fail to pay the amount of your permanent assessment according to the monthly instalments set forth in your kist-bandi hereinbefore referred to, all arrears of revenue due by you shall be recoverable under and in the manner provided for the recovery of arrears of revenue due by defaulters not holding a Sanad-i-milkist istimrar or other similair instrument, by Madras Act Number Two of 1864, entitled an Act to consolidate the Laws for the recovey of arrears of revenue in the Madras Presidency, or by any law which may be hereafter enacted for the same purpose.
- 5. You shall be at free liberty to transfer, without the previous consent of Government or of any other authority, to whomsoever you may think proper, either by sale, gift, or otherwise your proprietary right in the whole or in any part of your estate; such transfers of your land shall be valid and recognized by the Courts and Officers of Government, provided they shall not be repugnant to the Muhammadan or the Hindu laws, or to the Regulations of the British Government; but unless such sale, gift, or transfer shall have been regularly registered at the office of Collector, and unless the public assessment shall have been previously determined and fixed on such seperated portions of your estate by the Collector, such sale, gift or transfer shall be of no legal force or effect, nor shall such transactions exonerate you from the payment of any part of the public land-tax assessed on your entire estate previously to such transfer, but your whole estate shall continue to be answerable for the total land-tax, in the same manner as if no such transaction had occurred.
- 6. In the event of the sale of any part of your estate for the liquidation of arrears of assessment, or in satisfaction of the decree of a Court of Judicature, or in the event of the transfer of any part of your estate by gift, sale, or otherwise, you shall furnish the Collector with the true and correct account of your entire estate and of the portion of the estate to be so separated for a period not less than the three years preceding such sale or transfer, in order that the due proportion of the public revenue may be fixed thereon. The assessment to be settled on the separated parts of your lands shall always bear the same proportion to the actual produce of the separated portion as the total permanent jumma on

your estate bears to the actual produce of the whole estate; so that, if the accounts to be furnished by you should be correct, no partial assessment can happen, nor any increase of fixed Jumma be ever made under whatever changes or improvements your interest or your pleasure may lead you to introduce into the estate.

- 7. In order that you may at all times be enabled to comply with the conditions of the sixth article of this Sanad, by which you are bound to furnish true and correct accounts of your estate when required by the Collector you shall support the regular and established number of karnams in the several villages of your estate. The karnams shall be appointed from time to time by you, and shall obey all regular orders issued by your authority but they shall not be liable to be removed from their offices, except by the sentence of a Court of Judicature, or the order of an Officer of Government, as may be determined by law. In the event of your having, or of your under-farmers, tenants, or ryots having cause of compleint against the karnam of any village for a breach of duty, you shall be at liberty to institute, at your own peril, a suit in any Court of competent jurisdiction for the purpose of bringing such karnam to trial and punishment; but in the event of your dispossessing a karnam of his office, without such previous regular process, or without the order of a competent officer of Government, you shall be liable to make such satisfaction for the injury as any Court of competent jurisdiction may decree. Where a karnam may be dismissed from his office by the sentence of a Court of Judicature, or the order of an Officer of Government, you shall, in the first instance, select a successor from the family of the last incumbent, provided any member of that family shall be capable of the duty of the karnam; but if no member of it shall be capable of discharging that duty, you shall exercise your discretion in the appointment of a proper person. The name of the person appointed to succeed shall be reported to the Collector.
- 8 You shall aid and assist the officers of Government in apprehending and securing offenders of all descriptions; and you shall inquire and give notice to the Magistrates of all robbers or disturbers of the public peace who may be found or who may seek refuge in your estate.
- 9. You shall enter into engagements with your ryots for a rent either in money or in kind, and shall, within a reasonable time, grant to each ryct a patta or cowle clearly defining the amount to be paid by him, and explaining every condition of the engagement, and you shall grant or cause to be granted, regular receipts to the ryots for all discharges in money or in kind made by them to you or, for your account. If after the expiration of a reasonable period of time from the execution of your kabuliyat, you shall neglect or shall refuse to comply with the demand of your under-farmers or ryots for the pattas and receipts above mentioned, you shall be liable to be sued in any Court of competent jurisdiction, and you shall also be liable to such damages as may be decreed by such Court to the complaint.
- 10. Continuing to conform to the above stipulations, to render allegience to the British Government, and to obey all the Laws and Regulations which are now or may be hereafter in force in British India, you are hereby authorized and empowered to hold in perpetuity to your heirs, successors, and assigns at the permanent assessment herein named, the estate of Edayacottai.
 - 11. List of villages compounding the estate of Edayacottai-

1. Idaiyakottai.

2. Kallupatti.

3. Jokipatti.

4. Kethaiyurambu.

5. Puliyamarathukottai.

6. Valayapatti.

7. Naranappanaickenpatti.

- 8. Chinnakkampatti.
- 9. Raghavanickenpatti.
- 10. Athappampatti.
- 11. Vadipatti.
- 12. Kuthulippai.
- 13. Javvadupatti.

GIVEN IN FORT SAINT GEORGE this Seventh day of November 1871 by the RIGHT HONOURABLE THE GOVERNORIN COUNCILON behalf of the RIGHT HONOURABLE THE SECRETARY OF STATE FOR INDIA IN COUNCIL.

JAMABANDI CHECK MEMORANDUM FOR THE VILLAGES OF IDAYAKOTTAI ZAMINDARI.

(By S. Kolandaivelu Pillai, Manager)

Number and name of village :--

Fasli 13

No. I. Cultivation account.

- 1. Compare all the entries recorded in columns (1) to (8) of this account with those of columns (11) to (13) of the Adangal account and note the discrepancies, if any.
 - 2. Check whether the total, entered against each month, is correct.
- 3. Check whether the karnam has submitted cultivation abstract to this office every month and note the undue delay, if any.

No. II. Adangal account.

- 1. Compare all the entries recorded in columns (1) to (7) with that of the land register and note the discrepancies, if any.
 - 2. Check also with the last year's Adangal.
- 3. Check whether the calculation of assessment as per taram recorded in column (5) has been correctly made as per printed ready reckoner supplied to karnams.
- 4. Check whether the total area of the ayakut has been correctly entered as per Land Register.
- 5. See whether the abstract as detailed below has been written at the end of the account.
 - (a) Note the total extent of assessed waste not held on patta.
 - (b) The total extent of the above assigned on patta during the fasli.
 - (c) Remainder. Total ayakut. Extent. Assessment. ACS. RS. A. P. (Occupied area and assessment). Extent. Assessment. A 08. RS. A. P. Wet Garden Dry Pullu Ekasal (Sivayjama) Total Zamin waste land not occupied by the ryots Poramboke land not occupied by the ryots Total
- 6. See whether all zamin manibum lands have been correctly entered and note the omissions, if any.

Grand total

- 7. See whether the extent has been duly entered to all poramboke fields.
- 8. See whether all fruit-bearing trees held on tree patta have been noted in the remarks column against each Pai No.
 - 9. See that correct figures are duly furnished on the items noted below:-
 - (a) Total number of patta fields.

Pullu. Dry. Government, dry.

Azmoished on the above $\begin{cases} By & \text{the Revenue Inspector.} \\ By & \text{the Manager.} \end{cases}$

(b) Total number of panni fields.

Azmoished on the above By the Revenue Inspector.
By the Manager.

(c) Total number of zamin.

Poramboke fields.

Azmoished on the above By the Revenue Inspector. By the Manager.

(d) Total number of zamin waste fields.

Azmoished on the above By the Revenue Inspector.

By the Manager.

(e) Total number on wells.

Inspected on the above Sy the Revenue Inspector.

п Q.Р. пп-27-А

(f) Total number of trees held on tree patta.

Inspected on the above

By the Revenue Inspector.

By the Manager.

Soranadhayam account.

- 1. See whether the account is correctly written in the Current fasli. Previous fasli. form prescribed during the fasli 1323. Number. Tree-tax.
 - 2. Compare the account with that of the last year.

Total number of trees held on patta.

- (a) on the ryots holdings.
- (b) on the porambokes.
- (c) Total number and tree-tax.

No. X Inavali.

- 1. Check the entries recorded in columns 1 to 10 with that of the Adangal Account.
- 2. Compare the Inavali with that of the last fasli.
- 3. See if occupation of the ryots concerned has been duly noted against each individual.
 - 4. See whether the calculation of cesses has been correctly made.
 - 5. Compare with the Sornadhayam account.
- 6. See whether the names of all joint ryots have been duly entered with a note that they are alive or not.
 - 7. Check whether the total demand of every patta has been correctly entered.
 - 8. See whether the cesses in respect of Zamin manibam lands have been duly entered
 - 9. See whether the index has been written, at the end of this account.

Bought-in-lands.

- (a) Note the total number of cases, extent and Number. Extent. Assessment assessment of lands bought in by the Estate for the arrear of rent.
 - (b) Disposal on the above, during the current fasli.
 - (c) Remainder.

No. 12 Account.

- 1. Compare with Inavali and note the discrepancies, if any. The total must be added by the clerk who checked the accounts and a certificate added to that effect.
 - 2. Compare all pattas and muchilikas with that of Inavali.
- 3. See whether all orders (P. T. Powthi Kaifeiths, clubbing of dual pattas, darkhasts pullu rates, and other miscellaneous orders) communicated to village officers from the office have been duly carried out by the karnams in the accounts concerned, and specify omissions if any, and also see that the omissions noticed are at once carried out.
- 4. Check whether all orders received from this office have been duly filed in a file book.

General.

1. Note—the demand of the current fash Rs.

Previous fasli Rs.

Increase or decrease.

Rs.

Reasons for the decrease if any

2. See that the outstanding arrear of rent to be collected has been correctly entered fasliwar for all the faslis to which arrear is related.

	F.	13 3	Rs.
	,,	133	99 * * * * * * * * * * * * * * * * * *
	,,	133	,,
	,,	133	,,
	,,	133	j2 - ++ 4-8
			Clerk.
Date			·····)

Zamindar.

Memorandum by the Zamindar of Saptur, Tirumangalam taluk, Madura district, dated 27th January 1938.

1. A tabular statement showing the names of the villages and the rates of rent in each livillage is herewith attached with a copy of the patta issued to the ryots.

These rates were commuted as per the provisions of the Estates Land Act, 1908 in 1909-10 (Fasli 1319) when the estate was under the management of the Court of Wards.

The ryots were paying prior to the commutation, half-varm, i.e., half of net produce after deducting harvest, etc., charges with regard to wet lands and as regards the dry money rent was prevalent in accordance with the crops raised. The whole system was changed into fixed money-rents in accordance with the classification of the soil and facilities for cultivation.

2. The only cesses now collected are—

Kulavettu and Chatram and Land-cess and Education-cess; the latter two are payable to the Government, The first for repairs of the channels, tanks, etc., and the second was maintenance of Chatram to feed the ryots, etc., who go to Saptur.

3. A statement is appended in detail with regard to the irrigation facilities and their condition.

The repairs to the irrigation tanks, streams and channels are being regularly attended to. A statement showing the repairs for the last three years is enclosed.

No tank bed lands have been assigned for cultivation.

- 4. No waste lands have been assigned since 1908.
- 5. The system of accounts is as per Board's Standing Orders: and the Books kept.
 - (1) Chittah.
 - (2) Ledger.
 - (3) Lease register.
 - (4) Advance Register.
 - (5) Account current.
- (6) Current register of papers received and disposed of and all the accounts which are to be prepared by the Karnam and the Headman under the Board's Standing Orders.

Cash system of account is being kept and not in a mercantile form.

- 6. Tabular Statement of the demand, and collection is attached for Faslis 1345 and 1346.
- 7. To the knowledge of the zamindar, there has been no sub-letting by the pattadars in the whole of the Estate except pannai lands.
- 8. So far as the inams attached to the temples in various villages are concerned, there is no rate of rent excepting cesses. A statement showing the inams is attached. The holder of the inams does not pay any rent. But the inamdras were paying kulavettu and Chatram fees and half wet assessment for second crop charges to the Estate.
- 9. Forest is hilly, about 116 square miles. It is governed by the Forest Act, I Ten thousand acres are reserved for the use of the ryots.

Grazing charges are levied as follows :---

				Rs.	A.	P.
Goat		 • •	Per fasli.	1	0	0 per head.
Sheep	• •	 	Do.			0 ,
Bull or Cov	7	 	Do.	0	8	0 ,
Patti (Pen.		 	Do.	0	0	6 ,,

10. All private lands are pannai and have been as such for over 55 years.

The extent is about 2,000 acres in dry,

The extent is about 500 acres in wet.

11. The estate was surveyed in 1892 to 1896 by the Government when the Estate was under the management of the Court of Wards.

Istimurar Sunnad copy is herewith enclosed.

[Illegible]
Zamindar of Saptur.

- Kabuliat or instrument of assent and agreement on the part of Vara Camia Naick Zamindar of Saptur to the Sunnad-i-Milkeut Estimrar, or deed of permanent property granted to him by the Right Honourable the Governor-in-Council, Fort Saint George, bearing dated the 22nd (twenty-second) day of April in the year of Christ 1802, or Eighteenth of Zeehudge of the Muhammadan Hegeree 1816 or fasli year 1211 corresponding with the twelfth day of Chittaray of the year Doondomee of the 1723rd year or Salivagana Sahaptam or 997th year of the aund.
- 1. I, Vara Camia Naick, Zamindar of Saptur, being fully impressed with the beneficient intentions of the Honourable Company as distinctly enumerated in the Sunnad-i-Milkeut Estimrar or deed of permanent property conferred upon me by the Right Honourable the Governor-in-Council of Fort Saint George and being duly sensible of the important advantages which under the blessing of God may result to myself and the people of my Zamindari from the arrangements established for the administration of justice and of the public revenue on permanent foundations, do by this my kabuliat or instrument of assent and agreement covenant and agree as follows:—viz.
- 2. Whereas the assessment of my Zamindari or estate has been fixed from the commencement of fash 1212 at the annual sum of Star Pagados (2,582) Two thousand five hundred and eighty-two which said sum of Star Pagados (2,582) Two thousand five hundred and eighty-two shall be fixed, and is hereby accordingly acknowledged by me to be the permanent annual land tax of my Zamindari or estate, payable in the current coin of the province in fixed monthly instalments agreeably to the separate kistbundy hereunto annexed and signed by me.
- 3. This permanent assessment of the land tax on my Zamindari or estate I consider to be exclusive of the Revenue derived from the manufacture and sale of salt and saltpetre; exclusive of sayer or duties of every description whether by sea or land, the entire administration of which the Government reserves to itself; exclusive of Abkari or tax on the sale of spirituous liquors and intoxicating drugs exclusive of the excise which is or may be levied on commodities or atricles of consumption; exclusive of all taxes personal or professional as well as of those from markets, fairs and bazaacs: exclusive of lakheraj lands (lands excempt from the payment of public revenue) and of all other alienated lands paying a small quit-rent (which quit-rent unchangeable by me is included in the assets of my Zamindari of estate): and of all lands and russooms or fees heretofore appropriated to the support of Police establishments. I consider also that Government reserves to itself the entire exercise of its discretion in continuing or abolishing temporarily or permanently the articles of revenue included, according to the custom and practice of the country under the several heads above enumerated.
- 4. I undertake regularly to pay in all seasons, the amount of permanent assessment above fixed and acknowledged by me. The remissions which have occasionally been granted, according to the customs of the country, on account of drought, inundation, or other calamities of the season, shall now cease and never shall be revived by me; and if (which God forbid) I should fail to discharge my engagements, my Zamindary or estate, and my personal property, shall be answerable for the consequence of such failure.
- 5. In this event, I understand, that my personal property will be liable to attachment in the first instance, and that my lands will ultimately be liable to be sold and transferred from me for ever for the payment of the public revenue.
- 6. I am at free liberty to transfer without the previous consent of Governor or any other authority to whomsoever I may think proper by sale or otherwise my proprietary right in the whole or in any part of my Zamindari estate; and such transfers of my land are to be valid and recognized by the Courts and Officers of Government provided they shall not be repugnant to the Muhammadan or to the Hindu laws or to the Regulation of the British Government. But unless such a gift or transfer shall have been regularly registered at the office of the Collector and unless the public assessment shall have been previously determined and fixed on such separated portions, of my estate by the Collector; I hereby consent and agree that such sale, gift or transfer shall be of no legal force or effect; nor is such transaction to exonerate me from the payment of any part of the public land tax assessed on my entire Zamindari previously to such transfer but that my whole Zamindari is to continue answerable for the total land tax, in the same manner as if no such transaction had occurred.
- 7. In the event of the sale of any party of my Zamindari or estate for the liquidation of arrears of the assessment, or in satisfaction of the decree of a Court of Judicature or in the event of the transfer or any part of my Zamindari by gift, sale, or otherwise; I promise and agree to furnish the Collector with true and accounts of my entire Zamindari or estate and of the portion of which to be so separated for a period not less than three years preceding such sale or transfer in order that the due proportion of the public revenue may be fixed thereon and that the assessment to be settled on the separated parts of my lands may always bear the same proportion to the actual produce of the separated portion, as the total permanent Jummah on my Zamindari or estate bears to the actual produce of the



whole Zamindari. Thus the accounts to be furnished by me being correct no partial accounts ment can happen; nor can increase of the fixed Jummah be ever made under whatever changes or improvements my interest or my pleasure may lead me to introduce into any Zamindari or estate.

- 8. But although I am by the seventh article of Sunnad empowered to transfer by sale, gift or otherwise any part of my Zamindari or estate, not repugnant to the regulations of Government, yet I do hereby declare that it is not competent for me and I accordingly bind myself not to form any part of my lands into a separate estate paying its Jummah directly to Government unless the public assessment on such separated estate shall amount to annual sum of Five Hundred Star Pagados (500) and upwards.
- 9. In order that I may at all times be enabled to comply with the conditions of the seventh article of this my kabuliat by which I am bound to furnish true and correct accounts of my Zamindari or estate when required by the Collector, I promise to support the regular and established number of Curnams in the several villages of my Zamindari. The Curnams are to be appointed from time to time by me, and are to obey all regular orders issued by my authority, but I engage that they shall not be removed from their offices except by the sentence of a Court of Judicature. In the event of my having or any of mine underfarmers, tenants, or ryots having cause of complaint against the curnam of any village for a breach of duty; I am at liberty to institute at my own peril a suit in the Adawlut of the Zillah for the purpose of bringing such Curnams to trial and punishment; but in the event of my dispossessing a curnam of his office without such previous regular process, I consider myself to be liable to make such satisfaction for the injury as the Adawlut of the Zillah may decree. Where a curnam may be dismissed from his office by the sentence of a Court of Judicature, I will, in the first instance, select a successor from the family of the last incumbent provided any member of that family shall be capable of discharging the duty of Karnam, but if no member of that family should be capable of discharging the duty, I am at liberty to exercise my discretion in the appointment of a proper person taking care to report the Collector the name of the person so appointed to succeed.
- 10. The Government having charged itself with the maintenance of the Police of the country is to defray the entire expenses of the establishment, I nevertheless engage to aid and assist its Officers in apprehending and securing offenders of all descriptions and to enquire and give notice to Magistrate of all robbers and disturbers of the public peace who may be found or who may seek refuge in my zamindari.
- 11. I promise and agree to enter into engagements with my ryots either for a rent in money or in kind and will within a reasonable time grant to each ryot a pattah or Cowl clearly defining the amount to be paid by him, and explaining every condition of the engagement; and I will grant or cause to be granted regular receipts to the ryots for all discharges in money or in kind made by them to me or for my account. If after the expiration of a reasonable period of time from the execution of this my Kabuliat I should neglect or refuse to comply with the demands of my underfarmers or ryots for the pattahs and receipts above mentioned; I shall consider myself liable to be sued in the Adawlat of the Zillah and to be liable also to such damages as may be decreed by the Adawlat to the complainant.
- 12. Sensible of the benefits conferred on me by these institution and confident of enjoying the fruits of my industry I engage and bind myself to be punctual in my engagements with Government to conduct myself with good faith towards my ryots, whose prosperity is inseparably connected with my own; I promise to treat them with tenderness; to encourage them to improve and extend the cultivation of the land and thus to lay the foundations of my own happiness in the prosperity of my zamindari.
- 13. So long as I continue to perform the above stipulations and discharge the duties of allegiance to the British Government its laws and regulations which I now solemnly engage to do; I consider myself authorized and empowered to hold in perpetuity for myself, my heirs, successors and assigns at the permanent assessment herein named the Zamindari of Saptur. In testimony of all which I have hereunto affixed my seal and signature in the presence of George Parist, Collector and Thomas Harris, Assistant Collector.

This 13th day of July in the year 1802 corresponding with the first day of this fasts year 1212 or first day of the Malabar Audee of the Doondomee year of the 1723rd epoch of Salivagana Sagaptam or 978th year of the Aund epoch.

VARA CAMIA NAICK, Zamindar of Saptur.

Witnesses-

George Parist,
Collector,
Thomas Harris,
Assistant Collector.

Sunnud-i-Milkeut Istimrar or deed of Permanent Property Granted By the Right Honourable Edward Lord Clive, Baron Clive of Walcot in the County of Salop, And Baron-Plassy of The Kingdom of Ireland, Governor in Council of Fort St. George, on the part of the Honourable The United Company of Merchants of England Trading to the East Indies, to Vara Camia Naick, Zemindar of Saptoor.

It is known to the Zemindars, Talookdars, Marassydars, Ryots, and all cultivators of land in the territories subject to the Government of Fort St. George, that from the earliest until the present period of time, the present assessment of the land revenue has never been fixed; but that according to the established practice of Asiatic Governments, the assessment of the land Revenue has fluctuated without any fixed principles for the determination of the amount: and without any security to the Zemindars, or other persons for the continuance of a moderate land tax. On the contrary, frequent enquiries have been instituted by the ruling power, whether Hindu or Muhammadan for the purpose of augmenting of the assessment of the land revenue; and it has been customary to regulate such augmentations by the enquiries and opinions of the local officers appointed by the ruling power for the time being. In the attainment of an increased revenue on such foundations, it has been usual for the Government to deprive the Zemindars, and to appoint persons on its own account to the management, of the Zemindars; thereby reserving to the ruling power the implied right, and the actual exercise of the proprietary possession on all lands whatever. It is obvious that such a mode of administration must be injurious to the permanent prosperity of the country, by obstructing the progress of agriculture, population and wealth; and destructive to the comfort of individual persons by diminishing the security of personal freedom, and of private property.

- 2. The British Government, impressed with a deep sense of the injuries arising to the State and to its subjects from the operation of such principles, has resolved to remove from its administration so fruitful a source of uncertainty and disquieted to grant to Zemindars, and other land-holders, their heirs, and successors, a permanent porperty in their land in all time to come; to fix for ever a moderate assessment of public revenue on such lands, which shall be never liable to change under any circumstances; to institute Courts of Judicature for the protection of these valuable rights; and to secure to every description of its native subjects under the operation of fixed and defined laws, the free exercise of the religious institutions and domestic usages of their ancestors.
- 3. In conformity to these principles the assessment of your Zemindary has been fixed from the commencement of fusli 1212 at the annual sum of Star Pagodas 2,582 (Two Thousand Five hundred and eighty-two) which said sum of Star Pagodas (2,582) Two Thousand five hundred and eighty-two shall be fixed, and is hereby accordingly declared by this Sunnud to be the permanent annual Jummah of Your Zemindary payable in the current coin of the province, in fixed monthly instalments, agreeably to the separate kist bundy signed by you.
- 4. This permanent assessment of the land-tax on your Zemindary is exclusive of the revenue derived from the manufacture and sale of Salt, and Saltpetre exclusive of the Sayea or Duties of every description whether by sea or land, the entire administration of which the Government reserves to itself exclusive of the Abkary or tax on the sale of spirituous liquors, and intoxicating drugs; exclusive of the excise which is or may be levied on commodities or articles of consumption; exclusive of all taxes personal and professional, as well of those from markets, fairs, and bazaars; exclusive of Lakheraj lands (land exempt from the payment of Public revenue) and of all other alienated lands paying a small quitrent (which quit-rent unchangeable by you, is included in the assets of your Zemindary) and exclusive of all lands and Russooms heretofore appropriated to the support of Police Establishments. The Government reserves to itself the entire exercise of its discretion in continuing or abolishing, temporarily or permanently, the articles of revenue included, according to the custom and practice of the Country, under the several heads above stated.
- 5. You shall regularly pay in all seasons the amount of the permanent assessment; above fixed; The remissions which have occasionally been granted according to the custom of the Country on account of drought, inundation, or other calamity of the season shall now cease and never be revived; and if (which God forbid) you should fail to discharge your engagements, your Zemindary and your personal property shall be answerable for the consequence of such failure.
- 6. In this event your personal property will be liable to attachment in the first instance and your lands will ultimately be liable to be sold and transferred from you for ever, for the payment of public revenue; But under the moderate terms of the assessment on your

Zemindary, this even can never happen except in consequence of your own default; the Court of Judicature will protect you against such an injury, unless warranted by your failure.

- 7. You shall be at free liberty to transfer, without the previous consent of Government, or of any other authority, to whomsoever you may think proper either by sale, gift or otherwise, your proprietary right in the whole or in any part of your Zemindary; such transfers of your land shall be valid, and recognized, by the Courts and Officers of Government, provided they shall not be repugnant to the Mahomedan or the Hindu Laws, or to the regulations of the British Government, but unless such sale, gift or transfer shall have been regularly registered at the Office of the Collector, and unless the public assessment shall have been previous determined, and fixed on such separated portions of your estate by the Collector, such sale, gift or transfer shall be of no legal force or effect; nor shall such transactions exonerate you from the payment of any part of the public land-tax assessed on your entire Zemindary previously to such transfer; but your whole Zemindary shall continue to be answerable for the total land-tax, in the same manner as if no such transaction had occurred.
- 8. In the event of the sale of any (part) of your Zemindary for the liquidation of the assessment; or in satisfaction of the decree of a Court of Judicature; or in the event of the transfer of any part of your Zemindary by gift, sale or otherwise, you shall furnish the Collector with true and correct accounts of your entire Zemindary, and of the portion of your Zemindary to be so separated, for a period not less than three years preceding such sale or transfer in order that due proportion of the public revenue may be fixed thereon. The assessment to be settled on the separated parts of your lands, shall always bears the same proportion to the actual produce of the separated portion, as the total permanent jumma on your Zemindary bears to the actual produce of the whole Zemindary; so that if the accounts to be furnished by you should be correct no partial assessment can happen, nor any increase of the fixed Jummah be ever made, under whatever changes or improvements, your interests or your pleasure may lead you to introduce into the Zemindary.
- 9. Although you shall have free right and liberty to transfer by sale, gift or otherwise, any part of your Zemindery ret repugnant to the Regulations of Government, yet it shall not be competent for you, nor for any Zemindar to form any part of your lands into a separate estate paying its Jumma directly to Government, unless the public assessment on such separated estate shall amount to the annual sum of five hundred star Pagodas (500) and upwards.
- 10. In order that you may at all times be enable to comply with the conditions of the 8th Article of this Sanad, by which you are bound to furnish true and correct accounts of your Zemindary when required by the Collector you shall support the regular and established number of Curnams in the several villages of your Zemindary. The Curnam shall be appointed from time to time by you, and shall obey all the regular orders issued by your authority; but they shall not be liable to be removed from their offices, except by the sentence of a Court of Judicature. In the event of your having, or of your underfarmers, tenants, or Ryots, having cause of complaint against the Curnam of any village, for a breach of duty, you shall be at liberty to institute at your own perila suit in the Adalt of the Zilla, for the purpose of bringing such Curnams to trial and punishment but in the event of your dispossessing a Curnam of his office without such previous process, you shall be liable to make satisfaction for the injury as the adault of the Zillah may Where a Curnam may be dismissed from his office by the sentence of a Court of Judicature, you shall in the first instance select a successor from the family of the last incumbent provided any member of that family shall be capable of the duty of Curnam, but if no member of it shall be capable of discharging of that duty you shall exercise your discretion in the appointment of a proper person. The name of the person appointed to discretion in the appointment of a proper person. succeed shall be reported to the Collector.
- 11. The Government having charged itself with the maintenance of Police of the country will defray the entire expense of that establishment; you shall nevertheless and assist its officers in apprehending and securing offenders of all description; and you shall enquire and give notice to the Magistrates of all robbers or disturbers of the public peace, who may be found or may seek refuge in your Zemindary.
- 12. You shall enter into engagements with the Ryots either for a rent in money or in kind and shall within a reasonable time grant to each Ryot a Pottah or Cowle clearly defining the amount to be paid by him and explaining every condition of the engagement; and you shall grant, or cause to be granted regular receipt to the ryots for all discharges in money or in kind made by them to you, or for your account. If after the expiration of a reasonable period of time from the execution of your Cabooleat you shall neglect or shall refuse to comply with the demand of your under-Farmers or Ryots for the Pottahs and

receipts above mentioned, you shall be liable to be used in the Adaulat of the Zillah; and you shall also be liable to such damages as may be described by the Adaulat to the complainant.

- 13. The foregoing conditions contain an abstract of the obligations and duties which you shall incur, and of the rights which you have acquired under the new constitution erected for the security, protection, and propriety of the subjects of the British Government; but for the enlargement of that Constitution, and for the improvement of the condition of the people, the Governor in Council will continue from time to time to enact such regulations as experience may suggest or the progress of human affairs render necessary. Such regulations will be administered by independent Judges in constituted Courts of Judicature governing their decisions by the laws only. The decrees of those Courts will be founded on the regulations of Government, printed, published, and translated for the information, and security of its subjects; and on the institutes of the Hindu or Muhammadan laws, which are also open to the enquiry, of all persons; the proceedings of the Adalat will be held in open Courts accessable to persons of every description; all parties will be at liberty to attend to their own interest by their presence in the Courts during such proceedings; or to employ their vakils with such instructions regarding the mode of prosecution or defence, as may appeal to be most eligible to themselves; the sentences of the Courts will be pronounced in the same public manner and executed by Civil authority without the interposition of Military Force; the Collectors, and other public servants of the Government will be compelled to appeal to the Courts of Judicature for the adjudication of all cases, in which by virtue of their offices they may be parties; and finally the greatest practicable of degree of security has been extended to the native subjects of the British Government by the establishment of a gradation of appeals from the Zamin Court to the Provincial Court; and from the Provincial Court to the Court of Sudder Adalat at the Presidency and if the last resort from the Court of Sudder Adalat to the Governor-General in Council of Bengal.
- 14. Being therefore sensible of the benefits conferred on you by these institutions, and confident of enjoying the fruits of your industry, you shall be punctual in your engagements with Government. You shall conduct yourself with good faith towards your ryots, whose prosperity is inseparably connected with your own; you shall treat them with tenderness, encourage them to improve and extend the cultivation of the land, and lay the foundations of your own happiness in the permanent prosperity of your Zemindary.
- 15. Continuing to perform the above stipulations and to perform the duty of allegiance to the British Government its laws and Regulations, you are hereby authorized and empowered to hold in perpetuity to your heirs, successors, and assigns at the permanent assessment herein named the Zemin lary of Sapatoor.

Given in Fort St. George This Twenty Second day of April 1803 by and in the name of the Right Honourble The Governor in Council.

· ·	(Signed)	CLIVE.
	(Signed)	
	(Signed)	 ,
Entered in the Secretary's Office.		
By Order of the Right Honou	rable to Governor in Council.	
	(Signed)	• 10:
		Secretary to Government
	(True copy)	•

Names of the villages composing the Zamindary of Sapatoor.

Kasba Sapatoor.

Nagalaporam, Pullamadattoopatty, Puchayandypatty, Maulapatty, Ramasamyporam, Meenakshipuram, Teckoopatty, Coodysarey, Semputty, Saloopaputty, Cottaputty, Tottanupatty, Mungalaporam, Pulloputty, Salapahporam, Cooncovarputty, Aulyputty, Sembaraynaickenputty, Thullucuttinaickenpatty, Krishnapuram, Pudupettah, Paupoonaickenpatty, Chunkaralingapuram, Cuttarypatty, Veppunputty, Sillaurputty, Vendaputty, Aundipatty, Nachiaporam, Vitalputty, lyempatty, Chinnakuttaly, Auvalachary, Muthurangapuram, Soghyputty, Naughyapuran, Codiykulam, Melaputty, Alagapoori, Naddoonoolam, Ramanaikenpatti, Cummoypatty, Mauttoor, Narckalumcauttan, Authupatty, Auyakolam.

(Signed) G. FARISAL, Collector.

(By order)

(Signed) [Not clear], *Huzur Sarishtadar*

Statement showing the number of tanks and other water sources in Saptur estate.

	Number and name of villages.				Description of tanks.		Remarks.		
1	Kudiseri	••	••	••	••	•	Periakulam tank. Pottakkulam tank. Paluthu. Kalpurayu wet lands.		
2	Athipatti	••	••	••	••	••	Vudaikulam tank. Kalpuravu wet lands.		•
3	Palayur	• •	••	••	••	••	Alankarankulam tank. Nachiyarkulam tank.		
4	Saptur		••	• •	••	••	Periakulam tank. Kadamankulam tank. Kalpuravu wet lands.		
5	Kailasapuram						Nil.		
6	Vapampatti					٠.٦	Periakulam tank		One tank for both villages.
7	Vandappalli						Ferjakujam tank	••	One tank for both vinages.
8	Vittalpatti				••		Valasamutharam.		
							Nakaya peri		Under repair owing to suit.
9	Thullukutti Na	ickkan	ur				Kalpuravu wet lands.		
10	Poppu Naickka	npatti					Pulankulam tank.		
11	Sulappuram			• •			Karisalkulam tank.		
12	Avalcheri				• •		Avalcheri tank		
13	Chinnakattalai		• •				Nil.		
14	Nagaiyapuram		• •				Nil.		
15	Muthu Nagaiya	puram		• •	••	••	Peria Pulankulam tank	••	There are some wet lands under the Government tank.
16	Mathur						Nil.		
18	Ayakulam		• •				Ayakulam tank.		
	Kodikulam	••					Kodikulam tank.		
			• •	• •			Kunavanthaneri.		
							Punkankulam.		
							Pethan kulam.		
							Thambiran kulam.		
							Kothayakulam		Under repair.
							•		-

Statement showing the total demand and collection from each village in Saptur estate for fasli 1345.

	Numb	er and n	ame of v	villages	i.		Total d	lema	ind.	Col	lection	on.	Remarks.
							RS.	A.	P.	RS.	A.	P.	
1	Kudiseri			••	••	• •	3,742	10	7	2,883	11	2	
2	Athipatti	• •				• •	3,374	3	11	2,600	3	9	
4	Saptur			••	• •	••	8,986	.6	6	6,916	12	11	
в	$V_{epampatti}$				••	••	2,087	. 8	0	1,253	б	3	
7	Vandappalli					••	1,050	15	8	421	1	3	
8	Vittalpatti					• •	1,581	. 7	2	366	9	9	
9	Thullukutti l	Vaickk	anur		••	••	2,920	0	0	2,703	3	1	
10	Poppu Naick	kanpat	ti		••	••	1,610	14	6	929	15	5	
11	Sulappuram				• •	••	3,202	9	10	2,028	6	11	0
12	Avalcheri						401	12	3	101	8	7	
13	Chinnakattal	ai		• •	••		941	12	5 .	861	0	1	
14	Nagaiyapura	m				••	247	10	4	223	11	11	
15	Muthu Nagai	yapura	m			••	1,206	8	10	1,030	6	7	
16	Marikalankat	than			• •	• •	28	11	11	• •			
17	Mathur			• •			79	1	11	53	5	6	
18	Ayakulam					• •	2,277	4	10	1,323	3	1	
19	Kodikulam	••	• •	••	••	••	22,262	1.4	6 ·	3,681	.1	3	
	۶.				Total	••	56,002	9	4	27,377	11	6	
3	Palayur		••	••		••	1,564	0	10	851	ı	4	Devasthanam.
5	Kailasapuran	n.	••	••	••	••	574	0	2	394	0	4	Do.
	i i i i i i i i i i i i i i i i i i i		* 1		Total	••	2,138	1	0	1,245	1	8	

Statement showing the total demand and collection from each village in Saptur estate for fasli 1346.

	Numbes and		Total de	ad.	Colle	etlo	L	Remarks.				
			-			R8.	▲.	P.	R8.	Δ,	P.	-
1	Kudiseri		• •			6,658	2	6	4,364	· 7	11	
2	Athipatti					4,895	5	8	3,077	0	7	
4	Saptur	••			• •	12,521	9	9	8,713	3	9	
6	Vepampatti					2,128	2	10	1,226	4	6	
7	Vandappalli	• •				1,473	13	8	498	. 8	0 '	
8	Vittalpatti					1,757	10	2	408	10	10	
8	Thullukutti Neickl	canoor				3,220	0	2	3,087	. 8	9 .	·
10	Poppu Naickkanpa	atti				1,687	10	3	805	11	3	
11	Sulappuram	••				3,516	7	10	2.248	15	10	• •
12						474	12	3	90	14	10	
13	Chinnakattalai		• •			944	10	10	839	9	11	
14	Nagaiyapuram					248	6	5	207	. 6	8	• • • • • • • • • • • • • • • • • • • •
15					- 1	1,465	6	5	1.098	5	Ō.	•
16					••	317	8	11	115		1ŏ	• • •
17	Mathur	••	••	••		79	5	'5	46	· 2	7	•
	Ayakulam	••	•	,		2.319	15	11	1,632		2	
19		••	•		• 5	20,604			3,795		8	and a state of the
					'			<u>-</u> -	<u> </u>	<u>·</u>		
				Total	• •	64,313	1	5	32,256	11	1	
3	Palavur			••		1,736	1	-3	879	. 8		Devasthanam.
. 5	Kailasapuram			···	••.	578	2	:1	383	. 2	10	$\mathbf{D}_{\mathbf{Q}}$
-				Total		2,314	3	4	1,262	12	0	
	•						ı		.	•	 .	

Statement showing the names of villages and the rates of rent in each village, Saptur estate.

Serial number and n the village.	ame of	Wet (or)			, Ba	esin te j	ent.,,		lerial number and na the village.	me of		Wet (or)		Assessment. Rate per acre.		
1 Kudiseri	••	••	Dry	••	4 3 2 2	∆. 0 0 8 0	P. 0 0 0 0	Ó	Thullukutti Naiol	tanoor		Dry	••	Rs. 4 1 1	8 12 8 0	P. 0 0 0
			Wet			12 12 0 0	0 0 0 :	-10	Poppu Naickhang	oatti .		Wet Dry	••	15 3 2	12 0 0 10	0 0 0
2 Athipatti	••		Dry	••	6 4 2 2	0 0 10 0	0 0 0					Wet	••	1 0 15 12	14 4 12 0 0	0 0 0 0
			Wet		1 0 12 10 8	6 12 0 0	0 0 0 0	11	Sulappuram	• •	••	Dry	••	4 2 2 1	8 8 0 5	0 0 0
3 Palaiyur	••	••	Dry	••	4 3	8 8 10	0 *					Wet	••	0 15 12	12 0 0	0 0 0
			Wet		0 · 14 10	12 0 0	0 0	12	Avalcheri	••	• •	Dry Wet	••	8 1 12	8	0
4 Saptur	••	••	Dry		8 4 1 1	0 8 4 0	,0, 0	13	Chinnakattalai	••	••	Dry	••	10 3 1	0 8 14 6	0 0
			Wet			12 8 0	0 0 0		Nagiapuram Muthu Nagaiyap	 uram	••	Dry Dry		1 2 44	0 0 8	0
5 Kalissapuram	••	••	Dry		11 2 1	0 0 2 4	0 0 •					Wet	. 	3 2 12 10	0 1 0 0	0 0
6 Vapanpatti	••	••	Dry	••		0 10 14	0 0 0	16	Marikalankathan		••	Dry		8 3 0	0 4 9	0
			Wet		1 0 15 8	6 14 0 0	0 0		Mathur	••		Dry	. • •	5 4 3	0 0 4	0
7 Vandapalli		••	Dry	••	3 2 1	8	0		Ayakulam Kodikulam	••	••	Wet Dry		15 2 2	0 10 8	0
			Wet	• •	15 12 8	0	0			,		Wet	•••	1 0 24	8 8 0	0
S Vittalpatti	••	• • •	Dry	••	4 2 1 1	0 8 12 4	0 0 0							20 14 10 5	0 0	0 0
			Wet."		-	12 0 0	0	-						3 1 1	8	0
					• 3	Dev	esthene	m vil	lage.							

மதுரை ஜில்லா திருமங்கலம் தா**லாகா சாப்டூர் ஐமீன் ஐமீன்**தாரவர்க**ன் ம-ா-ள-ஸ்ரீ** சதுர**கிரி கட்டாரி** நாயக கருமராஜேந்திர ராமசாமி காடிய நாயக்கரவர்கள்.

மேற்படி ஐமீனச்சேர்ந்த

சிராமம்

நம்**பர்**

குடியானவனுக்கு

134 ம் பசலிக்கு கொடுக்கப்பட்ட பட்டா.

இந்தப் பட்டாவில் கண்ட நிலங்களுக்கு **கீழ்**கண்ட ஈவுப்படிக்குள்ள கிஸ்தியை கிராம நாட் உாண்மைக்காரனிடம் செலுத்திவரவேண்டும் :—

் ரூபாய் ஒன்.றுக்கு				ტ. •	છા.	ധെ.
பிப்பிரவரி மீ ″ 10உ	• •			0	4	0
மார்ச்சு மீ 10 ட				0	4	0
ഒப்பிரல் மீ″ 10 ௳		• •	• •	0	4	0
மேமீ 10 உ		• •		0	4	0

- 2. இந்தப் பட்டாவில் கண்ட தீர்வையானது முக்கியமான உணவு தானியங்களில் சராசரி விலே ஜாஸ்தியாகும் பக்ஷத்தில் சென்னே லாண்டு எஸ்டேட்டு ஆக்டு 30-வது செக்ஷன்படி உயர்த்தத்தக்க தாயிருக்கும். விலே குரைந்துபோஞல் 38-வது செக்ஷன்படி தீர்வை குறைக்கத்தக்கதாயிருக்கும்.
- 3. நஞ்சை நிலங்களில் குடியானவனுடைய சுவஸ்தி அல்லது அஜாக்கிரதையிஞ்லல்லாமல் ஜவாதாரங்களில் ஜலக்குறைவு நேரிட்டு அதிஞ்ல சாவி அல்லது தரிசு சம்பவித்தாலும் தண்ணீர் பாச்சலன்னியில் புஞ்சை தினுசு விளேயச்செய்தாலும் கவர்ன்மெண்டு இலாக்காக்களில் அனு சரித்துவரும் விதிகளின்படி புரோப்ரைட்டர் யுக்தப்படிக்கு வஜா கொடுக்கப்படும்.
- 4. நஞ்சை நிலங்களில் எஸ்டேட் ஜலாதாரத்தின் உதவியிளுல் இரண்டாவது போகம் நெல் பயிர் சாகுபடிசெய்தால் பட்டாவில் கண்ட தரம் தீர்வையில் பேர்பாதி தீர்வையும் புஞ்சை பயிர்கள் சாகுபடி செய்தால் தரம் தீர்வையில் கால்பங்கும் சார்ஜ் செய்யப்படும். எஸ்டேட் ஜலாதாரங் களினுகவியில்லாமல் நஞ்சை நிலங்களில் செய்யப்படும் இரண்டாம் போகத்திற்கு எக்கர் 1-க்கு குரு. 2 வீதம் சார்ஜ் செய்யப்படும். நெல் பயிரைக்காட்டிலும் பூமியில் அதிககாலம் இருக்கக்கூடிய வாழை, வெத்தில், கரும்பு, கருணே, சேம்பு முதலிய பயிர்கள் நஞ்சை நிலங்களில் சாகுபடி செய்யப்படால் பிரதிவருஷமும் ஒண்ணரைமடங்கு தரம் தீர்வை சார்ஜ் செய்யப்படும்.
- 5. நஞ்சை நிலங்களில் முதல் போகத்துக்காவது, இரண்டாம் போகத்துக்காவது ஜலாதாரத் தில் ஜலக்குறைவாயிருக்கிற காரணத்திஞல் சொந்தக்கிணற்று ஜலத்தை நம்முடைய அனுமதியின் பேரில் இரைத்துப் பயிர்களே விளேவுக்குகொண்டுவந்தால் எற்பட்ட தாரணேப்படிக்குள்ள தீர்வை யில் கால்பாகம் தீர்வை வஜா செய்யப்படும். இரண்டாம் போகத்துக்கு ஏற்படும் தீர்வையானது தரம் தீர்வையில் பாதிக்கு குறைவாயிருந்தால் அப்படிப்பட்ட இரண்டாம் போகத்துக்கு இரவை வஜா கொடுக்கப்படமாட்டாது.
- 6. புஞ்சை நிலங்களில் சாகுபடி செய்யும் பயிர்களே எஸ்டேட் ஜலத்தைக்கொண்டு விளே வுக்கு கொண்டுவந்தால் எக்கர் ஒன்றுக்கு தண்ணிர் தீர்வையுள்பட அடியில் விபரித்திருக்கிறபடி. இர்வை ஏற்படுத்தி வகுலிக்கப்படும் :—

		மு	தல் போகம்.	இரண்டாம் போகம்.							
பயிர் நினுக்.			தர்வை.	பயிர் ந	த தூக	F.	திர்வை.				
ெகல்			ப ளு நஞ்சை திர்வை.	தெல			தஞ்சை தீர்வையில் பாதி.				
.புஞ்வ	.		ளு. 3 + புஞ்சை தாவை.	புஞ்சை			ரு. 2.				
தெல	• •		பூரு நஞ்சை தீர்வை.	புஞ்ணை	• •	••	eg. 2.				
புஞ்ண	<i>,</i>		es. 2.	தெல	• •	• •	பூரு நஞ்சை திர்வை.				
நெல			பூரு நஞ்சை தீர்வை.	ரித்எம்	• •	• •	5				
.புஞ்லை	. .	• •		என்மு	• •	• •	பூஜ்யம்.				
		de one	இர்வையென்றுல் அர்க திராமக்கில்	அகேமா கிரிய	117 6 07	ரு ன்னச	ரிலக்குக்கு வகுவிக்கிற இர				

- 7. நஞ்சை புஞ்சை நிலங்களில் எஸ்டேட் ஜலாதாரத்தினை பயிராகும் மூன்றும் போகத் துக்கு கவர்ன்மெண்டு கிராமங்களில் அனுசரித்துவரும் விதிகளின்படி தீர்வை எற்படுத்தப்படும்.
- 8. புஞ்சை நிலங்களில் எஸ்டேட் ஜலாதாரத்தின் உதவியன்றியில் இரண்டாம் போகம் அல்லது அதற்கு மேற்பட்ட போகங்கள் சாகுபடி செய்தால் ஜாஸ்தி தீர்வை விதிக்கப்படமாட்டாது.
- 9. மொத்த நஞ்சை பேரீஜில் 100-க்கு 16 வீதம் ஜலாதார மராமத்துக்காக குளவெட்டு பண்டுக்கும் ரூ. 100க்கு ரூ. 1\ வீதம் சத்திரம் பண்டுக்கும் சேர்க்கப்படும். இப்படி கழிவானது போக மீதம் மொத்தம் பேரீஜின்பேரில் கவர்ன்மெண்டு சட்டப்படிக்கு ஏற்பட்ட செஸ்களே வகு விக்கப்படும்.

ஷெடியூல்.

பிரிவு 1.			•"	கைப்பற்று.		
திலத் தின் வி பர ம்.	சர்வே நம்பர், லட்டர்,	sap.	வீஸ்தீரணம்.	தர்வை.	⇔ @.	
(i)	(2) (3)	(4)	· (5)	(6)	(7 <u>)</u>	

Statement showing the repairs done in the irrigation tanks, streams and channels in Saptur Zamin from the years 1935 to 1937.

		Serial number and particulars,					Ām	our	ı.
		1935.							
_		4 997 48 44 8					RS.		
		to Kunavanthaneri tank	• •	ge-	. **	••		2	6
2	Do.	to Poppu Naickkanpatti tank	• •	• •	••	• •		1	6
3	Do.	to Avalcheri tank	• •	• •	••	••	33 1		4
4	Do.	to do	••	••	••	••	3 1	-	9
5	Do.	to Kunavanthaneri tank	••	••	• •	••		0	0
					Total	••	70	0	1
		1936.							_
								_	
		s to Punkankulam tank	• •	• •	• •	• •	8 1		0
2	Do.	to Kunavanthaneri tank	• •	• •	••	••	_	0	0
3	Do.	to Avalcheri tank	• •	••	••	• •	12 1		0
4	Do.	to the channel of Sulappuran tank	• •	••	••	• •	3 1		0
5	Do.	to Kunavanthaneri tank	• •	••	• •	••	7 1	0	0
6	Do.	to Thambirankulam	• •	• •	• •	••	13	8	0
					Total		49	6	<u> </u>
		1007						_	
		1937.							
1	Repair	s to the channel of Kudiseri tank	• •	••	••	••	50 1	0	6
2	Do.	to do.	••		• •		48 1	3	0
3	Do.	to do.		• •	••	• •	103	6	4
4	Do.	to Kunavanthaneri channel	••		••		6	8	0
.5	Do.	to Kodikulam channel	••	• •	• •		3	6	0
6	Do.	to Vandapalli tank		••	• •		935	4	4
7	Do.	to Kadamankulam channel	• •		••		40	3	10
8	Do.	to Periakulam channel of Saptur	• •		• •		42 1	4	10
9	Do.	to Athipatti tank breach	• •		••		985	5	2
10	Do.	to Kunavanthaneri channel		• •	••		3	8	0
11	Do.	to Periakulam tanks and sluice of Sa	ptur v	rillage	• •		66	9	6
12	Do.	to Kodikulam channel	• •		• •	••	49 1	4	10
13	Do.	to Kudiseri tank channel	••		• •		15	0	0
14	Do.	to do	••	••	• •	• •	98	7	9
15	Do.	to Athipatti Vudaikulam channel	• •	••	• •	••	196	7	1
16	Do.	to Vandappalli tank channel		• •	• •		82 1	2	10
17	Do.	to do	• •		••	••	61 I	3	6
18	Do.	to Vandappalli tank	• •	• •	••	••	20	0	0
19	Do.	to Thambiran kulam		••			17 1	0	0
20	Do.	to Kunavanthaneri tank	• •	• •	• •	٠.	14	0	0
21	Do.	to Kodikulam tank		••			11 1	4	0
22	Do.	to Pethankulam tank		• •	• •	••	20 1		10
23	Do.	to Ayakulam tank	• •	••	••		52	8	0
24	Do.	to Sulappuram tank		••	••			1	5
25	Do.	to Nachiyarkulam tank		• •			14	l	3
26	Do.	to Periyakulam tank channel of Sapt			• •			9	0
27	Do.	to Kallanai breach in Athipatti	••	•	••	••	54 I	4	4
28	Do.	to Marukal breach in Athipatti	• •	• •	••			0	0
29	Do.	to Bala Samutharam tank breach	••	• •	••	••	200	0	0
30	Do.	to Poppu Naickenpatti tank breach	••	•	••			0	0
31	Do.	to Sulappuram tank breach	••		••	••	500	0	0
				-	Marka P		4 100 1	#	_
					Total	••	4,196 1	0	8

Number end ner	ue of vi	lisgre.		Dry of well.		Survey mber and letter.		Extent,	What kind of ins::::.
								ACS-	
l Kudiseri				Wet		178		1-68	Nerkandi manibam.
	••	••	••	****		198	••	0-87	Mathan koil.
						200		0-78	Nattanmai manibam.
						452	• •	1·89 0-44	Do.
4 Saptur				Wet	••	456 1-1	••		Vinayagar koil manibam. Karnam manibam.
a suprair		-•	••	*****	••	2-Ì	••	1-16	Do.
						2-2		0-21	Do.
						3-4		1.14	Do.
						4–3 ••5–3	- •	1·51 0·25	Nattamai manibam. Kaval manibam.
						6	• •	0-23	Do.
						7–1	••	0-33	Do.
						2	• -	0-40	Do.
						3	••	0-38 0-92	Do.
						27 28		4-44	Jeevanartham. Do.
						42-1	••	0.64	Do.
						43		14-26	Do.
						37-1	••	1-80	Kathalperabanda maniham.
						2 60-2	• •	0-49 0-28	Thandal manibam. Do.
						37-3	••	0-38	Thotti manibam.
						60-3	••	0-27	Do.
						42-2	••	1.26	Alagarsami koʻl manibam.
						~ 4	••	0-72	Alyanar koil manibam.
						60-} 45-1		0-42 0-97	Do. Kannimarkoil manibam.
						2	••	1-18	Panchangam.
						47-1	••	1.07	Pachamalayappar koil manibam.
						2	••	1-23	Periyakulam kudumbu manibam.
						53	••	1-37	Kadambankulam kudumbu mani- bam.
						5 6		0-27 0-24	Kadambankulam kula manibam.
				Dry		60-4 352	••	3.66	Do. Pachamalayappar koil manibam.
				2-3	••	435		0-68	Do.
7 Vandapalli			••	Wet		12-6		0-70	Ammachiar manibam.
-						19-1		0.83	Varadarajaperumal.
a Wisselmessi				T		20-3 15		0-39 3 7-29	Aiyanar. Jeevanartha manibam.
8 Vittalpatti	••	••	••	Dry	••	75–1	• •	9-03	Do.
						81-1	••	30-25	Do.
						103	• •	24-19	D o.
D				7374		117-1	• •	11-49 1-73	Do. Kadalperabandam.
10 Pappanayakan	Deret	••	• •	Wet	••	87 175		1-21	Kulamaniam manibam.
11 Sulapuram		••		Wet		106	••	0-62	Sellandiamman koil manibam.
						109	- •	0-79	Kulam kudumbu manibam.
15 Muthunegayar	THE CO.	••		Wet	••	17-2 -3 7-2	• •	0-43 0-09	Do. Thotti manibam.
						11-1	• •	1-48	Karnam manibam.
						12–1	• •	1.77	Nattanmai manibam.
						15–1	••	0-89	Kaval manibam.
16 Marikkalanka	hen	••	••	Wet	••	8	••	1.01	Do.
						9 11	• •	1·10 0·31	Nattamai manibam. Do.
						12	••	1-17	Kanakku manibam.
						7		1.08	Thotti.
						4	• •	0-73	Nerakulathu Aiyanar.
						6 10	••	4-53 0-69	Malaikolundu Eswarar. Kulam kudumbu.
18 Ayakula				Wet		13		0-58	
-y	•••		•••		• •	17	••		Kanakku manibam.
						33	••	1.88	
						15	• •	1.75	
						20-1 B 27 A	• •	0·16 0·59	· · · · · · · ·
						B	••	0.59	
						- C	••	0.59	Thotti manibam.
14 PP 115 T				997 -		37	••	2.66	
19 Kodikulam	••	••	••	Wet	••	272-2 5	••	0·93	
						275 B	· ·	1.03 0.83	Aiyanar koil. Kal Thachu.
						310-1	••	2.60	Kadalpirabanda maniban
						319-3	••	1-03	Do.
						311	• •	2.50	Sathuragiri Mahalingaswami koil manibam.
						313-1 B 314-1	• •	0-61	Veladi Karuppaswami.
						31 1- 1 257	• •	1-76 2-60	Josia manibam. Do.
						314-2	• •	0-50	Muthu Vinayagar koil.
						3	• •	0-45	Athinarayana Pillai madam.
						324-3	• •	Q-56	Thotti manibam.

	Number	and name of villages,		Dry or wot.	ממ	Survey imber and letter.		Extent.	Whit kind of tnam.
19	Kodiko	lam-cont.		Wet		•••		AOB.	
			•.•	W et	••	353-3	• •	1.28	Thandal manibam.
					٠	342-3	• •	1.52	Sivagami Amman koil.
						345-2	• •	2.09	Gurukkal manibam,
						349	• •	1.06	Mathan koil manibam.
				•		350-2	• •	0.94	Kulam pal manibam.
						279-1	••	5.80	Pethankulam kaval manibam.
						308-1 B	• •	1.47	Do.
							• •	0.29	Do.
						1 C 280	• •	0.51	Do.
						232-3	• •	0.95	Kulam pal manibam.
						252-5 258-1 A	• •	1.47	Nila miras manibam.
						200-1 A 400-1	••	2.17	Nacharamman koil.
						557 B	• •	1.88	Thungeludayar koil manibam.
						401 A	• •	0.22	Do.
						B-I	• •	2.32	Venkadachalapathi Rasinbam.
						B-1 B-2	• •	0.15	Sri Rangam Parasara Batter.
						404	. •	1·62 0·87	Do.
						414	• •		Soolviruthi manibam.
						415-2	• •	1-85	Kulanpal manibam,
						273-3	• •	0.97	Ammachiar koil.
						416	• •	2.27	Kanakku manibam.
						309 B	• •	2.56	Do.
						312-2	• •	3-30	Nattanmai manibam.
						3	••	1.22	Do.
						351	••	0.28	D o.
		•				352	• •	1.52	Do.
						410-1	• •	1·90 1·71	Kaval manibam.
						557 A	• •		Kulam kanakku manibam.
						C	• •	0.44	Kulampal manibam.
						Ď	••	0.22	Sool Viruthi manibam.
• D	-1	Damasthanan		т.		_	••	0.42	Srivilliputtur Srinivasa Ayyangar manibam.
3 P	alayur	Devesthanam	-	Dry	• •	2 1-1	• •	0.43	Mathan Koil.
				Wet	• •	5	••	0.21	Nattanmai manibam.
						8–1	• •	0.96	Kanakku manibam.
						2	• •		Kaval manibam.
						34-1	••		Kal thachu.
						2 B	••		Aiyanar.
						35-6	••		Kulam kudumban.
						36–9	••	0.33	Thotti manibam.

[Illegible],

Zamindar.

Statement showing the particulars of pannai wet lands leased out under Periyakulam tank or Saptur village bearing an assessment of Rs. 11 an acre.

Survey number and letter,	Extent.	Name of the lessee	·.		1	Lease amount,	Assessment,	Balance after deducting the seconment.
			Fasli 1	320.				
	ACS.					RS. A. P.	RS. A. P.	RS. A. P.
1-1	1.12	Swiseshamuthu, Sempatti	• •			23 9 0	12 5 0	11 5 O
2-4	1.23	Raja Kudumban, Vadamalaik	wichi .			20 13 0	13 9 0	7 4 0
7	3.77					43 12 0	41 8 0	2 4 0
12	2.06					46 11 0	39 3 0	780
51-1/B	1.58	Ramsswami Maniam, Saptur			•	18 10 O	17 6 0	Ι 4 υ
62	4.57	Karuppana Maniam, Saptur			•	54 0 O	50 4 0	3 12 0
75-3	1.25					••	••	••
79-A	2.61							••
В	2.07	Do	• •		•		• •	
C	1.23		• • •			• •	• •	• •
D E F G H	1.23	_ · · ·	••			••		••
E	1.06	— ••					••	••
F	2.27	Do	• •		•	• •	• •	• •
G	1.13	_ · · ·	••		•	••	• •	••
	1.22	_ • •				• •	• •	• •
K	1.24		• •		•		• •	••
L	1.22	Do			•	• •	••	••
			Fasli i	321.				
1-1	1.12					••		
2- 4	1.23	Lakshumana Nadan, Attupatt	ti .		•	40 9 0	13 9 0	27 O O
7	3.77				•	_:	-:·	-:
12	2-06	Lakshumana Nadan, Attupatt	ti .	•	•	89 3 O	39 3 0	50 O O

Statement showing the particulars of pannai wet lands leased out under Periyakulam tank of Saptur village bearing an assessment of Rs. 11 an acre—cont.

Snrvey number	Extent.	•	Name	of the less	ee.			Lease at	nount.	Asse	zament	t.	Balance deducti		
and letter.	MALAIME.		маще			1901						••	ASSCS		
	ACS.			•	L'asır	1321—	ont.	rs.	A. P.	RS.	. Д.	P.	RS.	Δ.	P.
51-1/B	1.58	Waste													-
62	4.57	Do	• • • • • • • • • • • • • • • • • • • •		•••								••		
7 5-3	1.25	Do		• •	• •	• •	• •	• •			• •				
79-A B	2·61 2·07	Do Do	••	••	• • •	••	••	•••			••		• •		
Č	1.23	Do	••	•••	•••	•••	•••	•••			••		••		
\mathbf{D} .	1.23	Do	• •	••	••		• •				• •				
E	1.06	Do Do	• •	••	••	• •	••				••		••		
F G	2·27 1·13	Do	••	••	•••	• •	••	• • • • • • • • • • • • • • • • • • • •			••		••		
H	1.22	Do		• •	• •	• •	••	• •			••		• •		
ĸ	1.24	Do	• •		••	• •	••	• •			• •		• •		
L	1.22	Do	••	• •	••	•• ,	••	••			••		••		
					Fa	<i>eli</i> 1322	3.					•			
1-1	1.12	Subramania I		Jandari	••	••	• •	17	5 0	1:		0	5	0	0
2-4	1·23 3·77	Do Solamalai Ma		Santur	••	**	• •	18 66	9 0	1: 4		0	5 25	0	0 0
7 12	2.06	வெ. Manicka	n, Sen	patti	• •	• •	• •	38	10 0	_	2 10	ŏ	16	ŏ	o.
51-1/B	1.58	Solamalai Mar	niam, S	Saptur	• •	• •	• •	27	6 0	Ī		0	10	0	Ŏ-
62	4.57	Gopal Manian			• •	• •	••	57	4 0 12 0	_	0 4 3 124	0	7	0	Ŏ
75-8 79-A	1·25 2·61	Solaimalai Ma	mum,)o.	Saptur	••	• •	••	41	11 0		8 11	0	7 13	0	0
B	2.07	Sikkandar Ra		ı, Saptur		• •	••	33	12 0		2 12	ŏ	iĭ	ō	ŏ.
C	1.23)o	~	- •	• •	• •	20	0 0		3 8	0	6	8	0
D E	1·23 1·06	Solamalai Ma	niam, i Do.	Saptur	• •	• •	• •	20 17	8 0 7 0		3 8	0	7 5	0 12	0 0.
F	2.27		λο.		• • •	• • • • • • • • • • • • • • • • • • • •		37	4 0		5 0	ŏ	12	4	ŏ
G	1.13	Sikkandar Ra		, Saptur	•	••	••	18 20	11 0 7 0	_	2 7	0	6	4	0
H K	1·22 1·24	Solaimalai Ma	o. mism.	Saptur	• •	••	• •	20 20	10 0		3 7	0	7 7	0	0
Ĺ	1.22	Sikkandar Ra				• •	••	20	3 0		3 7	Ŏ		12	ō.
					F	<i>isl</i> i 1323	3.								
1.1	1.12	Waste		••		• • •									
2-4	1.23	Do	• • •		•••	••	••				::		• •		
7	3.77	Do	• •	••	••	••	••	•			••		• •	•	
12 51-1/B	2·06 1·58	Do Do	• • •	••	• • •	••	••	•			••		• •		
62	4.57	Gopal Mania				• •	•••	57	4 0	5	0 4	0	7		Q.
75-3	1.25	Waste	• • •	• •	••	••	••				••			-	
79-A	2·61 2·07	Do Do	••	••	••	• •	• •	•			• •		•	•	
B C	1.23	Do	• • •	••	• •	••	•••	•	•		••		•		
ກ	1.23	Do	••	••	••		• •	•	•		••		•		
E F	1·06 2·27	Do Do	••	• •	• •	• •	••	•			••		•	•	
Ğ	1.13	Do.	•••	• • •	• • •	••	•••	:			• •				
H	1.22	Do		••	• •	••	••	•							!
K L	1·24 1·22	Do Do	• •	• •	• •	• •	••	:			• •		•		
	1 24	20	• • •	••				•	•		••		•	•	
		a	N	Ø	F	asli 132		00	= 0		10 -			_	
1-1 2-4	1·12 1·23	Guruswami I Esadiyan Ser		Sebim:	• • • • • • • • • • • • • • • • • • • •	• • •	• • •	26 24			12 5 13 9	0	14 10	0 12	,0- 0
7	3.77	_Б п. Subbaya	Mania						12 0	4	1 8	Ŏ	15		ŏ
12	2.06	Can. Muthus			ptur	• •	• •		10 0	-	22 10	0	15	_	0
51-1/B 62	1.58 4.57	மு, Vyrava F Gopal Mania			• •	• •	• •	28 57	6 0 4 0	_	17 6 50 4	0	11 7	0	.0.
75-8	1.25	Pethana Man					• •	25	4 0	-	13 12	ŏ	1i	8	0.
79-A	2.61	Sundaram Pi		ptur	• •	••	• •	63		_	8 11	0	35	Ó	0
B	2·07 1·23	Do Do			• •	• •	••	58 27	12 0 8 0		2 12	0	36 14	0	0
Ď	1.23	Do				• •	••	26	8 0		3 8	ŏ	13	0	0
E	1.06	Koppaya, Ma				• •	• •	21			11 11	9	10	Ō	ō.
F G	2·27 1·13	Muthuswami Mari Servai,			• • •	• • •	••	60 23	0 0 7 0		25 0 12 7	0	35	0	0
H	1.22	Sundaram Pi			•••	• • • • • • • • • • • • • • • • • • • •	• •	27	7 ŏ		3 7	ŏ	11 14	0	0
ĸ	1.24	Do	•	·	••		• •	26	10 0	1	3 10	0	13	ŏ	ŏ
L	1-22	,Do	•		••	••	••	28	7 0	1	3 7	0	15	0	0
	-				F	asli 132	5.		_						
1-1 2-4	1·12 1·23	Swiseshamuti Lakshumana			atti	••	••	22 25	9 0		2 5	0	10	4	0
7	3.77	вл. Subbaya				••	••		12 0		3 9 1 8	0	12 15	8	0
12	2.08	David, Semp	atti		••	••		37	10 0	2	2 10	0	15	ő	0
51-1/B	1·58 4·57	co. Vyrava F			••	• •	• •	28 57	10 0		7 6	0	11	4	0
62 75-3	1.25	Gopal Mania: Subbaya Mai			•••	••	• •	97 21	0 0		0 4 3 12	0	7 7	0 4	0
79-A	2.61	Valaguru Mu			••	•••		66			8 11	ŏ	38	ō	0
	HOF	. пі—29													

п Q.Р. пп-29

Statement showing the particulars of pannai wet lands leased out under Periyakulam tank of Saptur village bearing an assessment of Rs. 11 an acre—cont.

TO1:	1005	
r asu	1325-	-cont

Survey		•	r asırı	1320-	cont.								
number and letter,	Extent.	Name of the less	:e.			Leage	Am o	ont.	Assess	ment,	Baland deduct	ng :	the
	A CE					R	3. A	. P.	R8	- A- P.	RS		. P°
79B	2.07		••	••	• •	58	12	0	22	12 0	36	0	0
C D	1·23 1·23		• •	• •	• •	35			13	8 0	19) q	0
E	1.06		• •	• •	• •	30 19			13	8 0	17		
F	2.27		••	••	• •	4			11 25	11 0		12	
G	1-13	Muthukumaru Servai, Saptu		•••	•••	2			12	7 0	21 10		
H	1.22	Sivasubramania Pillai, Saptu		• •			9 1	_	13	7 0	16		
Ķ	1.24			• •		3			13	10 0	17		
L	1.22	Do.		••	• •	2	8 7	7 0	13	70	18	C	0
		Leased	out i	andor	tone	nta							
		Deacou		eli 1320		TT OD *							
1-1	1.12	Pichandi Tevar, Sempatti	•••			1:	9 8	5 0	12	5 0	-		
2-4	T-23		• • •	• • •	• •		8 13		13	9 0	7 15		
7	3-77		ur				3 12	_	41	8 0	15		
12	2.06		• •	• •	• •		<u>l 14</u>		22	10 0	12		0
51-1/B	1.58		• •		• •	30			17	6 0	12		
62 62-3/A	4·57 1·21		••	••	••	57	4	. 0	50	4 0	7	0	0
75-3	1.25		• •	••	••	91		0	12	12 0			
79-A	2.61	Valaguru Manjam, Saptur	• •	••	• •		1		13 28	11 0	8 35		
В	2.07	Valaguru Maniam, Saptur Sundaram Pillai, Saptur			• • • • • • • • • • • • • • • • • • • •		12			12 0	29		
C	1.23	Nagaya Maniam, Saptur					12		13	8 0	18	4	
D	1.23					34	Į 8	0	13	8 0	21	Ō	
E	1.06		• •	• •	• •	23	15	- 1	11	11 0	12	4	0
F	2.27		••	• •	• •	40	_		25	0 0	21		
H G	1.22			••	• •		15		13	7 0	21	8	
ĸ	1·13 1·24		• •	••	••	29) 7) 14		12 13	7 0 10 0	17	4	
Ĺ	1.22		••	••	••		15		13	7 0	17 15	8 8	
. —								·	-0		10		v
		To all a second to the second	Fas	li 1327	•		_	_		_			
1-1	1.12	Periyaswami Pillai, Palayur	• •	••	• •	19		0	12	5 0	7	0	0
2-4 7	1·23 3·77	Erulappa Samban, Saptur Kumbamalai Maniam, Saptur		••			13 12	0	13 41	9 0 8 0	10	4	0
12	2.06			••	• •		10	ŏ	22		15 19	4	0
51-1/B	1.58	Ellaya Maniam, Saptur		• • • • • • • • • • • • • • • • • • • •		38		ŏ	17	6 0	21	0	ŏ
62	4.57	Virava Raju, Saptur		••		64	4	Ŏ	50	4 0	14	ŏ	ŏ
62-3/A	1.21	Waste	• •	• •	• •								
75-3	1.25	Mamundi Tevar, Saptur	- +	••	• •	37	4	Ō	13		23	8	0
79- <u>A</u>	2.61		••	- •	• •		11	0	28		38	0	0
B C	2·07 1·23	Sundara Maniam, Saptur Nagaya Maniam, Saptur	• •	• •	• •	03 29	12	0	22 1 13	12 0 8 0 .	31 16	0	0
Ď	1.23			••	••	30		ŏ	13	8 0	16	8	ŏ
Ē	1.06	Periyaswami Poosari, Saptur		••	• •	37	ıĭ	ŏ	ii :		26	ŏ	ŏ
F	2.27	Muthukumaru Servai, Saptur				53	0	0	25		28	0	Õ
H	1.22	Kadar Batcha Sahib, Saptur	• •	••	• •		15	0	13	7 0	27	8	0
G	1.13		• •	••	• •		11	Ó		7 0	31	4	0
ĸ	1.24	Samiappa Maniam, Saptur	• •	••	• •		10	0	13		19	0	0
L	1.22	Karuppana Maniam, Saptur	••	••	••	21	11	0	13	7 0	14	4	0
			Fasi	i 1328.									
1-1	1.12	Sheik Ravuttar, Saptur	• •	••		-	13	0	12	5 0	14	8	0
2-4	1.23	Subbayya Maniam, Saptur	• •		••	36	1	0	13	9 0	22	8	0
7	3.77	Kumbamalai Maniam, Saptur		••	••	84	.0	9		8 0	42	8	0
12	2.06	Muthu Tevar, Palayur	• •	• •	• •	61	12 6	0	22 1 17	2 C 6 C	41 44	0	0
51-1/B	1.58 4.57	Lakshmanam Chettiyar, Saptu Alagar Chetti, Alagapuri		••	• •	113	9	Ö	63	9 0	50	ŏ	ŏ
62 62-3/A	1.21	Magar Onetti, Magapari	• •	••	••			•		•		٠	•
75-3	1.25	Vykunda Tevar, Saptur				64	12	0	13 1	2 0	51	0	0
79-A	2.61	Thovalaguru Maniam, Saptur			• •	128		0	28 1	_	100	Ű	0
В	2.07	Sellamuthu Maniam, Saptur		• •	••	102	_	0	22 1		80	Õ	0
$\mathbf{\underline{c}}$	1.23	Meruthappa Maniam, Saptur		••	• •	72 50	8	0		8 0	59 24	0	0
D	1.23	Sellamuthu Maniam, Saptur	. •	••	• •	50 51	0 11	0	13 11 1	8 0 1 0	36 40	8	0
E F	1·06 2·27	Periyaswami Pocsari, Saptur . Subbayya Maniam, Saptur .		• •	• •	111	0	ŏ		ŌŬ	86	Ü	0
H	1 22			••	••	63	7	ō		7 0	50	ŏ	ŏ
Ğ	1.13	Thangamuthu Maniam, Saptur					7	0	12		46	Ö	Ŏ
ĸ	1-24	Pethana Maniam, Saptur .		• •	••	73		0	13 1		60	0	0
Ĺ	1-22	Sikkandar Ravuttar, Saptur	•	• •	• •	63	7	0	13	7 0	50	0	0
			Fasli	1329.									
	1 10	Vangami Subharma Manisam	Sant	a r		42	5	0	12	5 0	30	0	0
1-1	1-12	Vangaru Subbayya, Maniyam, Subbu, Maniam, Saptur	அப்ப		••	58	9	Ŏ		9 0	45	0	Ü
2·4	1·23 3·77	Kumbamalai Maniam, Saptur	•	• •	••	169	8	ŏ	_	8 0	128	ŏ	ŏ
7	2.06	Subramania Tevar, Sempatti .		• •	••	92		0	22 1		70	ŏ	Ü
12 51-1/B	I-58					123	6	0		6 0	106	0	U

Statement showing the particulars of pannai wet land leased out to the tenants of Saptur village bearing a rent of Rs. 11 per acre—cont.

Survey number	Extent.	Name of the less	ec.			Leage a	mou	ot.	Assess	men	t.	Balance deducti		
and letter.			Fask	i 1329–	-cont.							ansens D	DÖD L	•
	ACS.					RS.	Α.	P,	RS		P.	RS.	٨.	P.
2	4.57	Muthuveeraewami Nayakar,	Sapt	ur		244	9	0	63	9	0	181	0	0
62-3/A	1.21	Walanda Marian Santum	•			108			19	 12	^	۰.	• .	_
75-3 79-A	1·25 2·61	Vykunda Tevar, Saptur Valanguruva Maniam, Saptu	r.,		••	186		0		11	0	95 158	0	0
В	2.07	Sellamuthu Maniam, Saptur	• •	• •	• •	107		0		12	0.	85	0	0
C D	1·23 1·23	Thumbaya Maniam, Saptur Gurunatha Maniam Saptur	••	• •	• • •	103 93	8	0	13 13	8	0	90 80	0	0
Ē	1.06	Vyrava Poosari, Saptur		•••	••	111	11	0		11	ŏ	100	ŏ	ŏ
F H	$2 \cdot 27 \\ 1 \cdot 22$	Lakshmanan Chetti, Saptur		••	• •	206 78	0 7	0	25 13		0	181 65	0	0
G	1.13	Gulam Mohideen Sahib, Sapt Thangamuthu Maniam, Sapt		• •	• • •	97	7	ŏ	12		ŏ	85	0	ŏ
Ķ	1.24		••	• •	• •		10	0		10	0	80	0	0-
L	1.22	Velu Chetti, Alagapuri	••	••	• •	104	7	0	13	7	0	91	0	0
			w.	ssli 1330	`									
	1 10	The same Subbases Wastern			·.	50	~	_	10	_	_	20		
1 - 1 2-4	1·12 1·13	Vangaru Subbayya Maniam, Subbayya Maniam, Saptur	Sapt	ur ··	• •	50 71	5 9	0	12 13	5 9	0	38 58	0	0
7	3.77	Subbayya Maniam, Saptur				142	8	ŏ	41	8	ŏ		ŏ	ŏ
12	2·06 1·58			. ••	• •	108 77	12 6	0	22 17	12 6	0	86	0	0
51-1/B 62	4.57	Nagaya Maniam, Saptur Thiruvengada Tevar, Saptur	••	• •	••	120		Ö	50		ŏ	60 70	0	0
62-3/A	1.21	Vyrava Raja, Saptur	. • •	• •		36		0	13		0	23	0	0
75-3 79-A	1·25 2·61	Nagu Tevar, Saptur Valaguru Maniam, Saptur	• •	••	• • •	74 99	12 11	0		12 11	0	61 71	0	0.
В	2.07		•••	• • •			12	ŏ		12	ŏ	70	ŏ	ŏ
č	1.23	Maruthappa Maniam, Saptur		••	• •	92		0	13	-	0	79	0	0
D E	1·23 1·06	Mariappa Maniam, Saptur Perumal Maniam, Saptur	• •	••	• •	65 73	8 11	0	13 11	8 11	0	52 62	0	O O
F	$2 \cdot 27$	Lakshmanan Chetti, Saptur		••	• •	195	0	Ó	25	0	0	170	0	0
H G	1·22 1·13	Karuppana Maniam, Saptur Guruswami Chetti, Saptur	• •	• •	••	56 65	_	0	13 12		0	43 53	0	0
K	1.24			••	•••	61		Õ	13		ŏ	48	ŏ	ŏ
L	1.22	Velu Chetti, Alagapuri	••	••	••	75	7	0	13	7	0	62	0	0.
				'aeli 133	1.									
1-1	1.12	Vangaru Subbayya Manjam,	_		••	46 50	_	0	12	_	0	34	0	0
2-4 7	1·23 3·77	Muthu Tevar, Sempatti Sundara Maniam, Saptur	• •	• • •	••	59 119	9 8	ŏ	13 41	9 8	0	46 78	0	0
12	2.06	Nagaya Maniam, Saptur	• •		••	97	12	0	22	12	0 -	75	0	0
51-1/B 62	1·58 4·57	Nagaya Maniam, Saptur Tiruvengada Tevar, Saptur	••	••	• •	67 118	6 4	0	17 50		0	50 68	0	0-
62-3	1.21	Krishnaswami Maniam, Sapt	ur			33	5	0	13	5	ŏ	20	ŏ	ŏ
75-3	1·25 2·61	Nagu Tevar, Saptur	••	• •	••	69 129	12 11	0		12	0	56	0	Ŏ
79-A B	2.07	Valaguru Maniam, Saptur Karuppana Maniam, Saptur	• •	• • •	• • •	123		ő		11 12	0 -	101 101	0	Ô.
Ç	1.23	Pethana Maniam, Saptur	• •	••	• •	68	. 8	0	13	8	0	53	0	0
D E	1·23 1·06	Mariappa Manjam, Saptur Mahalingam Chetti, Saptur	• •	• •	••	62 70	8 11	0	13 11	8 11	0	49 59	0	0
F	$2 \cdot 27$	Tiruvengada Tevar, Saptur				145	0	Ō	25	0	ŏ	120	ŏ	ŏ
H. G	1·22 1·13	Karuppana Manjam, Saptur Maruthappa Manjam, Saptur	• • •	••	• •	56 66	7 7	0	13 12	7 7	0	43 54	0	0
ĸ	1.24	Subbayya Maniam, Saptur	• • •	••	••		10	ŏ	13		Ö.	41	0	ŏ
r	1.22	Sellamuthu Maniam, Saptur	••	••	••	67	15	0	13	7	0	54	8	0
		Leased or	ut for	three fa	elis fro	m 1332	to 1	1334.						
1-1	1.12	Muthukumaru Tevan, Sempa	tti	••	••	52	5	0	12	. 5	0	40	0	0
2-4	1.23	Muthu Tevan, Sempatti	••	••	• •	73	9	0	13	9	0	60	0	0.
7 12	3·77 2·06	Virava Raja, Saptur	••	• •	••	111 102	8 12	0	41 22	8 12	0	70 80	0	0
51-1 B	1.58	S. Nagaya Maniam, Saptur	••	• •		67	6	0	17	6	0	50	ŏ	0
62 62-8 A	4·57 1·12	Valaguru Maniam, Saptur Muthirula Kudumban, Alaga	 nuri	••	• •	135 55	4 5	0	50 13	4 5	0	85 49	0	0
75-8	1.25	Muthappa Maniam, Saptur	···	••	••	113	_	ŏ	13	_	0.	42 100	0	O.
79-A	2·61	Valaguru Maniam, Saptur	• •	••	••	199		0	28		0	171	0	0
B C	2·07 1·23	Pethana Maniam, Saptur Sellamuthu Maniam, Saptur		• •	••	125 89	12 8	0	22 13	8	0	103 76	0	0
D	1.23	Mariappa Maniam, Saptur	••		••	83	8	0	13	8	0	70	0	0
E F	1·06 2·27	Muthalu Pagadai, Saptur Karuppana Maniam, Saptur	••	••	• • •	72 166	0	0	11 25	11	0	;61 }4 1	0	0
H	1.22	Pethana Maniam, Saptur		••	••	58	7	0	13	7	0	45	0	0
G K	1.13	Maruthappa Maniam, Saptur		••	••	83 83	7	0	12	7		71	0	0·
Ľ	1·24 1·22	Guruswami Maniam, Saptur Masana Maniam, Saptur	••	••	••	63 68	7	0	13 13	10 7	0	50 55	0	0 0
		. 111—29-а												
		- 												

Statement showing the particulars of pannai wet lands leased out under Periyakulam tank of Saptur village bearing an assessment of Rs. 11 an acre—cont.

Survey number and letter.	Exte	nt. Name of the les	1 000.			Lease a	LINO:	nnt.	Assess	men(ì.	Balanc deduct	ing	th e
		Leased out fo	r three	faelie	from 1	335 to 1	337	•						,
	∆CS.					Ra.	▲.	P,	R 8,	▲.	P.	BS,	A .	P.
1-1	1.12	Alaga Tevar, Palayur				53	5	0	12	5	0	41	0	0
2-4	1.23	Muthu Tevar, Sempatti				73	9	0	13	9	Õ	60	ŏ	ŏ
7	3.77	Virava Raju, Saptur	• •	• •	••	107	.8	Õ	41	8	0	66	Ô	0
12	2.06	Mari Nayakan, Kanavoipatti Nagaya Maniam, Saptur		••	••	102 59	12	0	22	10	0	80	2	0
51-1 B -62	1.58 4.57	Muthappa Maniam, Saptur	••	• •	• •	111	4	ŏ	17 50	6 4	0	42 61	0	0
62-3 A	1.21	Sellamuthu Maniam, Saptur			••	62		Ŏ	13	5	ŏ	49	8	ŏ
75-3	1.25	Perumal Maniam, Saptur	• •		• •	102	- =	0	13	12	0	89	ŏ	ŏ
79-A	2.61	Muthappa Maniam, Saptur	• •	••	• •	109		0	28	11	0	81	0	0
B C	$2.07 \\ 1.23$	Pachayandi Maniam, Saptur Sellamuthu Maniam, Saptur	••	• •	• •	105 66	0	0	22 13	12 8	0	83	Õ	0
Ď	1.23	Pethana Maniam, Saptur		•••	•••		ŏ	ŏ	13	8	ŏ	52 51	8	0
E	1.06	Muthalu Pagadai, Saptur				81	11	0	11	11	ŏ	70	ŏ	ŏ
$\mathbf{\underline{F}}$	2.27	Muth Veerswami Nayakan, S	•	. •		96	0	Ó	25	0	0	71	0	0
H	1.22	Maruthappa Maniam, Saptur		••	••	58 58	7	0	13	7	0	45	0	0
G K	1·13 1·24	Pethana Maniam, Saptur Sundara Maniam, Saptur	• •	••	• • •	54	-	ŏ	12 13	7 10	0	46 41	0	0
Ï.	1.22	Mariappa Manjam, Saptur	••	••	• •	49	7	Ö	13	7	ŏ	36	ŏ	ŏ
		Leased out for	three f	aslis j	rom 13	38 to 13	40.						_	
1-1	1.12	Koppsya Maniam, Saptur	• •.	• •	••	41	5	0	12	5	0	29	0	0
2- 4	1.23	Subbu Nadan, Saptur	• •	••	••	69	9	0	13	9	0	56	ŏ	Ō
7	3.77	Palani Chetti, Alagapuri	••	••	••	117	8	0	41	.8	0	76	0	Ó
12 51-1 B	2·06 1·58	Sellavadi Tevar, Athupatti Arunachala Maniam, Saptur		••	••	93 68	12 6	0	22 17	10 6	0	71 51	0	0
62	4.57	Muthappa Maniam, Saptur	••	•••	•••	91	4	ŏ	50	4	õ	41	ŏ	Ö
62-3 A	1.21	Karuppana Maniam, Saptur				63	5	0	13	Ü	Ö	50	ŏ	ō
75-3	1.25	Perumai Maniam, Saptur	••	••	••	76		Ó		12	0	63	0	0
79-A	$\begin{array}{c} 2.61 \\ 2.07 \end{array}$	Valaguru Manjam, Saptur	••	••	••	98 70		0		11	0	70	0	0
B C	1.23	Pethana Maniam, Saptur Sellamuthu Maniam, Saptur	• •	• •	••	56	8	0	22 13	8	0	48 43	0	0
Ď	1.23	Pethana Maniam, Saptur			• •	60	8	Ó	13	8	ŏ	47	ŏ	ŏ
Œ	1-06	Sahib Ravuttar, Saptur		••	• •	62	11	0	11	11	0	51	0	0
F H	2.27	Subbayya Maniam, Saptur				79	7	0	13	٠.	^		٠,	
Ğ	1 · 22 1 · 13	Pethana Maniam, Saptur	••		• •	64	7	Ŏ	12	7	O U	66 52	0	0
ĸ	1.24	Thumbaya Maniam, Saptur	••	••	••		10	Ŏ		10	ŏ	41	ŏ	Õ
L	1.22	Sundara Maniam, Saptur	• •	• •	• •	65	7	0	13	7	0	52	Û	0
		Leased out for	three f	aelie f	rom 13	41 to 13	43.							
1-1	1.12	Pethana Maniam, Saptur				27	5	0	12	5	0	15	0	0
2-4	1 23	Palanichami Tevar, Saptur		••		42	9	0	13	9	0	29	0	0
7	3.77	Sundara Manjam, Saptur	• •	• •	••	79	8	0	41	8	0	38	.0	0
12 51-1 B	2.06	Mari Nayakan, Kanavoipatti Arunachala Maniam, Saptur	••	• •	• •	100 56	8	Ô	22 17	10 6	0	77 39	10	0
62	4.57	Thangamuthu Maniam, Saptu	ar	••	••	81	4	ŏ	50	4	ŏ	31	ŏ	ŏ
62-3 A	1-21	Veerabadra Maniam, Saptur				39	5	0	13	5	Ö	26	ŏ	Ŏ
75-3	1.25	Perumal Maniam, Saptur	• •	• •	• •	45		0	13	12	0	32	0	0
79- <u>A</u>	2.61	Valaguru Maniam, Saptur Pethana Maniam, Saptur	••	• •	••	68 56	11 4	0	28 22	11 12	0	40	Q o	0
· B	2·07 1·23	Sellamuthu Maniam, Saptur	• •	• • •	• •	44	8	ŏ	13	8	Ŏ	33 31	8	0
$\mathbf{\tilde{D}}$.	1.23	Masana Maniam, Saptur				43	8	Ö	13	8	ŏ	30	ŏ	Ŏ
E	1.06	Velan Samban, Saptur	• •	• •		_	11	0	11	11	0	34	0	0
F.	2-27	Paramasiva Maniam, Saptur	• •	• •	••	69 48	8	0	25	0	0	44	8	0
H G	1-22 1-13	Pethana Maniam, Saptur Mariappa Maniam, Saptur	••	••	• •	46 46	7 7	0	13 12	7	0	33 34	0	0
ĸ	1.24	Thumbaya Maniam, Saptur			• • •		10	Ŏ	13	10	ŏ	34	ŭ	ŏ
L	1.22	Sinna Karuppana Maniam, Sa	aptur	••	• •	46	7	0	13	7	0	33	0	0
		Leased out for	three fo	selie f	rom 13	44 <i>to</i> 13	46.						•	
1-1	1-12	Chokkalinga Maniam, Saptur		• •	••	27	5	0	12	5	0	15	0	0
2-4	1.23	Muthu Tevar, Sempatti	• •	• •	• •	38	9	0	13	9	0	25	0	0
7 12	3·77 2·06	••••				••			••			••		
51-1 B	1.58	Valla Pethu Maniam, Saptur			• •	47	6	0	17	6	0	30	0	0
62	4.57	Ramasami Raja, Rajapalayan	m	• •	• •	81	4	0	50	4	0	31	0	0
62-3/A	1-21	Sellamuthu Maniam, Saptur		••	• •	38 45	9 19	0	13 13	5 10	0	25 20	4	O O
75.3	1.25	Perumal Maniam, Saptur	••	••	••	-20	~ 44	•	19	- 4	J	32	0	U
79-A] B	2·61] 2·07													
<u>c</u>	1.23	•												
D E	1 23	Sivasangu Nadan, Saptur	••			515	1	0	168	1	0	347	0	U
1 4	2.27	,			-								~	-
F H	1.22													
G	1.13													
Ķ	1·24 1·22													
L J	1.22)							,						
	-							- 1						

Statement showing the particulars of pannai wet lands leased out to the tenants of Saptur village bearing a rent of Rs. 14 per acre.

Burvey		pahtur Amage pear	ing e	100	0 01 1							Balance	afte	ır
aumber and letter.	Extent.	Name of the leases.				Lease	ащо	udę,	Asse	BING	Π Ė.	deductji aasesan		
		Lease an	rount	of fas	li 1320	•								
	▲ C8.					rs	A.	P.	B8.	A. :	P.	Rs.	A.	P.
23-1	1.74	Perumal Nayakar, Palayur	•	• •	••	26		0	24	6	0	2	8	0
3	0.35	Do. Polomer	•	٠.	• •	5 28	14 9	0	24 24	14	0	1	0	0
.2 6	1.77 1.51	Ramaswami Maniam, Palayur K. Manthayappa Maniam, Sapt		• •	• •	32	2	0	21	2	0	3 11	12 0	0
34	7.30	Pitchandi Tevar, Saptur				83	4	ō	68	ō	ō	15	4	ŏ
40-2	0.74		_					_	··				_	•
54-4	0.41	P. M. Ramaswami Maniam, Saj	_		• •	7 3	0	0		12	0	1	4	0
107	2.01	Santhana Nayakar, Saptur		• • • • • • •	 12 الما	_	U	v				3	0	0
		Lease	amou	44 OJ J	asli 13									
23-1 3	1·74 0·35	****				• • •			••					
5	1.77	****							••			900		
26	1.51	Perumal Kudumban, Saptur .	•	••	••	71	2	0	21	2	0	50	0	0
3/4	7.30	Letchmana Nadar	•	••	••	110	0	0	68	0	.0	42	.0	0
40-2 54-4	0·74 0·41	****				•			• • • • • • • • • • • • • • • • • • • •			***		
107	2.01	Santhana Nayakar, Saptur .			• •	6	0	0	••			6	0	0
ŧ -		Lease	amou	nt of j	aeli 13	22.								.!
23-1	1.74	Perumal Nayakar, Palayur	-			34	6	0	24	6	0	10	0	0
8	0.35	Do.	•	• •	• •		14	40		14	0	3	0	0.
5	1.77	Nagappa Nayakar, Palayur .		• •	• •	33 36	13 2	0	24 21	13 2	θ.		. 0	Ŏ
26 34	1·51 7·30	T. Perumai Kudumban, Alagar R. Gopal Maniam		• •		120		ŏ	89		0	.15 31	0	0
40-2	0.74	Yacob, Sempatti		• •	• •		10	Ŏ	10	-ĕ	Ŏ.	6	4	ŏ
54-4	0.41	Solamalai Maniam, Saptur		••	• •	_	10	Ô	5	12	0		14	0
. 107	2.01	Santhana Nayakar, Saptur .	•	••	••	6	0	0		•		6	0	0
		Lease a	amoun	t of f	<i>zeli</i> 132	23.								
23-1	1.74					•	•		•	•		• •		
3	0.35	***				•			•	•		•	•	
26	1.77 1.51					•			-	•		• •		
34	7.30	****										• •		
40-2	0.74						• ,			•		•		
54-4	0.41	Santhana Namahan Santun				æ	٠ ,	0	-	•				_
107	2.01	Santhana Nayakar, Saptur .			- 22 104	. ·	U	U	•	•		6	0	0
	4 4 4	Lease of						^	94					
2 3-1 3	1·74 0·35	K. Nagayya Maniam, Saptur . M. Ramaswami Maniam, Saptu		••	••	45 12	6 14	0	24 4	14	0	21 8	0	. 0
5	1.77	Perumal Nayakar, Palayur				42	5	ŏ		13	ŏ	27	8	0
26	1.51	P. R. Subrahmanya Pillai, Pa		:	• •	51	2	0	21	2	Ō	30	ŏ	ŏ
84	7.30	K. Koppayya Maniam, Saptur	'	••	••	124	3 10	0	102	3 6	Ŏ	22	0	Ō
40-2 54-4	0·74 0·41	K. Muthuswami Pillai, Saptur R. Pethanna Maniam, Saptur		::	••		12	ŏ	10 5	12	0	14 15	4	0
.107	2.01	Santhana Nayakar, Saptur .			• •	6		Õ			·	16		ŏ
		Lease o	amour	at of f	asli 13	25.								•
23-1	1.74	A. Gopal Nayakar, Palayur .		••		46	14	0	24	6	0	22	8	^
3	0.35	M. Arunachala Tevar, Palayu	ır			8	2	0	4	14	ŏ	3	4	0
5	1.77	Nagappa Nayakar, Palayur	•	••	••	42		Ŏ		13	0.	17	4	0
26 34	1·51 7·30	M. Arunachala Tevar, Palayur Seeniswami Nayakar, Saptur		• •	• •	49 127		0	21 102		0	28	0	0
40-2	0.74	E. Sonai, Sempatti	• •			23		ō		6	ŏ	25 13	0	0
54-4	0.41	K. Koppayya Maniam, Saptur		• •	••	13		0	5	12	0	7		ŏ
107	2.01			••	••	6	0	0	•	•		6	0	•
		Lease	amout	u of f	ash 13	26.								
23-1	1.74	S. Nagappa Nayakar, Palayur		••	••	41	6	0		6	0	17	0	0
3	0.35	A. S. Gopal Nayakar, Palayur		**			14	Ŏ		14	0	3	ŏ	ŏ
5 26	1·77 1·51	P. Perumai Nayakar, Palayur C. Ponnuswami Chetti, Alagap	mri	••	• • •	39 42		0	24 21	13 2	Ŏ	14		0
34	7.30	K. Alagar Chetti, Alagapuri				123	3	ŏ	102		0	21 21	4	0
89	3.49						•	_		•	-			v
40-2 54-4	0.74	M. Seku Ravuttar P. Manthayappa Poosari, Sapt	har-	•••	• • •		10	0	10		0	9	4	0
54-4 107	0·41 2·01	r, manusyappa rocert, cap		••	••	11	. 12	0		. 12	0	6	-	0
		Lease	amour	u of i	asli 13							•	•	
23-1	1.74	P. Periaswami Pillai, Palayur					14	0	4	_	_		_	
23-1 3	0.35	K. Sellamutu Maniam, Saptur		••	• • •		14	ŏ	24 4	6 14	0	15 3		_
5	1.77	P. Perumal Nayakar, Palayur		••	• •	45	13	0	24	13		21		0
26	1.51	N. Subbu Nayakar, Septur	• •	••	••		10	0.	21		0	27	8	0
. 34	7-30	K. Karuppana Maniam, Saptu	ur.	••	••	123	3	0	102	3	0	21	0	0

Statement showing the particulars of pannai wet lands leased out to the tenants of Saptur village bearing a rent of Rs. 14 per acre—cont.

Burvey number	Extent.	Name of the lessee.	<u>, , , , , , , , , , , , , , , , , , , </u>		Leage a		int,	Ames	ine i	ŧ.	Balanc deducti		
and letter.		Lease amount of	of fasti	1327	-cont.						1200 040	no n	h .
	Acs.				RS.	▲.	P.	RS.	▲.	P.			_
39	3.49	••••				<u>-</u> .			<u>-</u> -	r.	RS.	Δ.	P.
40-2	0.74	M. Pethanna Maniam		••	21	6	0	10	8	0	11	^	Α.
54-4	0.51	K. Rengaswami Raju				12	0		12	0	11	0	0
107	2.01	••••				_	•			v	_	U	U
14,		_						·	•		••		
		Lease amor	urt of j	aski 13	28.								
23-1	1.74	K. Muthuswami Pillai, Saptur	••	••	45	6	0	24	6	0	21	0	0
3	0.35	R. Mariyappa Maniam, Saptur	• •	• •	12	6	0	4	14	0	7	8	0
5.	1.77	K. Mutauswami Pillai, Saptur	••	• •	55	13	0	24	13	0	31	0	Ð
2 6	1.51	M. Paramasiva Maniam	••	••	62	2	0	21	2	0	41	0	0 -
34	7-30	Subba Nayakar, Saptur	••	••	192	3	0	102	3	0	90	0	0
39-3.	0.49	••••			. •	•		•	•		• •		
40-2	0.74	Kandaswami Tevar, Saptur	••	••	37	6	0	10	6	0	27	0	0
54-4	0-41	N. Verapadra Maniam, Saptur	•••	· • •	23	12	0	5	12	0	18	0	0
107	2-01	****			•	•		•	•		• .	ı	
		Lease amou	nt of f	asli 13	29.								
23-1	1.74	Masana Maniam, Saptur			89	б	0	24	6	0	65	0	0
3	0.35	Mahamad Gouce Ravuttar, Saptur		••		14	ŏ		14	ŏ	14	ŏ	ŏ
5	1.77	Paraguramu Pethana Maniam, Sapi M. Sankara Kudumban, Alagapuri		• •	100		0		13	0	76	0	0
26 34	I·51 7·30	S. K. Muthu Maniam, Saptur	• •	• •	111 318	2 3	0	$\begin{array}{c} 21 \\ 102 \end{array}$		0	90 216	0	0
39	3.49	Sennaya Maniam, Saptur	••		139		Õ	_	14	ŏ	91	ŏ	ŏ
40.2	0-74 0-41	Sennaya Maniam, Saptur	••	••	51	6	0	10	_	0	41	0	0
54·4 107	2.01	****			:	•		:			• • •		
		Lease amou	nt of fo		20								
	4					_		•				_	_
23·1 3	1·74 0·35	Muthukaruppa Kudumban, Alagap Alagarswami Annavi, Palayur	uri	••	77 22	6 6	0	24 4	6 14	0	53 17	8	0
5	1.77	S. Pethana Maniam, Saptur	••			13	0		13	ŏ	61	ŏ	ŏ
26	1.51	Sankara Kudumban, Alagapuri A. Muthu Tevar, Palayur	••	• •	111 113	2	0	21	2 14	0	90	0	0
34 39	7·30 3·49	A. Bidding igvan, I slaydi	••	• •	110	. 13	υ	***	. 14	0	65	0	v
40-2	0.74	Koppayya Maniam, Saptur	• •	• •	41	6	0	10		0	31	0	0
54-4 107	0·41 2·01	Ramaewami Maniam, Saptur	••	••	28	12	0	•	12	0	23	0	0
701		Y 45 44 450		. 4 12 1				-	-		• •		
		Lease ame	ount of	Jasu 1		_	•		_	_		_	_
23-1	1·74 0·35	Alaga Kudumban, Alagapuri Vellaya Kudumban, Saptur	••	••	74 18	6 14	0	24 4		0	50 14	0	0
3 5	1.77	Alega Kudumban				13	Ŏ	$2\overline{4}$		ŏ	53	ŏ	ŏ
26	1.51	Sankara Kudumban, Alagapuri	• •	••	102	2	0	21	2	0	81	0	0
3 4 39	7·30 3·49	R. Pethana Maniam, Saptur Guruswami Tevar, Saptur	••	••	211 105	3 14	0	102 48	3 14	0	109 57	0	0
40-2	0.74	Perumal Maniam, Saptur	•••	••	35	6	0	10	6	ŏ	25	ŏ	ŏ
54-4	0.41	M. Ramaswami Maniam, Saptur	• •	• •		12	0		12	0	22	0	0
107	2.01	····		_	• •		_	•			••		
		Lease amount of one fash on the	iand le	ased or		_	_		_	_		_	_
23-1	1.74	Alaga Kudumban, Alagapuri Cinnamuthu Karuppana Maniam, S	ant	• •	95 18	6 14	0	24 4		0	7 <u>1</u>	0	0
3 5	0·35 1·77	7.7	aptur	••		13	0	24	14	ő	12 71	0	Ö
26	1.51	Paramasiva Maniam, Saptur			117	2	0	21	2	0	98	0	0
34	7·30		•••	••	268 110	3 14	0	102 48	3 14	0	166 62	0	0
3 9 40-2	3·49 0·74	S. Sennaya Maniam, Saptur	•••	••	37	6	0	10	6	0	27	0	0
54-4	0.41	V. Algar Maniam, Saptur	• •	••	37 20	12 2	0	5 28	12 2	0	32	0	0
107	2-01	Thiruvengata Tevar, Saptur	••	••	32	Z	v	20	2	U	4	U	υ
	1	Lease amount of one fasti on the land le	ased o	ut for t	hree fas	lie j	rom	1335 to	1337	7.			
. ·	1.74	S. Nagappa Nayakar, Palayur			74	в	0	24	6	o	50	0	0
23-1 5	1.74	S. Algar Nayakar, Palayur	••	••	27	14	0	4	14	0	23	0	0
~	0.77	K. Ramaswami Nayakar, Palayur	••	••	85 161		0	24 21	13 2	0	61	0	0
36	1·51 7·30	N. Gurunatha Maniam, Saptur K. Koppayya Maniam, Saptur	••	••	101 223	2	0		3	0	$\begin{array}{c} 80 \\ 121 \end{array}$	0	0
34 39	3-49	Moocka Tevar, Saptur	••	• •	76	14	0	48	14	Ó	28	0	0
40	0-74	P. Patchandi Maniam, Saptur P. Sattanatha Tevar, Saptur	••	••	41 37	6 12	0		6 12	0	31 32	0	0
5 <u>4-2</u> 107-4	0·41 2·01	M. Vyravar Raju, Saptur	•••	••		10	Ŏ	28	2	ŏ	4	8	ŏ
TA 1.2													

Statement showing the particulars of pannai wet lands leased out to the tenants of Saptur village bearing a rent of Rs. 14 per acre—cont.

Burvey number and letter.	Extent,	Name of the leagee.			Lease at	TOT.	ot.	Аареда	men	k.	Balance deducti	ng t	he
	I	ease amount of one fasti on the land le	ased ou	t for	three fas	lio j	from 1	338 <i>to</i>	134	0.			
	≜ 08.	, ••			RS.	A.	P.	BS.	▲,	P.	BS.	▲.	r.
23-1	1.74	K. Muthukrishnama Nayakar, Pals	vur		61	6	0	24	6	0	37	Ð	0
5	1.35	S. Alagar Nayaker, Palayur	• • •		25	14	0	4	14	0	21	ŏ	ŏ
	0.77	P. Kumaru Tevar, Palayur		٠.	65	13	0	24	13	0	41	Ö	Ö
26	1.51	N. Gurunatha Maniam, Saptur			72	2	0	21	2	0	51	ō	ŏ
34	7-30	Thanga Meeran Sahib, Dindigul	• •		256	3	0	102	3	0	154	Õ	ŏ
39	3.49	M. Subbiah Pillai, Saptur		٠.	76	14	0	48	14	0	28	Õ	ō
40	0.74	S. Muthu Maniam, Saptur			31	6	0	10	6	0	21	Ô	Ò
54-4	0.41												_
107-4	2.01	M. Muthu Maistri, Saptur	••	••	35	2	0	28	2	O,	7	0	.0
		Lease amount of one fasti on the land	i leased	out f	for three j	asi	is from	n 1341	to 1	l3 4 8.			
23-1	1.74												
3	0.35								•		• • • • • • • • • • • • • • • • • • • •		
5	1.77	**						•			•••		
26	1.51	A. Muthu Tevar, Sempatti			48	2	0	2i	2	0	27	Ð	۵
34	7.30	S. Seclana Maniam, Saptur	• •		198	11	Ō	102		ŏ	96	8	ŏ
39	3.49		**				-		_	•	•	v	•
40-2	0.74							• •	•		••		
54.4	0.41	S. P. Alagar Maniam, Saptur			21	4	0	5	12	0	15	8	0
107	2.01	M. Muthu Maistri, Saptur	••	•••	35	2	Ö	28	2	ŏ	7	Ö	ŏ
		Lease amount of one fasti on the land	d leased	out	for three	faei	is fro	m 1344	to :	1346.			
23-1	1.74	P. Kali Nayudu, Saptur			49	0	0	24	6	0	24	10	0
3	0.35	N. Sankaralingan, Pillai, Palayur	••		15	_	ŏ	4	_	o o	11	Ŏ	ŏ
5	1.77	Do	•••		49		ŏ	24		ŏ	25	ŏ	ŏ
26	1.51	Alagarswami Annavi, Palayur	••	••	53		ŏ	21	2	ŏ	32	8	Ö
34	7.30	2210Rata 4.0mt 1111110 .1) . one 2 or	••	••	•		•		-	•	_	_	v
39	3.49	****						• •			••		
40-2	0.74	K. Karuppana Maniam, Saptur			28	6	0	ıò.	6	0	18	0	0
54.4	0-41	M. Cinna Pethana Maniam, Saptur		• •		12	ŏ		12	ŏ	15	Õ	ŏ
107	2.01	M. Muthu Maistri, Saptur	••	••	35	2	ŏ	28	2	ŏ	7	0	ŏ
	2.07	TILL THE VALUE AMOSTOMES POR PARENT	••	• •		_	-	-0	-	v	•	v	U

Statement showing the particulars of pannai wet lands under Kadambankulam tank of Saptur village leased out for cultivation bearing an assessment of Rs. 18 an acre.

· Fasli 1320.

0-42		• 00	Tr. Mr Januarya Manjama Cantum			43	7	0	32	-			_	_
Do. 15 7 0	E116													
4-00							_	_		_	-			
Do. 14 8 0 12 12 0 1 12 0 1 12 0 1 78 K. Muthukumaru Servai, Saptur 57 1 0 32 1 0 25 0 0 0 1 75 5 42 Periaewami Poosari, Saptur 145 9 0 97 9 0 48 0 0 0 0 0 0 0 0 12 15 0 8 4 0 0 0 0 0 0 0 0 0 0 0 0 0 0 0 0 0 0					• • •			_			-			
1-78 K. Muthukumaru Servai, Saptur 57 1 0 32 1 0 25 0 0 1-75			28Angs termsakasını mentem, 2sh.	ULE.			-	-			_			
1-75							_	-			_			
145 9 0 97 9 0 48 0 0 0 0 0 0 0 0 0 0 0 0 0 0 0 0 0				• •	• •			-		_	_		-	
1-80					••			-			-		-	
1-80					• •		-	_			-			
1-00				• •	• •			-			-		_	0
4-24 Krishnappa Maniam, Saptur				• •	• •		-	_		-	-			
Do. S5 6 0 S2 6 0 S3 0 0				• •	• •		_	-		_	-		_	0
3.38 K. Sangaralinga Maniam, Saptur				• •	• •					_	_			
3-31 K. Nagaiah Maniam, Saptur				• •	• •			-			_		-	
Do. 13 7 0 11 3 0 2 4 0			K. Sangaralinga Maniam, Saptur	• •	• •			-			-		0	0
1-12 Subbayya Pillai, Saptur 26 11 0 20 3 0 6 8 0 0.76 Do 18 15 0 13 11 0 5 4 0 0.81 Do 19 13 0 14 9 0 5 4 0 0.56 Rajah Kudumban, Vadamalsikurichi 14 5 0 10 1 0 4 4 0 0.70 M. Subbayya Pillai, Saptur 13 14 0 12 10 0 1 4 0 0.70 M. Subbayya Pillai, Saptur 13 14 0 12 10 0 1 4 0 0.70 M. Subbayya Pillai, Saptur 13 14 0 12 10 0 1 4 0 0.70 M. Subbayya Pillai, Saptur 13 14 0 12 10 0 1 4 0 0.70 M. Subbayya Pillai, Saptur 13 14 0 12 10 0 1 1 0 0 0.70 M. Subbayya Pillai, Saptur 17 9 0 13 5 0 4 4 0 0.30 Muthayya Chetti, Saptur 20 1 0 17 13 0 2 4 0 0.30 Muthayya Chetti, Saptur 20 1 0 17 13 0 2 4 0 0.30 Muthayya Chetti, Saptur 20 1 0 17 13 0 2 4 0 0.30 Muthayya Do 38 6 0 27 6 0 11 0 0 0.30 Do 38 6 0 27 6 0 11 0 0 0.30 Do 100 7 0 57 0 0 43 0 0 0.30 Do 100 7 0 57 0 0 43 0 0 0.30 Do 100 7 0 57 0 0 13 6 0 0 0.30 Do 100 7 0 23 15 0 16 8 0 0 0.30 Muthukumaruwami Nayakar, Saptur 40 7 0 23 15 0 16 8 0 0.56 Aruchuna Manjam, Saptur 16 9 0 10 1 0 6 8 0 0.56 Aruchuna Manjam, Saptur 16 9 0 10 10 1 0 6 8 0 0.56 Do 16 0 0 0 0 0 0 0 0 0 0 0 0 0 0 0 0 0 0				• •				-			-		4	0
O-76				• •				-			-	2	4	0
0.81 Do. 19 13 0 14 9 0 5 4 0 0.56 Rajah Kudumban, Vadamalaikurichi 14 5 0 10 1 0 4 4 0 0.70 M. Subbayya Pillai, Saptur 13 14 0 12 10 0 1 4 0 3.05 Rajah Kudumban, Vadamalaikurichi 67 7 0 54 15 0 12 8 0 0.74 Do. 17 9 0 13 5 0 4 4 9 0.39 Muthayya Chetti, Saptur 20 1 0 17 13 0 2 4 0 1.52 Do. 38 6 0 27 6 0 11 0 0 3.19 Do. 100 7 0 57 0 0 43 0 0 0.32 Do. 100 7 0 57 0 0 43 0 0 0.32 Do. 90 0 5 12 0 3 4 0 0.32 Do. 90 0 5 12 0 31 0 0 0.33 Muthukumaruswami Nayakar, Saptur 82 2 0 51 2 0 3 4 0 0.30 Muthukumaruswami Nayakar, Saptur 40 7 0 23 15 0 16 8 0 0.68 Do. 92 1 0 55 1 0 37 0 0 0.56 Aruchuna Manjam, Saptur 16 9 0 10 1 0 6 8 0 0.0 0.0 0.0 0.0 0.0 0.0 0.0 0.0 0.0 0					• •			-			_	6	8	0
0.56 Rajah Kudumban, Vadamalaikurichi 0.70 M. Subbayya Pillai, Saptur		0.76			• •			-			-	5	4	0
0.70 M. Subbayya Pillai, Saptur		0.81			• •		_	-		-	_	5	4	0
0.70 M. Subbayya Pillai, Saptur		0.56	Rajah Kudumban, Vadamalaikuri	hi			_	-		_	•	4	4	0
0.74		0.70	M. Subbayya Pillai, Saptur					-			0	1	4	
0.74		3.05	Rajah Kudumban, Vadamalaikurio	:hi			_	-			0	12	8	0
0.39 Muthayya Chetti, Saptur		0.74			• •		9	0	13	5	0	4	4	
3-19 Do		0.39	Muthayya Chetti, Saptur		• •		_	-		13	0	2	4	
3-19 Do		1.52	17		• •		6	-	27	6	0	11	Ō	-
0-32 Do		3.19	Do			100	7	0	57	0	0	43	ō	-
2-84 S. Alagan Maniam, Saptur		0.32				_		0	5 3	12	0		_	
4-00 Do		2.84	S. Alagan Maniam, Saptur	• •	• •		2	0		2	0	31		
1-33 Muthukumaruswami Nayakar, Saptur						89	0	0	72	0	0		-	-
2-63 Do		1.33	Muthukumaruswami Nayakar, Sap	tur	.,	40	7	0	23	15	0	16		_
0.56 Aruchuna Manjam, Saptur 16 9 0 10 1 0 6 8 0 3.06 Do. 92 1 0 55 1 0 37 0 0 3.64 Do. 86 0 65 8 0 20 8 0 4.26 Chinnaewami, Nayudu, Saptur 146 11 0 76 11 0 70 0 0 0.82 Do. 26 12 0 14 12 0 12 0 0 1.32 Sundare Tevan, Saptur 42 13 0 23 13 0 19 0		2.63	$\mathbf{D_0}$.			68	9	0	47	5	0	21	_	
3.06 Do		0.56	Aruchuna Manjam, Saptur			16	9	0	10	1	0	6		_
3.64 Do			Do			92	1	0	55	1	0	37	_	_
4.26 Chinnaswami, Nayudu, Saptur						86	0	0	65	8	0			
0.82 Do			Chinneswami, Nayudu, Saptur			146	11	0	76	11	0			
1.32 Sundare Tevan, Saptur 42 13 0 23 13 0 19 0						26	12	0	14	12	0		_	-
						42	13	0	23	13	Ô		-	-
1·08 Do 29 8 0 19 8 0 10 9 o		1.08	D _a			29	8	0	19	8	0	10	_	-

Statement showing the particulars of pannai wet lands under Kadambangulam tank of Saptur village leased out for cultivation bearing an assessment of Rs. 18 an acre—cont.

-	J		_			D
Survey number. and letter.	Extent.	Name of the lessee.		Lesse amount,	Assessment,	Balance after deducting the assessment,
4-1 100001.		Fasli 132	0—cont.			
	ACS.			BS. A. E	BS, A. P.	RS. A. P.
116	3.14	Karuppana Manjam, Saptur			0 56 9 0	33 4 0
	2.42		• • •	53 9 (21 2 (10 0 0
	0-77 1-89	T) -		47 0		7 4 0 13 0 0
	1-08	Ort to Jan Donnetton Sontan		27 3	0 19 7 0	7 12 0
•	1.52		• • •		27 6 0	3 8 0
	5·21 5·00	Subbah Nayakan, Saptur Subrahmanya Pillai, Saptur		<u> </u>	0 93 3 0 0 90 0 0	29 O O 51 O O
	1.67	Subbayya Pillai, Saptur			0 30 1 0	70 4 0
	96-81	Fasli Mandappa Maniam, Saptur	1321.	2,972 9	0 1,742 1 0	1,230 0 0
	20,01		1322.	- , -,-	.,,,,,,,,,,,,,,,,,,,,,,,,,,,,,,,,,,,,,,	-,
	9.49	T. (1841)	1024,			
116-2 7	2·02 3·92	A. Nagayya Maniam, Saptur .		102 1	0 70 9 0	31 8 0
8	3.34	A. மு. Raja Kudumban, Vadamalaik	urichi	88 JI :	3 50 10 0	38 1 3
9	2-09	Pitchal Ravuttan, Saptur	••	61 2	37 10 0 38 14 0	22 4 0
10 11	2·16 3·12	N Callery Taran Carter	• • • • • • • • • • • • • • • • • • • •		56 3 0	50 4 0
12	2.52	Ramalinga Ayyar, Athikaraipatti			29 14 0	20 8 0
13	2.08		••		$egin{array}{cccccccccccccccccccccccccccccccccccc$	100 0 0 20 8 0
14 15	1·48 2·02	Do	• • • • • • • • • • • • • • • • • • • •	63 6	· · · · · · · · · · · · · · · · · · ·	27 0 0
16	2.70	M. Subbayya Pillai, Saptur			48 10 0	115 4 0
17	1.35	ng at 1 the America Control	•• ••`		$egin{pmatrix} 24 & 5 & 0 \ 29 & 5 & 0 \ \end{bmatrix}$	15 4 0 22 6 0
18 19	1-63 2-00	or 1-1 bus Amoust Camerus			36 0 0	27 8 0
20	1.38	ne it is a married Company			24 13 0	18 15 0
21	2.21	A 37 Maniam Cantum	• • •	70 2 (110 13 (30 6 0 60 1 2 0
22 23	2·78 2·04	man a 7 m dan a Canadaan			36 11 0	27 12 0
24	2.66	A. Nagayya Maniam, Saptur		81 0 (33 2 a
26	1.07	· · · · · · · · · · · · · · · · · ·		33 4 0 81 0 6		14 0 0 28 4 0
$\begin{array}{c} 25 \\ 27 \end{array}$	2-93 1-87	Do		50 11 (17 0 0
28	2.36				42 8 0	18 4 0
29	2.56	Troises Cantag		76 1 (47 7 () 46 1 0) 28 7 0	30 0 0 19 0 0
30 31	1 58 2·74	Pitchei Ravuttan, Saptur		84 9		35 4 0
32	1.40	A. Nagayya Manjam, Saptur		45 3 (20 0 0
33	1.33		•••	42 7 (65 11 (18 8 0 20 0 0
34 35	2·54 3·61	Do		98 8 0	65 0 0	33 8 0
36	2.10	Do		55 13 (37 10 (37 13 0. 14 4 0
37	1 30	A. Nagayya Maniam, Saptur	• • • • • • • • • • • • • • • • • • • •	53 7 0		18 0 0
38 39	1·97 1·44	Pitchai Rayuttan, Saptur		44 15 (19 0 0
40	1.87			48 11 (36 6 (33 11 0 23 6 0	13 0 0 13 0 0
41 42	1·30 2·10			7.5	37 13 0	11 8 0
43	2.02	Do			36 6 0	24 0 0
44	2.23		••	65 2 6 71 3 6) 40 2 0) 43 15 0	25 0 0 27 4 0
45 46	$\begin{array}{c} 2 \cdot 44 \\ 1 \cdot 37 \end{array}$	Titorani anni anni		36 11		12 0 0
47	1.53	Nagayya Manjam, Saptur			27 9 0	15 0 0
48	1.69	E Incine) Tour		· _ ·	0 30 7 0 0 22 2 0	13 0 0 12 8 0
49 50	1·23 1·63	Pitchai Ravuttan, Saptur		_	29 5 0	16 4 0
51	1.76	Nagayya Manjam, Saptur			31 11 0	17 0 0
52	1.29	I located and) 23 3 0) 33 8 0	13 0 0 18 0 0
53	1.86	-		_	-	
		For three fashis fr			0 50 10 0	37 O O .
116-88 9	3·34 2·09	இ. மு. Rajah Kudumban, Vadamalaji Do			37 10 0	
10	2.16	C. S. Venkatta Raju of Rajapalaiyan	n	• •	38 14 0 56 3 0	• •
11 12	$\frac{3 \cdot 12}{2 \cdot 52}$	Do. Do.	••	••	45 6 0	••
13	2.08	Do.	••	• •	37 7 U	••
14	1-48	Do. Do.	••	• •	26 10 0 36 6 0	• •
15 16	2-02 2-70	M Subbayva Pillai, Saptur		163 14	48 10 0	115 4 0
17	1.35	C. S. Venkatta Raju of Rajapalajyan			24 5 0	• •
18	1.63	Do.	••	• •	29 5 0 36 0 0	• •
19	2·00 1-38	Do. Do.	••	• •	24 13 0	
20 21	2-21	Do.			39 12 0 50 1 0	• •
22	2.78	Do. Do.	 	••	50 1 0 36 11 0	••
23	2-04, 2-66	Do. Do.	• •	••	47 14 0	••
24	#-"U™	··· •··				

Statement showing the particulars of pannai wet lands under Kodambankulam tank of Saptur village leased out for cultivation bearing an assessment of Rs. 18 an acre—cont.

Survey number and letter.	Extent.	Name of the leases.		Leage amount,	Assessment,	Balance after deducting the assessment.
		For three faslis from 1323 t	o 1328	-cont.		
	ACS.			BS. A. P.	RS. A. P.	BS. A. P.
116-25	2.93	C. S. Venkatta Raju of Rajapalaiyam	• •	••	19 4 0	••
26	1.07	D_0 .	• •		52 12 0	• •
27	1.87	C. P. Venkata Raju of Rajapalaiyam	- •	• •	33 11 0	• •
28	2.36	D ₀ .	• •	••	42 8 0 46 1 0	• •
29	2.56	Do. Do.	••	• •	28 7 0	••
30 31	1·58 2·74	Do.	••	• •	49 5 0	• •
32	1.40	Do.	• •	••	25 3 0	• •
33	1.33	$\overline{\mathbf{D}}_{0}$.	• •	••	23 15 0	••
34	2.54	$\mathbf{D_0}$.		• •	45 11 0	• •
35	3 ·61	$\mathbf{D_0}$.	:-	• •	65 O O	• •
36	2.10	$\mathbf{p_o}$.	÷.		37 13 0	• •
37	1.30	Do.	• •	* 1	23 6 0	* *
38	1·97 1·44	Do. Do.	• •	• •	35 7 0 25 15 0	••
39 40	1.87	Do.	••	• •	33 11 0	• •
40 41	1.30	$\mathbf{D_0}$.	• •	••	23 6 0	••
42	2.10	Do	•••	••	37 13 0	••
43	2.02	Do.			36 6 0	••
44	2.23	Do.	• •	• •	40 2 0	
45	2.44	Do.		• •	43 15 0	••
46	1.37	Do.	• •		24 11 0	:•
47	1.53	\mathbf{p}_{0} .	• •	• •	27 9 0	
48	I.89	Do. Do.	• •	• •	30 7 0 22 2 0	••
49	1.23	Do.	• •	• •	29 5 0	• •
50 51	1·63 1·76	Do.	••	••	31 11 0	••
52	1.29	Do.	•••	••	23 3 0	•••
53	1.86	Do.		• •	33 8 0	• •
00						
		Total 84.55	• •	2,749 11 0	1,729 5 0	1,020 6 0
		7712 IBO	•			
		Fasli 1320	D .			
116-7	3.92	C. P. Venkata Raju of Rajapalayam	••	••	70 9 0	••
8	3.34	Do.		• •	60 2 0	••
9	2.09	<u>р</u> о.	• •	• •	37 10 0	• •
10	2.16	Do.	••	• •	38 14 0 56 3 0	• •
11	3.12	Do.		• •	56 3 0 45 6 0	• •
12 13	2·52 2·08	Do, Do,	••	••	37 7 0	• •
13	1.48	Do.	• • •	••	26 10 0	••
15	2.02	Do.	• • •	••	36 6 0	•••
ĩĕ	2.70	Do.		••	48 10 0	• •
17	1.35	Do.	• •	••	24 5 0	
18	1.63	<u>р</u> о.	• •	• •	29 5 0	• •
19	2.00	Do.	• •	••	36 0 0	• •
20	1.38	Do.	••	••	24 13 0 39 12 0	••
21	2·21 2·78	Do. Do.	••	••	50 1 0	••
22 23	2.04	Do.	••	• •	36 11 0	••
24	2.66	Do.	• • •	••	47 14 0	••
25	2.93	Do,	••	••	52 12 0	••
26	1.07	Do.		••	19 4 0	
27	1.87	Do.	• •		33 11 0	• •
28	2.36	Do.	• •	**	42 8 0	• •
29	2.56	Do.	• •	••	46 1 0	• •
30	1.58	Do.	••	• •	$\begin{array}{cccccccccccccccccccccccccccccccccccc$	••
31 32	2·74 1·40	Do, Do,	••	•	25 3 0	••
33	1.33	Do.	••	•••	23 15 0	•••
34	2.54	Do.	• • • • • • • • • • • • • • • • • • • •	••	45 11 0	••
35	3.61	Do.			65 0 0	• •
36	2.10	Do.		••	37 13 0	
37	1.30	Do.		* *	23 6 0	
38	1.97	<u>D</u> o.	• •	• •	35 7 0	• •
39	1.44	Do.	••	••	25 15 0	• •
40	1.87	Do.	• •	••	33 11 0 23 6 0	••
41 42	1·30 2·10	Do. Do.	• •	• •	23 6 0 37 13 0	• •
42 43	2.02	Do. Do.	• • •	••	36 6 0	••
44	2.23	Do.	•••	••	40 2 0	••
45	2.44	Do.			43 15 0	••
46	1.37	Do.	••	••	24 11 O	
47	1.53	Do.	• •	• •	27 9 0	• •
48	1.69	Do.	••	••	30 7 0	••
49	1.23	Do.	• •	••	22 2 0	••
50 E1	1.63	Do.	• •	••	29 5 0 31 11 0	
51 52	1·76 1·29	Do.	••	• •	23 3 0	••
53	1.28	Do. Do.	••	••	33 8 0	::
					1 720 10 0	1.498 8 0
		Total 96-60	•••	3,237 5 0	1,738 13 0	1,498 8 0

rs.	18 an	acre.			•	
Survey	Extent.	Name of the lease,		Leage amount,	Assessment.	Balance after
number and letter,	MICHI,	Marrie of and leafeer.	•	Months introductiv	was castrions?	deducting the
		Faeli 1327	7.			
	ACS.			BS. A. P.	RS. A. P.	RS. A. P.
116-2	2.02	Sant. M. Kadar Meera Rayuttar, Saptur	• •	••	••	••
7	3.92	Do.	• •	• •	53 7 0	••
8	3.34	Do.	••	• •	60 2 0 37 10 0	••
9 10	2·09 2·16	Do. Do.	••	••	38 14 0	• •
11	3·12	Do.	• • • • • • • • • • • • • • • • • • • •	• •	56 3 0	• •
12	2.52	Do.			45 6 0	• •
13	2.08	Do.	• •	••	37 7 0	• •
14	1.48	Do. Do.	••	••	26 10 0 36 6 0	• •
15 16	2·02 2·70	Do.	• •	• •	48 10 0	••
17	1.35	Do.	••	••	24 5 0	••
ĩs	1.63	Do.	• •	• •	29 5 0	••
19	2.00	Do.	• •	• •	36 0 0 24 13 0	
20	1·38 2·21	Do. Do.	••	••	39 12 0	• •
21 22	2.78	Do.	••	••	50 1 0	••
23	2.04	Do.	••	••	36 11 0	
24	2.66	Do.	• •	• •	47 14 0	
25	2.93	Do.	• •		52 12 0 19 4 0	• •
26	1.07 1.87	Do. Do.	••	• •	33 11 0	••
27 28	2.36	Do.	•••	••	42 8 0	• • •
29	2.56	Do.		••	46 1 0	. •
30	1.58	Do.	• •	• •	28 7 0	• •
31	2.74	Do.	••	••	49 5 0 25 3 0	• •
32 33	1·40 1·33	Do. Do.	••	••	23 15 0	••
33 34	2.54	Do.	••	• •	45 11 0	• •
35	3.61	Do.	• •	• •	65 0 0	
36	2.10	Do.	• •	• •	37 13 0	••
37	1.30	Do.	• •	••	23 6 0 35 7 0	••
38 39	1·97 1·44	Do. Do.	••	••	25 15 0	••
40	1.87	Do.	• •	••	33 11 0	• •
41	1.30	Do.		• •	23 6 0	• •
42	2.10	Do.	• •	••	37 13 0 36 6 0	••
43	2.02	Do. Do.	• •	• •	40 2 0	••
44 45	2·23 2·44	Do.	••	••	43 15 0	
46	1.37	Do.		••	24 11 0	• •
47	1.53	Do.	• •	**	27 9 0	••
48	1.69	· Do.	• •	• •	30 7 0 22 2 0	••
49	1.23	Do. Do.	••		29 5 0	• •
50 51	1·63 1·76	Do.	•••	••	81 11 0	••
52	1.29	Do.		• • •	23 3 0	••
53	1.86	Do.	• •	• •	33 3 0	• •
		Total	ı	3,965 8 0	1,721 11 0	2,243 13 0
		2011				
		Fasii 132	8.			
		·			_	
116-2	2.02	8. Gu. Venkata Raja, Rajapalayam	• •	• •	53 7 0	••
7 8	3·92 3·34	Do. Do.	• •	••	60 2 0	••
ĝ	2.09	* Do.	• •	• •	37 10 0	• •
10	2.16	Do.		• •	38 14 0	• •
11	3.12	Do.	• •	• •	56 3 0 45 6 0	• •
12 13	2·52 2·08	Do. Do.	• •	••	37 7 0	• •
14	1.48	Do.		••	26 10 0	
15	2.02	\mathbf{D}_{2} .	• •	• •	36 6 0	• •
16	2.70	D ₀ .	• •	••	48 10 0 24 5 0	••
17	1-35	Do. Do.	• •	••	29 5 0	••
18 19	1·63 2·00	Do.	• • •	••	36 0 0	
20	1.38	Do.		• •	24 13 0	• •
21	2-21	Do.	• •	• •	39 12 0 50 1 0	•• ′
22	2.78	Do.	••	• •	36 11 0	• • •
23 24	2·04 2·66	Do. Do.		• •	47 14 0	•••
24 25	2-93	Do.	• •	••	<i>52 12 0</i>	• •
26	1.07	Do.	• •	• •	19 4 0	* *
27	1.87	D ₀ .	• •	• •	33 11 0 42 8 0	• •
28	2·36	Do. Do.	• •	• • •	46 1 0	••
29 30	2-56 1-58	Do.	• •	• •	28 7 0	••
30 31	2.74	$\mathbf{D_0}$.		• •	49 5 0	••
32	1-40	Do.	• •	• •	25 3 0 23 15 0	••
33	1.33	D o. D o.	• •	• •	45 11 0	• •
34 35	2·54 3·61 .	Do.	• •	• •	65 0 0	••
36	2-10	Do.	••		37 13 0	••
	•					

Survey number and letter.	Extent.	Name of the lessee.		Lease amount,	Assessment.	Balance after deducting the assessment.
		Fasli 1328—	cont.			
	ACS.	••		RS. A. P.	RS. A. P.	RS. A. P.
116-37	1.30	8. Gu. Venkata Raja, Rajapalayam	• •	• •	23 6 0	• •
38	1.97	Do. Do.	• •	• •	35 7 0 25 15 0	••
39 40	1·44 1·87	Do.	••	••	33 11 0	••
41	1.30	Do.	••	• •	23 6 0	••
42	2.10	Do.	••	• •	37 13 0	
43	2.02	Do. Do.	• •	• •	36 6 0 40 2 0	••
44 45	2·23 2·44	Do.	••	••	43 15 0	••
46	1.37	Do.	•••	••	24 11 0	• •
47	1.53	Do.	••	• •	27 9 0	• •
48	1.69	D ₀ .	••		30 7 0 22 2 0	• •
49 50	1·23 1·63	Do. Do.	••	••	29 5 0	••
5Ì	1.76	$\mathbf{\overline{D}_{0}}$.	••	• •	31 11 ŏ	••
52	1.29	Do.		• •	23 3 0	
53	1-86	$\mathbf{D_0}$.	. ••		33 3 0	• •
		Tota	1	4,140 13 0	1,721 11 0	2,419 2 0
		Faeli 132	29.			•
116-2	2.02	8. Qu. Venkata Raja, Rajapalayam		• •	• •	
7	3.92	Do.		•••	53 7 0	••
8	3.34	$\mathbf{D_0}$.	• •	•••	60 2 0	
9 10	2·09 2·16	D ₀ . D ₀ .	• •	••	37 10 0 38 14 0	. ••
ii	3.12	D ₀ .	• •	••	56 3 0	••
12	2.52	$\mathbf{D_0}$,		••	45 6 0	••
13	2.08	р _о .	• •	•••	37 7 0	••
14 15	$1.48 \\ 2.02$	D ₀ . D ₀ .	• •	• •	26 10 0 36 6 0	. ••
16	2.70	Do.	• • •	••	48 10 0	••
17	1.35	Do.	••	• •	24 5 0	• •
18	1.63	Do.	••		29 5 0	••
19 20	2·00 1·38	Do. Do.	• •	• •	36 0 0 24 13 0	• •
20 21	2.21	Do.	• • •	• • •	24 13 0 39 12 0	• •
22	2.78	Do.	••	••	50 1 0	• •
23	2.04	\mathbf{p}_{o} .	• •	* *	36 11 0	••
24	2.66	Do.	• •	• •	47 14 0	
25 26	2·93 1·07	Dο, Do.	• •	• •	52 12 0 19 4 0	
27	1.87	$\mathbf{D_0}$.	• • •	• • •	33 11 0	••
28	2.36	$\mathbf{D_0}$.		••	42 8 0	••
29	2.56	D ₀ .	• •	• •	46 1 0	• •
30 31	1·58 2·74	Do. Do.	• • •	• •	28 7 0 49 5 0	• •
32	1.40	Do.	• • • • • • • • • • • • • • • • • • • •	•••	25 3 U	••
33	1.33	Do.			23 15 0	•••
34	2.54	Do.	• •	• •	45 11 0	••
35 36	3·61 2·10	D ₀ . D ₀ .	••	••	65 0 0 37 13 0	• •
37	1.30	D ₀ ,		• • • • • • • • • • • • • • • • • • • •	23 6 0	• •
38	1.97	$\mathbf{p}_{\mathbf{o}}$.		• •	35 7 0	• •
39	1.44	$\mathbf{p}_{\mathbf{o}}$.	••	• •	25 15 0	• •
40 41	1·87 1·30	D ₀ . D ₀ .	•	• •	33 11 0	• •
42	2.10	De.	• • •	• •	23 6 0 37 13 0	••
43	2.02	Do.	• •	••	36 6 0	••
44	2.23	Do.		••	40 2 0	••
45 48	2·44 1·37	Do. Do.	• •	••	43 15 0	••
46 47	1.53	D ₀ .	• •	••	24 11 0 27 9 0	••
48	1.69	D ₀ ,	• • • • • • • • • • • • • • • • • • • •	••	30 7 0	• •
49	1.23	$\mathbf{\underline{p}_o}$.		••	22 2 0	• •
50	1.63	Do. Do.	••	• •	29 5 0	••
51 52	1·76 1·29	Do.	••	• •	31 11 0 23 3 0	• •
53	1-86	Do.	• •	•••	33 3 0	
		Total	١	4,548 15 0	1,721 11 0	2,827 4 0
		Fasi	1830.			
116-2	2-02	Geo. w. Kadar Meera Ravuttar, Saptur				
7	3.92	Do.	••	••	53 7 0	**
8	3.34	Do.	••	••	60 2 0	••
9	2.09	Do.	• •	• •	37 10 0	••
10 11	2·16 3·12	Do. Do.	••	• •	88 14 0 56 8 0	**
			••		56 B Q	••
	II Q.P.	. III—30-A				

Survey number and letter.	Extent.	Name of the lessee,		Lease amount,	Ameminent,	Balance after deducting the assessment,
		Fasli 1330	ont.			
	ACS.			BS, A. P.	BS. A. P.	RS. A. P.
116-12	2.52	S. A. Kadar Meera Ravuttar, Saptur	••	••	45 6 0	**
13	2.08	D o.		••	37 7 0	**
14	1.48	Do.	• •	••	26 10 0	
15	2·02 2·70	Do. Do.	• •	• •	36 6 0	• •
16 17	1.35	Do.	• •	**	48 10 0	• •
îŝ	1.63	Do.	• •	••	24 5 0 29 5 0	• •
19	2.00	Do.		• •	36 O O	••
20	1.38	$\mathbf{p_o}$.			24 13 0	• •
21	2.21	D o.	••	• •	39 12 O	• •
22 23	2·78 2·04	Do. Do.	• •	••	50 1 0	
23 24	2.66	Do.	••	••	36 11 0 47 14 0	• •
25	2.93	Do.	••	4.	52 12 0	• •
26	1.07	Do.	••	**	19 4 0	
27	1.87	Do.	• •	••	83 11 0	4.6
28	2·36 2·56	Do. Do.	••	••	42 8 0	••
29 30	1.58	Do.	••	••	46 1 0 28 7 0	• •
3ĭ	2.74	$\mathbf{D_0}$	•••	•••	49 5 0	• •
32	1·4 0	$\mathbf{D_0}$.	• •	• •	25 3 0	• •
33	1.33	Do.	• •		23 15 0	••
34	2·54	Do.	• •	••	45 11 0	••
35 36	3-61 2-10	Do. Do.	• •	••	65 0 0 37 13 0	••
37	1.30	Do.	• •	• •	37 13 0 23 6 0	• •
38	1.97	Do.	• •	••	35 7 O	••
39	1.44	Do. '		••	25 15 O	• •
40	1.87	$\mathbf{p}_{\mathbf{o}}$.	••	• •	83 11 0	**
41 42	1·30 2·10	Do. Do.	• •	• •	23 6 0	* *
43	2.02	Do.	**	• •	37 13 0 36 6 0	* *
44	2.23	Do.	•••	• • • • • • • • • • • • • • • • • • • •	40 2 0	••
45	2.44	Do.		••	43 15 0	• •
46	1.37	D o.	• •	• •	24 11 0	• •
47 49	1·53 1·69	Do. Do.	• •	••	27 9 0	• •
48 49	1.23	Do. Do.		••	30 7 0 22 2 0	• •
50	1.63	Do.	••	••	29 5 0	••
51	1.76	Do.	• •	••	31 11 0	••
52	1.29	Do.	••		23 3 0	
53	1.86	Do.	••		33 3 0	
		Total	••	4,548 12 0	1,721 11 0	2,827 1 0
		Fael 1331	l.			
116-2	2.02 8	S. A. Kadar Meera Ravuttar, Saptur		• •	••	
7	3-92	Do.	••		53 7 0	••
8 9	3.34	ро.	• •	••	60 2 0	••
. y	2·09 2·16	Do. Do.	••	••	37 10 0 38 14 0	••
10 11	3·12	Do.	••	• •	38 14 0 56 3 0	• •
12	2.52	Do.	• •	••	45 6 0	••
13	2.08	Do. •	• •		37 7 0	• •
14	1.48	. <u>D</u> o.	••	••	26 10 0	••
15 16	2·02 2·70	Do. Do.	••	••	36 6 0 48 10 0	• •
17	1.35	Do.	•••	• •	24 5 0	• •
18	1.63	Do.			29 5 0	••
19	2.00	До.	••	••	36 O O	••
20	1.38	р о.	••	••	24 13 0	• •
21 22	2·21 2·78	Do. Do.	• •	••	39 12 0 50 1 0	• •
23	2.04	Do.	• • • • • • • • • • • • • • • • • • • •	• •	36 11 0	••
24	2.66	Do.		• •	47 14 0	••
25	2.93	Do.	• •	••	52 12 0	• •
26	1-07	Do.	• •	••	19 4 0	• •
27	1·87 2·36	Do.		• •	33 11 0 42 8 0	••
28 29	2·56	Do. Do.	••	••	46 1 0	••
30	1.58	Do.	• •	••	28 7 0	
31	2.74	Do.	• •	••	49 5 0	••
32	1.40	Do.	••	• •	25 8 0	••
33	1·33	Do.		••	23 15 0 45 11 0	• •
34 35	2·54 3·61	Do. Do.	••	••	65 O O	••
36	2.10	Do.	• •	••	37 13 O	••
37	-1-30	D ₀ .	••	••	23 6 O	
38	1.97	Do.	••	**	35 7 0	• •
39	1.44	Do.	. • •	••	25 15 0 33 11 0	**
40	1.87	Do.	**	••	39 TT A	••

Survey number. and letter.	Extent,	Name of the leasee.		Lease amount	. Assessment,	Balance after deducting the assessment.		
		Fasli 1331—c	ont.					
	ACS.			RS. A. P.	RS. A. P.	RS. A. P.		
116-41	1.30	S. A. Kadar Meera Ravuttar, Saptur		••	23 6 0			
42	2.10	Do.		• •	37 13 0	• •		
43	2.02	Do.			36 6 0	• •		
44	2.23	Do.		• •	40 2 0			
45	2.44	Do.			43 15 0	• •		
46	1.37	Do.			24 11 0	• •		
47	1.53	Do.	• •	••	27 9 Q	• •		
48	1.69	Do.	••	• •	30 7 0			
49	1.23	Do.	• •	• •	22 2 0	• •		
50	1.63	Do.	• •	••	29 5 0	• •		
51	1.76	Do.		• •	31 11 0			
52	1.29	Do.	• •	••	23 3 0	• •		
53	1.86	Do.	••	••	33 3 0	••		
		Total		3,761 2 0	1,721 11 0	2,039 7 0		

Leased out for five faelie from 1332 to 1336.

116-2	2.02	S. P. Venkataraju, Rajapalayam	••	••		• •		• •
7	3.92	Do.	• •	• •		70 9	0	••
8	3.34	Do.	• •	• •		60 2	0	• •
9	2-09	Do.	••	• •		37 10	0	• •
10	2.16	$\mathbf{D_0}$.		••		38 14	0	• •
11	3.12	$\mathbf{D_0}$.	••	• •		56 3	0	
12	2.52	Do.				45 6	0	• •
13	2.08	Do.		• •		37 7	0	• •
14	1.48	Do.				26 10	0	• •
15	2.02	Do.	• •	• •		36 6	0	• •
16	2.70	Do.				4 8 10	0	• •
17	1.35	$\mathbf{D_{o}}$,	• •			24 5	0	
18	1.63	Do.	• •	• •		29 5	0	
19	2.00	Do.	••			36 0	0	
20	1.38	Do.		• •		24 13	Ō	
21	2.21	Do.				39 12	Ŏ	• •
22	2.78	Do.				50 1	Ò	• •
23	2.04	Do.				36 11	Ŏ	••
24	2.66	Do.				47 14	Ŏ	••
25	2.93	Do.				52 12	ŏ	• •
26	1.07	Do.	••			19 4	ŏ	• • •
27	1.87	Do.	••			33 11	ŏ	••
28	2.36	Do.	•••	••		42 8	ŏ	••
29	2.56	Do.	•••	•••		46 Î	ŏ	• • • • • • • • • • • • • • • • • • • •
30	1.58	Do.	••	• • • • • • • • • • • • • • • • • • • •		28 7	ŏ	
31	2.74	Do.	••			49 5	ŏ	••
32	1.40	Do.				25 3	ŏ	
33	1.83	Do.				23 15	ŏ	• •
34	2.54	Do.	• • • • • • • • • • • • • • • • • • • •	•••		45 11	ŏ	••
35	3.61	Do.	• • • • • • • • • • • • • • • • • • • •	••		65 0	ŏ	••
36	2.10	Do.	• • • • • • • • • • • • • • • • • • • •			37 13	ŏ	••
37	1.30	Do.		• • • • • • • • • • • • • • • • • • • •		23 6	ŏ	••
38	1.97	Do.	• • • • • • • • • • • • • • • • • • • •	• • • • • • • • • • • • • • • • • • • •		35 7	ŏ	••
39	1.44	Do.		••		25 15	ŏ	••
40	1.87	Do.	••	••		33 11	ŏ	••
41	1.30	Do.	• •	• •		23 6	ő	• •
42	2.10	Do.	• •	• •		37 13	ŏ	••
43	2.02	Do.	••	••		36 6	ŏ	••
44	2.23	Do.	••			40 2	ŏ	••
45	2.44	Do.	••	••		43 15		••
46	1.37	· Do.	* *	• •			Ŏ	••
47	1.53	Do.	• •	••			0	• •
48	1.69	Do. Do.	••	• •		27 9	0	• •
49	1.23		••	••		30 7	0	••
50	1·23 1·63	Do.	••	• •		22 2	0	• •
51	1·03 1·76	Do.	• •	••		29 5	Õ	• •
		Do.	••	••		31 11	Õ	• •
52	1.29	Do.	••	••		23 3	Ó	••
53	1.86	Do.				33 8	0	••
			.	4 200		1 500 30		0.000
			Total	4,566	3 0	1,738 13	0	2,827 6 0

Statement showing the particulars of pannai wet lands leased out for Kattukuttagai amount under Kodambankulam tank of Saptur village bearing an assessment of Rs. 18 an acre—cont.

Ks.	10 8	n acre—cont.								
Survey number and letter.	Extent.	Name of the leasee.	Leas Autte	e of k		Price of kattu- kutagai paddy.	Amen	ment.	Balance after deducting the Assessmen	be
		1	For fac	W 13	37.					
	ACS.					RS. A. P.	124, .	A. P.	B8, A.	r.
116-2	2.02	Gopala Maniam, Saptur	4	7 :	2 0	102 0 0	36	6 0	65 10	0
7	3.92	R. Pethana Maniam, Saptur.		• •		70 9 0	• •		••	•
8 9	3-34	Do. Do.				60 2 0 87 10 0	••		••	
10	2·09 2·16	Do.		• •		87 kg 0 38 14 0	••		• •	
īĭ	3.12	Do.		••		56 3 0	• •		• •	
12	2.52	Do.		••		45 6 0	• •		••	
13	2.08	Do. Do.		••		87 7 0 26 10 0	• •		••	
14 15	1·48 2·02	Do.		••		26 10 0 86 6 0	•••		••	
16	2.70	Do.		• •		48 10 0	• • • • • • • • • • • • • • • • • • • •		• •	
17	1.35	Do.		• •		24 5 0	• •		••	
18	1.63	Do.		••		29 5 0	• •		• •	
19	2·00 1·38	Do. Do.		••		36 0 0 24 13 0	••		. ••	
20 21	2.21	Do.		• •		24 13 0 39 12 0	•••		• •	
22	2.78	D ₀ .		••		50 1 0	••		• • • • • • • • • • • • • • • • • • • •	
23	2.04	Do.		• •		36 11 0	• •		• •	
24	2.66	$\mathbf{D_0}$.		••		47 14 0	• •		••	
25	2.93 1.07	Do. Do.		• •		52 12 0 19 4 0	••		• •	
26 27	1.87	Do.		• •		33 11 0	• • • • • • • • • • • • • • • • • • • •		••	
28	2.36	Do.				42 8 0	••		•••	
29	2.56	Do.		••		46 7 0			• •	
30	1.58	Do.		••		28 7 0			• •	_
•			237		3 0	5,695 2 0	969	5 0		0
31	2.74	Nagayya Maniam, Saptur	12		0 0	300 0 0	49	5 0	250 11 (
32 33	1·40 1·33	Subbaya Maniam, Saptur Lingama Nayakan, Saptur	7 6		0 0	168 0 0 156 0 0	25 23]	8 0 15 0		0
33 34	2.54	Kalayappa Maniam, Saptur,	7	7	2 0	174 0 0	45			D 0
35	3.61	Subbayya Maniam, Saptur			ōŏ	468 0 0	65	ōŏ		Ď
36.	2.10	****		• •		••	• •		• •	•
37	1.30	***		••		• •	• •		••	
38 39	1·97 1·44	****		• •		••	••		••	
40	1.87	****		••		••	• • •		••	
41	1.30			• •		••			••	
42	2-10			••			_:•	_	••	
43	2.02	Marimuttu Tevan, Saptur	10	0 (240 0 0		6 0	203 10 (-
44	2.23	Sinnayya Maniam, Saptur Subbayya Maniam, Saptur	11 13		0 0	264 0 0 324 0 0	40 43 1	2 0 l5 0	223 14 (280 1 (
4 5 46	2·44 1·37	Subbayya mamam, napour	10 .	· · ·	•	022 0 0	**		280 1 (,
47	1.53	****		• •		••			••	
48	1.69								_ • •	
4 9	1.23	Subbayya Maniam, Saptur		22	2 0	114 0 0	22	2 0	91 14 (
50	1.63	Ramaswami Maniam, Saptur Do.	' 7 8		2 0	174 0 0 204 0 0	29 31 1	5 0 1 0		0
51 52	1·76 1·29	Subbayya Maniam, Saptur	ő		2 0	150 0 0		3 0) ()
53	1.86	Muttuswami Nayakan, Sap-	_ :		ŌÕ	240 0 0		8 0		Ŏ
		tur.				. 1040				
		For three j				_				
116-2	2.02	Gopal Maniam, Saptur Pethana Maniam, Saptur	4 18		20	102 0 0 432 0 0	36 70	6 0 9 0	65 10 (361 7 (
7 8	3·92 3·34	Do			0 0	288 0 0		2 0	361 7 0 227 14 0	
9	2.09	Do	ĩĩ :		ŏŏ	272 0 0	37 1		234 6 0	
10	2.16	*		• •		••		_	••	
11	3.12	Pethana Maniam, Saptur	14 2		0	354 O O	• • •	8 0	2 97 13 (0
12	2-52	****		• •		••	••		••	
13 14	2·08 1·48	••••				••	•••		••	
15	2.02	••••		• •			••		••	
16	2.70	Pethana Maniam, Saptur	16	5 0	0	390 O O	48 1	0 0	341 6 ()
17	1.35	***		• •		.	• •		• •	
18	1.63	••••		• •		••	••		••	
19	2·00 1·38	****		••		••	••		••	
20 21	2.21			••		• •	••		••	
22	2.78	Pethana Maniam, Saptur	17 2	i 0	0	424 12 8	50	1 0	374 11 8	3
23	2.04	••••		••		••	• •		••	
24	2.66	****		• •		••	• •		••	
25	2·93 1·07	••••	•			••				
26 27	1.87	****		••		• •	• •		••	
28	2.36	****				••				
29	2.56	The state of the s		~	_	100 6 4	90	, ,	1,000	
30	1.58	Pethana Maniam, Saptur	7 27 12 1			186 0 0 300 0 0		70 50	157 9 0	
31	2.74	Nagaya Maniam, Saptur Pethana Maniam, Saptur		0 0		168 0 0		3 0	250 11 () 142 13 ()	
32	1.40	Tourism oritorni valore 44	- '		•	-		-	IU U	•

203.		Warra affabra lacean		se of			Price o			.		m4	Balan		
Survey number.	Extent.	Name of the lessee. For three faelis j		lagai 122		-	kuttags 40cont		aay.	A55e	Sme	ur.	deduct assess		
		1.01 111/05 100110	, 0,,,	100	0 10	10				20.6					
	ACS.	T. 37			^	^		A.			Α,			٠ ٨,	P.
116-33	1.33	Lingama Nayakan, Saptur		15 7	0	0	156 174	0	0		15 11	0	132 128	į	Õ
34 35	2·54 3·61	Kalayappa Maniam, Saptur. Erasakka Nayakan, Saptur.		15	ŏ	ŏ	468	ŏ	ŏ	65	_	ŏ	403	5 0	0
36	2.10				. •	•		. •	•			•		-	v
37	1.30		_	<u>.</u>	, _	_		٠ _	_		• _	_			
38	1.97	Nallathambi Tevan, Saptur.	9	_		0	222		0	35	.7	Ŏ	186		0
39 40	1-44 1-87	Poneya Tevar, Septur	7	22	2	0	186	0	0		15	0	160	1	0
41	1.30	****		• • •			• • • • • • • • • • • • • • • • • • • •			• •					
42	2.10	Mandayappa Poosari, Saptur.	12	0	0	0	288	0	0	37	13	0	250	3	0
43	2.02	Marimuthu Tevar, Saptur	10	0	0	0	240	0	0	36	6	0	203	10	0
44 45	2·23 2·44	Subbana Maniana Santus	19	15	0	0	324	0	0	42	15	0	000	٠ .	•
46	1.37	Subbaya Maniam, Saptur	TO	10		٠	022	•	•	70		v	280	1	0
47	1.53	****		•											
48	1.69									• .	,		•		
49	1.23	70	_	≟.	_		1	_	^		٠ ـــ	^		•	_
50 51	1·63 1·76	Ramaswami Maniam, Saptur. Do.	7	7 15	2	0	17 <u>4</u> 204	0	0	29 31	5 11	0	144		Ŏ
52	1.29	Gopal Maniam, Saptur	6	7	2	ŏ	150	ŏ	ŏ	23	3	ŏ	172 126	5 12	0
53	1.86	Muthusami Nayakar, Saptur.	10		ō	ŏ	240	Ō	Õ	33	8	Ŏ	206		ŏ
			e		,	1041	1 4. 1040								-
		For three j	rasini	g gro	m :	134.	l <i>fo</i> 1343.								
116-2	2.02	Gopal Maniam, Saptur	5	15	0	0	44	0	0	36	6	0	7	10.	0
7	3.92	Masana Maniam, Saptur	20		0	0	160	0	Ô	70	9	0	89	7	0
8	3.34	Thiruvendaga Tevar, Saptur.	17		2	0	138	Ŏ	0	60	2	Ŏ		14	Ŏ
9 10	2·09 2·16	Do. Karuppana Manjam, Saptur.	11 11	_	7	0	90 88	0	0		10 14	0	52 49	.6 2	0
ii	3.12	Masana Maniam, Saptur	14		2	ŏ	118	ŏ	ŏ	56		ŏ		13	ŏ
12	2.52	Nagaya Maniam, Saptur	12		ō	Ö	100	0	Ŏ	45		Ō		10	ŏ
13	2.08	Mahalinga Kudumban, Saptur,			2	0	74	0	0	37		0	36		0
14	1.48	Vellayappa Maniam, Saptur.	8		2	0	66	0	0		10	Ŏ	39	_	0
15 16	2·02 2·70	Nagaya Maniam, Saptur	8 15		2	0	70 120	0	0	36 48	6 10	0	33 71	10 6	0
iř	1.35	Pethana Maniam, Saptur	8		ŏ	ŏ	68	ŏ	ŏ	24	5	ŏ		11	ŏ
18	1.63	Muthu Maistry, Saptur	8		2	0	70	0	0	29	5	Ö		11	ŏ
19	2.00	Thiruvengada Tevan, Saptur.	<u>)</u> 17	7	2	0	138	0	0		0	0)	77	3	0
20	1.38	Pothers Waring Postus	ر ۱۵		0	٨	00	٥	0		13	ŏι			
21 22	2·21 2·78	Pethana Maniam, Saptur Muthappa Maniam, Saptur.	12 15	7 15	2 0	0	98 124	0	0	50	12	0	58 72		0
23	2.04	Mariappa Maniam, Saptur		15	ŏ	ő	108	Ğ	ŏ		11	ŏ	73 71	15 5	0
24	2.66	Ramaswami Maniam, Saptur.	10		Ō	Ō	84	Õ	Ō		14	ŏ	36	2	ŭ
25	2.93	Pethana Maniam, Saptur	6		0	0	48	0	0		12	0		• _	-
26	1.07	Pachayandi Maniam, Saptur.	6		2	ŏ	50	Ŏ	Ŏ		.4	Ŏ		12	0
27 28	1·87 2·36	Do. Masana Maniam, Saptur	7 5	-	2 2	0	58 46	0	0	33 42	11	0	24		0
29	2.56	Muthu Maniam, Saptur	13		õ	ŏ	104	ŏ	ŏ	46		ŏ	3 57	8 15	0
30	1.58	Do.	7		2	Õ	58	Ô	Ó	28	-	Ŏ	29		ŏ
31	2.74	Nagaya Maniam, Saptur	13			0	110	0	0	49	5	0		11	0
32 33	1·40 1·33	Kandasami Maniam, Saptur.	6		0	0	52	0	0	25	3	0		13	0
33 34	2.54	Servaikara Manjam, Saprur. Kalayappa Manjam, Saptur.	6 8		2	0	48 66	0	0		15 11	0	24 20		0
35	8.61	Masava Maniam, Saptur	18	-	õ	ŏ	144	ŏ	ŏ	65	ô	ŏ	79		0
36	2.10	Do	12		Ô	Ö	96	Ŏ	Ö	37		ŏ	58		ŏ
87	1.30	Do	7		0	0	56	0	Ø	23	6	0		10	0
38 39	1·97 1·44	Do Do	8 5		0	0	64 40	0	0	35		0	28		0
40	1.87	Marimuthu Tevar, Saptur	10		ŏ	9	80	ŏ	Ö		15 11	0	14 46	_	0
41	1.30	Do	-6		2	ō	50	ŏ	ŏ	23	6	ŏ		10	ŏ
42	2.10	Thiruvengada Tevar, Saptur.	10		0	0	80	0	0		13	Ö	42	_	ŏ
43	2.02	Marimuthu Tevar, Saptur	_	15	0	0	76	0	0	36	6	0	39	10	0
44	2.23	Karuppuswami Nayakan,	ΥŢ	15	0	0	92	0	0	40	2	0	51	14	0
45	2.44	Saptur. Koppaya Manjam, Saptur	14	. 0	0	0	112	0	0	43	15	0	68	1	0
46	1.37	Thiruvengada Tevar, Saptur.		15	ŏ	ŏ	44	ŏ	ŏ		11	ŏ	19		ŏ
47	1.53	Do.	8			0	70	Õ	Ö	27	9	ŏ	42		ŏ
48	1.69	Do.	10			Õ	80	0	0	30		0	49	9	0
49 50	1·23 1·63	Veeraswami Nayudu, Saptur.	3 6			0	28	0	0	22	_	0		14	0
51	1.76	Do. Do.	8	-	2	0	50 64	0	0	29 31	5 11	0		11	0
52	1.29	Muthuswami Nayudu, Saptur.	. 6		2	ŏ	50	ŏ	ŏ	23		ŏ	32 26	5 13	0
53	1.86	Do.	10		ō	Ŏ	80	ŏ	ŏ	33	8	ŏ	46		ŏ
		For three fo	salie	fron	n 13	344	to 1346.								
116-2	2.02														
7		Muthunayagam, Saptur	21		. 2	Ó	174		0	70		0	103		0
8	3·34 2·09	Guruswami Tevan	18	_	0	0	144	0	0	60 37		0		14	0
10	9-16	Pethana Maniam, Saptur	11 12			0	88 96	0	Ö		10 14	-	50 57		0
	-			. •	•	•		•	-			-	٠.	~	-

Survey number and letter.	Extent	Name of lessee.				kattu- ddy.	Price (.Ass	ess ID	ent.	Balance deduct	ting	the
		For three fast	is fro	m 1	344	to 1	346—co	nt.							
	ACS.	·	•				RS.		. P.	101	S. A.	Ð	RS.		P.
116-11	3.12	Maniam, Saptur	1,	1 22	2	0	118	0		50					
12	2.52	Alaga Kudumban, Alagapuri,		15	ő	-	100	ő	Ö	91 45	-	0	61		0
13	2.08	Guruswami Tevan, Saptur	g		2	ŏ	74	ŏ	ŏ	37	-	Õ	54 36		0
14	1.48	Veerabhadra Maniam, Saptur.	8		õ	ŏ	68	ŏ	ŏ		10	Õ	41	9	0
15	2.02	Nagaya Maniam, Saptur	g		2	ŏ	74	0	ŏ	36		ő	37	_	Ŏ
16	2.70	Vallamuthu Maniam, Saptur.	15		õ	ŏ	120	ŏ	ŏ		10	ŏ	71	6	ŏ
17	1.35		- 8		2	ŏ	70	ŏ	ŏ	24		ŏ	45	_	ŏ
18	1.63		8		2	Ŏ	70	ŏ	ŏ	29		ŏ	40		ŏ
19	2.00	Karuppana Maniam, Saptur.	17		2	Ō	138	Õ	ŏ		0	ğζ			
20	1.38								_		13	0 >	77	3	0
21	2.21	Appulinga Pulavan, Saptur.	12	7	2	0	98	0	0		12	o o	58	4	0
22	2.78	Mahalinga Tevan, Saptur	15	15	0	0	124	0	0	50	1	0	73	15	Ŏ
23	2.04		13	15	0	0	108	0	0	36	11	0	71	5	Õ
24	2-66	Karuppana Maniam, Saptur.	10	15	0	0	84	0	0	47	14	0	36	2	0
25	2.93	Muthappa Maniam, Saptur.	6	7	2	0	50	0	0	52	12	0			
26	1.07		6		2	0	54	0	0	19	4	0	34	12	0
27	1.87	Pachayandi Maniam, Saptur.	7		2	0	58	0	0	33	11	0	24	5	0
28	2.36	Masana Maniam, Saptur	6	7	2	0	50	0	0	42	8	0	7	8	0
29	2.56	Muthu Maniam, Saptur	15		0	0	120	0	0	46		0	73 1		0
30	1.58	Thangamuthu Maniam, Saptur.	7	22	2	0	62	0	0	28	7	0	33	9	0
31	2.74	Velandi Nayakan, Saptur	13	22	2	0	110	0	0	49	5	0	60 1	l1	0
32	1.40	Pethana Maniam, Saptur	6	15	0	0	52	0	0	25	3	0	26 1	13	0
33	1.33	Chokkalinga Maniam, Saptur.	6	15	0	0	52	0	0	23	15	0	28	1	0
34	2.54	Kalayappa Maniam, Saptur.	8	7	2	0	66	0	0	45	11	0	20	5	0
35	3-61	Thiruvengada Nayakan, Saptur.		22	2	0	150	0	0	65	-	0		0	0
36	2.10	Karuppana Maniam, Saptur.	9	. 7	2	0	74	0	0		13	0		3	0
37	1.30	Do.		15	0	0	52	0	0	23	6	0	28 I		0
38	1.97	Narayanaswami Nayudu, Saptur.	8	0	0	0	64	0	0	35	7	0	28	9	0
39	1.44	Masana Maniam, Saptur	5	0	0	0	40	0	0		15	0	14	1	0
40	1.87	Karuppana Maniam, Saptur.	11	7	2	0	90	0	0	33		0		5	0
41	1.30	Do.	9	7	2	0	74	0	0	23	в	0	50 l		0
42	2-10	Narayanaswami Nayudu, Saptur.	10	0	0	0	80	0	0	37	13	0	42	3	0
43	2.02	Marimuthu Maniam, Saptur.	9	22	2	0	78	0	0	36	6	0	41 1	0	0
44	$2 \cdot 23$	Periaswami Pusari, Saptur	10	0	0	0	80	0	0	40	2	0	39 1		0
45	2.44	Do.	15		0	0	124	0	0	43		0		_	0
46	1.37	Karuppana Maniam, Saptur.	5	_ 7	2	0	42	0	0	24		0		5	0
47	1-53	Do.	_	15	0	0	68	0	0	27	9	0		7	0
48	1.69	Do.		22	2	Ŏ	78	0	Ó	30	7	Õ		9	Ô
49	1.23	Marimuthu Tevan, Saptur	3	15	0	0	28	0	0	22	2	0	5 1	_	0
50	1.63	Do.	-6	7	2	0	50	Ŏ.	0	29	5	0	20 1	_	0
51 50	1.76	Do.	8	0	0	0	64	9	0		11	0		5	0
5 2	1-29	Karuppana Maniam, Saptur.		15	0 2	0	52 78	0	0	23 33	3 8	0	28 1	-	0
53	1-86	Sinnaya Manjam, Saptur	9	22	Z	U	78	0	U	ą.	0	U	44	8	U

Statement showing the particulars of pannai wet lands leased out to the tenants of Kodikulam village bearing a rent of Rs. 20 per acre.

Survey number and letter.	Extent.	Name of the lessee.		Lease amount for one fash.	Assessment.	Balance after deducting the assemble nt.
	Lease a	mount for one fasli on th <mark>e lands leas</mark> ed	out for t	hree faslis from	1320 to 1322.	
	ACS.			ES. A. P.	BS. A. P.	ES. A. P.
410-B	0.93 Pa	anichami Tevar, Koomapatti	••	33 10 0	18 10 0	15 0 0
	Lease	amount of one fasti on the lands leased	out for	three faelie from	1323 to 1325.	
410-B	0-93 ആ	Periyaswami Tevar, Koomapatti	• •	34 10 0	18 10 0	16 O O
		Lease amount of	fasli 132	26.		
410-B	0.93 Per	iyasami Tevar, Koomapatti	••	34 10 0 .	18 10 0	16 0 0
	Lease	amount of one fasti on the lands leased	out for	five faslis from 1	3 2 7 to 1331.	
410-B	0.93 s.	φ. Pulugandi Tevar, Kod:kulam	••	40 10 0	18 10 0	22 0 U

Statement showing the particulars of pannai wet lands leased out to the tenants of Kodikulam village bearing a rent of Rs. 20 per acre.

Survey number. and letter.	Exten	Name of the leases.	Kattukt padd for one	У	Price of pat Rs. 20 pot	Der	Assessment.		Balance after deducting the assessment.
	Katn	skuttagai paddy for one fasli on	the lands	leased (out for thr	ce fasli	s from 1332	to 18	346.
	ACRES.				RS.	Ą. P.	RS. A.	P.	RS. A. P.
410-B	0.93	C. Periyaswami Kudumban N. R. Palanichami Tevan Tarisu	4	••	120 96	0 0	18 10 18 10	₹.	101 6 0 77 6 0
		P. Palvanna Tevan V. Niraru Tevan	2		27 33	0 0 12 0	18 10 18 10		8 6 0 15 2 0

Statement showing the particulars of pannai wet lands leased out to the tenants of Kodikulam village bearing a rent of Rs. 14 per acre.

Survey number and letter.	Extent.	Name of the leases.		Lease amount for one fael;	Assessment,	Balance after deducting the assessment,
	L_{i}	ease amount of one fasts on the lands leas	ed out for	three faelie from 1	320 to 1322.	
30I-A	ACS. 2·49	Senthattikalai Tevar, Koomapatti .		BS. A. P. 95 14 0	RS. A. P. 34 14 0	RS. A. P. 61 0 0
	I	ease amount of one fasti on the lands lea	sed out for	r three faslis from	1323 to 1325.	
301-A	2-49	Sriman Venkatachala Tevar, Watrap	• •	184 14 0	34 14 0	150 0 0
**		Lease amount	of fasli 13	26.		
301-A	2.49	S. Ramakrishna Tevar, Mattur .		70 14 0	34 14 0	36 0 0
	I	ease amount of one fasti on the lands lea	sed out for	r five fastis from 1:	327 to 1331.	
301-A	2.49	co. Narayana Pillai, Koomapatti	•	79 14 0	34 14 0	45 0 0
Survey number and letter.	Extont.	Name of the lessee. Kattukuttaga paddy for one fasii.		Price of paddy at Rs. 14 per pothi.	Assessment.	Balance after deducting the assessment.
	Kattu	kuttagai paddy for one faeli on the lands	leased ou	t for three faslis fro	om 1332 to 134	6.
	ACS.			RS. A. P.	RS. A. P.	RS. A. P.
301-A	2.49	V. Sundaram Pillai	7 2 0 5 0 0	408 0 0 390 0 0 324 0 0 126 0 0 135 0 0	34 14 0 34 14 0 34 14 0 34 14 0 34 14 0	373 2 0 355 2 0 289 2 0 91 2 0 100 2 0

Statement showing the particulars of pannai wet lands leased out to the tenants of Kodikulam village bearing a rent of Rs. 24 per acre.

Survey number and letter.	Extent.	Name of the lessee,			Lease a			Assess	ner	ıt.	Balane deducti assess	ng	the
		Lease amount for three faslis	comm	encing j	from 13	20	to 13	22,					
	ACS.				RS.	٨.	P.	RS.	۸.	P.	RS,	۸.	p
399	4.29	Sivasangu Chettiyar, Koomapatti			232	15	0	102	15	0	130	0	ō
409-A	49.93	Venkata Raja of Rajapalayam		• •	2,198		-	1,198		ŏ	1,000	ŏ	ŏ
409-B	1.62	D ₀ .	• •	• •		14			14		50	ŏ	ŏ
		Lease amount for three faslis	comm	encing 1	from 13	23	lo 13	25.					
000	4.29								_				
399 409-A	49.93	Sriman Venkatachala Tevar of War	crap	•••	232	15	0	102	15	0	130	0	0
409-B	1.62	Do.		∷}	3,169	9	0	1,269	9	0	1,900	0.	0
•		Lease amoun	nt for j	lasli 13:	26.								
399	4.29	Periyasami Tevar of Koomapatti	••		187	15	Λ	102	1 =	^	25	_	_
409-A	49.93		••	••	2,149			1,260		ŏ	85 880	0	0
409-B	1.62	••••	••	••	, 2,120		٠	1,200	-	U	••	v	U
		Lease amount for three fasti	s com	nencing	from 1	327	I to 1	1331.					
399	4.29	Thavasi Tevar of Koomapatti			257			102	16		155		^
409-A	49.93	Sundara Tevar and others, Kooma	natti	11	2.582			1,269			155 1,313		0
409-B	1.62	***** To far Are Darrie, 7700.00	hann	**	2,004	3	v	1,208	v	u.	1,010	U	U
	П Q.Р.	. m—31											

Statement showing the particulars of pannai lands bearing a rent of Rs. 24 per acre in Kodikulam village leased out to the tenants for kattukuttagai paddy.

Survey number and letter.	Axtent.	Name of the lessee.	Kattuk paddy		P	rice of padd at Re: 24 po fastl;	y	ween ments	Balance after deducting the associaments.
	Kattul	kuttagai paddy for one faeli on	the lan	de leased	ou	i for three j	faslis	from 1332 to 1336	i .
	ACS.	•				RS. A	L. P.	RS. A. P.	RS. A. P.
399	4.29	Sangili Tevan, Mamsapurar			_		0 0	102 15 0	641 1 0
409-A, B	3·28 4·10	5. Muthu Tevan, Koomapat 5. Subbaya Kone, Koom	ti. 19 a- 20	15 0 15 0	0		00	78 12 0 98 6 0	389 4 0 393 10 0
	3-80	patti. g. Erulappa Tevan, Kome		-0 0	•		0 0	91 4 0	340 12 0
	4.41	patti. Vanda Kudumban, Ram		0 0	0		0 0	105 14 0	482 2 0
	4.18	samipuram. A. Rakkappa Pillai, Kom			•		0 0	100 6 0	499 10 0
	2.85	patti. L. Periyakaruppa Kudur		15 0	0		0 0	68 6 0	255 10 0
	4.25	ban, Ramssamipuram. Sappani Kudumban, Koom					0 0	102 0 0	426 0 0
	3.28	patti. w. Muthu Tevan, Koom	a- 20	••		480	0 0	78 12 0	401 4 0
	3-09	patti.	n, 16	15 0	0	396	0 0	74 2 0	321 14 O
	3.88	Komapatti. s. Ammayandi Kudumba	n, 31			744	0 0	93 2 0	650 14 0
	2.34	Koomapatti. "Rakkappa Pillai, Koom	a- 15			360	0 0	56 3 0	303 13 0
	4.00	patti. S. Perumal Tevan, Koom	a- 26	15 0	0	636	0 0	96 O O	540 0 0
	2.98		n, 17	15 0	0	420	0 0	67 3 0	352 13 0
	3.72	Koomapatti. ви. Poochi Maniam, Koo	di- 27	••		648	0 0	93 10 0	554 6 0
	3-12	kulam. Sivanandi Kudumban, Ko mapatti.	00- 22	••		528	0 0	74 14 0	453 2 0
	Kattu	kuttagai paddy for one faeli o	m the la	nds lease	d o	ut for three	faeli	s from 1335 to 13	37.
399	4.29	co. Gurusami Tevar, Koon	ъ. 32	7 2	0	774	0 0	102 15 0	671 1 0
409-A, B	3.28	patti. Сал. Muthu Kons, Koom patti.	a- 16	• •		384	0 0	78 12 0	305 4 0
	4.10	Muthuswami Teve	ar, 16	• •		384	0 0	98 6 0	285 10 0
	3-80	s. Periya Valayanda Teva Koomapatti.	ar, 13	15 0	0	324	0 0	91 4 0	232 12 0
	4.41	Kanda Kudumban, Ram	ъ. 23	• •		552	0 0	105 14 0	446 2 0
	4.18	s. Karuppana Tevar, Koon patti.	na- 22	15 0	0	540	0 0	100 6 0	439 10 0
	2·85 4·25	செ. மு. Alagu Kone	na- 20			288 480	0 0		219 10 0 378 0 0
	3·28 3·09	Q. Appavu Pillai, Koomapa Gu. Marimuttu Tevar, Koo	tti 19 ma- 14		0	486 348	0 (377 4 0 263 14 0
	3-88		ib, 26	22 2	0	642	0 (93 2 0	548 14 0
	2.34	Koomapatti. 5. Arunachalam Pillai, K	00- 14	7 2	0	342	0 (56 3 0	285 13 0
	4.00		00- 22	7 2	0	534	0 (96 0 0	438 0 0
	2.98	mapatti. Ou. Marimuthu Tevan, K *mapatti.	200- 16	7 2	0	390	0 (67 3 0	332 13 0
	3.72	@ Muthu Kone, Koomapa	tti. 26		0	636 408	0 (93 10 0 74 14 0	542 6 0 333 2 0
	3-12	samipulam,							
	Kat	tukuttagai paddy for one faeli			ed				
399	4.29	patti.	•			504	0 0		401 1 0
409-A, I	B 3-28	ιοπ. Gurusami Chetti, Koo patti.	• •		0			_	317 4 0
	4.10	ம். Thavasi Tevar, Koom patti.				384	0 (285 10 0
	3-80	رم Marutha Kalai Tev Koomapatti.	•	•		312	0 (220 12 0
	4-4]	ம். Muthusami Tevar, Koor patti.			_	456			350 2 0
	4.18	A. Pandia Tevar, Koon patti.			0		0 (319 10 0
	2.85	patti.			0		0 (207 10 0
	4-25	் ம். Maruthappa Tevar, Ko mapatti.	00- 17	••		408	0 (102 0 0	306 0 0

Statement showing the particulars of pannai lands bearing a rent of Rs. 24 per acre in Kodikulam village leased out to the tenants for kattukuttagai paddy—cont.

Kuttukuttagi paddy for one fasli on the lands leased out for three faslis from 1338 to 1840—cont.

Survey number and letter.	Extent.	Name of the lessee.	Kuthukottagi paddy for one fasii.	Price of paddy at Ra. 24 per fas li.	Assessment.	Balance after deducting the assessment.
	ACS.	••	R9. A. P.	RS. A. P.	RS. A. P.	rs. A. P.
39 9 40 9 –A,	3·28 B 3·09	Poochi Maniam, Kodikulam.	16 14 15 0 0	384 0 0 348 0 0	78 12 0 74 2 0	305 4 0 273 14 0
	3.88	Padikasu Ravuthan, Kooma- patti.	23	540 0 0	93 2 0	446 14 0
	2.34	6. Muniyandi Pillai, Kooma- patti.	14 15 0 0	348 0 0	56 3 0	291 13 0
	4 ·00	மு. Muthu Tevar, Kooma- patti.	17 15 0 0	420 0 0	96 0 0	324 0 0
	2.98	Os. Perumal Tevar, Kooma- patti.	16	834 0 0	67 3 0	316 13 0
	3.72	Ge. Muthu Tevar, Kooma- patti.	22	528 0 0	93 10 0	434 6 0
	3.12	s. Velu Tevar, Koomapatti.	14	336 0 0	74 14 0	261 2 0
	Katt	ukuttagai paddy for one fasli on	ine ianas ieasea ou	s jor inres jasus j	rom 1341 to 13	43.
		•	RS. A. P.	RS. A. P.	RS. A. P-	RS. A. P.
399	4.29	co. Gurusami Tevar, Kooma- patti.	25 15 0 0	229 8 0	102 15 0	126 9 0
409-A, B	3-28	s. Sundara Tevar, Kooma- patti.	13	117 0 0	78 12 0	38 4 0
	4 ·10	co. Thavasi Tevar, Kooma- patti.	17	153 0 0	98 6 0	5 <u>4</u> 10 0
	3-80	ம், Gurusamy Tevar, Kooma- patti.	9	81 0 0	91 4 0	••
	4.41	mapatti.	15	135 0 0	105 14 0	29 2 0
	4.18	e. s. Pandia Tevar, Kooma- patti.	12	108 0 0	100 6 0	7 10 0
	2.85	mapatti.	8	72 0 0 126 0 0	68 6 0 102 0 0	3 10 0
	4·25 3·28	mapatti. Muthu Valavanda Tevar, Tevar,	14 13 15 0 0	120 0 0	102 0 0 78 12 0	24 0 0 42 12 0
	3.09	Koomapatti.	11	99 0 0	74 2 0	24 14 0
	3.88	mapatti. Ger. Vanamurthi Tevar, Koo-	23	207 0 0	93 2 0	113 14 0
	2.34	mapatti. ga. Veerappa Nayudu, Koo-	11 15 0 0	103 8 0	56 3 0	47 5 0
	4.00	mapatti. S. Govinda Tevar, Kooma-	15 15 0 0	139 8 0	96 0 0	43 8 0
	2.98	patti. Qu. Marimuthu Tevar, Koo-	11	99 0 0	67 3 0	31 13 0
	3-72	mapatti. or. Subbia Tevar, Kooma-	22	198 0 0	93 10 0	104 6 0
	3.12	patti. **. Ramaswami Tevar, Koo-mapatti.	11 7 2 0	101 4 0	74 14 0	26 6 0
		mapava.				
000	4.90	மு. Gurusami Tevar, Kooma-	R.S. A. P. 25 15 0 0	204 0 0	RS. A. P. 102 15 0	101 1 0
899	4·29 3·28	patti.		120 0 0	78 12 0	41 4 0
409-A, B	-	patti. Narayana Tevar, Kodi-		114 0 0	98 6 0	15 10 0
	3.80	kulam. e.s. Sundaramurthi Tevar,		108 0 0	91 4 0	16 12 0
	4.41	Koomapatti.	17	136 0 0	105 14 0	30 2 0
	4-18	mapatti. ur. Subbia Tevar, Kooma-	15	120 0 0	100 6 0	19 10 0
	2-85	patti. 6. Muthuswami Tevar, Koo-	8 7 2 0	66 0 0	68 6 0	••
	4.25	mapatti.		.:	-1 *	••
	3·28 3·09	Alagarsami Nayakar, Saptur. co. Kandasami Tevar, Kooma- patti.	2 13 7 2 0	16 0 0 106 0 0	78 12 0 74 2 0	3i 14 0
	3-88	hang.	• •	• •	••	
	2·34 4·00	Qu. Sundaram Pillai, Kooma-	17	136 0 0	96 0 0	40 0 0
	2.98	patti. Qu. Marimuthu Tevar, Koo-	15 7 2 0	122 0 0	67 3 0	54 13 O
	8.72	mapatti. 2. Muthu Tevar, Kooma-	24	192 0 0	93 10 0	98 6 0
	3-12	patti. Qu. Muthu Kone, Kooma- patti.	11 7 2 0	90 0 0	74 14 0	15 2 0
	n q.p	. 111—31-4				

Extract from the statement enclosed in Report of Special Commission, dated 5th April 1803 (page 423).

		S,PAGS.	Ŧ.	. С.		1	S.PAGS.	F.	o.
1	Name of the pollams 24. Sapatoor.				13 Percentage of colu	mns 19 to 0	54	5	0
2	Name of the poligar-Vera				4 Peshkash settled by	Ma Inchin	_	_	
	Camia Naick.				ton for fasli 120	y arr. rifeting.	3,217	14	v
3	Number of villages in each pollam				5 Percentage of colu	mna 14 to 8	36	2	0
	<u>-4</u> 7,				le Permanent Jumm	& recommen	2,582	ŏ	Ö
.4	Total of the pollams, as estimated	13,888	32	0	ded by Mr. Lush	ington.	2,002	٠	•
_	by Mr. London.				l7 Difference between	column 14 and			
Đ	Value of pollams as estimated by	13,888	32	0	16—				
_	Mr. Powney.				Column 14 more	٠٠٦	00 E		Δ
6	Value of the pollams as estimated,	3,875	41	64	Column 14 less		635	1.4	U
	by Mr. Lushington, on the 31st				l 8 Percentage of colu	nns 14 to 7	83	6	0
_	January 1800.				19 Percentage of column	ans 16 to 7	66	15	0
7	Value of the pollams as estimated by Mr. Lushington, on the 31st	3,857	0	0	20 Permanent jumms the Commission.	proposed by	2,582		0
_	September 1802.				21 Percentage of colu	nns 20 to 7	66	15	0
	Average of columns 4, 5, 6 and 7.	8,882	5	36	22 Percentage of colu		29	1	0
9	Difference between Columns 6	18	41	46	3 Addestimate amo		380		
	and 7—				to be derived fro		•		
	Column 6 more \	18	41	64	tion of Sayer sale				
	Column 6 less	20		٧-	4 Total gross revenue		2,962	36	37
10	Amount of peshkash prior to the	3,217	12	0	derived from				
	change of the condition of the				pollams.				
	poligars, or prior to fasli 1209.				25 Increase on the	neshkash nav.			
11	Percentage of columns 10 to 8	36	-3	0	able prior to				
12	Increase of peshkash recommen-	4,826	4	0	column 10.				
	ded by Mr. Powney but not settled.				6 Decrease in the pes prior to fasli 190		254	17	43
					_				

J. Hongson, Secretary to the Commission.

(True extract.)

Extract from the report of the Special Commission to the Governor-in-Council, Fort St. George, dated 5th April 1803.

The extensive enquiries which have been instituted, and the information which has in consequence been submitted to the Honourable Court of Directors and to your Lordship in Council, relative to the government and condition of the poligar countries, render superfluous the intrusion from us, with respect to the principles of the poligar tenure, or with regard to the most advisable mode of improving that part of the British possessions in the Peninsula.

- 2. The inconvenience arising to the Government of the Carnatic, from the indefinite and oppressive exercise of the power of the Nabobs of Arcot over the poligars, and from the occasional resistance opposed by those feudatories to the authority of the State, during periods of public calamity, having rendered the interference of the British Government requisite to suppress so fruitful a source of violence and distraction; it was provided by the Treaty of 1792, concluded with late Nabob Mohamed Ally, that the poligars dependent on the Soubahdarry of Arcot, should be transferred to the exclusive authority of the British Government.
- 3. The terms and conditions under which this arrangement was effected proved to be incompatible with the objects of the policy on which it was founded. The poligars retained, as it was natural for them to retain, a strong desire to continue the exercise of military and independent power. The substitution of a lenient and equal government, for the irregular and arbitrary violence of the Mohamodan administration, offored a feeble inducement in the poligars to abandon the habits of their feudal institution. The exact adherence to treaty, on the part of the British Government, left to the poligars the possession of their principalities, on the conditional payment of a tribute utterly disproportionate to the extent of their resources. The means of a superabundant wealth, which, under the Government of the Nabobs of Arcot, had enabled the poligars to appease the resentment of the Mohamodan power, and to expiate rebellion against the State by satisfying the rapacity of local officers, became, under the British administration, the source of personal aggrandizement and ambition to the poligars. The limits of prudence and the degrees of difference in the change of circumstances, were indistinctly perceived under such flattering encouragement of those inflammatory passions; and the poligars of the south, exhibited a practical example of the insufficient restraint imposed on the appetites of men, by the claims of gratitude, or by the hope of contentment in the enjoyment of limited good. The poligars rebelled against the authority of the Company,

as they had rebelled against that of the Nabob of Arcot; and the diminution of the appointed force of the provinces became the signal of revolt, under the moderate demand of the ordinary peshkash, as well as under the capricious enforcement of a claim, regulated by power alone.

- 4. The general history of the poligars, as far as records go back, has been described to your Lordship in Council by the late Collector of Poligars peshkash, Mr. Lushington, in his letter of the 20th August 1799, and in our report of the 12th August 1802. These documents also include the traditional engin of the poligar tenure, and of the nature of the service which they were bound to the State. In their report of the 14th March 1797, the late Board of Revenue described, with great accuracy, the actual condition of the poligars in their relation to the British Government under the Treaty of 1792; and in a very extensive commentary on that report, the late Right Honourable Governor, Lord Hobart, pointed out to the Court of Directors the defects of the engagements contracted with the Nabob Muhamad Ally, with respect to the Government of the poligar countries. In their Dispatches of the 10th June 1795 and 5th June 1799 the Court of Directors have reviewed the principle of those engagements; and have prescribed the means of rendering the poligars useful subjects and obedient tributaries to the British Government. For the attainment of these objects, the Honourable Court have uniformly insisted on the absolute suppression of the military power of the poligars; and on the substitution of a pecuniary tribute more proportionate, than the ordinary peshkash to the resources of the poligars countries, and more adequate to the public demand, for defraying the expenses of general and government.
- 39. The insurrection of Cawnia Naig, the distraction introduced in consequence into his pollam of Sapatoor, his subsequent apprehension and capital punishment are matters fully recorded on the proceedings of the time, and are succinctly recited in the report of the Collector, now submitted to your Lordship in Council. For the reasons stated in the report, we entirely concur in the opinion of the Collector, that it is now advisable to establish this pollam, upon the terms of a zamindari tenure; and we recommend that Warra Cawnia Naig, the second son and surviving heir of the late respected poligar, be constituted zamindar of Sapatoor. This measure will, in the judgment of the Collector, be extremely acceptable to the people of the pollam, who are stated to have held the late rebel poligar, in as great a degree of detestation as they respected his father.
- 40. Although this pollam suffered considerable injury during the rebellion of the late poligar, the Collector considers it to be capable of extensive improvement, from the quantity of dry grain land at present uncultivated, and from the return of the inhabitants expelled by the violence of the late poligar. The affairs of the pollam during the immediate management of the Collector have been liable to much perturbation; and an estimate of the produce taken during that period of time, may, we think, be justly considered to exclude the apprehension of an excessive valuation. We concur therefore in the opinion of the Collector, that the permanent assessment should be fixed, in the proportion of two-thirds of the gross revenue collected during the immediate management of Mr. Lushington. The gross revenue being stated by the Collector at 3,875 star pagodas, the permanent assessment, on the principle we have proposed, will in future amount to 2,584 star pagodas, which we accordingly recommend, may be confirmed by your Lordship in Council. The sum is less than the former peshkash by 623 star pagodas; but as the cawelly and saver (which will now remain in the hands of government) formed a large portion of the revenue of the Sapatoor poligar, the amount of the former peshkash was not determinable by the amount of the land revenue.

- 58. We recommended to your Lordship in Council that the assessment of revenue on the lands of Yellarumpunny, Colarputty and Naglepore, be permanently fixed, at the rates above mentioned; and that the Collector be instructed to advertise the lands for sale by public auction.
- 59. The amount of sayer and of salt revenue in the pollams of Yellaurmpunny, Colarputty, and Naglepore is 1,152 star pagodas, which being added to the land revenue, the total increase from those lands, will be 5,373 star pagodas.
- 60. Mr. Lushington's general acquaintance with the State of the revenues under this presidency, and his successful experience in the practical administration of them, during the last four years, in the provinces of Tinnevelly entitle his opinions to the greatest degree of respect; and as we have had the most satisfactory proof of the zeal with which he has devoted his labour and talents to the public services, we deem it to be our duty to inform your Lordship in Council, that the information submitted to us by that gentleman, has been satisfactorily digested: and that in the opinion which he has suggested for our

consideration, he has manifested an intimate knowledge of the principles and operation of the system of permanent revenue.

- 61. Upon a review of the whole arrangement submitted to Your Lordship in Council, we have the honour to observe, that the vigorous measures adopted for the subjugation of the poligars of Tinnevelly, Shevagunga and Ramnad, appears to have been effectual; and that the firmness and perseverance with which those measures have been pursued, have actually produced that change in the state of the provinces, which was indispensably requisite to convert the ferocious and turbulent character of the poligar tenure, into the peaceful and beneficial condition of zamindar. Under the former description these valuable lands contributed the sum of 1,68,304 pagodas, to the purposes of general Government, whilst the maintenance of their armed retainers, instead of contributing to the preservation of internal tranquillity, demanded a constant and vigilant attention to the means of augmenting the regular force stationed in the southern provinces. Under the proposed plan of settling the pollams, the permanent assessment of the lands, which we have proposed, combined with the resumption of the cawelly, which has been already been caried into effect, will be attended with an augmentation of the public resources, to the extent of 1,76,378 star pagodas, per annum; while the necessary operation of the change, by directing the attention of the zamindars to the improvement of agriculture and the arts of peace, must daily tend to diminish the former jealousy of their military condition, and to discharge the Government from the expense of those armaments, which have been repeatedly attended with heavy disbursements of the public treasury, and with severe loss of its soldiers and subjects. Impressed with these sentiments, it is with peculiar satisfaction that we direct the attention of Your Lordship in Council to the concluding declaration, which the superintendence of the southern provinces during the eventual period of the last four years, has enabled the Collector to pronounce with confidence "That nothing appears to be waiting to consolidate the foundations of internal order and peace, but the establishment of the settlement recommended, the abolition of the customs, and the regulation of the Police."
- "By the energy and justice of Government (the Collector proceeds to observe) the rebellions have been subdued; the oppressed have been upheld and exalted; the obedient have been liberally rewarded; and the extinction of a divided authority has restored the fairest province of the Carnatic from an acknowledged state of anarchy and confusion to a state of subordination and prosperity."
- 62. The immediate cause of this beneficial change is the permanent settlement of the revenue, on which we trust Your Lordship will signify your determination, at an early period of time; the abolition of the customs, we have no doubt, will be highly advantageous to the interest of the southern countries; but until the advantages of the intended change shall have been attained, and until sufficient security shall have been established against the exaction of the inland duties in another form, it will be premature, in our judgment, to relinquish so considerable a portion of the public income; and with regard to the establishment of an efficient police, we consider it to be dependent in the institution of the zillah courts; an institution which the southern pollams and zamindaries will, in our judgment, indispensably require, as soon as Your Lordship in Council may have fixed the future revenues of those lands on a permanent foundation.

W. PETRIE.

J. WEBBE.

SAPATOOR.

Appendix No. 27.

Extract from Reports Respecting Permanent Settlement of the Southern Pollams.

(Appendix to the Fifth report.)

- 49. In submitting to the Commission the measures which appear to me most expedient for the permanent settlement of the lands of this pollam, it may be useful to make a short retrospect of its past management.
- 50. In the fasli 1205 Mr. Powney represented to the Board of Revenue the misconduct of Cawnia Naigue, poligar of Sapatoor, for withholding his tribute, and other irregularities; and was instructed to dispossess the poligar of his pollam, and retain it under his own immediate management. In consequence of this resolution, Cawnia

Naigue established himself in the neighbouring mountains and completely intimidating the inhabitants of the pollam and the public servants in charge of it, distracted the management and participated in its revenues.

- 51. Such was the state of this country, when I received charge of it, in 1799: and as it was obvious that the surrender or seizure of the poligar, was indispensable to the security of a future revenue from the pollam, and the return of tranquillity to its long-harassed inhabitants, I took an early occasion of requesting the instructions of Government, which of the two I should attempt to accomplish and by what means. At that period, I had reason to believe that Cawnia Naigue would resign himself to the mercy of Government, if he were assured of personal protection, and a small subsistence: but such a compromise, after the commission of so many enormities, and after the public resentment had been so frequently declared against him, might, I apprehended, shake that opinion of the force and energy of Government, which, in these countries, it should ever be the primary object to maintain. Upon this principle, I was of the opinion that no overtures to a concilement with Cawnia Naigue ought to be made, or received, nor any of his family be put in possession; for the restoration of the pollam, after the circumstances which had occurred, would be solely imputed to inability of maintaining it.
- 52. Upon these grounds, I recommend the offer of a reward for his person, which was approved; and in July 1800, I had the satisfaction of seizing him. Charges were subsequently given against the prisoner, before the board of officers appointed by His Lordship in Council to try him; and in the month of October 1800 he was condemned; and capitally punished. From that period, the pollam has remained in tranquillity and its management has been comparatively advantageous but many of the principal inhabitants, who fled into other countries during former distractions, from the equal terror of the poligar's vengeance, if they did not submit to it, or of public punishment, if they conciliated it, feel no particular attachment to return, and hence the lands of that pollam, cannot expect to regain that high state of cultivation which they enjoyed under Cawnia Naigue's father, whose good qualities were as well known, as the vices of the son.
- 53. Adverting to the examples which have exhibited to the poligars in general, during the last two years, I have no longer that feat which I formerly professed, lest the acknowledgment of any part of the poligar's family should be imputed to erroneous motives; and considering the singular unhealthiness of the lands of that pollam, its mountainous situation, its peculiar disadvantages for aumanee management, and the dispersion of many of the principal inhabitants, who as much respect the memory of Cawnia Naigue's father, as they execrate that of the late poligar himself; I am of opinion that the re-establishment of the pollam upon a zamindari tenure, has become an expedient measure.
- 54. The father of the late Cawnia Naigue had three wives, by each of whom he had one son; the eldest, Cawnia Naigue, has been executed; the second, Warra Cawnia (1881) Naigue, is about twenty years old, and enjoys a pension from the Company; the third, Taddy Cawnia Naigue, is about 18 years old.
- 55. Warra Cawnia Naigue enjoying the right of primogeniture, and having separated his interest, at an early period, from the late rebel, has the preferable claim to the favour of Government; and if the reasons I have stated, shall appear to render his appointment expedient, I would recommend, in consideration of the great extent of uncultivated land in the pollam, that two-thirds of the gross revenues received by the Company during their management of it, a long period of destruction and failure, be assessed as a permanent tribute.
- 56. The cawel and sayer of this pollam, constituted very near half of its value, as you will observe from the accompanying statements; and as both will remain in the hands of Government, the young poligar cannot be misled by any overgrown resources, to improper thoughts of his dependent condition.
- 57. The sum which, this principle, would be payable by the Poligar of Sapatoor, as a permanent jumma, amounts to 2,582 star pagodas; and I have no doubt the young poligar, who is likely to succeed in bringing back some of the old inhabitants, would be able to pay it, with facility.

Tinnevelly,

S. R. LUSHINGTON,

5th September 1802.

Collector of Tinnevelly and the Marawars.

Memorandum by M.R.Ry. R. Ramjeedass Ayyar Avargal, Zamindar of Kannivadi, dated Dindigul, the 5th January 1938.

I. Statements showing the rates of rent fixed for dry, garden and wet lands are enclosed. Rents are not fixed with reference to the crops grown. The system of paying rent in kind is not in vogue in his Zamin. The rates now in vogue are called "Manoraji" rates. They have been in force since fasli 1318.

Prior to this date, there were two rates in vogue the Holusu or higher rate of rent and Munasib or the lower rate of rent. The higher rate was charged in years of good season and plenty of crops and the lower, in years in which the yield was poor. Although the Zamindar's right to charge the higher rate was never questioned, as a matter of fact, only the lower rate was adopted year after year, the Zamindar foregoing his claim to charge the higher rate as a generous gesture. With a view to avoid the suspension and uneasiness caused to the ryots every year as to the rate of rent to be adopted for that fasli, an agreement was entered into about the year 1909 by the then Zamin Manager with the ryots of each village whereby a rate midway between the higher and lower rates and acceptable to the ryots was fixed and both the Zamindar and the ryots agreed to waive for ever their claim to charge and pay the higher and lower rates respectively. This Manoraji rate has been in force for nearly 30 years and has been very popular.

- 2. No customary levies or cesses are being collected except levy of subdivision fees at Rupee one per subdivision.
- 3. A statement showing the condition of the irrigation sources and the amount spent for repairs up to date in regard to each irrigation source is enclosed, as also a list showing the extent of tank-beds assigned for cultivation.
 - 4. Statement is enclosed showing the periods for which figures are available.
- 5. This being a surveyed estate, there is a plan, field measurement book, and land register for each village. The karnam of each village has been supplied with a copy of the above records and another copy is kept in the office for reference. The karnams have also been supplied with survey instruments, chains, cross-staff, etc. As the land registers have been got printed, copies of same as well as village plans are available for sale to the ryots. Inavali corresponding to Village Account No. 10 in ryotwari villages is maintained by the karnam. A copy of the account is kept in the Zamin office. On receipt of patta transfer applications from the Sub-Registrars' offices, the entries in the applications are compared with the entries in the Inavali which is prepared pattawar every year. The applications are sent for enquiry and when final orders are passed on the applications at the time of jamabandi, necessary changes are made in the Inavali account. After carrying out the necessary changes in the accounts, a register showing the demand arrived at for each holding is prepared and pattas and muchilkas are prepared for service on the ryots. Ledgers are maintained villagewar for each fasli with a page set apart for each holding showing therein the name of the village, the name of the pattadar, place of residence and the amount of rent due. When collections are received from the village with thandal extract, the entries in the thandal accounts are posted in the ledgers and the total amount collected is noted with the balance outstanding after each remittance. A separate ledger for each fasli is maintained. Thus on any given date, the airear due from any ryot can be easily ascertained. As regards cash transactions, receipts and disbursements chittas are maintained and from these accounts monthly account current is prepared.
- 6. A statement showing the demand, collection and balance outstanding for each village on 1st January 1938 is enclosed.
- 7. No definite information can be furnished as figures are not available; but it is learnt that pattadars paying a rent of Rs. 100 and more sublet their patta lands.
- 8. There is only one shrotriyam village in the Zamin and the shrotriyamdars pay a fixed amount as Jodi. The shotriyamdars as a whole are liable to pay this rent. The amount due from each of them has been fixed according to the extent of wet and dry land in the enjoyment of each.
- 9. The lower Palni Hills form the western boundary of the Zamindari. On the top of the hills are situated four hill villages of the Zamin which are under the occupation of the ryots. This leaves a belt of land formed between the plain villages touching the foot of the hills and the four hill villages. This belt is known as Kannivadi Hills and it has also been surveyed as a separate village although it has no village officers. It is the only forest portion of the estate and its extent is 39 square miles. It was originally full of forest growth. Within the past ten years, however, a landless class of people inhabiting the hamletsnear the four of the hills have made inroads into the forest area beginning with the village boundary and slowly going higher up year after year. Their modus operandi is as follows:—Each person

selects a plot of land for himself and cuts down all the trees, shrubs in the same. After the wood dries, it is set fire to and the ashes formed are considered to be good manure. As soon as the rain falls, he hoes the land and dibbles dry crops like cholam, samai, castor and cotton. It requires no further attention. As soon as the crop is ripe for harvest, it is gathered by the cultivator who has no further interest in the land. He selects fresh lands next year, at any rate after two harvests. This is known as punakadu oultivation. Year after year, the number of people doing punakadu cultivation and its extent has been on the increase with the result that three-fourths of the forest portion has been destroyed and presents a barren appearance. It is not necessary to dilate at length on the havoc done to the forests by such denudation, as they are well known. Attempts on the part of the Zamin authorities to prevent such cultivation have proved infructuous for more than one reason and it was quite recently that a case launched against ten offenders has ended in conviction. With a view to avoid frequent bickerings with the ryots and also to conserve the forests in the interests of posterity, an application has been made to the Collector under section 32 of the Forest Act to extend its provisions to the Zamin forests. The matter is still under correspondence and is pending with the Collector. A statement showing the extent of the forest area and the scale of fees levied is appended herewith.

- 10. There are no private lands in this Zamin.
- 11. The entire estate has been surveyed by the Government.

QUESTION No. 6.
Statement showing the demand, collection and balance of the Kannivadi zamin.

Fasli year.	Demand,	Collection without recourse to any process.	Collection upto 1st December 1937.	Amount for which proceedings under section 112 were taken.	Cost of proceedings noted in column (5).	Amount for which suits were filed.	Cost incurred for suits.	Remission granted.	Balance as on 1st December 1937,
(1)	(2)	(3)	(4)	(5)	(6)	(7)	(8)	(9)	(10)
	RO.	RS.	R8.	RS.	B.S.	B8.	es.	RS.	ng.
1319	1,43,807	1,37,063		••	• •	• •	••	••	
1320	1,48,017	1,38,306	• •			• •	• •	• •	
1321	1,51,507	1,35,824	• •	• •		• •		••	
1322	1,48,011	1,40,746			• •	• •	••	• •	
1323	1,55,842	1,21,584	• •	••	••	••	• •	••	
1324	1,55,834	1,32,175	• •	• •		• •	••	• •	••
1325	1,55,876	1,17,985	••	_••	• •		• •	••	• •
1326	1,56,199	1,19,120	1,53,452	37,079	3,877	••		• •	2,747
1327	1,56,722	1,19,956	1,54,574	36,766	4,094	• •	• •		2,148
1328	1.59.026	1,17,145	1,56,572	41,881	5,428		• •		2.454
1329	1,63,686	1,03,682	1,60,340	60,004	9,111	••		• •	3,346
1330	1,66,829	78,051	1,62,437	.86,537	13,872	1,874	1,627	367	4,392
1331	1,64,338	72,340	1,60,388	88,676	10,910	2,947	1,258	375	3,950
1332	1,70,148	1,03,960	1,65,778	62,140	9,139	3,478	597	568	4,368
1333	1,72,249	84,513	1,67,387	82,421	12,988	4,663	821	652	4.862
1334	1,75,502	81,369	1,70,442	86,311	. 14,550	7,145	1,367	677	5.060
1335	1,79,953	1,13,123	1,74,428	54,982	11,744	11,172	2,460	676	5,525
1336	1.77,561	97,857	1,71,710	67,515	11,829	11,427	1,770	762	5,851
1337	1.81,163	95,862	1,73,894	74,811	12,162	9,583	3,325	907	7,269
1338	1.85,396	1,09,334	1,76,557	65,594	. 8,681	9,310	4,073	1,158	8,839
1339	1,86,612	92,240	1,75,879	79,786	13,031	12,970	4,374	1,616	10,733
1340	1.84.728	78,982	1,72,157	87,857	13,948	16,101	6,515	1,788	12,571
1341	1.87.970	79,497	1,73,986	89,227	12,737	17,461	3,896	1,785	13,984
1342	1.87.808	81,934	1,70,764	91,659	16.825	11,653	4,052	2,715	17.244
1343	1.89.472	91,409	1,61,241	45,672	12,127	17,191	5,089	3,404	28,231
1344	1.84.235	94,748	1,45,774	28,372	5,747	14,352	4,558	7.711	38.461
1345	1.86.492	98,086	1,16,963	10,391	469	15,947	3.241	2,997	69,529
1346	1,85,557	58,048	59,706	• •	**	4,055	700	••	1,25,851

QUESTION No. 8.

Statement showing the rate of rent in the shrotryam village of the Kannivadi zamin.

		<u> </u>		Rates			
Name of agrahamam, inam	₩et.	Wet.		Dry.	Garden.		
or mokham.	Extent. (2)	Rate per acre. (3)	Extent.	Rate per acre. (5)	Extent.	Rate.	
(-1	A08.	BS. A. P.	ACS.	28. A. P.	AOS.	RS. A. P.	
Anaivatti II Q.P. III—39	242·32 2	3 1 3	93.76	9 15 4	0.37	1 14 \$	

QUESTION No. 9.

Statement showing the forest area in the Kannivadi zamin.

(1)	(2) Extent of forest.	(3) Rate of forest fees	(4) (8)	
Name of village,	Reserved, Unreserved, Grazing,	Fuel. Manure leaves.	Other materials.	System of collecting Remarks, forest fees,
Kannivadi hills.	ACS. 27,029·49 Free.	RS. A. P. 0 0 6 0 0 3 for head- loads. 0 4 0 for cart- loads. R.	RAMJEEL	Contract system. DASS AYYAR, dar of Kannivadi.

Comparative statement of rates per acre, Hulus, munasib and manoraji, Kannivadi Zamin, Madura district.

	Wet.			Dry.		,	Garden.		
Hulus.	Munasib.	Manoraii.	Hulus.	Munasib.	Manoraji.	Hulus.	Munsaib.	Manoraji.	Remarks.
		ES. A. P.	BS, A. P.	R6, A. P	-	RS. A. P.	Rg. A. P.	BS. A. P.	
RS. A. P. 13 14 3 12 2 5 10 6 8 8 10 11 6 3 7 6 2 10 5 6 16 2 3 4 8 8 2 1 4 8 1 0 8	28. A. P. 10 68 8 8 10 11 6 7 5 1 13 7 7 6 4 18 9 3 4 18 19 4 18 11 2 10 15 5 18 10 8 10 8 10 8 10 8 10 8 10 8 10 8 1	7 2 2 2 11 10 3 2 7 1 8 4 6 5 0 2 1 1 10 3 2 7 1 8 4 6 7 1 1 2 10 8 0 2 1 1 7 1 2 1 1 7 1 1 7 1 7 1 7 1 7 1 7	85. A. P. 5 8 4 3 9 7 4 5 2 10 5 0 11 6 2 11 0 10 2 11 4 15 15 2 0 15 11 5 1 11 5 1 11	88. 4. P 2 6 10 2 10 5 3 2 0 3 7 6 1 11 9 2 1 4 1 9 0 1 1 8 5 0 18 10 0 10 10 1 14 6 0 5 6	RS. A. P. 0 11 7 6 1 1 7 6 1 1 7 10 1 12 11 1 12 12 2 5 7 6 2 11 5 7 2 14 3 8 3 1 1 2 2 8 1 1 2 2 8 1 1 2 2 8 1 1 2 2 8 1 1 2 3 8 1 1 2 3 8 1 1 2 3 8 1 1 2 3 8 1 1 2 3 8 1 1 2 3 8 1 1 2 3 8 1 1 2 3 8 1 1 2 3 8 1 1 2 3 8 1 1 2 3 8 1 1 2 3 8 1 1 2 3 8 1 1 2 3 8 1 1 2 3 8 1 1 2 3 8 1 1 2 3 8 1 1 3 3 8 1 1 3 3 8 1 1 3 3 8 1 1 3 3 8 1 1 3 3 8 1 1 3 3 8 1 1 3 3 8 1 1 3 3 8 1 1 3 3 8 1 3 3 3 8 1 3 3 3 3 8 1 3 3 3 3 8 1 3 3 3 3 8 1 3 3 3 3 8 1 3 3 3 3 3 8 3 3 3 3 3 3 8 3 3 3 3 3 3 8 3 3 3 3	88. A. P. 10 6 8 12 2 5 8 10 11 6 15 2 5 3 4 8 7 6 2 10 5 4 8 3 8 11 11 6 1 11 8 2 0	RS. A. P. 6 15 2 6 1 11 5 3 4 8 7 6 8 10 11 2 11 11 4 8 8 2 0 4 13 9 2 6 5	1 1 4 1 1 1 1 1 1 1 1 1 1 1 1 1 1 1 1 1	Number of tarams. Holus. Munasib. Manors; W. 13 17 39 D. 14 14 35 G. 11 11 66 Adjoining Government villages. Dry. Rs. A. P. 2 0 0 per acre. 1 8 0 The semin ryots are pay 1 4 0 ing per year Rs. 49,05 1 0 0 covernment ryots of the covernment ryots of account of manora rates. Bemission granted for wet rates—As. Sper rupes. This statement was compiled from the accounts of 1857, and survey registers of the Zamin which we
		4 8 8 8 8 7 12 8 10 9 6 8 4 0 7 7 15 2 2 1 1 4 5 8 10 8 6 11 7 1 1 15 10 5 9 7			5 6 8 9 8 8 6 1 1 1 2 13 13 12 1 2 2 2 2 2 3 3 2 7			56 18 9 7 2 6 2 8 1 1 2 0 6 9 7 6 2 8 8 1 1 2 0 6 9 7 6 5 5 14 8 6 4 4 4 5 5 6 9 9 11 1 5 8 6 4 8 8 8 1 1 5 8 8 8 8 8 8 8 8 8 8 8 8 8 8	received by me about one week age 8. Sambasiva Ayyar (one of th members of the sub-committee of Kannivadi Zamin, Kadujanavargs Sangam), dated 27th June 1938.
		** ** ** ** ** ** ** ** ** ** ** ** **	** ** ** ** ** ** ** ** ** ** ** ** **					11 4 6 1 8 1 6 1 8 8 0 1 6 1 8 8 0 1 6 1 7 1 1 7 1 7 1 7 1 7 1 7 1 1 1 1 1	
-0-0 -0-0	••	••	••	••	••	••	**	5 15 5 5 15 4	

Sannad-i-milkiyat istimrar granted by order of the Right Honourable the Governor in Council of Fort St. George on behalf of the Right Honourable the Secretary of State for India in Council to the Commercial Bank of India (Limited), the Zamindar of Kannivadi in the district of Madura.

Whereas the Right Honourable the Governor in Council of Fort St. George has resolved to fix permanently under the provisions of Madras Regulation XXV of 1802, the assessment of the revenue payable to Government in respect of the Kannivadi estate in the Madura district, consisting of the villages hereinafter named, it is hereby declared, that the revenue payable to Government on the said estate has been fixed from the commencement of fasli

1315 at the annual sum of Rs. 38,080-9-0 which said sum of Rs. 38,080-9-0 shall be and is hereby accordingly declared by this Sannad to be the permanent annual Jama of your said estate payable in the current coin of the realm, in fixed instalments, agreeably to the separate Kistbandi signed by you.

- 2. This permanent assessment of the land-tax on the said estate is exclusive of the revenue derived from the manufacture and sale of salt and salt-petre; exclusive of the Sayer or duties of every description, whether by sea or land, the entire administration of which the Government reserve to themselves; exclusive of the abkari or tax on the sale of spirituous liquors and intoxicating drugs; exclusive of the excise which is or may be levied on commodities or articles of consumption, exclusive of all taxes, personal and professional, as well as of those from markets, fairs and bazaars; exclusive of Lakhiraj lands (lands exempt from the payment of public revenue) and of all other alienated lands paying a favourable quitrent (which quit-rent, unchangeable by you, is included in the assets of your Estate). The Government reserve to themselves the entire exercise of their discretion in continuing or abolishing temporarily or permanently the articles of revenue included, according to the custom and practice of the country, under the several heads above stated.
- 3. You shall regularly pay in all seasons the amount of the permanent assessment above fixed, the remissions which have occasionally been granted according to the custom of the country on account of drought, inundation or other calamity of the season shall cease, and never be revived; and if you should fail to discharge your pecuniary engagements, your property shall be answerable for the consequence of such failure.
- 4. In the event of your failure, as often as you shall fail to pay the amount of your permanent assessment according to the instalments set forth in your Kistbandi hereinbefore referred to, all arrears of revenue due by you shall, subject to the provisions of section 7 of Madras Regulation XXV of 1802, be recoverable under and in the manner provided for the recovery of arrears of revenue due by defaulters not holding a Sannad-i-milkiyat istimrar or other similar instrument by the Madras Revenue Recovery Act, 1864, and the Revenue Recovery Act, 1890 (India), or by any law, which may be hereafter enacted for the same purpose.
- 5. You shall be at free liberty to transfer, without the previous consent of Government or of any other authority, to whomsoever you may think proper, either by sale, gift or otherwise your proprietary right in the whole, or in any part of the said estate; such transfer shall be valid, and recognised by the Courts and Officers of Government, provided they shall not be repugnant to the law in force for the time being in British India; but unless such sale, or gift, or transfer shall have been regularly registered at the Office of the Collector, and unless the public assessment shall have been previously determined and fixed on such separated portions of the said estate by the Collector, such sale, gift or transfer shall be of no legal force or effect, nor shall such transaction exempt you from the payment of any part of the public land-tax assessed on the entire estate previously to such transfer, but the entire estate shall continue to be answerable for the total land-tax in the same manner as if no such transaction had occurred.
- 6. In the event of the sale of any part of the said estate for the liquidation of arrears of the assessment or in satisfaction of the decree of a Court of Judicature, or in the event of the transfer of any part of the Estate by gift, sale or otherwise, you shall furnish the Collector with true and correct accounts of the entire estate, and of the portion to be so separated, for a period not less than the three years preceding such sale or transfer, in order that the due proportion of the public revenue may be fixed thereon. The assessment to be settled on the separated parts of the Estate shall always bear the same proportion to the actual produce of the separated portion, as the total permanent Jama on the Estate bears to the actual produce of the whole Estate.
- 7. You shall aid and assist the Officers of Government in apprehending and securing offenders of all descriptions; and you shall inquire and give notice to the Magistrates of all robbers or disturbers of the public peace, who may be found or who may seek refuge, in your said Estate.
- 8. You shall enter into engagements with your ryots either for a rent in money or in kind, and shall, within a reasonable time, grant to each ryot a patta or cowle, clearly defining the amount to be paid by him and explaining every condition of the engagement, and you shall grant or cause to be granted, regular receipts to the ryots for all discharges in money or in kind made by them to you or for your account. If, after the expiration of a reasonable period of time from the execution of your Kabuliyat, you shall neglect, or shall refuse to comply with the demand of your under-farmers or ryots, for the pattas and receipts above mentioned, you shall be liable to be sued in any Court of competent jurisdiction, and you shall also be liable to such damages as may be decreed by such Court to the Complainant.
- 9. Continuing to conform to the above stipulations to render allegiance to the British Government and to obey all the Laws and Regulations which are now or may be hereafter

in force in British India, you and your assigns are hereby authorized and empowered to hold at the permanent assessment herein abovenamed the said Estate of Kannivadi in the District of Madura.

10. The following is the list of villages comprised in the zamindari of Kannivadi:--

1	Sirangadu.
	Mangarai.
3	Ammapatti.
4	Kothapulli.
5	Silvarpatti.
6	Alagupatti.
7	Sullerumbu.
8	Palakkanuthu.
9	Nilamalaikottai.
10	Kodalvavi.
11	Thethupatti.
12	Palayakannivadi.
	Chatrapatti.

- 14 Paraipatti
- 15 Narasingapuram.
- 16 Ayyampalayam.
- 17 Kalikkampatti.18 Kasavanampatti.
- 19 Sintalagundu.
- 20 Thamaraikulam.
- 21 Anaipatti.
- 22 Manalur.
- 23 Adalur.
- 24 Panrimalai.
- 25 Thonimalai.

Given at Ootacamund this twenty-ninth day of September 1905 by order of the Right Honourable the Governor in Council on behalf of the Right Honourable the Secretary of State for India in Council.

> (Signed) A. G. CARDEW, Secretary to Government.

QUESTION No. 4. Statement of waste lands assigned in the Revenue Zamin.

			Wast	e land assi	gned	_		Wa	ste land as	dgned.
Number and name village.	of	Faeli,	Wet.	Garden.	Dry.	Number and name of village,	Fasli.	Wot.	Garden.	Dry.
			ACS.	AC8.	ACS.	-		ACS,	AC9.	.eo.
1 Palakkanuthu	1	1326		0.15	4.77	6 Sirangadu .				3.40
		1328	• •		12-61		1332			2.35
		1336	• •		2.32		1338	• •		1.25
		1337		••	6.97		1339	• •	0.28	
		1338			94.39		1340		• •	3.35
		1339		• •	1.49		1341			0.40
		1342			0.20		1343	••	••	3-11
		1344			15.50					
	Tota	1		0.15	138-25	To	tal	••	0.28	13.86
	TOPE	٠. ل	••	0.10	136-20	7 Thonimalai	. 1344		0.88	
2 Nilamalaikott	tai	1328			2.94	. Thommson	1345	••	4.52	0.48
% Talietrerere	oer.	1338	••	••	6.15		1346	••		2.94
		1339	••	••	2.65		1940	• •	• •	7.94
		1346	••	••	4.85	To	tal		5.40	3.42
•	Tota	.1			16.59	8 Panrimalai	1332		9.40	
	100	M	• •	••	10.05	o raditimatal .	1333	• •		170.15
A 1-1		1900			15.93		1339	• •	176-15	176-15
3 Adalur	• •	1328	• •	••				• •		¥₽₽.00
		1331	• •	-::	10.64		1342	••	8.22	404.00
		1332	• • •	14.68	14.02		1344	• •	0.37	434.20
		1340	• •	5.77			1346	• •	• •	9.10
		1342	• •	17.60	9.88					
		1345		•••	398-46	To	tal	••	194-14	788-45
	Tot	al		38-05	448-93	9 Manalur .		• •	• •	28.77
							1328	••		79-21
4 Godalvair	••	1326		• •	3.96		1331	••	22.31	12.92
		1332	1.38	• •			1332	••	19.30	5.87
		1339	• •	••	2.15		1336	• •	2.68	••
		1340	• • •		1.95		1338	• •	44.32	• •
		1343	1-16		1.36		1339		82.20	
		1346			4.78		1340	••	45.11	
							1343		21.10	
	Tot	al	2.54	••	14.20		1346	<u></u>	2.98	11-54
5 Thethupatti	••	1326	6-71	1.27	6.38	Te	otal	•••	240.00	138-31
*		1328	• •		1.17					
		1332			0.64	10 Ayyampalayam	1326	• •	0.77	2.06
		1335	0.36		• •		1328	• •	0.73	7.01
		1336	• .		0.33		1332	• •	• •	0.64
		1337	• •		1.61		1337			0.29
		1339	••	• •	2.41		1338			0.42
		1341	••		4.26		1340			0.08
		1342	•••	• • •	5-62		1341			0.01
		I343	•••		1.96		1342			0.11
		1344		1.55	0.60		1343			0.06
		1345	• • •		12.04		1345	0.91	• •	12.79
		1346	•••		2.60		1346	0.33	••	113-79
	T tal		7-07	2.82	39.58	T	otal	1.24	1.50	137-26
· · · · · · · · · · · · · · · · · · ·										· ——

Statement of waste lands assigned in the Revenue Zamin—cont.

20000	шодо с	717	lands assi	oned.			Waste	lands assi	gned.
Maritie and access of	The all		Garden.	Dry.	Number and name of	Paşli.	Wet.	Garden.	Dry
Number and name of village.	Fasli.	Wet.		-	Village.		AOS.	∡ 09.	≜os.
11 6:44	1326	Acs.	AOS.	≜ C≊. 2·09	23 Sullerumbu	1328			1.59
11 Sitterevu	1328	••	0.29	7.27		1344			0.68
	1332		••	4-49	Total	• •	_ • •	* *	2· 27
	1337 1339	1·21 ··	• •	2.42	24 Alagupatti	1332			0.07
	1340	••	••	0.40	•	1338	••	• •	1.53
	1345 _	••		5.59		1344 1346	••	••	1·40 15·71
Total	••	1.21	0.29	20 26	Total	••	•••		18.71
12 Narasingapuram.	1332			0.44	25 Silvarpatti	1326	0.53	• •	16-05
- a statemental and an armi	1335		••	1.16	zo onvorpassy it	1328		•••	$3 \cdot 20$
	1337 1338	• •	••	0·04 3·26		1342 1343	• •	• •	2·76 1·09
	1345	••	•••	1.00		1345	• •	••	2.05
Total	••		• • • • • • • • • • • • • • • • • • • •	5.90		1346		• •	2.33
13 Paraipatti	1328	•••	•	0.37	Total		0.53	••	27.88
•	1331	• •	• •	1.17	26 Ammapatti	1328			0.82
	1332 1337	0.41	••	9·43 2·37	20 Ammapatti	1331	••	•••	0.47
	1338		••	0.31		1343	••	••	0.98
	1340 1342	• •	••	1·56 18·39		1344			0.79
	1344	••	• •	0.11	Total	• •	····	<u></u>	3.06
	1346		••	0.25	27 Kuttathupatti	1326	0.52	0.58	0-17
Total		0.41		33.96	•	1328 1331	1·28 0·40	••	16·54 5·70
14 Sattirapathi	. 1339			5.76		1336		• •	0.65
er paromapaom	1340	••	••	1.96		1337 1338	• •	 1.65	0.63
	1343	••	• •	1.54		1340	0·11	7.00	1·81 0·54
	1344 1345	• •	••	1·30 2·55		1341	••	0.73	3.15
	1346			1.96		1342 1346	• •	0.28	0·86 1·18
Total	••		••	15.07	Total	1010	2.31	3.24	31.23
15 Palayakannivadi.	1328		0.81	0.88	28 Anaipatti		N		
	1331 1336	• •	• •	0·09 0·38	29 Tamaraikulam,	1337	• ••	• •	2.97
	1344	••	• •	0.32	30 Sindalagundu	1326	0.38		9.84
	1346	••	• • •	1.44		1328 1331	••	••	9·18 3·82
Total	••		0.81	3.11		1338	•••	••	1-13
16 Kannivedi hills.	1004	• •			Tota	l	0.38	`	23.97
17 Kasavanampatti.	1336 1339	• •	• •	0·14 0·64	31 Kalikkampatti.	1326		0.25	9.16
	1344	0.20				1340 1343	• • •	• •	0·28 0·19
Total	• •	0.20		0.78	Total			0.25	2.43
18 Mangarai	1331	••	••	0.69		Abstra	oct.		<u> </u>
	1332 1336	••	• •	0·36 1·18	1 Palakkanuthu	= :			100 00
	1341	2.15	••	2.63	2 Nilamalaikottai	• •	• • •	0.15	138 25 16 59
	1342	••		2.29	3 Adalur	•	• •	38.05	448.93
	1343 1344	• •	• •	1·58 3·58	4 Godalvari 5 Thethupatti .		2·54 7·07	··· 2·82	14·20 39·58
	1345		•••	2.41	6 Sirangadu			0.28	13.86
	1346	<u> </u>		0.11	0 Dameion 1-		• •	5.40	3.42
Total	••	2.15		14.83	9 Manalur		• •	194·14 240·00	788-45 138-31
19 Kamakshipuram.	1336			5.50	10 Ayyampalayam	• •	1.24	1.50	137.26
	1339			50-07	11 Sitterevu 12 Narasingapuram		1-21	0.29	20·26 5·90
	1342 1345	••	0.11	··· 2·12	13 Paraipatti .		0.41	••	33.96
Total					14 Sattirapatti 15 Palayakannivadi	• •	••	0.93	15.07
	••		0.11	57·69 ——	16 Kannivady hills		• •	0.81	3·11
20 Kothapulli	1326		• •	4.70	17 Kasavanampatti		0.20		0.78
	1339 341	••	• •	1·02 2·01	18 Mangarai 19 Kamakshipuram	• • •	2.15	0.11	14·83 57·69
	1342	•••	•••	4.04	20 Kothapulli .				77.83
	1346	- • •	<u> </u>	60∙08	21 Pudukottai 22 Gurunathanaicka	 mur	••	• •	5.07
Total		••	••	77.83	23 Sullerumbu .		• •	7·40	23·27 2·27
21 Pudukottah	1346			5.07	24 Alagupatti .		••	•••	18:71
22 Gurunathanaicka					25 Silvarpatti 26 Ammapatti		0.53	• •	27·48 3·06
nur.	1338	••	••	3·78 0·29	27 Kuttathupatti .		2.31	3.24	31.23
	1339	• •	• •	12.21	28 Ansipatti 29 Thamaraikulam		_	Nil.	2.97
	1342 1345	• •	7·40	1.92	30 Sindalagundu .		0.38	•	23.9
Tota			7.40	23.27	31 Vallerambacoi			0.25	2.43
2000	- ••		1.40	Z3.Z7		otal	18-04	494-44	2,108-7

Statement showing the condition of irrigation tanks and channels in the Kannivadi zamin.

Number and name of village).	watersou	tank or ot ree mainta e samindar	inec	l	Condition of tank or other water	Amount on rep within last t years July	alts the en		Extent of tank bed assigned from facil
	•	Ayacut.	Assessment under the syscut.			source,	to 8 Decen 198	let aber		1831.
(1)		(2)	(8)			(4)	(5)		(6)
1 Godavari—		AGB,	RS, A.	P.			RS.	A. P.		≜CB.
(a) Thoppainaicken tank		82-49	852 14	2	1	(a) The earth work raising bund	980	0 (0	
(b) Supply channel and an	icut,					has been done this year. (b) The anicut repairs are done and				
2 Thethupatti—		010.05				supply channel charged,		_	_	
(a) Thethupattitank	••	240-25	1,051 4	Z	Z	(a) The tank is in good order. Barth work to tank bund and extension of weir are to be done next year after investigation.	4,500	0 (0	••
(b) Supply channel (c) Sirunaickenpattitank	••	78-89	855 6	4		(b) Repairs are executed this year. (c) In good order	1,516	0 (0	••
(d) Supply channel 8 Ayyampalayam—	••	••	••	-		(d) Good order	-,	•	•	•••
(c) Tamaraikulam tank	• •	687-69	2,671 12	7	8	(a) Tank repaired last year is in good order.	8,922	0 (0	••
(b) Supply channel	••	••	••			(b) Necessary repairs done is in good order.	• •			••
4 Sitterevu— (a) Puliyankulam		320-83	1,396 0	9	4	(a) Tank repaired this year; good	1,968	0 (0	••
(b) Athikulam		154-56	571 0	8		condition. (b) Repaired last year; good order.	1,884	0 (0	
(c) Kanurgulam (d) Rengasamudram	•••	814·03 74·97	716 14 412 8	2		(c) Do. do. (d) Do. do.	2,471 255		0	••
5 Palayakannivadi— (5) Kadiyangulam	••	178-85	919 14	9	5	(a) Tank is in good order. Earth work repairs will be done next	868	0 (0	4.85
(b) Supply channel	••	-	••			year. (b) Supply channel is completely repaired.				••
6 Kasavanampatti— (a) Sangangulam		62-58	259 5	9	6	(a) Tank is in good order. repairs to sluice are be taken next year.	461	0 (0	••
(b) Supply channel 7 Mangarai—		**				(b) Repaired this year				• •
(a) Mangaraitank		111-57	446 15	8	7	(a) The tank was repaired, the bund strengthened.	17,824	0 (D	1.17
(b) Supply channel	••	••	••			(b) The supply channel and anicut are in good order.				
8 Alagupatti— (a) Periyakulam		46-88	167 8	0	8	(a) The tank and supply channel are in good order.	588	0 0	D	
(b) Supply channel 9 Silvarpatti—	••	••	• •			11 Boog ofger.				••
(a) Kadiriyankulam (b) Supply channel	::	44.60	194 4	8	9	 (a) Tank is in good order (b) Supply channel has been cleared of silt and is in good order. 	1,985	0 0)	::
10 Kuttathupatti — (a) Sikkamkulam		38-66	174 18	6	10	(c) The tank was repaired last	1,480	0 (D	••
(b) Supply channel (c) Ottukulam	••	17.73	70 10	8		year, good condition. (b) Repaired last year; good order. (c) Tank is in good order.	210	0 (D	13.70
11 Tamaraikulam— (a) Tamaraikulam tank	••	512-54	2,102 10	1	11	(a) Masonary work has been done this year and bund strengthened. Further repairs will be taken up	7,584	0 (D	2-97
(b) Supply channel and anio	eut.	••	••			next year. (b) Completely repaired in good	••			••
12 Narasingapuram— (a) Anicutand supply cha	nnel,	••	••		12	order. Anicut has been completely repaired; repairs to supply channel will be taken up next year.	••			••
13 Sattirapatti— (s) Ammakulam anicut		••			18	(a) The anicut was completely re-				••
(b) Paraipattl supply char	mel.	••	••			paired this year. (b) This was epaired last year	••			••

Statement showing the rates of rent for wet, garden and dry lands in the Kannivadi zamin.

	₩e	t.	Gard	len.	Dry.				
Number and name of village.	Rate per acre.	Extent.	Rate per scre.	Extent.	Bate per acre,	Bxtent,			
(1)	(2)	(8)	(4)	(5)	(6)	(7)			
	BS, A. P.	ACS.	RS. A. P.	ACS.	RS. A. P.	ACA,			
1 Palakkanuthu ,	1 7 1 2 2 8 2 8 6 2 11 5 3 9 10	0·37 1·25 1·32 7·04 15·81	1 1 4 1 7 1 1 10 0 1 12 11 1 15 9 2 2 8 2 8 5 2 14 2	13·49 76·84 0·31 43·32 2·14 154·50 33·91 49·12	0 11 7 0 14 6 1 1 4 1 7 1 1 10 0 1 12 11 1 15 10 2 2 8	10-82 400-80 1,027-67 795-04 660-72 1-88 417-75 13-08			
2 Neelamalaikkottai	Nil.	••	3 4 0 3 9 6 4 5 4 5 6 8 6 8 0 2 2 8 2 5 6 4 11 3 2 14 2	3·00 50·86 203·68 54·06 13·15 7·43 1·86 5·91 5·41	2 5 7 2 8 6 2 11 5 3 9 10 1 1 4 1 1 7 1 12 11 1 15 10	18·05 14·46 7·49 0·58 504·38 629·64 1·47 150·33			

Statement showing the rates of rent of wet, garden and dry lands in the Kannivadi zamin—cont.

				nivaci zam ⁷ et.	lln—cont. Gard	en,	Dry.			
Number and name	of villag	ge.	Bate per	Extens,	Rate per	Extent.	Bate per	Bxtent.		
(1)			acre. (2)	(8)	(4)	(5)	acre, (6)	(7)		
3 Neelamalaikkott	ai—con	ž.	Rs, A. P.	ACB.	Bs. A. P. 3 4 0	≜CS. 78-58	Bs. A. P. 2 2 8	ACS. 17·31		
				•• ••	4 11 1	6-14	2 5 7	132-99		
			••	••	••	••	2 11 5 2 14 3	136-13 4-79		
			••	••	••		3 1 2 3 9 10	10.18		
4 7 - 3 - 3 - 1 - 1 - 1			**	• •		**	4 11 2	1·49 0·44		
4 Kodalvavi	••	••	2 14 3	9-90	11414142	22·56 5·79	0 11 7	755·34		
			3 9 10	190-07	1 7 1	135-68 0-45	114	485-58		
			5 3 1Q	39.73	1 15 9	48.09	1 7 1	841-12		
			6 5 2	 8-17	2 2 8 2 5 6	155·90 30· 63	1 15 10	372·18		
			7 3 7	0.06	2 11 3	36.43	2 2 8	21.07		
				••	2 14 2 3 6 10	41·27 4·69	2 5 7	72-53		
			••	• •	3 9 8 5 3 8	2·59 5·06	2 14 3	20.81		
			• •	••	6 5 0	3.90	• •	••		
			••	••	6 13 9 7 3 7	3·35 3· 4 3	••	••		
5 Thethuppatti	••	•~	1 7 1	0.48	1 1 4	13.22	0 11 7	222.49		
			$\begin{array}{cccc} 1 & 12 & 11 \\ 2 & 2 & 8 \end{array}$	5·78 19·38	I 7 1 1 12 11	33-44 4-25	1 1 4 1 7 1	302·11 383·78		
			2 14 3 3 9 10	41·45 113·97	$\begin{array}{cccccccccccccccccccccccccccccccccccc$	93.66	1 12 11	4-87		
	•		568	137-13	2 14 2	6·92 51·71	2 2 8 2 14 3	439-53 250-7 <i>5</i>		
			7 3 7	15.78	3 4 0 3 9 8	14·86 147·47	3 4 0 3 9 10	215.05		
			• •	••	4 5 4	11.77	4 5 4	17-23 0-59		
			• •	••	4 11 1 5 6 8	<i>5</i> 9·08 81·31	4 11 2 5 6 8	11-21 1-44		
6 Sirangadu 🛶			3 9 10	0.13	6 2 2 1 7 1	3·13 15·83	••	• •		
4 1000000000000000000000000000000000000		0-9	4 5 4	4.56	1 12 11	6·12	0 11 7 1 0 0	9-13 1-97		
	•		5 6 8	18.59	2 2 8 2 8 6	48·41 44·23	1 1 4 1 7 1	37-84		
			• •	••	2 14 3	85.25	I 10 0	221-29 8-10		
•			• •	••	3 1 2 3 4 0	10-66 131-26	1 12 11 1 15 10	2·12 5·60		
			••	• •	3 9 10 3 11 4	46-44	2 2 8	492-82		
		•	• •	••	4 I O	1·14 0·28	2 8 6 2 14 3	525·65 233·86		
			• •	• •	4 2 6 4 5 4	0·26 2 81·07	3 1 2 3 4 0	2-17 419-59		
			••	••	5 0 10	28.51	3 9 10	19.32		
			• •	**	5 6 8 5 9 7	87·51 3·05	3 11 3 4 5 4	0·34 33·32		
			• •	••	5 14 0 7 3 7	3·06 15·56	5 0 10	32.08		
10 Ayyampalism				***	906	8.19	• •	0.92		
to myyampaniam	••	••	1 12 11 2 2 8	89-05 0-11	0 11 7 1 1 4	3·94 3·71	0 5 9 0 11 7	355·13 2,864·17		
			2 11 5 2 14 3	4-65 6-60	$\begin{array}{cccccccccccccccccccccccccccccccccccc$	4.11	1 1 4	1,774.35		
			3 9 10	676-18	2 11 5	8·31 1·90	1 7 1 2 2 8	342·86 199·40		
			4 2 6 4 11 2	4· 4 9 5·68	2 14 3 3 1 2	19·48 2·6 4	2 11. 5 2 14 3	31-21		
			5 0 10 5 12 6	104·07 10·31	3 5 6	0.10	3 1 2	6·4 3 39·78		
			6 8 1	148-34	3 8 4 3 9 10	13·14 58·86	3 8 3 3 9 10	2·58 10·47		
			7 3 7	3·8 4 19·87	4 1 0 4 11 2	1·34 34·32	3 11 3	0.84		
			9 14 10	52.88	4 14 0	1.80	6 8 1	1-55		
			••	••	5 0 10 6 8 1	4·31 36·29	••	• •		
11 Sittarevu	**	••	171 228	46·93 39·54	2 2 8 2 11 3	33-89	0 5 9	32.45		
			2 14 3	8.08	2 14 2	4·85 71·95	0 11 7 1 1 4	2,256-69 1,428-72		
			3 9 10 4 11 2	421·97 0· 44	3 8 3 3 9 8	3·10 28·77	1 7 1 2 2 8	416-37		
			5 0 10	152-72	4 0 11	5-40	2 11 5	108-60 44-40		
			5 12 6	0·20 2·59	4 11 2 5 6 8	42-63 13-26	3 1 2 3 8 3	18-03 1-72		
	*		6 8 1 8 2 1	94·23 3·46	6 8 0	0.75	3 9 10	11-94		
12 Narasingapuram	••	••	2 14 3	10-01	2 14 3	14-14	0 5 9	23-86		
			3 9 10 4 5 4	1·17 11·20	3 9 10 4 11 2	0·72 0·24	0.11 7 1 1 4	105-70 210-9 4		
			4 11 2 5 6 8	247-00 95-11	• •	• •	171	232-95		
			623	89-59	• •	••	1 12 11 2 8 6	237-24 71-98		
			7 3 7 9 12 0	128·07 21·52	••	••	1 14 3	193-28		
			-			••	••	••		

Statement showing the rates of rent of wet, garden and dry lands in the Kannivadi zamin—cont.

		w	et.	Gard	sn,	Dry.		
Number and name of villa	go.	Rate per acre.	Extent.	Rate per	Extent,	Rate per sere.	Extent.	
(1)		(2)	(3)	(4)	(5)	(6)	(7)	
13 Paraipatti		2 14 3	≜08. 22·59	RS. A. P. 1 I 4	A08.,	RS, A. P.	A08.	
· · · · · · · · · · · · · · · · · · ·	••	3 9 10	35.88	1 7 Ī	1·29 6·35	0 11 7 1 1 4	130-63 337-07	
•		4 11 2 5 6 8	45·77 1·88	$\begin{array}{cccc}2&2&8\\2&14&3\end{array}$	39·05 25·18	1 7 1 1 12 11	801-17	
		• • • •		3 4 0	3.65	2 2 8	1·01 1,326·54	
		• •	••	3 9 10 4 11 2	128·30 57·55	2 8 6 2 11 5	0:31 868:63	
		• •	••	5 6 8 ·	8.72	2 14 3	11.76	
4.4		• •	• •	5 12 6 7 3 7	0·53 0·44	3 4 0 3 6 1 1	783·34 22·45	
		••	• •	• •	• •	3 9 10 4 11 2	10·21 0·86	
14 Sattarappathi					··	5 0 10	0.96	
14 Savarappavni	••	$\begin{array}{cccccccccccccccccccccccccccccccccccc$	2·12 0·96	3 6 11 3 9 10	0·70 0·33	0 11 7 1 1 4	8·82 23·33	
•		3 6 11 3 9 10	1·09 11·02	3 15 7	3.55		• •	
		3 15 7	1.36	4 5 4	1.38	1 4 1 1 7 1	135·13 1·38	
ī		4 5 4 4 8 3	3·42 2·58	5 0 10	6-28	1 15 10	473.02	
		4 11 2	8.08		• • •	2 2 8	1.55	
		5 0 10 5 6 8	0∙99 34∙56	• •		2 8 6	73.35	
		6 5 2 6 13 10	19-32 7-07	• •	••	2 11 5	188-68	
		7 3 7	14.64	• •	••	3 1 2	4·24 77·40	
		7 12 3 8 10 9	3·16 11·08	••	••	8 6 11 ··	674-96	
15 Palayakannivadi		906	1.37	• •	••	• •	••	
10 I alayabantitvaut	••	3 1 2	1·60 1·43	1 1 4 1 7 1	1·06 13·15	$\begin{array}{cccccccccccccccccccccccccccccccccccc$	63·69 177·25	
		3 4 0 3 9 10	0·58 87·94	2 2 8 · 2 I4 3	25·96 21·62	$\begin{smallmatrix}1&7&1\\1&12&11\end{smallmatrix}$	754-50	
		4 8 3	1.22	3 4 0	5.05	2 2 8	6·91 510·08	
•		4 11 2 4 15 7	8·79 0·57	$\begin{array}{cccccccccccccccccccccccccccccccccccc$	13·92 1·92	2 14 3 3 4 0	135·17 2·94	
		5 0 10	0.69	4 5 4	50.18	3 9 10	3.09	
		6 8 1	36·16 8·50	4 11 2	7·70	••	• •	
		$\begin{array}{cccc}7&3&7\\7&15&2\end{array}$	24·99 5·97	••	••	• •	• •	
10 Tr		9 0 6	22-90	•••	••	• •	• •	
17 Kasavanampatti	÷10	21 1 4 1 7 1	0·95 · 0·63 ·	0 11 7 1 1 4	3 48 4 62	0 5 9 0 8 8	25·45 1·51	
		2 2 8 2 11 5	11.98	1 7 1	57-07	0 11 7	204.58	
		2 14 3	27·50 39·35	$\begin{array}{cccc}2&2&8\\2&11&3\end{array}$	83·05 3·56	$\begin{array}{cccccccccccccccccccccccccccccccccccc$	431·40 8·88	
		3 9 10 5 3 10	54·36 38·01	2 14 2 3 1 1-	76·95 0·51	1 5 9 1 7 1	1,294·22 37·49	
		5 6 8	0.82	383	5.34	1 15 10	1,159-47	
		6 5 2 8 2 1	11·20 5·29	3 9 10 3 12 7	92·62 3·13	2 2 8	18·19· 27·24	
			••	4 11 1 4 14 0	109.34	2 14 3	11.47	
		• •	••	5 0 10	18·08 6•48	3 1 2 3 9 10	7·10 1·80	
18 Mangarai	<u> </u>	2 2 8	0.22	$\begin{array}{cccccccccccccccccccccccccccccccccccc$	6·77 0·90	0 1i 7	1.68	
	_	2 11 5	0.48	171	17.20	114	122.78	
•		2 14 3 3 9 10	13·34 72·72	$\begin{array}{cccccccccccccccccccccccccccccccccccc$	3·24 8·17	1 7 1 1 12 11	603·76 128·36	
		5 6 8 7 3 7	11·28 3·61	2 5 6 2 8 5	5·23 1·47	1 15 10 2 2 8	4·12 149·63	
	•	7 12 3	2.26	2 14 2	3.67	2 11 5	51.77	
		9 0 6	2.74	3 9 8 4 11 1	7·97 63·79	2 14 3	19-17	
			**	5 0 10	21.36		••	
	•	• •	••	5 6 8 6 8 I	27-77 1-81	•	••	
19 Kamakshipuram		1 7 1	1-73	6 13 9 0 11 7	0·40 9·79	0 ii 7	 554·53	
	••	3 9 10	12.48	1 1 4	17.00	1 1 4	286-93	
			••	$\begin{array}{cccccccccccccccccccccccccccccccccccc$	143·07 21·85	$\begin{smallmatrix}1&7&1\\1&12&11\end{smallmatrix}$	1,039·82 14·01	
		••	••	$\begin{array}{cccc}2&14&2\\3&4&0\end{array}$	32·85 0·95	2 2 8 2 8 6	283·63 0·66	
•		••	••	3 9 8	8.87	2 14 3	3.62	
		• •	• •	4 5 4' 5 6 8	37·85 88·60	••	••	
00 Kothannulli		2 0 10	10.07	6 8 0	28.01	0 i1 7	** AE1.EM	
20 Kothappulli	••	3 9 10 5 6 8	12·87 3·91	1 1 4	11·62 16·67	114	451·57 564·12	
			* *	$\begin{array}{cccccccccccccccccccccccccccccccccccc$	23·22 22 ·29	1 7 1 2 2 8	654·47 154·16	
		••	• •	,	**	- 	14	

Statement showing the rates of rent of wet, garden and dry lands in the Kannivadi zamin—cont.

			et.	min—cont. Gard	en.	Dry.		
Number and nam	e of will	age.	Rate per	Extent.	Rate per	Extent.	Rate per	Extent.
(1)		_	acre, (2)	(8)	acre. (4)	(5)	acre (6)	(7)
			RS. A. P.	▲OB.	RS. A. P.	≜C8.	RS. A. P.	103.
20 Kothappullico	718.	••	••	••	2 14 3 3 9 10	0· 9 0 17·95	286	4.03
			••	••	4 5 4	123.04	••	00
			••	••	$\begin{array}{cccccccccccccccccccccccccccccccccccc$	24·61 2·19	**	••
21 Pudukkottai			1 7 1	0.75	171	4.26	0 11 7	116·6 3
			2 2 8	3.51	1 10 0	4.09	1 1 4	0-25
			3 9 10 4 11 2	16·32 1·50	21 12 11 1 15 10	3·83 2·04	$\begin{array}{cccccccccccccccccccccccccccccccccccc$	514-1 7 5-3 3
			••	••	2 2 8 2 14 3	22.92	1 10 0	317-37
			••	••	2 14 3 3 9 10	11·39 3·67	1 12 11 1 15 10	11·13 24·21
				••	3 15 7 4 5 4	16·96 49·84	2 2 8 2 5 7	52-14
			••	••	5 6 8	18.57	2 5 7 2 14 3	18·26 22·47
00.00	J			••	6 8 1	6.50	••	••
22 Gurunathanayak	Kanur	••	0 J1 7 1 I 4	11·94 10·59	0 11 7 1 1 4	82·81 22·23	0 11 7 1 1 4	2,936·46 613·09
			171	18.37	171	138-28	Î 7 Î	496.93
			●2 14 3 3 9 10	1·36 25·32	$\begin{array}{cccccccccccccccccccccccccccccccccccc$	79·97 8·78	1 12 11 2 2 8	42·35 70·25
			••		2 14 2	9.50	2 14 3	1.90
			••	**	1 12 10 4 11 1	4:15 38·53	••	
			••		5 6 8 7 3 7	32.38	••	••
23 Sullerumbu			 0 11 7	6· 4 7	0117	6·07 91·43	 1 11 7	0.120.00
20 States amou	••		1 1 4	10.52	1 1 4	78.61	1 II 7 1 1 4	2,116·38 354·97
			$\begin{array}{cccccccccccccccccccccccccccccccccccc$	9·15 9·53	1 7 1 1 12 11	135·09 6·18	1 7 1 1 12 11	339·88 23·46
			2 14 3	4.21	2 2 8	68-19	2 2 8	69·60
			3 9 10 4 11 2	27·34 1·69	2 8 6 22 14 3	11 ·47 6·70	2 14 3	3.02
			••		4 11 2	61-00	••	••
			• •	••	5 6 8 7 3 7	32·51 1.80	••	* *
			••	••	9 0 6	0.10	••	••
24 Alagupatti	••	••	1 1 4	2.71	$\begin{array}{cccccccccccccccccccccccccccccccccccc$	15·75 28·33	0 11 7	13-64
			1 7 1	4.27	1 12 11	24·76	0 14 6	111-53
			$\begin{array}{cccccccccccccccccccccccccccccccccccc$	3·22 35·57	2 2 8 2 8 5	66·56 11·34	$\begin{array}{cccccccccccccccccccccccccccccccccccc$	1,266.72
			2 14 3	3.91	2 14 2	4.50	I 10 0	37·45 263-38
			3 9 10 4 11 2	38-08 6-08	3 4 0 3 15 7	0·34 12·27	1 12 11 1 15 10	18·54 34·84
			5 6 8	9.67	4 0 11	1.90	2 2 8	7.32
			6 8 1	~ 3⋅00	4 11 1	68·04 0·87	2 5 7	0-59
			••	••	5 6 8 6 8 0	29-25	2 14 3	1.80
			••	••	6 8 0 7 3 7	5·27 J·65	••	••
25 Silvarpatti	••	••	0 11 7	62-24	0 11 7	0.80	0 11 7	598-03
			1 7 1	3.83	1 1 4	4·48 52·06	0 14 6	917-59
			••	••	1 12 11	39-68	• •	
			2 2 8 2 8 6	21·06 14·9	2 2 8 2 8 6	39·61 56·42	1 1 4 1	105·48 1,197·99
			2 14 3	.,	2 14 3	17-13		
			3 9 10	2·01 210· 32	3 4 0 3 9 10	1·06 18·84	1 7 1 1 12 10	512-57 0-99
			4 11 2 5 0 10	0·77 1·16	4 11 2 5 6 8	203-78	2 2 8	55-06
			568	13.00	681	54·80 33·91	286	0.30
			5 12 6 6 8 1	3·71 0· 4 5	7 3 7	6-88	• •	••
26 Ammapatti			1 12 11	1.47	2 2 8	 7.32	 0 11 7	2-27
-			4 5 4 5 6 8	0.84	2 14 3	9.87	1 1 4	21-03
			6 5 2	38·13 36·58	4 5 4 5 0 10	22·81 8·21	1 7 1 1 12 11	161 15 10·45
			7 3 7 8 2 1	1.61	••		2 2 8	273-21
			9 0 6	1·85 24·32	**	• •	$\begin{array}{cccccccccccccccccccccccccccccccccccc$	78-79 8-47
ON Trustalature			10 13 5	0.63	••	••	2 14 3	24-96
27 Wuttathupatti	••	••	2 2 8	2.32	1 1 4 1 7 1	1·85 36·10	0 5 9	105-89
			2 8 6	0.39	1 12 11	17-22	0 11 7	25.17
			2 11 5	2-51	1 15 10 2 2 8	12·17 44·84	1 1 4 1 7 1	39-06 561-08
			2 14 3	38.55	286	18.00	1 12 11	313-13
			• •	••	2 11 5 2 14 3	9·87 93·08	1 15 10 	839-87
			3 1 2	0.93	3 1 2	3·62 0·75	2 2 8 2 8	257-67
пор	TYE	l q		••		0-10	~ a D	204-25

Statement showing the rates of rent of wet, garden and dry lands in the Kannivadi zamin—cont.

	W	st.	Gan	ien.	Dry.		
Number and name of village,	Rate per acre.	Extent.	Bate per	Extent.	Bate per.	Extent.	
(1)	(2)	(8)	acre, (4)	(5)	acre. (6)	(7)	
Dr Trestantine att:	ms. A. P. 3 9 10	ACS.	RS. A. P.	ACE.	28. A. P	ACB.	
27 Kuttathupatti—cont	3 9 10	84-75	3 6 11 3 9 10	1·31 103·59	211 5	13.10	
	4 11 2	6.19	3 14 2	0.43	2 14 3	34.05	
	5 0 10	2.12	3 15 7	2.78	3 1 2	19.67	
	5 3 10	26.34	4 5 4 4 8 3	23.05	3 4 0	0.47	
	5 6 8	4.96	4 8 3 4 11 2	3·6 4 1·22	3 6 11 3 9 10	0.57	
	••	••	4 13 5	1.16	0 8 10	5-13	
	6 5 2 7 3 7	18.30	4 15 7	0.20	4 5 4	2.70	
	7 3 7	0.53	5 0 10 5 3 10	12.53	4 11 2	1.22	
	••	••	5 6 8	0·53 7·57	5 0 10	1.09	
	••	• •	6 5 2	17.34	• •	••	
00 FM	1 10 11	**	7 3 7	0.19	_ • • .	••	
29 Thamaraikkulam	$\begin{array}{cccc}1&12&11\\2&2&8\end{array}$	82 88 23 23	• •	• •	1 7 1	80.48	
	2 14 8	94·66	• •	••	$\begin{array}{cccc}1&12&11\\22&2&8\end{array}$	29·14 8·77	
	3 9 10	100.11	••	••	2 11 5	44.24	
	4 11 2	28-75	• •	• •	3 9 10	5.12	
	568	93.78	••	.	4 11 2	0.79	
	6 5 2 7 3 7	44·98 21·43	• •	•	• •	• •	
	9 0 6	20.39		••	• •	• •	
30 Sindalagundu	1 7 1	1.47	1 1 4	0.92	0 11 7	145-71	
•	.*:	••	171	27-63	••		
	1 15 10	0.74	1 12 11	6.86	1 1 4	88-94	
	2 2 8	147-24	1 15 10 2 2 8	5-27	171	1,124-47	
	2 11 5	6-20	2 5 7	44∙06 8∙33	1 12 11	57-15	
	2 14 3	33.98	2 8 6	8.65	1 15 10	779.57	
	. * * * * * * *	•• `	2 11 5	19.18	2 2 8	181-01	
	3 6 11	1-18	2 14 3	141-18	286	124:39	
	3 9 10	81-38	3 1 2 3 4 0	0·90 3·48	0 11 #		
	4 11 2	2.77	3 9 10	177·61	2 11 5 2 14 3	7·22 41·83	
	5 0 10	8.32	4 5 4	23.90	8 1 2	54.95	
		••	4 11 2	5.93	•••		
	5 3 10 5 6 8	25·27	5 0 1 5 3 10	14.85	3 4 0	2.21	
	5 9 7	11·93 0·13	5 3 10 5 6 8	5·66 9·94	3 9 10	2-84	
	6 5 2	16.18	5 15 5	7.77	••	• •	
	7 3 7	14-15	6 5 2	19-88	**		
	••	• •	6 8 1	0.28	• •		
31 Kalikkampatti	2 14 3	ő·58	7 3 7 1 1 4	1·20 1·79	1 1 4	100.10	
31 Kankkampatu	2 0		îîī	4.36	1 1 4	106.19	
•	3 4 0	5.54	1 12 11	2.32	1 7 1	392-14	
	3 9 10	3 -44	2 2 8	28.94	1 12 11	2-18	
	••	••	2 8 5 2 14 3	2.24	2 1 3	138.58	
	••	••	2 14 8 3 4 0	50·09 0·92	2 1 3	138.98	
		• •	3 8 3	1.58	2 2 8	25.47	
•	••	••	8 9 JO	33.79			
	••	• •	3 14 2	5·64	286	52.75	
	••	••	4 5 4 5 0 10	4·20 67·44	2 14 3	6-57	
	••	• •	5 6 8	0.44	2 1± 0	0.01	
	••	••	5 15 4	20.03	3 1 2	45.79	
•	••	••	6 5 2	0.95	3 2 6	0.30	
	••	••	6 8 1	0.88	3 4 0	8.00	
	••	••	• •	••	3 4 0 3 9 10	6·00 6·07	
3 Adalur (Hill village)	1 7 1	46-49	2 14 2	626-08	0 5 9	406.36	
- ·	_••		3 9 10	2.79	0 11 7	675.38	
7 Tonimalai	171	0.70	2 14 2	435-60	0 5 9	142.49	
8 Panrimaisi	1 7 1	3-12	2 14 2	2 182 59	0 1 7 0 5 9	322-17	
s Panrimaiai		3-12	3 9 10	20.21	0 11 7	845-0 6 859-3 9	
9 Manajur	••	••	2 14 2	1,865.76	0 5 9	21.74	
•	••		3 9 10	108-84	0 11 7	644-01	

Memorandum by the Authorized Agent, Manjanayakanpatti, etc., estates, dated 21st February 1938.

As regards question Nos. 1, 2, 3, 4, 6, 7, 8, 9 and 10, particulars are given in the statements herein enclosed.

5. Account No. 10, Inavali account, showing the full description of the holding of each ryot is maintained. Account No. 12 showing the total demand for each ryot. Kist receipt books for the collection of revenue. Rokkavirasu account showing the demand, collection and balance and the particulars of collection.

11. This is an unsurveyed estate.

Previous history.—In the year 1806, the estate was brought to sale by the Government. Perumal Nayakar, the then zamindar, purchased it and himself and his heirs enjoyed it. The estate was encumbered by the heirs of the zamindar. In fasli 1340, the present proprietor purchased the estate in court-sale and by ordinary sale from the heirs as well as from proprietors who purchased the estate from the said heirs.

				QUEST	ION N	ios. 1	AND	7.																																						
**	Bate of rent.			end ·						ş	<u>چ</u> .	N .3.																																		
ក្នុកាលមិ	_					 -^) sbare of	re fixed story.	soll,	tion, street,	alsed,	tadars.	der- bena t	nibiyetlon ks.	paid by
pas	i i			. the	rlor b	fthe	'irrige	z Allan	of pat	of un	nder e Hensel	rates																																		
(Y. Number village,	Rate per kuli	Extent.		J If waram, the share of the produce.	When rates were fixed and their prior history.	Quality of the soil.	Source of irrigation,	Crope uaually raised.	Number of pathedars.	Number of under-benauts.	Extentunder enlitvetion by under-tenants.	Average rates p under-tenants tadars.																																		
(1)	(2)	(8		(4)	(5)	(6)	(7)	(8)	(9)	(10)	(11)	(12)																																		
	PANAM.	KUL	18.								GRN.	CARE.																																		
Manjansyakanpakii Sin- daladampati, parte I and II, Devekboor and Bodiwapatki Dasaripatki	1 2 3 4 5 6 7 8 10 12 15	2,861 3,819 8,862 8,167 1 998 1,020 1 410	56639123025681	Waram is collected only in Dasaripatti village for 67 kulls of land. The share of waram is 60 solagels of paddy. excluding all sundry expenses.	Rates were fixed at the time of falsal.	Karisal (black); sevvel (red).	Tank for wet lands. Wells for garden lands.	Paddy, sugar-cane, cho- lam, ragi, thenai, kambu, tobacce, groundint, horse- gram, blackgram, etc.	About 1,200 pattadars in all villages.	smallnumber ofunder- tenants, (Exact num- ber not sysilable.)	Figure not available.	Same as solumn (12),																																		
A SEE	15	167	8 1	**************************************	Ret	R Sc		면 연기적 단리	Abc	4 ₹₹₫	E C	S																																		
						-	377																																							
				QUEST	LION	NO. 2	.—Nu.																																							
		•		OUE	STION	I No.	3.																																							
Number s	nd name of	village,		Name of tank or e	other w		Condi	tion of tank r water-source,	Amoun on re with last ter	pairs in the	Exten the tank b assign	eđ.																																		
	(1)			(2)				(3)		(4)	(5)																																			
				Ayacut. EULIS.					Ré	3, A, P,																																				
Manjanayakar	patty	••	••	Sengulam tank— 140 0 0	908		All in go	od condition.	2,00	0 0 0																																				
Dagaripatti	•• ••	••		Udaikulam alias Sen 113 5 0 Muthuboobalasamud	245	13 0		Do.	1,00	0 0 0																																				
				100 0 0 As	sessmen lected	t col-		De.	2,60	0 0 0																																				

REMARKS.—One-fifth of the amount is contributed by the Government,

QUESTION No. 4.

			Was	ite lands as	signed since	1908.				
Number and name of village.	Year.	Wet.			Dry.	Garden,		Remarks		
		Rate,	Extent.	Rate.	Extent.	Rate,	Extent.			
(1)	(2)	(3)	(4)	(5)	(6)	(7)	(8)	(9)		
			Nil.							
		GOR	STION N	10. 6.						
Number and name of the village.	Fasil,	Demand.	Coll	lection,	Remision granted.		Suits filed.	Balan	ce.	
(1)	(2)	(3)		(4)	(5)		(6)	(7)		
Manjanayakanpatti and Sindala- vadampatti, Part I, Devathoor and Sindalayadampatti, Part	1837 1338 1339	Figures are no prietor in f	ot available aali 1340 an	ie for these fasils, as the estates have been		reas poeu barch	ased by th	ie p	To-	
II. Boduvarpatti and Dasiri-	1340	BS. A. 6,097 8		8, A. P.	RA. A.	P.		39.	_	₽.
patti, All the villages form part of Veiur samin.	1341	6,097 8 6,097 8		97 8 11 97 8 11	••		••	••		
part of voter minut.	1342	16,878 9		58 11 1	819 14	2	::			
	1343	16,876 1	10 16,5	11 1 8	••			335	0	2
	1344	16,876 1	10 16,3	4 6 7	• •		••	561	11	3
	134 5 134 6	16,814 14 16,814 14	1 15,9		• •		••	855	.9	
	7240	10,014 14	1 14,9	,, a 2				1,857	10	-11
		96,455 0	11 92,5	25 8 5	819 14	2	••	8,609	15	4
										_

REMARER.—Manjanayakampatti and Sindalayadampatti, Part I, Estate was purchased in fasii 1340. Devathoor and Sindalayadampatti, Part II, and Boduvarpatti and Dasaripatti estates were purchased in fasii 1342.

Number and name of village.

(1)

Romarks.

(7)

QUESTION No. 8.

berial number and name of agra- haram, inam or mokhasa.	w	t.	Dr	у	Garden.		If warm share of produce,	Remarks.	
	Extent.	Rate.	Extent.	Rate.	Extent.	Rate.			
(1)	(2)	(3)	(4)	(5)	(6)	(7)	(8)	(9)	
			Ni	Ļ					
			-						
		Q	UESTION	No. 9.					
Number and name of the officer	Extent of	forest.	Bates of forest fees.				A-4 4- 11		
Number and name of the village,	Reserved.	Un- reserved.	Grazing.	Fuel.	Manure leaves.	Other material	System of collect- ing forest fees.	Remarks.	
(1)	(2)	(3)	(4)	(5)	(6)	(7)	(8)	.5.	
			N	ī.					
									
		Q	UESTIO	No. 10	0.				
	Exter	t of private	e lands.	_		_			

Memorandum by R. S. Nayudu, Esq., Bar.-at-Law, Executive Officer, Madura, etc., devasthanams, Madura, dated 24th February 1938.

Garden

(4)

Nil.

Dry.

(3)

Wet

(2)

Whether old or of recent origin.

(5)

Nature of acquisition.

(6)

- 1. (a) In all villages belonging to zamindars or proprietors, the same or a uniform relationship does not exist in respect of all lands between the landholder and the tenants. In some cases, the landholder is the owner of the soil also. In others, the tenants own the soil and the landholder has only the right to collect the rent from such tenants. In all villages so far as pannai lands, bought-in-lands, relinquished lands, wastes, forests and other porambokes are concerned, the landholder is the owner of the soil.
- (b) Whenever the tenant possesses a right to the land that right is an interest alienable, heritable and transferable, subject only to the first charge for payment of rent.
- 2. (a) 'Fair and equitable rent' is that portion of the produce of the land which gives at least a bank rate of interest on the capitalized value of the interest of the landlord in the land after meeting the expenses he incurs for providing irrigation facilities and at the same time leaves in the shape of produce adequate living wages for a diligent labourer in average conditions of monsoon and of prices of staple products after meeting his expenses of cultivation and cost of seed and also something to lay by for bad days.
- (b) The maximum area of a plot of land which an ordinarily skilled and diligent labourer with his wife and say, two bulls, could make ready for cultivation, without hired labour or undue strain, should be taken into account. The average yield of that area and its average market value must be fixed, as the gross produce. The average expenses by way of manure, seed and harvest charge should be deducted. The resulting net average produce should be apportioned between the landlord and the tenant in such a way that on the one hand the landlord gets a fair and equitable rent as stated in paragraph 2 (a) and on the other the tenant gets the necessary living wages for himself and his wife and fodder for the bulls and has something left over to be a stayby in bad days so that he may be contented and at peace with himself. This apportionment will give the fair and equitable rent for the area concerned. From this the rent for one acre can be calculated. Lands similar in soil and having the same or similar facilities in the locality may bear the same rate of rent. In other cases, allowances should be made for differences in the accessibility of market centres, availability of agricultural requirements, facility of irrigational sources, variations of the soil and also the nature and extent of the landholder's and cultivator's interests in it.
- (c) Rent being calculated from a consideration of average conditions, remission of rent is not a just or proper remedy. If a change of conditions to the worse temporarily in a particular season is to call for a remission, a change for the better in another season must call for an enhancement, in fairness to the tenant and to the landlord. This will lead to unnecessary and expensive litigation on both sides to the detriment of both. The only remedy for temporary changes that appears suitable is a provision for postponement of

the rent. In any particular locality we can know the average gross yield of the main staple product per acre and its average local market value. In the season under consideration we can assess for the same locality the average yield and its then market value. The market values in these two cases will show the extent to which the change of the conditions has affected the parties. Rent should be made payable in the same proportion which the yield under changed condition bears to the yield in average condition. The remaining arrear should be made payable in the next two years equally. If the condition next year has not improved, the rent payable for that year together with that year's share of the previous arrear should be similarly apportioned for the next two years and so on. If this is carried on, I think that a perfectly balanced apportionment should be made in a few years. If in any particular locality, this apportionment is necessitated over a large number of consecutive years, it will surely manifest a state of affairs calling for a permanent readjustment of the average rent under 2 (d). This, I think, will be an equitable arrangement between both the parties concerned, the landlord and the tenant.

- (d) It is not advisable to settle the rent unalterably once for all time and at the same time it should not also be left to be reopened frequently. The first will lead to hardship and the other to unnecessary frivolous and costly litigation and accumulation of arrears, enhancing the burden on the ryot as well as on the landholder. Since in fixing a fair and equitable rent, we have considered only the averages, we should allow that average to stand sufficiently long enough to work out itself through slight temporary fluctuations either way and a period of say 20 to 30 years must be allowed for this, as we do for calculating the averages. If even within this period, the contingency of recurring postponements becomes apparent, say, for five years consecutively, revision of the average should be provided for. If this does not happen, then at the end of the period of 20 to 30 years a revision may be provided as an optional course to be substantiated by the party requiring the revision.
- (e) A consideration of the foregoing sub-clauses will show that revision is to be made under certain tangible conditions and the authority to be empowered to determine the revised rent as only to work in a limited sphere. In the first instance, a readjustment may be left to be worked up by agreement between the landholder and a representative body of ryots in the locality, the one requiring revision giving notice of his claims with facts and figures to the other. If this agreement is not reached in a given time after such notice, provision may be made for an application to the Collector and an appeal to the District Judge to be final. The matter appears to call for a judicial and not an executive handling of the situation.
- 3. (a to c) The main noteworthy points in this connexion are, that the village officers are the primary collecting agents as in Government villages. They are controlled and controllable only by the Government and not by the proprietor and so generally, they do not collect the rent due to the proprietor as diligently as they do in Government villages. This slackness leads the ryots to postpone the payment of rent and the yield which ought to have gone for rent is in almost all cases improvidently spent away by the ryots. By such acts they put themselves to further trouble, debts, expenses, borrowings, etc., and descend to resisting the claims on untenable and frivolous grounds, as the only means of getting time. The landholder is also put to great expense, delay and loss. A pretty big landholder cannot be expected to go out for collection of rent in each case and he has no other go except to leave it to the village officers. Except with the co-operation of these village officers attachment of produce cannot succeed and this co-operation is more often denied than not. So the landholder is left to proceedings by way of land attachment and suit. Even in suits, the decrees have to be executed. Personal remedy and remedy against movables are as unsuccessful as attachment of crops, by reason of absence of help from the village officers in proper time. So the only effective remedy is sale of the holding either by way of land attachment proceedings or in execution. Both are costly by reason of publication charges in a gazette which most ryots cannot read and the others do never read. At the worst the landholder wants only his rent and he has no use for the land without a tenant. A big landholder can never be expected to employ hired labour for cultivating all the lands in the village even if he succeeds in getting actual possession by these proceedings and his predicament will therefore be the most unenviable after all these proceedings, which lead to nowhere. So, after all this expense, if the ryot wants to save his holding he has to pay as costs an amount disproportionately exhorbitant or else he has to lose the land. Though the cost realizable is very high in itself, the real expenditure incurred by the landholder in conducting these proceedings is much greater and he might as well have kept quiet without taking such a process for the recovery of the rent at all. If on consideration

of expenditure he does not resert to this process, the morale of the normally paying tenant also goes away by comparison with the apparent gain of the non-paying tenant. So, the landholder has to take action to secure the continuity in existence of at least the paying tenant. The net result of the process is, a tenant who has lost the land or one who falls headlong into debt to save the holding and a landholder who, even after realization of the arrear, finds the disallowed and extra cost swallow up more than the arrear or one who gets a tract of tenantless land, for which he has no use, from which he hopes to get no income and for getting which he has spent his other income or borrowed funds. Thus the process provided is detrimental to the landholder and the tenant alike. The only party that has uniformly stood to gain by the process is the Government which has obtained a lion's share in the shape of Court-fee stamps. It will also be seen that the really paying tenant is not affected by the proceedings being costly or otherwise, and a tenant who has no intention of paying, will consider it has only beneficial to himself if the process is simplified or less costly and will be induced to seek out other methods of putting off payment by using the apparent gain brought about by the simplicity of the process. So the defect can never be cured by simplifying the process alone. What is radically wrong is the absence of responsibility on the part of the village officers. A very superficial enquiry will reveal that the same village officers collect from the same inam village all the dues payable to Government without any slackness and in proper time while they leave the landholder in the lurch in respect of arrears due to him. The only remedy that will stop accumulation of arrears and encourage better relationship between the landholder and the tenant is to make it compulsory on the part of the village officer to collect and remit instalmentwar dues of the village to the landholder in the stated instalments as in the case of Government villages and to take all simple steps to ensure such collection as he takes in Government villages. The Government Revenue Department should be made to feel that it is their duty to see departmentally that the village officers make proper collections of the amounts due to the landholder. The landholder should never be left to seek remedy elsewhere for collection. In another part of this reply I shall show that the rates of rent in inam villages, so far as the villages of this Devastanam are concerned, are very low in comparison with the rates obtaining in similar Government villages and that if the village officers are brought under proper control, collection of rent due to landholder could be easily made in proper time without the tenants feeling any hardship and that this practice will prevent the tenants from squandering away the produce and falling into debts. This method if adopted will also increase the worth of the land, that is, the right of the landholder and that of the tenant. What I mean is this: If there are large arrears in any particular village the market value of the village from the point of view of the landholder will be very little; by reason of the arrears the landholder is afraid of recognizing and effecting transfers of holdings since thereby he may be put to the difficulty of having to take costly proceedings against a larger number of tenants and since he also stands to lose his first charge upon the land for the arrear by recognition of the transfers. In such cases, the purchaser from the tenart will not be in a position to know exactly to what expense and loss he will be put, by reason of proceedings for the recovery of arrears that have fallen due before the purchase and so the purchaser would try to purchase the property from the tenant for a value for less than what it would fetch if there had not been this handicap. In the absence of such arrears therefore, the ryot will have in his holding, a good marketable and valuable security to stand by him in case of need. The accumulation of arrears therefore causes expense and trouble to the landholder and the tenant, leads them into undesirable litigations and causes depreciation of the value of the interest of the tenant as well as that of the landholder in the land. A consideration of these facts leads me to believe that the only remedy is to do away with all proceedings for recovery of rent and to make the process of collection in inam villages similar to that in Government villages, to secure the well being of the ryot and the landholder alike.

- 4. (a) A tenant is entitled to supply of water from the proper source of irrigation to the extent to which the classification of the lands in his holding requires supply of water. This right is subject to being controlled and limited by the existence of similar rights in the other tenants of the village.
- (b) To allow each of the tenants who work out his rights to the water will lead to quarrels and disputes among the whole body of tenants and so there must be some one not interested personally in the water but is interested in the common welfare of all the tenants put together. The best person satisfying these conditions is the landholder and so he has had the superior right of controlling the supply of water, the duty of improving the irrigation sources and the responsibility of seeing that one tenant does not defeat the right of the other. The investment by the landholder of large funds on the maintenance of the irriga-

tion sources including tanks and protection of the rights over the same gives him ownership over the water also. As a necessary corollary to these rights and duties he has had also the advantage of being remunerated in the shape of water charges, rates, or cesses or enhancement of tents proportionate to the facilities he provides to the tenants and by which the tenants benefit.

- 5. (a) Survey and Record of rights must be made compulsory in inam villages where survey has not been made so far; but as already stated in paragraph 3, if there are arrears the landholders are afraid of giving effect to transfers and the real owner of the ryot's interest will be different from the registered pattadar, i.e., the Record of Rights can never be correct and up to date. To ensure correctness of the Record of Rights, also, compulsory collection of rent of each fash during the fash, becomes a condition precedent and without this there is no possibility of getting the full utility of the maintenance of the Record. I may also say that the villages of this Devasthanam have all been surveyed and there are Records of Rights, maintained as efficiently as could be done with the large outstanding arrears and the difficulties introduced thereby.
- (b) The benefits of the maintenance of the Record of Rights are to help the land-holder to fix the rent and collect it from the party really liable and to afford proper evidence of the extent of and tenure under which land is held by the tenant. So both are equally benefited and necessarily therefore the cost of Survey and maintenance of Records should be borne equally by both.
- 6. I take it that 'rent' is used in the sense in which it is used in the Estates Land Act. If this is so, no other levies should be demanded from the ryots.
- 7. (a to c) It should be taken into account that in fixing the quit rent or poruppu payable to the Government by a landholder for the village, the scope of improving the village was considered and the poruppu was fixed in proportion. So lands over which no one had any occupancy right at the time should be deemed to be owned by the Zamindar, to be available to him to get the increased quit-rent which he has been paying to the Government all along. The ryots could not have had any right over such lands. Public paths and communal lands having been excluded from consideration in the matter of quitrent, they are to be used by the ryots as a whole for the purposes intended by their classifi-The channel bund may also be used for grazing of cattle. Most of the trees in inam villages are in the enjoyment of particular ryots under tree pattas and in such cases no other ryot can have any right to collect green manure or use the trees for domestic cr agricultural purposes. As for hill and forest porambokes, they belong to the landholder and have been intended even in the time of inam settlement to fetch him the improved revenue comtemplated. Over such tracts the ryots cannot have any right but they have a sort of easement to see that the forests are not denuded to such an extent as to affect the rainfall in the locality. No higher privileges exist in respect of these metters to the pattadar in a ryotwari area and no reason exists to make an invidious distinction between the tenant and a ryotwari pattadar.
- 8. (a) Natural streams and tanks with the sluices therein should be repaired and maintained by the landholder. Miror channels should be kept in repair by the tenants. If new capital works of irrigation are found feasible and carried out by the landholder, the increase by way of rent from the village should give him a six per cent interest on such capital investment and leave at least a margin of 5 per cent of the capital every year so that by the end of twenty years the landholder may have recouped this capital. At the same time the nature and the cost of such new improvement should be such that the productive capacity from the point of view of the tenant is increased to such an extent that the increased rent will not be an additional burden and that the tenant gets an opportunity of making a similar increase to this profit by reason of the improvement effected. The landholders must be compelled by a provision of law to spend from now onwards at the rate of { (one-eighth) of the revenue collected every year for repairing and bringing upto date the existing sources of irrigation so that in about ten years' time all sources of irrigation may come up to a proper condition. Thereafter it must be made a provision of law that 5 per cent of the revenue collected each year should be utilised for the maintenance of the sources of irrigation in good repair. In passing I may also state that inadequate collections of land revenue, accumulation of arrears, and expenses to which landholders are put in the matter of collection through Courts are the main reasons for the inability of the landholders to provide sufficient funds for maintenance of irrigation sources and I am confident that if collection of revenue is placed on a sure and economical basis the majority of the landholders would be only too willing to improve the sources of irrigation which are after all the main factor on which land revenue depends.

- (b & c) In view of my reply in paragraph (a) above making it compulsory on the part of the landholder to spend a certain proportion of the collected revenue on the maintenance of the courses of irrigation, I think that it will be enough that annual returns to the Collectors of the districts as to such expenses be made compulsory so that the Collectors of the districts may satisfy themselves that the irrigation works are satisfactorily kept up. I do not think that any other provision is necessary in the matter.
- 9. I think that no reason exists to differentiate a ryotwari village from an estate in the matter of jamabandy. Annual jamabandy is necessary to check the various accounts necessary to be maintained and it is the only occasion in which the grievances, if any, of the ryots may be heard and proper reliefs meted out to them.
- 10. The class of persons that may rightly be called 'undertenants' is not existing in these parts and I do not state anything in the matter.
- 11. (a & b) In view of my suggestions contained in the foregoing paragraphs, I do not think that the Board of Revenue or any other special tribunal is necessary. In all matters, settlement between the landholders and the ryot, application to Collectors in the absence of settlement and on appeal to the District Court as a last resort and to be final will sufficiently safeguard the interests of the ryot and the landholder in all matters.
- 12. (a) Unauthorized occupations may be of communal or other poramboke lands or of ryoti land in respect of which there is no ryot at the time of such occupation. In the former case the occupier should be summarily evicted since such occupation will be detrimental to the general welfare of the tenants as a whole. In the latter case, the ryoti land would have come to be in the possession of the landholder by reason of sale, etc., and in such cases it is but reasonable that the occupier should compensate the landholder by payment of the arrears due on the land, expenses incurred in the matter of purchase and an amount as consideration to the landholder for parting with his rights of kudivaram in favour of the occupier, the consideration to be some reasonable multiple of the rent fixed on the land and these amounts should become payable under law when one occupies such lands. These amounts will be far less than the market value of a similar piece of land in a ryotwari area and will be much less than what purchaser of an equal extent of land will have to pay to a ryot as sale price. The method of recovery of these amounts should be the same as that for recovery of the rent and before payment of such sum the occupier should not be deemed to be a ryot having interest in that land.
- (b) The process of collection of these amounts should be made similar to that in the matter of collection of rent from the pattadars in all respects.
- 13. General.—Having had my say on the points raised in the Questionaire, I would like to add a few words on the general aspects of the matter. The Questionaire reads as if the Legislature and the Committee of Enquiry are under the impression that the ryots in proprietory areas are comparatively in a worse position than that of the ryotwari pattadars in ayan villages by reason of something done by the proprietor. If this is the impression, it is opposed to reality. To me it appears that the ryots are better off than the ryotwari pattadars. If in particular cases the ryots are the poorer, it is and can be due only to their own acts and neglects and never by reason of any extraordinary burden of the rates of rent obtaining in the generality of estates in comparison with the Government villages. To illustrate this it is sufficient if we examine and compare the rates of rent which are made payable to the landholder and the rates which the Government is treating as the proper rent for the same holding. When making a survey of the villages belonging to this Devastanam for the purposes of fixing the cesses due to the Local Boards the Government fixed certain amounts as the rent proper for each survey number in each of these villages. The rates so fixed by the Government being higher than the previous rent, the Devastanam tried to recover the same rent from its pattadars. The pattadars of a number of villages contested and it was finally agreed that the ryots should pay and the Devastanam should receive only the old rate of rent together with the cesses calculated on the survey rates fixed by Government. This agreement was in 1925. And the survey was given effect to in 1923. This will indicate that if the village happened to be an ayan village and if the ryot happened to be a ryotwari pattadar directly under Government, the ryot would have been compelled to pay rent at the survey or increased rate from 1923 and that too in each fasli at stated instalments without leaving any arrear whatever may have been his difficulties and market value of the yield at the time the rent fell due. On the other hand the ryots under the Devastanam proprietor have had to pay only at the lesser rate at whatever time the tenants may choose convenient for them and with every loop hole in their favour to delay or defeat the landholder of his just dues. The question arises as to why in spite of

these differences favourable to the ryot, an impression of poverty has been apparently created in the minds of the Hon'ble Members of the Legislature. The cause is not for to seek. Though the tenant gets adequate produce from the holding, merely because the village officer who is not controlled and is not controllable by the landholder direct, did not care to collect the rent due to the proprietor in the harvest time, the ryot postpones payment of the rent so due and improvidently squanders away that share of the produce which represents the share of the landholder without considering for a moment that he would have ultimately to pay the same with interest and other accretions. By so doing year after year owing to slackness of collection he increases the burden of arrear and when at last he finds no further postponement could be made, he resorts to unnecessary litigation or drives the landholder to costly proceedings simply with a view to gain time. Thus he increases his burden both the ways, viz., the burden of his own expense in the litigations and the burden of the ultimate payment of the cost of the landholder also. If only the ryot had paid the rent in proper time out of the harvest, if only the same system of collection had been in vogue in the proprietary area as in Government villages, if the village officers had only been directly controllable and punishable by the proprietors and if only the costly and involved processes for recovery of and for resisting payment of rent had not been the rule, I am sure that the ryot under proprietors today will be thanking his stars, that he has been and continues to be a ryot under the proprietor and not a ryotwari pattadar in an ayan village. I would therefore represent that the main defect lies in the law provided for collection and would resuggest that early steps would be taken to amend the law on the lines indicated above so that the present enquiry will pave the way for the real amelioration of the conditions of the ryots by removing the only cause that has led the ryots into a condition which is apparently though not really improvident. I append a statement showing the wet and dry acreage in the possession of the ryots in Devastanam villages, the rent that the Devastanam is collecting therefor and the rent which the Government has for the purposes of cases, fixed as the just and proper rent. This statement will show without any shadow of doubt that at least so far as the villages under the control of this Devastanam is concerned there can be no possibility of any grievance on the part of the ryots and that the system of law of collection now applying is working a very great hardship upon the Devastanam proprietor, impoverishing the proprietor as well as the ryot every moment the law continues to be as it is now.

14. In this connection I have also to state that the Devastanam had been spending every year a considerable part of the rent collected by it in the maintenance and repair of tanks and other sources of irrigation. Especially, during the last year and a half beginning from Fasli 1346 up to the end of December 1937, a sum of Rs. 13,000 and odd has been spent for the above purposes out of Rs. 73,000 collected by way of rent during the same period. This expenditure is only a part of the scheme formulated by the Devastanam to complete the repairs of all tanks and other irrigational sources of the Devastanam numbering in all to more than 80 individual items most of them being major tanks, within a period of five years.

15. In this connection I may also state that the Devastanam proprietor is not free, as might have been the case with some zamindars, to spend the income for any purposes the proprietor for the time being may like. His expenditure is controlled by Budgets sanctioned by other authorities more or less forming part of the Government. The representative of the Devastanam for the time being cannot seek to enhance the rent or recover other dues or exactions from the ryots, since, by so doing, if he had to pay any cost to the ryots by order of Court, such items will be surcharged against the representative of the Devastanam by these quasi-Government bodies. The net land revenue for the most part is spent for the upkeep of places of religious worship intended for the well being of all people as a whole and in these respects whatever may be the conditions in purely zamindari areas, the ryots of the Devastanam are more than sufficiently protected by reason of the limitations statutorily imposed upon the representative of the Devastanam for the time being.

R. S. NAYUDU, Executive Officer. Comparative statement showing the rent for the villages of the Madura, etc., devasthanams, Madura.

1	Please	vide	paragraph	XIII	of reply.)
- 1			P		~ ~ P~J ./

Company Comp	Womber and name of an	_	Wet lands.		Dry lands,				
I	Number and name of village.	Extent	Rent fixed in w	hole rupees by	Extent.	Rent fixed in w	hole rupees by		
1 Iravathanallur			Dovasthanam.	Government,		Devasthanam.	Government.		
1 Invasthanallur	(1)	(2)	(3)	(4)	(5)	(6)	(7)		
2 Valayapatid		ACB.	M,	. RB.	ACS,	Es.	26.		
2 Valayapatat		4.	• •		448-96	955	1 620		
3 Vaniyankulam			170	308	483-40				
\$ Nedumadhural. 189-17 522 872 706-51 711 850 Kodmadhural. 189-17 522 872 706-51 711 850 Kodmadhural. 189-17 522 872 706-51 711 850 Kodmadhural. 189-18 493 147 168 311-69 344 306 Kombadi 43-83 147 168 311-69 344 306 Experiment 125-98 493 661 212-80 257 318 80 Chalalsangulam 245-61 880 1,184 175-29 217 221 221 225 238 10 Andisathampatti 55-84 190 315 209-21 225 238 10 Andisathampatti 698-85 251 397 233-94 305 351 10 Chinnamanayakanpatti 191-64 202 557 334-69 356 503 11 Chinnamanayakanpatti 191-64 202 557 334-69 356 503 351 12 Rodinayakanpatti 191-64 25 115 829-22 935 1,246 13 Kondayanpatti 191-64 25 115 829-22 935 1,246 14 Thumbishpatti 19-78 115 8mbakulam 129-05 288 1,007 20-50 316 288 17 Kinnimangalam 225-26 725 1,213 1,537-65 31 137 124 137 145 145 145 145 145 145 145 145 145 145			821	484	704'75				
5 Nedumadniral. 163:17 522 872 706-51 711 850 6 Kombadi 43:83 147 168 311-99 344 306 7 Perlaiangulam 125-98 493 661 232:80 257 318 8 Othaiangulam 245-61 880 1,184 175:29 217 221 9 Othokanathampatti 55:84 196 315 209-21 255 236 10 Andipatti 68-85 251 397 233-94 305 351 11 Chinamanayakanpatti 10-84 25 115 829-24 37-04 645 603 12 Bodinayakanpatti 10-84 25 115 829-26 935 1,246 13 Kondayampatti 10-84 25 115 829-26 935 1,246 14 Tumbibulapati 10-76 1 1 90-88 132 137 15 Sambakulam 129-05 288 1,087 220-50 316 289			99						
Perialangulam			522						
7 Pertalangulam		43.83	147						
Standarstampatt 245-61 880 1.184 175-29 217 221 221 221 240 2		125-98							
9 Chockanathampatti		245-61					001		
10 Andipatri	9 Chockanathampatti	55.84							
11 Chinnamanayakanpatti		68-85							
12 Bodinayakanpatti	11 Chinnamanayakanpatti								
13 Kondayampatti 10.944 26 115 829.28 935 1,246 14 Thumblehlpatti 0.76 1 1 90.88 132 137 15 Sambakulam 129.05 268 1,087 229.50 316 299 17 Kinnimangalam 225.26 725 1,213 1,537.65 1,538 2,030 18 Malispuram 9.27 12 52 4,985.38 6,539 7,191 19 Amoo' 446.01 1,228 3,317 126.94 171 191 20 Chthikulam 48-45 161 273 275.67 312 311 21 Chinnankulaganl 124.80 613 634 363.86 469 441 22 Vannankulam 30.46 104 171 135.56 120 13 24 K. Pudupatti 8-10 29 36 479.67 471 407 25 Thorppur 65.81 247 344 594.69 762 690 28 Ceman									
14 Thumblehipatti 0.78 21 1 1 90.88 1.32 1.37 15 Sambakulam 129.05 268 1,087 220.50 316 229 16 Viralipatti 31.09 7.55 1,02 811.29 868 5.88 18 Mallapuram 25.28 725 1,213 1,537.65 1,536 2,030 18 Mallapuram 9.27 12 52 4,985.38 6,539 7,191 20 Ohretikulam 48.45 181 273 225.07 312 311 21 Chinasulagani 124.80 613 634 938.86 469 481 22 Kumankulam 30.46 104 171 135.56 120 153 24 K. Pudupatti 8:10 29 36 479.67 471 497 25 Thoppur 65.81 247 344 594.69 762 590 27 Thattankulam 93.04 242 550 17 138.84 174 20									
15 Sambakulam	TA (Wham high in said		20	119					
16 Viralipatti 31.09 75 102 811.29 316.8 259.8 17 Kinnimangalam 225.28 725 1,213 1,537.65 1,538 2,030 18 Malispuram 9.27 12 52 4,985.38 6,539 7,191 19 Amoof 448.601 1,228 3,317 126.94 171 131 20 Chettikulam 48.46 181 273 275.67 312 311 21 Chinnaulagani 124.80 613 634 363.86 469 481 22 Kunnankulam 30.46 104 171 135.56 120 153 24 K. Pudupatti 8.10 29 36 479.67 471 497 25 Thoppur 65-81 247 344 594.69 752 580 27 Thattankulam 12.76 57 67 2,958.78 1,644 1,644 28 P. Pudupatti 19.76 57 67 2,958.78 1,644 1,644 <t< td=""><td></td><td></td><td>940</td><td>1 002</td><td></td><td></td><td></td></t<>			940	1 002					
Timinangalam	T.A. \$7/00 Une and								
18 Mailapuram	TO The state a nonlinear		75						
19 Amoor 446-01 1,228 3,377 126-94 1771 131 20 Chettkulam 48-45 181 278 275-07 312 311 21 Chinnaulagani 124-80 613 634 363-85 460 481 22 Kunnanampatti 36-92 133 208 263-86 267 298 23 Vannankulam 30-46 104 171 135-56 120 153 24 K. Pudupatti 8-10 29 36 479-67 471 497 25 Thoppur 65-81 247 344 594-69 762 580 26 Secmanuthn 12-76 57 57 2,938-78 1,644 1,644 27 Thattankulam 93-04 242 550 176-92 170 199 29 Moolakurichi 140-21 379 1,010 47-66 47 50 29 Moravankulam 303-82 1,577 1,712 69-15 104 104 23 Maravankulam 333-70 1,081 1,437 442-33 564 599							2,030		
20 Chettkulam	10 A		- 12	_ 52			7,191		
21 Chinnaulagani 124.80 613 634 363.86 469 481 22 Kunnanampatti 36.92 133 208 263.86 267 298 23 Vannankulam 30.46 104 171 135.566 120 153 24 K. Pudupatti 8:10 29 36 479.67 471 497 25 Thorpur 66.81 247 344 594.69 752 580 26 Seemanuthn 12.76 57 57 2,958.78 1,644 1,644 28 P. Pudupatti 176.92 170 199 29 Moolakurichi 140.21 379 1,010 47.66 47 50 29 Maravankulam 16.05 55 70 138.84 174 209 28 Maravankulam 308.82 1,577 1,712 69.15 194 106 24 Maravankulam 333.70 1,081 1,487 442.33 564 599				3,317		171	131		
22 Kunnanamatti 36-92 133 208 263-86 267 298 23 Vannankulam 30-46 104 171 135-56 120 153 24 K. Pudupatti 8-10 29 36 479-67 471 497 25 Thoppur 65-81 247 344 594-69 752 580 25 Ecmanuthu 12.76 57 57 2,958-78 1,644 1,644 27 Thattankulam 98-04 242 550 176-92 170 199 28 P. Pudupatti 176-92 170 199 29 Moolakurichi 140-21 379 1,010 47-66 47 50 30 Achangulam 16'05 55 70 138-84 174 209 31 Sakkudi 308-82 1,577 1,713 69-15 194 106 32 Maravankulam 333-70 1,081 1,437 442-33 564 599 34 K. Pulijankulam 230-4						312	811		
23 Vannankulam						469	481		
24 K Pudupatti 8:10 29 36 479:67 471 497 25 Thoppur 66:81 247 344 594:69 752 580 27 Thattankulam 93:04 242 50 1,644 1,644 27 Thattankulam 93:04 242 50 176:92 170 199 29 Moolakurichi 140:21 379 1,010 47:66 47 50 30 Achangulam 16:05 55 70 138:84 174 209 31 Sakkudi 303:82 1,577 1,712 69:15 194 106 32 Maravankulam 333:70 1,081 1,437 442:33 564 599 34 K. Pullankulam 230:45 918 1,093 1,174:78 1,520 1,331 35 Melendal 230:45 918 1,093 1,174:78 1,520 1,331 35 Mitalai 230:45 918 1,093 1,174:78 1,520 1,231 36 Sengulam				208	263-86	267	298		
24 K. Pudapatti 8:10 29 36 479-67 471 497 25 Thoppur 66-81 247 344 594-69 762 580 26 Seemanuthu 12.76 57 57 2,958-78 1,644 1,644 27 Thatzankulam 98-04 242 550 170 199 29 Moolakurichi 140-21 379 1,010 47-66 47 50 30 Achangulam 16'05 555 70 138-84 174 209 31 Sakkudi 308-82 1,577 1,712 60-15 194 106 32 Maravankulam 333-70 1,081 1,437 442-33 564 59 34 K. Pullankulam 230-45 913 1,093 1,174-78 1,520 1,231 35 Metupatti 1 1,441 1,345 442-33 564 59 36 Sengilam 210-20 1,141 1,346 439-26 553 538 37 Sihalai 108-				171	135-56	126	153		
25 Thoppur			29	36	479-67	471			
26 Seemanutan 12.76 57 5, 57 2,958.78 1,644 1.644 27 Thattankulam 98.04 242 550 28 P. Pudupatti 176.92 170 199 29 Moolakurichi 140-21 379 1,010 47.66 47 50 30 Achangulam 16.05 55 70 138.84 174 209 31 Sakkudi 308.82 1,577 1,712 69.15 194 106 32 Maravankulam 333.70 1,081 1,437 442.33 564 599 32 Maravankulam 333.70 1,081 1,437 442.33 564 599 33 Melendal 41.25 270 233 88.08 159 164 34 K. Pullankulam 230.45 913 1,093 1,174.78 1,520 1,331 35 Metupatti 71.64 140 140 36 Sengulam 210.20 1,141 1,345 439.26 553 538 37 Sithalai 106.80 484 676 290.57 381 435 38 Pungangulam 148.33 796 1,037, 270.64 407 405 39 Thathappanayakanpatti 39.39 99 222 307.83 338 388 40 Thathampatti 185.14 489 1,123 895.31 466 479 41 Sadachipatti 40.76 161 281 458.54 709 848 42 Thiruvalavayanallur 211.25 627 1,704 70.12 69 57 43 Samanatham 515.51 2,632 3,285 78.44 145 143 45 Soorangudi 44.90 137 137 2,165.59 2,928 2,928 47 Allalaleri 1,228.76 1,603 1,603			247	344	594 69				
27 Thattankulam 28 P. Pudupatti 29 Moolakurichi 30 Achangulam 16'05 55 70 138-84 174 209 31 Sakkudi 303-82 1,577 1,712 69-15 194 106 32 Maravankulam 333-70 1,081 34,437 442-33 564 599 34 K. Pullankulam 230-45 918 1,093 1,174-78 1,520 1,331 35 Metupatti 35 Metupatti 36 Sengulam 200-20 1,141 1,345 439-26 553 58 Sthalai 210-20 1,141 1,345 439-26 553 58 Sthalai 210-80 210-80 210-80 214-83 27 Sithalai 28 Pungangulam 290-85 290-85 290-85 290-87		12.76		57					
28 P. Pudupatti		98-04	242		-,020,10	,	2,094		
29 Moolakurichi 140-21 379 1,010 47-66 47 50 30 Achangulam 160-05 55 70 138-84 174 209 31 Sakkudi 308-82 1,577 1,712 60-15 194 106 32 Maravankulam 333-70 1,081 1,437 442-33 564 599 32 Maravankulam 333-70 1,081 1,437 442-33 564 599 34 K. Pullankulam 280-45 913 1,098 1,174-78 1,520 1,231 35 Mettupatti 71-64 140 140 140 36 Sengulam 210-20 1,141 1,345 439-26 555 53 538 37 Sithalat 106-30 484 676 290-57 381 435 38 Pungangulam 146-33 796 1,037, 270-64 407 405 39 Thathampatayakanpatti 39-39 99 222 307-33 338 368 40 Thathampatti 185-14 489 1,123 895-31 466 479 41 Sadachipatti 40-76 161 281 458-54 709 888 42 Thiruvalavayanallur 211-25 627 1,704 70-12 69 57 43 Samanatham 515-51 2,632 3,285 78-44 146 143 45 Soorangudi 64-49 137 137 2,165-59 2,928 2,928 47 Allalaberi 514-21 2,719 716-95 891 591	28 P. Pudupatti				176.02		1100		
30 Achangulam	29 Moolakurichi	140-21	879	1 010					
Sakkudi							900		
## Addispati			1.577						
33 Melendal 41.25 270 293 88.08 159 164 34 K. Pullankulam 280.45 918 1,093 1,174.78 1,520 1,231 35 Mctupatti			1 081						
34 K Pullankulam 280-85 918 1,098 1,174-78 1,520 1,231 35 Mctupatti									
35 Metupatti	O. P. Dullanbulam								
36 Sengulam 210-20 1,141 1,345 439-26 553 538 37 Sithalat 106-30 484 676 290-57 381 436 38 Pungangulam 148-33 796 1,037 270-64 407 405 39 Thathappanayakanpatti 39-39 99 222 307-63 338 368 40 Thathappanayakanpatti 185-14 489 1,123 395-31 446 479 41 Sadachipatti 40-76 161 281 458-54 709 848 42 Thiruvajavayanallur 211-25 627 1,704 70-12 69 57 43 Samanatham 515-51 2,632 3,285 78-44 146 143 44 Reddiapatti 60-90 261 776-79 1,181 1,181 45 Soorangudi 64-49 137 137 2,165-59 2,928 2,928 46 Endappuli 1,228-76 1,603 1,603 1,603 1,603 1,603 47 Allalaberi 514-21 2,719 2,719 7,16-95 891 891	37.44	-00 40	DY9	7,020					
37 Sithalat 106-80 484 676 200-57 381 435 38 Pungangulam 148-33 796 1,037 270-64 407 406 39 Thathappanayakanpatti 39-39 99 222 307-83 338 368 40 Thathampatti 185-14 489 1,123 395-31 464 479 41 Sadachipatti 40-76 161 281 458-54 709 848 42 Thiruvalavayanallur 211-25 627 1,704 70-12 69 57 43 Samanatham 515-51 2,632 3,285 78-44 145 143 44 Reddiapatti 60-90 261 76-79 1,181 1,181 45 Soorangudi 64-49 137 137 2,165-59 2,928 2,928 46 Endappull 1,228-76 1,503 1,608		910.20	1141	3 0/E					
38 Pungangulam 148-38 706 1,037 270-64 407 408 39 Thathappanayakanpatti 39-39 99 222 307-63 338 368 40 Thathappatti 185-14 489 1,123 395-31 464 479 41 Sadachipatti 40-76 161 281 458-54 709 848 42 Thiruvaiavayanallur 211-25 627 1,704 70-12 69 57 43 Samanatham 515-51 2,632 3,285 78-44 145 143 44 Reddiapatti 60-90 261 261 776-79 1,181 1,181 45 Soorangudi 64-49 137 137 2,165-59 2,928 2,928 46 Endappuli 1,228-76 1,603 1,603 47 Allalaberi 514-21 2,719 2,719 716-95 891 891	ON Clabalat			1,040					
39 Thathapanayakanpattl 39-89 99 222 307-83 336 368 40 Thathampattl 185-14 489 1,123 395-31 466 479 41 Sadachipattl 40-76 161 281 458-54 709 848 42 Thiruvalavayanallur 211-25 627 1,704 70-12 69 57 43 Samanatham 515-51 2,632 3,285 78-44 145 143 44 Reddiapattl 60-90 261 76-79 1,181 1,181 45 Soorangudi 64-49 137 137 2,165-59 2,928 2,928 46 Endappull 1,228-76 1,603 1,608 47 Allalaberi 514-21 2,719 2,719 716-95 891 891									
40 Thathampatti 185-14 489 1,123 895-31 464 479 41 Sadachipatti 40-76 161 281 458-54 709 848 42 Thiruvalavayanallur 515-51 2,632 3,285 78-44 145 143 44 Reddiapatti 60-90 281 281 778-79 1,181 1,181 45 Soorangudi 64-49 137 137 2,185-59 2,928 2,928 46 Endappuli 514-21 2,719 2,719 716-95 891 891	50 Fungangulam			1,02%					
41 Sadacnipatu							86 8		
42 Thiruvalavayanallur 211.26 627 1,704 70.12 69 57 43 Samanatham 515.51 2,932 3,285 78.44 146 143 44 Reddiapatti 60.90 261 776.79 1,181 1,181 45 Soorangudi 64.49 187 137 2,165.59 2,928 2,928 46 Endappull 1.28.76 1,503 1,603 1,603 47 Allalaberi 514.21 2,719 2,719 716.95 891 891	in Co. da - Lineadel			1,128					
42 Taritvajavayananir							848		
43 Samanatham				1,704		69			
44 Reddispatti 60 90 261 776 79 1,181 1,181 45 Soorangudi 64 49 137 2,165 59 2,928 2,928 46 Endappuli 1,228 76 1,603 1,608 47 Allalaberi 514 21 2,719 2,719 716 95 891 891				8,285		145			
45 Soorangudi						1,181			
46 Endappull		64-49	137	137	2.165 59				
47 Allalaiteri	46 Endappuli	••		• •					
	47 Allalaberi		2,719	2,719					
	48 Nedungulam	72·7 2	465	465		28	28		

Memorandum by the Zamindar, Ayakudi, dated 8th January 1938.

- 1. The Ayakudi zamindari is an ancient Palayam and it is one of the impartible estates included in the schedule attached to Act II of 1904.
- 2. Previous history.—The tradition goes that an ancestor of the present zamindar who was a Military Commander in the service of the Old Vizayanagara Kingdom and who accompanied Viswanatha, when the latter invaded and conquered the Pandiya Kingdom, was granted this Ayakudi Palayam soon after Viswanatha established himself at Madura as a ruler thereof.
- 3. The said ancestor built forts, formed the old and new Ayakudi villages, cleared forests, reclaimed lands for cultivation, brought the Kallans and other marauding peoples to order, constructed tanks and temples and was rendering Police and Military services to the Naick rulers of Madura (vide *Madura Gazetteer*, Volume I, page 301).
- 4. The later history of Ayakudi estate is now lost in obscurity and confusion. On account of the unsettled political conditions that reigned at the time there appears to have been frequent wars between the Ayakudi Poligar and the Palni and certain other neighbouring poligars and some times there seem to have been open hostilities between the Ayakudi Poligar and the them representatives of the East India Company at Madura. Peaceful conditions appear to have reigned since about 1796 when the title of the Poligars,

family to the Ayakudi Palayam was acknowledged and recognized by the British Government. Since then the Palayam continued in the family of the original founder of the estate as an unsettled Palayam. When, between the years 1799 to 1802, the Dindigul district, as it was then called, was being surveyed by Mr. Hurdis for purposes of effecting revenue settlement, this zamindari also appears to have been surveyed by him. From 1851 up to 1860, the zamindari was under the management of the Court of Wards owing to the minority of the then Zamindar Janakiram, grandson of Zamindar Ovalakondama Naick who was the Zamindar in the year of Faisal (1802).

It appears that, till about the year 1873, the British Government were from time to time entering into temporary revenue settlements with the Poligar either annually or triennially. In 1873, permanent settlement was made with this zamindari and a permanent sannad was granted to the then proprietor, Ovalakondama Naicker (II), grandfather of the present proprietor.

- 5. In 1879, the said Ovalakondama Naicker, having fallen deeply in debt owing to various causes, such as consecutive bad seasons and acute famines and heavy peish kist, mortgaged the estate with possession to certain Nattukottai Chettis for a period of 19 years. The said mortgage came to be redeemed only in or about 1908 and even immediately thereafter the estate had to be leased by the said Ovalakondama Naicker's son to one Kolumam Venkatakrishna Ayyar (since deceased) for a period of about 15 years. The zamindary was in possession of the said lessee till the death of the previous holder which occurred in 1926. The present proprietor who then succeeded to the zamindary as the undivided nephew next entitled to succession under the law of lenial promogenature paid off the balance due to the lessee from out of his private properties and took possession of the zamindary and is since then directly in possession and management of the estate.
- 6. Under the permanent sannad issued in 1873 the peish kist payable to the Government has been fixed at Rs. 16,785-2-3. The said peish kist appear to have been fixed on the basis of the previous report and settlement of Mr. Hurdis. As Mr. Hurdis' estimate of the resources was an overdrawn one and was far in excess over the actual rent that could be levied or derived by the zamindar from the cultivating tenants the rates fixed under Mr. Hurdis' settlement could not be adopted for purposes of assessment as between the zamindar and his ryots as the rates were considered rather high and oppressive by the ryots. So even though the zamindar has had to pay and has been paying even now the said heavy sum of Rs. 16,785-2-3 by way of peish kist to the Government, the zamindar has been levying and collecting from the ryots at a rate considerably lower than that fixed by Mr. Hurdis. So from about the beginning of the 19th century the pattas issued to the ryots would contain two columns one showing the legal rent as per the Faisal rate as fixed by Mr. Hurdis and the other rebate from the Faisal rate in accordance with a definite and fixed regulated general scheme of remission under the name of 'Munas' or general remission. The balance derived by deducting the said 'Munasu' from the faisal rent has alone been all along treated as "rent" to be recovered from the tenant and is being collected by way of rent. The prevailing rates at which the rent is being collected has been accepted not only by the ryots but also by civil and revenue courts as being quite fair, equitable and reasonable and, if I may be permitted to say so, the rates prevalent in this zamindari are more favourable to the ryot than in several other zamindaris in this district.
- 7. Question No. 1—Rates of rent.—The Zamindari consists of about nine villages but from one of them known as Pachalanaickenpatti, the Zamindar is not deriving or collecting any rent though he has been paying peish kist therefor also, the melvaram in respect of the lands of that village have been in ancient times assigned or settled as an endowment in support of the Perumal temple situate in Old Ayakudi. There is no "Warapat" lands in this Zamindari and a fixed cash rent alone is being collected from immemorial times. No customary levy or cess is being collected or has ever been collected in the Zamindari. The only thing that is collected with the true rent is the 'land cess' imposed by Act XIV of 1920, section 80. The Zamindar pays to the Government in addition to the peish kist of Rupees 16,785-2-3 about Rs. 3,325 by way of cesses payable under the said Act.
 - 8. The lands in this Estate have been classified into three kinds:—
 (a) Wet, (b) Dry or punja, and (c) Garden.

The lands falling under each of these categories have also been further classified into "Thatams" for purposes of assessment according to the quality of the soil and the facility for irrigation.

The wet lands have been classified into as many as 12 "therams" and the dry into 9 therams and garden into about 9 therams. The said 'theram' classification was one made by Mr. Hurdis himself during his survey and settlement in or about 1801–02. But the

rates as fixed by Mr. Hurdis in respect of each tharam of land is not as such being collected but as has been already stated above, a rebate according to a definite regulated fixed scale has been made under the name of 'munasu' and rent is being collected only after deducting the 'munasu'. A detailed statement containing particulars of several classifications of land and of the extent under each of such classification with other general particulars are furnished in a tabular form in the accompanying enclosure marked Exhibit I.

9. Question No. 3—Irrigation facilities.—In two out of the nine villages, viz., Pottampatti and Pachalanaickenpatti there is no wet land or wet cultivation. The total extent of wet lands in the remaining seven villages is about 6,276 kulis. Of this total wet extent, the major portion, viz., about 4,804 kulis lie in the main village of Ayakudi.

These wet lands in the Ayakudi village are served by two big tanks known as Periyakulam and Pappakulam and eight small tanks and two streams known as Pappan vaikal and Periya vaikal. These two streams branch off from the river Varada at the foot of the lower Palni hills (within the limits of this zamindar) near what is known as the Sakkaliyan anicut and these streams not only irrigate some Zamindari lands on both sides thereof but form the main feeder-channel to the tanks situate in the Ayakudi village.

The wet extent in the next important village, viz., Amarapoondi village is 667 kulis and these lands are irrigated by two big tanks. The total wet extent in the remaining four villages is only about 805 kulis and these are served by small hill streams.

All the said tanks and the irrigation sources are now in good condition and are being properly maintained. The Zamindar has been making repairs to the said tanks and irrigation sources from time to time.

One thing requires special mention here which has been causing since 1933 an appreciable diminution in the supply of water to the two channels known as Pappan vaikal and Periya vaikal which form the chief feeders of the tanks of the Zamindari.

At the place known as Chakkaliyan anicut, the water arising from the zamin hills and flowing by the river Varada (which also runs through the Zamindari) is from immemorial times, divided off by means of an irrigation work consisting of two head sluices known as Anjukanpali and Meenparaipali so as to divert only three-fifths of the water into the Zamindari and draw off two-fifths for irrigating certain Government lands and feeding the Ayan Vyapuri tank in the Palni town. Owing to unprecedented heavy floods in the Varada river in 1933—1935 the said anicut and the dividing dams have been partly washed off and considerably damaged. As a result thereof since then, a larger volume of water than the two-fifth share as originally fixed is drawn off along the course leading to the ayan villages and the supply available for flow into the two Zamin channels, Pappan vaikal and Periya vaikal, have been materially diminished so as to considerably prejudice the interests of the Zamin ryots. The said matter was taken to the notice of the Revenue officials including the Collector of Madura as well as to the heads of Engineering Department. They have been also personally interviewed and requested to take immediate steps for repairing the breaches and effecting the necessary repairs so as to restore the anicut and the dams to their proper original condition. The said irrigation work being one in the nature of a "contributory work" as it serves both the Zamindari and the ayan lands in the fixed ratio of 3: 2, the repair work has to be undertaken only by the Government, taking from the zamindar a money contribution to an extent of three-fiths of the actual expenditure. Though the zamindar's representations were favourably viewed with sympathy and though the Assistant Engineer and the Overseer have long ago come and inspected the spct and taken notes of the work to be done, still the work has not been taken on hand for reasons not yet known to the proprietor and the zamindari ryots are suffering from lack of the necessary customary supply of water by reason of the delay in executing the repairs. The proprietor and the ryots are now contemplating the filing of a suit against the Government for an order of court directing the Government to execute the repairs without further delay and to make good the loss the zamindari has suffered till now.

- 10. Question No. 4.—After the present zamindar succeeded to the present zamindari in the year 1926, he has not assigned any waste land for cultivation. But from the invalid accounts maintained during the time of his predecessor by the latter's lessee who was then in the possession of the zamindari, it appears that about 580 kulis of land—some of which were ordinary waste lands and some were lands lying within the waterspread of some tanks—have been assigned away by the said lessee Mr. Venkatakrishna Ayyar. Details thereof are given in the tabular statement Nos. 3 and 4.
 - 11. Question No. 5.—Vide accompanying enclosure.
 - 12. Question No. 6.—Vide enclosure Ex.

- 13. Question No. 7.—Vide enclosure.
- 14. Question No. 8.—Vide enclosure.
- 15. The Ayakudi Zamindari has certain hills and forests within its limits. Since the forest has never been surveyed or measured it is not possible to give its actual extent. After the present holder came into possession of the zamindari, he has, with a view to prevent denudation of the forest, been issuing proclamations to his ryots from time to time that certain specified areas during particular periods should not be entered into for the purpose of gathering fuel, cutting timber, etc. There are some timber trees in certain portions of the hill forest and a good part of the forest is covered only with trees fit for fuel only. There are further fruit bearing trees such as tamarind, galnut, mango, etc., all over hills. Large portions of the hills contain mud bushy hill growth fit for practically nothing. There is a fixed rate adopted in the Zamindari for issuing licences to people in the zamindari for grazing the cattle, for cutting fuel and for gathering bamboos for building purposes. A detailed statement in respect thereof is submitted as enclosure in statement No. 9.
- 16. The zamindari has never been surveyed hitherto under the Survey Act. No such survey is necessary in existing circumstances and as the heavy cost that has to be incurred for surveying the zamindari will far outweigh the small benefit that may be deemed by its having surveyed.
- 17. The holder of the zamindari holds certain lands in his own right, the same baving been inherited by him from his father and maternal grandfather. They have been held by him and his family long before he became a zamindar in his own private individual capacity and they are mostly under his direct cultivation. In that sense only he has about 100 kulis of 'private land' as distinguished from the lands he holds qua zamindar. But the said lands were all ryoti lands held on patta by his predecessor-in-title and now by himself and they cannot be deemed as 'private land' within the meaning of section 3 of the Madras Estates Land Act. In fact it does not appear that there were any old 'private or pannai lands' held by the previous zamindars. Such 'old pannai' as might have existed prior to 1876 have been possibly alienated away by the previous owners.

			A		4	OEDITORD 1	108, I AMD 1.	ı						
Serial number and name of village.	Wet, garden or dry.	Rate per kuli includ- ing munas	of rent.	If waram the share of produce.	Wheth sates fi and the prior his	er xed Quality of eir soil. story.	Source of irrigation.	Crops usually raised,	Number of pattadars.	under-tenants.	cultivation by under-tenants.		rs.	.258
(1)	(2)	or mappu. (3)	(4)	(5)	(6)	(7)	(8)	(9)	(10)	(11)	(12) Kuli.	(18) Grain,	rs.	
i Ayakudi	Wet	Panams.	KULI. 250 8 0 285 5 0 200 8 0 50 5 0 210 5 2 150 0 0 35 8 0 1,711 0 0 1,719 1 0	Nil.	Vide Letter.	Red, Black, Gravel, Sand and Kachal.	Channels and Tanks	Paddy, wan pair, ragi, blackgram, kumboo, gingelly, ground- nut and cholam.	1,493	79	829 3	0·22 Sala- gais.	205	
	Punja	25 30 50 1 2 2 3 4 5 6	150 8 0 15 0 0 25 0 0 1,341 6 1 125 7 3 25 0 0 7,596 8 0 558 0 0 650 0 0 450 0 0					Wan pair or kodikal, cotton, cholam, ragi, beans, ground-nut, horsegram, blackgram, redgram, pulses and chillies.		•				ESTATES L'AND
2 Amarapundi	Wet	7½ 9 10	125 0 0 34 7 2 6 12 2 11 11 1 519 9 0	Nil.	••	Do.	Tanks	Paddy	304	15	430 0 1	••	227	ACT
-	Punja Garden.	12 <u>1</u> 1 <u>2</u> 70 2 3 4 5 7 9	98 4 2 1,058 0 0 28 4 2 1,518 7 1 237 11 1 1,196 10 0 1,669 7 2 149 2 2 672 10 0					Cotton, cholam, ragi, kumboo, groundnut, gingelley, horsegram, black and greengram other pulses and chillies.					,	COMMITTEE
3 Melakottai	Wet Punja		120 6 8 5 0 0 1,225 2 0 199 1 3 336 0 0 810 8 0 127 12 0	••	••	Red, black gravel and kachal,	Odai and well.	Paddy, cholam, ragi, blackgram, gingelly, greengram, cotton, tobacco, redgram, horsegram, ground- nut, chillies, other pulses and cotton.	98	36	684 1 2	••	145	[Дуан
	Garden.	1 2 2 3 4 4 1 5 7 8 6	90 10 0 140 11 3 5 11 2 113 13 9 171 15 1 8 8 0 6 8 0 4 0 0 0 12 0					Posterior constitution of						[Ayakudi Zamin

-	Wet	124 50 115 22 21 24 23 3 1,2	1 9 8 8 83 3 71 14 29 8 27 3 279 11 867 7	1 3 0 3 1 3 2 2 0	••	••	Red, black, gravel and kachal.	Odai and well.	Paddy, onions, wan pair or kodikal. Cholam, ragi, black- gram, kumboo, red- gram, horsegram, groundnut, chillies, cotton and tobacco.	200	15	262	4	1	••	191	Ayakudi Zamin]
•	Garden. Wet Punja	16 10 3 1,4 5 7 2	101 2 55 7 135 6	1 0 1 0	••	••	Do.	Do.	Paddy, cholam, ragi, blackgram, kumboo, tobacco, redgram, horsegram, ground- nut, chillies, cotton and kothamalli.	136	10	99	9	8		195	LANDHOLDERS'
<u>.</u> .	Garden. Dry Garden.	3 1,1 4 5 1 5 6 2 7 12	28 6 110 8 149 0 73 4 105 1 2 8 225 14 51 6 15 0	0 2 1 1 1 2 1 3 3		••			Cholam, ragi, kumboo, blackgram, horse- gram, redgram, black and greengram, gin- gelly, groundnut, cotton, tobacco and kothamalli.	138	11	106	2	1		156	ERS' STATEMENTS-
	Wet	16 10 7 6 5 5 3 2,4	13 2 6 7 9 4 20 0 4 0	1 0 3 0	• • · · · · · · ·	••		••	Paddy, ragi, chillies, cotton and cholam. Ragi, kumboo, black-gram, redgram, gingelly, groundnut, tobacco and kotha-	202	9	89	8	3	••	78	-PART
•	Wet Dry Garden.	10	23 12 46 4 7 4 82 7	1	••		••	Channel	malli. Wheat, garlic, coffee, mustard, paddy, car- damom and plain- tains.	327	4	214	3	1	••	285	Ш

.

QUESTION No. 2.

Name of vill		Oustomary levice- collecte	If any d.
(1) Neitle Ot Alti	ago.	Description.	Amount.
Ayakudi Amarapoondi Melakottai Erramanickanpa Kanakampatti Pottampatti Kombaipatti Kounji Inam Pachalnaic	• •	Nil.	Nil.

QUESTION No. 3.

	Name of tank or o	ther water sourc	6	Condition of tank or		Extent of			
Number and name of village.		Ayaout.	Assessment under the ayacut.	other water source.	spent on repairs within the last ten years.	the tank bed sesigned.	Remarks.		
(1)	(2)	(3)	(4)	(5)	(6)	(7)	(8)		
		KULIE,	RS, A. P.		RS. A. P.	KULIs.			
l Ayakudi,	Periya vaikkal	665- 0-8	1,841 11 8	Good condi- tion.	248 9 0	••			
	Periyakulam	1,372- 5-8	3,041 4 2	Do.	1,610 5 2	114-4-1			
	Pappanyaikkal	832- 8-8	1.928 0 5	$\overline{\mathbf{D}}_{0}$.	638 6 8				
	Pappankulam	55 9–11– 0	1,183 4 7	Do.	477 2 9	65-0-0	Tank bed		
	Veerakulam	279- 1-2	180 12 9	Do.	1,197 12 9	10-5-2	assigned after		
	Umaikumaru Servai- karankulam.	73- 14-0	146 4 8	Do.	5 9 0	••	1908 and		
	Kumaranaickankulam	170- 3-1	200 13 2	Do.	15 8 0		before I took		
	Devanalckankulam	194- 2-3	805 3 1	$\mathbf{D_0}$	20 14 0	60-0-0	charge of		
	Sodappanaickankuttai.	47-14-2	105 15 8	Do.	48 10 3		this estate.		
	Sengulam	18-14-0		Do.	-10 10 0	··6-0-0			
	Ponnapuramkulam	29-11-1	30 5 1 61 8 8	Do.	• • • • • • • • • • • • • • • • • • • •				
	Mappillainaickankulam.	100-0-0	212 1 11	Do.	25 10 6	::			
2 Amara-	Karisalkulam	453-4-17	1,219 9 6	Do.	1,294 0 11	•••			
poondi.	Sengulam	200-0-0 J	- -	_ 34	,	- •			

QUESTION No. 4.

			W 8	STO INTIGE BRANCE	ted stuce tans	•			
Number and name of village,	Year.		7et.	Di	ту.	Ga	rden.	Remarks.	
(1)	(2)	Rate, Exte (2) (3) (4)		Bate. (5)	Extent. (6)	Rate. Extent. (7) (8)		(9)	
Vadakounji	1918 and 1919.		••	2 paname.	ACS. 334°14		••	Before I assumed charge of this estate.	

QUESTION No. 5.

who holds in ng different if any, the son and the dari. (This
and garden) reon, sorna- ses and the the village.
the transfer
muchilikas, and how rt.
y vasuldars orthly.
balance for
er with the faeli and ne receipt
ceived with
nt headings
led in each his register assessment) he estate.
ant and the
ed, on issue
of their
led his ass he ant

Yasli.	Demand.	Collection.	Remission.	Balance,	Of the balan	nce amount in c	olumn (5)	Amount column (5)	Total balance add
/15	/9 \	/95		·	Amount suit filed.	Collection.	Balance.	minus column (6).	column (8) and column (9).
(1)	(2)	(3)	(4)	(5) AYAKUDI V	(6) TLLAGE.	(7)	(8)	(9)	(10)
1337 1338 1339 1340 1341 1342 1343 1344 1345	R8. A. P. 19,520 8 1 19,537 4 10 19,580 15 11 19,591 6 9 19,580 6 4 10,632 6 4 10,632 8 2 19,727 3 0 19,983 15 9	RS. A. P. 16,550 12 6 17,330 8 3 17,366 14 7 17,363 4 8 17,789 5 3 17,444 0 11 16,943 6 1 16,381 10 10 14,210 10 9	RS. A. P. 18 8 0 74 1 8 94 0 8 184 3 8 184 3 8 194 9 6 194 9 6 194 9 6 194 9 6	R8. A. P. 2,951 3 7 2,132444 11 2,120 1 2 2,043 14 5 2,077 9 7 2,013 6 3 2,607 8 7 3,150 14 8 5,578 11 6	926 13 1 771 11 9 951 8 6 280 9 8	Bs. A. P. 1,548 14 1 775 0 7 777 8 5 957 7 4 502 1 5 291 4 5 176 5 6 155 5 10 24 11 5	R8. A. P. 1,053 6 6 598 3 11 926 6 7 552 7 5 635 8 8 595 6 3 796 2 8 255 14 3	RS. A. P. 348 15 0 759 6 5 416 3 4 8 1,517 9 6 717 10 6 1,241 10 6 1,656 0 1 2,870 5	Rs. A. P. 1,402 5 6 1,357 10 4 1,342 8 9 1,086 6 1 1,517 9 5 1,353 3 2 1,337 0 9 2,452 2 9 8,126 3 6 5,578 11 3
1387 1338 1339 1340 1841 1342 1343 1344 1345 1346	5,689 10 7 5,802 7 3 5,734 15 2 5,944 11 10 5,708 0 11 5,717 13 5 5,743 12 10 5,709 4 6 5,682 0 11 5,688 5 8	5,011 14 4 5,294 12 8 5,127 1 1 4,597 1 4 4,330 4 2 4,486 1 11 4,646 2 6 4,538 6 7 4,493 13 9 8,684 11 11	63 2 0 98 10 10 98 10 10 98 10 10 98 10 10 127 3 2 127 3 2 98 10 10 98 10 10 98 10 10	1,072 3 1 1,089 8 4 1,904 14 11	DI VILLAGE, 521 18 3 258 15 2 427 12 10 1,018 7 1 812 18 8 604 7 6 722 11 6 624 10 2 222 8 6 TAI VILLAGE,	187 2 3 427 13 0 499 9 8 145 6 4 87 15 11 73 13 7 73 0 9	873 0 9 774 13 9 590 9 11 648 13 11 545 9 5 222 8 6	72 13 0 150 1 0 81 6 5 230 8 7 440 0 10 247 11 8 447 8 11 866 15 10 1,904 14 11	407 8 0 150 1 0 81 6 5 1,103 9 4 1,241 2 9 1,030 10 9 896 9 7 893 2 4 1,089 8 4 1,904 14 11
1887 1838 1840 1841 1342 1343 1344 1345 1346	1,743 9 10 1,743 9 10 1,747 15 2 1,759 2 8 1,759 2 0 1,759 2 0 1,759 14 0 1,728 10 11 1,713 5 0 1,720 7 2	1,730 8 4 1,671 2 7 1,734 10 9 1,614 4 2 1,686 5 0 1,678 7 1,696 4 7 1,696 8 7 1,690 8 7 1,450 13	15 6 0 15 6 0 15 6 0 15 6 0 15 6 0 15 6 0	73 1 6 72 7 3 13 4 5 129 8 6 67 7 10 65 15 8 18 3 5 16 0 4 254 3 11 RRAMANAICK	89 4 6 109 15 10 	40 0 0	::	33 2 9 19 8 8 57 7 10 65 15 8 18 3 8 16 0 4 7 6 5 254 3 11	13 1 6 33 2 9 13 4 6 129 8 6 57 7 1 0 65 16 8 18 3 5 16 0 4 7 6 5 254 8 11
1337 1338 1339 1840 1341 1342 1343 1344 1345	2,722 S 2 2,777 7 11 2,784 8 7 2,774 8 7 2,768 0 2 2,767 5 3 2,767 15 11 2,759 3 1 2,759 8 5	2,322 1 5 2,320 2 2 2,378 1 8 2,277 7 0 2,298 11 1 2,367 2 9 2,331 6 7 2,138 4 0 2,124 15 4 1,848 2 2	112 0 0 112 0 0	400 1 9 346 5 9 294 6 11 386 1 7 357 5 1 288 2 6 323 14 8 517 11 11 522 3 9 799 6 3	185 8 9 207 10 5 284 11 10 327 9 9 266 8 10 60 12 6 225 11 5 278 7 7160 2 6	9 7 6 83 14 8 62 1 8 90 0 3 10 0 0	126 1 3 173 11 9 222 10 7 237 9 6 256 8 10 60 12 6 225 11 5 278 7 7 160 2 6	264 9 0 137 11 4 9 11 1 57 7 10 90 12 227 6 0 98 8 3 239 4 3 362 1 3 799 6 3	390 10 \$ 311 7 1 232 5 8 295 1 4 347 1 288 2 6 323 14 8 517 11 11 522 3 9 789 6 3
1337 1338 1339 1340 1341 1342 1343 1344 1345	1,524 7 4 1,526 6 9 1,530 4 10 1,530 5 1 1,530 5 1 1,530 5 2 1,530 5 4 1,528 5 6 1,528 5 4	1,402 12 3 1,362 3 4 1,360 4 9 1,330 2 9 1,304 12 0 1,374 0 11 1,385 13 6 1,365 3 2 1,384 15 3 1,325 9 11	54 0 0 76 3 0 76 3 0 76 3 0 121 9 1 81 7 9 87 5 1 121 9 1 121 9 1	67 11 1 88 0 5 93 13 6 104 15 1 104 0 74 12 5 54 2 7 4 21 13 2 81 2 4	33 8 6 43 6 9 50 13 9 60 14 0 30 13 .7 30 9 6	1 6 2 21 6 2 14 9 2 23 9 3 21 5 2 18 6 2 0 14 2 	\$2 2 4 22 0 7 36 4 7 46 4 9 15 3 10 31 4 8 29 15 5 29 11 4	34 2 7 44 15 9 35 1 1 67 7 7 23 5 0 12 15 2 81 2 4	66 4 11 66 10 3 79 4 4 81 5 10 82 10 10 61 6 3 53 4 5 42 10 11 21 13 2 81 2 4
1937 1338 1339 1340 1341 1342 1342 1344 1344 1346	1,401 8 4 1,446 12 11 1,451 1 9 1,451 12 6 1,451 10 4 1,451 10 1 1,451 10 1 1,452 6 1,452 6 1,452 6 5	1,341 14 2 1,352 12 4 1,358 7 10 1,358 7 10 1,310 8 2 1,281 10 10 1,284 6 5 1,281 15 1 1,243 12 0	12 4 0 9 12 0 9 12 0 12 12 0 12 12 0 12 12 0 12 12 0 12 12 0 12 12 0	47 6 2 84 4 7 82 13 10 118 8 8 128 6 2 139 15 11 157 13 3 157 6 7 157 11 4 195 14 6	25 6 11 70 2 10 49 15 1 96 10 1 97 2 1 89 5 6 82 13 8 84 7 10 30 8 2	46 14 10 43 14 6 50 10 10 8 15 3 8 15 3	25 6 11 70 2 10 49 15 1 49 11 3 53 3 7 38 10 8 73 14 5 75 8 7 25 4 11	21 15 3 14 1 9 32 14 9 21 14 7 31 4 15 50 10 5 74 15 7 72 14 7 127 3 2 195 14 5	47 6 2 84 4 7 82 13 10 71 9 10 84 7 8 89 5 1 148 14 0 148 7 4 152 8 1 195 14 5
1337 1338 1339 1340 1341 1342 1343 1344 1345	1,707 13 5 1,700 7 9 1,704 13 7 1,712 8 1 1,720 14 9 1,721 5 8 1,721 5 8 1,718 5 0 1,720 13 10	1,616 6 0 1,554 4 10 1,607 2 10 1,576 3 6 1,564 2 1 1,586 6 11 1,594 6 4 1,598 3 6 1,622 9 8	7 0 0 12 0 0	91 7 5 139 2 11 85 10 9 124 4 7 144 12 8 183 1 11 122 14 4 111 14 8 108 1 6 186 4 7	46 7 9 85 611 75 1 0 114 1 10 94 5 1 144 12 2 83 5 9 79 0 11 8 0 11	11 15 9 24 8 8 42 15 6 30 14 4 27 7 2 12 0 10 5 11 1	46 7 9 73 7 2 50 8 4 71 2 4 63 6 9 117 6 0 71. 4 11 73 5 10 8 0 11	44 15 8 53 12 0 10 9 9 10 2 9 50 7 38 5 9 39 8 7 9 105 0 7 186 4 7	91 7 5 127 3 2 61 2 1 81 5 1 113 14 9 110 13 6 106 3 7 108 1 6 186 4 7
1337 1338 1339 1340 1341 1342 1343 1344 1345	1,758 15 3 1,646 15 1 1,670 11 3 1,650 12 8 1,793 3 11 1,944 0 3 1,956 15 5	1,566 11 7 1,549 8 4 1,540 14 6 1,560 15 9 1,534 2 6 1,703 12 13 1,746 14 4 1,742 13 9	 	192 3 8 97 6 9 129 12 9 90 7 0 116 10 2 51 7 1 132 7 8 197 1 11 188 6 1 545 1 8	ANGI VILLAG 70 4 5 50 9 1 60 15 5 44 13 9 9 13 11 44 13 9 29 14 4 20 0 5	15 10 7 43 13 8 60 15 5 44 18 9 9 13 9 15 11 1 5 13 4	54 9 10 6 11 5 0 0 2 29 2 8 24 1 0 20 0 5	121 15 3 46 13 8 68 13 4 90 7 0 71 12 5 41 9 2 87 9 11 167 5 8 645 1 8	176 9 1 53 9 1 68 13 4 90 7 0 71 12 7 116 12 7 180 6 1 545 1 8
1337 1338 1339 1340 1341 1342 1343 1344 1344 1344	655 6 6 655 6 6 655 6 6 656 6 6 656 6 6 655 6 6 655 6 6	618 2 0 618 6 6 618 3 1 617 0 10 606 13 9 611 8 5 582 10 11 600 2 11 567 3 2	36 7 3 3 3 3	0 13 0 8 9 0 12 2 1 14 5 12 1 6 7 2 3 3 30 8 10 36 4 4 18 12 4 51 12 1	10 11 8 24 9 9 13 0 2	VILLAGE,	10 11 8 24 9 9 18 0 2	i 6 3 5 15 1 23 4 2	0 13 3 0 8 9 0 12 2 1 14 5 1 5 2 8 30 8 10 30 4 4 18 12 0

QUESTION No. 8.

		-	Rates.			
Berial number and name of agraharam, inam or mokhasa.	Wet		Dry.	Garden,	If waram,	Remarks.
(1)		xtent, Rate. (3) (4)	Extent.	Rate. Extent. (6) (7)	produce. (8)	(9)
1 Insm Pachalnaickanpatti		PARAM. 3 81 4 5 7	189 2 2 10 8 0 63 14 0 158 18 1 26 5 0	PARAM. KULIS. 3 92 8 1 4 8 8 2 5 8 2 0 7 4 5 3 10 2 12 1	·	Endowed to Perumal Temple at Old Aya- kudi in the year
2 Cowle in Ayakudi	••	10	58 4 8 644 0 0	:: :: ⁾	••	(1864). Grauted by the pre- vious samindar in the year (1889).
Serial number and name of agrahagam, inam or		et.	Rates.	Garden.	If waram	Dominutes
mokhasa.	Rate per		Dry.		produce,	Remarks,
(1)	acre. (2)		icre. (4) (5)	(6) (7)	(8)	(0)
1 Ayakudi—(minor inams, R. & T.D. account, brahmadayam, devadayam and service inams)? 2 Amarapoondi— (do.) 3 Melakottai— (do.) 4 Erramanaickanpatti—(do.) 5 Kanakampatti— (do.)	#8. A. P. 4 0 0 0 0 0 0 0 0 0 0 0 0 0 0 0 0 0 0	268·32 { 3 4 22·60 } 1 1 0 0	0 0 188·4 0 0 188·4 2 0 170·10 8 0 71·8 8 0 71·8 0 0 114·1 8 0 43·7 8 0 57·4	8) 9) 8 4 }		Directly under the con- trol of the Govern- ment,
6 Pottampatti— (do.) 7 Kombaipatti 8 Inam Pachalnaickanpatti	::	{ī ∷ 1	8 0 57.42 2 0 57.42 2 0 34.65	; }		

QUESTION No. 9.

		•								
Number and name of village,	Extent of	forest.		Bates of fo	rest fees.		System of collecting forest fees.			
Mannet wint neutle fit Africke.	Reserved.	Un-	Grazing.	Fuel.	Manure	Other	concering lorest rees.			
(1)	(2)	reserved. (3)	(4)	(4) (5)		leaves, materials, (4) (5) (6) (7)				(8)
	KULIS.	KULIS.		RS. A. P.	RS. A. P.	ES. A. P.				
Vadakounji	5,000 0	35,900 0	NII.	0 0 1 0 0 2 0 0 4 0 0 6 Per head load,	0 1 0 Per bundle.	2 0 0 0 0 0 0 0 1 0 0 0 0 0 0 0 0 0 0 0	By issue of permits and licences.			

QUESTION No. 10.

		Exte	nt of privat	e ands.			
Namber.	Name of the village.	Wet.	Dry.	Garden.	Whether old or of recent origin.	Nature of acquisition.	Remarks.
(1)	(2)	(8)	(4)	(5)	(6)	(7)	(8)
	•	There is a	no ancient '		" within the meaning of the state Land Act.	te term as defined	

QUESTION No. 11.

Mame o	I GOO MA	mingeri.		Mueroer surv	Aor*	Toomer Po-				
	(1)				(8)					
Ayaku di		••	 	Unsurveyed	••	••	••	••	6-6	
									[Illegible], Zaminda	u.

Memorandum by the Zamindar, Attangaral, Tinnevelly district, dated 26th March 1938-

- 1. Cash rent is in vogue in this zamin from time immemorial and the rates of rent has been in existence from the time of settlement. The wet lands are charged with the rates specified only if they have been cultivated with such crops. (Vide statement No. 1 enclosed.)
- 2. No other levies are made other than the rent except patta fee, at one anna per patta, which is being charged to cover the printing charges from a very long time.
 - 3. Vide statement No. 2 enclosed.
 - 4. 9 acres, 44 cents.
 - 5. Vide statement No. 3 enclosed.
 - 6. Vide statement No. 4 enclosed.
 - 7. Vide statement No. 5 enclosed.
 - 8. Vide statement No. 6 enclosed.
 - 9. Vide statement No. 7 enclosed.
 - 10. Vide statement No. 8 enclosed.

C------

11. Estate has not been surveyed. Paimash number is in vogue.

General.

This estate is an impartible one and is included as such in the schedule of Act II of 1904. The zamin has been in possession at the hands of my fore-fathers for over four centuries and I am the direct descendant.

- 2. I could not send the copy of the sannad, as the same was since traced out in a worn out condition. The sannad was granted to the then Zamindar, Peddanal Naicker, in March 22, 1803, and a copy of the same has been signed by him and is in the Secretariat's office. As regards historical events of the zamin, I enclose a vernacular copy from the records available.
- 3. I assumed charge of the zamin from my minority in 1935, and administering the estate peacefully without any suits.

No. 1.—Statement showing the rates of rent prevailing in villages in the estate of Attangarai,
Tinnevelly district.

Wet	(tanks).		Gard	en (Wells).	Velis).			Dry (manavari).				Whether r	ent is paid
Rat	e per acr	e. Tar	am and quali	ty of	Rate per	acre.	Taran	and quality	of	Rate 1	per acre.	in kind (or in cash.
	(1)		(2)		(3)			(4)		(5)	•	(6)
B8.	∆. 7₽.				BS.	A. P.		Seval,		Rø,	A. P.		
8	0 0	First qu Second	iality quality	••	2 1 1	4 8 2 2	Second Third	uality quality quality quality	••	Ò	15 0 14 0 13 1 11 2	In cash.	
								Pottal.					
							First q Second	uality l quality	• •	1	7 11 2 9		
								Veppal.					
							Second Third Fourth Fifth of Sixth of Sevent	quality i quality quality quality quality quality quality in quality in quality		1 1 1 1 1 1 1 1 1 0 1			
			e and number		aised on			the existing of rent been in and the	Date since which he existing rates of rent have been in force and their		er the was ed and when	Re	marks.
	Wei (7)	-	Gard (8)	-		Dry. (9)		prior his (1)		and h		C	12)
•	ddy sotton grop),	and (one	Cholam, ragi, tobacco, jala, sweet (two year).	oumbu,	vali, cotto gr then	on, all counds ai, gi	holam, varagu, grams, nut, ngelly, o, (one	From the	e time	Not en	nanced.	rent i	of wet, s charged if cultiva- are made.
•	•	п Q.Р.	. m—35	A									

No. 2.—Statement showing the number of tanks and their condition and extent of ayacut under them in the estate of Attangarai, Tinnevelly district.

Name of tank.	Name of village in which the tank is situated,	Present condition.	Ayacut area.	Extent assigned in tank bods.	amount spent for the improvement of tanks shown in column (1).	Remarks.		
(1)	(2)	(3)	(4)	(5)	(6)	(7)		
Peria kanmoi and Chinna kanmoi.	Attangarai kasba and Melakula- varpatti.	Good	A08. 286·30	Nil.	9,000	Sources through streams and rains.		

No. 3.—Statement showing the particulars of accounts kept for revenue administration in the estate of Attangarai, Tinnevelly district.

	•	
In the office.	In the village.	System of accounting.
(1)	(2)	(3)
1 Receipt chitta	1 Kist receipt books 2 Muchilika. 3 Adangal. 4 Inavali. 5 Vasool chitta. 6 Variyedu. 7 Erusalnama.	Old system of accounting is followed.

No. 4.—Statement showing the demand, collection and balance of rent (kist) from each village in the estate of Attangarai, Tinnevelly district.

a	Serial number and name of village.					Fas	II 18	44.			_		F	asii 1	345.		
Serial number and nau	ne of VIII	age.	T.	ema	nd.	Col	llect	ion.	1st J		e on	Dem	ınd.		Collect	lon.	
(1)				(2)			(3)			(4)		(5)		(6))	
			R8.	Δ.	P,	RS.	Δ.	P.	RS.	A.	P.	rs,	A.	P.	rs.	▲.	r.
1 Melkulavarpatti			2,337	7	4	2.131	8	2	205	15	2	2,752	6	3	1.984	15	5
2 Kurunarpatti	••	•••	1,544	13	î	1,520		2	23	14		1,544		ĭ	1,499	4	9
3 Kumarapuram	• •	• • •	560		6	556	13	5	4	2	ī	568	9	2	554	3	4
4 Karuthayapuram	• •	• •	791	5	7	781	15	ō	9	6	7	834	ĩ	8	771	2	9
5 Kallukunni	••	• •	481	5	9	428	3	3	53	2	6	481	5	9	448	8	7
6 Kottainatham	••	• •	682	10	7	568	5	11	114	4	8	652	11	7	584	2	3
7 R. Pappagudi .	••		3,992	9	1	3,496	9	11	495	15	2	4,005	8	3	3,207	15	2
8 P. Authipatti		• •	710	15	9	324	13	8	386	2	1	710	15	9	269	0	1
	Total	••	11,102	2	8	9,809	3	6	1,292	15	2	11,550	7	6	9,319	4	4
0.11			F	sli]	1345.				Fas	li 1 3	46.				Arrear end	of	
Serial number and na	me of Vi	liage.			e on uary 8.	D	ema	nd,	Colle	ctio	<u> </u>	Bajar Ist Ja 19	เกเเล่ย		fasii 1: it stoc lat Jan 193	id or	1
				(7)		(8)			(9)		(1	0)		(11	()	
			28.	٨.	P.	, BS.	Α,	P,	RS.	. Д.	P.	RS.	▲.	P,	RS.	. 🔺,	P.
1 Melkulavarpatti			767	6	10	3,600	10	3	3,029	3	2	571	7	1	618	3	9
2 Kurunarpatti			45	8	4	1.552			1,465		10	86	12	3	42	12	9
			- .	_	10	568	8	1	539	4	3	29	3	10	31	10	Ō
			14	Ð	10												2
3 Kumarapuram 4 Karuthayapuram	••	• •	14 62			833	12	7	730	7	11	103	4	8	18	8	
3 Kumarapuram 4 Karuthayapuram 5 Kallukunni				14	11		12 5		730 4 57			103 23	_	8	18 69	8 6	10
3 Kumarapuram 4 Karuthayapuram 5 Kallukunni 6 Kottainatham	••	• •	62 32 68	14	11	833	5	9	457 605	0	0	23 47	4 15 9	9	69 53	6	
3 Kumarapuram 4 Karuthayapuram 5 Kallukunni 6 Kottainatham 7 R. Pappagudi		• •	62 32 68 797	14 13 9	11 2 4 1	833 481 652 4,005	5 10 8	9 1 3	457 605 2,643	6 0	0 7 4	23 47 1,362	4 15 9	9 6 11	69 53 2,612	6 1 11	10 1 1
3 Kumarapuram 4 Karuthayapuram 5 Kallukunni 6 Kottainatham	•••	•••	62 32 68	14 13 9	11 2 4 1	833 481 6 52	5 10 8	9 1 3	457 605	6 0	0 7 4	23 47	4 15 9	9	69 53	6 1 11	10 1

Attangarai Zamin]

Statement showing the number of under-tenants and the amount realized by the pattadars by subletting their lands in the estate of Attangarai, Tinnevelly district.

				Wet (te	anks).	Garden (wells).	Dry (manavari).		
Number and nam village.	f	(0)	/9)	Number and nature of crops raised. (4)	Amount realized per acre by the pattadar by subletting.	Number and nature of crops raised. (6)	Amount realized per acre by the pattadar by subletting.	Number and nature of crops raised. (8)	Amount realized per acre by the pattadar by subletting.	
1 Melkulavarpatti 2 Kuruvarpatti 3 Kumarapuram 4 Karuthayapuram 5 Kallukumi 6 Kottainatham 7 R. Pappagudi 8 P. Authipatti		630 259 86 70 99 97 487 38	60 16 5 5 10 10 50 5	Paddy and cotton. (One crop.)	Ranging from Ra. 20 to Rs. 30.	Cholam, cumbu, ragi, cotton, tobacco, brinjals, chillies, sweet roots, etc. (Two crops a year.)	Ranging from Bs. 25 to Rs. 40.	Cumbu, cholam, vali, vali, varagu, thenai, cotton, groundnut, all grams, gingelly, castor, etc. (One crop.)	Ranging from Rs. 5 to Rs. 15.	

Statement showing the rates of rent prevailing in respect of enfranchised whole or minor inam lands comprised in the village of Attangarai, Tinnevelly district.

Deva	layam (rate pe	r acre).	Brahmac	layam (rate	per acre).	Dharmad	layam (rate	per acre).	Service inams (rate per acre).			
Wet.	Garden.	Dry.	Wet.	Garden.	Dry.	Wet.	Garden.	Dry.	Wet.	Garden,	Dry.	
(1)	(2)	. (3)	(4)	(5)	(6)	(7)	(8)	(9)	(10)	(11)	(12)	
		R8. A. P.			BS. A. P.	,					BS, A. P.	
••	::	0 14 0 1 5 9	::	••	1 2 9	::		••	••	::	2 0 10 1 5 9 1 7 11	

Statement showing the extent of plains available for pasturation in the estate of Attangarai, Tinnevelly district.

			Grazin	g fees.	Other annual mean at			
Number and name of village.	Name of hills.	Extent.	Cattle.	Rate per head per annum.	Other sundry forest fees if any with details.	Remarks.		
(1)	(2)	(8)	(4)	(5)	(6)	(7)		
	·			RS. A. P.				
1 Attangarai zamin, cusba Molkulavar-	Plains	800	Bulls Sheep	0 4 0 7 1	LIOH SEIG OF LEASEROA			
patti. 2 Kottainatham	••	100	••)	etc.	ryots.		

Statement showing the extent of pannai lands (private lands) in the estate of Attangarai, Tinnevelly district.

Number and name of village.			Name of panna	l.	Wet,	Garden Extent.	Dry. Extent.	Assessed waste adjoining to pannal.	Whether old or recent origin and the nature of sequisition.
(1)			(2)		(8)	(4)	(5)	(6)	(7)
			*		AGE.	"AGS"	A06,	A05.	
i Meikulavarpatti 2 Kuruvarpatti 3 Kumarapuram 4 Karuthayapuram 5 Kallukuuni 6 Kottalnatham 7 B. Pappagudi 8 P. Authipatti			Aranmanai pannai Do, Do, Do, Do, Do, Do, Do, Do, Do,	**	55·18	2·80 1·53 8·44	\$27-60 197-30 8-25 59-03 103-03 340-40 121-41	254-00 277-90 40-39 167-84 182-27 33-88	Old.

ஆற்றங்கரை ஜடீந்தார் பெத்தண நாயகர் என்று பட்டபேர் விளங்கிய நாளது சுப்பிரமணிய பெத்தண நாயகர் முன்னேர்கள் நாளமுதல் பரம்பரையாய் அனுபவித்துவருகிற வெ ஜமீந்தாரியின் வரலாறு.

மஹுபநிதி குலோதயமனம் சக்கரவர்த்தியளாகிய மகா மண்டலீசுபர கண்டன சுகஷை மூறிஞி ம்கிமை பிரதாபன வாசவன் முதளாம் பூசுரற்பாவமன்னு பிரினத்தும் யின்னல்தீர் பொருட்டாய்ச் இர் ம்கமை பிரதாபன வாசவன முதனாம் பூசுரற்பாவமன்னு பிரினத்தும் யின்னல்தோ பொருட்டாய்ச் இர் பெரும் பர்ற்றி சிறந்திடும் வேந்தன் காற்ற வீரிய னென்க, கனம் பெரு நாமம் சாற்றியேவு எல்ரு நதா ஞெரு குடைக்கீழ் ஆண்டவன் முதலாய னெகபர்பகுட வரதன் சேல்லாம் யிந்த ராச்சியபாரம் செலுத்தி அருளாநின்றபின் ராஜாதி ராஜன் ராஜ பரமேஸ்வரன் ராஜகம்பீரன் ராஜமார்த்தாண்டன் ஆயக்கிரைக்கீபன் ஆதிதளவிபாடன் அந்தம்பிரகண்டனதரியவரகுடோமிருது பாசிதன் சருவற ரக்ஷகன் சங்கிருமக் காலாகலப் பிரதாயன அஷ்டலக்ஷமி பிரதாயன தேசராஜர்கள் பரவுரற்றின் சிம்மாசணுதி பதியென மகா ராஜ ராஜபூஜித ராஜமானிய ராஜம் ராமதேவராயர் ஸ்ரீ ரெங்கராயர் கிருஷ்ணராயர் இவர்கள் யிந்தப்பிதிவிராஜ்யம் பரிபாலனம் பண்ணியருளும்படிக்கு ராய்வேலூர் சமஸ்தான திருல் ராஸ்ரீகம் செலுக்குகின்றதுமேய் பரிபாலனம் பண்ணியருளும்படிக்கு ராய்வேலூர் சமஸ்தான திருல் இவர்கள் மிந்தப்பிடுவிராஜ்யம் பரிபாலனம் பண்ணியருளும்படிக்கு ராய்வேலூர் சமஸ்தான இல் ராஜரீகம் செலுத்துக்னற்றாள்யில் ஸ்ரீமன் நாராயண வரப்பிரசாத்திரைவேயும் சக்கதேவி கிருபா கடாக்ஷத்தினுலேயும் சில்லவார்கம்பளமென்று குலதர்மமாகிய பேர் விளங்காநின்ற எங்கள் முன் குறாக்களில் பெரியண் நாயக நிறவர் சாலிவாகன சகாப்த்தம் 1289-க்கு கொல்லம் 542-ம் ஆண்டு மேற்படி ராயரவர்கள் சமஸ்தானத்தியச் சீவிதங்குப்பில் காத்திருந்து சேவுகம்பண்ணி ஒருகிற நாள்யில் மற்படி சமஸ்தானத்தியச் சீவிதங்குப்பில் காத்திருந்து சேவுகம்பண்ணி ஒருகிற நாள்யில் மற்படி சமஸ்தானம் முதல்மட்டில் காத்திருக்கிற சங்கிலித் தொடர் 1, மிண்டாகிரிடிப் பொம்மன் யென்றெருவன் இரண்டு காலிலும் தங்கத்தினுலே இழுப்புச் சங்கிலியும் இரண்டு துடையிலும் சாமத்தலே விருகம் சாமித்துறோகா வெண்டயமுக் கட்டித் தைரிய பருக்கிரமத்தில் முக்கிய கக்கியால் தனக்கு எதிரி ஒருவருமில் யென்று விருது பெத்திருந்ததும் அல்லாமல் அவன காத்திருக்கிற மெட்டுவாசலில் மேற்படியான்காலில் போட்டிருக்கிர கீழ்புர் சங்கிலியை குறுக்கெ போட்டிருப்பான். அதை ஒருவர் கடந்து அப்புறம் போகக்கூடாது. அப்படிக்கு போகவேனுமாகுல் மேற்படி சங்கிலிக்குள்ளே முனேந்து போகரேணும். மேற்படி சங்கிலிக்குள்ளே முனேந்து போகவேணும். அந்தச் சங்கிலிக்குள்ளே முனேந்து போகாமல் கடந்துபோகிறவர்களே வாதுகூறி பெட்டுக்கு வரச்சொல்லி வெட்டிப்போடும்படியாய் பதினெட்டு ஆயுதத்துக்கும் வல்லஞைகக் காத்திருந்தவனுக்கும் எங்கள் முன்னேர்களில் பெரிய நாயகருக்கும் ஆய்புதத்துக்கும் வல்லனுகக் காத்திருந்தவனுக்கும் எங்கள் முன்னோக்கில் பெரிய நாயகருக்கும் ஒன்றுக்கொன்று சபதம் வந்து மற்படியான காலில் போட்டிருந்த சங்கிலிக்குள்ளே மு'்லந்து போக வணும். அந்த சங்கிலிக்குள்ளே மு'லந்து போகாமல் கடந்து போகிறவர்களே வாதுசரி பெட்டுக்கு வரச்சொல்லி வெட்டிப்போடும்படியாய் பதினெட்டு ஆயுதத்துக்கும் வல்லனுகக் காத் திருந்தவனுக்கும் மெங்கள் முன்னேர்களில் பெரிய நாயக்கருக்கும் ஒன்றுக்கொன்று சபதம் வந்து போறுபடியான் காலில் பாட்டிருந்த சங்கிலிக்குள்ளே முன்றத்து போறதிவ்வேயென்று பெரியண் நாயகராகிறவர் சங்கிலியைக் கடந்து போனதினுலே இருவரும் வாதுகூறி ஒன்றுக்கொன்று யுத்தம் பண்ணி தைரியம் தெரியவேணுமென்கிற எண்ணத்தினுலே சமஸ்தானத்தில் ம-ள-ள-ஸ்ரீ மான்ய ராஜ ஸ்ரோயரவர்கள் சமஸ்தானத்தில் அறியச் செய்துகொண்டதற்கு இருவர் திராணியும் பார்க்க வேணுமென்றும் அந்தப்படிக்கு இருவரையும் யுத்தம்பண்ணச் சொல்லி பட்டா வரிசையில் வெட்டுக்கு விட்டதில் சங்கிலித்தடர் மீண்டா கீரீடி பொம்மனுகிறவன் கட்டியிருந்த விருதுகீனயும் மதியும் செய்விச்சு அந்த சங்கிலித்தடர் மீண்டா கீரீடி பொம்மனுகிறவன் கட்டியிருந்த விருதுகீனயும் ்டாட்டபடியஞ்சு அந்த சங்கிலித்துடர் மீண்டா கீரீடி பொம்மஞ்கிறவன் கட்டியிருந்த விருதுகளேயும் கொடுத்து ராமராயர் மிக விருது பெரியண நாயக்கரென்று பேருங் கட்டீன்யிட்டு உத்திர தெசத்தில் சுந்திரசிரி சார்பில் சிலது பூமியும் விட்டுக்கொடுத்து சில ஜனமும் சேவகமும் வைத்துக்கொள்ளச் சொல்லி உத்திரவானதில் அந்தப்படிக்கு சந்திரசிரி பூமியை அனுபவித்துக்கொண்டு சில ஜனமும் ்சவுகமும் வைத்து ராயரவர்கள் கருத்துரைப்படி சேவுகம் செய்துகொண்டிருந்த ராம ராயர் மிக விருது பெரியண நாயக்கர் பட்டம் வருஷம் 27 அப்பால் அவர் மகன பெரியண் நாயக்கராகிறவரும் அப்படி அபிமானமாக பிதாராஜித பூமியை ஆண்டனுபவித்துக்கொண்டும் சமஸ்தானத்தில் காத் அப்படி அப்பமானமாக பஞ்சாஜ்த பூயைை ஆண்டனுபவத்துக்கொண்டும் சம்வதானத்துல் காத திருக்கும் வரையில் ஷே ராயரவர்கள் வடக்்க கர்த்தாபேரில் சாமலேகமை செய்வதாய் எத்தனித்து போனபோது ஷெ பெரியண நாயக்கரும் தன் ஜானக்குமுக் நடனே கூடபோய் ராயரவர்கள் அபிமானம் வரும்படியாய் கர்த்தாவை கைத்தளத்தை வெட்டிச் செயங்கொண்ட்டுன் பரில் அனேக வெகுமதியுங் கொடுத்து தெக்ஷணம் திருநெல்வேலி சீமையில் நாட்டார் சோர சல்லிய மிகுந் திருப்பதாலும் நீ சவுகத்திராணியில் அதிக பலசாலியானதாலும் நீயும் உன் ஜனமுமாக தெக்ஷ ணம் திருநெல்லேலி சீமை அதிகாரியிடமாகப் போயிருந்து ஷே சார சல்லியங்களே ஒடுக்கிவைக்க வேணுமென்று நீ பிதுராஜ்ஜிதமாய் ஆண்டு அனுபவித்து வருகிற பூமி தக்ஷணம் திருநெல்வேலியில் கிலத், பூமி விட்டுக்கொடுக்கும்படியாய் செ சீமை அதிகாரிக்கு உத்திரவு கொடுத்த அனுப்பி வைக்கிரேமென்று அனுப்பிவிச்சப்படியிருலே ஷே பெரியண நாயக்கரும் அவர் தம்பியும் கிலது ஜனமும் பொய்கைமீலக்கு வந்திருந்து அப்பால் தக்ஷணம் சீமை அதிகாரியையும் வந்து கண்டு கொண்டதில் சமஸ்தானத்து உத்திரவுப்டடிக்குவைப்பாற்டுச் சீகையையும் விட்டுக்கொடுத்த அவ்விடத் இலுள்ள சார சல்லியங்களேயும் ஒடுக்கிவித்துக்கொள்ளச்சொல்லி ஷெ அதிசாரி உத்திரவானதில் வைப்பாற்றுக் கடல்கரை ஓரம் வனுந்திரக் காடாரண்ணியமாய் குடியிருப்புக்கு சௌகரியமில்லாத இ னுல அதற்கு வடமேற்கு பத்துநாழிகை வழி தூரத்தில் நீகேஷ்பந்தி கீழக்கரை ஒரத்தில் சிராமமும் னு வ அதற்கு வட்டுமற்கு பத்திநாழிகை வழி தூரித்தில் நடிக்குப் நடிக்கரை ஒர்த்தில் காரம்பும் கட்டி ஷி கொடித்தக்கு ஆற்றங்கள். யென்று யிடுகுறியாகிய காரணப்பேர் தோன்றி அப்படிக்கு வாசமாயிருர்துகொண்டு ஊ எவப்பாற்று பூமினயயும் குடியேற்றிப் பதிவு செய்த சுதாவாயனுப வித்துக்கொண்டு அரணம்ஃனயார் கட்டீன்யிட புகரியுங் கட்டு நடந்து வந்ததில் ஷெ பெரியண நாயக கருகிய மூத்தவர் சிகப்பானதாலும் தமிழில் சிகப்பு என்று சொல்லுகிற வசனம் கம்பளமென்று சொல்லுகிற குலதர்மாசாரத் தெலுங்கு வசனத்துக்கு யேற், யெற் வென்று வசனிக்கிற வழக்கமான தால் மூத்தவன் பெரியண நாயக்கருக்கு யெற்சில்லவர் னென்றும் ஷெயார் தம்பி நிறம் கருப்பான தால் தமிழில் கருப்பு யென்கிற வசனம் டி கம்பளமென்கிற குலதர்மாசாரத்தை தெலுங்கு வசனத் தால் தமிழில் கருப்பு யென்கிற வசனம் டூடி கம்பளமென்கிற குலதர்மாசாரத்தை தெலிங்கு வசனத் துக்கு நலுப்பு யென்று வசனிக்கிற வழக்கமாகத் தான்றும்படிக்கு நலசில்லவா னென்றும் இருவகையாக யிடுகுறிப் பர் ஜாதி வழக்கமாகத் தான்றும்படிக்கு நடந்து வருகிறதில் ஷே மெற சில்லவாளுகிய பெரியண நாயக்கர் மூத்தவளுகையாலும் பிதிராச்சிதமாய் பட்டத்துக்குடையவளுகை யாலும் ஷெ சில்லவார் கம்பளமென்கிற உறைமுறையார் கூடித் தவதாப் பிரார்த்தனே மறந்து நடப்பிவிக்கிறதிலும் சுவாமி தெரிசனம் செய்வதிலும் தீர்த்தம் திருநீரு பிரசாத முதலாகிய கலியாண சபசோபனங்களில் தாம்பூல முதலாகியதும் ஷெ பெரியண நாயக்கருக்க முன்னிதாகக் கொடுத்து வருகிற வழக்கமாகையாலும் மெற சில்லவார் நல சில்லவார் என்று இதிற பேர் பெற்ற சில்லவார் கம்பளம் முழுவதுக்கும் ஷெ பெரியண நாயக்கர் ஜாதித்தலமையாகிய பெரிய வீட்டுக்காரர் என்று உறவினமுறை ஞாய விசாரணேக்குப் பாத்திய**லைகளும் பிரபலமாகவு மிருந்து**

பெரியண நாயக்கருக்குத் தமிழில் பெரியண னென்பது குலதர்ம தெலுங்கு வசனத்தில் பெத்தண கொன்று சொல்லுசிற வழக்கமாகையால் பெத்தண நாயக்கரென்று இடுகுறிப் பேராக வந்தது மல்ல;மல் ஷ பெத்தண நாயக்கர் ஜாதித் தலமைய: சிய மேன்மை பெற்றதிஞலே ஷயார் வாசம்;மிருக்கிற ஆற்றங்கரை என்று சொல்லுசிற கிராமத்துக்கு மேற்குலவார்பட்டி என்சிற நாமதேய முண்டாச்சுது. ஷயாருடைய தம்பி மல்படிசில்லவார் வகுப்பைச் சேர்ந்தவர்களுக்கும் ஷ பெரியண நாயக்கருக்கு முன் ராயர் சமுற்தானத்தில் கட்டளேயிட சோமத்தில்லிருது முதலாகியதும் இந்தப் பெரியண நாயக்கர் அனுமதியினுலே பெற்றுக்கொண்டதுமல்லாமல் ஷெ பெரியண நாயக்கராகிய பெத்தண நாயக்கர் அமைக்கும் வருஷம் 31 அவர் மகன் கோப்பணம் பெத்தண நாயக்கர் பட்டம் வருஷம் 13. அவர் மகன் குமாரப் பெத்தண நாயக்கர் பட்டம் வருஷம் 19. அவர் மகன் சிவந்திப் வருஷம் 13. அவர் மகன் குமாரப் பெத்தண் நாய்கள் பட்டம் வருஷம் 14. அவர் மகன் குமாரமுத்துப் பெத்தண் நாயக்கர் பட்டம் வருஷம் 21. அவர் மகன் சிவந்திப் பெத்தண் நாயக்கர் பட்டம் வருஷம் 21. அவர் மகன் கிவந்திப் பெத்தண் நாயக்கர் பட்டம் வருஷம் 16. அவர் மகன் குமாரசாமிப் பெத்தண நாயக்கர் பட்டம் வருஷம் 16. அவர் மகன் குமாரசாமிப் பெத்தண நாயக்கர் பட்டம் வருஷம் 12. அவர் மகன் குமாரப் பெத்தண் நாயக்கர் பட்டம் வருஷம் 17. அவர் மகன் அந்தபராகண்ட பெத்தண் மகன் குமாரப் பெத்தண் நாயக்கர் பட்டம் வருஷம் 17. அவர் மகன் அந்தபராகண்ட பெத்தண் நாயக்கர் பட்டம் வருஷம் 35. அவர் மகன் முத்துக்குமாருப் பெத்தன நாயக்கர் நாளேயில் மதுராபுரியில் மகராஜ ராஜ மானிய ஸ்ரீ கர்த்தாகரன் துரைத்தனத்தில் தெக்ஷணம் திருநெல்வேலி சீமையில் நாட்டாராகிய கள்ளர் சோர சல்லியம் மீசரித் திருநத்திணுலே யிமையோர் பருவதராஜன் கன்னிகையாகிய தேவி மீணுக்டி அம்மாள் அறை கட்டிரணக் திருநம், சூரங்குடி, கோட்டைச் சூரங்குடி கண்னிகையாகிய தேவி மீளுக்கி அம்மாள் அறை கட்டானிக் கிராமம், சூரங்குடி, காட்டைச் சூரங்குடி, கண்மாய்ச் சூரங்குடி, நடுச் சூரங்குடி ஆக இந்த நாலு கிராமமும் பாதுகாவலாக விட்டுக்கொடுத்து ஷை பாதுகாவலுக்கு வருமானமுள்ளதை யென்றென்றைக்கும் ஆண்டு அனுபவித்துக்கொண்டு ஷெ திராமங்களில் யாதொரு சல்லியங்களில்லாமல் பாதுகாத்துக்கொள்ளும்படிக்கும் உத்திரவானதில் அந்தப்படி ய நாலு கிராமமும் பிதிராஜ்ஜித பூமியும் ஆண்டு அனுபவித்தக்கொண்டிருந்தார். அவர் பட்டம் வருஷம் 16. அப்பால் அவர் மகன் குமாரசன்ன, பெத்தண நாயக்கர் நாளியில் கருப்பூர், முத்தலாபுரம் இந்த இரண்டு கிராமத்திலும் இருந்த அப்பய நாயக்கர், காப்பைய நாயக்கர் இருபெரும் ஷ கர்த்தாளன் கட்டினமிட ஆணே ஆக்கினமுன் பணிந்து நடவாமல் டெகு ஜனகு முக்குடனே சீமா மூலங்களில் கொள்ளயடித்து சல்லியஞ் செய்ததில் ஷியார்களேப் பிடிப்பதற்கு அனேக பிரயத்தனஞ் செய்ததிலும் அகப்படாதனிமித்தம் ஷே குமராச்சின்னுப் பெத்தண நாயக்கர் விகர்கத்த ரர்கள் சமஸ்தானத்தில் அழைத்து ஷ இருவரையும் பிடித்துவரச்சொல்லி உத்திரவானதில் இவர் ஜன குமுக்குடனேயேய் ஷே இருவரையும் அவர்களுடைய சொந்த ஜனங்களேயும் சமா வகிமை செய்து பிடித்துக்கொண்டுபோய் ஒப்புவித்ததின் பரில் அவர்கள் பூமி, கருப்பூர், முக்கலாபரம் செய்து பிடித்துக்கொண்டுபோய் ஒப்புவித்ததின் பரில் அவர்கள் பூமி, கருப்பூர், முக்கலாபரம் துவா ஜன் கு.மு.கூடுப்போய் கூடி இருவ்பையும் அவர்கள் பூமி, கருப்பூர், முத்தவாபுரம் செய்து பிடித்துக்கொண்டுபோய் ஒப்புவித்ததின் பரில் அவர்கள் பூமி, கருப்பூர், முத்தலாபுரம் இரண்டையும் அக்கிரமாகத் தானம் பண்ணும்போது ஷே இரண்டு கிராமமும் கும்பிபுரம், அக்கி ாகு சேகரம், சிங்கிலிப்பட்டி கிராமமும் கெங்கைகொண்டான்வணிதம் சகரம் பொம்மையபுரம், கருசல் குகரம், சுங்கலப்பட்டி கராம்பூம் கொலைக்கொண்டால் கண்டின் சகல்ம் பொய்கைய்படிரம், கருசல் குளம் கிராமமும் இந்த நாலு சிராமமும் பாதுகாவலாக விட்டுக்கொடுத்து ஷே பாதுகாவலுக்குள்ள வருமானமுள்ளதையும் என்றென்றைக்கும் அனுபவித்துக்கொண்டு ஷ சிராமங்களில் யாதொரு சல்லியமுமில்லாமல் பாதுகாத்துக்கொள்ளும்புடி உத்திரவாத்தில் அந்தப்படியே ஷ நாலு சிராம சல்லியமுமில்லாமல் பாதுகாத்துக்கொள்ளும்படி உத்திரவாத்தில் அந்தப்படியே ஷ் நாலு சிராம மும் பிதிராஜ்ஜித பூமியும் ஆண்டு அனுபவித்துக்கொண்டிருந்தார். அவர் பட்டம் வருஷம் 23. அவர் மகன் குமாரமுத்துப் பெத்தண நாயக்கர் நானயில் மேற்படி தெக்ஷணம் சீமையில் பெருநாழிப் பூமியில் மீ ப்பின் ராவுத்தன் என்ற ஒருத்தன் தனிப்பானேயப்பட்டாக இருந்து கர்த்தாக்கள் உத்திர வுக்கு கீழ்ப்படிந்து நடவாமல் துருகதஞ் செய்ததற்காக அவனேப் பிடித்துவரும்படி குமார முத்துப் பெத்தண நாயக்கருக்கு உத்திரவானதில் அந்தப்படிக்கு அவனுடனே சமாவேகிமை செய்து அவன் கொட்டையும் கைவசப்படுத்தி அவனையும் பிடித்துவந்து ஒப்புவித்ததனிமித்யம் அந்தப் பெருநாழிக்கே ட்டையையும் அதினுடனே சர்ந்த கிராமங்களேயும் ஷ குமாரமுத்துப் பெத்தண நாயக்கர் யென்றென்றைக்கும் ஆண்டு அனுபவித்துக்கொள்ளும்படிக்கு உத்திரவு கொடுத்தார்கள். அந்தப்படிய ஷ பெருநாழி சகரங் கிராமங்களேயும் பிதிராஜ்ஜித பூமியையும் ஆண்டு அனுபவித்துக்கொண்டார். அவர் பட்டம் வருஷம் 9. அவர் மகன் கருத்தப்பெத்தண நாயக்கா நாளையில் தெக்ஷணம் திருநெல்வேலி சீமைக்கதிகாரி சாத்துளில் வந்திறங்கினபோது பாளேயக்காரன் எல்லோரும் போய் கண்டுகொண்டதில் ஷ கருத்தப்பெத்தண நாயக்கரும் போய் கண்டுகொண்டார். அந்த முல்லுரை ப்ரீனயக்காரனுக்கு யெல்லாம் காணிக்கை கொடுக்கச் சொல்ல உத்திரவர்க்கும் செருத்தப்பெத்தண நாயக்கர் பூமிக்கும் காணிக்கை கொடுக்கச் சொல்ல உத்திரவர்களையில் அந்தப்படிக்கு கொடுப்பற்கு கண நாயக்கர் இராமங்களில் சில கிராமங்கள் விட்டுவிடச்சொல்லியும் மற்ற பூமிகளே சருவ மானியமாய் அனுபவித்துக்கொள்ளச் சொல்லியும் உத்திரவு கொடுத்தபடியினுலே ஷ கருத்தப்பெத்தண நாயக்கர் கர்த்தாக்கள் சமல்தானத்தில் கணக்கு அரியச் செய்து கொண்டதற்கு மாமூல்படிக்கு சகல பூமியும் கருத்தம்படிக்கு சகல பூமியும் அனுபவத்துக்கள் சமஸ்தானத்தில் கணக்கு அரியச் செய்து கொண்டதற்கு மாமூல்படிக்கு சகல பூமியும் விட்டுவிடச் சொல்லி அபிமானமாக உத்திரவு கட்டளேயிட்டு தெக்ஷணம் அதிகாரிக்கு உத்திரவும் அனுப்பிவிச்சதிலும் வைப்பாற்று சிராமங்களே மட்டும் ஷ தெக்ஷண அதிகாரி விட்டுக்கொடுக்காத னிமித்தியம் அது நீங்கலாக மற்ற பூமியை ஆண்டு அனுபவித்துக்கொண்டிருக்கையில் ராமனுதபுரம் செத்தி பெருநாழி சகரங் கிராமங்களேப் பிலபந்தமாக கட்டிக்கொண்டதினு ல அது தவிர மற்ற பூமிகளேயும் ஆண்டனுபவித்தக்கொண்டு அரமணேயார் வருதிக்கு கேழ்ப்படிந்து நடந்துகொண்டிருந் தார். அவர் பட்டம் வருஷம் 20. அவர்கள் மகன் சுந்தாலிங்கப் பெத்தண்ணல் நாயக்கர் பட்டம் தார். அவர் பட்டம் வருஷம் 20. அவர்கள் பக்கள் சந்திரியில் விபத்தணியைகள் நாய்கள் படம் வருஷம் 8. அவருக்கு குழந்தைகளில்லாததிஞ்லேயும் அவர் தம்பி சின்னப்பெத்தண நாயக்கர் ஷ பூமிக்குப் பாத்தியமாய் ஆண்டனுபவித்துக்கொண்டிருந்தார். அவர் பட்டம் வருஷம் 7. அவர் மகன் சின்னக்குமா பெத்தண நாயக்கர் பட்டம் வருஷம் 10. அவர் மகன் கருத்த பெத்தண நாயக்கர் பட்டம் வருஷம் 10. அவர் மகன் கருத்த பெத்தண நாயக்கர் பட்டம் வருஷம் 5. அவர் மகன் சிவந்திப் பெத்தண நாயக்கர் பட்டம் வருஷம் 5. நாயக்கர் பட்டம் வருஷம் 34. அவர் மகன் கருத்தப் பெத்தண நாயக்கர் பட்டம் வருஷம் 20. அவர் மகன் குமாரப் பெத்தண நாயக்கர் பட்டம் வருஷம் 20. அவர் மகன் குமாரப் பெத்தண நாயக்கர் நாளேயில் மனுச் சக்கிரவர்த் திகள்போல சகல பிரஜைகளேயும் ரெஷி திருக்கும்படியாக கிருபைகூர்ந்து மனு சாஸ்திர முறைப்படிக்கு ராஜ்யப் பரிபாலனம் செய்து கொண்டுவருதிற மாரு-ரு பூஜித ராஜமானியத்தக்கு முறைப்பின் கும்பினியாரவர்கள் துரைத்தனத்

வந்ததுமல்லாமல் அப்போது மாசி ஐடீந்தார் பாஞ்சாலங்குரிக்சி கட்ட பொழ்மு நாயக்கன வகைய நகணக்குமுசல் செய்து சர்க்கார் கொழைய்கள் கொண்கும் கலையங்கள் செய்த முன்றுக்கும் ஷெயான சல்லியம் நிவர்த்தியாகிறமட்கும் ஷெகுமார்பேத்தன் நாயக்கர் கும்பினியால் கக்கம்பி கூஷமத்தில் காத்திருந்து அபிமான வர நடந்துகொன்ன எனுமைனைற என். ஆட்டுக்கிறும் காத்திருந்து அபிமான வர நடந்துகொன்ன எனுமைனைற என். ஆட்டி கள் இறம் காத்திருந்து அயிமாகிடத்தில் அஜராய் ராயஞ்தபுரம், இருந்தலிகவி இந்த இடங்களிலும் காத்திருந்து தயவு எரும்படிக்கும் நடந்துகொண்டார். அப்பால் ம-ரா-ரா-மூ மானய ராஜனி மாகிகலைக்டர் அன்வு எரில். அன் அவர்கள் நடந்திக்கான். ரக்கிற குயவு கரும் கரில் கலைக்டர் அம்படிக்கும் கரில் நகரி சேசரத்தில் வரும் மாகிகலைகளின் ஆப்தி செய்து சரிக்கார் தாப்பில் எர்த்துக்கொண்டார்கள். அவர் படபடம் வருஷம் 31. அவர் மான் சப்பிரமணிய பெத்தணை நாயக்கராகிய நான் 984-ம் வருஷம் முதல் படிய வருஷம் 31. அவர் மான் சப்பிரமணிய பெத்தணை நாயக்கராகிய நான் 984-ம் வருஷம் முதல் மர்கள் அறுயவித்து வந்த கைப் பாற்று டிசகரம் சிராமங்கள், டெருநாளி சகரம் சிராமங்கள் முன் ஞர்கள் அனுபவித்தி வந்த கைப் பாற்து முன்றுக்கும் இரிவிக்கும்பினியாரவர்கள் கருமே இரங்கி செக்கிற்கு விக்கும்படியாக ம-ரா-ரா-மூ மான்ய ராஜ மு ஆண்டிரி ககரம் திரிவை வருமானமுன்றத்தி என்கத்து இடைக்கும்படியாக ம-ரா-ரா-மூ மான்ய ராஜ மு ஆண்டிரி ககரம் திரிவை வருமானமுன்றத்தி வரக்கள் கருமே இரங்கி செக்கிற வருக்கிய மேற்குல்வராட்டி கொமம் 1, உருக்கும் கராமம் 2, கருக்கிறது மைல்வர்கள் கருமே ஆண்டிரிக்கிறது மேரிவின்றது பிதுராம் இராமம் 1, உருக்கிறது இராமம் 1, கருக்கிறது இராமம் 1, கருக்கிறது இராமம் 1, கருக்கிறத்திக்கிகாண்டிருக்கிறன் மாற்கி போமம் 1, மான்கிறிக்கிறது கராமம் 1, வருக்கியின் இராமம் 1, கரைகையரும் கராமம் 1, கரைக்கிறார்க்கிறன் கும்பிரின் கராமம் 1, அத் கர்கம் 1, கருகியின் இராமம் 1, ஆக்கிகாண்டிருக்கிறன். முன் 542-ம் வருஷம் மருக் இமர்ம் வருகம் வளுக் மட்டம் அரிவக்கி மட்டம் வரை பட்டம் வருக்கியின் இரிவின் இரிவின் இரிவின் அமிக்கிய வரை பட்டம் வருக்கி வரை மட்டம் வருக்கிறன் நாயக்கர் மட்ம் வரை பட்டம் வரை பட்டம் வருக்கியருக்கிறன். முன் 984-ம் வருக்கிறன் நாயக்கர் மட்டம் 26. அத்திக்கிக்கள் இரிவக்கிற்கள் அறிவிக்கிற்கள் கடியிருக்கிற்கு இரிவிக்கிற்கிற்கிற்கு இரிவிக்கிற்கிற்கிற்

Sivasubramania, Pettana, Zamindar.

Memorandum by M.R.Ry. P. B. Thiruvenkatachariar, Zamindar of Sembarambakkam village, No. 76, Sriperumbudur taluk, Chingleput district.

The village of Sembarambakkam in the Sriperumbudur taluk, Chingleput district was purchased by my father P. B. Gopalachariar in the year 1850. In the year 1873 the Government effected improvements in the Sembarambakkam tank by raising the hund. About 200 acres of wet lands and some grazing ground were acquired by the Government and compensation was paid to the zamindar by permanently waiving the payment of peshkash to the Government for the remaining portion. Thus at present the village consists of 1,181 acres, which includes poramboke lands. Of these about 1,000 acres are under cultivation. There are about 210 tenants. Of these 1,181 acres, there are about 50 acres which are classified as wet lands. The remaining area is dry lands. The 50 acres are generally under paddy cultivation, while in the rest ragi, blackgram, groundnuts, etc., are grown and at times paddy also. The soil is considered to be very fertile, though irrigation facilities cannot be said to be very good. As regards rent, before 1878 the rent was paid in kind, i.e., half the produce was given to the zamindar. But from 1878, the payment of rent has been fixed at the rate of so many rupees per cawny. This rent was fixed in the year 1878 taking into consideration the then market rate and the value of the rupee. The average collection for the last three years is Rs. 1,350. As the rate has not been changed from 1878, this figure can safely be taken as the average collection per year from that year. The average rate per cawny is therefore Rs. 1-5-7. The actual rates are generally from Re. 1 to Rs. 1-8-0 for dry lands and about Rs. 2 for lands which are under paddy cultivation except a few rare cases where the rent is above Rs. 2. So, for the last 60 years the same rent has been paid in this village, while in all the zamindari and other ryotwari areas in this district as well as in other districts, there has been a study increase in the rates of rent. At present, while the tenant in this zamindari is paying a rent of Rs. 1-4-0 or Rs. 1-8-0 per cawny, in the adjoining village of Nedunjeri, the ryot pays about Rs. 6 per cawny for dry land and about Rs. 15 per cawny for wet land. Under these circumstances it is clear that the rent in this village is comparatively very low.

A road-cess of 1 anna per rupee, supervision charges of 1 pie per rupee () and a sum of 2 pies per rupee, which goes to the Sankarachariar Mutt as . These are the levies and cess collected in the village.

There are a number of small tanks, which serve as water-sources. Two tanks are somewhat bigger and 50 acres therein are tank-bunds, which are under cultivation.

Chitta, thandal, vergu, adangal and receipts: these are the books maintained.

About 10 cawnies were acquired as "private land." As these tenants failed to pay the rents, the land was taken in public auction.

No survey either privately or by Government has been done.

From the foregoing facts it will be clear that as far as the village of Sembaram-bakkam is concerned the rent is very low. A comparative study with other zamindari areas will show that the rent is, not only far lower, but also the same for the last 60 years. In this connexion it may be relevant to add that in the year 1878, when this settlement of rent was made, there was only one crop raised on the lands. During these 60 years the tenants have been raising more than one crop, in many of the pattas. In justice they should pay more rent, as the original rate was fixed for only one crop. In fairness to other zamin and ryotwari tenants in this district as well as in other districts the rent in this zamindari should be raised, but can never be supposed to have any care for any reduction whatever.

P. B. THIRUVENKATACHARIAR.

Memorandum by M.R.Ry. Shananjeri Sri Krishna Kalyanarama Narayana Sharmana. Sastriar Avargal, Zamindar of Kovilampundi.

History of the estate.

One M.R.Ry. Mudhu Nayakar, a palayakar, was the original ekabhogam mirasidar of Attupakkam mitta in which this village of No. 49, Kovilampoondi extent of about 130 acres formed the entire home-farm land of the ekabhogam mirasidar of the mitta. The whole village of Kovilampoondi extends about 130 acres and was uncultivated waste lands. The said M.R.Ry. Mudhu Nayakar gathered about five families of Kavarai caste and offered them each one cart, two bullocks and sufficient seeds, etc., and allotted to each one of them about two cawnies of land in the said village of Kovilampoondi. He also supplied them with regular rations and with other requirements throughout the year for about five or six years. Then more members of the families offered to cultivate more lands under these terms. Thus after six years there came to be settled in the village about 10 to 15 families but the cultivation did not extend to more than about 20 to 25 acres of land. For this 20 or 25 acres of land Mr. Mudhu Nayakar was giving swambhogam pattas and obtaining corresponding muchalikas from them year after year. After the sixth year, rent at the rate of Rs. 4 per cawny was being collected from them for the first crop and the supply of rations, etc., was stopped as the tenants began to maintain themselves but other supplies continued for some time more. Then the estate changed hands but the same tenants were allowed to continue cultivation under the same swambhogam tenure, i.e., yearly tenants of the mirasidar's sir-lands. My immediate predecessors-in-title also had the same tenants. In 1927, I became the owner and the same tenants continued under me after exchanging the same sort of swambhogam pattas and muchalikas with me; but in 1927 when I offered to confer permanent occupancy right to them, they refused to accept the same. Then during the litigation that ensued between myself and my immediate predecessor-in-title from whom I bought this estate, the tenants did not pay rent to either and continued cultivating the lands without obtaining pattas from me. But in the meantime they began borrowing moneys from the neighbouring money-lenders to whom they had ultimately sold those lands prior to 1345 fasli. In 1345 fasli and when all the litigations were over in my favour, I refused to recognize the sale of the lands to the neighbouring money-lenders as the tenants had no right to sell the lands, the lands being sir-lands, and they being only swambhogam tenants. Then after some mediation I recognized these sales and conferred occupancy rights to the neighbouring money-lenders who became pattadars since fasli 1346.

- 1. The rate of rent prevailing in my own village of Kovilampoondi with particular reference to crops grown and the quality of the soil and facilities for irrigation, etc., are given in Schedule 1 hereto. The rent that is being paid by the tenants in the estate for the time being is more particularly specified in the said Schedule 1 hereto. It has remained constant throughout the long period of existence at the village as an estate within the meaning of the definition contained in the Madras Estates Land Act and it was only in the year 1936 July that the said rate was compounded to Rs. 5 per cawny working a reduction of Rs. 1-12-0 per cawny from the previous rent.
- 2. The list of customary levies or cesses collected by me in the estate are set out in Schedule 2 hereto.
- 3. The water sources and tanks in my estate and their condition, the amounts spent on the maintenance of such sources and the extent of tank-beds assigned for cultivation are given in Schedule 3 hereto.
- 4. The total extent of the waste land is 75 acres. A portion of the waste, which was assigned for cultivation, has been abandoned by the then tenants and they are now remaining waste for want of cultivators or ryots.
- 5. The usual account that are kept for revenue administration are "adangal" and "chitta" and the system of accounting in vogue was "dittam system."
 - 6. The demand and collection from my village is given in Schedule 4.
- 7. There are only four pattadars under me and two of them have the patta in their name and have engaged as sub-tenants, the erstwhile tenants and get one-half the net produce from their sub-tenants which moiety is ten times the kist they pay to me.
- 8. There are no mokhasas, inams, agraharams or shrotriyams in my estate but there are the usual mirasi manyam and the service manyams for village artisans and village servants.
 - 9. There are no forests in the village.
 - 10. The total acreage of private land is 10 acres.
- 11. There has been no survey, so far, of this estate either private or Government except by Barnard in whose time for the purposes of ascertaining the assessments and fixing peshkash it was surveyed and the tarapadi list was prepared, while introducing the permanent settlement in the village.

The exhibits bearing out the above facts are herewith filed and a list of the same is given appended to the exhibits. The exhibits are filed for perusal and return at the earliest possible time.

S. K. KALYANARAMAN.

SCHOOLER 1.

Soil sand . Crop: Paddy, ragi and groundnuts.

Irrigation facilities.—As will be seen from the adangal particulars, there are (a) lake, (b) two springs with channels, (c) one river channel passing on the borders and inside the zamin, (d) two wells belonging absolutely to the zamindar and (e) one samudayam well.

Rent.—The rate of rent prevailing from the very early times right up to fasli 1345 was—

The second-crop assessment was being collected on the entire holding irrespective of whether there was a second-crop cultivation or not or whether there was any cultivation at all of any portion of the holding.

Besides this, kanyamanyam mirasi at the rate of annas 12 per cawny was also included in the rent as the mirasidar's perquisites.

Thus the rent that was prevailing up to 1345 fasli was Rs. 6-12-0 per cawny.

Now from the beginning of fasli 1346 I have fixed a compound rate of rent at Rs. 5 per cawny (inclusive of second crop and kanimanyam mirasi). Thus after my advent the rent has been reduced by Rs. 1-12-0 per cawny, i.e., per cent.

SCHEDULE 2.

Cesses.—About 50 items of various cesses, each item at varying rates, were collected, the aggregate amount of cess not exceeding one star pagoda per cawny. Gradually several items were deleted until my predecessor-in-title was collecting an aggregate amount of Rs. 3-4-0 per patta, irrespective of the extent-of land in the holding or the amount of rent paid on the holding; and there were only 18 pattas in the village.

Kovilampundi Zamin]

Now I have deleted some more items retaining only a few of the items for which I claim at the rate of Rs. 3-2-0 per cawny, i.e., annas 10 in the rupee of the compound assessment on condition that this aggregate amount of Rs. 3-2-0 per cawny will be gradually and ultimately reduced to As. 12-6 per cawny, i.e., As. 2-6 per rupee on the compound rate.

This will work out a reduction of per cent. Thus there is total reduction of Rs. 4-7-6 per cawny, out of Rs. 10-4-0 per cawny, working nearly 50 per cent.

SCHEDULE 3.

I have carried out the raising of a small portion of the tank-bund at the cost of Rs. 150 in July and August 1936. The rest of the portion estimated to cost Rs. 300 to Rs. 400 is yet to be done and I am contemplating to do the same in this year or the next. The springs need repair and the estimate cost of the same will be Rs. 600. Two sluices and two small bridges ought to be built-and the estimated cost will be Rs. 200.

As the whole income for the present is Rs. 100 a year, the needed repairs will take a long time.

SCHEDULE 4.

Extent of lands for which Pattas are granted.	Rate of rent as compounded at Rs. 5.	Land and education cess at 10 pics per (rupes payable to Government.)	Perquisites and emoluments mirasi and Swathanthra at as. 10 per rupee.	Total demand.			
	RS. A. P.	Rs. A. P.	RS. A. P.	Rs. A. P.			
Cawny 18 (or near about)	90 0 0	4 9 0	54 12 6	149 5 6			
-		RS. A. P.					
	Total paid	94 9 0					
	Disputed amount	54 12 6					

Out of the net collection of Rs. 94-9-0, Rs. 40 to Rs. 50 is paid to the Government for peshkash and land and education cess, etc. The balance is the zamindar's share. The perquisites and emoluments that are collected from the ryots are in turn distributed among the village artisans and servants and nothing is retained by the zamindar.

Proprietorship in the soil.—This subject cannot be easily disposed off in a short sitting as this, since it involves great questions of fact and law. Further this question is most irrelavant for the purpose the present enquiry or for the purpose of ameliorating the conditions of the tenants. For, granting that they are recognized as owners of the soil, am I to understand that immediately their obligation to pay rent is put an end to or does that obligation continue as in the case of ryots in Government area. If the obligation to pay rent any further to the zamindar ceases on their being recognized as owners of the land, then there is every necessity to enquire into that question as to who is the rightful owner of the land in zamin area and the whole history of each estate is to be investigated into. In such an enquiry there is no necessity of other issues, such as high rate of rent, neglect of irrigation source, etc., need not be gone into. The very fact that these issues are now the subject of enquiry it proves that the committee is proceeding on the assumption that the zamindar is the owner of the soil, etc.

Then as regards injurious position if the ryots are left to the mercy of the zamindar, that the ryots were always liable to be evicted at any moment the Estate Land Act has obviated such an anomaly. Because the Act has enjoined on the zamindar not to evict the ryot otherwise than in accordance with the provisions therein. Instead of resting with that, now to seek to deny even the obligation to pay rent is something like the story of (கரிவெப்பவேக்காரன்) or, I don't think that it would be injudicious on my part to refer to the British Domination in India beginning with the so-called trade, etc. I now consider the position of the ryots and the zamindar as though the zamindar has got a tartar in the ryots. For in the early days when the Government was harassing the zamindars with exhorbitant demands as varying peshkash the zamindars offered various advantages to the ryots and brought them into their estates to cultivate their lands so that they could pay demand of the Government from the profits of extra cultivation. Now they have slowly brought into existence the Debt Relief Act. Besides Estate Land Act and now they want to oust the zamindars. Therefore when the zamindar wants to turn out the recalcitrant ryot the ryot says that he will turn out the zamindar. That is the present position. Supposing the zamindari system is abolished they are yet to pay rent to Government as was paid hitherto to zamindar. What is the concern of the rvot whether A receives or B receives rent from him as long as he has to pay rent and enjoy the land. If the zamindar is recognized and if he does wrong now at least he can complain against him to the Local Government, but if the Government is recognized as overlord, you have to go to Parliament, against any maladministration of the estates. This is the logical conclusion taken at this angle from the lay man's point of view. Of course there are various, legal, economical, and political angles of vision we have to take into consideration in an exclusive enquiry for the purpose.

The village of Kovilampundi originally formed the sir-lands of Attupakam mitta, a permanently settled estate and at the time of the permanent settlement the peshkash in respect of this village was fixed at Rs. 15-7-1 by Government as per Barnard's report. Since then there had been no enhancement of the peshkash or the rent received or receivable from the tenants by the landholder except for the compound rates introduced recently which works a reduction in rent.

In estates coming within the meaning of the definition contained in the Madras Estates Land Act there are peculiar problems facing the tenants. It cannot be said universally that the rates or rents paid or payable by tenants to the landholder is much higher than in ryotwari tracts for the same land with similar facilities. Nevertheless, the tenant in estates is always handicapped for the reason that there are several middlemen. In addition to it he has not the means to avail himself of the agricultural loans and land improvement loans which a ryot in a ryotwari tract enjoys. Further the holdings of the tenants themselves are too small to sustain them. In several cases the total acreage a tenant possesses does not exceed even an acre or two acres and the produce therefrom is not able to meet the interest payments to the middleman. Besides a moiety of the produce is payable to his landlord who invariably happens to be a middleman. The tenant has to borrow at heavy and usurious rates of interest which in some cases even exceed 100 per cent per annum for his seeds and seedlings, bullocks, ploughs, manure, etc. I would therefore suggest to this committee to amend the Estates Land Act so that it will not be possible for either the landlord or the tenant in an estate to reduce the minimum holding of a tenant which may be fixed at 3 acres of nanja and 2 acres of punja lands and any transaction by the tenant curtailing his minimum should be declared voidable as against him and his heirs. The three acres of nanja land will give him the necessary produce for the maintenance of himself and his dependants and will also meet the cost of cultivation and the rent payable to the landlord, and the punja land will meet the needs of the agriculturist by giving him fodder for cattle and commercially profitable crops. Besides, the tenant should be enabled to take advantage of the said agricultural loans or the land improvement loans and if there should be any impediment in granting his applications for such loans then such loans should be granted on the joint application of the landholder and the tenant, the landholder undertaking to recover from the tenant and pay to the Government the respective instalments payable in respect of such loans every year. If once these loans are within the reach of the tenant then his lands will improve, the poverty surrounding him will disappear, his present indebtedness will vanish and there will be appreciable improvement in his condition. His needs will then be few and his present economic position can be improved from the deplorable position in which he finds himself to-day.

A question has been raised whether remissions could be given to these tenants when they are hard pressed by the failure of crops either due to want of seasonal rains or freshes or due to other conditions such as famine, etc. The landholder is called upon to pay the peshkash which has been settled at the maximum rate. Only a very little margin, viz., 2/5th of the maximum estimated collection being allowed to the landholder wherewith he is to meet the cost of collection of kist from the tenants, maintain the irrigation sources in the estate, etc., besides maintaining his family and his status. Now, if the landholder should be called upon to give remissions to his tenants then it is but proper that the Government also should reduce proportionately the peshkash in respect of such estates. Otherwise, it works a great hardship on the landholder. In my opinion if the Government should be ready and willing to allow a reduction in the peshkash whenever the crops fail due to failure of seasonal rains or freshes or other causes it is then only that the landholder should be compelled to give in his turn remission to his tenants. Then as to the insistence by the tenant for a statutory provision for compulsory remission. The system of granting remissions is too notorious in the ryotwari tracts where remissions are allowed, the village officers compel the ryots to pay a certain amount alleging that the same is for the Tahsildar who will be induced to recommend the grant only on payment of some money and further they also take certain mamuls from the poor ryots to meet the claim of revenue officers, as a bait to them to grant remissions. This method is adopted in Government area. Ultimately after the lapse of number of years a very nominal remission is granted which is always far below the amounts spent by the ryot, viz., paying the village officers to prove a case for such remission not to speak of the large amounts taken from them under pretence of paying revenue officials. This is the deplorable state of affairs which arises by making a statutory provision for remission. Subject to these difficulties which will arise in amending the statute for making a provision I submit that in the event of remission being granted compulsorily to the tenants then the Government must on its part come forward to remit the portion of the peshkash.

I referred to the small holdings by the tenants which are absolutely insufficient to enable them to eke out their livelihood not to say of paying rent. I submit that a provision should be made in the amending statute forbidding the tenants from alienating

their holdings below a particular minimum say three acres of nanja land and two acres of punja land and that no middleman should be allowed to make advances to these tenants such transactions being penalized under the statute. The landlord should also be empowered to refuse to recognize or register persons who at the cost of the poor tenants aggrandise themselves with acquiring their holdings and pool them in their own hands and sublet the same to the same tenant which results in the conversion of the ryots into slaves.

Several complaints are made against the methods adopted by the landholders in collecting the rent due to them by tenants including coercive measures such as levy of distress, etc. In this connexion, I have to bring to the notice of the committee the great disadvantages of the landholders experiencing every now and then from the tenants and at the hands of the village official who in their attempt, to serve both the landholder and the Government in a dyarchaic process fail to satisfy, in their attempts, either. They do not co-operate with the landholder in the collection of kist. Nor do they maintain proper and correct accounts. It is therefore extremely essential that a provision should be made in the statute that the village official should be under the control of the landholder and they should be appointed or dismissed by the landholder subject to the control of the revenue officials of the Government, as well, so that equal powers will be vested with the landholder and the Government to control village official. If this provision is introduced in the statute and the village official is made to feel that he is also bound to work for the landholder in all the problems covering the estate then there will not be any difficulty in the recovery of the rents.

Then with regard to the levy of distress. In my opinion if every landholder were to levy distress every year for the rent due to him for such year then there will be no arrears at all and every tenant would promptly pay his kist. Undue sympathies shown to an undeserving tenant always lead to great troubles to the landlord as well as to the tenant. If the tenant is lazy and the landholder is sympathetic than a time comes when the landholder cannot afford to keep the rent in arrears and so he has to adopt all possible steps for collecting the rent due to him from an evasive and elusive tenant. But it is not possible for a landholder to misuse this coercive process of effecting distress because the tenant has the right to question the propriety of distress in the court of the Deputy Collector and if there should be excessive distress, after paying the arrears and the cost of distress the sale officer returns the balance to the tenant. Therefore, the alleged sufferings of the tenants and misuse of power to distress does not arise and they are more imaginary than real. Then again there is the complaint in the case of joint pattas and for the failure of one of the two pattadars to pay kist, the other man also suffers. This is not a problem that is peculiar to the estates. Even in ryotwari tracts the same problem exists and there are cases where the Tahsildars try to sale the holdings of joint pattadars for the failure of one of that to pay.

Seithur Zamin.

Seithur zamin is a compact block of eight villages lying in the extreme south-west corner of the Ramnad district, 12 miles south of Srivilliputtur and 5 miles south of Raja-palayam. Its western border runs along the forest and hills on the North Travancore-Ramnad boundary. These hills form the catchment area for the streams that feed the tanks of the zamindari.

This zamin was permanently settled in 1803 (a copy of sanad is filed). Before and the time of settlement mostly waram system prevailed, the zamindar being entitled to more than 50 per cent of the gross yield (copies of kalanadai to prove this filed). This system in respect of majority of cases continued up to fasli 1340.

This was surveyed and record of rights were settled by Government in 1916 (G.O. No. 2965, Revenue, dated 21st December 1916, and communicated in B.P. No. 92, dated 15th January 1917). In 1925 the rvots applied to Government for settlement of rents under section 168 of the Estates Land Act. On their request the Government took settlement proceedings. With regard to some small portions the waram rate had been commuted in cash at various times either by decrees by various courts or by agreement between the landlord and tenant. The settlement proceedings passed through various stages from 1925 to 1936 and passed through Board of Revenue and High Court of Madras, and the rents were finally fixed to come into force from 1340 (fasli). The final order being in 1936. The present rates are in accordance with that settlement.

(The various orders, viz., (1) Order of Revenue Officer, dated 12th October 1928 and 10th December 1928, (2) Collector's Proceedings, dated 8th June 1929, (3) Proceedings of Board of Revenue, dated 21st October 1929, (4) Proceedings of Board of Revenue, dated 19th June 1930, (5) High Court, in C.M.P. Nos. 6459 of 1931, No. 5155 of 1930, No. 2310 of 1931 and No. 2074 of 1932 are filed—all these in a bound printed book).

I am filing also statements showing the rates of rent for both dry and wet. Dry ranges from annas 8 to Re. 1 and wet from Rs. 4-15-0 to Rs. 19-6-0.

The rent fixed are very fair because as was found in the settlement proceedings themselves the lands in this zamin are very superior lands and of great fertility. Those are equivalent to that of Canadian Channel of Tinnevelly where the Government rates are above Rs. 22 per acre. I understand the ryots want those lands to be compared with the neighbouring Government villages of Ellantharakundu and Chettiarpatti. The comparison is odious. The neighbouring villages of Ellantharakundu and Chettiarpatti are proverbially famine-stricken and the water-supply is entirely dependent upon the excess of the water which the zamin lets out as surplus. The soil of these Government villages is also very poor and the water-supply is very precarious. The Government records, themselves, will prove that the first and second crop are more or less unheard of in these villages. While in the zamin there is plenty of water-supply always for two crops. And the ryots very often get also a third crop, for which no rent is levied by the zamindar. The Western Ghats and the Travancore hills adjoin the belt of nanja lands and they form the catchment area for the stream which feeds the 28 tanks of the zamin. As soon as the sky darkens the zamin, tanks get filled. There is plenty of water available always and whatever imaginary grievances there might have been have been redressed by the settlement proceedings.

The tenants sublet 60 per cent of the cultivable lands to under-tenants and get from the sub-tenants a rent of Rs. 10 to Rs. 15 per acre of dry land and five to six kottas of paddy per acre—one kotta means 120 Madras measures, the average price per kotta is Rs. 8. And so the ryot gets from Rs. 40 to Rs. 50 per acre of wet land from the under-tenants. (I am filing my statements 1 to 7 in which I have pointed out this.)

One of the witnesses of the ryots seems to have deposed that certain pannai lands of the zamin had been let out by the zamindar for about Rs. 10 or Rs. 14 per acre and thus informing the Committee that the lands of the zamin do not yield much. This is wrong. This is an exceptional case in which the zamindar wanted to show some favour to a gentleman whom he wanted to oblige. A kind perusal of the paragraph 7 (2) of the Special Settlement Officer's Order, dated 10th December 1928 will prove that the zamindar gets about Rs. 35 per acre on the lease on the very same pannai lands pointed out by the ryot.

The Committee's attention is invited to the Revenue Officer's order, paragraph? where it deals with the question of rent and also the state of the irrigation sources and fertility of the soil.

Irrigation.—All the irrigation sources are kept in very good condition as will be seen from the order of the Revenue Officer, page 6, paragraph 7 (2). (Revenue Officer's order filed.) Further every year for the sake of the railway people the Public Works Department Supervisor inspects all our tanks once a year. He has to report to the concerned authorities about the state of our tanks. This is done as a precaution to the railway lines close by. If our tanks are in bad condition we will get notices to put them in good order or the Government will take action as per Acts. We never received such notices and about eight months ago, the last inspection was made. This proves that the estate tanks are in good condition.

Forest.—These have been reserved under section 26, Forest Act. I file a copy of the Gazette Notification. The total area of the forest is about 22 thousand acres. This consists of three contiguous blocks. The zamindar is the owner of all the blocks.

Between the easternmost block which adjoins the cultivable lands in the plains and the westernmost block called the Melmalai which extends westwards to the Travancore border, there is an intervening block called "The Siraikadu Forest" which was formed as such about the middle of the last century. This Siraikadu forest is a monument of the goodwill and good sense of the then zamindar and the then ryots. Speaking very generally, in this Siraikadu forest, zamin ryots have rights of free grazing and free supply of wood for making ploughs and ploughing materials for meeting the reasonable requirements of their own cattle and their agricultural lands subject to the zamindar's supervision for preventing abuse of the privileges and subject to the right of the zamindar as absolute owner to cut timber under the coupe system as it is worked in Government forests. So far as the other two blocks on either side of this Siraikadu forest are concerned, the ryots are admittedly not entitled to any rights, but even as to these blocks they have always obtained permits from the zamin forest officers on payment of nominal-

fees for grazing cattle and for supply of wood for ploughs and ploughing materials. The relative rights of the ryots and of the zamindar in respect of the Siraikadu forest which, according to the ryots, is about 3,000 acres in area, have been decided by the Civil Court in litigation in which the final judgment was pronounced by the High Court in 1919. In spite of the decision of the High Court some of the ryots under the influence of mischief-makers gave trouble by indiscriminately cutting the reserved forests. Proceedings under section 147, Criminal Procedure Code had to be started and on 9th April 1935, an order was passed by the Subdivisional Magistrate of Sivakasi, which was upheld in revision by the High Court under which the right of the zamindar was upheld. The working details settled by the said order hold the field pending disposal of a civil suit O.S. No. 27 of 1933 on the file of the Ramnad Sub-Court, which the zamindar has instituted for a scheme to give effect to the decreed rights of the zamindar and the ryots, decreed under the High Court's judgment of 1919. Free grazing is allowed in the three thousand acres of Siraikadu and the unreserved areas of the zamin and also in waste and porambokes and in the other portions the ryots are allowed to graze their cattle and obtain supply of ploughs and ploughing materials at a nominal price.

Copies of the relevant proceedings above referred to are submitted herewith for the perusal of the Committee.

Remission.—The settlement has dealt with this point (please vide paragraphs 13 and 14, Heading Remission, of the order of Collector, dated 8th June 1929, page 17 of the printed book). When taking into consideration in arriving at the average per acre for one year the Settlement Officer did not exclude the bad years but he took the average of all the bad and good years and as such remission should not be given. Further there is no provision for reduction of peishkush on account of remission. And so the zamindar is against remission. It should be left to his discretion and grace.

Account.—Regular accounts as in Government are kept; all the forms Nos. 1 to etc., are being kept. Once in a year all the accounts are checked when jamabandi is conducted and orders passed.

QUESTIONS Nos. 1 AND 7. Seitur zamindari—Ramnad District:

		Rate	of rent.		NO.10	ur zam	Mari-Ive	minad District.				
		Rate per acre.	Extent.	If waram the share of the produce.	When rates were fixed and their prior History.	Quality of the soil.	Source of irrigation.	Crops usually raised.	Number of Pat- tadars.	Number of under-tenants.	Extent under cultivation by under-tenants.	Average rates paid by under-tenants to Patta dars.
	(1)	(2)	(3)	(4)	(5)	(6)	(7)	(8)	(9)	(10)	(11)	(12)
		ES. A. P.	ACS.									GRAIN. CASH.
				•		SUN	dararaj <u>a</u> pu	RAM VILLAGB.				
Dry	••	0 8 6	741-60 948-84	.: '	}			•				
		Total .	1,685-44	l	Rates fixed from fash 1840, Prior to		fine edge?	Mainly paddy in wet lands. At	K99	Ahout 40 ner cent	About 60 per cent	At an average rate of
Wet	••	19 6 15 6 18 6 11 6 7 6	0 199.00 0 4.30	} } }	that waram system also prevailing, i.e., half the varam and local cesses such as Kalvettu (tank maramat), etc., were collected from the ryots.	••	channels.		50%	of the ryots cul- tivate through under-tenants.	of the extent	Re. 10 per sere for dry. Five kottas of paddy per acre (1 one kotah — 120 Madras measures) for wet.
		Total .	. 860-38	3	J							
			- 	•								
							SOLASERI V	TLLAGH.				
Dıa	••	0 8	0 544-48 0 <u>424</u> -01	; ;	}							•
		Total .		-	Rates fixed from fasli 1840, Prior to		Tanks and	Mainly paddy in wet lands. At	404	40 nor cont of the	ED mon sout of th	e At an average rate of
Wet		•	0 11.81	_	that varam system was also pre- vailing, i.e., half the waram and	••	channels.		024	ryota cultivate through under-	extent cultivat	e Rs. 15 (filteen) in dry
		13 6 15 6	0 59.8:	ι .,	local cesses such as Kaivettu (tank maramat), etc., were collected			On dry lands cotton, cholam, ragi and gingelly and chilies		tenants.	oy under-term	At an average rate of 6 kottas of paddy in wet
		•	0 84.8	<u> </u>	from the ryote.			are cultivated. Sugarcane, plantains also.				lands.
		Total .	748-45	3	j			See Accomp onto A+				
n _				_		1	METTUPATTI	VILLAGE.				
Dry	••	0 8	0 1,111-3 0 6 6-5	0 6 ;.	}							
		Total .	1,177-8	_	<u></u>							
Wet	••		0 8·2 0 21·5	· ''	Rates fixed from fasli 1340. Prior to that varam system was also pre-	••	Tanks and channels.	Mainly paddy in wet lands. At times ragi is also cultivated	42:	ryots have unde	er- extent cultiva	the At an average, rate of ted Rs. 17 per acre for dry
		11 6	0 21.5 0 68.0 0 3.0	2	vailing, i.e., half the waram and local cesses, such as Kalvettu (tank			as second crop. On dry lands, blackgram,		tenants.	by under-tens	At an average rate of Rs. 6 per scre for wet
		17 6 19 6	0 21.4 0 314.0	4	maramat), etc., were collected from the ryots.			cotton, groundnuts gingelly vali, samai, ragi, etc.				iands.
		Total .	. 437-8	<u>.</u> 5	1							

BRITUR VILLAGE.

									STITUT VI	LLAGE.					
	De y	••	••	0 8 0 1 0 0 7 6 0	527-55 784-95 22-20	••									Se
11 Q.P. I	Wet			Total 4 15 0 11 6 0 13 6 0 15 6 0 17 6 0 19 6 0	1,335.00 1.82 68.86 9.32 309.81 1.66 23.65		Rates fixed from fash 1340. Prior to that varam system was also pre- vailing, i.e., half the varam and local crosses, such as Kalvettu, tank maramat, etc., were collect- ed from the ryots.	••	Tauks and channels.	Mainly paddy in wet lands, ragi and cotton in second crop. On dry lands black fram, horse- gram, samel, varagu, ground- nut, gingelly, ragi and tobacco.	512	About 50 per cent of the ryota cul- tivate through under-tenants.	About 70 per cent of the extent cultivate through under-tenants.	At an average rate of Rs. 13 per acre on dry lands. At an average rate of 6 kottas per acre on wet lands.	hur Zamin]
井				Total	415-12)		•	•				,	
37								M	UTHUSWAMI	PURAM VILLAGE.				•	
7	Dry		••	0 8 0 1 0 0 7 0 0 7 6 0 10 0 0	362-40 816-20 0-77 3-68 24-93		Rates fixed from fasti 1340. Prior to that varam also prevailing, i.e., half the varam and local cesses,		Tanks and channels.		480	or the ryots cul-	About 50 per cent of the extent	At an average rate of Rs. 15 per acre for dry	LAND
	Wet	••		Total 11 6 0 17 6 0 19 6 0	707-98 89-56 9-21 352-48	 	half the varam and local cesses, such as Kalvettu, tank maramat, etc., were collected from the ryots.			erop. On dry lands, blackgram, horse- gram, gingelly, cholam, ragi, etc.		tivate through under-tennuts.	cultivate through under-tenants.	lands. At an average of 5 kottas of paddy per acre,	ועעטא
				Total	451-25		J								P
								N	ORTH DEVA	DANAM VILLAGE.			:		ξ
	Dry	٠.	• •	0 8 0 1 0 0 7 0 0	1,039·56 97·76 5·51	••	Rates fixed from fashi 1340. Prior to		Tanks and	Mainly paddy in wet lands and	486	About 40 per cent	About 50 ner cent	. Át an averege rete ef	Ö
	Wet	•		Total 1 8 0 7 6 0 11 6 0 17 6 0 19 6 0	22.59 4.38	••	that varam also prevailing, i.e., half the varam and local ceases, such as Kalvettu, tank maramat, otc., were collected from the ryots.		channels.			of the ryots cul- tivate through under-tenants.	of the extent cultivate through under-tenants.	At an average rate of Rs. 15 per acre for dry lands. At an average rate of 6 kottas per acre on wet lands.	VI T T T T T T
				Total	847-84		•								-
								SOUT	TH DEVADAN	IAM VILLAGE.					ï
	Dry	••	••	0 8 0	55.77	::			m	Materia and the second and	000	11			7.
	Wet	••	••	Total 1 8 0 7 6 0 11 6 0 17 6 0 19 6 0 Total	53-66 4-76		Bates fixed from fasil 1340. Prior to that varam also prevailing, i.e., half the varam and local oesses, such as Kalvettu, tank maramat, etc., were collected from the ryots.	,,	Tanks	Mainly paddy in wet lands and ragl, cotton, etc., in sacond crop. On dry lands blackgram, gin- golly, cotton, etc.	201	of the puttadars cultivate throug under-tenants.	in About to per cent of the extent th cultivate through under-tenants.	At an average rate of Rs. 15 per acre on dry lands, At an average rate of 6 kottas of paddy in wet lands.	777 743
	_				01.00				KOVILOOR V	YILLAGB.					
	Dry	•••	••	0 8 0	149.08	••					***				
				Total	185-58		Rates fixed from fashi 1840. Prior to that varam also prevailing, i.e.,	• •	Tanks	Mainly paddy in wet lands and ragi, cotton in second crop.	880	or the patradars	About 40 per cent of the extent	At an average rate of Rs. 13 per acre on dry	
	Wet	••	••	11 6 0 15 6 0 17 6 0 19 0 0	467-06 7-83 214-85	••	half the varam and local cesses, i.c., such as tank maramat, etc., were collected from the ryots,			On dry lands blackgrain, cotton, rngl,cholam, ctc.		have under- tenants,	have under- tenants.	lands. At an average rate of 6 kottas of paddy per acre on wet lands.	8
				Ţotal	681-95		∤								•

QUESTION No. 2.

Seitur zamindari, Ramnad district. Nothing collected after settlement.

QUESTION No. 3.

Seitur amindari, Ramnad district.

				Se	eitur am	indari,	, К	aı	nnad district.		
Number and name of village					Mame of tank or other water source.				Condition of tank or other water	Amount spens on repairs within the last	Extent of
27122003 0110			·Be-		Ayacut,	Assessm under ayacu	the	•	source.	ton years.	the tank-bed emigned.
(1))				(2)	(3))		(6)	(5)	(6)
# Sundararajapuram						72.S.	١. :	P.		RS. A. P.	
Tanks-								`			
Pudukulam Ekkanam	••	::	•••	••	58·71 284·66	15 19	6 6	000			
Kuravankulam Auderthiraikond	lan.		• •	••	123-97 68-99	15	6	ě			
Elandaikulam Solaseri					8-43 65-90	19 7 15 11 11 15	6	8			
■ Solaseri—					1_80-18	18	6	0			
Tanks—											
Poovaneri Manamakki	• •	••	••	••	164·75 298·44	19	6	0			
Ariyaneri	•••	• • • • • • • • • • • • • • • • • • • •	••	::	5.81 212.73	15 15	6	ŏ			
Mannarmudi	••	••	• •	••	167-86 1 4-69 (15	6 15	0			
■ Mettapatti—					20-)	18	6	Ō			
Tanks and channe	la										
Pirakudi Kalpa				••	9.76	17	6	ō			
Pirakudi (Mettu	ipatti :	and Sei	tur)	••	8 35·25	17	15	Ŏ			
Kadapagudi	••	••	• •	••	182-16	19 4 9 11	6 15 6 6	0000			
Ganapathikulau	n	••	••	••	109-69	11 18 4 18	15 6	0			
4 Seitur—						19	6	0			
Tanks and channe	1s										
Nachadaperi Alagapuri (Sei puram).	tor	and M	uthusy	ami-	153·08 97·35	15 11	6	0			
Umsikulam Chidambaneri	••	••	••	••	86·74 81·11	15 15 17	6 6 6	0	In perfect good con-	35,271 16 0	NU.
Naduvakulam	••	••	••	••	249-19	16 4	6 15	0	r union,		
Toppayan <u>k</u> ulan	١	••			42-67	13 11	6	0			
5 Muthusamipuram	_										
Tanks and channe	al										
Kallarvetti	••	••	••	••	128-42	19 17		0			
Nagaralarkal Sengulam		••	••	••	28.55 56.99	15 11	6 6	0			
Kalpuradu Valavandan (Se puram),	itur 1	and M	uthusai	ni-	83·59 4 38 ·4 7	11 19 19	6	0			
Alagapuri (Seiti	hra Ti	Muthu	esminn	rem).	97-85	17 11 11	6	ŏ	İ		
6 North Devadanau		•					-				
Tanks and channe											
Athupasanam	.,				6-11	19	6	0			
Nagaraikulam Kottayadi Servarankulam	::	••	::	••	387-06 32-48 84-56	19 11 7	6 6 6	0	!		
	• •	••	••	••	94,90	•	0	U			
T South Devadanan											
Tanks and channe Brahmankulam					54-84	11 10	6	0			
Periakulam					586-84	10 19	6	0			
Periakoodan Se	rvai O	orani			21-84	19 17 19	-6	0			
-8 Koviloor-						17	6	0			
Tanks and chan	nols										
Vandyakulam Mutavurkulam	• •	::	• •	•••	338·73 357·81	19 11	6	0			
Sivalaperi Kurukalkulam	•••	•	••	••	83·36 35·17	15 16 15	6	0			
Athupasanam	••	••	••	••	27 ·26	18	Ō	Ŏ,	j		

QUESTION No. 4. Seitur zamindari, Ramnad district.

Weste lands assigned since 1908. Dry. Number and name of village. Extent. Extent. Rate. (2) (8) (4) (1) (5) AOS. BS. A. P. RS. A. P. ACE-11 6 0 1 0 0 70-98-1 Sundararajapuram ... 1.05 15 6 0 0 8 0 13-16 32.13 19 6 0 20.22 Total .. 34.43 103-11 13 6 0 0.98 1 0 0 0.78 2 Solaseri 15 6 0 9.53 19 6 0 0.64 0.78 11.13 Total .. 19 6 0 7-99 0 8 0 4.60 3 Mettupatti 15 6 0 1.81 6 0 10.40 4 Seitur 19 6 0 5 Muthusamipuram 133-69 11 6 0 7.78 0 8 0 1-19 6 North Devadanam ... 1 0 0 0.13 Total .. 7.78 1.32 7 South Devadanam ... 10 6 0 7.89 1 0 0 1.49 19 6 0 0 8 0 0.97 1.18 Total .. 8.86 2 67 15 6 0 8 Koviloor 4.77 0 8 0 18-34 1 0 0 19 6 0 8-63 20-24 Total .. 13.40 38-58

QUESTION No. 6. Seithur zamindari, Ramnad district.

	Fa	ili.		Demand.	Collection.	Remission granted.	Suits filed.	Balance.	
(1)				(2)	(8)	(4)	(6)	(6)	
				RS. A. P.	RS. A. P.			RS. A. P.	
1337				75,907 1 10	75,907 1 10	Nil.	Nil.	Nil.	
1338				93,406 5 8	93,406 5 8	"	,,	17	
1339				81,741 13 2	81,741 13 2	,,	,,	**	
1340		• •		70,671 6 6	70,671 6 6	2)	,,	**	
1341			••	67,728 4 4	67,728 4 4	**	,,	,,	
1342		• •		92,577 13 1	92,577 13 1	17	**	1)	
1848	••			83,061 7 10	83,061 7 10	**	59	40	
1344		• •		79,607 11 6	79,607 11 6	**	**	**	
1345	4.	• •	••	86,491 3 3	75,769 4 1	39	1)	10,721 15 2	
1346	••	••	••	88,283 15 7	19,322 2 1	"	**	68,961 13 6 -	
		Total	~~ '	8,19,477 2 9	7,39,793 6 1	Nil.	Nil.	79,683 12 \$	

QUESTION No. 8.

QUESTION No. 9. Seithur zamindari, Ramnad district.

Mumber and name of the village.		Extent of	forest.		Rat	A		
		Reserved.	Unreser- ved.	Grazing.	Puel.	Manure leaves.	, Other materials,	System of collecting forest fees.
	(1)	(2)	(8)	(4)	(6)	(6)	(7)	(8)
	Seitur Estate (not surveyed villagewar but Estate forest wholly surveyed).	ACS. 22,000	≜08. 258·74	Rs. A. P. Sheep 0 2 0 Bull 0 4 0	RS. A. P. Headload O O 6			d. Within the reserve area. System hitherto adopted by permits.

W.B.—For grazing within the area comprised in O.S. No. 56/1906 on the file of the District Munsif of Srivilliputtur, no fee is collected.

The said area is about 2,500 acres. In the rest of the forest, grazing fee is collected at 4 annas per head of cattle per annum and annas 2 per sheep. (The procedure prescribed in forest manual is observed.)

QUESTION No. 10. Seithur Zamindari, Ramnad district.

			Extent	of private lands.	Whether old			
Number and name	OT MIG	ATTURO.	•	Wet.	Dry and garden,	Tope.	or of recent origin.	Nature of acquisition.
(1)				(2) A08.	(3) A05	(4) A08,	(5)	(6)
1 Sundararajapuram		••		161-21	85.42		1	
2 Solaseri				123-35	71.82		1	
3 Mettupatti				102.83	144-20		}	
4 Seitur	• •		• •	248.63	161-57			
5 Muthusamipuram			• •	176-52	104-60	47-11	∤01d.	Old.
6 North Devadanam	• •			99-17	70-37		ì	
7 South Devadanam		• •		92.71	33-64		1	
8 Koviloor	• •	• •	••	• •	11.88	• •	j	
		Total	••	1,004-42	683-50	47-11		

Sunnad-i-Milkieut Istimrar or deed of permanent property granted by the Right Honourable Edward Lord Clive, Baron Clive, etc., Governor in Council of Fort Saint George on the part of the Honourable the United Company of Merchants of England Trading to the East Indies to Terrevana Taven, Zamindar of Shattoor.

It is known to the Zamindars, Talookdars, Merassydars, Ryots and all cultivators of land in the territories subject to the Government of Fort Saint George, that from the earliest until the present period of time, the public assessment of the land revenue has never been fixed; but that according to the established practice of Asiatic Government, the assessment of the land revenue has fluctuated without any fixed principles for the determination of the amount; and without any security to the zamindars, or other persons for the continuance of a moderate land tax. On the contrary, frequent enquiries have been instituted by the Ruling Power, whether Hindoo or Muhammadan for the purpose of augmenting the assessment of the land revenue; and it has been customary to regulate such augmentations by the enquiries and opinions of the local officers appointed by the ruling power for the time being. In the attainment of an increased revenue on such foundations, it has been usual for the Government to deprive the zamindars, and to appoint persons on its own account to the management, of the Zamindaries thereby reserving to the ruling power the implied right, and the actual exercise, of the proprietary possession of all lands whatever. It is obvious that such a mode of administration must be injurious to the permanent prosperity of the country, by obstructing the progress of agriculture population, and wealth; and destructive to the comfort of individual persons by diminishing the security of personal freedom, and of private property.

2. The British Government impressed with a decesense of the injuries arising to the state and its subject from the operation of such principles, has resolved to remove from its administration so fruitful a source of uncertainty and disquietitude to grant to zamindars, and other landholders, their heirs, and successors, a permanent property in their land in all time to come; to fix for ever a moderate assessment of public revenue on such lands, which shall never be liable to change under any circumstances; to institute Courts of Judicature for the protection of these valuable rights; and to secure to every description of its native subjects under the operation of fixed and defined laws, the free exercise of the religious institutions, and domestic usages of their ancestors.

- 3. In conformity to the principles the assessment of your zamindary has been fixed from the commencement of fasli 1212 at the annual sum of Star Pagodas 3,583, three thousand five hundred and eighty-three shall be fixed, and is hereby accordingly declared by this Sunnud to be the permanent Jummah of your zamindari payable in the current coin of the Province, in fixed monthly instalments, agreeably to the separate kistbundy signed by you.
- 4. This permanent assessment of the land tax on your zamindari exclusive of the revenue derived from the manufacture and sale of salt, and saltpetre; exclusive of the Sayer or duties of every description, whether by Sea or Land the entire administration of which the Government reserves to itself; exclusive of the Abkari or tax on the sale of sprituous liquors, and intoxicating drugs exclusive of the excise which is or may be levied on commodities or articles of consumption; exclusive of all taxes personal and professional, as well as of those from Markets, Fairs and Bazaars; exclusive of Lakheraj lands (lands exempt from the payment of public revenue) and of all other alienated lands paying a small quit-rent (which quit-rent unchangeable by you, is included in the assests of your zamindary); and exclusive of all lands and Russooms heretofore appropriated to the support of Police establishments. The Government reserves to itself the entire exercise of its discretion in continuing or abolishing, temporarily or permanently, the articles of revenue included, according to the custom and practice of the country, under the several heads above stated.
- 5. You shall regularly pay in all seasons the amount of the permanent assessment above fixed. The remissions which have occasionally been granted according to the custom of the country on account of drought, inundation, or other calamity of the season, shall now cease and never be revived; and if (God forbid) you should fail to discharge your engagements, your zamindari and your personal property shall be answerable for the consequence of such failure.
- 6. In this event your personal property will be liable to the attachment in the first instance; and your lands will ultimately be liable to be sold and transferred from you for ever, for the payment of the public revenue. But under the moderate terms of the assessment on your zamindari, this event can never happen except in consequence of your own default; for the Court of Judicature will protect you against such an injury, unless warranted by your failure.
- 7. You shall be at liberty to transfer, without the previous consent of Government, or of any other authority, to whomever you may think proper either by sale, gift, or otherwise, your proprietary right in the whole or in any part of your zamindary; such transfers of your land shall be valid and recognized, by the Courts and Officers of Government, provided they shall not be repugnant to the Muhammadan or the Hindu laws, or to the Regulations of the British Government; but unless such sale, gift, or transfer shall have been regularly registered at the office of the Collector, and unless the public assessment shall have been previously determined and fixed on such separated portions of your estate by the Collector, such sale, gift, or transfer shall be of no legal force or effect nor shall such transaction exonerate you from the payment of any part of the public land tax assessed on your entire zamindari previously to such transfer; but your whole zamindari shall continue to be answerable for the total land tax in the same manner as if no such transaction had occurred.
- 8. In the event of the sale of any part of your zamindari for the liquidation of arrears of the assessment; or in satisfaction of the decree of a Court of Judicature; or in the event of the transfer of any part of your zamindari by gift, sale, or otherwise you shall furnish the Collector with true and correct accounts of your entire zamindari, and of the portion of your zamindari to be so separated, for a period not less than the three years preceding such sale or transfer, in order that the due proportion of the public revenue may be fixed thereon. The assessment to be settled on the separated parts of your lands, shall always bear the same proportion to the actual produce of the separated portion, as the total permanent Jummah on your zamindari bears to the actual produce of the whole zamindari. So that if the accounts to be furnished by you should be correct no partial assessment can happen; nor any encrease of the fixed jummah be ever made, under whatever changes or improvements your interests, or your pleasure may lead you to introduce into the zamindari.
- 9. Although you shall have free right and liberty to transfer by sale, gift, or otherwise, any part of your zamindari not repugnant to the Regulations of Government, yet it shall not be competent for you, nor for any zamindar to form any part of your lands into a separate estate paying its jummah directly to Government, unless the public assessment on such separate estate shall amount to the annual sum of five hundred Star Pagodas (500) and upwards.
- 10. In order that you may at all times be enabled to comply with the conditions of the 8th Article of this Sunnud, by which you are bound to furnish true and correct accounts of your zamindari when required by the Collector you shall support the regular and establish-

ed number of curnams in the several villages of your ramindari. The curnams shall be appointed from time to time by you; and shall obey all regular orders issued by your authority; but they shall not be liable to be removed from their offices, except by the sentence of a Court of Judicature. In the event of your having, or of your under-farmers, tenants, or ryots, having cause of complaint shall at liberty to institute at your own peril a suit in the Adaulut of the Zillah, for purpose of bringing such curnum to trial and punishment, but in the event of your dispossessing a curnum of his office without such previous regular process you shall be liable to make such satisfaction for the injury as the Adaulut of the Zillah may decree. Where a curnum may be dismissed from his office by the sentence of a Court of Judicature, you shall in the first instance select a successor from the family of the last incumbent, provided any member of that family shall be capable of the duty of curnam, but if no member of it shall be capable of discharging that duty, you shall exercise your discretion in the appointment of a proper person. The name of the person appointed to success shall be reported to the Collector.

- 11. The Government having charged itself with the maintenance of the Police of the country will defray the entire expense of that establishment; you shall nevertheless aid and assist its officers in apprehending and securing offenders of all description, and you shall enquire and give notice to the Magistrates of all robbers or disturbers of the public peace who may be found, or who may take refuge in your zamindari.
- 12. You shall enter into engagements with your ryot either for rent in money or in kind; and shall within a reasonable time grant to each ryot a Pottah or Cowle clearly defining the amount to be paid by him and explaining every condition of the engagement; and you shall grant or caused to be granted regular receipts to the ryots for all discharges in money or in kind made by them to you, or for your account. If after the expiration of a reasonable period of time from the execution of your Cabooleat you shall neglect or shall refuse to comply with the demand of your under-farmers or ryots for the Pottahs or receipts abovementioned, you shall be liable to be sued in the Adaulut of the Zillah; and you shall also be liable to such damages as may be decreed by the Adaulut to the complainant.
- 13. The foregoing conditions contain an abstract of the obligation and duties which you shall incur, and of the rights which you have acquired under the new constitution erected for the security, protection, and prosperity of the subjects of the British Government. But for the enlargement of the constitution, and for the improvement of the condition of the people, the Governor in Council will continue from time to time to enact such regulations, as experience may suggest, or the progress of the human affairs render necessary. Such regulations will be administered by independent judges in constituted Courts of Judicature, governing their decisions by the laws only. The decrees of those Courts will be founded on the regulations of Government, printed, published, and translated for the information, and security of its subjects; and on the institutes of the Hindu or Muhammadan laws, which are also open to enquiry, of all persons; the proceedings of the Adaulut will be held in open Courts accessible to persons of every description; all parties will be at liberty to attend to their own interest by their presence in the Courts during such proceedings; or to employ their vakils with such instructions regarding the mode prosecution or defence, as may appear to be most eligible to themselves; the sentences of the Courts will be pronounced in the same public manner; and executed by civil authority without the interposition of military force; the Collectors and other public servants of the Government will be compelled to appeal to the Courts of Judicature for the adjudication of all cases, in which by virtue of their office they may be parties; and finally, the greatest practicable degree of security has been extended to the native subjects of the British Government by the establishment of a generation of appeals from the Zillah Court to the Provincial Court; and from the Provincial Court to the Court of Sudder Adaulat at the Presidency; from the Court of the Sudder Adalat to the Governor-General in Council and in the of Bengal.
- 14. Being therefore sensible of the benefits conferred on you by these institutions, and confident of enjoying the fruit of your Industry, you shall be punctual in your engagements with Government, you shall conduct yourself with good faith towards your ryots, whose prosperity is inseparably connected with your own; you shall treat them with tenderness and encourage them to improve and extend the cultivation of the land, and lay the foundations of your own happiness in the permanent prosperity of your zamindari.
- 15. Continuing to perform the above stipulations and to perform the duties of allegiance to the British Government, its laws, and regulations, you are hereby authorized and empowered to hold in perpetuity to your heirs, successors and assigns at the permanent assessment herein named, the zamindari of Seitur.

Given in Fort St. George this twenty second day of April 1803 by and in the name of the Right Honourable the Governor in Council.

(Signed) CLIVE.

Memorandum by Mr. T. Narayanaswami Mudaliyar, Agent to the Zamindar of Kakalur, Chingleput district, dated 4th January 1938.

- I. Wet lands in this zamin are classified into five tarams and dry into four tarams. The rent according to the taram for the wet lands is-
 - (1) Taram Rs. 10
 - (2) Taram Rs. 8-8-0 (3) Taram Rs. 6-4-0 per cawnie (132 cents) for all crops.

(4) Taram Rs. 5-4-0 (5) Taram Rs. 4

The rent according to the taram for punja lands-

(1) Taram Rs. 3-8-0)

(2) Taram Rs. 2-8-0 (3) Taram Rs. 1-12-0 (per cawnie) for all crops.

(4) Taram Re. 1

No rent is paid in kind.

Existing rates are in force from 1865.

II. Customary levy collected; Vetti Meri; Cesses-Education cess, land cess, besides pesh kist.

III. (1) One tank only.

(2) Kasam.

Condition of the above—Good. The zamindar spends about Rs. 200 towards their maintenance. The tank-bund is maintained by the District Board of Chingleput, whose Road A-2 is laid on the bund.

IV₄ Nil.

V. As maintained by the Government.

RS. A. P. 4,006 12 6 VI. Demand 3,272 7 11 Collection. 734 4 7 Balance

VII. 133 out of 410 pattadars sub-lease their lands and realize on an average 20 to 60 markals (of 8 Madras measures each) per cawnie or 132 cents.

VIII. Nil.

IX. Nil.

X. 25 acres of dry land recently assigned and acquired by private sale for construction of bungalow, etc.

XI. Surveyed by Government in 1934 not yet brought into force.

Letter from Sri K. Vaidyanada Mudaliyar, Egaboga Mirasidar, Nerumbur (via) Tirukkalikundram, Chingleput district, to the Secretary to the Madras Estates Land Act Committee, dated 27th April 1938.

I am the Egaboga Mirasidar of Nerumbur village in the Chingleput district. I own in Nerumbur 303 cawnies of wet land, 129 cawnies of dry land and 51 cawnies of Government inam land.

I wish to bring to your kind notice that certain sections in the Estates Land Act should be amended and if they are not speedily done, the poor ryot in zamin villages will be subjected to undue hardships.

Commutation—As interpreted by the Estates Land Act—The undue hardship it brings to bear upon the ryot in zamin villages—A concrete example.

I. (a) For a long time the Zamindar of Nerumbur was himself the owner of the kudivaram in all ryoti lands. He sold the zamin right to one Sri M. Vedachala Mudaliyar by a deed of sale and the mirasi right to me for Rs. 75,000 in 1926 by a deed of agreement. There was a subsequent sale of mirasi right by the old zamindar to the above said Sri Vedachala Mudaliyar and a suit for specific performance was filed by

me. During enquiry a receiver was in possession till about the end of 1936 and he used to lease out the lands for cultivation. Subsequently I got possession of the mirasi right of Nerumbur village and the abovementioned lands are now in my possession.

- (b) Bitter animosity between the present zamindar, Sri M. Vedachala Mudaliyar, and myself arose as a result of litigations regarding the ownership of the above lands and these litigations cost me not less than Rs. 50,000. Tenants were dissuaded by the present zamindar from cultivating my lands and they were assigned communal lands (by the zamindar) in Nerumbur for enlisting their services as against me. All possible attempts were made to prevent proper cultivation of the lands by me and efforts were made by the zamindar to spoil my crops. So I was driven to the necessity of bringing tenants from distant places to cultivate my lands.
- (c) Formerly the tenure in Nerumbur village was waram when the then zamindar owned kudivaram right also. He was then cultivating the lands himself and leasing them to tenants at will on his own terms. Warachattam fixes the proportion as half and half but claim was made by the present zamindar of Nerumbur for 5-8-2 for himself and 4-3-6 per ten kalams for me and this claim was upheld by the court.
- (d) The soil in the Nerumbur village is a poor quality and the sources of irrigation precarious and are not kept in proper repair by the zamindar. The total extent that should be irrigated by all the three sources of irrigation in Nerumbur is about 354 cawnies including 51 cawnies of Government inam lands. About 200 cawnies of wet land and 100 cawnies of dry land are left every year uncultivated for want of water caused by imperfect irrigation sources which should be maintained by the zamindar. Though I pay the Zamindar of Nerumbur about Rs. 6,000 every year and while he pays a pesh kist of Rs. 1,246-14-8 only including land-cess not only for Nerumbur but also for Pattra-kalani village, he does not spend any amount worth mentioning to keep the water-sources in good condition. That the irrigation sources are in a state of disrepair is a fact which has been proved by me in the Sub-Collector's Court, Chingleput. Even to-day the abovementioned irrigation sources remain in the same state.
- (e) After the purchase of the zamin rights by the present zamindar, Sri M. Vedachala Mudaliyar, he was collecting waram from the lessee under the Receiver. For some years the zamindar's partner in business and his relative, one Sri Vadamalai Mudaliyar, was the lessee till fasli 1342. There was failure of crops during these years and waram was paid on the actual yield which was very poor. After fasli 1342 I was the lessee during which period also there was failure of crops. The zamindar filed a suit for damages alleging me of improper and irregular cultivation and deliberate non-cultivation. However, the suit was dismissed which entailed me a lot of expenditure.

Next the zamindar filed a commutation suit against me. The Sub-Collector made a local inspection of the village lasting about four hours, between 8 and 12 a.m. during which short period he was supposed to have inspected the condition of the soils of the entire village consisting of 354 cawnies and also the condition of the water-sources one of which is river channel of eight miles in length. As a result of this inspection he gave judgment classifying wet lands into three tarams fixing the rent at Rs. 21, Rs. 17, and Rs. 13-8-0 per cawnie and dry land into a uniform single taram at Rs. 5 per cawnie and Rs. 17 per cawnie for mango topes. The judgment was based purely on a casual inspection and not based on proper acceptable materials. Documents in the possession of the zamindar and the ex-zamindar who is a friend of the present zamindar, which show the collection amounts of previous years were suppressed and not produced in court. However, I have proved in the Chingleput Sub-Collector's Court that the gross yield for the lands in Nerumbur is about 2 to 8 kalams per cawnie in wet lands and about 2 kalams of ragi and varagu in dry lands. Even the Sub-Collector in the judgment has stated that sufficient materials were not available to commute waram tenure into cash tenure and hence he adopted rough and ready methods. The road-cess accounts submitted by the Zamindar to the Collector in previous years which are vital records for the commutation suit and which show Rs. 4 an acre were totally ignored and rejected. This is a clear case which proves that the commutation as done by the Sub-Collector is arbitrary and causes untold hardships on the tenants. While during waram tenure the tenants were liable to pay only waram on lands cultivated by them during that year, they, after commutation, had to pay rent even for lands which remain uncultivated for want of water due to defective irrigation sources kept in a state of disrepair by the zamindar.

An appeal to the District Judge was made against the commutation and he reduced the rates very slightly. He fixed Rs. 19, Rs. 15-8-0 and Rs. 12-8-0 for the three tarams of wet land and Rs. 5 for dry land and Rs. 7-8-0 per cawnie of mango topes. For second crops, rents at half the above rates were fixed.

Nerumbur Zamin?

- (f) It is a well-known fact, and the Sub-Collector is also of opinion, that lands having the same quality of soil as in Nerumbur with the same irrigation facility in ryotwari villages have been assessed at Rs. 9 per cawnie as against Rs. 19 per cawnie in Nerumbur.
- (g) The inam lands in Nerumbur village which have the same irrigation facility as the other lands in Nerumbur are only assessed at Rs. 7 and Rs. 7-8-0 per acre.
 - Rents prevailing in the adjoining villages of Nerumbur—Both ryotwari and zamin villages—Are considerably less as compared to the commuted rent of Nerumbur.
- (h) In zamin Kunnavakkam adjoining Nerumbur owned by the Zamindar of Nerumbur himself as a better soil and better and steadier irrigation facilities. There are five tarams with rates as Rs. 8-8-0, Rs. 7-8-0, Rs. 4-10-0, Rs. 3-10-0, Rs. 1-9-0 for both crops. Dry lands have been classified into two tarams at Rs. 2 and Re. 1 per cawnie.

In zamin Sooradimangalam, another village adjoining Nerumbur also owned by the Zamindar of Nerumbur, wet lands are divided into two tarams and assessed at Rs. 8 and Rs. 5 per cawnie including second crop and dry lands at a flat rate of Rs. 1-12-0 per cawnie

In shrotriyam Lathur village also adjoining Nerumbur with good irrigation sources the wet lands are assessed at Rs. 6-1-0 per cawnie compounded and dry lands at Rs. 1-4-0 per cawnie.

In the adjoining Government villages of Veerapuram and Ayapakkam the rates for nanjai lands are at Rs. 5-9-0, Rs. 5-1-0, Rs. 4-3-0, Rs. 3-14-0, Rs. 2-11-0 and Rs. 2-8-0, all compound rates and for dry lands Rs. 1-10-0, 12 annas, 8 annas and 6 annas.

- The total commuted rent payable for the whole of Nerumbur is about Rs. 6,000 whereas the total income to the mirasidar even in the most favourable years when waram tenure was in vogue did not exceed Rs. 2,000 and this fact was proved by me by previous records in the court. Every year I have to pay the exorbitant sum of Rs. 6,000 to the zamindar whether there is rain or no rain and irrespective of the condition of the irrigation sources which are always in a state of disrepair—as it is so even to-day.
- (j) The case of Nerumbur as regards commutation is a typical one which clearly shows how the commutation section of the Estates Land Act has been misused at the expenses of the poor tenants. I request you to take suitable measures not only to set aside such wrong and arbitrary commutations which have taken place but also to amend the Estates Land Act so as not to give room for such arbitrary commutations to take place, by allowing the disputes to be settled in the civil court only under the Civil Procedure Code and not in the Revenue Divisional Courts, or, by appointing a committee consisting of two ryots and two zamindars and two judicials.

Deplorable condition of the irrigation sources in zamin villages—A concrete instance.

- II. The irrigation sources in Nerumbur village are as follows:-
 - (1) Palar river channel.—The channel is about 8 miles in length requiring constant attendance like digging, silt clearing and pondy work. The pondy work which has to be attended to by the zamindar every year has been neglected for the past 50 years. As a result of this the channel is blocked up and water does not flow freely. There are big breeches in the channel which have to be closed by the zamindar but this also has been neglected. Zamindar deliberately keeps the channel in a state of disrepair knowing fully well that I will have to pay him the total rent of Rs. 6,000, since the rent has now been commuted.
 - (2) Thangal eri, Hissa tank and Annamalai putheri tank are all in very bad condition, and a petition according to the Act was filed by me some two years ago with the Collector and still no repair has been done, though every year I have been paying Rs. 6,000 to the zamindar.

In spite of the Collector's order some six months ago to carry out certain repairs the zamindar has not yet carried out the repairs.

In this connexion I wish to bring to your notice that the tenant under a zamindar can only apply to the Collector according to the present Estates Land Act to issue orders to the zamindar to have the irrigation sources repaired and this procedure takes about two to three years before the zamindar carries out the repairs to the irrigation sources and during this period the tenant has to pay the rent due to the zamindar in full and is not in a position to claim damages from the zamindar for losses sustained, though the zamindar can claim damages under the Act for improper cultivation from the tenant.

Memorandum by the Joint Zamindar of Yelumalai estate, Madura district. Statement I showing the rates of rent prevailing in villages in the estate of Yelumalai, Madura district.

Wei (tank		_		ardei (clis)			Dry (Manava	ırl).		Whether rent is	Nature and	l number of crops m	aised on	Date since which the existing rates	Whether the rent was	.
Taram and quality of the soil.	Rate er acre		Taram and qual of the so	ity	Rate per acre		Taram and quality of the soil.	Rate per acr	.	paid in kind or in cash.	Wet.	Garden.	Dry.	of rent have been in force and their prior history.	enhanced and if so, when and how?	Remarks.
(1	45. A.	₽.		(2)	že, "	70	(3) Bs. A	_	(4)		(5)		(6)	(7)	(8)
1-ம்த⊄ம்	8 5	4	ទព្ធភាព			••	ாதன் ரி ஞ்			பணம்	நெல், கொடிக்	வெள்ளேச் சோ	சொக்குச் சோ	•	இர்வை உயர்த் தப்படவில்லே.	இந்த துடீனில் நஞ்சை தோட்
3-ம் <i>தர</i> ம்	7 7	-	இர்வை		2 14	4	சை. I-ம் தரம்.	1 12	0		கால், வாழை கரும்பு, ராகி,	னம், ராசி, புகையிஜீல,	எம், வரகு, ராச், குதிரை	றுக்கு கால மஃன	தப்பட்டைல்.	டம் 2-க்கும்
3-ம் தரம் 4-ம் தரம்	6762	-	••		••		2-ம் தாம்.	1 2			வெள்ளேச்	கத்தரி, பின	வா ளோ , சாமை	1272:-ம் ⊔ச		கோட்டைக்கண்க் கு பதிவ, புஞ்
5 - ம் தரம் .	5 11	8	••		• • • • • • • • • • • • • • • • • • • •		3-ம் தரம். கண்டேத்	0 10			சோனம்.	கா ய், உ ள் வி , வாழை,	திறன, கா ணைம்,	லி முதல் இந்த பேட்		சை, கண்டேத்
6-ம் தரம்	4 15	0	••		• •		த ம் புஞ்					பருத்தி.	பருத்தி.	ருப்பு இர்		தம் புஞ்சை 2-க்கும் சங்கிலி
7-ம் தரம்	4 5						கை. 1-ம் தாம்.	1 2	8					ங்மு⊊த ் ற ு வை உழ்பட்		கணக்கு. கோட்
8-ம் தரம்	3 2		• •				2-ம் தரம்.	0 18	5 0							டை என்பது
9-ம் தரம்	1 13	2					3-ம் தரம்.	0 1								1 erásit 62
10-ம் தரம்	0 14	7	• •				4-ம் தரம்.	Ŏ Î								சென்டு. சங்கிலி
•							5-ம் தரம்.	ŏ								என்பது 3 ஏக்கர்
							6-ம் தாம்.									64 சென்டு.

Statement II showing the number of tanks and their condition and extent of ayacut under them in the estate of Yelumalai, Madura district.

	Name of tank.	Name of village in which the tank is situated- (2)	Present condition.	Ayaout area.	Extent assigned in tank-beds.	Amount spent for the improvement of tanks shown in column 1. (6)	
1	பெரியகுளம் கண்மாய்		நல்ல ஸ்திதியிலிருக்கிறது	(4) AGS. 410-05	(5) A08. 17·06 ີ	RA, A, P.	•
3	கணக்கன் குபைப் பெரிய கண்மோய் தாதன் குபைப் கோட்டைபைட்டி கண்மாய்	எழுமில்	நவை வத்தியவருக்கற்று ஜெ ஜெ ஜெ	289-86 459-02 142-86	22.51	340 9 6	ஒவ்வொரு வருஷங்களிலும் ஏற்படும் மராமத்துக்க‱ செய்து வரப்படுகிறது. 1937-ம் வருஷத்தில் 4-வது லக்க தாதன குனம் தலிர மற்ற (4)-நானகு கண்மாய்களுக்கும் செவவு செய்ததைமட்டும் கணக்கிடப்பட்டிருக்கிறது.

	In the or	Moe.			In the vi	lage.			System of accounting.
1 2 3 4 5 6 7 8 9	(1) வரவு இலைவு கிட்டா பேபோடு இருசால் நாமா பொயிட் புக் கரண்டு சிஜின் டர் உத்திரவு பையில் சம்பள ரோக் டி. கி. பி. புக் 1 நம்பர் கிட்டா		•••	 1 2 3 6 9 10 11 12 13	(2) தவின்ன அடங்கல் பட்டா டிரான்ஸ்பர் கைபீதுகள் செடைகணக்கு இனவழி பட்டா முச்சலிக்கா கோஸ்பாரா தண்டல்	•••			(4) கவர்ண்டுமண்டு முறையை அனுசரித் து கணக்குகள் வைக்கப்பட்டிருக் தெது.
				15	இருசால் நாமா	• •	• •	٠.,]

Statement IV showing the demand, collection and balance of rent (kist) from each village in the estate of Yelumalai, Madura district.

							Fagli 1	44.						Fasli 1345.	-	· · · · · · · · · · · · · · · · · · ·	<u> </u>	Paeli 1846.		Arrear till the
	Number and name (1)	of village.		Dem:			Colle	otion (8)	•	Balance on 1st January 1938. (4)	Dem (5			Collection.	•	Balance on 1st January 1938. (7)	Demand.	Collection.	Balance on 1st January 1988. (10)	end of fasil 1348 as it stood on lat January 1988, (11)
				B4.	Δ.	P.	Bs.	A. 1	٠.	Rs. A. P.	Rø.	A. 3	P.	Rs. A.	P.	RS. A. P.	Ra. A. P.	Rs. A. P.	Es. A. P.	RS. A. P.
1	எமுமலே சொமம்			3,976	6	3	3,698	10	4	277 11 11	4,069	0	1	3,574 11	8	494 4 5	4,243 8 10	2,413 10 0	1,829 14 10	426 11 10
	பேரையம்பட்டி			818	14	7	796	12	0	22 2 7	852	0 1	0	780 2	-	71 14 7	977 9 10	435 3 4	542 6 6	28 6 0
3	சீ லநாயக்களபட்டி			882	3	9	845	1	LO -	37 1 11	991	5	1	870 2		121 2 2	1,106 13 11	593 12 6	513 1 5	975
4	ஆத் தங்கன ரபட்டி		٠.	1,564	. 2	2	1,515	2	8	48 15 6	1,627	8	0	1,447 10		179 8 8	1,616 14 2	992 3 9	624 10 B	27 3 5
5	நல் தா <i>து</i> நாயக்கின்			548	14	2	524	9	0	24 5 2	592	5 1	.0	542 14	4	49 7 6	609 14 2	347 14 5	261 15 9	18 9 9
6	உத்தப்புரம் தொம			2,174	. 1	1	2,143	5	8	30 11 5	2,178			2,026 10		151 9 5	2,186 12 3	1,237 2 5	949 9 10	69 1 1
7	அம்மாபடம்			416	11	9	387	9	0	29 2 9	433	10 1	0	397 4	10	36 G O	428 10 8	263 4 7	165 6 1	88 1 8
8	கோப்பைபட்டி	••	• •	644	9	7	625	15	2	18 10 5	. 683	6	8 -	642 15	9	40 6 11	655 11 11	.399 .9 5	256 2 6	76 4 2
	(மொத்தம்	•••	11,025	15	4	10,537	1	8 -	488 13 8	11,427	3	9 	10,282 8	1	1,144 11 8	11,825 15 9	6,682 12 5	6,143 3 4	743 13 4

Statement V showing the number of under-tenants and the amount realized by the pattadars by subletting their lands in the estate of Yelumalai, Madura district.

			Total	How	Wet ((tanks).	Garder	ı (wells).	Dry (n	ianavari).		
	Number and name	e of vi	llage.	number of patta- dars.	pattadars have sublet.	Number and nature of crops raised.	Amount realized per acre by the pattadar by subjetting.	Number and nature of grops raised.	Amount realized per acre by the pattadar by subletting.	Number and nature of crops raised.	Amount realized per acre by the pattadar by subletting.	Remarks.
	(1)			(2)	(3)	(4)	(5)	(6)	(7)	(8)	(9)	(10)
	_						Rs. A.		Es, A,		RS. A.	
1	வமுமலே தொமம்		• •	 1,046)				· -			(
2	பேரையம்பட்டி			256								
3	சில்நாயக்குன்பட்டி.			 255	ĺ							1
4	ஆத்தங்கரைபட்டி.			 319								
5	நல் தா துநாயக்கன்பட்டி	<u>q</u>		 238	} (මූක්දින.	••	• •		• •		• •	ஜயீன் பட்டாதார்கள் தங்கள்
6	உத்தப்புரம்	٠		 364	[es	•						நிலங்களே மற்றவர்களுக்கு
7	அம்மாபட்டி			 207	1							விட்டு தீர்வை வசூலிப்பது
8	கோட்டைபட்டி		••	 171	1							க டையா <i>த</i> ு.
		பெ	ள <i>த்</i> தம்	 2,856			•					
			- نع ند : -	 	J							`

Statement VI showing the rates of rent prevailing in respect of enfranchised whole or minor inam lands comprised in the villages of Yelumalai, Madura district.

Remarks.	r acre.)	nams. (Rate p	Service i	er acre.)	layam. (Rate p	Dharmac	per acre.)	layam. (Rate	Brahmad	per acre.)	saam. (Rate	
(6)	Dry.	Garden. (4)	Wet.	Dry.	Garden. (3)	Wet.	Dry.	Garden. (2)	Wet.	Dry.	Garden. (1)	Wet.
,-,		1.9			ν-,			(-/		RS. A. P.	1-7	Rs. A. P.
(1) லக்கம் தேவஸ்தானங்களுக்கு விடப்பட்,			• •	••	••	• •	• •			1 14 4		8 5 4
டிருக்கிற நிலங்களுக்கு தவிர (2), (3)	• •		• •	• •	• •				• •	1 12 0	••	6 2 9
(4) லங்கங்களுக்கு திர்னவ இல்லே.		• •	• •	• •	••					194		
										1 2 8		

Statement VII showing the extent of forests in the estate of Yelumalai, Madura district.

.	Name of hills,		Extent.	•		T) - 4 -	•	Other sundry forest	The second secon
				Catile.		Rate	per	fees, if any, with details.	Remarks.
	(2)		(8)	(4	4)			(5)	(6)
••	பேரையம்பட்டி மூல சீல் நாயக்கன்பட்டி மூல நல் தாது நாயக்கன்பட்டி மூல உத்தப்புரம் மூல அம்மாபட்டி மூல்	·· ·· ·· ··	2,501-02 6,190-06 729-25 907-10 1,057-76 1,064-70	மாடு ஒன் றுக்கு வெள்ளா டு சேம்ம றி ஆடு 		0 8	0	} ලුණකීන	இடுல் கண்ட வின் தீர்ணங்கள் அந்தந்த இராமம் உடங்கல்கலில் சங்கிலி கணக்காக இருக்கிறது. 10,000 எக்கர் சிரைவு பாரடைபாகவும், 3,000 எக்கர் அன் சிரைவு பாரஸ்டாகவும், பாரன்டு ஆக்டில் தாக்கல் செய்யப்பட்டிருக் இறது.
	••	கஸ்பா சிராமம் மில பேரையம்பட்டி மில சில்நாயக்கன்பட்டி மில நல்தாதுநாயக்கன்பட்டி மில உத்தப்புாம் மில அம்மாபட்டி மில	கஸ்பா சிராமம் மீல பேரையம்பட்டி மில சில் நாயக்கன்பட்டி மில நல்தாதுநாயக்கன்பட்டி மில உத்தப்புரம் மில	கஸ்பா சிராமம் மி	கஸ்பா சிராமம் மி	கஸ்பா சிராமழ் மீல	(2) (3) (4) A08. B8	கஸ்பா சிராமம் மீஃ	(2) (3) (4) (5) AOS.

Statement VIII showing the extent of pannai lands (private lands) in the estate of Yelumalai, Madura district.

							Extent.		Whether old
	Number and name of	village.		Name of pannal.		₩4.	Garden.	Dry.	or recent origin and the nature of acquisition.
	(1)			(2)		(3)	(4)	(5)	(6)
	1-2					ACS.	ACS.	≜CS.	
1	வ்வாரிக் செவ்வுரை			புஞ்சை தோப்புகள்			1-10	17-23	}
2	பேரையம்டட்டி இராமம்							4.27	Ì
- 3	சீல்நாயக்கணபட்டி						• •	0.57	
5	நல் <i>தா</i> அநாயக்க ைபட்டி			•		• •		1.59	
- 6	உத்தப்புரம்	• •			• •	60-54	0.61	3.70	}பழையது.
. 7	அம்மாப்படி	••	• •	••	• •	• •	• •	2.16	
				மொத் தம்	••-	60-54	1.71	29-52	

2. பட்டா, முச்சலிக்கா, காகிதம் வகையரா சாதல்வார் சிலவுக்காக பட்டா ஒன்றுக்கு (ரூ. 0-0-9) பைஸ் ஒன்பது வீதமும்.

நஞ்சை நிலங்களுக்கு கோட்டை 1-க்கு (1 வக்கர் 62 செண்டு) குளம் வெட்டுக்காக (ரூ. 0–8–0) எட்டு அணு வீதமும் வசூலிக்கப்பட்டு வருகிறது.

- 4. මූුන්දීක.
- 11. இക്കു.

V. I. M. SANKARAPANDIAN, J. Zamindar.

Uthumalai estate—Tinnevelly district, Mathumalai etc., villages.

ஜமீன் குடிகளுடைய நன்மையைக்கருதி அவர்களுடைய கஷ்ட நஷ்டங்களே விசாரித்த ஏற்பட் டிருக்கும் எஸ்டேட் ஆக்ட்டை திருத்துவதற்காக ஏற்படுத்தியிருக்கும் "பிரகாசம் சமிட்டி" அவர் கள் முன்புக்கு ஜமீன் குடிகள் தெரியப்படுத்தவேண்டிய முக்கியாம்சங்களேபற்றி யோசிப்பதற்காக சிலர்களுடைய வேண்டுகோளின்படி காவலாகுரிச்சி பக்கமுள்ள அம்மையூத்து தோப்பில் நாளது 1938-ம்ஞி) பிப்பரவரியீ 18வ வெள்ளிக்கிழமை காலே 11-மணிக்கு கூடி அடியிற்கண்ட கிராமத்தா ரவர்கள் தீர்மானித்த மீட்டிங்கின் தீர்மானங்கள்:—

ஊத்தும**ீல ஐபீன்** ரயத்துக்கள் வந்திருந்தவர்களில் ம-*m-m-*ஸ்ரீ சு. கி. இராமலிங்கம் பிள்ள அவர்களே இந்த கூட்டத்தில் தூலவராகமிருக்கும்படி ம-*m-m-*ஸ்ரீ ச. வேலாயுதம் பிள்ள அவர்களால் பிரரேபிக்கப்பட்டு ம-*m-m-*ஸ்ரீ மா. வெள்ளபோண்டி-த்தேவர் அவர்களால் ஆமோதிக்கப்பட்டு சர்வத்தி ராளாலும் எகமனதாய் ஒப்புக்கொள்ளப்பட்டது.

ம-ா-ா-ஸ்ரீ சு. இ. இராமலிங்கம் பின்னே அவர்கள் தலேமையில் கூட்டத்தில் நடந்த விபரமாவது.

தீர்மான விஷயங்கள்.

ஷே ஊத்தும**ீல ஐ**மீன் ரயத்துக்களுக்கு எற்பட்ட பொதுவான குறைபாடுகளும் அவர்கட்கு இவண்டிய அவசியமான **திருத்தங்களும் என்ற** விஷயமாக நெட்டூர் ஐக்கிய சங்கத்தின் பிரசி டெண்டும் பஞ்சாயத்து கோர்ட்டு த**ீலவரும் கடங்கனேரி ஜமீ**ன் கிராமத்தின் நெ. 150-ம் பட்டா தாருமான ஸ்ரீமான் மு. சங்கரலிங்க**ம்** பிள்**ளே அவ**ர்களால் **எழு**தப்பட்டதை அவர்களால் வாசிக்கப் பட்டு ஏகமனதாய் அங்கீகாரஞ்செய்யப்பட்டது.

- 2. ஷ ஜமீன்தாரவர்கள் குடிகளின் நன்மையை பொறுத்து தன்னுடைய தீலமையிடத்தில் கல்லி விர்த்தி விஷயமாயும் பிருக வயித்திய விஷயமாயும் சுகாதார விஷயமாயும் விவசாய விர்த்தி சம்மந்தமாகவும் வருஷுவருஷம் இவ்வளவு தொகை கொடுக்கவேண்டியது கட்டாயம் என்று சர்க்காரால் திட்டஞ்செய்து அவர்கள் வாங்கும் செஸ்களின் மொத்த வருமானத்தை குடிகளுக்கு பிரயோஜனப்படுத்தும்படி செய்யவேண்டுமென்று ஊத்துமலே ஜமீன் காசிக்குவாய்த்தான் நெ. 33-ம் பட்டாதார் ம-ா-ா-ரூ ஆறுமுகம் செட்டியார் அவர்களால் எடுத்துபேசப்பட்டு எல்லாராலும் எக மனதாய் அங்கோரஞ்செய்யப்பட்டது.
- 3. ஊத்தும**ே ஜ**மீன்குடி கீழலீராணம் கிராமம் நெ. 72-ம் பட்டாதார் ம-ா-ா-ஸ்ரீ எஸ். கெ. வெள்ளேப்பாண்டி தேவர் அவர்களால் லேட் கனம் நாச்சியாரவர்கள் காலத்தில் திட்டஞ்செய்து சர்வே செய்யப்பட்ட வீரகேரளம்புதூர்லிருந்து அழகிய பாண்டியபுரம் ரோட்டை நாளதுவரை பூர்த்தி செய்யாமலிருப்பதை பிரசன்ட் ஜமீன்தாரவர்களால் உடனே பூர்த்திசெய்யும்படி செய்யவேணுமென் றும் கேட்டுகொள்ளவேணுமென்றும் எடுத்துப் பேசப்பட்டதை எல்லாராலும் அங்கேரிக்கப்பட்டது.
- 4. ஊத்தும**ீல ஐ**மீன் காசிக்குவாய்த்தான் இராமம் சம்மந்தப்பட்ட அடியிற்கண்ட விஷயங்கள் சீர்திருத்த**ு** செய்யப்படவேணுமென்று டி சிராமம் நெ. 64-ம் பட்டாதார் வேலாயுத மூப்பஞரால் எடுத்து பேசப்பட்டு ஏகமனதாய் அங்கேரிக்கப்பட்டது.

காசிக்குவாய்த்தான்.

1908-மணி முதல் நஞ்சை கோட்டை 1-க்கு (20 மரக்கால் விரப்பாடு அல்லது 1 எக்கர் 60 செண்டுக்கு) வருஷம் 1-க்கு கம்பவுண்டு இர்வை ரூ. 19, 20, 21, ஆகவும் சராசரியில் ரூ. 20 ஆகவும் ஏற்படுத்தப்பட்டிருக்கிறது. இவ்விதம் இருப்பதானது 1 எக்கருக்கு இர்வை ரூ. 13-8-0 ஆகிறது. ஷே கிராமத்தின் பக்க அயன் கிராமமான நெட்டூர் கிராமத்துக்கு காசிக்குவாய்த்தான் நஞ்சையை ஒட்டின் அயன் நெட்டூர் நஞ்சைக்கு எக்கர் 1-க்கு இர்வை ரூ. 6-10-0 ஏற்பட்டிருக்கிறது. இரண்டும் ஒரே ஆற்றுப்பாசனத்திலிருந்து பாயக்கூடிய நஞ்சைகள்.

1908-ம் இருந்துக்கு முன்னுல் வாரப்பிரிவினேக்காலத்தில் சம்சாரிகளின் முயற்சிக்கு தகுந்தபடி. • வாரம் ஏற்றத்தாழ்வாக வசூலிக்கப்பட்டு வந்திருக்கிறது. நிலத்தீர்வை தவிர தீர்வை கொடுக்கிற நிலத்திலிருக்கிற விருக்ஷங்களுக்கு அடியிற்கண்டி தாரணேப்படி தீர்வை கொடுத்துவருகிறேம். இது ரொம்ப அநீதமாகவும் குடிகளால் தாங்கமுடியாத வறிப்பழுவாகும். அதைநீக்கி கொடுக்கும்படிக்கும் நஞ்சைகளுக்கு பக்க அயன் தீர்வையே நிர்ண யிக்கும்படிக்கும் கேட்டுக்கொள்கிறேம்.

தென்னே 1-க்கு தீர்வை, ரூ. 0-1-8. பனே 1-க்கு தீர்வை, ரூ. 0-0-10. புளி 1-க்கு தீர்வை, ரூ. 0-3-4. மா 1-க்கு தீர்வை, ரூ. 0-1-8. வேம்பு 1-க்கு தீர்வை, ரூ. 0-3-0.

ஷெ விருக்ஷங்கள் நஞ்சை புஞ்சைகளில் நிற்பதில் இள்பூமிகள் பயிருக்கு லாயக்கில்லாமல் வருவாய் குறைந்திருக்கும். வருவாய் குறைந்த ஷெ நிலங்களுக்கும் தீர்வை கொடுத்து விருக்ஷங் களுக்கும் தீர்வை கொடுப்பது தாங்கமுடியாத வரிச்சுமையாகும்.

பாசன வசதி.

வீராணம் சிராமத்திலிருந்து மருகால் பூர்த்தியானபின் எஸ்டேட் மேலதிகாரிகள் சிபார்சுசெய்த போதிலும் லஸ்கர் முதலான கீழ் அதிகாரிகள் சமயத்துக்கு தகுந்த லஞ்சம் பெற்றுக்கொண்டு திறந்துவிடுகிற வழக்கத்தில் ஷே காசிக்குவாய்த்தான் குளம் பெருசி விளவுக்கு வாவேண்டிய நிலமையிலிருக்கிறது. இதுதவிர வெள்ளோடை மாளுமாரி வெள்ளத்திலை வரும் தண்ணீரும் ஷெ குளத்துக்கு ஆதரவாக இருக்கிறது. ஆலை ஷெ ஓடைத்தண்ணீர் வருவதற்கு ரூ. 1,000 வரை செலவு செய்து அணேயை ரிப்பேர் செய்யவேண்டியது ஐமீனதாரவர்கள் கடமையாக இருக்கிறது. இவ்விதம் செய்யாததிலை காசிக்குவாய்த்தான் நஞ்சை ஆயக்கட்டு 350 எக்கரும் அடிக்கடி இவு ஏற்பட்டு விவசாய செலவு நஷ்டமும் தீர்வை நஷ்டமும் குடிகள் தாங்கமுடியாமல் குடிகளில் 100-க்கு 92 பேர் மிகுந்த கஷ்ட நஷ்டங்கள் அனுபவித்து மிகுந்த கடனைரிகளாக இருக்கிரார்கள். இர்மானம் தெ. 5.

மேலவீராணம் சிராமம் ம-*ள-ள-ஸ்ரீ* பூலுடையார் தேவர் அவர்களால் ஷெ சிராமம் நன்மையை பொறுத்து தீர்வை திட்டங்களே அடியிற்கண்டபடி எடுத்து பேசப்பட்டு எல்லாராலும் அங்கேரிக்கப் பட்டது.

வீராணம் கிராமம்.

சாஸ்வத நஞ்சைகளுக்கு கோட்டை 1-க்கு அல்லது 1 எக்கர் 60 செண்டு நிலத்துக்கு 5 முதல் 15 கோட்டை வரை மாசி ஜமீன்தாரவர்களால் எற்படுத்தப்பட்டு வசூலிக்கிரார்கள். இந்த நிட்டம் 1908-ம் ஞூல் திர்க்கு முந்தியது. அந்த திட்டத்தையே நாளதுவரை சாஸ்வத தீர்வையாக வசூலித்து வருகிரார்கள். ஆறுல் ஷ சாஸ்வத நிலங்களுக்கு பக்க நிலங்களாகவும் அதேபாசனம் அதே வாய்க்கால் உள்ள வார நிலங்களுக்கு கோட்டை 1-க்கு தீர்வை ரூ. 20 முதல் 32 வரை ஏற்படுத்தி நாளதுவரை வசூலிக்கிரார்கள்.

ஷை நிலங்களுக்கு ரொக்கத்தீர்வை முன்னுள்ள வாரத்திட்ட காலத்தில் 1 கோட்டை விரப்பாடு நிலத்துக்கு சராசரியாக 2 கோட்டையும் 7 மரக்கால் தவசம் வாரம்பிரித்து வந்திருக்கிரார்கள்.

ரொக்கத் தீர்வை ஏற்படுத்தியதானது முன்னுள்ள வாரப்பிரிவினேயின் தவசத்துக்கு அப்போ துள்ள காலக்கிறைய ரேட்டை அனுசரித்து ஏற்படுத்தப்பட்டிருக்கிறது. இப்போதுள்ள காலக்கிறயங்களே உத்தேசித்தால் மேற்கண்ட ரொக்கத்தீர்வை குடிகளே ரொம்ப பாதிக்கக்கூடிய நிலேமையில் இரட்டிப் புத்தீர்வையாக இருக்கிறது.

புஞ்சைகளில் முன்னுல் பயிரிட்டதைப்பொறுத்து **தீ**ர்வை ஏற்பட்டு வந்தது. இப்பொ**ழுது பயி** ரானுலும் ஆகாவிட்டாலும் ஒரே தீர்வையாக ஏற்படுத்தப்பட்டிருக்கிறது.

மற்ற கிராமங்களுக்கு ஒப்பந்தமாக கைப்பற்று நிலங்களில் குடிகளால் போட்டு உண்டாக்கப்பட்ட மரங்களுக்கு ஏற்பட்ட தீர்வையை அயன் கிராமங்களுக்கு ஒப்பந்தம் ரத்து செய்யப்படவேண்டும்.

ஊத்தும**ீல ஜமீனு**க்கு முன்**ற**ல் ஒரு லக்ஷம் ரூபா**ய் வரு**ம்படி கிடைத்து வந்தது. இப்போ துள்ள தீர்வை கூடுதலிலிருந்து இரண்டைய கால் லக்ஷம் வரை வரும்படி கிடைத்துவருகிறது.

சுப்பய்யாபுரம் மச**ரு.**

தூர்மானம் நெ. 6.

அருணுசல்புரம் கிராமம் ம-ா-ா-ஸ்ரீ நவநீதகிருஷ்ண தேவர் அவர்களால் ஷெ கிராமத்தின் நன்மையைப்பொறுத்து அடியிற்கண்ட விஷயங்கள் எடுத்து சொல்லப்பட்டு எல்லாராலும் அங்கேரிக்கப் பட்டது.

ஊத்துமலே ஜமீன் சுப்பய்யாபுரம் மசரு அருணுசலபுரம் கிராமம் நஞ்சை ரேட்டு கொட்டை 1-க்கு அல்லது எக்கர் 1 செண்டு 60-க்கு ரூ. 20 முதல் 25 வரை இருக்கிறது. பக்க அயன் கிராமம் நெட்டூர் கிராமம் எக்கர் 1-க்கு ரூ. 6-4-0 ஆக இருக்கிறது. அயனுக்கும் ஜமீனுக்கும் 4 மடங்கு வித்தியாசம். ஷெ கிராமம் நஞ்சை ஆயக்கட்டு சுமார் 100 கோட்டை விரைப்பாடு குளப்பாசனமல்ல. கால்வாயில் வருகிற தண்ணீரால் சாகுபடி. செய்யப்படவேண்டியதிருக்கிறது.

புஞ்சைக்கும் ஜாஸ்தியான தீர்வை ஏற்பட்டிருக்கிறது. புதுக்கிணர் பழய கிணர் இரண்டும் சேர்ந்தாப்போலிருந்தும் தீர்வை ரொம்ப ஏற்றத்தாழ்மையாயிருக்கிறது. அயன் புஞ்சைக்கு ஒப்பந்தம் தீர்வை விதிக்கவேணும்.

தீர்மானம் நெ. 7.

ஊத்துமலே ஜமீன் கடங்கனேரி கிராமம் குடி ஷெ கிராமம் 4-ம் நெ. பட்டாதா**ர் ம-ரா-ரா-ஸ்ரீ** பெரியகண்ணு நாடார் அவர்களால் ஷெ கிராமத்துக்கு அடியிற்கன்ட அவசியமான சீர் திருத்த**ங்க**ள் பிரேரேபிக்கப்பட்டு எல்லாராலும் அங்கேரிக்கப்பட்டதை கமிட்டிக்கு அனுப்பவேணுமென்று தீர்மா னிக்கலாச்சுது.

கடங்கனேரி திராமம்.

நஞ்சை கோட்டை 1-க்கு தீர்வை ரேட்டு ரூ.16 முதல் 20 வரை ஏற்பட்டிருக்கிறது. வாட்டர் ரேட்டு என்ற அயிட்டத்தை பக்க நிலங்களின் தீர்வையென்று கோட்டை 1-க்கு ரூ. 16 வீதம் வசூலிக்கப்பட்டிருக்கிறது. பக்க அயன் கிராமங்களான நெட்டூர் கிராமத்தில் ஏக்கர் 1-ககு ரூ. 7 ஆக ரேட்டு இருக்கிறது. ஷெ நிலங்கள் 8 செண்டின் விலே ரூ. 70. கடங்கனேரி நஞ்சை 8 செண்டு நிலத்துக்கு விலே ரூ. 20. இரண்டு நஞ்சைக்கும் ஊடே வெள்ளோடை என்ற ஒரு பெரும் ஒடையால் பிரிக்கப்பட்டு தென்கரை நெட்டூர் நஞ்சை, வடகரை ஜமீன் கடங்கனேரி நஞ்சை. இந்த உயர்ந்த தீர்வையை அயனுக்கொப்பத்தம் மாற்றும்படி செய்யவேண்டும்.

பாசன வசதி.

ஷ இராமத்துக்கு நெட்டூர் அயன் கால்வாயிலிருந்து பிரிந்து வருகிற காடுபட்டிக்காலில் வைத்திருக்கிற மத்தில்கழிவாகிற ஜலத்தை வைத்து சுமார் 50 கோட்டை விரப்பாடு சாகுபடியாகிறது. ஷெ நிலங்களுக்கும் மேல்கண்ட உயர்ந்த தீர்வையே வசூலிக்கப்பட்டு வருகிறது. ஷெ நிலங்கள் நஞ்சை பயிர் தவிரநஞ்சை மேல் புஞ்சை பயிர்கள் செய்ய லாயக்கில்லாமலிருக்கிறது. ஷெ நிலங்களுக்கு தனி மடையும் வைத்து தணிந்த தீர்வையும் எற்படுத்தி கொடுக்கவேண்டியது நியாயமாயிருக்கிறது. மற்றும் நஞ்சைகள் சாகுபட்டிகால் பாசனத்தின் கடங்கனேரி குளத்து மூலமாயும் சாகுபடி. செய்யப்படுகிறது.

இது தவிர வெள்ளோடையில் விழுந்து அயன் கிராமம் உக்கிரன்கோட்டைக்கு போகிற கழிவு து தனா வெள்ளோடையை வழுந்து அப்பா கள்கப்படி உகர்ப்படியால் புள்ள கழிவு தன்னீரை வைத்தும் சினத்திரவையை வைத்தும் தங்கள் நிலங்கள் ஈரப்படியால் புஞ்சை சாகுபடி செய்ய முடியாமலிருப்பதை உத்தேசித்தும் நஞ்சை சாகுபடி செய்கிற புஞ்சை பழய கணத்திரவை புதுக்கிணத்திரவை புஞ்சை நிலங்களுக்கு கோட்டை 1-க்கு ரூ. 16 வீதம் தீர்வை விதிப்பது அநீதமா யிருக்கிறது. இதை மாற்றவேண்டியது அவசியமாயிருக்கிறது.

காவலாகுரிச்சி சிராமம்.

தர்மானம் நெ. 8.

நஞ்சை கோட்டை 1-க்கு தீர்வை ரேட்டு ரூ. 22 ஆக இருக்கிறது. சாஸ்வதம் நெ. 1-ம் மடை பாசனம் கோட்டை 1-க்கு ரூ. 5 ஆக இருக்கிறது. மாளுமாரிகுளம் கால்வாய் பாசனமில்லே. பக்க திராமம் ஆற்று பாசனமுள்ளது. எக்கர் 1-க்கு ரூ. 7 முதல் 8 வரை இருக்கிறது. அந்த தீர்வையை தள்ளுபடி செய்து தரவேணும்.

வடக்கு காவலாகுரிச்சி சிராமம்.

நஞ்சை கோட்டை 1-க்கு தீர்வை ரேட்டு ரூ. 7 முதல் 12 ரேட்டு ஷெ குளமும் மாஞ்மாரிதான் பக்க அயன் கிராமம் கால்வாய் பாசனமுள்ளது எக்கர் 1-க்கு ரூ. 7 முதல் 8 வரை இருக்கிறது. ஷெ விஷயங்களே ம-ரா-ரு ஆண்டபெருமான பின்னே அவர்களால் எடுத்தபேசப்பட்டு எல்லாராலும் அங்கீகரிக்கப்பட்டது.

தீர்மானம் நெ. 9.

ஊத்துமலே ஜமீன் வெங்கிடிசுரபுரம் கிராமம் நஞ்சை ரேட்டுகள் கோட்டை 1-க்கு அல்லது 1-60 நிலத்துக்கு ரூ. 14 முதல் 20 வரையிலிருந்து வருகிறது. பக்க அயன் கிராமம் கோட்டை 1-க்கு ரூ. 10 வீதம் ரேட்டு ஏற்பட்டிருக்கிறது. மேற்படி கணக்குபடி ஜமீனில் எக்கர் 1-க்கு ரூ. 8 முதல் 131 வரையில் ரேட்டு ஏற்பட்டிருக்கிறது. அயன் ரேட்டு எக்சர் 1-க்கு ரூ. 6 வீதமிருக்கிறபடியால் அயன் ரேட்டுப்படி தீர்வை திட்டத்தை ஒழுங்குசெய்து தரும்படிக்கும் ஷெ குளம் ரிப்பேர் ஆகி 30 (முப்பது) வருஷங்கள் ஆகிறது. அவசியமாய் ரிப்பேர் செய்து தரும்படி செய்யவேண்டியது அவசியமாயிருக் கிறது. ജുകൃ

2. ஷெ திராமம் 148-ம் நெ. லே. ளு. சுப்பய்ய நாடார், 38-ம் நெ. எ. சுப்பய்ய நாடார் இரு பேரால் ஷெ சிராமம் குடிகளுக்கு தீப்பட்ட வீடுகளுக்கு அவர்கள் சொந்த பீணமரங்களே வெட்டி உபயோகப்படுத்திய விஷயமாயும் 1908-ம்ளுத்து மதராஸ் 1-வது ஆக்ட்டுக்கு பின்னல் உண்டாக்கப் பட்ட மாங்களுக்கு சட்டவிரோதமாய் தீர்வை எற்படுத்திய விஷயமாயும் **ஐமீனி**லிருந்து கடந்த 3 வருஷ காலமாய் 5 சோர்ட்டுகளில் நடவடிக்கை நடத்தி 3 கோர்ட்டில் குடிகளுக்கு அனுகூலமா<u>சியும்</u> வேணுமென்று குடிகளே கெடுக்கவேணுமென்ற கெட்ட எண்ணத்துடன் மறுபடி வியாஜ்ஜியம் துடர்ந் திருப்பதைப்பற்றி கமிட்டிகளில் விசாரித்து நீதி செலுத்தவேணுமென்பதை ஷெயூர் ம-*ள-ள-ஸ்ரீ* எம். சுப்பையா நாடார் அவர்களால் பிரேரேபிக்கப்பட்டு எல்லாராலும் அங்கேரிக்கப்பட்டு கமிட்டிக்கு தெரியப் படுத்தவேணுமென்று தீர்மானிக்கலாயிற்று.

தர்மானம் நெ. 10.

ஊத்தும**ீல ஜமீ**ன் ஆண்டிகுளம் மருதப்பபுரம் சிராமம் நஞ்சை ரேட்டு கோட்டை 1-க்கு அல்லது ஏக்கர் 1-60-க்கு ரூ. 15 முதல் 17 வரை ஏற்பட்டு நாளதுவரை கொடுத்துவருகிறேம்.

அயன் வாட்டர் ரேட்டு கோட்டை 1-க்கு ரூ. 4-8-0 வீதமிருக்க ஜமீனில் கோட்டை 1-க்கு ரூ. 6 வீதம் போடுகிரார்கள்.

பாசன வசதி.

சித்திராந்தி மரனூர் கால் தண்ணீர் மடை மூலம் வருகிற பாசனம் ஆயக்கட்டு 46 கோட்டை விரைப்பாடு மாரமத்து ஆகி 20 வருஷத்துக்கு மேலாகிறது மற்ற அயனுக்கொப்பந்தம் மீன்பாசியும் குடிகளுக்கே கொடுக்கவேண்டியது அவசியமாயிருக்கிறது. குளம் ஆம்மில்ல 3 பெருக்கு பெருக்கு பெருக்கு வரும். பக்க அயன் திராமம் அய்யஞர்களும் அயன் ரேட்டு ஏக்கர் 1-க்கு நேற்ற விளவுக்கு வரும். பக்க அயன் திராமம் அய்யஞர்களும் அய்படுகுள்ளது. 5 வீதமிருக்கிறது. அதற்கும் எங்கள் சிராம் ரேட்டுக்கும் 4 மடங்கு வித்தியாசமிருப்பதையும் மரந்தலே வகையராவுக்கு வேரு இர்வை வாங்குவதையும் நிறுத்தி சீர்திருத்தம் செய்யவேணுமென்று ஷெ கிராமம் 70-ம் நெ. பட்டாதார் சுப்பையா தேவர் அவர்களால் பிரேரேபிக்கப்பட்டு ஏல்லாராலும் அங்கேரிக்கப்பட்டு கமிட்டிக்கு அனுப்பவேணுமென்று தீர்மானிக்கலாச்சுது. தீர்மானம் நெ. 11.— ஜமீன் வாட்டர் ரேட்டு விஷயமாய் தற்காலமிருக்கும் திட்டம் அயன் நில மையையாவது மற்ற ஜமீன் நிலமையையாவது பொறுத்ததாயில்லாமல் ஜமீன்தாரவர்கள் மனப்பான் மையே சட்டம் என்ற முறையில் அவர்களால் நியமிக்கப்பட்ட ரெவினியூ இன்ஸ்பெக்டர்களால் சிபார்சு செய்யப்பட்டபடி, திட்டம் ஏற்படுத்துவதை அடியோடு மாற்றும்படிக்கு ஏற்பாடு செய்யவேணுமென்று அருணுசல்புரம் சிராமம் நெ. 66-ம் பட்டாதார் ம-ா-ா-ஸ்ரீ வெள்ளப்பாண்டிய தேவர் அவர்களால் எடுத்து பேசப் பட்டதை சர்வ சம்மதமாய் அங்கேரிக்கப்பட்டது.

தீர்மானம் நெ. 13.—`ஷ ஜமீன் விசாரணேக்கமிட்டி நாளது பிப்ரவரிமீ 70வ முதல் மதுரை யில் கூடுவதாயும் அப்பொழுது ஒவ்வொரு கிருமத்திலுள்ள முக்கியஸ்தர்கள் நேரில் போய் தமது குறைபாடுசளே தெரியப்படுத்தவேணுமென்றும் அதற்கு ஒவ்வொரு கிருமத்திலும் தகுதியான நபர்களே அந்தக் கிருமம் முக்கியஸ்தர்கள் தெரிந்தெடுத்து அனுப்பவேணுமென்றும் தீர்மானிக்க வாச்சுது.

தீர்மானம் நெ. 14.—மேற்படி தீர்மானங்சளே டைப்புசெய்து மகா-ா-ா-ஸ்ரீ " பிரகாசம் கமிட்டியாரவர்களுக்கு " தவேலர் அனுப்பவேணுமென்றும் அடியிற்கண்ட நபர்கள் ஷெ தலேலருக்கு உதவியாக மெம்பர்களாயிருந்து இந்த ஜமீன் திட்டம் சட்டமாக மாற்றப்படும் வரைவேண்டிய முயற்சிசெய்ய வேணுமென்றும் ஷெ காரியங்களின் செலவு சம்மந்தமாய் அந்தந்த கிராமத்தின் பெரிய பட்டா தார்கள் உதவி செய்யவேணுமென்றும் எல்லாரையும் கேட்டுக்கொள்ளலாச்சுது. எல்லாராலும் சர்வ சம்மதமாய் ஒப்புக்கொள்ளப்பட்டது.

- 1. நெட்டூர் ஆவுடைநாயகம் பிள்ளே.
- 2. ஷெயூர் மு. சங்கரலிங்கம் பிள்ளே.
- 3. ஆண்டிகுளம் எம். சுப்பையா தேவர்.
- 4. அகரம் ச. சிருஷ்ணய்யர்.
- 5. மேல வீராணம் பரமசிவனு தேவர்.
- 6. நெட்டூர் வேலாயுத மூப்பஞர்.
- 7. நெட்டுப் வெள்ளபோண்டி தேவர்.
- 8. கடங்கனேரி அண்ணும‰ நாடார்.
- 9. வெங்கிடேசுவரபுரம் எம். சுப்பையா நாடார்.
- 10. காவலாகுரிச்சி ஆண்டபெருமாள் பிள்ளே.

தீர்மானம் நெ. 15.—ஷெ கூட்டம் ஒவ்வொரு தமிழ் மாசமும் தீல்வெள்ளிக்கிழமையில் இந்த இடத்தில் கூடவேணுமென்றும் நோட்டிசில்லாமலே எல்லாரும் வரவேணுமென்றும் தீர்மானித் ததை அங்கீகரிக்கலாச்சுது.

> (ஒப்பம்) சு. பெ. இராமலிங்கம் பிள்ளே, தூவர்.

- சென்ஜன மாகாண ஜமீன் விசாரணே சமிட்டியார் அவர்சளிடம் தெரியபடுத்தவேண்டியதற்காக ஊத்துமலே ஜமீன் குடிகள் அம்மையூத்து சென்டரில் நானது 1938-ம்ஞில் பிப்பரவரியீ 18டை கூடிய மீட்டிங்கில் கடங்கனேரி கிராமம் பட்டாதார் மு. சங்கரலிங்கம் பிள்ளேயவர்களால் தயாரித்து ஷெயார்களால் வரசிக்கப்பட்டு மீட்டிங்கில் ஆஜருனவர்களால் அங்கோரஞ் செய்யப்பட்ட ஊத்துமில் ஜமீன் குடிகளின் குறைபாடுகளும் அவர்கட்கு வேண்டிய அவசியமான நிருத்தங் களும்.
- 1. ஒரே கால்மூலம் தண்ணீர் பாய்ச்சப்படும் நன்செய் நிலங்கட்கு அயன் குடிகளிடம் வசூலிக் கப்படும் தீர்வையைக் காட்டிலும் ஜமீன் குடிகளிடம் ஜர்ஸ்தியான தீர்வை வசூலிக்கிருர்கள். உதாரணமாக நெட்டூர் கால்பாசன நிலங்களுக்கு ஏக்கருக்கு ரூ. 7 முதல் ரூ. 8-0-0 வரையும் தீர்வை ஏற்பட்டிருக்க வீறுணம் கால்புரவில் ஏக்கருக்கு ரூ. 20 வீதம் வசூலிக்கிறுர்கள். இரண்டு கால்களும் சித்திராந்திப் பாசானம்.
 - ஷெ தீர்வை ரேட்டை அயனுக் கொப்பந்தம் ஜமீனுக்கும் ஏற்படுத்த வேண்டும்.
- 2. ஜமீனிலுள்ள மாறைபாரி குளங்களெல்லாம் மழை ஜலத்திறைல் ஒரு போகம் சாகுபடிக்கு லாயக்குள்ளது. மாறைபாரி குளங்களிலும் தரவாரி தீர்வையாக எக்கர் 1-ககு ரூ. 6 முதல் ரூ. 13-8-0 வரை வசூல் செய்கிறுர்கள். ஒரு போக மாறைபாரி குளங்களுக்கு அயனிலுள்ள இருபோகம் விளேயக்கூடிய கால்புரவு நன்செய்யைக் காட்டிலும் கூடுதலாக வசூலிப்பதால் அயன் ஒருபோக மாறைபாரிக் குளத்துக் கொப்பந்தமுள்ள தீர்வை எற்படுத்த வேண்டும்.
- 3. அயன் சிராமங்களில் ஜமீன் சம்பந்தமாயுள்ள நிலங்களுக்கு வாட்டர் ரேட் ஏக்கருக்கு ரூ. 3–12–0 வீதம் வசூலிக்கிறுர்கள். ஆணுல் ஜமீன் மாளுமாரி குளங்களுக்கும் கால்பாசன நிலங்களுக்கும் வாட்டர் ரேட் நன்செய் தீர்வைக்கு ஒப்பந்தம் எக்கர் 1-க்கு ரூ. 6 முதல் ரூ. 10–8–0 வரை வசூலிக்கிறுர்கள்.
 - அதை அயனுக்கொப்பந்தம் வசூலிக்கும்படி செ**ய்யவேண்**டும்.

- 4. பஞ்ச வருஷங்களில் கவர்ன்மெண்டார் அவர்களால் ஜமீன்தார் அவர்களுக்குத் தள்ளி கொடுத்த வீதாசாரத்தை குடிகளுக்கும் தெரிவிக்கும்படி. செய்யவேண்டும். அதன் லாபத்தை குடிகளுக்கும் அடைய ஏற்பாடாகவேண்டும்.
- 5. மாளுமாரி குளங்களில் ஒரு மாதம் நீர் நில திட்டமிருந்து மற்ற 3, 4 மாதங்களாய் கமீல ஜலம் பாய்ச்சி நெல் மாசூலே விளேவுக்குக்கொண்டு வந்தாலும் குளம் பூர்ணமாய் பெருசிய காலத்துக்குண்டான தீர்வையே வசூல் செய்சிறுர்கள்.
 - அப்படிக்கில்லாமல் நீர் நிலத்திட்டத்தை உத்தேசித்து தீர்வை தாரீண நிர்ணயிக்கப்படவேண்டும்
- 6. ஒரு குளபுரவில் நீர் நிலே மிகக்குறைவாயிருந்து கிணற்றின் ஆதரவைக்கொண்டு ஒருவன் தன் நஞ்செய் நிலத்தில் நெல் மாசூலே விளவுக்குக்கொண்டு வந்திருப்பவனே ஆதாரமாக வைத்து சிணர் வசதியில்லாமல் தீவு ஏற்பட்ட பக்க நிலங்களுக்கும் குடியானவன் சொஸ்தி என்ற காரணம் சொல்லி முழு தீர்வையும் வசூல் செய்து விடுகிறுர்கள்.

இப்படி வசூலித்துவரும் அநியாய தீர்வையைத்தன்ளுபடி செய்ய சட்டம் ஏற்படுத்தவேண்டும்.

7. இவு ஏற்படுசிற காலங்களில் ஜமீன்தாரவர்கள் தங்கள் உத்தியோகஸ்தர்களின் உதவியைக் கொண்டு முழுவதும் இவு ஆய்விட்ட நன்செய்களில் மணிபிடி என்ற பொய்யான ரிக்கார்டுகள் செய்து ஏற்பட்ட தீர்வையை வசூல் செய்சிருர்கள். இந்த தகவல் குடியானவர்களுக்கு ஒன்றுமே தெரிவதற்கில்லே.

பட்டா தார் அனுபோகத்தில் தீவு ஏற்பட்ட நிலம் எவ்வளவு என்பதற்கும் சாகுபடி செய்யப்பட்டு லிளேவுக்குக் கொண்டு வந்திருக்கும் நிலம் எவ்வளவு என்பதற்கும் காட்டக்கூடிய தனி ரெஜிஸ்ட்டர் ஒன்று வைத்துக்கொண்டு ஜபீன் உத்தியோகஸ்தர் தனிக்கை செய்யும் போது குடியானவர்களே யும் கூடவைத்து தனிக்கை செய்து மேலே சொல்லப்பட்ட ரிஜிஸ்ட்டரில் குடியானவன் சம்மதக் கையெழுத்து வாங்கவேண்டும். இவ்விதம் பிரதி பசலிகளும் நடத்தி வரவேணும்.

8. ஜமீனிலுள்ள பட்டாதார் அனுபவிக்கும் நிலத்துக்குத் தீர்வை வாங்கிக் கொண்டும் அதில் நிற்கிற பட்டாதாருல் போட்டு உண்டாக்கப்பட்ட விருக்ஷகங்கட்கும் பிரத்தியேகமான தீர்வை வாங்கியும் பட்டுப்போன மரங்களேயும் ஜமீன்தாரே விற்பீன செய்து கொள்கிருர்கள்.

மாங்கள் நிற்சிற இடங்களுக்கு ஜமீன்தார் தீர்வை வாங்கிக் கொள்வதால் ஷெ மரங்களின் பாத்தியதையை குடிகளுக்கு ஏற்படுத்துவதுடன் மரங்களுக்கு ஏற்படுத்தியிருக்கும் தீர்வையை ரத்து செய்து வீட்வேணும்.

9. குளம், கரை, கணவாய் புரம்போக்கு இவைகளேப் பந்தோபஸ்து செய்து கொண்டு தண் ணீர் குடிக்கப்போகும் ஆடு மாடுகளே பவுண்டிவடைத்து நஷ்டப்படுத்துசிருர்கள். காம்பன்சேஷன் துகையும் வசூலித்து வருசிரூர்கள்.

கால் நடை வசதிக்கு சௌகரியம் வேண்டியதிருப்பதால் மேலேகண்ட இடங்களில் குடிகளுக் கும் ஜமீன்தாருக்கு ஒப்பந்தம் சம உரிமை இருக்கும்படி செய்யவேண்டும்.

10. குளங்களிலுள்ள கரம்பை மண்ணேயும் மீன்பாசியையும் ஜமீன்தார் விற்று முதல் செய்து விடுஇருர்கள்.

கரம்பை மண்ணே விபசாயிகள் இணுமாகயெடுத்துக் கொள்ளும்படியும் மீன்பாசியும் அயனுக் கொப்பந்தம் குடிகளே அடையும்படியும் இருக்கும்படி செய்யவேண்டும்.

- 11. குளங்களின் கரையில் நிற்கும் மரங்களே அந்தந்த ஊர் குடிகளுக்கு விவசாயக் கருவி களுக்கு இறைபாய்க் கொடுக்கும்படி செய்யவேண்டும்.
- 12. ஜமீனிலுள்ள புன்செய் கிணற்றிரவை நிலங்களுக்கு தோட்டக்கால், பழையகிணர், புதுக் கிணர் என்ற மூன்று பேர் வைத்து எக்கருக்கு 9-0-0 ரூபாய் வரை தீர்வை வசூல் செய்சிருர்கள்.
 - ஷ தீர்வை அயன் புன்செய்க்கு ஒப்பந்தம் தீர்வை வசூல் செய்யவேண்டும்.
- 13. ஜூனில் சில குளங்கள் சுமார் 10 வருஷங்களுக்கு கூடுதலாக ம**ரு**மத்து செய்யாம**லு** மிருக்கிறது.

ஒவ்வொரு வருஷமும் அதே குளத்தின் தீர்வையின் ஒரு பகுதியை அந்தக் குளத்தின் நன்மையைக் கருதுகிறவர்கட்கே கண்ட்ருக்ட கொடுத்து மருமத்து செய்துவரும்படி செய்யவேண்டும்.

அப்படி செய்யாத வரை ஜமீன்தார் அவர்களுக்கு வேண்டிய ஆட்களேக் கண்ட்ருக்டருக வைத்துக் கொண்டு துகையை சரியான வழியில் செலவழிக்க மார்க்கமில்?ல.

- 14. ஐமீன் பிரதேசங்களேச் சர்வே செய்து கொடுக்கும்படி செய்யவேண்டும். அல்லாத வரை பட்டாவில் கண்ட நிலம் கூடுதலாயும் கைப்பற்று விஸ்தீர்ணம் குறைவாயுமிருக்கிறது. ஓடை, வழிநடை, வண்டிப்பாதை இவைகள் பட்டாவில் இருந்து வருவதற்குத் தீர்வை வசூல் செய்து வருகிருர்கள். இவைகள் கைப்பற்று நிலங்களாகவேயிருக்கிறது. இதைப் பட்டாவிலிருந்து கழிக்க வேண்டும். இதற்கு ஏற்படுத்தியிருக்கிற தீர்வையையும் குறைக்கவேண்டும். இப்படி செய்யாததிறைல் அநேக நஷ்டம் குடியானவனுக்கு ஏற்படுகிறது.
- 15. ஜமீன் குடிகளுக்கும் அயனுக்கொப்பந்தம் சப்-ரிஜிஸ்ட்டர் ஆபீஸ் மூலம் பட்ட மாறுபடி. செய்யவேண்டும்.

இல்லா தவரை கிரைய நிலத்துக்கு தீர்வை செலுத்தியிருக்கும் நிலேமையிலும் அதே பட்டா வுக்கு ஏற்ப்பட்ட பூரு பாக்கியும் செலுத்தவில்லே என்ற காரணம் சொல்லிக்கொண்டு பட்டா மாறுதல் செய்யாமலும், டட்டா மாறுதல் செய்ய சப்-ரிஜிஸ்ட்டர் ஆபீஸில் செலுத்தும் பீஸ் ரூ. 1-4-0 ம் வீணுய் போவதுடன் சம்மரி சூட்டுக்கும் வழி ஏற்படுகிறது.

16. ஜமீன் ஊத்துமில் பாரஸ்ட்டில் யாதவர்களின் ஆடு I-க்கு அரையணுவும், பசுமாடு I-க்கு ஒரு அணுவும், எருமை I-க்கு 3 அணு வீதமும் வசூல் செய்து இதர வகுப்பினருக்கு ஆடு I-க்கு 1 அணு 6 பையும், பசுமாடு I-க்கு 3 அணுவும், எருமை I-க்கு 6 அணு வீதமாகவும் பாரபக்ஷமாக வசூல் செய்து வருடூறுர்கள்.

கால் நடைகளுக்குப் புல் மேச்சலும், உரத்துக்கு வேண்டிய குழைகளும், விவசாய கருவி களுக்கு வேண்டிய மரச்சாமான்களும் வீட்டு உபயோகத்து விடிகும் இலவசமாக் கிடைக்க வேண்டும். 17. ஜமீன்தார்கள் சொந்தத்திற்கு கால் புரவுகளிலும் மானைவாரிக் குளங்களிலும் வராளமான நன்செய் புன்செய் நிலங்களே பெரிய பண்ணே என்ற பெயர் வைத்துக் கொண்டு தன் அனுபோகத் தில் வைத்துக் கொள்வதிலை ஜமீன் குடிகள் அநேகருக்குப் பயிரிடுவதற்கு நிலங்களில்லாமல் ஷெ பெரிய பண்ணே நிலங்களில் தீர்வை ரேட்டுக்குக் அதிக கூடுதலாக குத்தகை கொடுத்துப் பயிரிடி வேண்டியதிருக்கிறது.

நிலமில்லாத குடிகளுக்கு பட்டா பாத்யதைக்கு ஷெ நிலங்களே விட்டுக் கொடுக்கவேண்டும்.

18. வாட்டர் ரேட் தீர்வையைப்பட்டாவில் தாக்கல் செய்யாமல் தன் தீர்வையை மட்டும் பட்டா லில் தாக்கல் செய்து முச்சலிக்கா கைமாறி விட்டுப் பின்லை குடியானவனுக்குச் சரியான நோட்டீஸ் கொடுக்காமலே வரி யேட்டில் தாக்கல் செய்து வருகிருர்கள். அவ்விதம் வசூல் செய் வதிலை குடியானவனுக்கு ஏற்படுத்திய தீர்வை சரியானதென்று ஒப்புக்கொள்ளவோ அல்லது ஜாஸ்தி என்று ஆக்ஷேபனே செய்யவோ சந்தர்ப்பமில்லாமல் போய் விடுகிறது.

அதனுல் 1920-ம் வருஷத்துக்கு முன்னிருந்த வழக்கம் போல் வாட்டர் ரேட் இர்வையைப்பட்டா வில் தாக்கல் செய்து தான் பட்டாக்கொடுத்து முச்சலிக்கா கைமாறும்படி. ஏற்பாடு செய்யவேண்டும்;

19. ஒரு பட்டாவில் பாக்கியிருக்கிற தொகை 10 ரூபாயாகுல் 200 ரூபாய் பெறுமான நிலத்தை ரெவின்யூ ஏலம் செய்து விடுகிறூர்கள்.

அவ்வித ஏற்பாட்டை மாற்றி பாக்கிக்குத் தகுந்த மதிப்புள்ள சொத்தை ஏலம் போடும்படி. செய்ய வேண்டும்.

20. தீர்வைப்பாக்கி ஒரு ரூபாயிருந்தாலும் ஜப்தி சிலவு 7 ரூபாய் சார்ச் செய்கிறுர்கள். 100 ரூபாய் பாக்கியிருந்தாலும் இப்த ஐட்தி சிலவு 7 ரூபாய்தான் சார்ஜ் செய்யப்படுகிறது.

இவ்வித ஏற்பாட்டை மாற்றி பாக்கி தொகைக்கு தகுந்தபடி ஜப்தி சிலவை விதித்து நிர்ணமிக் கப்படவேண்டும்.

- 21. தீவு ஏற்பட்ட சாலத்தில் அயனில் ஏற்டட்ட திட்டத்தை அனுசரித்து ஜமீனிலும் ஒஜா அளிக்கப்பட வேண்டும்.
- 22. ஜமீன் குடிகளுக்குப் பயிரிடும் குடி என்று சட்ட மூலமாய் ஏற்படுத்தியிருப்பதை மாற்றி அயனுக்கொப்பந்தம் நிலச்சுவான் என்று பட்டாக்கொடுக்கும்படி செய்யவேண்டும்.
- 23. செஸ் செலுத்தும்படி சட்டம் ஏற்பட்ட கால முதல் நாங்கள் செஸ் செலுத்திவந்தும் அதன் பலீன அடையாமலிருப்பதால் விவசாயப்பொருள்கின வியாபாரஸ்தளங்களுக்கு விற்பினக்கு அனுப்ப கிளே ரோடுகின ஜமீன்தார் மூலமாக ஏற்படுத்தி தரும்படி செய்ய வேண்டும்.

மு. சங்கரலிங்கம் பிள்ளே.

கடங்கநேரி ஜமீன் பட்டாதார், நெட்டூர் ஐக்கியசங்கம். பஞ்சாயத்து கோர்ட்டு பிர**வி**டெண்டு.

18-2-38.

(1)
Tabular statement of rent per acre in Uthumalai estate, Tenkasi taluk, Tinnevelly district.

														,	<i>-</i>														
Village.	Patta No.	Survey or adangal o other num	r of land.		in a		Cess otl land o	her ess cre.	per	T	otal i rent		d	C.	omu	iutai for i	ent.	<u>. </u>	ce arce)	Re	nt	in kind.	a.	ssee of s ighl	em imi	ari ient ilar irin	Remarks.	
(1)	(2)	(3)	(4)	(8	5)			(6	3)			(7))				B) _	~~ 6	,				(9)			(0)		(11)	
	• /		` '	R8.		P.	10		, A. P	•	RS.			10	S. A			- 4	A. P	1	Y		O. Mad	TR	-	gin	σ	` ,	
		•							4. 1	•	200	4,							 -	. •	-,		ras mes-		froi		0		
•																					•		sure.			▲.			
avata Kun- chi.	300	1ல் 14ல் 37ம் செய்.	. Wet, Single, Tar Rainfed.	nk, 1	3	0 0					7)													7		0	0	Correspond- ing ayan village Net-	
, CAII.		1ல் 10ல் 18ம் செய்		13		0													٠					•	\mathbf{d}	6	•	tur.	
		1ல் 47ம் செய்.	Do.	18	3 (0																			de	0			
Venkatesvara- puram.	6	1ல் 7ல் 14ம் செய்.	Do.	9	9 4	ł O																		7	•	0.	0	Do. Ayan Uk- karaikottai.	
_	50		D	Wate		tes.																						Raised from	
Kadanganur. Arunachala- puram.		1తు 173.	Dry Wet	17		. 0								•			, .		-					6		} (to		Rs. 3-14-0 in fasli 1330 to Rs. 10-0-0 in fasli 134? Nettur ayan.i)
Kasikuvai-	355	la 53.	Do.	19) (0											,		•					7			0		
than.		2ණ 73.	Do.	21	L	0	a.																					.1	
தன்டிகு ளம்	70	3ను 2.	ந ஞ்சை	10) (0	.0	8	6	•	10	8	8											6	j 4	4	0		
மருதப்பபுரம்.	ஷ	6ණ 19.	ஷ	11	l 8	0	0	9	11		12	1	11		.,						-		•	6) 4	4	0		
	73	1ൽ 1.	நஞ்சை மேல் போ கம்.	2	2 8	3 0	0	2	2		2	10	2						•	•				0	ŧ	3 (0		
	ஷ	3	தோட்டம்	3	3 8	0	0	3	0		3	11	0											0	€	3 (0		
	ஷ	33	பீளய கிணர்	1	l 7	r 0	0	1	, 2		1	8	2											0	f	3 (0		
	ழை	5ేం 15.	புஞ்சை	() E	5 0	0	0	4		0	5	4											0	· (3 (0		

(2)கார் பிசானம் ரெக்கத் தீர்வை பட்டா.

திருநெல்வேலி றில்லா, தென்காசி தாலூகா, ஊத்துமலே எஸ்டேட்டு ஐமீன்தார்

ம-m-m-ஸ்ரீ, ம. சுப்பையா தேவரவர்கள்.

A. ளு. அ. பை. வாண்டு செஸ் சூ. 1-க்கு 0 0 9 வீதம்

படிப்பு செஸ் ,, 0 0 11,

டை எஸ்டேட்டைச்சேர்ந்த காவலாகுரிச்சி கிராமம் 300 நெ. பட்டாதார் அய்யப்ப தேவர் அவர்களுக்கு 1346–ம் பசலிக்கு எழுதிக்கெ டுத்த பட்டா.

- 1. இந்த பட்டாவில் 1-வது ஜட்டம் நஞ்சை நிலங்களுக்கு ஏற்படுத்தியிருக்கிற தீர்வை கார் சாகுபடிக்கு தண்ணீர் தீர்வை உள்பட பிசா**னத்** இற்கு திருநெல்வேலி ரெவினியூ டிவிஷ்னவாபீஸ் 1912-ம் வருஷத் இய S. S. நெ. 157 டிக்கிரிப்படி வருஷாவாரி நீர் செலுத்தவேண் டிய கம்பவண்டு தீர்வையாக இருக்கிறது.
- 2. இந்த பட்டாவிற்கண்ட ஷெ நஞ்சைத் தீர்வையை எஸ்டேட்டு லாண்டு ஆக்டு 41-வது பிரிவில் சொல்லப்பட்டிருக்கிற சந்தர்ப்பங்களேத் தவிர வேரே காரணங்களேயிட்டு ஜாஸ்தி கம்மி செய்யத்தக்கழில்லே.
- 3. ஷெ நஞ்சைத் தீர்வையை வஜா செய்ய கேட்க பாத்தியமில்லே. ஆகுல் பிசா**ன**த்தில் நீர்ப்பாய்ச்ச_ி க்கு தண்ணீரில்லாத கார ணத்தால் நஞ்சை நிலங்களில் தீவு நேரிட்டாலும் அல்லது ஷெ நிலங்கள் தருசு கடந்தாலும் கவர்னமெண்டு இல காவில் ஊர்ஜிதமாயிருக்கிற ரூல்களே அனுசரித்து நிலத்துக்குடையவருடைய யுக்தத்தைப்பொருத்து தீவு தருசுகளுக்கு தீர்வை வஜா செய்து கெ டுக்கப்படும். குடிகளுடைய சொஸ்தி அல்லது அஜாக்கி தையிலை இவு தருசு நேரிட்டால் வஜா செய்யப்பட்மாட்டாது.
- 4. உம்முடைய பட்டாவிற்கண்ட நஞ்சைமேல் புஞ்கை. தோட்டக்கால் பழைய கிணற்றிரவை புதுக்கிணற்றிரவை மாகுமாரி புஞ்சை இவைகளுக்கு இதன்டியில் தபசீல் குறித்த ரேட்டுப்படி கூடுத்ற ரொக்கத் தீர்வையை செலுத்தவேண்டியது.
- 5. உம்முடைய பட்டாவிற்கண்ட நஞ்ைமேல் புஞ்சை தோட்டக்க**்ல அல்லது புஞ்சை நிலங்களில்** ந**ஞ்**ரை அல்லது புஞ்சை **தினு**சு சாகுபடிக்கு நிலத்துச்குடையவருடைய அனும்இயில்லாமல் எஸ்டேட்டுத் தண்ணீரை நீர் உபயோகப்படுத்தக்கூடாது. அப்படி உப்போகப்படுத்தி ஞல் சாக்கார் கிராமங்களில் நடந்தேறிவருகிற ரூல்களின்படி புஞ்சை தினுசு சாகுபடிக்கு தண்ணீர் தீர்வையும், நஞ்சை சாகுபடிக்கு கிராமத் தில் எற்பட்டிருக்கிற உயர்ந்த நஞ்சைத் தீர்வையும் உமக்கு விதிக்கப்படும்.
- 6. உம்முடைய அனுபோகத்திலிருக்கிற பல தினுசு மரங்களும் **இ**தடையிற் தப**சீல் குறித்**த ரேட்டுப்படி கூடுகிற ரெ**ரக்க**த்**தீர்வையை** செ<u>லு த்த</u>வேணும்.
- 7. உம்முடைய அனுபோகத்திலிருக்கிற எல்லாவிதம ன நிலங்களுக்கும் மாங்களுக்கும் ஏற்படுகிற மொத்தத் திர்வையின்பேரில் மார்ஜனிற்கண்ட (A) குறிப்பின்படி லாண்டு செஸ், படிப்பு செஸ்கீளயும் நீர் செலுத்தவேண்டியது.
- 8. மேற் எண்டபடி கூடுகிற மொத்தத் தீர்வையையும் செஸ்கீனயும் மார்ஜனில் (B) குறிப்பில் கண்ட **கெஸ்து வா**யிநாப் பிரகாரம் செலுத்தி ரசீது பெற்றுக்கொள்ளவேணும்.
- 9. உம்.முடைய நிலங்கள் மரங்களின்பேரில் மேற்கண்டப**டி கூடு**கிற தீர்வையையும் செஸ்க**ோயும் பூருவையுமாவது அல்லது எ**ந்தப் பாகத்தையாவது நீர் ெலுத்தத் தவறிணுல் அவைகளேத் தவறின வயிதா தேதிக்கு ப் பின் தேதி முதல் ரூ. 100-க்கு வருஷம் 1-க்கு வட்டி ரூ. 6--0 ச்சிதமும் மற்றும் ஜப்தி வகையரு செல்வு னும் 1934-ம் வருஷ்த்திய மதருஸ் 8-வத ஆக்டினுல் 8ரிதிருத்தம் செய்யப் பட்டிருக்கிற 1908-ம் வருஷத் திய மதருஸ் 1-வது ஆக்டின்படி. உடி**மிடம் வசூல்** செய்யப்படும்.
 - 10. இந்தப் பட்டாவை நீர் பெற்றுக்கெ ண்டு முச்சலிக்கா கொடுக்கவே காடும்.

B.

ரு. 100-க்கு வீதம் **சிஸ்து வாயி**தர ழசும்பா்ட்சு 25வ ,, 12⅓% ஜனவரிம் 25 வ. ,, 121% பிப்ரவேரிப்[™] 25வ. ,, 18∄% ம மர்க்மீ **25**€ 1, 18₹% எப்ரல்மீ^ர 25a. ., 121% மேசி 25a.., 121% **ஜ**ூன் மீ $25a_1$, $12\frac{1}{2}$ %

நிலத்தின் 1. நஞ்சை .			шħ.	क छोता	செய்.					த	பத்				_	יסו	ரங்கர	ளி ன் வி பா	rib.	9—13			털덮
2 நஞ்சைமேல் 3. தோட்டக்கா 4. பழைய கிண புஞ் 5. புதுகிணற்றி	ல். பற்றிரனவ சு.		பாசன்த் தின் பெயர்	7 පැමානයා 7.	அல்லத	<u>-</u> ළ බෝ	ழமக்க ஸ் தீ ர6	ட்டு னம்,		தீர் தா (வை <i>த்</i> 12ன் .		ළ බෑ	ர்வைத் நாறுகை.	.:	மரங்களின் எண்ணம்.		ரீர்வைத் நாரலோ.	தீர்வைத் தொகை.	கலங் க படி மொத தீர்ன	ட ந்தம்	•	Uthumalai Estate]
ப. புதுக ு றற புஞ் 6. மாகுமாரி ட	N ∂*. *	प्रक्र	பாசன	Billen Eegit.	B iburt	கோ.	ю. (പ. ഏ.	தரம்.	6 5€	யுபை.		6 5, - €	4.60ப்.	99 1990 1990	107 616		ந.அ.பை.	ரு.அ.பை.	ரு. அ	,பை.	9	
(1)	• •	(2)	(3)	(4)	(5)		(6)		(7)	((8)			(9)	(10) (11)		(12)	(13)	(14	l)	(15)	LA
நன்செய்	• •			1	18	0	0	3 2														• •	2
• • •			• •	• •	47	0	0	2 5	• •		••			• •				•••	• • .				NDH
• •		• •	• •	5	19	0	0	4 2	• •		. •				• •	• •		• •	• •		• •	• •	OE
	•	• •	• •	• <u>:</u>	20	0	0	2 3	• •		• •			• •	• •	• •		• •	• •		• •	• •	<u> </u>
• •	• •	• •	• •	7	12 15	0	0	26	• •		• •			••	• •	• •		• •	• •	•	• •	• •	DE
• •		• •	* *	- 11	-15 13	0	0	6 3	• •	•	• •			• •	• •	• •		• •	• •		•	• •	2 2
••	•	• •		_	47	0	0	4 6 2 5	• •		• •			••	* *	• •			• •			••	RS
••			••	3	15	Õ	ĭ	1 0	• •		••			• •	••	••		• •				•••	Č Q
••	•	•••			16	ŏ	Ō	î ŏ	• • •						• • • • • • • • • • • • • • • • • • • •				4.4				TA
••				10	18	Ō	1	7 4			••					••		• •	••			• •	1-3
• •	•		••	14	37	0	0	3 2							• •							• •	[7]
			4	_த க டெ	மாத்தம்	0.	8	1 6	• •	22	0 0)	9	0.7							3 10		M
நன் செய்		••		•	16	0	0	0 2	••		••		0	0 1	••		СŒ	ட் செஸ்		0 9		• •	EN
புன்செ ய்				• •	6	Õ	ī	1 4	• 1	1	12 0	ŀ	0	13 4	• •	• •	படி	ப்பு செஸ்	பேரஸ்		0 1	• •	NTS
புன்செய்				1	26	0	0	2 0	• •		• •			• •	• •	• •	•	• •	• •	11 '	72	• •	S
			• •	7	37	0	0	2 3	• •					• •	• •	• •							4
•••		• •	••	• •	41	0	0	3 2	• •		• •			• •	••	• •							A
புன்செய்		• •	• •	• •	28	0	Ŏ	3 3	••		• •			• •	• •	••							PART
புன்செய்	,	• •	• •	2 3	4 16	0	0	0 5	••		• •				• •	• • • • • • • • • • • • • • • • • • • •							-
• •		• •	• •	1	7.	Ŏ	0	0 5 0 3	• •		• •			* *				•					Ш
• •		• •	• •	Auπ	மொத்த	•	· +			13			0	15 10									
_							<u> </u>			-				15 10						_			
ஷ	எ ஸ்டேட்டை	_# (8 <i>8</i>	ர்ந்த	•17,	வெங்#0	<i>8</i> ഥ്ബിഖ	ரபுரம்	ை இராம 1346-ம்	ம் 6 6 பசலி)ந. பட் க்கு எ	டா <i>தார்</i> முதிக்(் நெ. கொடுத்	சங்க தே பட்	ரேலிங்கப் டா.	b ഥിക് ല	ுன், பெ	ான் எ	∏් ශ∟්ඛ	ள்ளே ஆகிய	இருவரு	க்கும்		
நஞ்சை கு		• •	••	7	14	• •		2	• •,		• •							• •	• •		• •	• •	
••		• •	• •		18	• •	_	7	• •	i i	• •				•			• •	• •		• •	• •	
••		• •	••	8	1	<u>··</u>	4	0	• •		••			••				• •	• •		• •	• •	
						••	15	••••	• •	14	0 0		10	9 3)				0 .		10	۸ ۳		ĸ
G				4							^ ^		_	<u> </u>	•	நிலத்த	ை	தீர்வை ரூ	•	10	9 5	• •	297
தோட்டம்		• •	••	1	••	••	• •	2		4	0 0		U	ر 2 0				- 4.		٥	Λ Λ		
																லான்டு	() () () () () ()	ஸ் சூ.		_	0 0	• •	
																படிப்பு							
				_	• •							_				ஆக மே	⊔(T eh)	ரு.	_		2 6		
				മി,	சீனிவாக							பொ	ன் ன ம்	பலம் 🥏					ம. சுப் ன	பயா தே	தவர்,		
						மா6ே	ராமர்.								கர் ன	ם.				5	ழமீன்த	san.	

ந. 116. ஆண்டிகுளம் மருதப்பபுமம். 70, இ. ப்ட்டாதார் மு. சுப்பையாத் தேவேர். 1912-ம் வருஷத்திய எஸ். எஸ். ந. 138. தபசில்.

நிலத்தின் விபரம்: 1. நஞ்சை. 2. நஞ்சைமேல் புஞ்சை. 3. தோட்டக்கால், 4. பழைய கணற்றிரவை புஞ்சை. 5. புது கிணற்றிரவை புஞ்	•	். பாசன த் தின் பெயர்	். கட்டளே அல்லது எண்ணர்	к —		யக்கட் இரண	டு ம். ု	தரம்	·	தீர்ன தார்?	வத் 2்ண்.			സൈകു തക.	<u>த</u> வுசு.	மரங்களின் எண்ணம்- காய்ப் பலாம்	மரங்களின் இர்வை அ	த் தீ ர்வைத்	9—13 வது கலங்களின் ப் படி மொத்தம் இர்வை.	ஷரு.
6. மாகுமாரி புஞ்சை.		5	16	, Ediri	சோ	. ம. ப	· - 24	•	ტ∙	9 1.	ബൈ.		æį.	ബ		001	கு. அ. வ	ப. ரு. அ. பை.	ക്ര. அ. பை∙	
(1)	(2)	(3)	· (4)	(5))	(6)		(7)		(8)			(9)		(10)		(12)	(13)	(14)	(15)
நஞ்சை அகப்பது	• • • • • • • • • • • • • • • • • • • •	-	2	2		1 5	0		 10		0	n	13	0	, ,	, .,				
நகுல்ல அவப்பது	• • • • • • • • • • • • • • • • • • • •	• • •		4	•	1 7	2	· ••			·	ŏ	15	3	• •			நஞ்சை தீர்வை .	. 52 7 7	• •
• •				5		2 4	Ō			••		1	4	ŏ	•			தோ ட்டக்கால் தீர் லை	0 8 11	• •
••		• •		6		3 7	4					1	15	6				ப, இணர் தீர்வை .	. 014 0	• •
• •	• • • •		<u>.</u> .	18		4 7	4			• •		2	7	6				புதுக் கிணர் தீர்வை	0 8 4	• •
• •		• •	3	1	• •	3 2		• •	15	0	0	2	7		3-తు 4	ந.		ඉදින 14-ස්ල		• •
• •	• •	• •	• •	2	• •	5 0	0	• •		• •	٠	3	12	0	• •			புஞ்சை மாகுமார்	1 1 9 2	• •
•••				Δ.		4 6	_						^	^	<i>a</i>			் தீர்வை. உட்ட 1	0 0 3	
	• •	• 7	•	ழை 5	••	3 5		• •		• •		2	11	11	தோட்ட கால் 3	_& 		ඉදින 1 .		• •
• •	• •	• • •	• • •	6	• •	1 3	4	• •		••		1	1	3	W1140 A	ம.		ஆக மொத்தம் .	. 56 3 2	••
••	•	•	• •	മെ		1 4	ō			••		î	$\tilde{2}$	ŏ	•		•	லாண்டு சென்ஸ் .	. 2 10 2	••
• •				രു		1 4	4			•••		ī	2	9	••			படிப்பு செஸ் .	A 5 1A	
••	•			ஷ		1 7	4			• •		1	7	3						• • •
• •	• •		• •	11	• • •	1 7	0	• •		• •		1	6	6	• •			ஆக மொத்தம்	59 3 2	• •
• •	• •	• •	6	14 to						_	_	_		_						
••				19		3 1	4	• •	17	0	; 0	2	11	4	• •					
••	••	• •	• •	24 25		2 5	0	• •		• •		2	9	6	• •					
••	• •	• •	1 **	26 26		2 5 1 3	0	••		• •		Z	3 2	9 8	• •					
••	• •	• •	• •	27		1 4	ŏ	• •		••		1	Ā	o 5	••					
••		•••	• •	28		1 4	ŏ	• •		• •		î	4	ñ	• •					
**	••	• •	••	29		1 6	ŏ	••		••		İ	7	10	••					

II Q.H	•••	6வ் 29 பில 30 31 . 32	0 0 6 4	1 10 4 1 13 9	புஞ்சை மாறைமாரி 1ல் 9 ந 0 0 1 ல-12 13 0 0 3ல் 4 0 1 7 0 0 5-803 0 0 13-14 0 0	3 5 0 4 Estate] Estate]
 H	••	34	0020	0 3 5	·· ஆகமொத்தம் 0 3	4 6 9-3-0/ 1-9-2
5	•••	7 51 52 56-57	0 4 3 0 0 3 4 0 0 1 0 0	3 11 6 2 15 7 0 13 7	ஒஃ 14-க்கு 21 வீதம் ரூ. 0-2-11. . தொட்டக்கால் 3-ம் நெம்பரில் ஓஃ 1-க்கு 21 வீத 	Ĥ.
	• •	ஆ க மொத்த ம்	0 10 6 4	52 7 7		(OŽI
	a"	தோட்டம் 16 நெ. 17—18	$\begin{array}{c ccccccccccccccccccccccccccccccccccc$	$\begin{array}{cccc}0&4&8\\0&4&3\end{array}$		DERS
		ஆக மொத்தம்	0 2 1 6	0 8 11	•	
		^{திணர் 33 நெ. நஞ்சை அபதபுஞ்சை}	0103	0 14 0		ATEM
i		புதுக்கிணர் 2-ல் 9 ந. 3-ல் 2 ந.	0 0 1 2 0 1 0 2			STATEMENTS
		ஆக மொ த் த ம்	0114 9 3 0	0 8 4	·	
:	7007		 மச்சாரி, மானேஜர்.	டி மாணிக்கவாசகம்	தாணப், .	தேவர், RT மீனதார்.
	ஊ த் தும ீலை, 1937-ம்@	ஆப ஏப்ரலம் 2 0 வ. ,	·		எஸ். கோடிலிங்கம்.	

தென்காசி தாலூகர்.

10-ம் நம்பர் காகிக்குவால் தாகா இராமம்

பட்டா நெ. 358 ஏ. சுப்பிரமணிய பின்னே 1, காந்திமதிதை பின்னே 2, மருததாயகம் பின்னே 3.

1912-ம் வருஷைத்திய S.S. ந. 156.

தப்சில்.

நிலத்தின் விபரம். 1 நஞ்சை.			பெயர்.	soft.							عرم	C- 9V-						រ េក្រស់	ளின் கிபரம் -) .			13- a ,		
2 நஞ்சை மேல் புஞ்கை 3 தோட்டக்கால். 4 பழையிணற்றிரவை புஞ்சை. 5 புது கணற்றிரவை ப		ä	பாசனத்தின் டெ	்ட்டி அல்லது சூர்.	பர் அல்லது சய்.	ක්	ஆயக்க இஸ்தீர்	கட்டு னைம்.	•	த்ரம்.	த ர் தா	തയുക് ഗുമത്ത്യ			തോക് തെടം.		₩.	ம ாங்கனி ன் எண்ணம். நாய்ப்பு மாம்.	தீர்வைத் தாரனே.	தீர்வ தொ	—— വൈத തേടം.	மெ	ங்களி படி ாத்த ரேவை	ظار	គំ
சை. 5 மானுமாரி புஞ்சை. (1)		たかい (2)	(3)	.] (4)	G Biburt G Ostu	கோ.	ம. (6)	'n.	₽.	ৰ্জ (7)	ტ.	∌ 4. (8)	и.	ჟ.	अ . (9)	u .	± ∰ (10)	(11)	ரூ. அ .ப. (12)	ரு. ப (i	அ. ப. 3)	ტ.	ه. (14)	ப.	(15)
நஞ்சை அகப்பத்து	••	••	••	1-ණ 5 2-ණ 7	173 27 28	0 0 0	1 0 4	4 2 6	7 0 0	••	19 21	0 0 	0	1 0 4	8 4 15	6 3 10	••	• •	•••	•	• •		··		
			€14	மொத	தம்.	. 0	6	4	7	,				6	12	7						6	12	7	
நஞ்சை	••	••	••	- 2-ట 8	2		· - ·	• •							6	වී හථා	பனே	34	0 0 21	0	7 1	0	7	1	
																			ஆக மொத்த லாண்டு செ படிப்பு செஸ்	eiv 💮	•••	7 0 0	3 5 0	8 5 9	
																			ஆக மொத	த்தம்		7	9	10	

வி. ஸ்ரீனிவாசாச்சாரி,

மானேஜர்.

எஸ். விஸ்வநாதன், கிளார்க்.

ஊத்துமில், 1937-ம் இல் ஏப்ரல்மீ 11 டை

மீளுக்டிகத்திரம் உய்யா,

கர்ணம்.

ம. சுப்னபயத்தேவார். ஜமீன்தார்.

ஜமிந்தார், 24-3-36.

	பட்டாதார். பட்டா பெற்றுக் கொண்டு முச்சலிக்கை										அரு ோ. செ ெம் வர	ා ණැත	ப்பால		ேதவ										Uthumala Estate]
1.0	றபடியால் பட்டாநகவே	பிற்றைக் அமைப்படுத	9	• •	0		l 17) 19	2 3	4 0	0 6		25	0	0	3 3	2 13	0 11	••		••				••	F .
Į.	அவருக்கு நேரில் கொடுக்கப்பட்டது. பட டாதார் நகஃப் பெற்				ஆக செ			5	4	6						15			• • •				6 1	5 11	
6	றுக்கொன்றபார். இராம ெட்மென்	பழைய கிணர் புதுக்கிணர் நஞ்சை மாளுமாரி	••••		• •	8	.7 4 1	2 2 2	2 3 0	2 2 0	••	2 13 13	8 12 12	${\bf 0}\\ {\bf 2}\\ {\bf 2}$	2 1 1	4 9 5	0 3 0	••	• •	••	• •		1	4 0 9 3 5 0	Ž.
	கையெழுத்து.																ே வ (ப ல ர	Б Ц	4 19	0 0 10 0 0 2 <u>1</u>	மொத்தம் 0 3 ்	⁻ 1 4	12 0 0	2 2 3 4 4 1	ногре
	இராம் கர்ணன் கையெமுத்து.																			<i>வான்</i> ர்	மாத்தம் இசெஸ் செஸ்	•••	2 0 0	9 7 9 3 1 4	RS' STA
	தொம ரயத்துக் க ள் 🕽																					-	13	4 2	TEI
	கையெழுத்து.									ബി.	சீ னி		சாரி, னேஜ	à.					đù	. தவசிக்கவ	ன்ணுத் தேவ ஹேட்ெ		- -		TEMENTS-
														3—36	•					மு. சுப்	மையா இத்வ				PART

*1

நிலத்தின் விபரம்.			υά.	Sot	ď													L	De ring எனி	ன் கிபரம்	.					
1. நஞ்சை 2. நஞ்சைமேல் புஞ்சை 3. தோட்டக்கால் 4. பழைய சிணத்திரதை			Son Gu	அல்லது கண்	₽ ∮®® ©€£ .	4	தம a	' W			£ ∂	ി ത	ā.	j	த ர்	a.	~~	மரங்க என்எ				9,] கலா	J.86	ரின்	ஷரு.	
புஞ்சை 5. புது சிணத் திரவை புஞ்சை 6. மானமாரி புஞ்சை	uj	rod.	பாசாணத்இன் பெயர்.	ecilen aya eegit.	क्रियातं भूकी	ഖി	றம ் ல் தி ர்	ணப	à.	தரம்.	தா	η Ζ σ	50) a		தான		தனுக.	காய்ப்பு மரம்.	இள மரம்.	தீர்வை தாரணே	தீர்வை . துகை.	படி தம்	மெ இர்வ	ளத் தை.	, TO.	
(1)		(2)	(3)	(4)	(5)		(6)		(7)	தடங்க(ரி இசா		_		(10)	(11)	(12)	(13)	(14)	(15)	İ	(16)	ESTATES
										ж. б	#. ரு	മഖ	ிங்கம்	Ыa	iden.	:										TE
_								.Ц. -			ლ∙	æ,	. பை.	9	љ. .	വെ.	,				கு. அ. ைபை.	ளு. ₄	Ŋ. E	തധ.		Ø
பாகாயத்து இணர்	••	••	••	 நஞ்	10 தசை பட்டி		10 0	0	0	••	2		3 0		9 8	0	• •	••	•.•	••	••		••			LAND ACT COMMITTEE
புதுக்கிணர்	••	• •	• •	1	12	0	1	3	0		13	12	2 2	(0 14	5	••	• •	••	••	••		• •			D 4
பு ஞ்சை மாளுமாரி				12	2.23	0	3	1	0	• •		٠.						• •		••			• •			CT
****		• •	• •	• •	24	0	1	4	0	• •		• •			• •		• •	• •	••	• •	• •		• •			O
• • • •		• •	• •	• •	26	0	0	7	0	• •		••			• •		• •	• •	• •	• •	• •		• •			₩
				ஆக	மொத் த ப	ь <u>о</u>	5	4	0			ଲ୍ୟ	•		3 9	9	••	••	• •	••	••	14	0	2		IMI
		2	-ம் கா	buit C	கண க் குப் ப	மன்	്പെ	12 601	569)- <i>&</i> (8	ன் தீ ர்வ			1	4 0	2	••	••	••	••	.`		••			TE
		_	۔ سر	0		On(தவ ப	ഹി	98	5-க்கு	5 0	9	10}		••						ப2ன த்தீர்வை .	8	0	5		æ
								- €7-æ	பெ	மரத்த	<u>க</u> ம் 8	0	5								ஆகமொத்தம்.	22	0			
• • • •		•	• •	• •	• •		•			• •		• •			• •		• •	• •	• •	• •	் ரோட் செஸ். செயில் செஸ்.	0	12			
••••		• •	• •	• • •	• •		:			• •		• •			• •		• •	• • •	••	••	படிப்பு செஸ்.	-	õ			\Box
				•																	ஆக மொத்தம்.	23	1	-		[Tthumalai
											_				_							_				E PL
											a l. §	न्हें कि जिल्ला जिल्ला	வாசா மா(केकार है डि न्स ह	-						(Illeg	ible), என்னைய				
													•	6	~						ம. சப்	ப யா (8,50	ህሰ, መደብት		Estate

கடங்கனேரி திராமம்.

Æ.	₽.	ர் ாம லி ங்கம்	Darler.
----	----	------------------------------	---------

பாகாயத்துக்கி புதுக்கிணத்தி புஞ்சை மாளுமாரி	•••••	i i i i i i i i i i i i i i i i i i i	10 12 22-23 24 26	0 1 3 0 3 1 0 1 4	0 0 0 0	2 6 0 13 12 2	9 8 0	• • •	· · · · · · · · · · · · · · · · · · ·			8 14. 	0 .5
			க மொ <i>த்த</i> ம்	. 0 5 4	ō	श्रुष	••				3	9 .	. 9
••••			••	• •	•• ••	••	 2-ம் நம்பர் C	கணக்குப் பட	 4 ஓலே ப2ன 569 பெருவடலி 95	திஸ்த்தின் தீர்வை 7 6 7 0 9 10		0	
								ஆகப்	ப2னத் தீர்வை	8 0 5	8	0	5
****	• • •		1	••	••	• •	•• ••	• •	ஆ கலெ	மா த்தம் தீர்ஷ்வ. ரோட் செஸ். ரயில் செஸ்.	22 0 0	11	· 7 0 9
	•••							<i>.</i>	<u> </u>	ஆகப் பேரீஜ்.	22		
••••	• • · ·	•• ••	••	. • •	••	••	••	ත-ග ලග ා	ா கணைக்குப்படி. ;	தண்ணீர் தீர்வை.		13 12	2

எம். சூர். சங்கரநாராயணய்யர், மானேஜ்ர்.

(Illegible), கர்ணம்,

ம. சுப்பையா தேவர், ஜமீன்தார்,

நஞ்சை	தின் விபரம், ச. சமேல் புஞ்சை.		பெயர்.	s decion	5 0					<u>ت رو</u>							ហ បាច់	കുണി ൽ വിധ	σ ι δ.	9-13-வது கலங்களின்	
. தோப் பழைய	டக்கா ல். ப கி ணற்றி ரவை புஞ்சை. னற்றிரவை புஞ்ன		பாசானத்தின் (னே அல்லது ணூர்.	ந ம்பர் அல்லது செய்.	6	ஆயக்க வீஸ்தீர்	ட்டு ணம்.	ġ	த ர் தர	'வை, ''70 2870	\$ 1.	\$ # 6	வை த் தாகை	·	¥ i	மைங்கள்ன எண்ணம் காய்ப்பு மும்ம்.	தீர்வைத் தாரஜேன்,	தீர்வைத் தொகை.	படி பெருத்தம் தீர்வை.	
. மானு	மாரி புஞ்சை. •	ь. Циец.	பாசான	51. Lan	ନୁଷ୍				STID.							B	மாங்க எண் காய்ப்பு	ளு. அ.ப.	ரூ.அ.ப.	ளு. அ. ப.	₽
	(1)	(2)	(3)	(4)	(5)		(6))	(7)		(8)			(9)		(10)	(11)	(12)	(13)	(14)	(15)
G.	a armir a			_		Зъп.	ம.	பு. ஆ.		6 5-	، اھ	. ப.	ளு. 0	₽į.	u.						
DU	🛊 அகப்பத்து	• •	• •	2	11	0	0	59		10	0	0	Q	5	9	• •	• •	• •	• •	• •	• •
		• •	• •	• •	12	0	3	2 2		0	0	0	1	10	3	• •	• •	••	• •	• •	• •
		• •	• •	4	16	0	2 2	6 0		0	0	0	1	6 13	0	• •	• •	••	• •	• •	• •
		• •	• •	*	11 12	0		1 2		17	0	0	0	13 12	4		• •	• •	• •	• •	• •
		• •	• •	5	6	0. 0	0	. 4		0	0	0	0	13	7	• •	• •	••	• •	• •	••
		• •	• •	J	7	0	3	0 0		0	0	0	•	10	6	• •	• •	• •	• •	• •	• •
		••	• •	••	8	Δ.	3 2	0 0		0	Ö	Õ	2 1	11	2	• •	• •	• •	• •	• •	• •
		••	• •	• •	6 பி	0	2	6 4		0	0	0	2	6	3	• •	• •	• •	• •	• •	• •
		• •	• •	6	52	ŏ	2	0 0		17	0	0	1	11	2		• •	• •	• •	• •	• •
		• •	••		5 3	ŏ	3	3 0		0	Ö	ŏ	2	13	11	• •	• •	• •	• •	• •	••
		• •	••	• •	55	Ö	4	0 0		0	ŏ	ŏ	3	6	5	• •	••	• •	••	• •	• •
		• •	• •	• •	56	ŏ	2	1 0		ŏ	ŏ	0	ì	12	11	• •	. 7	• •	• •	• •	
		• •	••	• •	58	Ŏ	1	3 0		0	Õ	ŏ	÷	2	8	• •	• •	• •	• •	• •	• •
		• •	• •	• •	59	ŏ	i	7 0		Õ	Õ	0	î	10	4	• •		• •	• •	• •	• •
		• •	• •	• •	72	ŏ	3	iŏ		0	Õ	Õ	2	10	6	••	• •	• •	• •	• •	• •
		• •	• •	• •	73	0	1	1 0		•	0	Õ	1	5 5	3	• •	• •	• •		• •	• •
		• •	- •	7	5 3	0	i	7 0		0	0	Ö	i	9	5	• •		• •	* *	•• '	• •
		• •	••	•	54	0	Ō	4 0		0	0	Ö	Ö	6	10	• •	• •	• •	• •	• •	• •
		••	••	••	94			¥ V	_	U	U	U			10	••	••	• •	• •		• •
				æ	y க மொ	2	0	5 0		0	0	0	32	2	8			••	••	32 2 8	
					த்தம்				-					 -							
,	ந ஞ்சை	• •	• •	lei	1	0	9	3 0		3	12	0	1	12	2			• •	• •		• •
		• •	••	• •	€01q	0	9	3 0		0	0	0	1	12	2		• •	• •	• •	• •	• •
			ஆக்	மொ <i>த்த</i>	ش	0	18	6 0	-	0	0	0	3	8	4	•		••		3 8 4	
			٠,٠	- 25	1,		 -		-	•	-	-			-	•	- •	•	•		

தப்சில்

்தாட்டக்கா ல்	••	••	••	3 செய் ஷே 5 செய் ஷெ 6 ஷெ 17-18	0	0 10 2 2 3 3 1	6 2 4 5 2 2 0 3	2 4 6 0 0 2 6 2	5 0 0 0 5 0 0 2	0 0 0 0 0 0 8	0 0 0 0 0 0	0 0 0 0 0 0 0	3 9 10 10 13 13 4 10	1 3 5 6 0 2 4 10			•••	••		•••		
		ஆக ெ	மாத்த	ம்	1	9	2	6	0	0	0	6	10	7	••				6	10	7	
ப.கினர்	 ,a	். நஞ்சை ப	 சாகுபப	3 3 9-	0	1 8	0 3	3	2	1	4,	0	14	0	- 	• •	••	••	0	1 4 	0	••
புதக் செணர்	••	••	2 3 	9 2 624	0 0	0 1 1	1 0 5	2 2 0	0 0 0	0 0 0	0 0 0		••		••	••	• •	••		•••		•••
		ஆக செ)மாத்த	தம்	0	2	6	4	9	3	0	1	3	8					1	3	8	
புஞ் சை மானுமாரி		 	1 8 7 5 15	12-13 5 8	0 0 0 0	3 0 0 0	5 2 2 0 6	0 2 0 0 6	0 0 0	0 0	0 0 0				•••							•••
		ஆக ெ	மாத்த	வ்	0	5	3	5	9	3	0	2	6	2					2	6	2	
								_									ஆ சமொத் வா ண்டு படிப்பு பெ	தம் பேரீஸ் செஸ் சஸ்	46 2 0		5 2 11	
																	ΔLE	ெ மாத்தம்	4	9 5	6	

சு. மா. தனபாலு செட்டியார்.

. ஐபின் தாக்

Statement by Mr. Dhanapal Chettiyar, Shrotriyamdar, Arambakkam. சென்ணே எஸ்டேட்டு லாண்டு ஆக்ட்டு கமிட்டியார், சட்ட நிரூபண சபைாயரால் தேர்ந்தெடுக்கப்பட்ட பார்லிமென்டரி கமிட்டி உத்திரவுபடி, தயார்செய்த ஸ்டேட்டுமெண்டு. **9**4 මුම பட்பதார் குத்தகைக்கு விடப் பட் விவரம். (ருமம் சரவே செய்யப்பட்டி ருந்தால் கவர்ன்மென்டா ரால் அல்லது ஆமீன் தாரரால், **ஈம்பக்கும் புதிதா பழமை**யா கைப்பற்று. ஜபீன்தாரரால் வசூ டி.மான்.டும் லிக்கும் த*ுகை*. ர் பெயரும் விலாசமும். வசூலும். விஸ்தீர்ணம் விருந் எஸ்டேட்டில் அடங்கிய நிலங்களின் விவரங் சங்கியை சேரட்டு. விஸ்திர் 1908-ம்ளூத் த அனிதி நிலங் கு விடப்பட்ட தீர்வை. ் பிருவின் தார் நாதின் திரு அயன் ணம். செஸ். ஆயக்கட்டு **ाम्बान्मा**त **പേറു च**ाीक न्यी खं பாரஸ்பட்டு இருமற் giò. (3) (4)(5) (6). (7) (8) (10)(11)(12)(13)(14)(15)(16)(17)(18)(19)வ.செ. எ.செ. ரு. அ.ப. ளு.அ.ப. ளு.அ.ப. ளு.அ.ப. ளு.அ.ப. ளு.அ.ப. சுரோத் திரியம், 1,037.27. 614.20. 3,328-11-0. 1-0-0 3,328-11-0. 182-5-0. எரிகள் 7 இல்லே. அடங்கல் 3,568-10-4 3,568-10-4 இல்லே. 1. கணக்கு புதிசு. 140-62 போஸ்டு மூலமாய் முன் தயார் செம் முதல் இதுகளி சிட்டா வ இனும். 14-0-0 **நன்**செய் ல் அடை சூல் கண 2. நோட்டம் வரையில் க்குகள். ரெவி மானம் இனும். (அயிடம் கடை 3. தூக்கிரி னியூ 25). இனும். வியமா வியமா யாது. ர் 220 தெ. போஸ்ட்டு. 4. விறகட்டு விரையகர் ய் எடு மானியம். த்தது. 5. தண்ணீர் சு. மா. தனபாலு செட்டியார் மக்கலம் திருக்குழுக்குன்றம் பந்தல் படைத்து ஆமீன் தாரளை மென்ச சாவே ஆகவில்வே. இனும் 6. லக்கிமி நாராயண பெருமாள் **மா**னியம். 7. தச்சன், செங்கல்பட்டு [Ar ambakkam ' Shrotriyam கருமான் மானியம். 8. காணி மானியம்.

Memorandum by Matha Sri Kamalathammal, guardian of the Zamindar of Palavaraikadu.

Mathusri Kamalathammal Ayiyar, guardian of minor Zamindar of Palaverikadu, Mudukkur post, Pattukottah taluk, Tanjore district, submits as folowa:—

- 1. My son Muthuvairava Akasam Servaikarar is the proprietor of the following villages:—
 - (a) Palaverikadu, (b) Maravakkadu Vadapathy, (c) Maravakkadu Thenpathy and (d) Vavajikottai.
 - 2. Origin of title of these villages is as follows:-

In 1850, there was a partition between the then Zamindar of Athivetti and his brother—a predecessor of my minor son. This partition is evidenced by an unregistered partition deed and a true copy of the same is herewith enclosed for perusal. By virtue of that partition, the above villages here allotted to my son's predecessor in title. Ever since the above villages have been in the enjoyment of the predecessors-in-title of my son. But with regard to Maravak-kadu Thenpathy, there was a dispute some years ago. In O.S. No. 73 of 1922 on the file of the Sub-Court of Tanjore, it was decided that Maravakkadu Tenpathy belonged to and was in the possession of Athivetti zamindar and that Maravakkadu Vadapathy belonged to and was in the possession of my husband (minor's father). A'correct copy of the judgment in the said suits is herewith enclosed for perusal. Subsequently I purchased for my son the said village of Maravakkadu Thenpathy on 7th April 1932 from one Ramaswami Chettiar of Puduvayal, who became as owner at the time. A private copy of the registered sale deed is herewith enclosed for perusal.

Thus my son has become the proprietor of all the above villages after the death of my husband.

3-A. Palaverikadu.—This village was recently surveyed by the Government and a Record of Right has been made.

U												Extent.
												ACS.
ls per survey	_											
Total wet				• •				• •		• •		120-12
Manavari				••								250.6
Dry		٠.	• •		• •	• •		• •	• •	• •	• •	598-7
Poramboke		•	••	• •	••	• •	• •	• •	••	• •	••	123.6
										Total	••	1,093-1
Of the above	total-	_										
My son ow												
(a) as par	nnsi (iruv	aram) l	and								
Wet		• •		• •	••	• •	• •	• •	• •	• •	• •	14.7
Dry	_	• •	• •	• •	••	• •	• •	• •	• •	• •	••	84.5
Mana	veri	••	• •	• •	• •	• •	••	••	• •	••	• •	10.6
								Total	i, pan	nai land	••	109-8
(b) Melva	rem :	right	:a—									
Wet						• •						105-3
Dry			• •	• •	••	••	••	• •				440.6
Mana	vari	••	• •	••	••	••	••	••	• •	••	••	223-1
								Tot	al, m	elvaram	• •	769-1
(c) West	a land	l. dr	v									64.7
(d) Zami	n Dore	unbo	ke tar						•••	•••	•••	115.8
(s) Sircar	r. Put	olie '	Works	Depar	tment :	ooramb	oke el		••	•••	• • • • • • • • • • • • • • • • • • • •	17.6
* (f) Many	am S	ri At	hiappe	ıswa m i	, mana	vari					• •	5.7
* (g) Many	am S	ri Vi	navakı	ar, mai	navari							2.9

Rent tenure.—The melvaram is payable in kind according to the customary amani tenure in the village, but in 1914 the ryots and my husband have entered into registered engagements (muchilkas by ryots) by which the ryots have to pay cash rent for 29 faslis from fasli 1323 up to fasli 1352 and at the end of the term, the ryots have to pay rent according to the amani tenure.

Cash-rent rates as per muchilikas are as follows:---

Rs. 40 per veli of irrigated wet a year.

Rs. 20 per veli of manavari wet.

Rs. 40 per veli of well-irrigated garden crops in dry lands, such as, cholam, ragi, chillies, brinjals, plantains, etc.

^{*} Granted as manyam for puja and neivedyam.

Rs. 25 per veli of rain, fed dry crops, such as, groundnut, pulse, dholl, gingelly, kambu, etc.

Rs. 37-8-0 for garden lands in which coconut, jack and other trees exist.

Rs. 15-0-0 for varagu crops on dry lands.

1/3 varam for tree, if cut.

Besides the above rates of rent, the ryots have to pay to the melvaramdar-

				RS	, A,	P,
For kudivaram swathanthram			• •	G	12	0
As mahamai for Palani Andava	rswami	• •	9-4	0	6	0
For talaiyari	•-•	•••	••	0	4	0
	Sawthan	nthrams	Re.	1	6	0

Varam rates for the royti lands are as follows:-

Deducting 21 marakkals for cooly, kalavadi, for every kalam of gross yield in wet and dry lands.—

- (a) ½ of the remaining produce is payable as melvaram rent for irrigated wet, i.e., 6 markkals for 1 kalam.
- (b) 51 marakkals melvaram for manavari and dry lands.
- (c) 41 marakkals melvaram for garden lands (well irrigated crops).
- (d) 1/3 varam for coconut trees and other trees.

The total demand for Palaverikkadu as per cash rent for one fasli comes to Rs. 2,238-6-4.

3-B. Maravakkadu Thenpathy and Vadapathi.-

		_	•	-				ACS.
My son owns	-Pan	ni iru	varam-	_				Acc.
Wet	• •	••	• •	***	••		• •	4.13
Dry		• •		• •	• •	• •	• •	130.30
Manavarai		••	••	••	••	••	••	36.51
(a) Pannai la	nd tot	al		••	• •	••		170.94
(b) Melvaram	right	s						•
\mathbf{W} et	• •		• •	••				4.95
\mathbf{Dry}	• •	• •	• •	***	• •	-	••	13.18
Manavari	••	• •	••	••	••	••	• •	27.25
Melvaram	rights	total	••	••		••	••	45.38
(c) Waste, di	·y	••	••	•••	• •	••		8.09
(d) Zamin po	ramb	oke, er	i, tank	pond,	burial	ground		30.84
(e) Sirkar P.	W.D.	poram	boke	-	••	•	••	6.03
Grand	l total	exten	t for t	he abo	ve two	villages		261.28

N.B.—Melvaram rent is being collected in money at the rates mentioned for Palaverikkadu. These are temporary money rates. The permanent tenure is amany and the rates are the same as those mentioned for Palaverikkadu.

3-C. Vavojikotlai.—

My son	OWI	1 6 —-							ACS.
Wet	••	••	••			••	••		53.83
\mathbf{Dry}					• •	• •	• •		296.92
Mana	vari	• •	••	• •	• •	• •	• •	• •	21.74
									372.49
Pora	mbol	ke	••		••	••	••	• •	74.89
							Total	••	447.38

Of this extent my son owns only the kudikkani right in 64.74 acres-

								ACS.
Wet	• •		• •		• •	• •	• •	7:60
Dry Manavari	• •	••	• •		• •	<u>-</u> -		51-95
Manavari	••	• •	••	• •	••		••	5.19
						•		64.71

- 4. Demand for the above three villages
 - (a) Of Palaverikkadu, Maravakkadu Thenpathy and Vadapathy comes to Rs. 3,513-12-9 per year including the incomes from Pannai lands.
 - (b) Peshkash payable to Government for the above villages per year comes to Rs. 259-8-0.
 - (c) Road cess comes to Rs. 317-4-0 a year.
 - (d) Education cess comes to Rs. 35-4-0 a year.

Besides the above my son pays the water-cess for Pannai lands in the three villages and it comes to Rs. 569-5-0 year.

- 5. Irrigmion Sources.—
 - (a) Palaverikkadu—There are three irrigation tanks in the village. I improved these tanks by spending Rs. 2,500 which I borrowed from the Government for the purpose in 1934.
 - These tanks were originally rain fed and they are fed for the last three years by the Mettur Canal Water.
 - (b) Maravakkadu Vadapathy—There is only one irrigation tank which was originally rain fed, but for the last three years it is fed by Mettur Canal Water.
 - (c) Maravakkadu Thenpathy—The wet lands are irrigated by the water of Parayan-kulam situate in Athivetti village. This tank also is fed for the last three years by the Mettur Canal water.
- 6. Waste lands.—In Palaverikkadu an extent of nearly 10 acres has been brought under pannai cultivation in fasli 1347.
 - 7. There has been no assignment of tank bed lands.
- 8. All the 3 villages have been recently surveyed by the Government and record of rights prepared.
- 9. Pannai lands in the villages have been enjoyed as such, ever since the villages came into existence.
 - 10. Demand, collection and balance accounts are maintained for the villages.
 - 11. Pattadars do not sublet their patta lands.
- 12. I shall send a correct copy of the judgment of the District Judge of Tanjore West in O.P. Nos. 307 and 309 of 1929, in which it has been decided that Palaverrikadu village belongs to my son, if necessary.

I enclose also an original muchilika embodying the rates of rent and varam rates and other terms.

ENCLOSURE.

- 1913-ம் இறி ஜனவரிப்பீ 11 டை பட்டுக்கோட்டை தாலூகா, அத்திவெட்டி கீழக்காட்டில் இருக்கும் ஆகா சம் பழனியப்பன் சேர்வைகாரர் அவர்கள் குமாரர் மரவ ஜாதி சிவமதம் மிராசு ஆகாச பழனியப்பஞ் சேர்வைகாரர் அவர்களுக்கு ஷே தாலூகா பழவேரிக்காட்டில் இருக்கும் த. காத் தான் அம்பலகாரன் மகன் அம்பலகார ஜாதி சிவ மதம் குடியிராசு சிதம்பரத்தம்பலகாரன் எழுதிக்கொடுத்த ரொக்க இஜாா முச்சிலிக்கா.
- 1. அத்தி வெட்டி ஜெமீன் முன்னேர்களால் தங்கள் முன்னேர்களுக்கு கடைத்து தங்கள் முன்னேர்கள் அனுபவித்து வந்து தற்காலம் தங்கள் அனுபவத்திலிருந்து வருகிற பழவரிக் காடு கிராமத்தில் அடியில்கண்ட என்னுடைய ஹோல்டிங்கிலிருக்கிற நஞ்சை புஞ்சை நிலங்களுக்கு தாங்கள் மேல்வாரதாரராகவும் நான் குடிக்காணிதாரராகவுமிருக்கிறேன்.
- 2. அடியில்கண்ட விபரப்படி என் பேர்வழி நஞ்சை புஞ்சை தோப்பு வகையரு நிலங்களுக்கு தங்களுக்குச் சேரவேண்டிய மகமையுள்பட சகல மேல்வாரங்களுக்குரகவும் காவல் சொரணுதாயம் ரோட்டுவரி முதலான ரொக்கவரும்படிகளுக்காகவும் பசலி 1-க்கு ரூ. 10 அ. 4 பை. 3 வீரும் நாளது 1322-ம் பசலி முதல் 1352-ம் பசலி வரையில் பசலி 30-க்கு செலுத்து வதற்காக தாங்களும் நானும் ஏற்படுத்திக்கொண்ட நிபந்தனேகளாவன.

- 3. அடியில் கண்ட நிலங்களுக்கு பசலி 1-க்கு நான் செலுத்தவேண்டிய ரூ.10 —4—3ம்-நவம்பர், டிசம்பர், ஏப்ரல், மே, இந்த நாலு மாதங்களில் நிரவல் படிக்குள்ள கூடுதல் துகையை ஒவ்வொரு பசலியிலும் மேலேகண்ட மாதங்களில் அந்தந்த மாதம் 10 உக்குள் தங்களிடத்திலாவது தங்களால் நியமிக்கப்படும் உத்தியோகஸ்தேரிடத்திலாவது செலுத்தி ரசீது பெற்றுக்கொள்வேளுகவும்.
- 4. பாய்ச்சல் நஞ்சைக்கு பசலி 1-க்கு வேலி 1-க்கு ரூ. 40—0—0 வீதமும் மானவாரி நஞ்சைக்கு பசலி 1-க்கு வேலி 1-க்கு ரூ. 20—0—0 வீதமும் புஞ்சையில் கிணத்தெறவையினுல் சாகுபடியாகும் சோளம், கேழ்வாகு, மிளகாய், கத்தரி, மரவள்ளி, சக்கரவள்ளி, வாழை முதலிய பலன்கள் சாகுபடி செய்யும் நிலங்களுக்கு பசலி 1-க்கு வேலி 1-க்கு ரூ. 40—0—0 வீதமும் புஞ்சையில் மானவாரியாய் சாகுபடியாகும் கம்பு, உளுந்து, துவரை, எள்ளு, கடிலே முதலிய பலன்கள் சாகுபடியாகும் நிலங்களுக்கு பசலி 1-க்கு வேலி 1-க்கு ரூ. 25—0—0 வீதமும் புஞ்சையில் தென்னமரம் பிலாமரம் மாமரம் முதலிய மரங்களிருக்கும் தோட்டக்கால் நிலங்களுக்கு பசலி 1-க்கு வேலி 1-க்கு ரூ. 37—8—0 வீதமும் புஞ்சையில் வரகு சாகுபடி செய்யும் நிலங்களுக்கு பசலி 1-க்கு வேலி 1-க்கு ரூ. 37—8—0 வீதமும் புஞ்சையில் வரகு சாகுபடி செய்யும் நிலங்களுக்கு பசலி 1-க்கு வேலி 1-க்கு ரூ. 15—0—0 வீதமும் கூடுதலாகும் துசையை 3-வது மாங்களே தங்கண்ட நிபந்தனேட்படி செலுத்துவைக்கிறேன் என்னுடைய ஹோல்டிங்கிலிருக்கிற மரங்களே தங்கள் உத்தரவன்னியில் வெட்டுகிறதில்லே. வெட்டக்கூடிய மரங்களே தங்கள் உத்தரவின் பேரில் வெட்டி திராம் வழக்கப்படி, தங்களுக்கு மேல்வாரும் திரையில் பெருத்துவருவேனுகவும்.
- 5. இராமத்தில் வெகுகாலமாய் ஏற்பட்டு நடந்துவரும் மகமை சுவந்தரத்துக்காக ரொக் கமாய் கொடுக்கிறதாய் ஒப்புக்கொண்டது நஞ்சை புஞ்சை வகையரு வேலி 1-க்கு குடிகறணம் சுவந் தாத்துக்கு அணு 12, மரவகாட்டிலிருக்கும் பழலையாண்டவர் சுவாமி சோவில் மகமை அணு 6, தீஷயாரி அணு 4, ஆக ரூ. 1—6—0 வீதம் என்னுடைய நிலங்களுக்கு கூடுதலாகும் துகையை 3-வது பாராவில் கண்ட நிபந்தீனப்படி செலுத்திவைப்பேகுகவும்.
- 6. அடியில் குறித்தபடி என்னுடைய ஹோல்டிங்கிலிருக்கிற நிலங்களில் உயர்ந்தரெட்டுள்ள நிலங்களில் தாழ்ந்தரேட்டு நிலங்களில் சாகுபடியாகும் பலன்களே சாகுபடி செய்தாலும் தாழ்ந்த ரேட்டு நிலங்களில் உயர்ந்த ரேட்டு நிலங்களில் சாகுபடியாகும் பலன்களே சாகுபடி செய்தாலும் இப்போது ஏற்பட்டிருக்கிற தீர்வைப்படி செலுத்திவைப்பேகுகவும். தென்னேமுதலிய பலனிருக்ஷங் கள் வைத்தால் 4-வது பாராவில்கண்ட தோப்பு தீர்வையே செலுத்திவைப்பேகுகவும்.
- 7. இந்த முச்சலிக்காவில் கண்ட துகையை இதின் 3-வது பாராவில் கண்ட கெடுப்படி. நான் செலுத்தத்தவரினுல் தவரின் காலமுதல் பாக்கியாகும் துகைக்கு மாதம் 1-க்கு ரூ. 100-க்கு அணு 8 வீதம் வட்டியுடனும் தாங்கள் வேண்டும்போத செலுத்திவை க்கிறேன்.
- 8. மேற்படி நிலங்களில் வெள்ளச்சேதம், வரள்சேதம், சாலி சொல்ப விளேவு முதலியவை களிஞல் நஷ்டம் நேரிட்டாலும், என்னுடைய அஜாக்கிரதையிஞல் தரிசு போட்டுவிட்டாலும் அத**ற்** காக தாங்கள் யாதொரு வஜ வும் செய்து கொடுக்கவேண்டியதில்லே.
- 9. மேற்படி கிராமத்திலுள்ள புறம்போக்கு தரிசு வகையறு நிலங்களில் நான் பிரவேசிக் சேறதில்லே. தாங்கள் உத்திரவுப்படி நான் சாகுபடி செய்தால் அப்படிப்பட்ட நிலங்களுக்கு மேற் கண்ட ரேட்டுப்படி நிலத்துக்குத்தக்க தீர்வை அல்லது கிராமவழக்கப்படி வாரம் செலுத்தி வைப் பேளுகவும்.
- 10. இந்த முச்சலிக்காவில் கண்ட நிபந்த**ீனகளி**ன் படிக்கு**ள்ள துகைகளே** நான் செ**லு**த்த**த்** தவரினுல் 1908-ம்@ுத்திய மதராஸ் 1-வது ஆக்ட் நிபந்த**ீனகளி**ன் படிக்கு என்**னி**டம் வசூல் செய்து கொள்ளலாம்.
- 11. இந்த முச்சலிக்கா ஊர்ஜிதத்திலிருக்கும் வரையில் எனக்கு பட்டா வேண்டியதில் வேளையில் எனக்கு பட்டா வேண்டியதில் வேளையில் எனக்கு பட்டா வெண்டியதில் இதன் மூலம் ய நான் கட்டுப்பட்டிருக்குறேன்.
- 12. இந்த முச்சலிக்காவுக்கு துகை செலுத்திஞல் தங்கள் முகருள்ள ரசீதைப் பெத்துக் கொண்டு செலுத்துகிறதே தவிர வேறு காரணங்களிஞல் துகை செலுத்துகிறதில்லே செலுத்தி னதாக நான் சொன்**ஞலும் அ**தைத் தாங்கள் எத்துக்கொள்ளவேண்டியதில்லே.
- 13. அடியில் கண்ட நிலங்களே நான் பிறருக்கு ஒத்தி அல்லது கிரயம் செய்து கொடுத்தா லும் வாங்கிணுவும் இர்த முச்சலிக்காலில்கண்ட நிபந்தினப்படிக்கு**ளள் துகையை** தங்**களிடம் மனு** மூலம் தெரியப்படுத்தி மாறுதல் செய்து கொள்ளுகிறேம்.
- 14. இதன் 5-வது பாராவில் கண்ட சுவந்தரங்களே அந்தந்த அசாமிகாரர்களிடம் வேலேயை வாங்கிக்கொண்டு அந்தந்த பசலி ஆகேருக்குள் சேர்ப்பிவித்துப் போடவேண்டியது.
- 15. இந்த முச்சலிக்காவில் கண்ட துகைக்கி அடியில் கண்ட நிலங்களும் ஜவாப்தாரியாக யிருக்கிறது.
- 16. இந்த முச்சலிக்காவில் கண்ட துகைக**ோ 3-**வது பாராவில் கண்ட கெடுப்படி. **ஒல்** வொரு பசலியிலும் செலுத்திவைக்கத் தவரிஞல் பிந்திய கெடு நிபந்த**ேனயன்னி**யில் தங்களுக்கு இஷ்டமிருக்கும் பக்ஷத்தில் போஸ்டு மூலம் எனக்கு நோட்டீசு கொடுத்து இந்த முச்சலிக்காவை ரத்து செய்து போடலாம்.
- 17. இந்த முச்சலிக்கா கெடுமுடிந்த பிறகு அமானி சிஸ்ட்ப்படி கண்டு முதலாகும் தானி யங்களுக்கு கிராமவழக்கப்படி நஞ்சை புஞ்சை எல்லாவித பலன்களுக்கு உடவாரம் கலம் 1-க்கு 2வ-மாக்கால் வீதம் கூலி களவடி தள்ளி பாக்கிக்கு கலம் 1-க்கு சகம் சுவந்தரமுள்பட மேல்வாரம் பாய்ச்சல் நஞ்சைக்கு மரக்கால் 6-ம் மானுவாரி நஞ்சை புஞ்சை நிலங்களுக்கு மரக்கால் 5வ-ம் கிணத்தெறவையினுல் சாகுபடியாகும் பலன்களுக்கு மரக்கால் 4வ-ம் காய் தானியங்களுக்கு மரக்கால் 4 த-ம் தென்னந்தோப்பு வகையளு பலவிருக்ஷங்களுக்கு 3-ல் 1 மேல்வாரமும் செலுத்திவைப் பேனுகவும்.
- 18. இந்த முச்சலிக்காவில் கண்ட நிபந்த2ீனகளின்படி நானும் என் வார்சுகளும் என்னுல் எவ்வித புத்தியதையை அடைசிறவர்களும் கட்டுப்பட்டு நடக்க இதின் மூலமாய் சம்மதித்து என் மஞேரா சியின் பேரில் இந்த முச்சலிக்கா எழுதிக்கொடுத்தேன்.

mangalam Mutta]

ENCLOSURE

சொத்து விபரம்.

தஞ்சாலூர் டிஸ்டிரிகட்டு, முத்துப்பேட்டை சப்-டிஸ்டிரிகட்டு, பட்டிக்கோட்டை தாலூகா, அத்தி வெட்டி குறுமீனச் சேர்ந்த பழவரிக்காடு சிராமத்தில்.

க் ஷ்டியூல் தெ.	ஸ்தல விபரம்.	eg) est	விஸ்தீர்களம்.				
-		வே.	юл.	கும்.	ლ	4 . 6	பை.
1	குகு வகையரு புகுசைக்கு தெற்கு, ராவுத்தன் வகையரு புகுகைக்கு மேற்கு த. நாராயணன் புகுசைக்கு வடக்கு, ஓதங்கைக்கு இழக்கு, இதற்குள்பட்ட கரு: பன புகுசை வரகு தாம்		O 2	68	2	0	3
2	பெரியதும்பி வகையரு புஞ்சைக்கு மேற்கு, ராவுத்தன் வகையரு புஞ்சைக்கு தெற்கு இழக்கு வடக்கு இற்குள்பட்ட முனியன் புஞ்சை கம்பத் தாம்	•	0 1	58	1	15	9
3	சுப்பன் பூசாரி நஞ்சைக்கு பிழக்கு, மாரிமுத்து நஞ்சைக்கு வடக்கு, கோபாலன் நஞ்சைக்கு மேற்கு, வாய்க்காலுக்கு தெற்கு, இதற்க்குள்பட்ட பாய்ச்சல் நஞ்சை	•	0 2	38	4	12	6
4	வாய்க்காலுக்கு தெற்கு, சாமி அழகப்பன் நஞ்சைக்கு மேற்கு, வ. பாலன் நஞ்சைக்கு வடக்கு, வெ. பாலன் நஞ்சைக்கு சிழக்கு, இதற்குள்பட்ட நாத்தங்கள் நஞ்சை பாய்ச்சல்	,	Ð 0	50	1	0	0
	ஆக நஞ்ணச பு ஞ்ணச கூடிதல் சுவந்திரம்		0 1	14		12 7	6
	शु ढ .				10	4	3

Memorandum by Sri M. Vasudeva Rao, Muttadar of Mahendramangalam, Jakkasamudram post, Salem district. dated 6th January 1938.

The rates of rent in my estate range from 6 annas to Rs. 3 per acre for dry lands and Rs. 5 to Rs. 10 an acre for wet lands. They do not seem to vary accordingly to the fertility of the soil but they seem to have been fixed arbitrarily and indiscriminately without reference to the nature of the soil or other natural facilities for cultivation. These rates have been in force since paimash settlement in the eighteenth century.

- 2. Customary cess collected by me is mainly the land cess levied under the Local
- 3. The number of tanks are four. All of them are fairly in good repair except one small tank the repair of which was taken up this year and will possibly be completed in 1938. They are no other sources of irrigation. Minor repairs are being done as their necessity arises. It is not possible to give the amount of money spent on repairs as the question does not give the number of years for which this information is required. Tankbeds have not been assigned for cultivation but they have been encroached upon by the adjacent pattadars. Hence it is not possible to give the exact extent.
 - 4. 419.77 acres.
 - 5. (i) Jamabandi chitta showing the demand for each year.
 - (ii) Day book showing the daily collections.
 - (iii) Demand, collection and balance account.
 - (iv) Sivayijama register.
 - (v) Sodi and assignment register.
 - (vi) Patta registry file.
- 6. The particulars for each village are not available. The demand for last year was Rs. 3,680-3-11 excluding cesses and collection was Rs. 3,155-10-5 including the cesses.
- 7. The figures and information are not available. The pattadars sublet their lands to tenants at the rate of one-fourth of the gross produce from the land and half the assessment due on the land to the landholder. In rare cases fixed quantity of grain is also agreed upon regard being had to the fertility of the soil and the demand for lands for cultivation. For dry lands about 60 measures of grain and one rupee may be taken as lease for one acre and for wet lands 240 measures of paddy and Rs. 5 per acre.
 - 8. There are no mokhasas, inams, etc., in my estate.
- 9. The forest abounds in trees fit for fuel and agricultural implements ordinarily required by the ryot. Leaves for wet lands are generally available. For the use of the forest produce mentioned above a ryot who owns a plough, i.e., a pair of ploughing cattle pays to the landholder one rupee per annum.
 - 10. The extent of private lands is 70 acres and all of them are of old orgin.
 - II. No survey has been made.

Memorandum by Sri T. Ramachandra Rao, Zamindar of Elimbedu, dated 5th January 1938.

Elimbedu zamin is a permanently settled estate. Although in olden days the varam system of tenure was in vogue, since 1912 all revenue is being collected on a purely cash basis. Under the varam tenure, in the Chingleput district half the gross produce of land is payable to the zamindar.

I annex a statement showing the rates of rent prevailing in my village. In it I have indicated whether the land is nanja or punja, the state of fertility (i.e., the taram or class of land) and the facilities for irrigation. The rainfed (manavari) lands are divided into two groups, viz., wet and dry.

My ancestors purchased the zamin village in 1879. In S.A. No. 209 of 1883 of the Madras High Court, the varam conditions were settled. Out of a gross produce of 120 marakkals of paddy, 10 marakkals were set apart for payment to the village karnam, talayari (tukkiri), vetti and kambukatti (irrigating labour). The balance of 110 marakkals were divided equally between the zamindar and the cultivating tenant.

This system of varam tenure obtained between the years 1883 and 1905. In 1905, all lands in the village with the exception of those under lake irrigation (i.e., manavari lands, both wet and dry) were brought under a cash system of tenure with the consent of the parties. A retired settlement officer of the department was then engaged to classify the lands for revenue purposes. The basis on which he proceeded was to determine revenue in terms of the producing capacity for paddy; but the tenants were given the liberty to utilize the land for any other crop so long as they paid the revenue fixed at this settlement.

With regard to lake irrigated lands, however, the system of payment in kind was continued. Four rates of grain lease were fixed, according to which the cultivating patta holders had to pay 39, 33, 27 or 12 marakkals of paddy per cawny. These contract rates were embodied in the lease-deeds which were prepared and registered. In the year 1912, this system was revised and all grain leases in respect of the patta holders were cancelled. In their place, a system of cash rent was introduced, and this prevails at the present moment.

2. The following levies are collected from ryots according to custom:—
Merai for temple purposes at 1½ annas per rupee of land revenue.

Road fund and education cess at 1 anna per rupee of land revenue.

Vetti and kambukatti at 1 anna per rupee of land revenue.

The first and last are utilized for the purpose for which they are respectively levied. As for the road fund and the education cess, the one anna collected represents the share of kudivaram out of the amount payable to Government. The melvaram share is paid by me as zamindar, so that I have to pay to Government at the rate of 2 annas per rupee of land revenue.

- 3. The following sources of irrigation in Elimbedu village may be mentioned:—
 - (1) Lake—covering an area of 183 69 acres.
 - (2) Thangal—covering an area of 2:12 acres
 - (3) Arani river channel.
 - (4) Kummangalam madu passing along the southern boundary of the village and useful for baling only.
 - (5) Thirteen wells owned by the zamindar.

The lake has been classed as a railway affecting tank and is being maintained in a sound condition. A watchman on an annual payment of Rs. 150 is engaged to look after the bund and to report to the zamindar about any breaches or wastage of water-supply. The thangal bund is also being kept in good order. River channels are repaired from time to time at the cost of the zamindar. With the exception of two wells whose parapet walls have been washed away by floods, all the wells are in a fair working condition. The cost of maintaining these sources of irrigation is roughly Rs. 1,000 per year on an average.

There is no cultivation in the 183 69 acres of lake bed, but there are patta lands in the water spread space of the lake, originally styled as "Samudayam" lands. The recent survey has cancelled the nature of samudayam lands by converting them into pattalands.

4. Since 1908, there has been no case of assignment of waste land for cultivation purposes in my village.

- 5. We have-
 - (1) a complete land register prepared by Government during the survey and Record of Rights.
 - (2) An Individual Holding Register showing all the sources of irrigation and the rights over them.

Besides these the zamindar keeps,

- (3) a separate chitta or individual holding register to arrive at the demand against each tenant.
- (4) an averja account showing the previous revenue arrears and the demand for the current fasli, collection and balance.

Printed receipt books with number counterfoils are kept from which receipts are issued in respect of all cash revenue collected from patta holders. The cultivation (or finguly) account is incorporated in the chitta and shows: (a) the kind of crop raised, (b) whether it is first crop or second crop, (c) the tirvaijasti (water-rates) and faslijasti (revenue payable on second crop) accounts. These supplementary items of revenue are also being taken into account for calculating the road fund cess due in any year to Government.

- 6. The total demand (inclusive of customary levies) is Rs. 3,251-15-9 as per averja account. This includes the demand from No. 1 pattadar, that is the zamindar himself, and is merely a book adjustment. The actual realization in cash is Rs. 2,219-10-2 out of which a peshkash of about Rs. 1,500 is paid away to Government.
- 7. Detailed and acurate information on this subject is not available. Some patta holders do sublet their lands, but the actual numbers of such people vary from year to year according to conditions such as the availability of hired labour, etc.
- 8. We have only a few minor inams in the village. The karnam and tukiri inams are assessed by Government. In the case of other private inams, melvaram is being paid by the occupancy ryots to the inamdars concerned.
- 9. There are no forest lands in the village. The question of the rate of fees does not therefore arise.
- 10. There is no "private land" in the village, either old or new, in the sense that it is exempted from payment of land revenue.
- 11. A Government survey was made in my village between the years 1929 and 1937 when the preparation of a record of rights was finally completed.

ENCLOSURES

(1)

Rents adopted as the suggestion of retired classifier of the settlement department with reference to paddy crops alone. Nature of soil and several irrigation sources. No separate rate for difference of crops over dry lands.

Irrigation sources.	Rate		Extent.	Irrigation sources,	Rate.	Extent.	
	RS. A.	P.	ACS.		RS. A.	P,	ACS.
Nanja—				711 111	-	_	
Tank	8 11	0	16-71	River bailing	5 2	0	2.02
	7.3	0	31.70		4 9	0	4.24
	5 11	0	45.09		4 6	0	0.63
	4 3	0	43.43		3 13	0	11.64
	3 13	0	1.28				
	37	0	3.36				18-53
			·	Maduvu bailing	3 13	0	4.06
			141.57	0	3 1	Ó	0.20
							4.26
The least stone showed	8 11	0	26.84				4.20
Tank and river channel.	7 3	ŏ	21.67	Wet, manavari	3 13	0	47.77
	61	Ö.	20.90	,,,,,,,,,,,,,,,,,,,,,,,,,,,,,,,,,,,,,,,	3 10	ŏ	1.96
	5 11	0	20.90 4.01		3 7	ŏ	0.70
	5 11	ŏ	9-19		3 i	ŏ	50.13
	4 9	0	3· 40		$\frac{3}{2}$	Ŏ	0.43
•	4 3	ŏ	7.66		î 14	ŏ	4.24
	3 13	ő	0-62		1 8	ŏ	86.20
							191.43
			94.29				101.40
•				Dry (punja)—			
				Authorized rate by Gov-	13 4	0	11-06
Tank bailin	5 2	0	25 ·38	ernment on appeal.	3 13	ŏ	1.76
	4 9		18.17		3 1	ŏ	9.95
	4 6		71.83		2 10	ŏ	45.78
	4 3		0.32		2 4	ŏ	96.85
	3 13		25.71		ĩ ŝ	ŏ	31.38
	3 1	ŏ	4.66			•	
				•			196-78
			146.27	Grand tota	• •		793-13

(2)

Sannad.

Names of villages composing the zamindari of Perocvoil including the alienated villages.

				Ame	ni vill	8.ges					
Percovoil	••	••		• •		••			• •	••	1
Yalimbadu		• •	• •	• •	• •	• •	• •	• •	• •	• •	1
Ariatoray		• •	• •	• •	• •	• •	• •	••	• •	• •	1
Mailmadanun	o badu	• •	• •	• •	• •	• •	••	••	• •	• •	1
Panbaukam		• •	• •	• •	• •	• •	• •	• •	• •	• •	1
Keelmadanur	nbaid	• •	• •	• •	• •		• •	• •	• •	• •	j
Colloor		• •	• •	••	• •	• •	• •	• •	• •	**	1
Canakambak	ke m	• •	• •	• •	••	••	• •	• •	• •	• •	1
									Total	• •	8
					_						_
_				Shrotri	yam vi	llages					
Tercoparco	• •	••	••	••	• •	• •	• •	• •	••	• •	l,
Toranalloor	• •	••	• •	• •	• •	• •		• •	• •	• •	1
Poodoovoil	• •	• •	• •	• •	••	• •	• •	• •	• •		1
									Total	••	3
								Grar	nd total	••	11

(3)

Sannad-i-Milkent Istimar or deed of permanent property granted by the Right Honourable Edward Lord Clive Baron Clive of Walcot in the County of Salop and Baron Plassy of the Kingdom of Ireland, Governor in Council of Fort St. George, on the part of the Honorable the United Company of Merchants of England trading to the East Indies, to Poolliah and Arumuga Mudaly, proprietors of the zamindari of Peruvoil in the zilla of Chingleput.

It is known to the zamindars, talukdars, mirasidars, ryots and all cultivators of land in the territories subject to the Government of Fort St. George, that from the earliest until the present period of time, th public assessment of the land revenue has never been fixed; but that according to the established practice of Asiatic Governments, the assessment of the land revenue has fluctuated without any fixed principles for the determination of the amount; and without any security to the zamindars, or other persons for the continuance of a moderate land-tax. On the contrary frequent enquiries have been instituted by the ruling power; whether Hindu or Muhammadan, for the purpose of augmenting the assessment of the land revenue; and it has been customary to regulate such augmentations by the enquiries and opinions of the local officers appointed by the ruling power for the time being. In the attainment of an increased revenue on such foundations, it has been usual for the Government to deprive the zamindars, and to appoint persons on its own account to the management, of the zamindaries, thereby reserving to the ruling power the implied right, and the actual exercise, of the proprietary possession of all lands whatever. It is obvious that such a mode of administration must be injurious to the permanent prosperity of the country, by obstructing the progress of agriculture, population, and wealth; and destructive to the comfort of individual persons by diminishing the security of personal freedom and of private property.

- 2. The British Government, impressed with a deep sense of the injuries arising to the state and to its subjects from the operation of such principles, has resolved to remove from its administration so fruitful a source of uncertainty and disquietude, grant to zamindars, and other landholders, their heirs, and successors, a permanent property in their land in all time to come; to fix for ever a moderate assessment of public revenue on such lands, which shall never be liable to change under any circumstances; to institute Courts of Judicature for the protection of these valuable rights; and to secure to every description of its native subjects under the operation of fixed and defined laws, the free exercise of the religious institutions and domestic usages of their ancestors.
- 3. In conformity to these principles the assessment of your zamindari has been fixed at the annual sum of Star Pagodas (2,890) two thousand eight hundred and ninety including the commutation of Canongoes, Russoons Pagoda manniams and marah and Poligar maniams and marah also including the quit-rent of the alienated lands situated within your zamindari which said sum of Star Pagodas (2,890) two thousand eight hundred and nintey shall be fixed and is hereby accordingly declared by this Sanad to be the permanent annual jummah of your zamindari payable in the current coin of the Provinces in fixed monthly instalments, agreeably to the separate kistbandi signed by you.
- 4. This permanent assessment of the land-tax on your zamindari is exclusive of the revent derived from the manufacture and sale of salt and saltpetre; exclusive of the Sayar or duties of every discription, whether by sea or land, the entire administration of which

the Government reserves to itself; exclusive of the abkari-tax on the sale of spirituous liquors, and intoxicating (1) drugs; exclusive of the excise which is or may be levied on commodities or articles of consumption; exclusive of all taxes personal and professional, as well as of those from markets, fairs, and bazaars; exclusive of Lakheraj lands (lands exempt from the payment of public revenue) and of all other alienated lands paying a small quit-rent (which quit-rents unchangeable by you is included in the assets of your zamindari); and inculsively of all lands and russooms heretofore appropriated to the support of Police establishments. The Government reserves to itself the entire exercise of its discretion in continuing or abolishing, temporarily or permanently (2) the articles of revenue included according to the custom and practice of the country, under the several heads above stated.

- 5. You shall regularly pay in all seasons the amount of the permanent assessment above fixed: The remissions which have occasionally been granted according to the custom of the country on account of drought inundation, or other calamity of the season, shall now cease, and never be revived; and if (which God forbid) you should fail to discharge your engagements, your zamindari and your personal property shall be answerable for the consequence of such failure.
- 6. In this event your personal property (3) will be liable to attachment in the first instance; and your lands will ultimately be liable to be sold and transferred from you for ever, for the payment of the public revenue: But under the moderate terms of assessment on your zamindari, this event can never happen except in consequence of your own default; for the Court of Judicature will protect you against such an injury, unless warranted by your failure.
- 7. You shall be at free liberty to transfer, without the previous consent of Government, or of any other authority, to whomever you may think proper either by sale, gift or otherwise, your proprietary right in the whole or in any part of your zamindari, such transfers of your land shall be valid, and recognized (4) by the Courts and Officers of Government provided they shall not be repugnant to the Muhammadan or the Hindu laws, or to the regulations of the British Government; but unless such sale, gift or transfer shall have been regularly registered at the office of the Collector, and unless the public assessment shall have been previously determined and fixed on such separated portions of your estate by the Collector, such sale, gift or transfer shall be of no legal force or effect no shall such transaction exonerate you from the payment of any part of the public land-tax assessed on your entire zamindari previously to such transfer but your whole zamindari shall continue to be answerable for the total land-tax in the same manner as if no such transaction had occurred.
- 8. In the event of the sale of any part of your zamindari for the liquidation of arrears of the assessment, or in satisfaction of the decree of a Court of Judicature; or in the event of the transfer of any part of your zamindari by gift, sale or otherwise, you shall furnish the Collector with true and correct accounts of your entire zamindari, and of the portion of your zamindari to be so separated, for a period not less than three years preceding such sale or transfer, in order that the due proportion of the public revenue may be fixed thereon. The assessment to be settled on the separated parts of your lands, shall always bear the same proportion to the actual produce of the separated portion, as the total permanent jumma on your zamindari bears to the actual produce of the whole zamindari; so that if the accounts to be furnished by you should be correct, no partial assessment, can happen: nor any increase of the fixed jumma be ever made, under whatever changes or improvements, your interests or your pleasure may lead you to introduce into the zamindari.
- 9. Although you shall have free right and liberty to transfer by sale, gift or otherwise, any part of your zamindari not repugnant to the regulations of Government, yet it shall not be competent for you, nor for any zamindari to form any part of your lands into a separate estate paying its jumma directly to Government, unless the public assessment on such separate estate shall amount to the annual sum of five hundred Star Pagodas (500) and upwards.
- 10. In order that you may at all times be enabled to comply with the conditions of the 8th Article of this sannad, by which you are bound to furnish true and correct accounts of your zamindari when required by the Collector, you shall support the regular and established number of karnams in the several villages of your zamindari. The karnams shall be appointed from time to time by you; and shall obey all regular orders issued by your authority; but they shall not be liable to be removed from their offices, except by the sentence of a Court of Judicature. In the event of your having, or of your under-farmers, tenants, or ryots having cause of complaint against the karnam of any village for a breach of duty, you shall be at liberty to institute at your own peril a suit in the adalat of the zilla, for the purpose of bringing such karnam to trial and punishment, but in the event of your dispossessing a karnam of his office without such previous regular process, you shall

be liable to make such satisfaction for the injury as the adalat of zilla may decree. When a karnam may be dismissed from his office by the sentence of a Court of Judicature, you shall in the first instance, select a successor from the family of the last incumbent, provided any member of that family shall be capable of the duty of a karnam, but if no member of it shall be capable of discharging that duty, you shall exercise your discretion in the appointment of a proper person. The name of the person appointed to succeed shall be reported to the Collector.

- 1?. The Government having charged itself with the maintenance of the Police of the country will defray the entire expense of that establishment, you shall nevertheless aid and assist its officers in apprehending and securing offenders of all description, and you shall enquire and give notice to the Magistrates of all robbers or disturbers of the public peace, who may be found or who may seek refuge in your zamindari.
- 12. You shall enter into engagements with your ryots either for a rent in money or kind, and shall within a reasonable time grant to each ryot a patta or cowle clearly defining the amounts to be paid by him, and explaining every condition of the engagement and you shall grant, or cause to be granted regular receipts to the ryots for all discharges in money or in kind made by them to you or for your account. If after the expiration of a reasonable period of time from the execution of your kabuleat you shall neglect, or shall (1) refuse to comply with the demand of your under-farmers, or ryots, for the pattas and receipts above mentioned you shall be liable to be sued in the adalat of the zilla; and you shall also be liable to such damages as may be decreed by the adalat to the complainant.
- 13. The foregoing conditions contain an abstract of the obligations and duties which you shall incur and of the rights which you have acquired under the new constitution errected for the security, protection and prosperity of the subjects of the British Government. But for the enlargement of that constitution and for the improvement of the (2) condition of the people, the Governor in Council will continue from time to time to enact such regulations, as experience may suggest, or the progress of human affairs render necessary: Such regulations will be administered by independent judges in constituted Courts of Judicature, governing their decisions by the laws only. The decrees of those courts will be founded on the regulations of the Government, printed, published and translated for the information, and security of its subjects; and on the institutes of the Hindus or Muhammadan laws, which are also open to the enquiry of all persons the proceedings of the adalat will be held in open courts accessible to persons of every description, all parties will be at liberty to attend to their own interests by their presence in the courts during such proceedings, or to employ their vakils with such instructions regarding the mode of prosecution or defence as may appear to be most eligible to themselves the sentences of the courts will be pronounced in the same public manner and executed by civil authority without the interposition of military force the Collectors and the public servants of the Government will be compelled to appeal to the Courts of Judicature for the adjudication (4) of all cases, in which by virtue of their offices, they may be parties, and finally, the greatest practicable degree of security has been extended to the native subjects of the British Government by the establishment of a graduation of appeals from the zilla courts to the Provincial court, and from the Provincial court to the Court of Sudder adalat at the Presidency; and in the last resort from the Court of Sudder adalat to the Governor-General in Council of Bengal.
- 14. Being therefore sensible of the benefits conferred on you by these institutions and confident of enjoying the fruits of your industry you shall be punctual in your engagements with Government, you shall conduct yourself with good faith towards your ryots, whose prosperity is inseparably connected with your own, you shall treat them with tenderness, encourage them to improve and extend the cultivation of the land and lay the foundation of your own happiness in the permanent prosperity of your zamindari.
- 15. Continuing to perform the above stipulations and to perform the duties of allegiance to the British Government, its laws, and regulations you are hereby authorized and empowered to hold in perpetuity to your heirs, successors and assigns at the permanent assessment herein named the zamindari of Peruvoil.

Given in Fort St. George this thirty-first day of August 1802 by and in the name of the Right Honourable The Governor-in-Council.

CLIVE.
T. STUART.
(Illegible).
M. D. Mr.

(Signed)—[Hiegibie].

Particulars of the permanent Jummsh of the Peroovoil Zamindari. Jummah.

n.	e evint	ion of v	villa <i>d</i> os			Number of villages.	Ayan.	Mersh.				
220	acity	.0	A TITO-PECE	•		number of Attracts.		Canangoes.	Pagoda.	Poligas.	Total.	
Amanie						8	2,100	184	12	124	2,370	
8hrotriy a m	• •	• •	••	••	• •	. 8	486	48-8/8	1-1/16	84-11/16	520	
Total jun	ıwah j	jneludi	ng mer	ah	••	11	2,536	182-3/8	13-1/16	158-11/16	2,890	

Transfer of permanently settled estate.

				~~.		er montentil	scottea to	value.				
Name of estate.	Name of proprietor.	vill show the po	nt	Revenus on which the permanent settlement was made.	Amount of peshkash,	Number and names of the villages trans- ferred.	Revenue of the villages transferred,	Peshkash payable on transferred portion.	Nature of transfer whether by sale, gift or mortgage.	Name of the transferce.	Date of application for transfer,	Date and substance of the order of the Collector.
(1)	(2)	(8)	(4)	(5)	(6)	(7)	(8)	(6)	(10)	(11)	(12)	(18)
(2)	\4)	(0)	(=)	(0)		-	(0)	(9)	(10)	(11)	~7	(13)
Elimbedu muttah, Pon- neri tajuk.	Executors—(1) Tanjore Scahagiri Rao, (2) Tanjore Rangaswami Rao, (3) Tanjore Narayanaswami Rao, (4) Tanjore Kuneri Ratnavelu Chet- tiyar, (5) Sabhapathi Chettiyar and (6) Shan- muga Mudaliyar for and on behalf of minor Tan- jore Nagoji Rao.				RS, A. P.		••	••	By succession,	Tanjore Rama- chandira Bao with his mother Badha bayl as his guardian.	8th October 1902.	the muttah stallds registered in the names of the individuals noted i column 2 for and or hehalf of the minon Tanjore Nagoji Raor After having attained, his majority, Tanjore Nagoji Rao was in possession of the muttah till his death which took place on the 12th July 1902. Radhabayi Ammal, the widow of the deceased proprietor, applies for the transfer of registering of the muttah in the name of her only son T. Ramachandra Bao, who is a minor 6 years old, jointly with her name as the minor's guardism. The Tahsildar of Ponner recommends the transfer of the registered in the name of the minor T. Ramachandra Bao with Radhabayi Amma as guardian.
SAIDAPET,												(Signed)—[Diegible].

Memorandum by Sri M. N. Kaniah Lal, Zamindar of Chinna Vepambattu, Vaniyambadi, North Arcot district, dated 24th December 1987.

I am in receipt of the above communication. I have the honour to state that I possess a good personal knowledge of the working and the history of my estate and the records pertaining to it. I give the following facts for your information.

The cultivators, in my estate, in olden times, used to pay the zamindar half the produce. His Excellency Lord Bentinc, the then Governor of Madras, deputed an officer, who visited the estate and after considering the rainfall, produce and other things fixed a certain amount and it was paid to the Government yearly by the zamindar. The Government in the year 1804, fasli 1214, put an end to the old system and introduced peshkash. The zamindars divided the village into many blocks according to soil, etc., and named each block according to the name of a big tree situated in the block for easiness of identification; assessment was also fixed per acre, i.e., paimash account. The fixed amount is even now collected from the ryots. The following table, I hope, will facilitate easy grasp of facts:—

		Year of	sand.				Mitta.		Register holder.		
1804						Amlurpet				Lala Latchiram.	
1837	• •		••	• •		Amburpet		• •	• •	Vasudeva Lala and Athirao Lala.	
1855			• •	• •	• •	Do		• •		Jayaram Lala.	
1879	• •	• •	• •	• •	• •	Chinnaxepam'	but	• •	• •	Narasinga Lala.	
1931		• •	• •	• •		Do.	• •			M. N. Kanish Lal.	

My father Narasinga Lala died in the year 1902. My mother was guardian till 1910. I was managing the estate from 1911 to 1929 as managing member and afterwards independently.

- 2. (a) The ryots used to give vegetables to the zamindar every year at the time of Pongal festival.
- (b) The ryots used to give goats to the zamindar in the month of Tamil Adi for allowing their sheep to graze in estate forest and the goats are sacrificed to the goddess Shakti in the month of Kartigai, when the star Bharani falls during that month; the poor are fed with the proceeds of sacrifice.
- 3. There are two tanks in the estate, one in the village of Chinna Vepambattu and another in Nekundi. Both of them are in good condition. Five acres of tank-bed lands in Chinna Vepambattu and two acres in Nekundi are assigned for cultivation.
 - 4. Waste lands assigned for cultivation since 1908 is as follows:---

									AUS.
(a)	Chinna Vepami	battu	***	• • •	•••	•••	•••		60
(b)	Chinnakallupall	le	•••		•••	•••	***	•••	102
	Modukuttai -	***,	= = a;	•••			***		17
(d)	Nekundi			•••	•••	***	•••		
							Total	•••	179

- 5. The following books are maintained in the matter of accounts and administration:—
 - (a) Zamindari chitta (descriptions of lands of pattadar).
 - (b) Receipt book.
 - (c) Daily collection chitta.
 - (d) Avarju (ledger of pattadar for amount).
 - (e) Cash book.
 - (f) Ledger.
 - (g) Records file.
 - (h) Voucher file.
- 6. Demand and collection-

									RS.
(a) Chinnavepa		u		•••	•••	•••	•••	• • •	518
(b) Chinnakallu	palle		•••			•••	•••		567
(c) Modukuttai				•••		•••	•••	•	233
(d) Nekundi	•••	•••	•••		•••		***	•••	556
							Total		1,874

7. One-third of pattadars sub-let their lands. The pattadars realize the amount according to the improvements they have effected by digging wells and planting different trees. They realize 20 to 50 rupees per acre of wet lands and Rs. 10 to Rs. 20 in the case of dry lands.

- 8. The preliminary rates of rents are 12 annas to Rs. 1-8-0 per acre in the dry lands and Rs. 4 to Rs. 6 in the case of wet lands.
- 9. There are nearly 100 to 200 acres of unreserved forest. A sum of three pies is charged per bundle of fuel. Rs. 30 to Rs. 50 will come for fuel and bark.
 - 10. There are 20 acres of private lands. This is an old one.
 - 11. Out of the four villages only two villages are privately surveyed.
- 12. I send herewith a small sketch of my father in the form of a book; my father had managed the estate for 23 years, i.e., from 1879 to 1902.
- 13. In conclusion, I offer my prayers to the Almighty for having guided me and my ryots in such a way that we had no occasion to go to a court of law for the last 27 years, i.e., from 1910 onwards.
- 14. I have given information regarding the points referred to only in a summarized way. I can give detailed information, in person, if I am called for to give evidence.

ENCLOSURE

பரதகண்டமென்னும் இந்தியாவின் பல ராகங்களில் இமைய பர்வதமும், கைலங்கிரி காக்ஷி என்னும் அப்பர்வதத்தின் சிகரங்களும் தபோதனர்களும் மகா பக்தர்களும் சஞ்சரிக்கும் தெய்வீக உலகாமகவும் அங்கிருந்து உற்பத்தியாகி கங்கை, யமுனே, சரஸ்வதி என்னும் பல நாமங்களே உடைய தாக எங்கும் சுற்றி யாவருக்கும் கெங்கை ஸ்நானத்தால் மோக்ஷ நம்பிக்கையை அளித்து நிறை வேற்றிவரும் யாத்திரிகா லோகமாக விளங்கும் வடதேசத்தில் ஆகராவாலாபணியா வம்சம் என்னும் புறுதன க்ஷத்திரிய வம்சத்தின் பெரியோர்கள் வாழ்க்கையாக இருந்த இவருடைய தகப்புரை ஸ்ரீமான் லட்சுமணதாஸ் லாலா அவர்கள் மைசூர் ராஜியம் தொட்டபள்ளாபுரத்தில் சாதாரண வாழ்க்கையி விருந்துவரும் காலத்தில் சற்புத்திரராகிய ஸ்ரீமான் நரசிங்குலாலா அவர்கள் புத்திரராகப் பிறந்து வளர்ந்து பருவமடையுங்காலத்தில் தமது மைத்துனராகிய வாணியம்பாடி அம்பூர்பேட்டை மிட்டா ஜமீனதார் ஜெயராம லாலா அவர்களுடைய மூலம் சிலகாலம் அவருடைய அங்கோரத்தில் சில காரிடங்களில் ஈடுபட்டு வரும் காலத்தில் பிறப்பின் சுபாவ வரம்போல் சின்னவேப்பம்பட்டு ஜமீனதார் நப்சிங்கு லாலா அவர்கள் எல்னும் பட்டத்தை அடைர். இடிக்க காளங்களே மிட்டாவின் நிர்வாகத்தை நடத்திவந்தார்.

தடத்திவந்தார்.

இவர் மிட்டாதாராக இருந்துவரும் நாளில் ரமித்துகளிடம் அதிக வருஷங்கள் பாக்கியாக இருப்பதை வசூலிக்க ஒருநாள் இரவு 3-மணிக்கு வேப்பம்பட்டுக்கு என்னே அழைத்துசென்றுர். விடிந்ததும் காலே, பகல் போஜனம் முடிந்து கிராம முனிசீப்களும் தமது மிட்டா எஜண்டும், ரமித்து களும் வேப்பம்பட்டு கிராம மேற்குபுரம் ஒரு தோட்டத்தில் சேர்ந்து நிலுவை மிட்டா பாக்கிகள் வசூலிக்க ரமித்துகள் ஒவ்வொருவரையும் தனித்தனியாக கேட்டபோது:— தங்களுக்கு நிலங்களில் இரன்டு வருஷங்களாக விளேயவில்லே, கடன்காரர்களாகிவிட்டோம், பணம் எங்கே கடன் கேட்டாலும் அகப்படுகிறதில்லே என்றும், தரும் துரைகள் காப்பாற்றவேண்டுமென்றும், கேட்டுக்கொண்டதும், இவர்களுடைய குறைகள் கேட்ட சியாமல் கிராமா திகாரிகள்பேரிலும், எஜண்டுபேரிலும் வருத்தம் கொண்டு இப்படி கஷ்டமடையும் ரமித்துகளே என் அழைத்து வந்தீர்களென்றும், எல்லோரும் போகுங்கள், எப்போது நல்ல காலம் பிரக்கிறதோ அப்போது பணம் கொடுங்களென்று யாவரையும் வனுப்பிவிட்டார். என்னே பார்த்து நாயுடுகாரு ரமித்துகள் பணத்துக்காக நிர்ப்பந்தப்தெவ்வது தர்மமில்லே. எங்கேயாவது ஓடிபோய்விடுவார்கள், எல்லாம் நடக்க நடக்க பார்த்துக்கொள்ளலா மென்று வீட்டுக்கு போகலாமென்று திரும்பி புறப்பட்டார், ஒரு ரூபாயும் வசூலாகவில்லே. சர்க்கார் கிஸ்துக்காகவும் தாம் மற்றவர்களுக்கு கொடுக்கவேண்டியதற்கும் தமக்கு எவ்வித நிர்ப்பந்தங்கள் ஏற்பட்டாலும் தாமே தொந்திரவடைந்து நிவர்த்தித்துக்கொள்வாரே அல்லது ரமித்துகளின் கஷ்டத்தை சிக்கமாட்டார். வாழ்நான் வரையிலும் இக்குணத்திலிருந்து மாறவில்லே. இதனைலேயே இப்போதும் மிட்டா ரமித்துகள் அவர் பெயரை கொண்டாடுகிறுள்கள். மிப்பாலின் சிக்கின் இவர் அதிக பக்ஷமாக நடத்தியதால் இப்போதும் அவரை துதிக்கும்

இப்போதும் மட்டா ரயத்துகள் அவர் பெயரை கொண்டாடுகளுர்கள்.
மிட்டாவின் ரயத்துகள் இவர் அதிக பக்ஷமாக நடத்தியதால் இப்போதும் அவரை துதிக்கும் படியான சகல யோக்கியதைகளில் சிறந்து விளங்குகிருர். ஆகுல் புத்திர பாக்கியங்கள் கிடையா தென்னும் பெயரை நிவர்த்தி செய்துக்கொள்ள இவருக்கிருந்த பெரிய ஆசையானது மணிதர்களாக விளங்கும் கடவுள் அருள்பெற்ற மகான்களிட சேவையிலுல் நிவர்த்தித்துக்கொள்ள வேண்டு மென்னும் நம்பிக்கையால் இவர் சாதுக்களே ஆதரிக்கும் பெருமை எங்கு பார்த்தாலும் இவருடைய நாமம் பெருமையாக விளங்கவே மஹா பெரியோர்களாகிய எல்லா மதத்தின் மெய்யடியார்களும் இவருடைய இல்லத்தை நாடி இவர் சேவையை அங்கேரித்து ஆனந்தமடைந்தார்கள். மௌனம் கண்மூடி பித்தன்பேயன் பலபல வகைகளாகவும் மனிதர்கள் பார்வைக்கே ரம்பிதமல்லாத வகையான மெய்ளுபமுடைய மெய்யன்பர்கள் இவரின் சேவைக்கு ஆசைப்பட்டு இவரை எப்போதும் அணுகி ஆனந்த வசனங்களாலும் தவசொருபங்களினுலும் ஆசீர்வதிப்பார்கள். சதா அன்னுதார ஆஸ்ரமம் ஸ்தாபிதமான இவருடைய இல்லம் பசியுடையோருக்கு யாரே ஆகிலும் நம்பிக்கை இடமாக இருந்தது.

இவருடைய மிட்டாவும் பூஸ்திதிகளும் மிட்டாக்களும் இக்காலத்திலிருந்தால் பெரிய லட்ச மதிப்புடையதாகயிருந்திருக்கும். சாதுக்கள் சேவை, யாத்திரைக்காரருக்கு உதவுதல், அன்னதானம், பலவகையான தர்மங்களுக்கு இல்லேயென்று சொல்லாமை—இதுகளுக்கெனவே வருஷாந்திர லாபம் வகைகள் சிலவாகியதுபோக பெரும் சொத்துக்களே சிலவிட்டாரென்பது யாவரும் அறிந்த விஷய மாகும்.

அடியார்கள் சேவை அக்கடவுளின் சேவையே ஆதலால் பகவான் கிருபையால் சற்புத் திரர்களாகிய கண்ணையலால், சங்கரலால், கோவிந்தலால், நரசிங்குலால் என்னும் நான்கு புத்திரர்கள் பிறந்ததும் இவருக்கு மட்டில்லா சந்தோஷமும் தெய்வீக சேவையில் இன்னும் அதிக ஈடுபட்டும் வந்தார். இவருடைய வாழ்நாளில் பொது ஜனங்களின் அக்காலத்திய தேவைகளுக்கு வெகு உபயோகமாகி யிருந்தார். தமது நியாயத்திற்கு எது உபயோகமில்லாததோ, அது எவ்வகை லாபமுடையதாகிலும், நஷ்டமுடையதேயாகிலும் லட்சியம் செய்யமாட்டார்.

வாணியம்பாடியில் யூனியகை ஐம்பது வருஷத்திற்கு முந்தி யூனியன் பரிபாலனத்தில் அதிக ஊக்கமாக உழைத்திருந்தார். முனிசிபாலிடியிலும் ஆரம்பத்திலிருந்து முனிசிபல் கவுன்சிலராக யிருந்து வந்தார். ஆசிலும் சுபாவம் போலவே தமக்கு பிடிப்படாத விஷயத்திலை அப்போதே அப்பதவியை வேண்டாமென்றவர்.

தேவஸ்தான நிர்வாக கபிட்டிகளில் மெம்பராக இருந்தார். தங்களுடைய குடும்பங்களிஞ்தரவில் வழக்கப்படி, நடக்க தெய்வீக கட்டளேகள் எந்தெந்த ஆலயங்களில் நடக்க வேண்டுமோ அதுகள் தவராமல் நடந்துவரும்படி கவனிப்பார். இராமையயந் தோப்பு பாரத கோயில், இவர்கள் பெரியோர் களால் ஸ்தாபித்ததென்னும் அபிமானத்தால் பாரத திருவிழா நடக்கும்போது விமரிசையாக நடக்க அதிக அக்கரைக் கொள்வார்.

இவருடைய தர்ம கொள்கைகளின் பிரதாபத்தால் சுமார் முப்பத்தோரு வருஷங்களுக்கு முன் ஸ்தாபிக்கப்பட்ட இந்த ஸ்தாபகத்தின் பெருமை எங்கும் பரவியே இத்தென்னிந்தியா முழுதும், எங்கும் எல்லாவகை ஸ்தாபனங்களுக்கும் கீர்த்தியுடையதாக ஆரம்பமாக விளங்கும் இராமகிருஷ்ண விவேகானந்த சங்கங்கள், சமாஜங்கள், ஆஸ்ரமங்களுக்கும் முதல் ஸ்தாபனமாகிய வாணியம்பாடி புதூர் ஹைரோட் ஸ்ரீ இராமசிருஷ்ணு மடம் ஸ்ரீ சுவாமி விவேகானந்த சங்கத்து அஸ்திபார சடங்கு 1899-ம் இல்ல அக்டோபர்ம் 19 உ சனிக்கிழமை விஜயதசமி சுபலக்கினத்தில் சங்கத்தார் வேண்டு கொள்கையால் இவர் கரங்களால் ஸ்தாபகமாகி இப்போதும் எங்கும் மங்களமாக விளங்கும் வள முடையதாக இருக்கிறது.

மதார் டிரங் ரேட் ஆம்பூர் மார்க்கம் வள்யாம்பட்டு கிர்சமுத்திரம் கிராமங்களின் மத்தியில் ஓர் சத்திரமும் ஒரு சேந்து கணறும் ஏற்படுத்தி தமது சமாதியை முன்னமே அறிந்திருப்பவர்போல் கார்த்திகை ஒவ்வொரு வருஷத்திலும் தீபத்திற்கு முந்திநான் அடியார்களுக்கு அன்னசேவையுடன் பலவித உபகாரங்களே செய்துவருவார். கடைசியாக 1902-ம் இரு டிசம்பர்மீ கார்த்திகைதீப் சமாரு தண நான் நாளே என்றிருக்க முந்திய நான் மாலேயில் தம்மோடு அதிக பிரீதியாக இருந்த செவிட்டு ஆருமுக சுவாமியோடு வள்யாம்பட்டு சத்திரத்திற்கு சென்று யாவும் நாளேக்காக திட்டப்படுத்தி, ஆனுல் தம்முடைய சமாதி, சத்திரத்தின் வடபுத்ரதிலிருக்கவேண்டிய குறிப்பும் இந்த சத்திரத்தை மடமாகச் செய்யும் அபிப்பிராயத்தை தெரிவித்திருந்தார்.

அன்று மாலே வீடு வந்ததும் நாளே சமாருதனேக்கு வேண்டிய சாமான்கள் சேகரித்து முடித்த இரவு போஜனத்திற்கு பிந்தியும் படுப்பதற்கு முந்தியும் யாதொரு பாதையுமின்றி சாதாரணமாக கடவுள் திருவடியடைந்தார். இதனுவேயே சரித்திரக்காரருடைய பிரப்பின் குறிப்பை நன்ருக தெரிந்துக்கொள்ளலாம்.

மருநாள் தகனக்கிரியைகளோடு உத்திரக்கிரியைகளும் முடிவாகியது.

இனம் வயதுடைய நான்கு குமாரர்கள் தங்கள் இருதாய்மார்களின் நற்குண**ம்** பிள்ளேகளும் நற்குணமுடையோர்களாக வளர்ந்து கடைசி குமாரர் நரசிங்கு லாலா அகால மரணமடைந்தார். மற்ற மூன்து சகோதாரர்களும் மூத்த குமாரர் கன்ஹையலால் பிட்டா ஜமீன் காரியங்களே நிர்வகித்து வருகிறுர். முனிசிபல் கவ்வுன்சிலராக மிருந்து வருகிறுர். இளேயவர் சங்காலால் போலீஸ் சப் இன்ஸ்பெக்டராகயிருக்கிறுர். மூன்றுவது சகோதரர் ரயில்வே உத்தியோகத்திலிருந்துவருகிறுர்.

இவர் திருப்பதி ஸ்ரீ ஹத்திராம் பாவாஜி மடத்தின் மகந்து குரு உபதேசம் பெற்றிருந்தாரு தலால் தகன ஹஸ்தி சமாதி முதலியவைகள் குருபரம்பரை மஹந்து கொள்கைகள்படி. பூர்த்திசெய்து வீளயாம்பட்டில் மடமாக ஏற்பாடு செய்து அடியார்களின் ஆதரிப்பும் அவருடைய இரு தேனிமார்களும் குமாரர்களும் அடிக்கடிச சென்று சமாதி பூஜைகள் செய்வதும் வருஷம் கார்த்திகை தீபத்தின்போது அடியார்களுக்கு சமாராதீன நடந்தும் வருவதும், தவருமல் நடந்து வருஷது குமாரர்கள் பக்கி நன்றுக லினர்குகிறது.

சென்ற தை மாதத்தில் தமது ஜேஷ்ட புத்திரர் ஸ்ரீ கன்ஹையலால் அவர்கள் சொர்ப்பனத்தில் தம் சமாதிக்கு தெற்கில் தண்டாயுதபழணிஆண்டி ஆலயம் ஸ்தாபிக்க தமது தகப்ப**ூர்உ**த்திர வளித்தாரென்று மனமகிழ்ந்து உடனே ஆலய நிர்மாணம்செய்து சென்ற பங்கு**னி உ**த்திரத்தில் பழனிவேல் சுவாமி ஸ்தாபகப்படுத்தி பூஜை முதலிய கிரமங்கள் நடந்தேறிவருகிறது.

தெய்வப் பிரப்பு மனிதர்கள் தேவர்களாகிருர்களென்று இந்து மத நம்பிக்கைப்போல் நாசிங்கு லாலா சமாதி பூஜையும் ஒருகோயில் கட்டி அந்த ரூபத்தில் அக்கைங்கரியம் பிரதிதினமும் சுவாமிக்கும் அவருக்கும் எக்காலத்தில் பக்திபூர்வமான ஆராதீன நடந்தேறி வருவதை பார்க்க அதிக ஆனந்தம் உண்டாகின்றது.

> அன்பர்பணி செய்ய என்னே ஆளாக்கி விட்டுவிட்டால் இன்ப நிலே தானே வந்தெய்தும் பராபரமே.

என்றதுபோல் : பரம்பக்தர்கள் எக்காலத்திற்கென்றும் யோசியாமல் எப்போதும் அப்பணி கொண்டோர்க்கு முன்னும் இறந்த பின்னும் காணும் காக்ஷிக்கு காலம் சென்ற நாசிங்கு லா**லா** அவர்கள் அன்பர்பணி செய்ததற்காக பிரத்தியக்ஷ காக்ஷியே சாக்ஷி ஆகும்.

Memorandum by Sri Pallar Naynar, Zamindar of Natham; dated 2nd January 1938.

The several questions raised in the above one are answered below seriatim.

- 1. The rates of rent have been fixed at the time of the permanent settlement. These have not undergone any change since then and there is no knowledge on what basis these were then fixed.
 - 2. No customary levies are being collected.
 - 3. The following are the irrigation sources for the several villages of the estate:-

All the above sources are in good condition.

- 4. No waste lands were assigned after I came in possession of the estate, i.e., 1934.
- 5. The following administrative accounts are kept:-
 - (i) Chitta showing individualwar holdings with the total amount of rent payable.
 - (ii) Collection chitta showing the total individual collections and the balance outstanding for the fasli year.
 - (iii) Receipts in duplicate for collections.
- 6. Villagewar demand, collection and balance of the estate for fasli 1346 is given below. The total amount peshkash payable for a year is Rs. 1,574-6-0.

				Demand.			Collection-	Balance.		
Natham Sokanampatti Genginaikampatti	••	••	•••	RS. 1,512 611 311 391	A. 9 9 3 4	P. 3 0 6	R8. A. P. 1,328 15 8 521 13 1 282 4 7 301 14 0	RS. A. P. 183 9 7 89 11 11 28 14 11 89 6 7		
Naravindanpatti Karungalipatti	::	••	••	191	_	7	187 9 9	4 1 10		
		Total	• •	3,018	5	11	2,622 9 1	395 12 10		

- 7. Pattadars do sub-let their holdings for cultivation and their number is very limited. The sub-letting in the case of dry lands is for cash and in the case of wet lands, it is for kind. The division of produce of wet lands is in equal shares in some cases while in some others it is in the ratio of 2:3.
 - 8. There are no shrotriyams or agraharams attached to this estate.
- 9. There is no forest in this estate. The extent of porambokes, both communal and otherwise in the several villages is given below:—

Natham	, .		. • •			,.			180·99
Sokanampatti					• •				10.17
Genginaikampatti			• •		• •	• •			24:05
Naravindanpatti	* *	• •	• •	• •		••	••		57.65
Karangalipatti	• •		• •	• •			• • •	•	8.01

- 10. There is no private land.
- 11. The estate was surveyed in 1899 when it was under the management of the Court of Wards. This survey has been recognized by Government.
- 12. The sanad called for is not available with me. I purchased the mitta in 1934 and it was registered in my name in Narth Arcot Collector's Proceedings R. Dis. No. 1662 of 1934, dated 28th February 1934.
 - Letter from F. R. Brislee, Esq., I.C.S., Secretary, Court of Wards, Madras, to the Secretary to the Estates Land Act Committee, dated 1st February 1938, No. Refce. 4927/37-2.
- [Ward's estates—Court of Wards—Information required by the Madras Estates Land Act Committee—Furnished.]

In continuation of the Court's letter No. 4927/37-2, dated 6th January 1938, I have the honour to forward the information supplied by the Estate Collectors and Collectors in charge of the remaining estates under the Court of Wards, except Kudapalli, which is ryotwari.

ENCLOSURE.

Extract of paragraphs 3 and 4 of Court's Reference No. 4927/37-2, dated 1st February 1938.

- 3. The Collector of Tanjore, is requested to supply the information on points 2 to 5 and 7 to 11 direct to the Estates Land Act Committee before 7th February 1938 and send a copy to the Court.
- 4. The Estate Collector, Arni, is requested to forward direct to the Secretary, Estates Land Act Committee, a copy of the sanad granted to the Jagirdar of Arni.

Singampatti Zamin.

1. The estate comprises two revenue villages which are situated in the upper reaches of the Tambraparni and its tributary Manimuthar. Hence the wet lands in this estate have the best facilities for irrigation. The lands carry fixed rent either in cash or grain at rates varying between the following maxima and minima:—

			Ca	ah.	Paddy.			
			Maximum.	Minimum.	Maximure.	Minimum.		
			R5.	Rŝ.	KOTTAS.	KOTTAS.		
Single crop wet per kotta	4.	• •	••		10	1		
Double crop wet per kotta			35	8	16	1		

Note.—One kotta as applied to land measure is equivalent to 1.62 acres and as applied to paddy measure is equivalent to 112 Madras measures.

The wet lands carrying higher rates of rent are generally superior to (and their yield is better than) the lands on lower rates of rent. The rents are fixed either in cash or grain. The landlord does not share the produce. The rates of rent are understood to be prevalent from the days prior to Act of 1908.

- 2. Besides the rent, the landlord collects straw bundles at two bundles per kotta of wet sand for each crop (kar and pishanam).
- 3. The sources of irrigation are the Perungal and the Kodaimelalagiankal and 12 tanks. The two channels are Public Works Department sources and they irrigate lands in the adjacent Government villages also. The channels and tanks are in fair condition. The rights of collecting rent from the tenants were being let out on lease by the late zamindar for the past about 15 years. The lessees are understood to have executed urgent repairs to the tanks as and when required. The estate has not spent any amount on irrigation works till the assumption by the Court of Wards in fasli 1345. Subsequent to assumption the Court of Wards has spent Rs. 226 in fasli 1345 and Rs. 2,000 is proposed to be spent in fasli 1346 on irrigation works.

No tank-beds have been assigned for cultivation.

- 4. No waste lands have been assigned for cultivation since 1908.
- 5. No accounts were maintained by the zamindar for revenue administration as the villages were leased out for the past fifteen years. Subsequent to assumption accounts similar to those maintained in Government villages are being maintained. The system of accounting is also similar.
- 6. The total demand, collection and balance in the two villages comprising the estate for fasli 1346 were as follows:—

Demand, collection and balance statement of the Singampatti estate (v) for fasli 1346.

I. Paddy (kottas)—			Cusbah v Kotta	-	te	Kilmugan Koti		ige.	_	otal. TTAS		
•			1 000 4		4	1.892 12	•	•	2 700	10	•	
Demand		• •	1,830 4		4			2	3,722			6
Collection	4.		1,423 12	3	ı	1,535 20	3	7	2,959	11	7	0
Balance		• •	416 14	_	7	361 12	_	4	778	6	2	3
Excess-collection	••	••	10 1	5	4	5 0	1	1	15	1	6	5
			R8.	A. 2	₽.	Rs.	A. P		Rs.	. 4	. P.	,
II. Cash (Rupees)-												
Domand			4,970	8	0	3,025	6	0	7,998	5 14	. 0	!
Collection			2,387	3	6	1,220	9	6	3,60	7 13	0	
Balance		• •	2,591	5	9	1,810	2	7	4,40	18	4	
Excess-collection			8	1	3	5	6	1	13	3 7	4	:

- 7. About 75 per cent of the tenants are cultivating their lands themselves while the remaining 25 per cent comprising mostly of absentees have leased their lands for cultivation. By such leasing the lessors realize 10 to 15 kottas of paddy on single crop wet lands and 15 to 21 kottas of paddy on double-crop wet lands per year.
- 8. The devastanam consisting of eight temples attached to it holds lands under the estate on favourable rents, viz., at rates of half to one kotta of paddy per kotta of single crop wet and up to 8 kottas of paddy per kotta of double-crop wet land.
- 9. The forest comprises an area of about 110 square miles over the Western ghauts. The bottom portion of the outer slopes contains only scrub jungle-growth fit for fuel only. The upper slopes and plateaux contain patches of evergreen and deciduous growth fit for timber. The provisions of the Forest Act were extended to the Singampatti forests in April 1937 and the entire area is proposed to be reserved. The following rates are in force at present:—

Forest seigniorage fees.

						Hea	đ-lo	ıd.	Car	t-loa	4.	Am	-los	м.
						R6.	Δ.	P-	RS.	▲.	P.	RS.	٨,	P.
(i) Dead wood	• •	• •	••	• •	• •	0	1	0	1	12 &	0	0	3	0
									2	4	0			
(ii) Alagambu		•	••	••	• •	0	4	0.	5	0	0		•	
(iii) Kuthapanai	• •	••	• •		••	0	6	9	7	8	Ð			
(iv) Brake poles		••	• •		••	0	0	3		••				

Singampatti LANDHOLDERS' STATEMENTS—PART III Zamin] v. Toll taxes— BS. A. P. vi. Grazing fees— B.

Toll rexe	8 9 —			ES.	▲.	P.	VI. Grazing 10	0 8		BS.	▲-	P.
Cart		 		0	4	0	(a) Cow		 	0	8	0
Car		 		1	0	0	(b) Bulls	• •	 	Ō	8	Ō
Bicycle		 	·	0	3	0	(c) Sheep		 • •	0	4	Ó
•							(d) Buffalo		 	1	O	O

Free grazing is not now permitted but proposals for throwing some forest areas open to free grazing are under consideration.

10. The pannai or private lands are shown below:-

							KOTTAS.
(a)	Adi pannai	• • •	•••	 	 	•••	3-14-2-0
(b)	Ela pannai			 	 		12- 0-1-5

The Adi pannai is of ancient origin. The Ela pannai lands are those bought-in, in recent years at sales for arrears of rent.

- 11. The estate has not been surveyed.
- 12. A copy of the Sannad-i-Milkiyat Istimrar and also a short history from the original sannadholder is enclosed. No historical or other documents are available.

Short history from the Sannad holder.

Nallakutti Tevar to whom the Sannad-i-Milkiyat-Istimrar, was issued by Lord Clive in 1803, was the eldest of three sons of Periaswamy Tevar and he was the 14th holder of Poligar with his headquarters at Singampatti and the first zamindar under the sannad. He died in 1804 (Tamil 979). His only son Sivasubramaniya Tevar was then a minor of nine years of age. Till 1813 (Tamil 988), the estate was under the management of Government, when the minor became 18 years old and took charge of the estate. He died in 1826 and was succeeded by his first wife Vali Sudalimuthu Ammal (1827 to 1829) and after her death in 1829 by his second wife Sankara Avudai Ammal. She was the zamindarinee for 18 months. Periaswamy Tevar the son of the granddaughter of Ramaswamy Tevar, brother of Nallakutti Tevar mentioned in the sannad, obtained in 1829 a decree from the Southern Provincial Court, Trichinopoly (presumably O.S. No. 3 of 1829), that he was the heir to the estate. The appeal by Sankara Avudai Ammal, the zamindarinee was dismissed by the High Court Sirdar Holder in 1830 (presumably in Appeal No. 6 of 1930). From 1830 to 1834, Periaswamy Tevar was the zamindar. He was executed on 7th October 1934 for murdering Nanna, a Madura Jail peon. During 1835 to 1837 the estate was attached for arrears of peshkash. From 1837 to 1843, Palaniayachi Ammal the consort of the aforementioned Periaswamy Tevar was the zamindarinee. After her death, Sankara Avudai Ammal who was the zamindarinee for 18 months from 1829 again became the zamindarinee in accordance with the decree of the Southern Provincial Court passed by the Special Commissioner at Trichinopoly (O.S. No. 10 of 1938). She died in June 1845. From June 1845 the estate was attached by the Government Vali Sudalaimuthu Ammal the mother of Periaswamy Tevar was made zamindarinee in 1851. Her successor was Sivasubramania Tevar her only grandson, through her daughter. He was made the zamindar about 1855 with the consent of his mother and grandmother. He died in 1860 leaving behind him his only son Sivasubramania Tevar a minor aged one year. The manager of the estate was Iswaravadivammal the second widow and mother of the minor heir, and the Zamindar of Urkad, Sivananchaperumal Sethurayar was the guardian. Between 1867 to 1881 the estate was under the management of the Court of

Sivasubramania Tevar (the minor) became the Zamindar in 1881 at the age of 21 and died in 1893. The only son Mr. T. N. S. Sivasubramania Thirthapathi was the zamindar from 1893 to 14th January 1936, when he died, and the estate came under the Court of Wards.

Sannad-i-Milkeut Istimrar or deed of permanent property granted by the Right Honourable Edward Lord Clive Baron Clive of Walcot in the country of Salop and Baron Plassy of the Kingdom of Ireland, Governor in Council of Fort St. George on the part of the Honourable the United Company of Merchant of England trading to the East Indies (Torn) Nalla Cooty Tevan, Zamindar of Singampatti.

Names of the villages.—Composing the zamindari of Singampatti—Cusbah Singampatty, Malaisingampatty, Yerapahpuram and Paupankulam.

It is known to the zamindars, talukdars, mirasidars, ryots, and all cultivators and in the territories subject to the Government of Fort St. George, that from the earliest until the present period of time, the public assessment of the land revenue has never been fixed, but that according to the established practice of Asiatic Government the assessment of the land revenue has fluctuated without any fixed principles for the determination of the amount and without any security to the zamindars or other persons for the continuance of a moderate land tax. On the contrary frequent enquiries have been instituted by the ruling power, whether Hindu or Muhammadan, for the purpose of augmenting the assessment of the land revenue, and it has been customary to regulate such augmentations by the enquiries and opinions of the local officers appointed by the ruling power for the time being. In the attainment of an increased revenue on such foundations, it has been usual for the Government to deprive the zamindars and to appoint persons on its own account to the management of the zamindars; thereby reserving to the ruling power, the implied right and the actual exercise of the proprietary possession of all lands whatever. It is obvious that such a mode of administration must be injurious to the permanent prosperity of the country by obstructing the progress of the agriculture, population and wealth, and destruction to the comfort of individual persons by diminishing the security of personal freedom and of private property.

- 2. The British Government impressed with a deep sense of injuries arising to the state and to its subjects from the operation of such principles, has resolved to remove from its administration so fruitful a source of uncertainty and disquietude, to grant to zamindars and other landholders, their heirs and successors, a permanent property in their land in all time to come, to fix for ever a moderate assessment of public revenue on such lands which shall never be liable to change under any circumstances, to institute Courts of Judicature for the protection of these valuable rights, and to secure to every description of its native subjects under the operation of fixed and defined laws free exercise of the religious institutions and domestic usages of their ancestors.
- 3. In confirmity to these principles the assessment of your zamindari has been fixed from the commencement of fasli 1212 at the annual sum of star pagodas (2300) two thousand and three hundred shall be fixed and is hereby accordingly declared by the sannad to be the permanent annual jummah of your zamindari payable in the current coin of the province, in fixed monthly instalments, agreeably to the separate kistbandi signed by you.
- 4. This permanent assessment of the land tax on your zamindari is exclusive of the revenue derived from the manufacture and sale of salt, and saltpetre, exclusive of the sayer or duties of every description whether by sea or land the entire administration of which the Government reserves to itself exclusive of the abkari or tax of the sale of spirituous liquors and intoxicating drugs; exclusive of the excise which is or may be levied on commodities or articles of consumption; exclusive of all taxes, personal and professional as well as those from markets, fairs and bazaars; exclusive of Lakheraj lands (lands exempt from payment of public revenue) and of all other alienated lands paying a small quit-rent (which quit-rent unchangeable by you, is included in the assets of your zamindari); and exclusive of all lands and russoms heretofore appropriated to the support of Police establishment. The Government reserves to itself the entire exercise of its discretion in continuing or abolishing temporarily or permanently the articles of revenue included, according to the custom and practice of the country under the several heads above stated.
- 5. You shall regularly pay in all seasons the amount of the permanent assessment above fixed. The remissions which have occasionally been granted according to the custom of the country on account of drought, inundation, or other calamity of the season shall now cease and never be revived and if (which God forbid) you should fail to discharge your engagements, your zamindari and your personal property shall be answerable for the consequence of such failure.
- 6. In this event your personal property will be liable to attachment in the first instance; and your lands will ultimately be liable to be sold and transferred from you for ever, for the payment of public revenue; but under the moderate terms of the assessment on your zamindari, this event can never happen except in consequence of your own default; for the Court of Judicature will protect you against such an injury unless warranted by your failure.
- 7. You shall be at free liberty to transfer without the previous consent of the Government or of any other authority to whomever you may think proper, either by sale, gift, or otherwise your proprietary right in the whole or in any part of your zamindari; such transfers of your land shall be valid and recognized by the Courts and officers of Government provided they shall not be repugnant to the Muhammadan or Hindu laws or to the regulation of the British Government; but unless such sale, gift or transfer shall have been

regularly registered at the office of the Collector, and unless the public assessment shall have been previously determined and fixed on such seperated portions of your estate by the Collector such sale, gift or transfer shall be of no legal force or effect, nor shall such transaction exonerate you from the payment of any part of the public land tax assessed on your entire zamindari previously to such transfer; but your whole zamindari shall continue to be answerable for the total land tax in (torn) as if no such transaction had occurred.

- 3. In the event of sale of any part of your zamindari for the liquidation of arrears of the assessment, or in satisfaction of the decree of a Court of Judicature, or in the event of transfer of any part of your zamindari by gift, sale, or otherwise you shall furnish the Collector with true and correct accounts of your entire zamindari and of the portion of your zamindari to be so separated for a period not less than the three years preceding such sale or transfer, in order that the due proportion of the public revenue may be fixed thereon. The assessment to be settled on the separated parts of your lands shall always bear the same proportion to the actual produce of the separated portion as the total permanent jummah on your zamindari bears to the actual produce of the whole zamindari; so that if the accounts to be furnished by you should be correct no partial assessment can happen; nor any increase of the fixed jummah be ever made, under whatever changes or improvements your interests or your pleasure may lead you to introduce into the zamindari.
- 9. Although you shall have free right and liberty to transfer by sale, gift or otherwise, any part of your zamindari not repugnant to the regulations of Government yet it shall not be competent for you, nor for any zamindari to form any part of your lands into a separate estate paying its jummah directly to Government, unless the public assessment on such separate estate shall amount to the annual sum of five hundred star pagodas (500) and upwards.
- 10. In order that you may at all times be enabled to comply with the conditions of the eighth article of this sannad by which you are bound to furnish true and correct accounts of your zamindari when required by the Collector, you shall support the regular and established number of kurnams in the several villages of your zamindari. The kurnams shall be appointed from time to time by you and shall obey all regular orders issued by your authority but they shall not be liable to be removed from their offices except by the sentence of a Court of Judicature. In the event of your having, or of your underfarmers, tenants, or ryots having cause of complaint against the karnam of any village for a breach of duty, you shall be at liberty to institute at your own peril a suit in the adalat of the zilla for the purpose of bringing such karnam to trial and punishment, but in the event of your dispossessing a karnam of his office without such regular process, you shall be liable to make such satisfaction for the injury as the adalat of the zilla may decree. Where a karnam may be dismissed from his office by the sentence of a Court of Judicature, you shall in the first instance select a successor from the family of the last incumbent, provided any member of that family shall be capable of the duty of karnam, but if no member of it shall be capable of discharging that duty, you shall exercise your discretion in the appointment of a proper person. The name of the person appointed to succeed shall be reported to the Collector.
- 11. The Government having charged itself with the maintenance of the Police of the country will defray the entire expense of that establishment: you shall nevertheless aid and assist its officers in apprehending and securing offenders of all description: and you shall enquire and give notice to the Magistrates of all robbers or disturbers of the public peace, who may be found or who may seek refuge in your zamindari.
- 12. You shall enter into engagement with your ryots either for a rent in money or in kind and shall within a reasonable time grant to each ryot a patta or cowle clearly defining the amount to be paid by him and explaining every condition of the engagement: and you shall grant or cause to be granted regular receipts to the ryots for all discharges in money or in kind made by them to you or for your account. If after the expiration of a reasonable period of time from the execution of your kabuliat you shall neglect, or shall refuse to comply with the demands of your underfarmers or ryots, for the pattas and receipts above mentioned, you shall be liable to be sued in the adalat zila: and you shall also be liable to such damages as may be decreed by the adalat to the complainant.
- 13. The foregoing conditions contain an abstract of the obligations and duties which you shall incur and of the rights which you have acquired under the new constitution created for the security, protection and prosperity of the subjects of the British Government: but for the enlargement of that constitution and for the improvement of the condition of the people the Governor in Council will continue from time to time enact such regulations as experience may suggest or the progress of human affairs render necessary. Such regulations will be administered by independent Judges in constituted Courts of Judicature, governing their decisions by the laws only. The decree of those courts will

be founded on the regulations of Government, printed, published and translated for the information and security of its subjects: and on the institutes of the Hindu or Muhammadan laws which are also open to the enquiry, of all persons, the proceedings of the adalat will be held in open courts accessible to persons of every description: all parties will be at liberty to attend to their own interest by their presence in the courts during such proceedings or to employ their vakils with such instructions regarding the mode of prosecution or defence, as may appear to be most eligible to themselves the sentences of the courts will be pronounced in the same public manner and executed by civil authority without the interposition of military force, the Collectors and other public servants of the Government will be compelled to appeal to the Courts of Judicature for the adjudication of all cases, in which by virtue of their offices they may be parties, and finally the greatest practicable degree of a security has been extended to the native subjects of the British Government by the establishment of a gradation on appeals from the zila court to the Provincial Court, and from the Provincial Court to the Court of Sudder Adalat at the Presidency: and in the last resort from the Court of Sudder Adalat to the Governor-General in Council of Bengal.

- 14. Being therefore sensible of the benefits conferred on you by these institutions, and confident of enjoying the fruits of your industry, you shall be punctual in your engagements with Government, you shall conduce yourself with good faith towards your ryots, whose prosperity is inseparably connected with your own: you shall treat them with tenderness encourage them to improve and extend the cultivation of the land, and lay the foundation of your own happiness in the permanent prosperity of your zamindari.
- 15. Continuing to perform the above stipulations and to perform the duties of allegiance to the British Government, its laws and regulations, you are hereby authorized and empowered to hold in perpetuity to your own heirs, successors and assigns at the permanent assessment herein, named, the zamindari of Singampatti.

Given in Fort St. George, this Tuesday, Second day of April 1803, by and in the name of the Right Honourable the Governor in Council.

(Signed) CLIVE.

W. PITRIE
(not legible).

Entered in the Secretary's office.

(By order of the Right Honourable the Governor in Council)

(Signed) (not legible), Secretary to Government.

Arni Jaghir.

1. The division of lands in accordance with the physical character of the soil and each class into sorts according to its quality regulate the levy of assessment. But there is no uniform rate for a particular sort of taram and the assessment varies for each village. The assessment is a consolidated one irrespective of the number of crops raised in a fasli year. There are as many as 400 rates in vogue which range from—

Wet-Rs. 3 to 24-8-0 per cawny or 132 cents.

Dry-Re. 1 to Rs. 5-11-0 per cawny or 132 cents.

Garden-Rs. 10-8-0 to Rs. 31 per cawny or 132 cents.

There are no cases in which rents are paid in kind. Money rents as detailed above are being collected from time immemorial and there are no records traceable to throw light as to how these assessments originally come to be fixed.

- 2. No customary levies or cesses are collected from the tenants in this estate by the landholder except—
 - (i) Erivettu or water charge in respect of wet inam lands only which pay no assessment, for the upkeep of the tanks.
 - (ii) A sum of As. 1-9 per cawni in respect of wet holdings is being collected from the ryots of Vinnamangalam village at their request and the total of the amount so collected is given back to the villagers for the benefit of the Manji Amman temple of the same village.

3. There are 176 tanks, 20 river channels, 2 wells, 2 dams, one across the Kamandala and the other in Nanganadi and 18 Madugu channels in this estate. Since the assumption of management of the estate by the Court of Wards in August 1916, considerable amounts have been spent towards irrigation sources and their condition is now efficient and satisfactory. The heavy rains in the month of November 1937 have damaged a few sources, the investigation of which has been taken up. The amounts spent annually for irrigation works are noted below. No tank bed lands have been assigned since 1916.

Particulars of amount spent on irrigation works.

Pasii.						Amount.	Fasli.							Amount.
						Rs.								rs.
1328					 	5,276	1339			• •				10,033
1329		• •			 	5,074	1340	••		• •	• •	• •		20,000
1330	••	• •			 	50,182	1341						٠	40,000
1331		• •			 	50,228	1342					• •		30,000
1332					 	25,000	1343				• •			20,000
1333	•	••			 	25,000	1344			• •	• •			20,000
1334	••				 	25,000	1345	• •		••				20,000
1335		• •			 	20,000	1346		• •					20,000
1336					 	15,131								
1337					 	15,064						Total		427,488
1338	••	• •	• •	••	 	11,500								

- 4. The extent of waste land assigned for cultivation is acres 7,420.
- 5. Almost all the accounts prescribed in the village and taluk manual of accounts are maintained and the system of accounting and revenue administration is akin to the procedure followed in Government taluks.
- 6. The demand, collection and balance statement for each village for fasli 1346 is detailed in Annexure A.
- 7. No system of subletting of patta lands by the pattadars is prevalent in this estate.
- 8. The prevailing rates of rent in mokhasa, inams and shrotriyams are about the same as detained in answer to question (1).
- 9. The extent of reserved land worked with reference to sections 26 and 32 of the Madras Forest Act is 7,000 acres. This is divided into four blocks, i.e.—
 - (a) Sreenivasaudhyanavanam reserve.
 - (b) Vellimalai reserve.
 - (c) Karumarapet reserve.
 - (d) 107. Puthur reserve.

Items (a) and (b) are the only two blocks containing a fair tree growth. Trees of importance grow on the hill slopes, while the plain portions are mostly scrub jungles interspersed with some country wood timber here and there. Leaf manure plants are also found in abundance in the plains. The other two reserves contain no growth and have been mainly set apart as grazing areas. The entire forest area is reserved. All the assessed waste lands and other lands at the disposal of the estate in the villages are generally unreserved and there is no separate area set apart as unreserved. The following are the rates of forest fees levied per annum:—

Grazing per unit of-

~								RS.	. A.	P.
	• • •	•••	•••	•••	***	•••	•••	0	4	0
Buffalo		• • •	•••	•••	•••	•••	• • •	0	8	0
Sheep			• • •	• • •	•••	• • •	•••	0	2	0
	***				• • •	•••	•••	0	12	0
Manure	leaves	(per	cart	load)			•••	1	4	0

- 10. The extent of private land otherwise known as homefarm is 292 acres. It is of old origin. An extent of 4 47 acres has been recently purchased in civil auction for arrears of jodi due in Kisimisithangal village.
- 11. Prior to the assumption of the estate by the Court of Wards, a start was made by the jagirdar to survey the estate. Only 41 villages were got surveyed, but this survey had not had the recognition of Government. The other villages remain unsurveyed and there is no maintenance work even for the surveyed ones.

General.—The estate has been under the management of the Court of Wards from August 1916. The irrigation works have received adequate attention and the administration of the estate is run on the lines followed in Government areas.

Statement showing the demand.collection and balance for each village for fasli 1346.

	Number and nam	e of vill	lage.		De	mar	ıd.	Coll	lecti	on.	Krc	98.	Balance.
					R8.	A.		RS.				A. P.	RS. A. P.
					Na	jara	m Fi	rka.					
1	Tirumalaisamudran				4,168	4	4 -	3,788		3	66 1	_	446 8 6
178	Tırumalarajapuran Deenattithangal	2	••	• •	943 22	15 5	4	929 26	8 5	9 8		3 3	14 9 10
	Ananthapuram	••	• •	• •	2,360	12	4	2,221	10	10	11	-	141 0 1
6	Pallithangal			••	159	3	1	135	1	9	-	1 11	25 3 3
7 8	Arnipalayam	• •	••	••	940 87	7 8	4 3	941 89	2	0	0 1	28 99	••
10	D	• •	• •	• •	2,929	î	4	2,903	13	8	1 5 1		30 15 2
16				••	485	3	10	547	0	8	61 1	2 10	••
18	Velappadi .	••	• •	• •	690	2	4	656	3	2 5	-	4 5	36 3 7
26 27	Mamandur Kalpoondi	••	• •	••	2,383 2,185	5 7	2 6	2,322 1,955	6 14	7	_	6 4 2 10	63 5 1 229 11 9
28		• •	•••	•••	129	Ö	4	106	ō	5		3 4	23 3 3
29			• •		861	4	7	795	6	2	-	2 9	67 1 2
30		• •	• •	••	836 997	5 9	5 9	806 971	9 5	4 9	10 0 1	67 03	40 2 8 26 14 3
31 32		• •	• •	••	114	8	8	114	8	10		0 2	20 14 0
33		• •	••	••	3,205	12	4	3,049	_	4		0 9	159 13 9
	Veerantangal	• •		••	141	8	8	141	8	8	·;	- D	10 0 7
35	Mynandal	• •	• •	• •	641 2,535	8 13	5 7	622 2,126	7 1	6 5	-	58 67	19 6 7 412 2 9
	Randam Kerattur Panayur	• •	• •	• • •	4,038	14	ģ	3,431	6	ŏ	17 1	-	625 3 10
38			• •	• •	1,523	0	9	1,254	14	0	28	3 5	296 6 2
166	Akkur	• •	• •	• •	671	7	2	482		9	1	0 4	189 10 9
	Akasampattu	••	••	• •	112 76		4 0	112 63	I 12	4 8	ö	0 1	13 2 5
39 40		••	••	• •	2,062	2	ě	1.841	14	7		5 4	230 9 8
	Mullippattu	••			2,256		5	2,060	9	2		5 8	201 4 11
-					Aoraha	ranc	Mana	m Firka.					
_	5 1				927	-	1		10	5	2	1 5	35 6 1
	Pazhanganur Pudukkanur	••	• • •		738	_	ô	739		ĭ		4 I	
	Subanrampet		• •	••	75	4	1		_	5		8 4	
85	Kunnathur	• •	• •	• •	2,931	13	6 5	2,703	_	4 1	_	4 11 7 2	238 8 2 98 5 6
86	_ 0, •	• •	••	• •	1,491 1.755	10 7	4	1,404 1,768	3			3 8	9 7 1
100	Kilnagar Vethanitholuman	• •	• •	••	1,840		ō	1,839	_	5	6 1	1 0	7 10 7
110					951	4	9	939		5	35 1		47 3 1
	Adayapalam	• •	• •	• •	939 667		7 6	833 632	1 3	8 1		76 92	112 13 5 48 5 7
	Nanalock Agrabarapalayam	• •	• •	••	3,670		9	3,672	4			9 0	45 7 7
113 191	Applentangel	• •			86	1	5	75		3	• •		10 15 2
117		••	• •	• •	1,932	6	6				2	0 0	128 10 8 172 1 3 6
_	Kurumarappattu	••	••	••	989 2,419	3 14	8 9	816 2,498	6	2 8	78	2 11	1/2 10 0
118	Ratnamangalam Sirupakkam	• •	• •	• •	591	13	3	615	3	8		6 5	
120					1,355	12	5	1,289	10	3		4 10 5 2	76 1 0 169 9 5
	Virupakshipuram	• •	••	• •	1,310 902	5	0 1	1,147 736	0 6	9 8	•	52 25	169 9 5 166 2 10
	Samathur	••	• •	• •	1,434	ó	9	1,196	ĭ	ě	•	9 9	238 9 0
_	Ladapuram Keezhayur	• •	••		1,117	7	9	874		4		8 10	248 5 3
_	Velleri		••		1,780	.0		1,257	5	6 3	_	83 78	526 3 8 157 15 2
	Irumbedu	• •	••	• •	3,266 651	11	9	3,121 640	4 2	8		28	12 9 2
	Poondi	••	• •	• •	416		10	350			-	1 2	65 7 8
	Maruderi Appantangal	• •		••	398		9	294		4	_	5 11	106 10 4
	Sanguthanadi		• •	••	1,178			817	4 9	0 6		3 3 7 2	363 11 1 100 1 1
130	Mattathavi	••	••.	••	1,311	4	3	1,211	9	U	v		100 1 .
								n Firka.	_	_			400 10 4
	Kattukanur		• •	••	4,333	0 4	0 2	3,904 2,539		7 8	10 1 9 1		439 12 4 67 8 11
	Kamamangalam	• •	• •	• •	2,597 1,434	5	3	1,335	-			0 2	99 0 2
89 90	Kongarampattu Appanellore		• •	••	2,641		11	2,395	6	10	-	2 1	246 13 2
	Vannankulam	••	••		3,512	7	0	3,145		8	-	80 54	368 15 3 180 5 6
	Andipalayam	• •	• •	• •	1,388 1,778	3	11	1,208 1,700		9 10		5 4 5 8	84 11 9
	Alagusenai	• •	• •		3,748	8	3	3,679	7	6	•	0 4	69 1 1
	Puthur Ramasamicupram	· ·	• •	• •	760	7	Б	760	7	ń			18'0 0
97	Oranaran thangal			• •	708		2	691		2	_	0 2 2 6	17 2 2 39 12 5
98	Onnupuram	• •	• •	• •	1,377 1,969	13 2	2 6	1,338 1,756	3 11			55	214 12 0
101	Pudupalayam	• •	• •	• •	2,892		6	2,417	3		0 1	1 11	476 3 5
	Poosimalaicuppam Vedajipuram	• •		•••	1,321	0	5	1,167	6	3	_	5 6	154 15 8
				• •	396		3	335	_	6 6	_	91 59	62 6 10 52 13 2
105	Alanthangal	• •	• •	••	362 540	_	11 2	312 488	8 5	5		7 4	59 6 1
106	Vidvanthangal	• •	••	••	2,320	0			10	4	2 1	1 7	206 2 1
107 100	Puthoor Bommireddithanga	i i	•••	•••	166	6	8	134	6	8	_	3 0	32 3 0
114	Ariyapadi		••	••	42 247		3 .	42 255	11	3 5	il	0 10	13 13 2
115	Settithangal	••	• •	••	$\frac{267}{2,599}$	7	0	2,141		10	11 1		469 6 6
116	Sirumur · ·	••	••	••	1,466	ó	5	1,312	2	Ĝ	0 1		154 10 11
192	S. V. Vanam	• •	• •	••	_,	-							

Statement showing the demand, collection and balance for each village for fasli 1346—cont.

					ISSI	194	·U	cone.							
	Number and	name	of village		I)etus	nd.	Co	llect	ion.	Ex	2018.	Ba	lance	
					Ka	mak	kkur	Firka.							
					RS.		P.	RS.		P.	RS.	A. P.	BS	. д	. P'
	Vadugachat	• •	• •		4,505	-	11	4,338	9		11	12 1	17	8 6	3 2
	Serpakkam	• •	• •	• •	926	-		926	_		0	4 3	:	: .	
15		Ħ	••	• •	887	-		866			3 0	4 5	2	4 <u>]</u>	. 8
17	Kandakkarai Pudan Akar	• •	• •	••	586 1,046		77	586 1,010	4	-	Ŏ	0 3 7	•		
11	Pudupattu Nesal	• •	• •	• •	1,936		2	1,869	_			12 3		36 0 7 12	
13		••	••	• • •	740			749			19	4 0		9 13	
14			• • • • • • • • • • • • • • • • • • • •	•••	1,665	ĭ	ŏ	1,623	11	6	8	9 7		9 15	
	Jambukonampatti		•••		476	_	10	412	1	3	5	8 0	6		_
74					749	12	5	716	12	9			33	2 15	
67	Kastambady		• •	• •	8,031	8	6	7,498	9	2		12 9	57		
68	Malayampattu	••	• •	••	793	4		654		2	5	0 10	14		-
69		•••	••	• •	875	_	7	748				13 6	129		
	Kandanettithanga	,L		• •	546			464			0	3 9	8:		
	Kesananpattu	• •	• •	• •	52	8	7	34	0 6	I	4.	4 11	1: 3:		
	Nelvoy	••	••	••	1,113 778	9	_	1,086 778	7		6 0	4 11 3 10			10
71 75		• •	••	• •	545	_		546	- 2.		ĭ	6 4	•		
76		• •	• •	••	325		_	320	5			U x	•	4 15	5 5
77			•••	• • •	1,006		8	1,000	_ =		ò	2 7		5 15	
78		•••	• • • • • • • • • • • • • • • • • • • •		1,114			1.115		-	-	15 0			_
	Kamakkur	••	••		5,073	8	ì	4,825	7		ī	13 8	24	9 13	10
82					1,856	11	2	1,862	10	9	45	12 11	3	9 13	4
83					2,217	8	6	2,000	12	11	2	4 6	21	9 0	1
151	Moovampallam	• •			18	5	9	18	5		• •	_			
95		••	••	• •	2,508	7	0	2,433	2			12 5	8.		
153	Kaikalantangal	••	••	••	1,141	9	5	1,094	12	3	0	13 2	4	7 10	4
					Th	ach	ur F	irka.							
41	Thachur				7,540	0	8	7,462	9	1	1	5 9	7	8 13	3 4
52				••	282	4		285	4			15 10			
42	Marusur				1,729	9	2	1,594	7	1	8	4 7	14	3 6	8
43	Vinnamangalam		• •		5,367	7	9	5,233		_	29		16		
	Murukkanandal	• •		••	1,205			919	2			13 5	28		
45	Madurai peramathi	l T	••	••	660		_	642			0	0 11	1		
	Kanagambattu	• •	• •		557		6	554	.0		. 0	2 6		$\frac{3}{2}$	_
	Murugamangalam	• •	• •	• •	2,063	15 7	8	2,061 86	11 8	7	1 <u>4</u> 0	9 2		6 12	11
	Moongithangal	• •	• •	• •	86 482	8	9	425	ő	9	ŏ	0 9	5		9
	Saduperi palayam Viradhakandan	• • • • • • • • • • • • • • • • • • • •	••	••		-	7	321	15	1	ŏ	ŏ š	4	_	
	Sennanandal		••	• •	2,261		10	2,186	7	2	16	2 11	91		
	Agaram ,.			,.	2,716	10	Ō	2,495	6	8		13 2	22:		
	Karıkkanthangal				475		0	432	3	8	0	2 2	4:	3 1	. 6
55	Ottaithangal				347	13	4	330	4	9	0	2 11	1'	7 11	6
56	Devikapuram	٠.		• •			4	3,758	11	4	.,.				
	Oothoor	• •				13	5	1,338	7	10		10 5	• 1		
	Manappakkam	• •	••	• •	412	9	3	412	10	. 7	0	1 4	100		
	Thathanur	• •	• • •	• •	1,327	. 9	5	1,209	1	11	3		123		
	Gangasudamani	• •	••	• •	938 670	13 7	8	926 599	3 6	3 2	54 : 6 :	11 4 10 5		7 5 7 11	
	Sennanandal	••	• •	• •	1,652	-	5		9		0	5 9	37		
	Karippoor Eayakolathur	••	••	••	1,232			1,279 1,234				11 10			U
	Pulivoynandal	• •		••	923		6	924	3	4	Ô	6 10			
	Sivarapoondi	• • •	• • • • • • • • • • • • • • • • • • • •	• • •	3,926	-8	3	3,718	7	7	11	9 5	159	9 10	1
	Pulananbadi	••	•••	•••	2,397	7		2,229	ō	4	90	1 5	25		
	Arayalam		•••		3,462	4	2	3,104	_	ī	3	6 6	361		
140	Randham				202	2	2	202	2	2					
	Randham 4/18				261	7	9	243	2	8	0	1 9	18	3 6	10
169	Thellur	••	• •	1.	24	2	9	24	2	9	• •		• •		
	m . 1		- C1-		0.00 500			1 00 000			1.005	14 4	14.714		a
	Total o	I IIVe	Drkas	• •	2,03,529	11	4	1,89,836	0	4	1,025	14 6	14,718	9 9	6
					Collections	fro	m la	t July to	llet	Dec	ember 1937		9,85	4 12	0
							10	- outy will d	. 40			••			
											Net balance		4,864	13	6

Sanad.

Sanad granted by His Excellency the Governor of Fort Saint George in Council on behalf of the Right Honourable the Secretary of State for India in Council, to Vedaji Bhascar Thirumal Rao Sahib.

His Excellency the Governor of Fort St. George in Council is pleased to recognize your right to hold in hereditary right the jaghir of Arni as the eldest son and heir of your father Abhinava Poornapriya Srinivasa Rao Sahib who departed his life on the 28th day of March 1902 on the following conditions:—

- (1) You are to be obedient and faithful to his Most Gracious Majesty the King of Great Britain and Ireland and Emperor of India and his successors and His Majesty's representatives in India and those of his successors, respectively.
- (2) You shall not erect, construct or maintain any fortifications or places of defence or entertain any troops or armed peons or followers unless with the previous permission of Government.
- (3) You are to conform to all the laws and regulations of Government.

(4) You shall pay in the month of July in each year the sum of Rs. 5,015-5-3 (five thousand and fifteen rupees, five annas and three pies) into the Government treasury at Arni as a token of submission to Government and in return for the protection afforded to you by Government.

(5) You shall make a suitable provision for the different members of your family according to the established usage and according to the orders of Government

when it may see fit to interfere.

(6) You shall, as far as in you lies, provide for the welfare of the inhabitants and the prosperity of your jaghir.

On failure of the first or second of the foregoing conditions your jaghir will be liable to be resumed by Government and in that case this sanad will thereafter be no effect.

In witness whereof this sanad is signed by the Secretary to the Government of Madras in the Revenue Department by order and direction of His Excellency the Governor-General of India in Council, acting for and on behalf of the Right Honourable the Secretary of State in Council, this fourteenth day of April in the year of our Lord one thousand nine hundred and nine.

THE HISTORY OF THE ARNI JACHIR.

Arni jagir was granted originally by the King of Bojapur some time in 1638 A.D. to one Vedaji Bhasker Punt, a Mahratta Brahman for his faithful military service. The original sanad was destroyed during the Muhammadan invasion of 1690 and what tribute was then paid is unknown. The estate was held without interruption till 1761 A.D., when the Nawab of Arcot, Muhammad Ali attached it and dispossessed the jagir, for not paying him tributes after the war and for various reasons, misconduct and disobedience on the part of jaghirdar.

Jagir, 1638. Žulfakhir Khan.

Ormes History of Hindustan, Volume II, page 603.

- 2. In the conclusion of peace in 1762 between the Nawab of Carnatic and the Raja of Tanjore Pratab Singh, the estate was restored on various conditions, one being that an annual nazzar of Rs. 10,000 should be paid to the Nawab. All his successors have paid the same amount of nazzar annually until 1872 to the Nawab and to the British Government, when a reduction of Rs. 4,000 on account of resumed moturpha was made. Other reductions bring the nazzar down to Rs. 5,015-5-4 annually. This was done during the minority period of Srinivasa Rao Sahib, the tenth jagirdar who died in the year 1898, whose grandson and the present heir of the family of Vedaji Bhasker Punt, is Mr. Vedaji Bhasker Srinivasa Rao Sahib, the twelfth jagirdar and who is to assume charge of the estate on the 1st day of January 1938.
 - 3. Treaty Conditions of 1762-
 - A. That the jagirdar should not erect any fort or stronghold within his estate.
 - B. That he should behave in all respects with the utmost obedience to the Government of the East India Company and the Nawab of Carnatic.
 - C. That he should not retain any military force.
 - D. That he should do everything in his power to provide for the welfare of his ryots the increase of cultivation and the improvement of the country.

 - E. That he should not impose any new duties or cesses.

 F. That he should pay a nazzar of Rs. 10,000 annually to the Nawab.
- 4. These conditions were imposed on one Tirumal Rao, the fifth jagirdar who died in the year 1763, and the jagir was managed by his grandson, Srinivasa Rao, the sixth jagirdar who ruled Arni till 1771, when the Nawab of Arcot again resumed it, and it remained so till 1789. Meanwhile Hyder Ali took Arni in 1781 and made it as his chief depot in Southern India till 1783, when it was restored to Nawab of Arcot on a treaty between Tippu and the East India Company. Meanwhile this matter reached the Court of Directors in London, who directed the Nawab to restore the jagir to the jagirdar as per treaty of 1762. Similar (restoration) to the Raja of Tanjore; who afterwards asked the Governor of Madras to put back Arni to his control, but, the reasons and understanding between the jagirdar and the Raja of Tanjore, were not known to them. Hence Arni remained undelivered until 1789.
- 5. Then again the matter received the attention of the Court of Directors and after due considerations declared that neither the Raja of Tanjore nor the Nawab of Carnatic has a right to claim or to withhold the jagir from the descendents of Tirumal Rao. They further recognized the Treaty of 1762 and asked the Madras Governor to place the descendents of Tirumal Rao in possession of Arni jagir. It is in the year 1789, John Holland gave the jagir to Srinivasa Rao, the sixth jagirdar.

6. It will be clearly seen that the British Government considering the hereditary right of the jagirdars of Arni to succeed to the jagir, fully recognized and guaranteed the stipulations of the Treaty of 1762. The subsequent sanads issued by the British Government since 1789 by which year the administration of the Carnatic virtually passed into the Company's hands, contained the conditions of the said Treaty of 1762 till 1825, when Srinivasa Rao (the eighth jagirdar) succeeded, and when two additional conditions were imposed by the Government of Fort St. George.

Firstly that the jagirdar should make a suitable provision for the different members of his family according to the established usage and according to the orders of the Government, when they may see fit to interfere.

Secondly that on failure of any of its conditions, the sanad would be of no effect and the jagir would be liable to be resumed.

- 7. Since 1825 sannads issued to successive jagirdars contain these two fresh clauses in addition to those of 1762 enumerated above.
 - 8. It is since 1874, the pashkash being reduced to Rs. 5,015-5-4 annually.

These are the origin and Political History of Arni Jagir.

- 9. Arni has 192 villages, but the Government reserved Keel Arni village and the hill fort on Vannangulam (Dobbu Guddi) former artillery bases for themselves and gave 191 villages to the jagirdar.
- 10. The jagirdar of Arni some time between 1789 and 1825 gave seven villages to one of his nearest Sapindas on some political reasons, and those seven villages are Kolathur, Mullandram, Sevur, Ariyapadi, Pungambadi, Ayyampalayam and Vitlanthangal with settled rents. This grant was made for appeasing the claims of the original branch which is now represented by Kolathur (mokhasa) jagirdars by the then jagirdar who was recognized by the East India Company, who were thereby prevented from confiscating the jagir as heirless one, and which practice was followed by them in all heirless estates and States.
- 11. At the time when the settlement of rent was made it was found by Ravensha, the Collector of South Arcot, under Court of Wards, who surveyed and fixed the rent into cash rent, stated thus—
 - (1) The soil is poor and leaf manure not generally procurable so that the outturn cannot be very high.
 - (2) The soil is chiefly sand mixed with red clay and the assessments are extremely high.
 - * (3) Among the principal tanks are Kamakkur, Thatchur, Tirumalasamudram, Kolathur and Pannayur. Here the Kolathur is mentioned.
- 12. Similarly about 46 other villages are given on different tenures (inams, shrotriyams, mokhasa jagirs, etc.), to several persons who have helped the jagirdar in his struggle to get back the jagir from the hands of the Carnatic Nawab and the East India Company and also to persons who have paimashed (surveyed) all the villages and fixed rents on different classes of lands, much creditably and favourably to the jagirdar, who in return awarded several kinds of inam villages and also lands in almost all the jagir villages. Still they are called as Nagoji Rao's inams.
- 13. At the time of Ravenshaw's settlement of rent, the estimated revenue, for the whole of 191 villages of Arni jagir was about 1½ lakhs. The present revenue is more than Rs. 3 lakhs. After deducting the Local Board's Cesses the net revenue would come to about Rs. 2¾ lakhs.
- 14. (a) Kolathur and six other villages are called mokhasa jagir or sub-jagir of Arni jagir. The net revenue is about Rs. 25,000 and no peshkash is to be paid to the parent jagir. This revenue of Rs. 25,000 was inadequate to meet the mokhasa jagirdars' expenses and thereupon four-sevenths shareholders were forced to contract debts. Later on their shares in all the villages were sold and purchased by the decree-holders themselves in court auction for lesser value and they are in possession since 23 years, enjoying the four-sevenths of the total revenue of the villages. Those outsiders as purchasers are the land-holders for the purposes of the Estates Land Act, appointed under the Revenue Court's proceedings. Kolathur and Sevur are managed by Sri T. V. Subba Rao, B.A., B.L., residing at Royapetta, Madras, with a revenue of Rs. 8,000 for Kolathur and Rs. 4,500 for Sevur, the total being Rs. 12,500. After giving a fair margin for the managing expenses, etc., the net amount would be Rs. 9,000 and to Sri T. V. Subba Rao's share it would be not less than Rs. 5,000 per annum for his four-sevenths share in these two villages.

^{*} Reference may be made to the North Arcot District Gazetteer, and the North Arcot District Manual, Volume II, pages 314-315.

- (b) Mullandram, Vitlanthangal and Ayyampalaiyam villages are in the hands of one Sri Purushothama Reddiyar, another creditor, and purchased with an income of nearly Rs. 6,000 of which four-sevenths share he owns.
- (c) Pungambadi village is in the hands of one Yamuna Bai Ammal with four sevenths share of her own with a revenue of Rs. 3,000.
- (d) Ariyappadi alone is in the hands of one Sri Rangesh Rao Sahib, one of the direct descendants of the mokhasa family now a contractor in Madras, who is the only person owning the village, and belonging to the mokhasa jagirdars' family.
- 15. (a) Ever since the mokhasa grant, neither they nor the main jagirdar himself did any improvement to elevate the down-trodden condition of the agriculturist as a whole. Several petitions were sent up to the jagirdars and to the Government by the villagers, none of them have been answered favourably. No good has ever been done to the people in the jagir villages. Sanitation, primary education, medical aid of any kind, modern method of agricultural improvements, roads to all the villages, all these have not been considered by them important to their ryots and villagers.
- (b) None of the jagirdars or their mokhasadars or inamdars made any attempt to question the local boards as to why they do not attend to the needs of the villages in the jagir area when they pay a decent sum annually towards local boards and educational cesses account. Perhaps such attempts might make them answerable, when those public bodies question them in return "What improvements, you as jagirdar have done to the agricultural tenants, when you collect heavy taxes from the ryots: Indeed, they cannot lift their little finger and say yes.
- 16. The Kolathur and six other villages are called mokhasa jagir or a sub-jagir of Arni. The net revenue is about Rs. 25,000 and though no peshkash is to be paid to the parent jagir, but the local boards cesses are to be remitted to the parent jagir (viz., Rs. 1,500 annually) since the Madras Local Boards Act was enacted.
- 17. The former mokhasadar of Kolathur jagir had three sons by his first wife and four sons by his second wife. The first three sons were in good position earning as lawyers, etc. The second four sons though proper education was given to them were not found well fitted to earn independently.
- 18. As in the case of Arni jagir, that only the senior born male member should get the jagir, so should be the right even with the mokhasa jagir villages. It seems a suit was filed in Chittoor Saddur Adaulut Court by the senior son of this Kolathur jagirdar some time in the middle of the ninteenth century when the father compromised the matter and made the jagir devisible among his seven sons with the consent of the present jagirdar of Arni, whose mother happened to be the sister-in-law of the Kolathur jagirdar. In the meantime in order to establish their rights in the jagir all the four sons of the second wife began to mortgage their rights of the villages to several creditors instead of paying them back from out of their shares of revenue debts accrued. Their debts increased, and all their four-sevenths shares have been brought to court auction, where-upon the creditors themselves purchased them for nominal sum and since 1914 their rights have gone to the decree-holders, four-sevenths of Kolathur and Sevur to Sri T. V. Subba Rao, B.A., B.L., Advocate, Madras; Mullandram, Ayyampalaiyam and Vitlathangal to Sri Purushothama Reddiyar of Reddipalaiyam, Pungambudi to one Yamuna Bai Ammal. Ariyappadi alone still remains with Sri Rangesh Rao Sahib of the mokhasa family.
- 19. So far as the Government is concerned, Arni jagir as a whole shown as impartible estate and the sanads are renewed to successive Jagirdar of Arni with conditions already stated above. Of course the same (or less if not more) conditions will apply to all the sub-jagir villages.
- 20. But the mokhasa jagirdar of Kolathur began to levy an additional rent as poovasi (second-crop rent) only in the Kolathur village, contrary to the treaty conditions 4 and 5, only even without showing additional advantages to the ryots. The tank's capacity is registered as four months, but does not supply water for two months to the ayacut lands. Tenants have dug wells in their patta lands at their own expense and through baling out water they begin cultivation and reap the crops. Whether the tank has water or not, for the first crop or even a day's supply to the second crop or rather a day's supply of water remains in the tank (immaterial of its use) the landholder contends that he should be given the rent for both the crops. This is most unjust and contrary to the treaty terms and to Board's Standing Order No. (6).
- 21. The jagir accounts are maintained as per the (Government accounts) and they are to be guided by the Board's Standing Orders. But they fail to follow the principles.
- 22. Besides this, there is a manual kept for the guidance of Arni jagir (Roddens Manual) wherein it is stated and remain as fact "that the rents are consolidated for any number of crops and without any restriction to water." Why not this rule be adopted to Kolathur village? This levy of charge for the second crop is not levied in all other six villages which are also of the mokhasa jagir.

- 23. The tenants of Kolathur have contested and questioned the validity of the jagirdar to impose additional cess, in some cases it went against the tenant and in some others against the jagir. The village has no forest, no manuring facilities, no grazing grounds for the animals, no spring water-supply. But the tank gets flood water in rainy seasons only. The former tenants by litigating in courts have almost abandoned their rights in the land and eventually became paupers. The little a tenant has, is not even free from encumbrances. The cost of wells dug by the tenant would be from Rs. 300 to Rs. 1,000 and it is the main source of supply of water to cultivate the lands. Generally five months' supply of water is required for harvesting the crop. This irrigation of lands from the wells dug by the tenants avoids as far as possible "shavi." Where there are no wells there occurs recurring failure of crops every year. Owing to this, remission is claimed; at times they are given and in other times they are refused. Even the courts decline to interfere. Nowhere in the Act is stated, that when crops fail for want of required quantity of water and when remission is refused, the tenant should get damages equivalent to the harvest of the adjoining areas.
- 24. The treaty conditions are very clear (1762) that the Government reserved their right to resume the jagir when the conditions of the treaty are violated. Now, we appeal to the Government to hold enquiries, inspect the villages and to take steps, needed.
- 25. For the purpose of revenue and management all the major shareholders (creditors) have become the landholders under the Act. They do not care to the treaty and in violation of it leave the jagir ryots uncared for, but they care for money to meet their exhorbitant expenditures on luxury.
- 26. The Kolathur village has an ayacut of 1,200 acres of wet land under the tank (having a capacity of water for two months) 750 acres of dry land with an annual rent of Rs. 8,000. Sevur with an annual revenue of Rs. 4,500 and in all Rs. 12,500 to be divided amongst 7 shares of which Mr. T. V. Subba Rao's is four-seventh, and the rest goes to others.
- 27. Up to this time, year after year the landholder and his co-shareholders of Kolathur and Sevur villages have received about 2 lakhs of rupees to their entire 7 shares, after defraying all the expenses. Sri T. V. Subba Rao availed more than a lakh of rupees out of it. Whatever amount the zamindars or the landholders realize from the poor ryots, they utilize for their own personal use and lead a luxurious life, whereas, the ryots are undergoing starvation and are greatly indebted. Today if an inventory istaken we can find that 90 per cent of the lands are subjected to mortgages.
- 28. All the village accounts are maintained by the landholders without any check over them. There is nobody to find fault with the accounts and if at all any question is asked, the answer is refused. Revenue courts believe in their accounts, pass decrees and thus spoil the just cause of the tenants. So far as the quit-rent accounts in the jagir or zamin are concerned no falsification can be attempted by the village officials, but not so the case, with regard to zamin accounts.
- 29. (a) Considering all these irregularities and long impending grievances of zamindari ryots, it would be better, if the management of all the zamindari villages are taken by the Government themselves—which in our opinion would necessitate to supervise and administer all the water-sources, reservoirs, tanks, anicuts, etc., effect necessary repairs, survey and settle the rents of villages, attend to the needs of the ryots in general and after paying the peshkash and defraying all the expenditures, out of the balance not more than 50 per cent may be paid to the zamindars or jaghirdars. The rest of the amounts, be kept in the Government Treasury. Such reserve amount would be useful to meet all the emergency repairs and works, lend reasonable amount to agricultural purposes or any urgency of the ryots, and also to lend even to the zamindars on condition of re-paying or deducting from the percentage they get every year through the Government.
- (b) Whenever famine or any serious epidemic takes place in villages or loss of cattle and damages by fire relief can be given to the tenants as far as possible by advancing money out of such reservation of revenues.
- (c) This system of help would make the ryots to improve their conditions. No strained feelings would exist between the zamindar and the tenants.
- 30. Sri Subba Rao has purchased both Kolathur and Sevur villages four-seventh share for Rs. 18,000 and he realized net revenue more than a lakh of rupees up to 1937, apart

from the amount paid to the other three-seventh sharers. We see in papers the cry of the zamindars saying "nothing should be done to mar their vested interests, as they have purchased estates paying money." To them we point out "more than ten times you have realized and appropriated without effecting any good to the tenants" and as such their claim is unjust. To the original heirs we say, "You and your ancestors have enjoyed the entire revenues till so many years past. You could not expect or continue the same habits in these days of awakened India." If the zamindars have really done any good to the tenants, why the present cry exists?

31. If the present state of affairs are still permitted to continue the ryots will have to undergo their repeated sufferings and the landholders will continue to swallow all the revenues naturally even without a jam, unheeded to the tenants' cry. Whatever they realize from the tenants, they are prepared to spend them luxuriously and more to say they may even go to the extent of contracting debts, on the pledge of the estates.

As such some drastic measure is absolutely necessary if the present Government wants to do any good to the zamindari tenants and relieve them from poverty under zamindars.

Till then there cannot be rest in the estates of the zamindars.

Pappanad Estate.

- 1. The estate owns 15 villages in Pattukottai taluk and 9 villages in Arantangi taluk. The cash rent system prevails in the villages in Pattukottai taluk while the system of division of produce is in existence in the villages in Arantangi taluk. The different rates of cash rent shown in column (1) of the Statement A are said to have been fixed with particular reference to the crops grown, the quality of the soil and the facilities for irrigation. The existing rates are reported to have been in force from a long time excepting in some cases in which the rates have been enhanced slightly with the consent of the ryots. It is not ascertainable when and how those changes were introduced. In the cases in which the rent is paid in kind, the estate is entitled to half of the produce which is collected at the time of the harvest conducted under the supervision of the estate staff.
- 6. Statement B shows the demand, collection and balance of cash rent in the estate villages in Pattukottai taluk for fasli 1346. So far as the villages in Arantangi taluk are concerned, the demand for all the villages may be put at 5,000 kalams of paddy for a normal year and the entire demand is collected within the fasli, as the division of produce is made in the fasli itself in all cases.

A copy of the sanad granted to the zamindar is enclosed.

The estate was taken over under the superintendence of the Court of Wards in November 1937 and the manager of the estate took charge only a few days ago. Within the short time available, it has not been possible to submit a more detailed report on some of the points in the Committee's communication.

2. The Pappanad Estate owns 15 villages in Pattukottai taluk and 9 villages in Arantangi taluk. The cash rent system prevails in the villages in Pattukottai taluk while the system of division of produce is in existence in the villages in Arantangi taluk. In the villages where the cash rent system prevails the zamindar collects a sum of As. 3-8 for every rupee of rent, by way of beriz and cesses as detailed in the

_				Δ.	P.		
Kaval fees				0	4	for	a rupec
Swarnathayam				0	4		-
Road cess				1	в		
Education cess				0	2		
Devasthanam 1	nahs	mai.		1	0		
Kudikarnam 1	naha	mai.		0	4		
Chattram			7	MA	B.]	MEAS	URE.
Sabapothi	• •		Ų			•	
Tank repairs			7	4			
Temple repairs)				
Betel leaves			-	0		3	
Kanganam	• •			2		0	
Pillayar				0		3	
Kavirajan				0		1	
Kudikarnam				1		0	
Pidari				0		1	
Kudukuval				0		100	
Thenichianman		• •		1		Ő	
			•	10	-		

margin. In the villages where the system of division of produce is in existence, a quantity of 10 marakkals and 1 measure of produce for every 10 kalams of produce available for division, is collected by the proprietor by way of levies as detailed in the margin. The levies are collected over and above the one half of the produce due to the zamindar under the terms of the tenure.

- 3. Besides some minor tanks, the estate owns one big tank in Pattukottai taluk and 10 irrigation tanks in Arantangi taluk. These tanks are maintained from the estate funds. Information regarding the amount spent on their maintenance is not readily available. The tanks are reported to be in working order. There has been no case of assignment of tank-beds for cultivation.
 - 4. It is reported that no waste land has been assigned for cultivation since 1908.
 - 5. Till the estate was taken over under the management of the Court of Wards

 Paimash adangal.
 Paimash chitta.

 Kuduthal accounts.
 Arrear accounts.
 Rozwari.
 No. 14 account.
 - 7. It is reported that there is no sub-letting of pattas in the estate.

Rough Accounts.

- 8. There are only shrotriyam lands in the estate. The prevailing rate of rent in the shrotriyam is As. 10 an acre.
- 9. There are no reserved forests in the estate but there is an extent of 167 acres 20 cents of unreserved area which is overgrown with vegetation. It is reported that no forest fees are levied.
- 10. About 26 acres of land in Pattukottai taluk, in which both varams vest with the zamindar is being cultivated under 'pannai' system from a long time past. Information regarding the origin and acquisition of this extent of land is not readily available.
- 11. In 1930-31, the estate was surveyed by the Government at the time of preparation of the Record of Rights.

STATEMENT A furnishing information on the point raised by the Estates Land Act Committee.

		·								
Rates of rent prevailing,	Customary levies or cesses collected.	Number of tanks and other water sources, etc.	Extent of waste land assigned	Accounts kept for revenue administration.	Sub-letting of patta lands.	Rates of rent in mokhara	Nature of forest extent, etc.	Extent of private land.	Whether survey has been done.	Remarks.
(Item 1.)	(Item 2.)	(Item 3.)	since 1008. (Item 4.)	(Item 5.)	(Item 7.)	shrotriyams. (Item 8.)	(Item 9.)	(Item 10.)	(Item 11.)	
(1)	(2)	(8)	(4)	(5)	(0)	(7)	(8)	(9)	(10)	(11)
Lands in which melvaram alone vests in the zamindar— Class. Per acre.	Raval fees 4 pics in the rupee. Swarnsthayam—4 pics. Road cess—1 anna 6 pics. Eiucation cess—2 pics. Davastanam mahamai—1 anna. Kodikkasiam mahamai—4 pics. Arantangi taluk. Ammani system. The following levies for every 10 kalams of udavaram, i.e., paddy available for division. Chattram Sabapatti 4 1 tank repairs and temple repairs. Betelleaves 0 3 Kanganam 2 0 Pillayar 0 3 Kavirayan 0 1 Kudikkanam 1 0 Pidari 0 1 Kadukkaval 0 1 These levies are collected from the ryots over and above the one-half due to the zamindar under the terms of the tenure.	Besides some minor tanks, the estate owns one big irrigation tank in Pattukottai taluk and four irrigation tanks in Arantangitaluk. These tanks are maintained from the estate funds. Information regarding the amount spent on their maintenance during the last three years is not readily available. The tanks are reported to be in working order. No assignment of tank-beds has been made for cultivation.	Nii			10 annas an acre.	Unreserved area, 167-20 acres in Pappanad. No income as no fees are charged.	Twenty-six acres pannai land. This extent is under hone-gram cultivation from a long time.	Yes, in 1930-31. Record of righta register has been prepared by Government.	In respect of demand, collection, from each villago, separate statement is appended.
	St			11	1	14	·_ 41			

Statement B showing the demand, collection and balance of cash rent in the estate.

Number and name of village.			Demand.		Collection	n.	Remarks.
1 Nemmeli Thippiakudi 2 Vellore 3 Sholagankudikkadu 4 Avadainallavijayapuram 5 Vedavijayapuram 6 Kelamangalam 7 Chidambarapuram 8 Vedanayakipuram	•••	:: ::;} :::	Demand. RS. A. 2,610 3 3,743 6 2,386 13 3,374 15 2,416 8 248 1 66 12 402 12	P. 9 10 7 2 4 6 8	RS. A. 834 12 1,167 7 780 11 1,313 14	P. 5 7 8 1 7 1 1 1 7 3 2 0.	Remark. There are arrears of previous faslis from 1342 to the extent of Rs. 85,238. Previous fasli arrears were collected in fasli 1346. The amount collected for fasli 1346 is Rs. 7,567-7-0.
9 Yoganayakipuram 10 Therkukottai	• •	• •	997 0		254 6	5	
11 Sankaranarkudikkadu 12 Vadakkukottai	••	••	1,511 14 1,405 1	6 7	464 6 280 8	9	
13 Tiruvallur 14 Poyyindankodikkadu	••		1,944 1 1,832 2	11	480 13 221 18	5 4	
15 Pinnayur	Total	••	4,235 15 27,175 15	4 1	7.567 7	<u> </u>	

Sunnud-i-Milkeut Istimrar, or deed of permanent property, granted by the Right Honourable the Governor in Council of Fort St. George on behalf of the Right Honourable the Secretary of State for India in Council to Ramalinga Vijaya Thevar, Zamindar of Pappanadu.

Whereas for a long series of years your Estate of Pappanadu consisting of the villages hereinafter named, has been held on a terminable tenure by yourself and your predecessors, and whereas the Government have now determined to confer on you a permanent property in it, it is hereby declared that the assessment of your estate has been fixed from the commencement of fasli 1281 at the annual sum of Rs. 4,316-6-6 which said sum of Rs. 4,316-6-6 shall be, and is hereby accordingly declared by this sannad to be the permanent annual jumma of your estate, payable in the current coin of the realm, in fixed monthly instalments, agreeably to the separate kistbandi signed by you.

- 2. This permanent assessment of the land tax on your estate is exclusive of the revenue derived from the manufacture and sale of salt and saltpetre; exclusive of the Sayer, or duties of every description, whether by sea or land, the entire administration of which the Government reserves to itself; exclusive of the abkari or tax on the sale of spirituous liquors and intoxicating drugs; exclusive of the excise which is or may be levied on commodities or articles of consumption; exclusive of all taxes, personal and professional, as well as of those from markets, fairs, and bazaars; exclusive of lakheraj lands (lands exempt from the payment of public revenue) and of all other alienated lands paying a small quit-rent (which quit-rent, unchangeable by you, is included in the assets of your estate); and exclusive of all lands and rooscoms heretofore appropriated to the support of village and Police establishments. The Government reserves to itself the entire exercise of its description in continuing or abolishing, temporarily or permanently, the articles of revenue included, according to the custom and practice of the country under the several heads above stated.
- 3. You shall regularly pay in all seasons the amount of the permanent assessment above fixed; the remissions which may have occasionally been granted according to the custom of the country on account of drought, inundation, or other calamity of the season, shall now cease and never be revived, and if you should fail to discharge your engagements, your estate and your personal property shall be answerable for the consequence of such failure.
- 4. In the event of your failure, and as often as you shall fail to pay the amount of your permanent assessment according to the monthly instalments set forth in your kist-bandi hereinbefore referred to, all arrears of revenue due by you shall be recoverable under and in the manner provided for the recovery of arrears of revenue due by defaulters not holding a Sunnud-i-Milkeut Istimrar or other similar instrument, by Madras Act Number Two of 1864, entitled an Act to consolidate the Laws for the recovery of arrears of revenue in the Madras Presidency or by any law which may be hereafter enacted for the same purpose.
- 5. You shall be at free liberty to transfer, without the previous consent of Government or of any other authority, to whomsoever you may think proper, either by sale, gift, or otherwise, your proprietary right in the whole or in any part of your estate; such transfers of your land shall be valid and recognized by the courts and officers of Government, provided they shall not be repugnant to the Muhammadan or the Hindu laws, or to the regulations of the British Government; but unless such sale, gift, or transfer shall have been regularly registered at the office of the Collector and unless the public assessment shall have been previously determined and fixed on such separated portions of your estate by the Collector, such sale, gift, or transfer shall be of no legal force or effect, nor shall such transactions exonerate you from the payment of any part of the public land tax assessed on your entire estate previously to such transfer, but your whole estate shall continue to be answerable for the total land tax, in the same manner as if no such transaction had occurred.
- 6. In the event of the sale of any part of your estate for the liquidation of arrears of the assessment, or in satisfaction of the decree of a Court of Judicature, or in the event of the transfer of any part of your estate by gift, sale, or otherwise, you shall furnish the Collector with true and correct accounts of your entire estate and of the portion of your estate to be so separated for a period not less than the three years preceding such sale or transfer, in order that the due proportion of the public revenue may be fixed

thereon. The assessment to be settled on the separated parts of your lands shall always bear the same proportion to the actual produce of the separated portion as the total permanent jumma on your estate bears to the actual produce of the whole estate; so that, if the accounts to be furnished by you should be correct, no partial assessment can happen, nor any increase of the fixed jumma be ever made under whatever changes or improvements your interests or your pleasure may lead you to introduce into the estate.

- . In order that you may at all times be enabled to comply with the conditions of the 6th Article of this Sanad, by which you are bound to furnish true and correct accounts of your estate when required by the Collector, you shall support the regular and established number of karnams in the several villages of your estate. The karnams shall be appointed from time to time by you, and shall obey all regular orders issued by your authority, but they shall not be liable to be removed from their offices, except by the sentence of a Court of Judicature, or the order of an officer of Government, as may be determined by law. In the event of your having, or of your underfarmers, tenants, or ryots having cause of complaint against the karnam of any village for a breach of duty, you shall be at liberty to institute, at your own peril, a suit in any court of competent jurisdiction for the purpose of bringing such karnam to trial and punishment, but in the event of your dispossessing a karnam of his office without such previous regular process, or without the order of a competent officer of Government, you shall be liable to make such satisfaction for the injury as any Court of competent jurisdiction may decree. Where a karnam may be dismissed from his office by the sentence of a Court of Judicature, or the order of an officer of Government, you shall, in the first instance, select a successor from the family of the last incumbent, provided any member of that family shall be capable of the duty of karnam; but if no member of it shall be capable of discharging that duty, you shall exercise your discretion in the appointment of a proper person. The name of the person appointed to succeed shall be reported to the Collector.
- 8. You shall aid and assist the officers of Government in apprehending and securing offenders of all descriptions; and you shall inquire and give notice to the magistrates of all robbers or disturbers of the public peace who may be found or who may seek refuge in your estate.
- 9. You shall enter into engagements with your ryots for a rent either in money or in kind, and shall, within a reasonable time, grant to each ryot a patta or cowle, clearly defining the amount to be paid by him, and explaining every condition of the engagement, and you shall grant, or cause to be granted regular receipts to the ryots for all discharges in money or in kind made by them to you or for your account. If after the expiration of a reasonable period of time from the execution of your Cabooleat, you shall neglect or shall refuse to comply with the demand of your underfarmers or ryots for the pattas and receipts above mentioned, you shall be liable to be sued in any Court of competent jurisdiction, and you shall also be liable to such damages as may be decreed by such court to the complainant.
- 10. Continuing to conform to the above stipulations to render allegiance to the British Government, and to obey all the laws and regulations which are now or may be hereafter in force in British India, you are hereby authorized and empowered to hold in perpetuity to your heirs, successors, and assigns at the permanent assessment hereinnamed the Estate of Pappanadu.
 - 11. List of villages composing the Estate of Pappanadu:-

19 Thedakki. 20 Nattarpatti. 1 Vellur. Poyundankudikkadu,
 Vedavijayapuram.
 Vadakkukkottai. 21 Royanvayal. 22 Thiruvangur. 23 Mavadai. 5 Nemmelitippiakkudi. 24 Yekaperumalur.25 Subramaniapuram.26 Bramanavayal. Tirunallur. 7 Sankarnaderkudikkadu. 8 Avidainallavijayapuram. 9 Chidambarapuram. 27 Muthuvijayapuram. 10 Yoganayakipuram. 11 Vedanayakipuram. 28 Aiyasamayangar. 29 Appuvaiyangar. 30 Kanjannamandapam. 12 Kilamangalam. 31 Saminadagurukkal.32 Punaiyangundu.33 Venkatanaranappaiyan. 13 Therkukkotai 14 Sholegankudikkadu. 15 Pinnavur. 16 Yekiniyayal. 17 Talanendal. 34 Venkatasubbayan. 35 Tillainayakipuram. 36 Kasturirangapuram. 18 Kuganur.

Given in Fort St. George, this Twenty-fifth day of July 1871 by the Right Honourable the Governor in Council on behalf of the Right Honourable the Secretary of State for India in Council.

Kadambur Estate.

Kadambur estate is a very small one and it is almost entirely dry. The entire rent of the estate is paid only in cash. Rent in kind is not in force in this estate. This money rent system is in vogue for a very long time past and is reported to be in force for over 150 years and that the rates of rent were not in any way altered ever since they were fixed. The rent is fixed according to the classification of the soil. Cropwar assessment is not prevalent in this estate. The rates of rent prevailing in the several villages of the estate with reference to the quality of the soil and facilities for irrigation are furnished below:—

									ate per	acre	١,	_
								Re. A.	P.	Rs.	۸.	P.
Wet rainfed—ranges fro	m,							4 13	8 to	9	5	4
Garden lands "			• •	• •	••	• •		1 8	0 to	14	1	0
Dry karisal pottal		••	••			• •		0 13	0 to	1	0	9
Do. second sort								0 9	4 to	0	13	0
Do. Veppal		••					• •	0 11	3 to	2	5	4
Do. second sort								1 0	9 to	1	8	5
Dry seval			••	• •				0,4	8 to	1	0	9

The rates of rent are not uniform throughout the estate. Rates appear to have been fixed with reference to each village. Different rates are charged in different villages for the same taram, e.g., karisal—veppal is charged at Re. 1-2-8 in some villages at Re. 1-4-6 in some villages, at Re. 1-6-5 in one village and at Rs. 2-5-4 in another village.

A statement showing the different rates of rent in the several villages of the estate is submitted herewith.

- 2. Besides the cesses levied under the Local Boards Act, the following customary levies are made and collected ever since the origin of the estate.
 - (a) Nadir (தைர்வரி) at As. 3-4 per kottah (1.68 acres) of land on all garden lands in the estate,
 - (b) Neeranikkam (நீராணிக்கம்) at As. 4-2 per kottah in only one case in Pachavettu village.
 - (c) Seetuvari (Figain) at As. 3-4 a patta on 9 pattas and at As. 1-8 a patta on 12 pattas in Perungarunaipattavirthi which forms part of Kattukuttagai Venkataramasamudram village.
- 3. The following is the list of tanks in the estate. They are all rainfed. There are no other irrigation sources in this estate except these tanks:—
 - 1 Anaikulpanjankulam
 2 Padakandakulam
 3 Nochikulam
 4 Udayarkulam
 5 Puliankulam
 - 6 Vagaikulam in Sivagnanapuram village.
 - 7 Talavachikulam in Chidambarapuram village.
 - 8 Manjakulam in Kadambur village.
 - 9 Puliankulam In Kappulingampatti village.
 - 10 Kanakkankulam
 - 11 Perumalperikulam

in Tirumalapuram village.

Nos. 1 to 6 are under kattukuthagai (fixed favourable rent) tenure. The entire tanks including their tank beds and the ayacuts belong to the kattukuttagaidars. The estate is not bound to execute any repairs to them. They are however maintained by the kattukuttagaidars in good condition.

Nos. 7 and 8 were granted by the original zamindar Chocka Thalaivar for the maintenance of his brothers on a favourable rent long before the introduction of the Impartible Estate Act. It is the lookout of the grantees to keep the tanks in good order. They are now in tolerably good condition.

No. 9 is owned entirely by one individual and he keeps the tank in good order. Nosum was spent from estate funds towards the repairs of irrigation sources Nos. 1 to 9. Breach closing .. 1)o.

8 0

1,399 3 1

Nos. 10 and 11 are the pannai tanks of the estate. The following repairs were executed to these tanks since 1908:-

Kanakkankulam tank.

				R.e.
• •	 	 1915	 	561
	 	 1917	 	234

Repairs to sluices			• •			• •	1915			561	6	7
General repairs	• •		• •		• •	• •	1917			234	2	0
Well works					• •	• •	1930			1,000	0	0
Closing breaches		• •	• •				1934	• •		6	2	0 .
Repairs to sluices	• •	• •	• •	• •		• •	1937	••		76	0	0
										1,877	10	7
			Pe	rumal ₁	peri tan	k.						
Repairs to sluices							1916			5	4	0
General repairs							1917			406	2	6
Do			٠.				1918			113	8	7
Repairs to the well	• •		• •				1930			854	Õ	Ò
Bréach closing							1934		•	12	12	Ō

The tank bed lands in any of these tanks have not so far been assigned for culti-

4. An extent of 19.28 acres of dry and 0.81 of an acre of garden were assigned on patta since 1908. They are charged at the rates of similar lands in the vicinity.

							Dry. ACS.		Garden. ≜CS.
Ch dambarapuram							6.50		••
Sankaraperi						٠.	4.55	•	
Chockalingapuram	• •	• •				٠.	3.64		
Sivagnanapuram	• •	• •	• •	• •	• •		4.28		0.81
							19.28		0.81

- 5. The estate is under the Court of Wards management since 1908 with the exception of four years from 1923 to 1927. All the accounts prescribed for Government villages are maintained in this estate. Jamabandi of this estate is being conducted annually under the orders of the Collector.
 - 6. The demand and collection from each village in the estate are shown below:—

			_		
				Faal	i 1346.
				Demand.	Collection excluding excess collection.
				138. A. P.	Ba. A. P.
adambur				63 5 4	63 5 4
achavettu				383 9 9	383 9 9
hangammalpuram				318 12 10	318 12 10
hidambarapuram				1,855 4 8	1,655 4 8
ankaraperi				2,184 13 6	2,164 13 6
enkataramasamudram	ı			657 9 1	657 9 1
lummalaipatti				831 11 4	831 11 4
ttudanpatti				1,061 8 7	1,061 8 7
uppanapurain				913 8 5	913 8 5
hokkalingapur a m				1,229 5 11	1,229 5 11
irumalapuram				1,230 0 3	1,230 0 3
appulingampatti				1,375 7 11	1,375 7 11
ivagnanapuram	• • • •	• •		1,845 1 9	1,845 1 9
_				13,730 3 4	
••				13,730 3 4	

- 7. Almost the entire area of patta lands is cultivated by the pattadars themselves. Subletting is very rare except in the case of absentee pattadars who are very few in number not above 5 per cent. They sublet their lands at the rate of Rs. 4 to 10 per acre of dry land and at Rs. 10 to 50 per acre for lands having facilities of well irrigation.
- 8. There are no mokhasas, inam, agraharam and shrotriyam village within the estate. But one village (Venkataramasamudram village) with an area of 1,852 acres of dry, garden and wet was granted on kattukuttagai tenure with a fixed favourable rent by the original zamindar Chokka Talaivar. The kattukuttagaidars pay annually Rs. 293-2-3 as kattukuttagai rent to the estate excluding the cesses under the Local Boards Act. The kattukuttagaidars collect cash rent from their tenants at the rates prevalent in the estate villages.
 - 9. There are no forests either reserved or unreserved in the estate.

10. There are 130.71 acres of dry and 41.44 acres of wet (pannai) lands in the estate. Of these 6.31 acres of dry form "elappannai lands" and they were purchased by the estate in revenue sale for arrears of rent. The 41.44 acres of wet are under Kanakkankulam and Perumalperi tanks and they were purchased by the original zamindar Chokka Talaivar from the kattukuttagaidars of Venkataramasamudram village. The Perumalperi tank and its ayacut were purchased on 17th August 1865, and the Kanakkankulam and its ayacut, some time before 18th November 1864. The exact date of its purchase is not definitely ascertainable. The rest of the lands are classified as "pannai" for a very long time. It is reported they are so classified since the zamindar cultivated them now and then.

11. This is an unsurveyed estate.

Authenticated copy of the sannad is submitted herewith.

Copy of Istimrar Sannad granted to the Zamindar of Kadambur in fasli 1212.

Sannad-i-Milkeud Istimrar or deed of property granted by the Right Honourable Edward Lord Clive Baron Clive of Wales in the country of Salop and Baron Dlasy of the Kingdom of Ireland, Governor in Command of Fort St. George, on the part of the Honourable United Company of merchants of England trading to the East Indies. to Tadiya Talaivar, Zamindar of Kadambur.

It is known to the zamindars, talukdars, mirasidars, ryots and all cultivators of land in the territories subject to the Government of Fort St. George, that from the earliest until the present period of time, the public assessment of the land revenue have never been fixed, but that according to the established practice of Asiatic Governments, the assessment of the land revenue has fluctuated without any fixed principles for the determination of the amounts and without any security to the zamindars, or other persons for the continuance of a moderate land tax. On the contrary frequent enquiries have been instituted by the ruling power, whether Hindu or Muhammadan, for the purpose of augmenting the assessment of the land revenue, and has been customary to regulate each augmentation by the enquiries and opinions of the local officers, appointed by the ruling power, for the time being. In that statement of an increased revenue on such foundations it has been usual for the Government to deprive the zamindars and to appoint persons on its own account to the management of the zamindaris, and thereby reserving to the ruling power the implied right and the actual exercise of the proprietary possession of all lands whatever. It is obvious that such a mode of administration must be injurious to the prosperity of the country by obstructing the progress of agriculture, popularity and wealth and destructive to the comfort of individual persons by diminishing the security of personal freedom and of private property.

The British Government impressed with a deep sense of the injuries arising to the State and to its subjects from the operation of such principles has resolved to remove from its administration so fruitful a source of uncertainty and disquietitude, to grant to zamindars and other landholders, their heirs, and successors, a permanent property in their land in all time to come, to fix for ever a moderate assessment of public revenue on such lands which shall never be liable to change under any circumstances, to institute courts of judicature for the protection of these valuable rights and to secure to every description of its native subjects under the operation of fixed and defined laws, the free exercise of the religious institutions, and domestic usages of their ancestors.

In conformity to these principles the assessment of your zamindari has been fixed from the commencement of fasli 1212 at the annual sum of Star Pagodas (1,100), one thousand and one hundred, which said sum of Star Pagodas (1,100), one thousand and one hundred, shall be fixed and is hereby accordingly declared by this sannad to be the permanent annual jamma of your zamindari payable in the current coin of the province in fixed monthly instalments agreeably to the separate kistbandi signed by you.

The permanent assessment of the land tax on your zamindari is exclusive of the revenue derived from the manufacture and sale of salt and saltpetres, exclusive of the saver duties of every description whether by sea or land, the entire administration of which the Government reserves to itself exclusive of the abkari or tax on the sale of spirituous liquors and intoxicating drugs exclusive of its excise which is or may be levied on commodities or articles of consumption, exclusive of all cases, personal and professional, as well as of those from markets, fairs and bazaars, exclusive of lakheraja lands (lands exempt from the payment of public revenues) and at all other alienated lands paying a small quit-rent (which quit-rent unchangeable by you is included in the assets of your zamindari) and exclusive of all lands and heretofore appropriated to the support of Police establishment. The Government reserves to itself the entire exercise

of its discretion in continuing or abolishing temporarily or permanently the articles of revenue included according to the custom and practice of the country under the several heads above stated.

You shall regularly pay in all seasons the amount of the permanent assessment above fixed. The remissions which have occasionally been granted according to the custom of the country on account of draught, inundation or other calamity of the season shall now cease, and never be revived and if (which God forbid) you should fail to discharge your engagements, your zamindari and your personal property shall be answerable for the consequence of such failure.

In this event your personal property will be liable to attachment in the first instance and your lands will ultimately be liable to be sold and transferred from you for ever, for the payment of the public revenue. But under the moderate terms of the assessment on your zamindari, this event can never happen except in consequence of your own default, for the Court of Judicature will protect you against such an injury, unless warranted by your failure.

You shall be at free liberty to transfer, without the previous consent of Government, or of any other authority to whatever you may think proper either by sale, gift, or otherwise your property right in the whole or in any part of your zamindari, such transfer of your land shall be valid, and recognized by the Courts and officers of Government provided they shall not be repugnant to the Muhammadan or the Hindu law or to the regulations of the British Government but unless such sale, gift or transfer shall have been regularly registered at the office of the Collector, and unless the public assessment shall have been previously determined and fixed on such separate portions, of your estate by the Collector, such sale, gift or transfer shall be of no legal force or effect, nor shall such transaction exonerate you from the payment of any part of the public land tax assessed on your entire zamindari previously to such transfer, but your whole zamindari shall continue to be answerable for the total land tax in the same manner, as if no such transaction has occurred.

In the event of the sale of any part of your zamindari for the liquidation of arrears of the assessment or in satisfaction of the decree of a Court of Judicature or in the event of the transfer of any part of your zamindari by gift, sale, or otherwise, you shall furnish the Collector with true and correct accounts of your entire zamindari and of the portion of your zamindari to be so separated for a period not less than the three years preceding such sale or transfer, in order that the due proportion of the public revenue may be fixed thereon. The assessment to be settled on the separated parts of your lands shall always bear the same proportion to the actual produce of the separated portion, as the total permanent jamman on your zamindari bears to the actual produce of the zamindari so that if the accounts to be furnished by you should be correct, no partial assessment can happen, nor any increase of the fixed jamman be ever made, under whatever changes or improvements, your interests or your pleasure, may lead you to introduce into the zamindari.

Although you shall have free right and liberty to transfer by sale, gift, or otherwise, any part of your zamindari nor repugnant to the Regulations of Government, yet it shall not be competent for you, nor for any zamindar to form any part of your lands to separate estate paying its jamman directly to Government unless the public assessment on such separate estate shall amount to the annual sum of five hundred Star Pagodas (500) and upwards.

In order that you may at all times be enabled to comply with the conditions of thearticles of this sannad, by which you are bound to furnish true and correct accounts of your zamindari when required by the Collector, you shall support the regular and established number of karnams in the several villages of your zamindari. The karnams shall beappointed from time to time by you, and shall obey all regular orders issued by your authority, but they shall not be liable to be removed from their offices, except by thesentence of Court of Judicature. In the event of your having, or of your underfarmers, tenants, or ryots, having cause of complaint against the karnam of any village for a breach of duty, you shall be at liberty to institute at your own peril a suit in the adalat of the zila for the purpose of bringing such karnam to trial and punishment, but in the event of your dispossessing a karnam of his office without such previous regular process, you shall be liable to make such satisfaction for the injury as the adalat of the zila may decree. Where a karnam may be dismissed from his office by the sentence of a Court of Judicature, you shall in the first instance select a successor from the family of the last incumbent, provided any member of that family shall be capable of the duty of karnam, but if no member of it shall be capable of discharging that duty, you shall exercise your discretion in the appointment of a proper person. The name of the person appointed to succeed shall be reported to the Collector.

The Government having charged itself with the maintenance of the Police of the country will defray the entire expense of that establishment you shall nevertheless aid and assist its officers in apprehending and securing offenders of all description, and you shall enquire and give notice to the magistrates of all robbers or disturbers of the public peace who may be found or who may seek refuge in your zamindari.

You shall enter into engagements with your ryots either for a rent in money or in kind, and shall within a reasonable time grant to each ryot a patta or cowle clearly defining the amount to be paid by him and explaining every condition of the engagement and you shall grant, or cause to be granted regular receipt to the ryots for all discharges in money or in kind made by them to you, or for your account. If after the expiration of a reasonable period of time from the execution of your cabooliat you shall neglect or shall refuse to comply with the demand of your underfarmers or ryots for the pattas and receipts above mentioned you shall be liable to be sued in the adalat of the zila and you shall also be liable to such damages as may be decreed by the adalat to the complainant.

The foregoing conditions contain in abstract of the obligations and duties which you shall incur and of the rights which you have acquired under the new constitution enacted for the security, protection and prosperity of the subjects of the British Government. But for the enlargement of the condition of that institution and for the improvement of the condition of the people, the Governor in Council will continue from time to time to enact such regulations, as experience may suggest, or the progress of human affairs render necessary. Such regulations will be administered by independent Judges in constituted Courts of Judicature governing their decisions by the laws only. The decrees of those courts will be founded in the regulations of Government printed, published and translated for the information and security of its subjects, and on the institutes of the Hindu or Muhammadan laws, which are also open to the enquiry of all persons, the proceedings of the adalat will be held in open courts accessible to persons of every description, all parties will be at liberty to attend to their own interest by their presence in the courts during such proceedings, or to employ their vakils with such instructions regarding the mode of prosecution or defence as may appear to be most eligible to themselves the sentences of the courts will be pronounced in the same public manner, and executed by civil authority without the interposition of military force, the Collectors and other public servants of the Government will be compelled to the appeal to the Courts of Judicature for the adjudication of all cases, in which by virtue of their offices they may be parties and finally the greatest practicable degree of security has been extended to the native subjects of the British Government by the establishment of a gradation of appeals from the zila courts to the Provincial court, and from the Provincial court to the court of Suddar Adalat at the Presidency and in the last resort from the court of Suddar Adalat to the Governor-General in Council in Bengal.

Being therefore sensible of the benefits conferred on you by these institutions and confident of enjoying the fruits of your industry, you shall be punctual in your engagements with Government. You shall conduct yourself with good faith towards your ryots whose prosperity is inseparably connected with your own, you shall treat them with tenderness, encourage them to improve and extend the cultivation of the land, and lay the foundation of your own happiness in the permanent property of your zamindari.

Continuing to perform the above stipulations and to perform the duties of allegiance to the British Government, its laws and regulations, you are hereby authorized and empowered to hold in perpetuity to your heirs, successors and assignees, at the permanent assessment hereinnamed the zamindari of Kadambur.

Given in Fort St. George, this twenty-second day of April 1803 by and in the name of Right Honourable the Governor in Council.

Entered in the Secretary's office.

(By order of the Right Honourable the Governor in Council)

EDU. C. GREENSWAY, Secretary to Government.

(True copy)

Ramnad Estate.

I. REVENUE SYSTEM OF THE ESTATE.

- 1. Categories of the demand under land revenue.—Land revenue derived from Amani villages falls under one or other of the following categories:—
 - (a) Varam, (b) sarasari, (c) tirwa, (d) cesses and (e) miscellaneous.
- (a) Varam.—Varam is the mode of assessment to land revenue in kind whereby the produce is divided at the time of harvest between the ryot and the proprietor in accordance with a settled customary system of sharing.
- (b) Sarasari.—This is a mode of assessment which differs from varam and tirwa in that the assessment is made in money rates and not in kind; and differs from tirwa and is closely allied to varam in that the rate of assessment is not any particular established figure, but calculated afresh for each fashi with reference to the actual results of the application of varam mode of assessment in the village in that fashi.
- (c) Tirwa.—This category represents the assessment arrived at by the application of established rates expressed in money. Such rates apply (a) to every land in a holding either (i) for cultivation of any class of crop generally or (ii) specifically for cultivation of particular crop on the land, (b) to all fruit-bearing trees on such lands and (c) to certain specified garden crops.
 - (d) Cesses.—Are determined by the statutory law relating to levy of cesses.
- 2. Assessment regions.—The estate was subdivided into seventeen taluks in former times as shown below and assessment fixed:—

1 Ramnad. 10 Salaigramam. 2 Keelakad. 11 Rajasingamangalam. 3 Sikkal. 12 Arunoothimangalam. 4 Mudukulattur. 13 Kuthagainadu. 14 Orur. 5 Pappankulam. 6 Kamuthi. 15 Kottaipatnam. 16 Hanumanthakudi. 7 Abiramam. 8 Vendoni. 17 Pallimadam. 9 Kamankottai.

These 17 taluks have long since been abandoned as administrative units. In the year 1873 when the estate came under wardship, the 17 taluks were grouped into six. Now there are 11 taluks. It is therefore necessary to know to which old taluk each village belonged in order authoritatively to pronounce on the correctness of any rate of assessment.

- 3. Description of land according to mode of assessment.—Whether any given land is assessable to tirwa alone, or tirwa in combination with varam or tirwa in combination with sarasari depends on the description of such land as wet (nanja), dry-wet (nanja-tharampunja) or dry (punja).
- 4. Units of measurement of land—(i) Kalavirayadi.—The extents of all wet land and dry-wet lands throughout the estate are recorded in kalavirayadis. A kalavirayadi 118g cents. One kalavirayadi—14 marakalvirayadis. The accounts exhibits extents in integral multiples of an eighth part of a marakalvirayadi, fractions of such eighth part being ordinarily ignored. This eighth part of a marakalvirayadi, one hundred and twelfth part of a kalavirayadi is called the nanjakuli. It is a square each of whose sides is 21 7/16th feet. This is the unit of lineal measurement of all nanja lands in the estate. A rod equal to one-half of this unit length is used by all karnams for nanja land measurement.
- (ii) In all assessment regions of the estate except region No. 17, dry lands are measured in terms of kurukkams. One kurukkam 90 cents. It is a square each of whose sides is 72 carpenter's cubits or 198 feet. The standard sub-units in vogue are magani kurukkam—1/16th of a kurukkam and kalmagani kurukkam 1/64th of a kurukkam. Karnams measure the dry lands with a rod 12 3/8th feet long.
- (iii) The unit of measurement of dry lands in region No. 17 is the "kuli" (sometimes called the big kuli or the pallimadam kuli). One kuli—7 acres 65 5/8th cents. Standard sub-units are the 1/16th and 1/64th parts, maganikuli and kalmagani kuli, respectively.
- (iv) For dry lands throughout the regions Nos. 1 to 16, there exists a concurrent system of measurement of dry lands in terms of a smaller unit called the kuli (sometimes called the small kuli). This is used for measurement of extents under special crops which are assessed specifically to established rates varying with the crop instead of with the land. This unit is 1/594th part of a kurukkam.

- 5. Currency.—(i) The established rate of tirwa in region Nos. 1 to 16 are all expressed in terms of the sulipanam and suli pon. One sulipanam = 2 annas 8/23 and one suli pon = 10 sulipanams.
- (ii) The established rates of tirwa in region No. 17 are all expressed in terms of the kalipanam and kalipon. One kalipanam=As. 3-4 8/11 and one kalipon=10 kalipanams.
- 6. Description—Classification and tirwa rates.—(i) Wet or nanja lands are those in respect of which a prescriptive right exists for using water from the irrigation source maintained by the proprietor.
- (ii) There is no classification of wet lands according to variations in the nature of soil.
- (iii) Prevailing rates.—In region 17 the rate of tirwa is uniform. It is 3 9/32 kalipanams per kalavirayadi which is equal to 11-2 per kalavirayadi. In regions Nos. 1 to 16, the standard rate is 5 sulipanams per kalavirayadi = As. 10-2 per kalavirayadi. [There are however exceptions: (i) 4 panams prevailing in certain villages of regions Nos. 1 and 4, (ii) 3 panams in certain villages or Nainarkoil devasthanam; and (iii) in certain villages lying in the extreme north of the estate, assessment is expressed in terms of a unit of extent equal to 2 kalavirayadis and 4 marakals which works out to 6 9/16 panams per kalavirayadi.]
- 7. Remission of tirwa and charge for waste.—(It is the duty of the ryot to cultivate wet land in his holding without allowing it to lie waste. Should the land be allowed to lie waste on account of the default of the ryot, sarasari in addition to the tirwa is leviable.) Where the land is left waste for reasons beyond the ryots' control having regard to the state of the repairs of the tank and the character of supply received during the season, the ryot is entitled by custom of the estate, to remission of tirwa. (This is the legal position. In actual practice, the irrigation sources were in such notorious state of disrepair and the proprietor so notoriously failed to recover his dues for cultivated wet lands that no attempt had been made to enforce the responsibility of the ryot to cultivate wet lands and enforce a charge for wilful non-cultivation.)
- 8. Charge for cultivation of paddy on wet lands.—Where nanja land is cultivated with paddy it is the duty of the ryot to harvest the land under supervision and pay tirwa as above and varam assessment as follows:—
 - Subject to exceptions, additions and qualifications noted below, varam is assessed in the estate at 48 per cent of the actual gross yield of the land. The gross yield is determined by actual harvesting under supervision, care being taken to prevent any clandestine removal of any portion of the produce at any time before or after cutting until complete measurement and division at the thrashing floor. Should there be any removal or concealment the quantity not brought to division (in petty cases) is estimated and added to the realized yield, for assessing varam. Should there be complete or substantial removal of the produce without the customary supervision of harvest and division, the yield is deemed to be as full as the fullest crop of paddy in the neighbourhood on similar land for that harvest and varam is assessable on such assumed yield. Should the crop be not brought to harvest but negligently or intentionally allowed to be destroyed, the ryot is bound to pay sarasari in place of varam.
 - (Exceptions).—(i) Varam is 50 per cent of the total yield in villages forming assessment regions Nos. 12, 13 and 14.
 - (ii) In Edayoor of Kannamkudi taluk varam is 53 11/45 per cent of the total yield. (iii) In Velimuthi village, the varam is 50 1/9 per cent of the total yield.
 - (Additions).—(i) In all villages of regions Nos. 1 to 16, a fee is levied called 'kanganam.' It is assessed at one marakal per stull harvested where the total yield from that stull is 5 kalams or over and 1/75th of the total yield, where it falls short of 5 kalams. This fee has been deemed to be part of the melvaram due to the proprietor; and calculated to cover a moiety of the cost of harvest supervision.
 - (ii) Certain small local cesses are collected from kudivaram for the benefit of specified local institutions or persons.
 - (a) In some villages of region No. 12, Rajasingamangalam taluk, 1/720th of the total yield is levied for Alagarkoil Tirukan Mahamai. This is for the benefit of a private person.
 - (b) In some villages of Gudalur division in region No. 12, 1/600th of the total yield is collected for "English Writer Mahamai." This is an obsolete purpose.
 - (c) In the villages forming regions Nos. 6 and 5 (of the old taluks of Kamuthi and Pappankulam), $2/5 \times 3/720$ of the yield is collected for "Tiruppani Mahamai." This is an obsolete purpose.
 - (d) Taika mahamai.—In the village of kamuthi, \(\frac{1}{4}\) measure of paddy is collected for every marakalvirayadi of land cultivated. This is for the benefit of a local mosque.

- (iii) Vamadai straw.—The ryot also delivers bundle of straw along with the melvaram paddy at the sekarampattarai. This prevails in all villages.
- Qualification—(i) Kalapitchai.—(Alms at the thrashing floor.) The rule is that varam should be assessed on the entire total yield, without any diminution. Actually, it has been usual to give handfuls of paddy known as 'kalapitchai' to the local place of worship and village servants. The invariable and most considerable beneficiary among those in receipt of kalapitchai is the measurer. The disbursement is entirely a matter of grace and is regulated by the common sense of the parties present at the thrashing floor and the discretion of the supervising official.
 - (ii) Rasiyadi paddy.—Originally arising out of a sentiment that the thrushing floor should not be swept by a broom in the process of measurement and separation of the proprietor's share, a practice has grown up for the ryot to expect and the supervising officer to allow a residum to be left on that part of the thrashing floor where paddy was kept heaped and divided. Where the paddy so left after division is approximately sufficient to cover (with one layer of grain) the actual area on which paddy had been heaped, it has been regarded as a tolerated laxity in the process of assessment and collection of varam not by itself amounting to fraudulent collusion between ryots and estate officials. (The practice has never had any avowal even on the footing of a concession allowed as a matter of grace.)
- 9. Failure of paddy crop raised on wet lands.—Where paddy had been grown on nanja lands and the crop has either withered or decayed for want of water or by flood before it sprouted ears of grain, it is called 'suddashavi.' Where the crop has withered or decayed for want of water or on account of flood after the sprouting of ears of grain it is called 'manipidshavi.' The custom of the estate in respect of such cases is as follows: The ryot should apply in writing to the Tahsildar of the estate specifying the land in his holding where suddashavi or manipidishavi has occurred and requesting an inspection of the crop. He should keep the straw uncut until inspection of the land is made and remove the straw only after such inspection has been made and it has been shown to the satisfaction of the estate authorities that suddashavi or manipidishavi has occurred and has not been due to the ryots' neglect and orders are issued for treatment of the cultivation as suddashavi or manipidishavi as the case may be. The treatment for purposes of charge is as follows:—
 - (a) In the case of suddashavi the tirwa is remitted and ex hypothesi there is no grain to be divided and hence assessment to varam is nil.
 - (b) In the case of manipidishavi the quantity of grain remaining on the land is estimated by the inspecting officer and the ryot should deliver the varam assessed on such estimate. Where this has been delivered or its value paid, tirwa is remitted. Otherwise tirwa is not remitted. The existence of grain on the land up to a limit not exceeding one marakal per marakalvirayadi is recognized as manipidishavi. Yields estimated to be above this limit are brought to harvest under supervision in the regular manner.
- 10. Pathadappu.—It is usual in the estate for the proprietor and the ryot to enter into a contractual arrangement called 'pathadappu' whereby the ryot agrees to pay rent at a fixed money rate for a defined period irrespective of the character of the cultivation and of whether the land was cultivated or not. Such contracts are embodied in registered kararnamas and the term varies from 5 to 10 faslis. During the currency of the pathadappu, the contract rate is levied in lieu of tirwa and varam if paddy is grown and tirwa and sarasari were any other crop is grown or the land is left waste.
- 11. Sarasari rate.—The data required for the determination of sarasari rate are as follows: (i) total extent of nanja land (expressed in kalavirayadi) cultivated with paddy and brought to division of harvest under a given irrigation source, (ii) the total quantity of paddy (expressed in kalams) ascertained to have been the gross yield on such lands; and derived therefrom the total quantity of assessed varam therein, (iii) the average price over a whole taluk of all the prevailing varieties of paddy during the twelve months preceding the month of settlement of the sarasari rate (expressed in rupees, annas and pies per kalam). The latter part of the second factor divided by the first gives the melvaram realizable from a kalavirayadi of land of average productivity under the given irrigation sources. The price realizable in money for such average melvaram is obtained on multiplying it by the third factor. This price is taken to be the sarasari rate per kalavirayadi under the irrigation source for that fasli. (Where the first and the second factors are simultaneously zero, the sarasari rate is not determinate, and in such a case the sarasari rate actually determined under any other comparable irrigation source in the taluk is adopted.)

- 12. Charge for cultivation of any crop other than paddy on nanja lands.—(i) "Full nanja sarasari" is charged at the calculated rate on the extent thus cultivated; and is payable in addition to tirwa except in cases of Pathadappu when the contract rate is charged in lieu of both tirwa and sarasari.
- (ii) Failure of crop.—No remission is allowed in respect of loss of any crop other than paddy even though such failure is due to causes beyond the control of the ryot.
- 13. Second crop.—A second crop raised on nanja lands is assessed to tirwa and varam or tirwa and sarasari as the case may be, exactly in the same manner and to the same extent as a first crop.
- 14. Trees—Tree waradittam.—According to Pradani Muthirulappa Pillai's settlement, the fruit-bearing trees paid rent in kind, the gross produce being divided between the landlord and the planters. The landlord got 50 per cent in southern division, 40 per cent in Rajasingamangalam and Arunuthmangalam and thirty-three and one-third (33½) in Hanumanthakudi Kuthaganadu, Orur and Kottaipattanam taluks. In 1823 this was changed by Head Tahsildar, Sri Narayana Rao, in charge of the estate then under the management of Government and tax was levied.

Every fruit-bearing tree standing on any land, wet, dry-wet, or dry in the holding of a ryot is liable to pay tirwa at the established rate of assessment of the kind of tree in question, from the fasli when it commences to bear fruit as long as it remains alive. This tirwa is in addition to the tirwa on the land and varam or sarasari as the case may be.

- 15. Dry-wet lands defined.—(i) Nanjatharampunja lands are lands which having been nanja at the time of the permanent settlement and having been separated from nanjas under the orders of the Collector, Mr. Blackburn, during 1835–36, on account of their unfavourable situation in level and or distance from distributaries and consequent inaccessibility to water according to the then condition of the irrigation sources; have not since been retransferred to nanja under the order of the proprietor or a court of law.
- (ii) Thidakal punja lands are lands in certain villages of region Nos. 3 and 4 which having been punjas at the time of the permanent settlement and having been lowered in level and ridged and made fit for nanja cultivation have in practice been allowed to take water from the irrigation source on a mode of assessment similar tonanjatharampunjas.
- (iii) Classification and tirwa.—As in the case of nanja lands, nanjatharampunja lands are generally not classified according to soil for purposes of assessment to tirwa. But the tirwa rates for nanjatharampunja lands in region No. 17 and thidakal punja lands are derived by conversion from punja rates which are themselves based on classification of soil. The prevalent rates per kalavirayadi are 8 panams in region No. 3, 9 panams in region No. 4, 9 3/16th panams in region No. 1, 10 panams in region No. 9 and 15 panams elsewhere generally. (Exceptions to the general rule are given below):—
 - (i) In region No. 17 the rate of assessment differs very widely with the classification of soil.
 - (ii) In certain villages of old Kamankottai taluk, 20 panams prevail, in addition to 10 panams rate.
 - (iii) In many villages in regions Nos. 12 to 16, the rate of assessment to tirwa of the same dry-wet land differs according to the particular variety of cropraised and is the same for the same crop over different villages.
- 16. Remission for waste and charge for waste—(i) Ordinary fallow.—According to the established custom of the estate, such extents of dry-wet and dry lands in the holding as are allowed to lie fallow in the ordinary course of husbandry in a reasonable rotation of cultivation with fallow is exempt from charge. The ryot is entitled to remission of tirwa on extents of such waste in holdings.
- (ii) Unfavourable seasons.—Dry-wet and dry lands which are left waste on account of any marked unfavourable character of the season are also exempt from charge.
- (iii) Neglect of cultivation and reservation for fuel, etc.—In the absence of any circumstances to the contrary, the occurrence of waste in holdings is ordinarily deemed to be due to either of the two foregoing reasons and remission of tirwa is ordinarily allowed. Where, however, there are reasons to believe that the land is continuously left waste on account of mere neglect or is reserved for purposes other than ordinary cultivation such as growth of fuel trees for instance, remission may be refused and the extents assessed to the tirwa due on the land. (Exception.—Where dry land is reserved for the growth of fuel trees in certain villages, there prevails a customary seigniorage fee on the quantity cut, and such fee is paid at the time of cutting. In such cases also the ryot is exempt from taram tirwa on the land, thus reserved for fuel.)

- 17. Charge for cultivation of ordinary dry crop on dry-wet lands without using water from an irrigation source.—Assessment to tirwa at the established rate for the land on the extent cultivated. Unlike wet lands there is no liability to pay sarasari in addition to tirwa.
- 18. Charge for cultivation of paddy on dry-wet lands.—When paddy has been raised on dry-wet lands, assessment has to be made to tirwa as well as varam as it would have been made if the land had been a wet land instead of a dry-wet land. For purposes of assessment it is immaterial whether water had been or had not been taken from an irrigation source for bringing the paddy crop to maturity.
- 19. Charge for cultivation of any crop other than paddy on dry-wet lands using water from the irrigation source.—Such cultivation is chargeable to nanja tirwa and nanja sarasari in the same manner as if the land had been wet land instead of a dry-wet land. The user of water is a necessary condition precedent to such levy.
- 20. Dry lands—Classification and assessment to tirwa—(i) Classes and sub-classes of soil.—All the dry lands, in the estate are completely classified. The main classes are six in number as follows:—
 - (1) Karisal, (2) vandal, (3) veppal, (4) pottal, (5) sevval, and (6) manal.

In a few instances, these are supplemented by sub-classes which are either a well marked special type one class, or a combination type of one of these classes merging into the other.

- (ii) Sorts of soil.—Ordinarily there appears to have been a sorting of each class of soil but this is now traceable not from any nomenclature indicating the principle under lying the sorting, but the existence of differences in the panam rate of assessment for the same class of soil in different villages belong to the same assessment region and in some cases in different lands of the same village.
- (iii) Basis of assessment.—The established teerva is the settled value in money of the average varam formerly realizable from land of a particular class-sort. In calculating the average varam, the yield of crops requiring a special type of cultivation (principally garden crops) was excluded from consideration. These crops are assessed at other rates of teerva which are specific averages of the varam realizable from such crops. Thus there is a taram teerva attaching to each class-sort of soil which is distinct from teerva attaching to certain specified crops individually.

(Exceptions to the rule regarding basis of assessment).—(a) The taram teerva appropriated to a given class-sort of soil in the same assessment region is found to be reduced in certain villages either because the villages owed service to the Raja, or to the temple or because the reduction had been granted in return for large scale reclamation of lands from waste.

- (b) In certain villages of region Nos. 3 and 4, the teerva has been worked out separately for each kind of even ordinary dry crop differently for the same soil, as a result of which no teerva can be regarded as attaching to the soil.
- (c) Kolamkorvai lands are lands lying on the foreshore of tanks and liable to systematic submersion and are recorded in the accounts as such independently of the class or sort of their soil and the teerva due on lands so registered is determined by the rule that it shall be the highest dry assessment in the village independently of the soil (class-sort).
- 21. Charge for cultivation of an ordinary dry crop on dry lands, without suing water from an irrigation source.—Such cultivation is assessed to teerva, at the established rate attached to the class and sort of soil.
- 22. Special crop cultivation on dry and dry-wet lands—Special crop defined.—Any crop which had been excluded from consideration for the purpose of evaluating the teerva equivalent of waram on any land in any village, is a special crop for that village. Crops which are designated nanja vanpayir and punja vanpayir as also paddy fall under this category throughout the estate. In those exceptional villages where different specific rates prevail for the same class and sort of soil for different kinds of ordinary dry crops, the higher valued ordinary crops are also to be deemed special crops.
- 23. Trees on holdings.—An established rate exists in every village of the estate which is the commuted value of the proprietor's share in kind of the produce from each fruit-bearing tree. Assessment is leviable at the established rate for every tree on a holding from the fash in which it commences to bear fruit for as long as the tree remains alive.

- 24. Charge for more than one-crop in the same fasti on dry-wet lands without using water from an irrigation source.—A second crop on dry or dry-wet land is assessed to teerva at one-half of the established rate for first-crop cultivation; provided that where two crops are chargeable to different rates of teerva by reason of one or both being a special crop, the aggregate charge for both crops is the higher rated assessment plus one half of the lower rated assessment irrespective of the order in which the two crops might have been cultivated. (Exceptions and explanations.)—(i) Region Nos. 14 and 15. The second crop is charged at the same rate of teerva as a first-crop, (ii) cotton and castor raised in one fasti and allowed to remain on the land during the following fasti are deemed to be chargeable as second crop in the following fasti. There is no established rule relating to charging of a third crop.
- 25. Irrigated crop on dry lands.—Where water has been taken from an irrigation source (whether directly from the tank, or from any distributary or supply channel appurtenant thereto, or from field to field of ayacut under the tank) for the purpose of irrigating any crop (paddy or other) on dry lands, such irrigated cultivation of dry land is assessable to teerva and sarasari in the same manner as if it had been nanja land raised with a crop other than paddy.
- 26. Varappukatti cultivation of dry lands.—Where a dry land in the holding of a ryot is situated on the foreshore of an irrigation source, the ryot is bound to permit the surface drainage on and through such land to flow into the irrigation source without interception or diversion. Where a ryot has erected ridges on such land and such ridges diminish the supply to which the tank is entitled, such land is assessable to teerva and sarasari.
- 27. Cesses on holdings.—The practice at present is that the cesses fixed by the Collector for every triennium for the whole estate villagewar is communicated to the karnams and they are asked to distribute half of the cesses fixed by the Collector among the several ryots according to the cultivated extent of each ryot.
 - 28. Lands which are not comprised in holdings are—
 - (a) Siruthettu lands;
 - (b) bought-in-land;
 - (c) estate wastes;
 - (d) natham and other house-sites;
 - (e) tank bund; and
 - (f) other porambokes.

(Siruthettu is the name by which the home-farm or 'private' land of the proprietor is known throughout the estate. 'Bought-in-lands' are lands the kudiwaram right in which having once vested with a ryot has been acquired by the proprietor whether in sale for arrears of revenue or otherwise.)

- 29. Svamibogam and charge for cultivation of Siruthettu, bought-in-lands and estate wastes.—Such lands are assessed to teerva, teerva and sarasari, teerva and varam as would have been assessed if the lands had been included in holdings and in addition thereto, a charge which may be either in money or in paddy called swamibogam is levied representing the rent payable to the proprietor as owner of the kudiwaram. Where cultivation is made with permission, swamibogam is any such figure as may be agreed upon. Unauthorized cultivation shall be assessed to swamibogam, in addition to teerva, sarasari or varam, in such figure as may be reasonable so that the aggregate charge may not exceed damages claimable by way of mesne profits.
- 30. Nazar.—It is the premium leviable for (a) permanent assignment of kudivaram right in the land, (b) grant of permission to convert agricultural land to non-agricultural uses with or-without rent reserved and (c) the grant of Pathadappu on favourable terms.
- 31. Tank-beds.—The exact limits of tank-beds are determined by the customary full tank level of the tanks. These limits are not distinguished from lands in holdings by boundary marks. A zone of permissive cultivation within the tank-bed, was once delimited and pegmarked under the orders of Mr. Boyle during the last Court of Wards Administration. The remainder of the tank-bed was a prohibited zone, described commonly by the ryots by the term "Molamal," signifying the limits fixed by pegs planted under the authority of Mr. Boyle's circular. The pattas in force have invariably stipulated that the inclusion therein of lands forming part of a "Kanmoi" or "Kal" for whatever reason made shall not, by reason of such inclusion confer upon the ryot any right in such land. The customary charge for cultivation of tank-bed is as follows:—
 - (i) In the case of permissive cultivation without ridges on the foreshore, teerva is leviable in the same manner as if such land had been Kolakkorvai lands.

- (ii) In the case of all cultivation without permission whether with or without ridges, the charge leviable is teerva and sarasari is leviable in the same manner as if such land had been nanja lands cultivated with a crop other than paddy.
- 32. Other porambokes.—These are lands in the village in which the village community possesses established rights of user for specific communal purposes such as carttracks, orranies (drinking water ponds), thrashing floor, burning and burial-ground and so on. Cultivation on such lands is prohibited. When cultivated the charge leviable for similar cultivation of holdings is made. Irrigation from coranies is prohibited. Unauthorized irrigation occurs in rare cases and in such cases it has been the practice to levy a charge, viz., teerva and sarasari, in the same manner as for irrigation from an irrigation source maintained by the proprietor. In some villages double the ordinary taram teerva is charged.
- 33. Nashti.—It is the term used in the estate for any sum collected as composition for an offence of mischief or criminal trespass or damages for an actionable wrong committed in relation to any land, tree or produce belonging to the estate or structure, embankment or other capital work on such land.

Point (2).

II. CLASSIFICATION OF LANDS.

The rules of varam and vari in force in the zamindari:—The lands of the estate were classed originally as nanja and punja, but Muthirulappa Pillai, the famous pradani referred to above, subdivided them into six classes according to the nature and circumstances of the lands. The nanja or irrigated lands were divided into the following three classes:—

- (i) Nanja proper consisting of lands usually cultivated with paddy and fit for paddy cultivation.
- (ii) Nanja vanpyre cultivated with special products, such as betel, vine, sugarcane, plantain, etc.
- (iii) Nanjatharampunja comprising such of the wet lands as are not fit for paddy cultivation for reasons such as the high position of the lands with reference to the water level of their respective tanks, and their consequent inaccessibility to water, etc., these lands being therefore cultivated with dry grains such as ragi, cholam, etc.

The punja (unirrigated) were classed as follows:—

- (iv) Punja proper consisting of lands cultivated with dry grains.
- (v) Punja vanpyre applicable to special products, such as chillies, brinjals, tobacco, saffron, sackravalli, or sweet potatoes, etc.
- (vi) The Kolamkorvai or land cultivated with paddy in the bed of tanks, just without the limits of the waterspread, the cultivation within the limits of waterspread being prohibited.

The system of rents by Muthirulappa Pillai.—It is stated, that during the Nawab's administration of the Ramnad country or just before Muthirulappa Pillai took up the management all the different description of lands of the estate and the fruit trees were paying rent in kind, and the latter continued the practice with certain modifications in regard to nanja, nanjatharampunja, and the fruit trees, throughout the estate and also punja of all the taluks excepting Pallimadam, Kamuthi, Abiramam, Arunuthimangalam, Hanumanthakudi, Kuthagainadu and Orur, where he tried money assessment, Muthirulappa charged rent on Kolamkorvai in kind in some taluks and in money in some others as shown in the waradittam and teervadittam accounts, printed in the appendix while he fixed a specific-tax in money on nanja vanpyre and punja vanpyre according to the nature of the products cultivated.

Najavaradittam or division system.—In regulating the rent on nanja lands, Muthirulappa has evidently taken into consideration the nature of the soil difficulty of cultivation labour of the cultivator, and other attending circumstances. For instance, the rent charged on the nanja lands in the village of Kombidamadurai in the Ramnad taluk is very low in comparison with the rent fixed on the similar class of land in other places. Kombidamadurai contained lands of very inferior quality, overgrown with jungle and hardly remunerative, unless enriched with manure at a considerable cost. Out of the gross produce of the land, a percentage deduction was made as common charges on account of the supply of seeds, cultivation expenses, the responsibility of the ryots to secure the landlord's share of produce till it is disposed of, fees to the village officers,

temples and posts, etc., and the remainder divided between the landlord and the tenant according to certain fixed data. Twenty per cent was deducted for common charges in all the taluks save Arunuthimangalam, Kuthagainadu, Orur and Kottaipattanam. In the former three of these taluks the allotment made for the purpose was ten per cent and in the taluk of Kottaipattanam a deduction of 4 kalams 11 marakkals and $5\frac{1}{2}$ measures was made for every 26 kalams of the gross produce.

There is likewise a difference in the data adopted for the division of the net produce between the landlord and the tenants. In the only village of Kobidamadurai referred to above, three-fourths of the net produce were allowed to the twenty and one-fourth fell to the landlord's share, while in all other places the division was in equal shares. Out of the kudiwaram or cultivator's share, the tenants contributed portion of the landlord's cost of the supervision of harvest at the rate of one marakkal per 5 kalams of gross produce and upwards, and the contribution varied with the harvest, if the yield of the land was less than 5 kalams. The contribution goes by the name of kanganam. Payments were also made by the tenants from kudivaram to the landlord for certain religious and charitable purposes such as repairs to the temples, support of poets, etc.

Of the quantity of paddy allotted for the common charges, three-fifths were allowed to the tenants for the cultivation expenses and in consideration of their responsibility to secure the landlord's share until demanded by him as stated above, and two-fifths added to the landlord's share for payment to the village officers, temples, etc. Besides this the landlord paid from his own share a certain quantity of paddy to the village officers according to fixed data, in lieu of their landed inams resumed.

In dealing with the nanja lands of the estate Muthirulappa has adopted eleven modes of settlement which are particularized in the dhittam accounts.

Nilavari and Vaikolvari.—In addition to the melwaram or landlord's share the nanja lands paid a rent in money called nilavari and voikkolvari, which was collected at four

	Namber.	Rate pe	r kalar	n of seed land. Suit fanams.			
					rs.	Δ.	P.
ĭ				4	0	8	4
ĪI				- 5	0	10	2
111				6-9/16	8	13	4
			Kali fa	nama.			
ΙV	••			3-9/32	. 0	11	2

"Nelapatti and Panappatti" 27/15 per cent on the net melwaram after deducting fees to the village officers.

different rates as shown in the margin in the whole estate, excepting the taluk of Kottaipattanam where the two cases were designated and paid in kind as shown in the margin. This tax was not paid for shavi or other unproductive land.

The second crop of nanja paid the rent as the first crop but no contribution is paid from the melwaram of the second crop to the Manipallars or village officers in lieu of the landed inam resumed. The punja crops raised on nanja lands were treated like nanja paddy crop in all respects.

Nanjatharam punja waradittam teervadittam, or system of division in kind and money assessment regarding nanjatharam punja.—There was no nanjatharam punja in the taluk of Kilakad and the lands of that class in Hanumanthakudi Kuthagainadu and Kottaipattanam taluks and a part of Arunoothimangalam taluk were settled in money, while those of the other taluks paid in kind. The records of the office hardly throw any light on the principle on which these different settlements were made. The old teervadittam account preserved in the office simply shows the number of rates at which the rent was paid in kind and money in several taluks, the former being thirteen and the latter six in number.

Punja waradittam and teervadittam.—The same teervadittam account also shows that the punja lands of the seven taluks namely Kamuthi Abiramam, Arunoothimangalam, Hanumanthakudi, Kithagainadi, Orur and Pallimadam and also of certain six villages in the Ramnad taluk paid the assessment in money, while those in other places paid it in kind. The rates at which the lands were settled in money are fifty-eight and those paid in kind six, the punja lands of Kottaipattanam taluk paying one-third of the gross produce.

Kolamkorvai waradittam and teervadittam.—The Kolamkorvai lands were also treated similarly. They paid in money only in the two taluks Hanumanthakudi and Kuthagainadu and in kind in all other taluks save Ramnad, Kilakad, Abiramam, Vendoni and Arunoothimangalam which do not appear to have contained lands of that class. The rates of money assessment are two and those paid in kind are five in number.

In addition to the rent in kind, the above three classes of lands paid nilavari and tahttaivari like nanja lands in recognition of the landlord's right in the soil.

(1) Nanjatharampunja.

(2) Punja. (3) Kolamkorvai.

The rates of these taxes are also shown in the appendix. In some villages these taxes and the proper rents were consolidated.

Nanja crop on punja lands.—It appears from the teervadittam account, referred to above, that the paddy crop raised on punja land unirrigated, paid full nanja rent in kind in Pallimadam and one-third of the same in Orur and Kottaipattnam. There seems to have been no paddy cultivation in punja lands in other taluks at the time.

Tree waradittam.—The fruit-bearing trees paid rent in kind, the gross-produce being divided between the landlord and the planters. The landlord got 50 per cent in the southern division, 40 in Rajasingamangalam and Arunoothimangalam and thirty-three and one-third (334) in Hanumanthakudi, Kuthagainadu, Orur and Kottaipattanani taluks.

As I have observed above, there is hardly any satisfactory information forthcoming. to show how the above rents were determined by Muthirulappa. But it is asserted as a matter of fact that he spared no pains in examining every punja field in the Pallimadam and other taluks where he introduced money assessment and in ascertaining the qualities of soil by testing the earth himself and also in arriving at a conclusion about the productiveness of the land and prices of the grains.

Nanja and nanjavanpyre.—The remaining classes of land to be noticed are only nanja. vanpyre and punja vanpyre or nanja and punja gardens as were termed in the Government taluks before. In dealing with these lands Muthirulappa had a more difficult task to do. He is said to have endeavoured to ascertain the actual produce of each product and the cost and labour involved in its cultivation. After a careful consideration of the above facts and also the varying prices obtained for the produce he determined the different rates of rent to be paid to the landlord on each product as shown in the appendix leaving a margin to the cultivator.

Nanja vanpyre teervadittam—Sugarcane.—Sugarcane was cultivated in the taluks of Ramnad, Sikkal, Mudukulathur, Poppankulam, Kamuthi, Vendony, Kamankottai, Salaigramam, Rajasingamangalam and Pallimadam. The number of rates fixed on this species of cultivation is four 78\frac{3}{4} fanams (Rs. 9-15-9) the highest and 35 fanams (Rs. 4-7-0) the lowest, rates in all the taluks except Pallimadam where the rate of 70 kali fanams (Rs. 14-13-7) was charged. These crops usually take one year to attain maturity.

Betel vine.—Betel vine was cultivated in all the taluks except Keelakad and Kottaipattanam. The number of rates fixed in this species of cultivation is eight. 4633 fanams (Rs. 58-12-11) the highest and 2317 fanams (Rs. 29-5-7) the lowest in all the taluks except Pallimadam where the rate of 262 kali fanams (Rs. 55-10-11) was charged. These

Five per cent in all the taluks except Abiraman, K amuthi and Mudakulathur where 91 per cent is deducted.

rates are charged in many taluks for three years and in a few for two years during which a single crop of betel remains on the rates are charged in many taluks for three On betel vine cultivation there ground.

has been placed a restriction. As a rule betel vine should not be planted without permission. A long time ago, certain ryots obtained the privilege of raising this cultivation by the payment of a nazar or present, and their heirs generally carry on cultivation now. They are called Muckundans to whom a concession is made in remitting a portion of the tax due by them as Evu maniem at 5 and 91 per cent as specified in the margin.

Plantains.—Plantains were cultivated in all the taluks. In Pallimadam the charge is 70 kali fanams or Rs. 14-13-7 per annum and the rate in other taluks is 35 suli fanams Rs. 4-7-0 per annum.

Special taxes.—In addition to the foregoing rent, the undermentioned special taxes were also levied:-

- (i) Padakanickai—(or a present placed at the feet of the landlord).—This is paid by the ryots of Pallimadam taluk for the punja lands, except those of several sorts in the village of Varalotti, in the division of kallukurichi at 5 kali fanams (Re. 1-1-0) per kuli or about 21 annas per acre.
- (ii) Palankatchi-a present made to the zamindar when the good news of the dry crops being ripe was given to him). This tax was also collected in the Pallimadam taluk at the rate of a fanam (Re. 0-3-5) per village from all the ryots in a collective body.
- (iii) Tax on wells.—This tax, which savours of a water-rate was in force in Keel-kad taluk, where a rent of 2 fanams (Re. 0-4-1) per well was paid irrespective of the extent of cultivation under the well.

(iv) There was also a peculiar tax levied on dry cultivation raised on punja vanpyre or garden land in the village of Paramakudi, in the Vendony taluk. This dry cultivation was charged with the specific tax on the product raised on the land the year before this cultivation. Thus 30 fanams (Rs. 3-12-11) per karukkam if the previous year's cultivation on the land be tobacco; if it be turmeric, 18\frac{3}{4} fanams (Rs. 2-5-1); if chillies, 15 fanams (Rs. 1-14-5); if sackravalli 9t fanams (Re. 1-3-1). This specific rate was levied for the punja cultivation only in the first year, while the similar cultivation raised subsequently paid the ordinary punja tax.

With this finishes the history of Muthirulappa's settlement of the several description of lands of the Ramnad country.

The changes subsequently made in these settlements up-to-date are noticed below:-

Nanjawaradittam now in force.—The waram system which governed this important class of land in the days of Mr. Muthirulappa still continues throughout the zamindari, except in the villages of taraikudi, etc., noted below, where money assessment has been introduced as stated further on:—

Taraikudi.
Ponthampuli.
Idivilagi.
Kolaiyiruppu.
Chinna Alangulam.

Kattalangulam. Keela Allickolam. Oorakathan. Perunali. Vagaikulam.

Special magamai allowance from kudiwaram to certain persons:—In the maganams of Gudalur and Selugai in the Arunoothimanagalam taluk three-fourths of a measure is taken from kudiwaram and added to melwaram for the support of an English writer. This allowance was apparently sanctioned by Muthuchelli Thevar, a late manager of the estate.

Rates of money assessment introduced in Taraikkudi village by the Court of Wards.— In the village of Taraikkudi in Kamuthi taluk money assessment has been introduced as a tentative measure in lieu of the existing waram or sharing system under the proceedings of the Court of Wards No. 3004, dated 25th June 1877. The wet lands under the tank of Taraikudi have been divided into six classes in consideration of their position, soil, means of irrigation and other circumstances. The field of the first-class lands was estimated at 12 kalams for a kalam of seed land, from which an allowance was made for cultivation expenses exclusive of the cost of ploughing which were estimated in grains as shown below. The cost of ploughing was considered equal to the price of the straw obtained from the land and was not therefore taken into account.

			(1)					Kalams. (2)	Marakkais· (3)	Measures.
Manure		• •				• •	••	••	12	
Seed	• •	••						••	10	
Sowing				• •				••		3
Nathupari	or ta	king out	the	plant fo	or tran	splantat	ion	••	4	
Clearing th	he lane	dn	٠.					• •	2	
Transplan	ting								8	
Removing	weed	a first tir	n.e						9	
Do.	secor	ad time					٠.		7	
Straighten	ing th	e banka						.,	3	٠.
Watering								••	8	
Resping									8	
Threshing									4	
Sun iries	••			••				••	2	3
						Total		5	3	•••

A further allowance was made from the gross produce at 15 per cent on account of the banks, etc., that are included in the cultivated area and the difficulties the ryots have in fitting the waste lands for nanja cultivation, the expenses of conveyance of grain to market and interest on capital, etc.

In consideration of these allowances the ryots agreed to pay from kudiwaram a moiety of the fees to the village officers which were usually deducted from the gross produce at the rate of 13 marakkals and 4½ measures for every 10 kalams of gross produce.

Thus the settlement was made as follows:-

	(1)					Kalams- (2)	Marakkala, (3)	Measures,
Estimated yield for a l Deduction at 15 per co	kalam q ant.	f seed i		st class	• • •	1 2 1	i 2	••
Cultivation expenses	••		••			10	3 3	• •
Net produce		••	• •		••	5	• •	• •
One half of the landho One half of the swatan and 4½ measures for	athram	s, etc.,	at 13 barve	marak st.	kals	2	7 8	3
				Tota	1	3		41

Striking off 4½ measures, 3 kalams were taken to represent the rent and their value was calculated at Rs. 4 per kalam thus fixing Rs. 12 for first-class land and the rent for the second-class lands was fixed at Rs. 10, third class at Rs. 9, fourth class Rs. 8, fifth class at Rs. 7 and sixth class at Rs. 6 per kalam of seed land.

When second crop is raised the ryots are to pay half the full assessment.

Extension of money assessment.—On the above principle the money assessment was extended to nine more villages in the same Kamuthi taluk, namely, Kattalangulam and others mentioned above.

Nanja vanpyre—Present system.—There has been no alteration in the former or Muthirulappa Pillai's settlement of this land.

Punja vanpyre—Present system.—A change has been made in the rent of this class of land by Mr. Turner, the Special Assistant Collector in charge of the estate under the order of the Court of Wards, No. 456, dated 20th February 1878, under which only punja tax is collected on this land. But when the punja vanpyre products are cultivated on the lands classed as nanja (other than those set apart for nanja cultivation) the former specific tax charged on the vanpyre products is still retained.

With regard to the remaining descriptions of land and the trees the system of Muthirulappa has undergone a material change.

- 1. Nanjatharampunja.
- 2. Punja.
- 3. Kolamkorvai.

The rates of money assessment fixed for those classes of lands by Muthirulappa in a few taluks were revised and modified in the time of the Istimrar zamindarni and the rates thus settled continued till 1823 when the Head Tahsildar Sri Narayana Rao ir charge of the estate then under the management of Government, undertook the conversion of the division system of these lands and the trees into money assessment.

This officer of long revenue experience mainly relying on Muthirulappa's date took much trouble and care in classifying the lands ascertaining the productiveness of the same. He seems to have based his rates chiefly on the average of the yield of each land and of the prices of the grains for a period of three years. Narayana Rao accordingly ascertained the actual produce of the different kinds of fruit trees and fixed money rent on the different kinds of trees.

The rates of rent fixed by Sri Narayana Rao were again altered by Muthuchella Tevar, the manager of the estate in 1830 to some extent, apparently on the grounds that in some cases they were heavy and in some others they were unduly low.

The special taxes, viz., padakanickai, palankatchi tax on wells, etc., referred to above are also still levied.

Thus we have traced the revenue system now in vogue in the estate which is briefly as follows:—

- (i) Nanja pays rent in kind varying with harvest.
- (ii) Nanja vanpyre pays in money specific assessment on each product.
- (iii) Punja vanpyre pays in money the ordinary punja assessment except when the cultivation is raised on nanja lands other than those set apart for nanja cultivation in which case they pay specific assessment on products.
- (iv) Nanjatharampunja (v) Punja (vi) Kolankorvai Also pay rent in money fixed on land irrespective of the nature of crops raised.
- (vii) The trees pay a specific tax on the kinds of trees when they come into bearing.

Paddy crops on other lands.—The paddy crops raised on the three classes of lands (iv) to (vi) and irrigated pay rent in kind like nanja in all the taluks (not one-third as in the time of Muthirulappa Pillai) excepting Pallimadam where the mere cultivation of paddy on these lands whether irrigated or not, renders it liable to the nanja rent. But in other taluks for unirrigated paddy crops raised on punja, etc., only money assessment fixed on the land in the teervadittam accounts is collected.

Water-rates.—Nanjatharampunja crops when permitted to be irrigated with tank water pay one-half assessment more than the ordinary rates in all the taluks except Pallimadam where double the usual teerva is charged. When tank water is used for pure punja cultivation with permission double the usual punja rate is charged throughout the zamindari.

In cases where the tank water is used without permission average nanja waram is charged.

Second crop.—The lands of the estate are considered as single-crop lands. If second crop is raised on nanja land it pays an additional full rent like the first crop. If the second crop is raised on nanjatharampunja, punja and kolankorvai, the rate is half the rent paid for first crop in the taluks of Ramnad, Keelkad, Sikkal, Mudukulathur, Pappankulam, Kamuthi, Salaigramam, Rajasingamangalam and Pallimadam except the taluks of Arunoothimangalam and Hanumanthakudi, Orur and Kottaipattnam where an additional full rent is charged like the first crop.

Kattiparuthi and kattamanakku, cotton grown on stables left on the land and castor oil-seeds.—Kattaparuthi (cotton on last year's stubbles) and kattamancku (casteroil seed on last year's stubbles) when allowed to remain on the land during the year following are charged with half the ordinary rate treating them as second crop cultivation.

Third crop.—Third crop seems to have been never raised in the estate.

Charge for molamal cultivation or cultivation within the prhibited limits of the water-spread.—As observed above, cultivation is prohibited within certain limits in the beds of the tanks. In cases where the prohibition is infringed, sarasari or average nanja waram (a rent fixed on the average of the nanja rates of outturn in the village) is charged.

Umbalavari.—Umbalavari is a separate tax and described in an old report to be levied from the karnams, ambalagars and other mirasdars of the villages whose landed maniams have from before the permanent settlement been resumed by the sircar, and who are allowed instead 5 or 10 per cent of the melwaram paddy (exclusive of the quantity received on account of swatantram) derived by the zamindar from the various villages, the quantity of paddy falling to each share being in proportion to the particulars original landed maniam. The rates at which this "-Vari" is levied differ in different places. This vari is paid in all seasons by the village officers just to keep up their "mirasies."

III. There are 978 tanks in all, according to the preliminary investigation. Of these about 600 tanks were chosen for detailed investigation.

There are four water sources which feed the tanks in the estate and they are noted below:—

- (1) Vaigai river.
- (2) Gundar.
- (3) Manimukthar.
- (4) Narayana Cauveri.

At the assumption of management by the Court of Wards, these irrigation sources were found to be in a serious state of disorder.

During these $2\frac{1}{2}$ years of court's management a capital programme of reconstruction is under execution. A sum of Rs. 5,18,762 has been spent up to the end of November 1937. It has been proposed to spend about $10\frac{1}{2}$ lakhs in the restoration and improvement of the irrigation system of the estate. The amount required for normal current maintenance of these works can be given only after the existing irrigation capital programme is completed and the restored works are placed on a maintenance basis.

There is no case of tank-bed lands assigned for cultivation. But there are believed to be extensive encroachments. As there is no survey and as the full tank level is not yet settled, it is not possible to say, what the extent of encroachment may be.

- IV. No information is available.
- V. The names of the registers are noted below:-
 - (1) A register for each village.
 - (2) B register for each village.

- (3) Village accounts 1 to 12.
- (4) Demand, collection and balance registers.
- (5) Warathittam, etc., accounts.

These are maintained in the taluks and villages.

- VI. Information as regards each village is not available at present and therefore figures are furnished talukwar. Please see the demand, collection and balance statement submitted now.
 - VII. & VIII. No information is available.
- IX. There is one important block of fuel-growth called "Sayalgudi Forest" and there are a few other tree-growth areas along the coast which are treated as forest.
- X. There are no private lands in the estate as such (meaning lands directly cultivated by the estate). But there are some lands dispersed through the estate and known as siruthettu lands, in which both warams belong to the estate. When the estate was under the Rajah's management these siruthettu lands were leased out and the lease amounts realized were added to the general revenue of the estate. Now these lands are let for cultivation on the basis of collecting a small amount in advance as swamibogam and then collecting in addition the melvaram in the usual course along with ryoti lands.
- XI. During the late Rajah's time survey was attempted in Aruppukkottai, Tiruchuli and a portion of the Ramnad taluks. It was a Government survey but the survey was not made final. The estate is therefore completely unsurveyed and unsettled.

A copy of the sannad is enclosed.

Sannud-i-Milkeat Istimirar or deed of permanent property granted by the Right Honourable Edward Lord Clive Baron Clive of Walcot, in the country of Salopan, Baron Plassy, of the Kingdom of Ireland, Governor in Council of Fort George, on the part of the Honourable the United Company of Merchants of England trading to the East Indies, to Sethupathy Rapee Mangaleswari Natchiyar, Zamindar of Ramnad.

It is known to the zamindars, talukdars, mirasidars, ryots, and all cultivators of land in the territories subject to the Government of Fort St. George, that, from the earliest until the present period of time, the public assessment of the land revenue has never been fixed, but that according to the established practice of Asiatic Governments, the assessment of the land revenue has fluctuated, without any fixed principles for the determination of the amount, and without any security to the zamindars, or other persons for the continuance of a moderate land tax. On the contrary, frequent enquiries have been instituted by the ruling power, whether Hindu or Muhammadan, for the purpose of augmenting the assessment of the land revenue; and it has been customary to regulate such augmentations by the enquiries and opinions of the local officers appointed by the ruling power for the time being. In the attainment of an increased revenue on such foundations it has been usual for the Government to deprive the zamindars and to appoint persons on its own account to the management of the zamindaris, thereby reserving to the ruling power the implied right and the actual exercising of the proprietary possession of all lands whatever. It is obvious that such a mode of administration must be injurious to the permanent prosperity of the country, by obstructing the progress of agriculture, population and wealth, and destruction to the comfort of individual persons, by diminishing the security of personal freedom and of private property.

- 2. The British Government, impressed with a deep sense of injuries arising to the state and to its subjects from the operation of such principles, has resolved to remove from its administration so fruitful a source of uncertainty and disquietude, to grant to zamindars and other landholders, their heirs, and successors, a permanent property in their land in all time to come; to fix for ever a moderate assessment of public revenue on such lands, which shall never be liable to change under any circumstances, to institute Courts of Judicature for the protection of these valuable rights, and to secure to every description of its native subjects, under the operation of fixed and defined laws, the free exercise of the religious institutions and domestic usages of their ancestors.
- 3. In conformity to these principles, the assessment of your zamindari has been fixed, from the commencement of fasli 1212 at the annual sum of Star Pagodas (94,733) ninety-four thousand seven hundred and thirty-three, which said sum of Star Pagodas (94,733) ninety-four thousand seven hundred and thirty-three, shall be fixed, and is hereby accordingly declared by this sunnud, to be the permanent annual jumma of your zamindari, payable in the current coin of the province, in fixed monthly instalments, agreeably to the separate kistbandi signed by you.
- 4. This permanent assessment of the land tax on your zamindari is exclusive of the revenue derived from the manufacture and sale of salt, and saltpetre; exclusive of the sayer or duties of every description whether by sea or land, the entire administration of

which the Government preserves to itself; exclusive of the abkari or tax on the sale of spirituous liquors, and intoxicating drugs; exclusive of the excise which is or may be levied, on commodities or articles of consumption; exclusive of all taxes personal and professional as well as of those from markets, fairs and bazaars; exclusive of lakhiraj lands (lands exempt from the payment of public revenue) and of all other alienated lands paying a small quit-rent (which quit-rent unchargeable by you, is included in the assets of your zamindari); and exclusive of all lands and russooms heretofore appropriated to the support of Police establishments. The Government reserves to itself the entire exercise of its discretion in continuing or abolishing, temporarily or permanently, the articles of revenue included, according to custom and practice of the country, under the several heads above stated.

- 5. You shall regularly pay in all seasons the amount of the permanent assessment above fixed. The remissions which have occasionally been granted according to the custom of the country on account of draught; inundation, or other calamity of the season, shall now cease, and never be revived; and if (which God forbid) you shall fail to discharge your engagements, your zamindari and your personal property shall be answerable for the consequence of such failure.
- 6. In this event, your personal property will be liable to attachment in the first instance; and your lands will ultimately be liable to be sold and tansferred from you for ever for the payment of the public revenue. But under the moderate terms of the assessment on your zamindari, this even can never happen except in consequence of your own default for the Court of Judicature will protect you against such an injury unless warranted by your failure.
- 7. You shall be at free liberty, to transfer, without the previous consent of Government, or of any other authority, to whomsoever you may think proper, either by sale, gift or otherwise, your proprietary right in the whole o in any part of your zamindari; such transfers of your land shall be valid, and recognized by the courts and officers of Government, provided they shall not be repugnant to the Muhammadan or the Hindu laws, or to the regulations of the British Government; but unless such sale, gift, or transfer shall have been regularly registered at the office of the Collector and unless the public assessment shall have been previously determined and fixed on such separated portions of your estate by the Collector, such sale, gift, or transfer shall be of no legal force or effect; nor shall such transactions exonerate you from the payment of any part of the public land-tax assessed on your entire zamindari previously to such tarnsfer; but your whole zamindari shall continue to be answerable for the total land-tax in the same manner as if no such transaction had occurred.
- 8. In the event of sale of any part of your zamindari for the liquidation of arrears of the assessment or in satisfaction of the decree of a Court of Judicature or in the event of the transfer of any part of your zamindari by gift, sale or otherwise, you shall furnish the Collector with true and correct accounts of your entire zamindari and of the portion of your zamindari to be separated, for a period not less than the three years proceeding such sale or transfer, in order that the due proportion of the public revenue may be fixed thereon. The assessment to be settled on the separated parts of your lands shall always beat he same proportion to the actual produce of the separated portion, as the total permanent jumma on your zamindari bears to the actual produce of the whole zamindari, so that if the accounts to be furnished by you should be correct, no partial assessment can happen; nor any increase of the fixed jumma be ever made, under whatever changes or improvements your interests or your pleasure may lead you to introduce into the zamindari.
- 9. Although you shall have free right and liberty to transfer by sale gift of otherwise, any part of your zamindari not repugnant to the regulations of Government, yet it shall not be competent for you, nor for any zamindar, to form any part of your lands into a separate estate paying its jumma directly to Government unless the public assessment on such separate estate shall amount to the annual sum of five hundred Star Pagodas (500) and upwards.
- 10. In order that you may at all times be enabled to comply with the conditions of the 8th Article of the sannad by which you are bound, to furnish true correct accounts of your zamindari when required by the Collector, you shall support the regular and established number of karnams in the several villages of your zamindari. The karnams shall be appointed from time to time by you; and shall obey all regular orders issued by your authority; but they shall not be liable to be removed from their offices except by the sentence of a Court of Judicature. In the event of your having or of your underfarmers, tenants or ryots; having cause of complaint against the karnam of any village for a breach of duty, you shall be at liberty to institute, at your own peril a suit in the adalat of the zilla, for the purpose of bringing such karnam to trial and punishment, but in the event of your dispossessing a karnam of his office, without such previous regular

process, you shall be liable to make such satisfaction for the injury as the adalat of the zilla may decree. Where a karnam may be dismissed from his office by the sentence of a court of judicature, you shall in the first instance select a successor from the family of the last incumbent, provided any member of that family shall be capable of the duty of karnam, but, if no member of it shall be capable of discharging that duty, you shall exercise your discretion in the appointment of a proper person. The name of the person appointed to succeed shall be reported to the Collector.

- 11. The Government, having charged itself with the maintenance of the police of the country, will defray the entire expense of that establishment; you shall nevertheless aid and assist its officers in apprehending and securing offenders of all discription; and you shall enquire and give notice to the Magistrates of all robbers and disturbers of the public peace, who may be found or who may seek refuge in your zamindari.
- 12. You shall enter into engagements with your ryots either for a rent in money, or in kind: and shall within a reasonable time grant to each ryot a patta or cowle, clearly defining the amount to be paid by him and explaining every condition of the engagement and you shall grant, or cause to be granted, regular receipts to the ryots for all discharges in money or in kind made by them to you or for your account. If after the expiration of a reasonable period of time from the execution of your kabaliyat you shall neglect, or shall refuse to comply with, the demand of your under farmers or ryots for the patta and receipt at above mentioned, you shall be liable to be sued in the adalat of the zilla; and you shall also be liable to such damages as may be decreed by the adalat to the complainant.
- 13. The foregoing conditions contain an abstract of the obligations and duties, which you shall incur, and of the rights which you have acquired under the new constitutions erected for the security, protection and prosperity of the subject of the British Government. But, for the enlargement of that constitution, and for the improvement of the condition of the people, the Governor in Council will continue from time to time to enact such regulations as experience may suggest, or the progress of human affair render necessary such regulations will be administered by independent judges in constituted courts of judicature, governing their decisions by the laws only. The decree of those courts be founded on the regulations of Government, printed, published and translated for the information and security of its subjects; and on the institutes of the Hindu or Muhammadan laws, which are also open to the enquiry of all persons; the proceedings of the adalat will be held in open courts accessible to persons of every description; all parties will be at liberty to attend to their own interest by their preference in the courts during such proceedings, or to employ their Vakils with such instructions regarding the mode of prosecution or defence, as may appear to be most eligible to themselves, the sentences of the courts will be pronounced in the same public manner; and executed by civil authority without the interposition of Military force, the Collectors and other public servants of the Government, will be compelled to appeal to the courts of judicature for the adjudication of all cases, in which by virtue of their offices they may be parties; and finally, the greatest practicable degree of security has been extended to the Native subjects of the British Government by the establishment of a gradation of appeals from the zilla court to the Provincial Court; and from the Provincial Court to the Court of Sudder Adalat at the Presidency, and in the last resort from the Court of Sudder Adalat to the Governor in Council of Bengal.
- 14. Being therefore sensible of benefits conferred on you by these institutions, and confident of enjoying the fruits of your industry, you shall be punctual in your engagements with Government, you shall conduct yourself with good faith towards your ryots, whose prosperity is inseparably connected with your own; you shall treat them with tenderness, encourage them to improve and extend the cultivation of land, and lay the foundations of your own happiness in the permanent prosperity of your zamindari.
- 15. Continuing to perform the above stipulations and to perform the duties of allegiance to the British Government, its laws and regulations, you are hereby authorized and empowered to hold, in perpetuity, to your heirs, successors, and assigns at the permanent assessment herein named, the zamindari of Ramnad.

Given in Fort St. George this twenty-second day of October 1803, by and in the name of the Right Hon'ble the Governor in Council.

```
(Signed) CLIVE.

( ,, ) Wm. Petrie.

( ,, ) John Chamier.
```

Entered in the Secretary's office.

(By order of the Right Hon'ble the Governor in Council)

(Signed) Edw. B. Greenway, Secretary to Government.

Collection Progress up to 10th December 1937. Central Range.

								Collecti	-	ress up to Central Ra		cember 19	937.						Ramnad
					_	Pre-assump	tion.				Fasii 1345.				Taali :	1846,			
Particu	lars of	revenue	•	Demand.	Collection up to 24th November 1937,	Balance.	Collection from 25th November 1937 to 10th December 1937.	Balance.	Demand.	Collection up to 24th November 1937.	Balance.	Collection from 25th November 1937 to 10th December 1937.	Balance.	Demand.	Collection ' up to 24th November 1937.	Вашпсе.	Collection from 25th November 1937 to 10th December 1937.	Balance.	Estate}
				25.	rs.	115.	rs.	ES.	PS.	rs.	Rs.	BS.	R8.	RS.	RS.	RS.	RS.	RS.	LA
									Ī	RAMNAD TALU	ık.								ΑN
Amani Poruppu	••	: <i>:</i>		1,36,570 10,918	50,555 4,410	86,015 6,503	43 13	85,972 6,490	78,397 10,953	67,801 7,840	10,596 3,078	90 10	10,506 3,063	70,14 6 9,68 4	45,765 5,65 3	24,981 3,981	549 124	23,83 <u>2</u> 3,857	НД
•		Total		1,47,483	54,965	92,518	56	92,462	89,350	75,681	13,669	100	18,669	79,780	51,418	28,862	678	27,689	IOI
									PARAM	arudi Taluk.									Ĭď.
Amani Poruppu	••			90,364 58,888	13,590 14,910	76,774 43,978	222 17	76,55 2 43,961	53,895 29,096	46,731 18,356	7,164 10,740	14 1	7,150 10,739	44,613 28,221	31,304 15,764	13,309 12,457	134 82	13,175 12,375	NDHOLDERS'
ZOLEDDA	••	Total		1,49,252	28,500	1,20,752	239	1,20,513	82,991	65,087	17,904	15	17,889	72,834	47,068	25,766	216	25,550	
				•					Munuk	ULATTUR TAL	——— UK.					•			XT'A
Amenj				1,17,511 9,296	28,604 5,432	88,907	277	58,630	49.821	40,083	9,738	6	9,738	49,229	26,895	22,884	47	22,787	STATEMENTS-
Poruppu	••	Total	••	1,26,807	34,086	92,771	277	92,494	7,294 57,115	45,998	11,379	5	1,879	6,633 55,862	31,014	2,014	47	2,014	M
										IKKAL TALUK.		· · · · · · · · · · · · · · · · · · ·							ZW.
Amani				81,153	26,628	54,525	845	54,180	82,471	26,338	6,183	66	6,067	35,001	24,540	10,461	180	10,281	F.S.
Poruppu	••	 Total		1,01,945	4,049 80,677	16,743 71,268	345	70,923	9,501 41,972	8,573 32,911	9,061	66	2,928 8,995	8,445 43,446	2,882	16,074	180	5,618	4
	Graz	nd total		5,25,487	1,48,178	3,77,809	917	3,76,392	2,71,428	2,19,677	51,761	186	51,565	2,51,922	1,56,872	95,050	1,116	15,894 93,934	ART
										th Range						<u> </u>		 -	
										ohuli Taluk.	·•								Ш
Amani	••			1,89,132	80,247	1,08,885 2,237	••	1,08,885 2,237	58,135	46,897	11,288	11	11,227	52,444	43,908 5,484	8,536 1,673	. 27	8,609	
Porappu	••	Total	••	7,131	4,894 85,141	1,11,122	-:-	1,11,122	7,378 65,513	6,320 53,217	1,058		1,058	7,157 59,601	49,392	1,673	27	1,678	
		~ 0,4		-,,		-,,		-,-1,122								-0,000		70,102	
Amani				1,17,530	86,59 7	80,933	69	80,864	ARUPPU 1,13,361	KOTTĄT TALUI 1,04,582	R 890	26	8,803	1,14,965	93,624	2 1,341	262	21,079	
Poruppu	::	••	••	29,519	1,632	27,887		27,887	6,670	2,850	3,320		8,320	5,890	2,827	8,069		8,069	ຜ
		Total	••	1,47,049	38,229	1,08,820	69	1,08,751	1,20,031	1,07,882	12,149	<u>. 26</u>	12,123	1,20,867	96,451	24,410	262	24,148	359

Collection Progress up to 10th December 1937.—cont. South Range—cont.

											~~~								
. •					Pre-	assumption.				<u> </u>	Fasli 1345.				Fasli	1346.			
Particula	ra of	rovenue.	•	Demand.	Collection up to 24th November 1987.	Balance.	Collection from 25th November 1937 to 10th December 1937.	Balance.	De <b>m</b> and,	Collection up to 24th November 1937.	Balance.	Collection from 25th November 1937 to 10th December 1937.	Balance.	Demand.	Collection up to 24th November 1937.	Balance.	Collection from 25th November 1937 to 10th December 1937.	Balance.	
				RS.	RS.	R8.	RO.	RS.	RS.	rs.	RS.	R8.	RS.	RS.	re.	RS.	ES.	RS.	
										MUTHI TALUK									
Amani Poruppu	••	::	::	1,88,857 10,925	84,469 5,091	74,388 5,884	2	74,386 5,834	90,118 5,751	85,771 2,782	4,342 2,969	10	4,332 2,969	82,911 4,530	75,205 2,785	7,706 1,745		7,630 1,745	ES
		Total	••	1,49,782	69,560	80,222	2	80,220	95,864	88,553	7,811	10	7,801	87,441	77,990	9,451	76	9,375	ESTATES
									SAYALGUI	DI TALUE.									TH
Amani Poruppu		••	•••	1,32,988 3,233	51,126 1,337	81,862 1,896	••	81,862 1,896	81,040 1,606	76,472 1,144	5,568 462		5,568 462	81,974 1,162	60,495 1,120	21,470 42	••	21,479 42	
		Total		1,36,221	52,463	83,768		83,758	82,646	76,616	6,080		6,030	83,186	61,615	21,521		21,521	A
+	Grai	nd total	••	5,79,315	1,05,393	3,88,922	71	3,83,851	8,64,054	3,26,268	37,786	47	87,739	8,51,039	2,85,448	65,591	365	65,226	LAND
									North.	Range.									<b>&gt;</b>
										MAM TALUE.									ACT
Amani Paruppa				82,221 5,421	33,967 3,085	48,254 2,336	481 3	47,778 2,383	54,379 8,713	51,371 1,728	3,008 1,990	80 1	2,978 1,989	54,554 1,617	46,962 895	7,592 722	209 11	7,298 711	
		Total		87,642	37,052	50,590	484	60,106	58,092	53,094	4,998	81	4,967	56,171	47,857	8,314	310	8,004	(N
					· · · · · · · · · · · · · · · · · · ·				R.S. MANO	BALAM TALUE.								4	COMMITTE
Amani Paruppu	::	••		52,157 20,049	28,084 7,345	24,073 12,704	75 109	23,998 12,595	26,137 18,729	23,684 9,945	2,453 8,786	3	2,450 8,786	25,371 13,317	21,678 9,766	3,693 3,561	30	8,663 8,661	TE
•		Total		72,206	85,429	86,777	184	36,593	44,866	33,627	11,239	8	11,236	38,688	31,434	7,254	80	7,224	বৈ
					· — · —				Kannang	BUDI TALUK.					· <del></del>	· · · · · ·		-	
Amani Poruppu	:	••	• •	10,748 1,84,563	7,137 45,291	3,611 1,39,272	10 8	3,601 1,39,264	5,279 1,50,420		419 77,026	22 66	397 76,960	4,820 1,48,793	3,775 41,573	1,045 1,07,220	<b>66</b> 261	980 1,66,959	-3
.,		Total		1,95,311	52,428	1,42,888		1,42,865	1,55,699	78,254	77,445	88	77,357	1,53,618	45,848	1,08,265	326	1,07,932	20
•									H	DEER TALUK.									Bamnad
Amani		• •	٠.			-:	••		1,460	97 400	1,460	1,460	••	00 407		1 907	••	1 807	
Poruppu	••	Total	••	10,673	4,937	5,736 5,736		5,786	27,603		1,460	1,460	<del></del>	29,427	28,220	1,207		1,207	
	a	rotar and total		3,65,839				2,35,300			95,142	1,582	93,560	2,77,899	1,52,859	1,25,040	666	1,24,374	Estate
	ata	and total	••	9,00,032	1,20,040	~,,,,,,,,,			-,-,,140						1,02,00	1,10,070		1,24,314	

### Marungapuri Estate.

A statement 'A' showing the several rates of rent prevalent is this estate is enclosed. In this estate rent is paid in cash alone and not in kind. The present rates of rent are those fixed according to the paimash account of 1213 and the same has been adopted in the survey of 1895 also. These rates have been fixed with reference to the nature of soil and its yielding capacity.

2. The following are the customary levies in this estate:—

- (i) Charge for water for the irrigation of dry and manavari wet lands and also for second crop cultivation on single crop wet lands.
- (ii) Tree tax for trees on assessed lands prior to 1908 and trees on unassessed lands.
- (iii) Fishery rent according to paimash rate.
- 3. The main water sources are only tanks. There are 593 irrigation tanks in the zamin villages and 109 tanks in the whole inam villages endowed for the devastanams. Most of them have a small ayacut. The tanks are generally in a fair condition. Almost every fasli some repairs have been carried out wherever necessary according to urgency. A separate statement showing the amount spent on the irrigation works from 1908-(fasli 1317) is enclosed.

An extent of about 55 acres in the zamin villages and 12 acres in the whole inam villages have been assigned under tank porambokes including beds since the year 1908.

- 4. The extent of waste lands assigned since 1908 is 385 23 acres in zamin villages and 111.65 in whole inam villages.
- 5. The accounts prescribed in the Manual of Village Accounts for Non-Government Villages—Estates—and also those prescribed in the Taluk Manual of Accounts are being maintained and a list of such accounts is enclosed. The system of accounting is the same as those in Government tracts. The demand for each village is settled at the time of jamabandi of each fasli.
- 6. A statement showing the demand and collection for each of the zamin village and another for the whole inam village for fasli 1346 are enclosed.
- 7. Most of the pattadars themselves are cultivators. There are about 315 undertenants within the zamindari who mostly pay to the pattadars waram alone (i.e., a moiety of the yield in the proportion of half in the case of wet and dry lands and one-third in the case of garden lands. There are a few stray cases of subletting by the pattadars whose return is only twice the assessment.
  - 8. There are (a) four shrotriyam and (b) one whole inam villages within the zamin-
    - (a) 27. Mallaigaipatti dari over which the estate has no control.

      31. Pappapatti In respect of the shrotriyam villages, the estate collects (jodi)—poruppu as per English (b) 42. Thillampatti Inam register. In the whole inam villages.

(b) 42. Thillampatti inam register. In the whole inam villages endowed for the several devastanams for which the estate is the hereditary trustee, the rates of rent are similar to those in the zamin villages and are in force from fash 1213.

9. (a) Nature of forests (Reserves).—The forests of the Marungapuri Estate are situated in plains, at the foot, on the lower and the higher steep slopes and on the summit of the low hills, which are dry and rocky.

The soil is not fit for the growth of big and valuable timber trees. The area is fit for grazing only. The trees grown are of ordinary species fit for fuel only. They are used for agricultural implements and but materials.

(b) Extent of forests.—The extent of reserved and unreserved area is gvient below:—

 Zamin villages
 ...
 ...
 18,222
 14,782

 Whole inam villages
 ...
 ...
 1,543
 2,702

The prevailing rates of seigniorages fees for classified and other trees, quarry, etc., prevailing in the Trichinopoly district hold good to this estate also. The current rates of grazing fees in Reserved areas are given below:—

Goats are not allowed to graze in the reserves as in Government tracts after the assumption of the management of the estate by the Court of Wards though grazing of goats was permitted by the late zamindar on collecting a fee of annas four per goat. Permits are also issued at the following rates for removal of minerals:—

- 10. The extent of "private land" is 2,095 acres in zamin villages and 245 acres in whole inam villages. Of these an extent of 1,569 acres under zamin and 245 acres in whole inam are of old origin. The remaining extent represent those purchased (i) in civil court sales for arrears of debts due, (ii) by private negotiations for debts due by ryots and (iii) for valuable consideration.
- 11. All the zamin and whole inam villages except Sathambadi were surveyed in 1895 by the Survey department under the orders of Government. Sathambadi, a whole inam unsurveyed village, was recently purchased in a court sale where the paimash acounts are in force.
- 12. A copy of the sanad of 1906 is enclosed. No authentic copies of historical documents are available here.

Kabuliat or Instrument of Assent and Agreement on the part of Ranga Krishna Muthuveira Krishna Vijaya Puchaya Nayakar, Zamindar of Marungapuri, to the Sanad-i-Milkieut Istimrar granted to the Zamindar of Marungapuri by order of the Honourable the Governor in Council of Fort St. George, Madras, on behalf of the Right Honourable the Secretary of State for India in Council, bearing date the day of .

Whereas a Sanad-i-Milkiyat Istimrar has been granted to M.R.Ry. Ranga Krishna Muthuvira Krishna Vijaya Puchaya Nayakar by order of the Honourable the Governor in Council of Fort St. George, on behalf of the Right Honourable the Secretary of State for India in Council, I the abovesaid Ranga Krishna Muthuvira Krishna Vijaya Puchaya Nayakar, do by this Kabuliyat or Instrument of Assent and Agreement covenant and agree as follows:—

Whereas the Honourable the Governor in Council of Fort St. George has resolved to fix permanently under the provisions of Madras Regulation XXV of 1802 the assessment of revenue payable to Government in respect of the Marungapuri Estate in the Trichinopoly district consisting of the villages hereinafter named, and the revenue fixed from the commencement of fasli 1316 at the annual sum of Rs. 20,590-3-10 which said sum of Rs. 20,590-3-10 will be and is hereby acknowledged to be the permanent annual jamma of the said estate payable in the current coin of the realm in fixed instalments agreeably to the separate kistbandi signed by me.

- 2. This permanent assessment of the land tax on the said estate I acknowledge to be exclusive of the revenue derived from the manufacture and sale of salt and saltpetre; exclusive of the Sayer, or duties of every description, whether by sea, or land, the entire administrations of which the Government reserve to themselves; exclusive of the abkari or tax on the sale of spirituous liquors and intoxicating drugs; exclusive of the excise which is or may be levied on commodities or articles of consumption; exclusive of all taxes, personal and professional as well as those from markets, fairs and bazaars; exclusive of lakhiraj lands (lands except from the payment of public revenue) and of all other alienated lands paying a favourable quit-rent (which quit-rent unchangeable by me is included in the assets of the said estate). I know also that Government reserve to themselves the entire exercise of their discretion in continuing or abolishing temporarily or permanently the articles of revenue included, according to the custom and practice of the country under the several heads above stated.
- 3. I undertake regularly to pay in all seasons the amount of the permanent assessment above fixed and acknowledged by me; I know that the remissions which have occasionally been granted according to the customs of the country on account of drought, inundation or other calamity of the season will now cease and never be revived; and if I should fail to discharge my pecuniary engagements, my property will be answerable for the consequence of such failure.
- 4. In the event of my failure and as often as I shall fail to pay the amount of the permanent assessment according to the instalments set forth in the kistbandi hereinbefore referred to all arrears of revenue due by me shall, subject to the provisions of section 7 of Madras Regulation XXV of 1802, be recoverable under and in the manner provided for the recovery of arrears of revenue due by defaulters not holding a Sanad-i-Milkeut Istimrar or other similar instrument by the Madras Revenue Recovery Act, 1864, and the Revenue Recovery Act, 1890 (India), or by any law which may hereafter enacted for the same purpose.
- 5. I shall be at free liberty to transfer without the previous consent of Government or of any other authority to whomsoever I may think proper either by sale, gift or otherwise my proprietary right in the whole or in any part of the said estate; such transfer of land will be valid and recognized by the courts and officers of Government provided they shall not be repugnant to the law in force for the time being in British India; but unless such sale or gift or transfer shall have been regularly registered at the office of

the Collector and unless the public assessment shall have been previously determined and fixed on such separate portions of the said estate by the Collector, such sale, gift or transfer will be of no legal force or effect nor will such transactions exonerate me from the payment of any part of the public land tax assessed on the entire estate previously to such transfer, but the entire estate will continue to be answerable for the total land tax in the same manner as if no such transactions had occurred.

- 6. In the event of the sale of any part of the said estate for the liquidation of arrears of assessment or in satisfaction of the decree of a court of judicature or in the event of the transfer of any part of the estate by gift, sale or otherwise, I promise and agree to furnish the Collector with true and correct accounts, of the entire estate and of the portions to be so separate, for a period not less than the three years preceding such sale or transfer, in order that the due proportion of the public revenue may be fixed thereon, the assessment to be settled on the separate parts of the estate will always bear the same proportion to the actual produce of the separated portion as the total permanent jamma on the estate bears to the actual produce of the whole estate.
- 7. I engage to aid the and assist the offices of Government in apprehending and securing offenders of all descriptions; and to enquire and give notice to the Magistrates of all robbers or disturbers of the public peace, who may be found or who may seek refuge in the said estate.
- 8. I promise and agree to enter into engagements with my ryots either for a rent in money or in kind and within a reasonable time to grant to each ryot a patta or cowle clearly defining the amount to be paid by him and explaining every conditions of the engagement and to grant or cause to be granted regular receipts to the ryots for all discharges in money or in kind made by them to me or for my account. If after the expiration of a reasonable period of time from the execution of this kabuliyat, I should neglect or refuse to comply with the demand of my under-farmers or ryots for the pattas and receipts abovementioned, I shall be liable to be sued in any court of competent jurisdiction and shall be liable also to such damages as may be decreed by such court to the complainant.
- 9. Continuing to conform, the above stipulations to render allegiance British Government and to obey all the laws and regulations which are now or may be hereafter in force in British India which I now engage to do, I am authorized and empowered to hold to myself and to my heirs, successors and assigns at the permanent assessment herein abovenamed the said Estate of Marungapuri in the district of Trichinopoly. In testimony of all of which I have hereunto affixed my seal and signature in the presence of F. B. Evans, Secretary, Board of Revenue, Madras, this third day of January in the year 1907.

### Villages comprised in the Marungapuri Zamindari.

```
Vembanur.
                                                       28 Mettupatti.
    Navagudi.
                                                       29 Pirampatti.
                                                                                                              56 Sevandampatti.
                                                                                                           57 Maruthampatti.
58 Thethur.
                                                       30 Minikkiyur.
     Rakkanpatti.
     A. Pudupatti.
                                                       31 Magilipatti.
  5 Naduvipatti.
                                                       32 Valesupatti.
                                                                                                              59 Usilampatti.
                                                       33 Echiyadipatti.
  6 Kannukuli.
                                                                                                              60 Manpanjampatti.
61 Alampatti.
                                                       34 V. Edayapatti.
35 Thottiyapatti.
  7 Palathupatti.
  8 Kodumbapatti.
                                                                                                              62 Lekkanayakkampatti.
     Tenur.
                                                       36 Thathanur.
                                                                                                             63 Seegampatti.
64 Nattarpatti.
10 Murukkapatti.
11 Mathukkarampatti.
                                                       37 Amanakkampatti.
38 Kannivadugapatti.
                                                                                                              65 Ammapatti.
66 Palarpatti.
                                                       39 Tirunellipatti.
40 Vaguthalwarpatti.
41 Kottaipaluvanji.
12 Puthakudi.
                                                                                                              67 Akkayampatti.
68 Sevalpatti.
13 Valanad.
14 Palakurichi 2nd bit-
                                                       42 Muthalwarpatti.
43 Marungapuri.
15 Seerangampatti.
16 Palakurichi lat bit.
                                                                                                              69 Melur.
                                                                                                              70 Karadipatti.
71 Pidarapatti.
                                                       44 Kallakampatti.
45 Venkatanayakkampatti.
46 Adaickampatti.
47 Nallur.
48 Ponnampatti.
49 M. Edayapatti.
17 Kalingapatti.
18 Keeranipatti.
                                                                                                              72 Konnampatti.
 19 A. Poruvai.
                                                                                                              73 Malampatti.
74 Ekkaraikœikurichi.
20 T. Edayapatti,
21 Thalambadi.
21 Thalambadi,
22 Sethupatti,
23 Adanapparai,
24 Kavandampatti,
                                                                                                              75 Ammasathiram.
76 Kanjanayakampatti.
77 Velakurichi.
                                                       50 Alagapuri.
51 Palayapalayam.
52 Vadavampatti.
                                                                                                              78 Endappuli-
25 Akkulampatti.
                                                                                                              79 Kannuthu.
26 Paluvanji.
                                                        53 Muthupatti.
27 Vellayakannepatti.
                                                            Valayapatti.
```

KRISHNA VIJAYA PUCHAYA NAYAKAR.

3-1-07.

Witness-(Signed) F. B. EVANS, п Q.Р. 111—49

Kistbandi of the Marungapuri Zamindari referred to in paragraph 1 of the Sanad-i-Milkieut Istimrar granted to the Zamindar of Marungapuri on 30th October 1906.

Months.						Amount of	ioste	lment
						BS.	<b>A</b> .	P.
December	••	••		••		3,087	0	0
January	• •	• •	• •	• •		3,087	0	0
February			• •		• •	4,116	0	Ŏ
March	••		••	• •	• •	4,116	0	Ŏ
April	• •	• •		••	• •	3,087	Õ	Ō
Мау	•••	• •		••		2,058	Ō	ŏ
June	••	• •	••	• •	• •	1,039	3	10
						20,590	3	10

Prevalent rates of rent in cash in the Marungapuri estate, Trichinopoly district.

Prevalent rates	OI TOMO	III Car	***	OTT	, 11111	·· me.	Single		umobora anerior.
Dry, garden oz wet.		Soil.		(	Ilam,	Taram	or double.	Rate per age,	Remarks.
							-	35. A. P.	
Dry	மணல்				1	13		1 7 1	
Diy					ı	4		2 2 8	தல்உல் புஞ்சை.
					2	14		1 4 2	40
					2	5	••	1 14 4	<b>த</b> சுவல் புஞ்சை,
					3	15	• •	1 1 3	
					3	6	٠,	1 10 0	ஒசுவல் புகுகை.
	இவன்	• •		••	3	10	• •	1 10 0	
					2	11	••	171	
					2	2	••	9 2 8	9சுவ <b>க்</b> புஞ்சை.
					3	12	• •	1 4 2	
	_				3	. 3	• •	1 14 4	gand year.
	a-cilian	• •	• •	• •	1	16		1 4 3	
					1	7	- •	1 14 4	ஓசவல் புகுண்க.
					2	17 8	• •	1 1 3	
					2 3	18	• •	1 10 0 0 14 6	ஒசுவல் புஞ்சை.
					ĭ	19	• •	1 1 3	
	ser?	• •	• •	••	3	20	• •	0 14 6	
					ŝ	21	••	0 11 7	
					3	12	• • •	1 1 8	ஒசுவல் புஞ்சை.
	UØ66				ĭ	7	••	1 12 11	<del>, , , , , , , , , , , , , , , , , , , </del>
	- Comm	• •	• •	•••	2	8	**	1 10 0	
					3	9		171	
	உ <del>டு</del> ல்				1	1	••	2 2 8	
	<b>—</b>	- •	••		2	2		1 15 9	
Garden	மனைல				1	7		4 5 4	
Cartage					2	8	• •	3 12 7	
					3	9		3 4 0	
	சிவல்	• •	• •		1	4		4 13 11	
					3	5		4 5 4	
•					3	6	• •	3 12 7	
	e y las				1	7		4 5 4	
					2	8		8 12 7	
					3	. 9		3 4 0	
	医侧钳	• •	••	• •	1	10	• •	8 12 7	
					2	11		3 4 0	
+					3	12	* *	2 11 4	
	படுகை	• •	• •	• •	1	1	• •	5 6 7	
	_				2	2	• •	4 13 11	
	E B	••	• •	• •	3	. 3	S:I	4 5 4	
Wet ··	மணைல்	••	• •	• •	1	10 46	Single.	4 13 0 3 0 2	
					î	28	**	4 3 4	
					ì	64	**	2 6 6	
					2	11	2.0	4 0 2	
					2	47	**	2 6 6	
					2	29	13	3 9 9	
					2	65	**	2 0 1	
					3	18	11	3 3 4	
					3	46	12	2 0 1	
					3	30	* *	3 0 2	
					3	66	13	199	நஞ்சைமேல் பு <b>குகை.</b>
					3	6	**	1 10 0	
	Sad	• •			1	61	13	2 12 11	நஞ்சைமே <b>ல்</b> பு <b>ஞ்சை.</b>
					1	7		5 9 10	
					1	43		3 9 9	
					2	. 8	. **	4 13 0	
					2	44	.,,	3 0 2	
					2	26 #0	**	4 3 4	material Control
					2	62	**	2 6 6 4 0 2	நஞ்சைமேல் பு <b>ஞ்சை.</b>
					2 2 3 3 4	9 45	7.5	2 6 6	
					4	3	••	1 14 4	
					3	25	**	4 19 0	•
					3	27		3 9 9	•
					3	63	"	2 0 1	நஞ்சைமேல் புக் <b>சை.</b>
					-	-		_	F.5 40

Prevalent rates of rent in cash in the Marungapuri estate, Trichinopoly district—cont.

Dry, garden or wet.		Soll.		•	lass.	Taram	Single oc double.	R. per	ate aci	ю.	Remarks,
							GORDIA.	B6.	۸.	r.	
_						13	Single.	4	0	2	
Wet-cont.	क त वैद्या	••	• •	••	1 1	49		2	6	6	
					1	31	**	3	9	9	
					i	67	11	2	Ö	ĭ	நஞ்சைமேல் புஞ்சை.
					2	14	**	8	3	4	நகுகையை புகுவக.
					2.	50	**	2	ō	ī	
					2	32	"	3	Õ	2	
					3	68	**	ī	9	9	ந <b>்கை</b> மேல் புஞ்கச்.
					3	15	"	2	6	6	20
					3	33	,,	2	6	6	
					3	51	,,	1	9	9	
					3	69	**	1	4	7	ந <b>ஞ்சை</b> மேல் புஞ்சை.
	களர்			٠.	ī	16	**	3	3	4	
		••		•	ĩ	52	"	2	0	1	
					ì	34	,,	3	0	3	
					1	70	,,,	1	9	8	<b>நஞ்</b> சைமே <b>ல்</b> புஞ்சை.
					2	17		2	6	6	
					2	53	23	1	9	9	
					3	35	>,	3	6	6	
					2	71	13	1	4	7	நஞ்சைமேல் புஞ்சை.
					3	18	3.0	2	0	1	
					3	54	22	1	3	3	
					3	36	**	ì	12		
					3	72		0	15	ð	ந <b>ஞ்சை</b> மே <b>ல்</b> புஞ்சை,
	പരിക്കുട		• •	••	1	19		6	6	8	
					1	1	,,	7	3	6	
		·			1	37	**	4	13	0	
					2	20	**	5	9	0	
					2	38	2.8	4	3	4	
					9	21	3 >	4	13		
					3	39	,,	3	9	9	
	sile (i)	••	• •	••	1	22	**	5	9		
					1	40	1,	4	3		
					2 2	23	**	4	13		
					3	41 42	>>	3 3	9	9	
					3	24	92	4	3		
	வெப்பல்				1	4	3,	6	6		
		• •	••	••	2	5	**	5	9		
					-			•	•	40	

Statement showing the amount spent for irrigation sources in the Marungapuri estate.

Serial num- ber.		Faali,			Amount	speni	t.	Serial num- ber-		Pat	al <u>f</u> .		Amount	ape	<b>04.</b>
(1)		(2)			(8)			(1)		(2	)		(3	)	
					28. A.	P.	•						Rs.	▲.	P.
		Aya	n Section							Devastar	ram Sect	ion.			
1	1317		••				4	1	1317	••					
2	1318				635	3	1	2	1318					14	5
8	1319			• •	3,962 1	3 3	3	3	1319	• •			1,467	5	10
4	1320			••	2,894 1	1 4	4	4	1320				202	ıĭ	ŏ
5	1321				2,675	2	3	5	1321	• •	••	• •	770	î	6
ě	1322	• •		• •			4	6	1322	• •		••		•	U
ž	1323			• •		0 1	9	7	1323	•••		• • •	••		
8	1324	• •		• •			7	8	1324				1,097	12	4
9	1325	• •	••	• •			4	ğ	1325	•••	•••	::	474	2	4 2
10	1326	•••	••	••			2	10	1326	• • •			96	6	3
iĭ	1327		•••	•••			ō	īĭ	1327		• •	• •	499	7	٥
12	1328	••	••	••			8	12	1328	• •	• •	••	<b>33</b> 8	-	Ò
13	1329	• •					4	13	1329	• •	••	• •		.4	2
14	1330	• •	• •	••			8	14	1330	• •	• •	• •	159	12	0
15	1331	• •	••	••			ğ	15	1331	• •	• •	• •	880	8	4
	1332	••	••	••			<del>7</del>	16		••	• •	• •		_	
16		••	• •	• •			5		1332	• •	• •	• •	1,159	7	10
17	1333	• •	• •	• •	3,206 1	4	0	17	1333	• •	• •	••	492	8	0
18	1334	• •	• •	• •	0 = 0 = 1			18	1334	• •		• •			
19	1335	• •	• •	• •			1	19	1335	• •			109	0	0
20	1336	• •	• •	• •	665		5	20	1336	• •	• •	• •	937	12	7
21	1337	• •	• •	• •	278		0	21	1337			••			
22	1338	• •	• •	• •		15 l		22	1338			٠,	2,769	15	3
23	1339		• •				0	23	1339		• •	• •	1,358	11	11
24	1340	• •	• •			11	3	24	1340		• •		1.732	6	2
25	1341		• •		4,051	1	4	25	1341		• •		1.468	8	2
26	1342		••		2,529	0	3	26	1342				1.097	ĭ	10
27	1343		••		4,382	11	2	27	1343			• •	1,651	ıĩ	5
28	1344		• •	••			9	28	1344		• •	•••	2,512	6	8
29	1345	•••	••	••	1,343		8	29	1345		•••	•••	883		4
30	1346	•••	•••	••		1Ì 1		30	1346	•••	•••	•••	1,712		10
				• •			_	-			•	••	-, 12	- ^	*^
			Total	••	63,859	2	3				Total	••	24,070	5	0

### Statement showing the accounts which are kept for Revenue Administration and maintained in the Manager's Office.

Serial number.	Account number.	Name of account.
(1)	(2)	(3)
1	1	Monthly cultivation account.
2	4	Current register of darkhasts.
3	5	Current register of relinquishments.
4	6	Current register for transfer of registry.
		Section I—Those received from the Sub-Registrar,
		Section II—Those received from other sources.
5	7	Current register of changes in the classification of lands.
6	8-A	Current register of new survey fields and subdivisions.
7 .	10	Register of beriz deductions.
8	12	Abstract of settlement for each village.
9	11	Abstract of miscellaneous revenue.
9-A	14	Register of villagewar collections.
10	14-A	Abstract of villagewar collections.
11	14-B	Register showing the amount recommended to be written off the accounts.
12	14-D	Register showing the amount written off the accounts.
13	14-C	Register showing the amount of overpayments.
14	16	Register showing the demand, collection and balance for each village.
15	17	Interest account.
16	18	(i) Process register of movable properties.
17	• •	(ii) Process register of immovable properties.
18	19-A	Register of lands purchased in Civil Court sales.
19	19-B	Register of lands purchased in Revenue Court sales.
20	20	Rental statement.
21	22	Register of irrigation works.
22	27	Firks register of forecast of crops.
23	28	Taluk register of forecast of crops.
24	••	Duplicate copies of village A and B registers, village plans and field measurement books.  Other registers prescribed in the Court of Wards Manual are also maintained.

## Statement showing the accounts which are kept for Revenue Administration and maintained by the Village Officers.

		maintained by the village Omcers.
Serial number.	Accoun	
(1)	(2)	(3)
1	. i	Monthly cultivation account,
2	î-A	Monthly cultivation account showing area cultivated under different crops,
3	2.	Adangal.
4	3	Register of changes.
5	4	
ě		Statement showing the amount remitted.
•	٠,	(α) on account of pannai lands.
		(b) on account of bought-in lands.
7	6	Statement showing the amount levied for the charge of water.
8 -	7 .	Statement showing the miscellaneous revenue cessable.
9		Statement showing the miscellaneous revenue not cessable.
10		Statement showing the cess levied on the service doors enjoying maniyam lands.
11	8	Register of irrigation works.
12	10	Register of individualwar holdings.
13	11	Abstract of miscellaneous revenue.
14	12	Abstract for individualwar demand.
15	13	Register of daily collections maintained by village headman.
16	14	Individualwar ledger.
17	14-A	Abstract of demand, collection and balance of each holding.
18		Statement showing the amount to be written off the accounts.
19 20	14-C 15	Statement showing the overpayments.  Remittance list.
20 21	16	Demand, collection and balance of each holding.
22	17	Interest account.
23	20	Rain account.
40	20	Registers.
A Regis	ter—Surve	ey and Settlement Register.
B Regis	terServi	ce inams granted to devasthanam servants.
C Regist	er—Derki	hast Register.
D Regis	terKegu	ster of long-term leases.
-		ional assignments.
SUPPOV P	ecorde—'	

Survey records—

(a) Field measurement books.

(b) Village plans.

## Statement showing the demand, collection and balance under rent for fasli 1346.

	Namber and 1	na Me	of villag	e, .		Faali.	Demand	Collection.	Balance
	(1	L)				(2)	(8)	(4)	(2) Datamon
		•					RS. A. P.	RS. A. P.	28.S. A.
1	Vembanur					1346	2,266 1 10	1,785 10 3	480 7
3	Nabagudi .			• •		1346	263 12 11	263 12 11	
	Rakkampatti		• •	• •	• •	1346	702 9 10 1,430 14 · 9	641 15 7 918 15 0	60 10
	Ayar Pudupatti		• •	. • •	• •	1346 13 <b>4</b> 6	270 15 2	$918\ 15\ 0$ $225\ 5\ 5$	511 15 45 9
	Nadayipatti Kannukali		• •	• • •	• • •	1346	761 12 2	569 4 10	192 7
	Palathupatti	• •			• •	1346	719 15 7	460 9 4	259 6
	Kodumbapatti					1346	1,465 12 4	819 15 9	645 12
	Vairampatti			• •		1346	18 8 5	13 12 4	4 12
	Thenur	• •	• •	• •	• •	1346 1346	1,643 10 7 519 1 3	1,557 4 2 480 15 11	86 6 38 1
	Murukkapatti Madukarampatti		• •	• •	• •	1346	456 4 2	261 10 4	194 9 ]
	Mettupatti		• •		• •	1346	222 13 5	157 13 1	65 0
	Perampatti			• •		1346	677 6 0	480 10 8	196 11
	Pudukudi	• •	• •	• •	• •	1346	173 2 9 591 0 11	113 15 6 480 5 4	59 3
	<u>Kavandampatti</u> Akkulampatti	• •	• •	• •	• •	1346 1346	591 0 11 286 11 11	480 5 <b>4</b> 223 <b>4</b> 5	110 11 63 7
	Valanadu	• •	• • •	• •	• • •	1346	1,090 10 2	966 13 11	123 12
	Palakurichi	• •	• • • • • • • • • • • • • • • • • • • •	• •	• • •	1346	137 0 9	119 10 1	17 6
	Sirangampatti					1346	536 10 7	378 8 1	158 2
i	Palakurichi	• •	• •	• •	• •	1346	1,231 8 0	1,051 0 7	180 7
	Kalingapatti	• •	• •	• •	• •	1346 1346	2,174 13 5 809 3 3	1,797 2 11 692 0 3	377 10 117 3
	Keeranpatti A. Porudai	• •	• •	• •	• •	1346	1,906 7 6	1,431 8 4	474 15
	Palwangi	• •	• • •	• •	••	1346	825 10 11	740 4 9	105 6
	K. Palwangi			• •		1346	741 5 10	679 3 4	62 2
	Vellayakompatti		• •	• •	٠.	1346	590 12 6	570 12 1	20 0
٠.	Valasupatti	• •	• •	• •	• •	1346 1346	454 10 0 380 3 10	378 7 0 366 13 11	76 3. 13 5
	Etidapatti Vaguttawarpatti	٠٠.	• • •	• •	• • •	1346	335 11 6	326 14 4	8 13
	Menickayur	• •	• • •	• • • • • • • • • • • • • • • • • • • •	::	1346	713 5 6	486 2 4	227 3
	Mahebpatti			• •		1346	209 15 0	124 9 7	85 5
	V. Edayapatti	• •		• •	• •	1346	534 6 7	378 0 2	156 6
	Phottiyapatti	• •	• •	• •	• •	1346 1346	1,433 1 0 839 10 6	1,121 10 1 666 3 5	311 6 1 173 7
	Fadanur Amanabbarpatti	• •	• •	• • •	• •	1346	1,645 14 10	1,537 1 5	108 13
	Kannivadugapatti		• •	• • •	• • •	1346	1,446 4 8	1,354 1 8	92 3
	Chirunallapatti		• •			1346	3,018 0 6	2,443 <b>4</b> 6	<b>574 12</b>
	r. Edayapatti		• •	• •		1346	1,622 8 6	1,490 5 9	132 2
	Calanbadi	• •	• •	• •	• •	1346 1346	785 12 7 182 12 0	646 15 4 159 15 3	138 13 22 12
	ethupatti Adanapparai	• •	• •	• •	• • •	1346	420 6 0	354 9 3	65 12
	Muthalvarpatti	• •	• • •	• •	• • •	1346	741 14 8	650 7 8	91 7
	farugapuri	• •		• •		1346	875 5 8	769 2 5	106 3
	Kollahanpatti	• •	• •	• •	• -	1346	884 15 9 434 1 4	762 3 7 365 14 <b>6</b>	122 12
	Velakurichi Venkattayapatti	• •	• •	• •	• •	1346 1346	285 4 0	365 14 <b>6</b> 215 13 4	68 2 69 6
	Adaickampatti		• • •	• • •		1346	545 14 6	492 7 4	53 7
	Nallur			• •		1346	1,068 2 10	657 13 2	410 5
	Pomampatti		• •	• •		1346	2,058 15 0	1,502 15 8	553 15
	M. Edayapatti	• •	• •	• •	• •	1346	448 12 1 391 2 3	395 12 2 349 12 1	52 15
	Vadavanpatti	• •	• •	• •	• •	1346 1346	391 2 3 193 5 5	349 12 1 82 5 10	41 6 110 15
	Alagapuri Palayapalayam	• •	• • •	• •	• •	1346	352 14 1	312 12 11	40 1
	Akkiyanpatti	• •	• • •		• • •	1346	451 2 4	428 4 5	22 13
7	luthupatti		• •			1346	266 9 10	236 5 1	30 4
	Valayapatti	• •	• •	• •	• •	1346 1248	412 12 0 628 3 7	390 11 0 518 2 3	22 1
	Adikaram	• •	• •	• •	• •	1346 13 <b>46</b>	628 3 7 998 8 6	518 2 3 994 6 9	110 1 4 1
	Sevandanpatti Marudanpatti		• •	• • •	• •	1346	341 0 11	283 11 1	57 5
	Chethar		• • •			1346	1,140 3 3	876 15 5	263 3
2	Alampatti					1346	626 0 11	554 12 5	71 4
1	Jsilampatti	• •	• •	• •	• •	1346	660 3 3	347 7 7 116 10 3	312 11
	Manpachanpatti	• •	• •	• •	• •	1346 1346	180 7 10 103 14 11	116 10 3 46 9 3	63 13 57 5
	Ammapatti Lebbanayapatti	• •	• • •	• •	• •	1346	492 7 0	384 0 6	108 6
-	Nattarpatti			• •		1346	191 10 5	186 0 3	5 10
1	Siganpatti			• •		1346	292 10 1	236 4 8	56 5
	Palarpatti	• •	• •	• •	• •	1346	398 10 9 905 12 2	333 10 11 807 5 <b>6</b>	64 15
	Sevalpatti Melur	• •	• •	• •	• •	134 <b>6</b> 134 <b>6</b>	905 12 2 840 6 7	751 11 3	98 <b>6</b> 88 11
	neiur Karadipatti		• •	• •	• •	1346	689 2 2	621 10 7	67 7
	Kanyanagapatti		• • •			1346	1,648 7 7	1,421 9 2	226 14
	Pidapapatti					1346	716 7 5	713 14 0	2 9
	Konnapatti	• •		• •		1346	75 7 8	75 7 8 317 7 10	11 8
	Malampatti	• •	• •	• •	• ,•	1346 1346	329 0 1 540 0 11	317 7 10 538 8 2	11 8 1 8
	(kkamkorikiat Ammachatram		• •	••	• • •	1346 1346	1,390 8 4	1,216 2 0	174 6
	Endapalli	• •	• •	• • •	•	1346	1,244 4 1	1,186 5 0	57 15
	mrremely							015 0 5	45 0
) ]	Kankorkia	• •	• •			1346	962 15 11	917 6 5	45 9

## Statement showing the particulars of demand, collection and balance under rent in whole inam villages.

	Number end	l	# Alba11	h						Particul:	ars o	e			
	Number and	LIMINE	I FUE ATT	lage.			Den	and		Colle	Hot	L.	Bal	aDC	-¬
		(1)					(2	)		(8)			(4	,	
							R9.	A.	P.	RS.	A.	P.	RS.	A.	P.
2	Uthukuli						1,411	1	10	1,210	9	3	200	8	7
6	Unaiyur						674	10	2	562	1	8	112	8	6
101	Puthakudi						329	10	1	200	11	ì	128	15	Ū
102	Kappagudi						415	5	6	293	9	10	121	11	8
103	Kaninaripatti		• •				150	2	0	130	14	9	19	3	3
11	Vairampatti						1,099	13	8	813	13	2	286	ō	_
15	Kurumbapatti						127	3	2	127	3	2			-
33	Kodambarai					• •	407	11	7	405	13	7	1	14	0
19	D. Poruari						597	3	9	523	11	0	73	8	9
28	Kallipatti						444	11	3	417	13	4	26	13	11
32	Sathambadi						457	9	8	434	13	6	22	12	
41	Koilpatti					٠,,	130	2	1	95	3	4	34	14	9
56	Malaikattipatti						255	13	9	241	10	4	14	3	
57	D. Pudupatti						520	12	9	496	13	11	23	14	10
95	Soraickapatti					••	224	6	8	218	11	10	5	10	10
96	Karumalai						558	6	2	420	15	i	137	7	
64	Dalavoipatti	• •		• •			218	15	11	200	13	5	18	2	8
68	Dalavoipatti	• •				• •	246	12	8	201	12	10	44	15	10
97	Maniyankurichi	••	••	••	• •	••	656	3	8	<b>6</b> 5 <b>6</b>	3	8			
					Tota	al	8,926	12	4	7,653	в	9	1,273	5	7

### Bagalur Estate.

- 1. No rent is paid in kind; the existing rates have been in force since the introduction of paimash accounts.
- 5. All the accounts prescribed in the Court of Wards Manual are being maintained and jamabandi is being held yearly at which check memoranda in the prescribed form are drawn up and the defects rectified.
  - 9. There are no forests in the estate.
  - 10. There are no home-farm lands in the estate.
- 11. The estate was surveyed in 1901 at the cost of the estate. The sanad of the Polayagar is not available in this office.

	St	ater	nent sho	wing	g the	э со	ndition prevailing in	n zamindari and prop	rietary aı	eas of	the Bagalur estat	e. Salem d	listrict. Hosur talı	ık.		
п ф.р. пт—50-а	Name of taraf.		ate of rent prevailing in signs in the seatte will boular reference to evolu-	grown and the quality or the gold and facilities for irrigation, etc. The rate since which the	ting rate of rent have been orce and their prior history		Any customary levies or tessons collecte by the samindars or proprietors.	The number of tanks and other water sources in the estate and their condition. The amount sprut by the zamindars or sources. The extent of sach sources. The extent of tank-bed which have been assigned for cutilvation.		The extent of waste land that has been assigned for cubiva- tion since 1908.	The total demand and colloction ( from each village in the catate.	Whether and if so how many of the patted and the rule their potts and and the rate or amount the pattedar realize by such subletting.	The prevailing rate of rent in , insura, agrainarans or shrotri-yams with in the estates.	the extent of private land whether it is old or of a recent origon and if so the nature of the acquisition.	Thether survey has been done in the estates and if survey was made whether it is a private or a Government,	Bagalur Estatt]
			Item 1 of refer	Come ence.	uitte <b>e</b>		Item 2 of the reference.	Item 3 of the Committee.		Item 4.	Item 6.	Item 7.	Item 8.	Item 10.	Item 11.	LA.
	1 Analeri teraf		Wet rate— Highest Lowest Dry—		88. A 6 4 3 12	0	Cesses at 111 pies per rupee is being collected on the total rentals.	1 Analeri small tank 2 Analeri big tank	:: ::	10.00	Demand 2,153 15 Collection 1,977 11	P. 9 Nil. 0		••	1901	NDH
	•		Highest Lowest	• •	2 4 1 8	0		Assignment of tank-bed lands-								)L
		•				·		Amount spent towards repairs:  Analeri big tank— Year.  1920	Amount.  BS. A. P.  350 0 0  1,293 0 0  675 0 0  40 0 0  750 0 0  100 0 0  122 0 0	•			•			LANDHOLDERS' STATEMENTS
	2 Ballyanepalle teraf		Wet rate— Highest Lowest Dry rate— Highest Lowest	:: ::	7 8 3 12 1 12 1 0	ŏ	Do.	Four dasabandam tanks—  1 Balinganapalle dasabanda  2 Alur dasabandam tank,  3 Penam dasabandam tank,  4 Dennipalle dasabandam ton the same tank tank tank tank tank tank tank tank	ank,	••	Demand . 2,088 1 8 Collection . 734 12 8	3 Nú.	Paimach rate is being adopted.	NII.	1901 Metate's cist.	_PA
	3 Battavanipalle tara		Wot rate— Highest Lowest Dry rate— Highest Lowest		6 4 3 2 2 0 0 6	0	Do.	Eight tanks— Ratate tanks— 1 Buttavarapalle, 2 Pitchuguntalapalle, Dasabandam tanks— 1 Mutingampalli dasabandam tanks— 3 Oddanalli dasabandam tanks— 4 Mallasandiram dasaband 5 & 6 Jogipalle and Satural tanks— No assignment of tank-bed land danunt spent towards repairs of Pitchuguntlapalle tank— Year.	am tank. ank. ank am tank. mannapalle nks.	258-6	Demand 2,092 5 Collections 1,075 2	6 NII. 9	Do.		1901.	RT III
								1925 1926	RS. A. P. 630 0 0 37 0 0 201 0 0	٠						369

Statemen	nt showing the cond	lition prevailing in z	amindari and proprietary areas	of the I	Bagalur estate, S	alem dist	rict, Hosur taluk	-cont.	
Name o Staraf.	The rate of rent prevaling in villages in the cetate with particular reference to crops grown and the quality of the soil and facilities for striggtion, etc.  The rate since which the existing rate of rent have been in force and their prior history.	Any customary jevies or cesses collected by the zamindars or proprietors.	The number of tanks and other water-sources in the estate and their condition. The amount spent by the gainingsrs or proprietors on the maintenance fank bed which has been assigned for cultivation.	The extent of waste land that has been assigned for cultiva- tion since 1808.	The total demand and collection from each village in the estate.	Whether and if so how many of the pattadars subjet their pat- tadar lands and the pattadar amount the pattadars realized by such subjetting.	The prevailing rate of rent in inama, agrahavama or shrobri. yams with in the estates.	The extent of land private, whether it is old or of a recent origin and if so the nature of the acquisition.	Whether survey has been done in the estates and if survey was made whether it is a private or a Government survey.
	f Item 1 of Committee reference.	Item 2 of the reference.	Item 8 of the Committee.	Item 4.	Item 6.	Item 7.	Item 8.	Item 10.	Item 11,
4 Budutupalle taraf	Wet rate— Highest 7 0 6 Lowest 2 0 6 Dry rate— Highest 2 0 6 Lowest 0 6 0	Gesses at 11t pies per rupes is being collected on the total rentals.	Dasabandam tanks, 2—  1 Thimmappa Naickeneri.  2 Kanimangalam tank, Both the tanks need repairs. Assignment of tank bed lands—1.53 acres.	40-00 D Col	emand 2,011 14 lection 1,375 10	P. 5 N11. 7	Dry rate-	0 0 0	1901.
5 Bagalur taraf	Wet rate— Highest 8 0 0 Lowest 2 8 0 Dry rate— Highest 2 8 0 Lowest 0 12 6	Do.	Retate tanks—  1 Naganeru tank 2 Madigai eri. 3 Jimangaism tank, Kodigai tanks— 1 Puuttalaman tank needs repairs. 2 Lingapuram tank in good condition. Assignment of tank bed lands—2-46 acres. Amount spent towards repairs to tanks.  Jimangalam tank—  RS. A. P.  Year.  1926		mand 2,261 <b>7 7</b> dection 1,418 <b>7 6</b>		Paimesh rate of asset ment is being collect by the inamdars.	<b>:-</b>	1901.
6 Belattur taraf	Wetrate— Highest 7 8 0 Lowest 4 8 0 Dry rate— Highest 1 12 0 Lowest 6 8 0		Betate tanks—  1 Belattur tank  2 Beblapuram tank needs repairs.  Dasabandum tanks—  Kunnagowndan erl.  Assignment of tank bed lands—0.50 acre.  Repairs to Betatur tank.  Year.  Amount.  RS. A. P.	185·07 De Col	mand 1,041 9 7 lection 784 1 6	Nil.	Old patmash rate being adopted by ti inamdar,	is	1907.
7 Hettubudi taraf	Wetrate— Highest 7 14 6 Lowest 8 10 6 Dry rate— Highest 3 0 8 Lowest 6 4 6	i .	1928 1,160 0 0  Dasabandam tank— Siddareddi Dasabandam eri needs repaire. Assignment of tank bed landa—0.73 acre.	7-48 De Co	mand 1,415 8 5 lection 1,272 2 9		No lane village.	·· ··	1901.

8 Maliastipuram tara	ſ	Wet rate— Highest Lowest Dry rate— Highest	::	1	8	ollected on the rentals.	e is being he total	Ramaniyan kodigai tank needs repairs Assignment of tank hed lands—Nil.	14-57	Demand Collection	••	436 15 896 16		Nil.		1 8 0		•	1901.	Bagalur Estate]
9 Meleverapalle tara f	••	Lowest Wet—Nil. Dry rate— Highest		1	10 12	D ₀ .		No tanks Assignment of tank bed lands—Nil.	16-26	Demand Collection	::	611 7 587 11		••	Lowest Paimash rate adopted by th	is being		•	1901.	r Est
10 Ichchanguru taraf	••	Lowest Wat rate — Highest Lowest Dry rate — Highest Lowest	••	7 1 2	0 0	Do.		Retate tanks— Valliagrahayam tank. Dasabandam tanks— Ichchanguru upper and lower tanks. Chokkanathapuram tank, Usthalapalli tank in good condition. Assignment of tank bedlands—20.94 acres.	••	Demand Collection	:: 1	,992 10 1,366 1	11 2	Ril.	Paimashrate of is being ado inamdar.	assess me pted by t	ent he	••	1901.	
11 Mutralitæraf		Wet rate— Highest Dry rate— Highest		8 2	0			Amount spent towards repairs to tanks.  Valliagraharam tank— BS. A. P. 1928	60-0 <u>0</u>	Demand Collection		2,072 1,265 1		••	Wet rate  Dry rate  Highest  Lowest	5 0 ( 1 8 ( 1 4 (	D	<b>.</b> .	1901.	LANDHOLDERS'
• 12 Palavanapalli taraf	••	Wet rate— Righest Lowest Dry rate— Highest Lowest		2	7 (4 (1º (1º (1º (1º (1º (1º (1º (1º (1º (1º	on the total rent	ls Censes	5 Ajjappan eri. 6 Ponasanammen eri. 7 Sinnagonda eri. Nos. 1 to 4 require repairs. Assignment f tank bed lands —1-45 acroe. Estate tenks— 1 Kalayayaham estate eri. 2 Eriappen etate eri. Dasabandam tanks— 1 Palayanapalli Nanjaigowndan Dasabandum tank. 2 Adayanapalli Nanjaigowndan Dasa-	Nil.	Demand Collection		498 <b>4</b> 095 <b>1</b>			Wet rate— Nil.• Dry rate— Highest Lowest	1 4 0	1		1901,	RS' STATEMENTS
18 Thummanapallitare	v.	Wet rate— Highest Lowest Dry rate— Highest Lowest	••	2 1	8 (12 (12 (12 (12 (12 (12 (12 (12 (12 (12	the total rentals	evied on	bandum tank.  3 Adavanapalli Puttappanayken Dasabandam tank.  4 Alanatham Siddagowndan tank.  The above tanks are not in good condition and need repairs.  Assignment of tank bed lands—4 18 acres.  Thum manapalli tank in good condition.  Mugalapalli Dasabandam tank needs repairs.  Assignment of tank bed lands—Nil.  Amount spent towards repairs to tank.  Thummanapalli tank—  1928  560 0 0  1931  1,350 0 0	8-05	Demand Collection	••	734 4 677 8			Wet rate— Highest Dry rate	8 0 0			1001.	ENTS-PART III

Letter from M.R.Ry. Rao Bahadur K. C. Manavedan Raja Avargal, Collector of Guntur, to the Secretary to the Madras Estates Land Act Committee, dated 7th January 1937, No. R.C. B.6-9265/37.

There are no estates under the management of the Court of Wards in this district.

## Representations to the Committee, by A. S. Sesha Ayyangar, Manager and Agent, Peraiyur Zamin, Tirumangalam taluk, Madura district, South India.

I request the committee to take into kind consideration the following defects in the application of the Estates Land Act and grant remedies:—

- (1) Application by ryots to redress grievances.—In all cases in which the ryots are allowed to apply to the Collector for redress of any grievance they approach him without previously representing any such grievance to the landholders, taking them by surprise. It is necessary that proper representations be made to the landholder in the first instance so that they may be able to understand what their real grievances are, and grant remedies. It is only on their decision that any appeal may be made to the Revenue authorities. So a provision may be made in the Act to that effect. The ryots shall also assist the landholder in the matter of inspection and enquiry, and produce records, if any required, just as is being done in Government offices. On their decision an appeal may be taken to the Collector.
- (2) Encroachments.—Encroachments on tank-beds, channels and other non-communal and communal porambokes should be dealt with by the Collectors, but the Collector shall have no power over the soil since the landholder is its owner.
- (3) Bought-in lands.—In the bought-in lands the previous ryots trespass on them even after eviction and delivery of possession to the landholder, and this must be penalized. The least premium payable by any applicant for reassignment of the said lands must be the amount for which the land was sold with subsequent costs and rents for the subsequent faslis, as in many cases the royts connive together and offer no bid, when sold in public auction.
- (4) Contribution for repairs to irrigation works.—In the case of repairs to tanks, when necessity arises for repairs at an abnormal cost owing to heavy breaches far beyond the ordinary causes, the ryots holding wet, may be called on by the land-holder to contribute a reasonable proportion of the cost. In case of disagreement the contribution may be fixed by the Collector whose decision shall be final. The system of contribution is in vogue even in Government villages.
- (5) Exchange of pattas and muchilikas.—The landholders are required to tender pattas and have the muchilikas exchanged every year. Notwithstanding the enormous labour, time and trouble in the preparation and tender, the ryots generally refuse to receive them in time, and say that they would pay the rent in the first instance and then receive patta, their main object being to escape distraint of movables and attachment of immovables. To resort to Revenue courts for the exchange against each and every ryot separately involves loss of time and money every year. Express provision may be made in the Act that a patta once tendered carrying a specific rent and once accepted shall be in force till another patta is issued with varying rent, irrespective of the number of years in the interval.
- (6) Transfer of pattas.—Patta transfer applications received from the Registration department do not contain the required particulars as to how he derived right, title and interest from the pattadars. The boundaries in the paimash numbers and extents also differ. In Peraiyur estate there are several instances of this kind. In two cases fresh documents had to be executed on consultation with the Zamin office. In two cases there had been sale-deeds in existence for twenty years and upwards the pattadars pleaded that the original transaction was only a benami and colorable one and should not be acted on. Transfers were refused. To avoid all these difficulties it is necessary that an enquiry be made. Notices were sent to the transferer and transferee and pattadar. None turned up in good many cases. In all such cases the names of the transferees had to be ordered in the pattas jointly, since the applications tantamount to notice of transfer in

- all legal proceedings. This course create additional difficulty in collection. To remedy these the parties should be required to appear in the zamin office and furnish the required informations. For this purpose transferees shall be required to deposit in cash necessary process fees at the scale prescribed by Government for service of notices and obtain receipt. Adangal accounts with inter-leaves may be furnished to the Registration department to carry out changes as in the case of Government settlement registers.
- (7) Publication in the district gazette.—In the case of attachment of immovables the amended Act requires the publication of notices of sale in the district gazette. The cost of publication comes to Rs. 10 and more as the case may be. No ryot has any access to the district gazette nor is able to send for it. This system may be discontinued. Even in the case of attachment of immovables in the execution proceedings on the decrees passed by Revenue Courts the law as present requires the publication of similar notices in the district gazette under section 132. Registered postal notices with acknowledgments will serve the purpose. Section 132 may be omitted.
- (8) To go with bought-in lands.—In case of delivery of possession of the lands after sale orders for delivery are generally sent to Revenue Inspectors who take their own time for execution on account of their other onerous and more important duties. So a special staff may be appointed either permanently or temporarily according to requirements solely for this purpose and Revenue Inspectors should not be deputed except in rare cases.
- (9) Village officers.—Prior to the permanent settlement in 1802 the zamindars had complete control over every branch of administration including magistracy and police, and in fact, they were exercising sole authority. Contentment prevailed throughout. Any discontented individual approached the ruler and got redress: In the permanent settlement regulation many of their powers were curtailed. Under the regulation, the zamindars were required to maintain the established number of karnams to whom lands in large extents were endowed for service. In almost all such endowments the lands included both the kudivaram and melvaram rights which the zamindars then had. Under Regulation XXIX of 1802, the duties of the karnam to be performed to the landholder, the Government and the ryots have been well-defined. The karnams were rendering service sincerely and faithfully till the passing of Act II of 1894 and even afterwards, till they were paid by Government by the imposition of quit-rent and village-cess on the land emoluments. This imposition was necessitated as the Government found that they could not exact sufficient work from the karnams to the required extent. Instead of having a separate establishment for their purpose by paying it from funds raised they appointed the same karnams and appointed strangers also as necessitated in the grouping of villages. Had the karnams already enjoying emoluments been not so appointed by Government, they will continue to discharge their duties as usual to the zamindar and there would have been no room for complaint. In this case it is the Government that should be considered to be the intruder upon the rights of the zamindar. The original state requires restoration. As regards alienation made by karnams without the sanction of the landholders must be resumed and regranted to the zamindars by the Collector himself without resorting to civil courts. Quit-rent imposed on such lands by Government will then of course be payable by the zamindars themselves. In such cases it is the Government that must have chosen a proper person for the post and have him under its complete control. Now the karnams or servants under two masters and both the Government and the zamindars suffer badly, and the karnams also. The duties to be performed to Government are growing heavy in various ways owing to changes of policy of administration and these are unavoid-
- (10) Nattamaigars or Maniagars.—These are the agents entrusted with collection duty and are endowed with land emoluments as in the case of karnams. The Government had almost nothing to do with their services. So, their whole time was being devoted in collection of rents for the zamindar. The Government have imposed quit-rents on these lands also. The post of the village munsif was till then only a honorary. By encroachment on the zamindar's exclusive right and by clubbing of several many villages the village munsifs are now paid under the name of headman. Though it may not be contented about the imposition of quit-rent, in this case, a separate person ought to have been chosen by the Government without interfering with the establishment of the zamindar. The alienations must be resumed and regranted to the zamindars as suggested in the case of karnams.

(11) Kavalgars.—For the services rendered by the Kavalgars land emoluments were granted both for performance of police duties and assistance in collection. Instruction of Government also requires rectification to an extent in part.

Though the Board of Revenue on taking consideration of all the above circumstances had been pleased to define the duties of karnam, headman and kavalgar to the zamindar as stated in the appendix to paragraphs 5 to 7 of the Standing Order No. 147 of the Board of Revenue and enumerating the several accounts to be maintained the establishment do generally neglect their duties towards the zamindars on account of various reasons such as want of time owing to the important and onerous duties to the Government, unnecessarily and even for trifling causes their being called on to attend taluk and other offices. Unwillingness on their part simply for the reason that they are paid by the Government, disobedience to the above orders of the Board of Revenue with a view to have unlawful gain for themselves and bring wrongful loss to the zamindar is also another reason. All these can easily be avoided by appointing a separate establishment for the Government leaving the zamindar and his establishment to their original state. As regards entrusting collection to village panchayats it is necessary that in the interest of the zamindar they must have their own establishments out of the control of the Board. At present many of the village munsife are not up to the mark and inefficient to discharge duties entrusted to them. So persons who have passed at least S.S.L.C. examination trained to this required standard must be appointed.

In this view the zamindars must be left to himself in all his concerns without interference of Government.

### Memorandum by the Zamindar of Turaiyur, Trichinopoly district.

1. In this Zamin cash rent is in vogue all along and the rates of rent have been fixed in 1802-03, with reference to the quality and yielding ability of the soil of each field and under each soilwar, there are four classifications with different rates of rent. For a second crop grown on wet lands half the wet assessment alone is charged. For a third crop grown on wet lands three-fourth of the second crop wet assessment is demanded. As regards garden lands number and nature of crops raised has also been taken into consideration, in fixing rent. Special rates have been fixed for betel, turmeric (மஞ்சன்), Karanai rcot (கருண இழங்கு). The above special rate crops are rare and confined only to a few cents around wells. The rates so fixed still continue without any alteration or dispute between the tenants and landholder. "Peshkash" has been fixed on the basis of the above rates of rent.

For rates of rent vide Statement No. 1.

- 2. No customary fee or cess other than rent is collected from the ryots.
- 3. Vide Statement No. 2.
- 4. 461.60 acres.
- 5. Vide Statement No. 3.
- 6. Vide Statement No. 4.
- 7. Vide Statement No. 5.
- 8. Vide Statement No. 6.
- 9. Vide Statement No. 7.
- 10. Vide Statement No. 8.
- 11. Surattur, Vijayapuram and a portion of Tursiyur and Ammapatti totalling to acres 262.30 cents, were surveyed through Government in the year 1925-26.

The other villages are not surveyed: paimash extent and numbers are in vogue.

Note.—Statements 1 to 8 mentioned above are annexed herewith.

#### General.

I enclose herewith a copy of my Sannad-I-Milkiyat Istimrar granted by the Government duly signed by me.

My zamin is an impartible estate under Act II of 1904.

STATEMENT No. 1. Statement showing the rates of rent prevailing in villages in the Estate of Turaiyur, Musiri taluk, Trichinopoly district.

Ħ			Wet (t	an)	cs).		Gat	rden (we	lls).	_		Dri (ma	navarj	).	_		Whether	Nature	and number of crop	raised.	which the existing rates of rent have	the rent was	Ę
Q.P. 1	No, and name of the village. (1)		Taram and quality of the soil, (2)		Bate per acre		Tatam a quality the sc		Rate per ac	re,		Taram and quality of the soil. (4	) -	Bate er so	re,	k	rent is paid in ind or in cash. (5)	Wet.	Garden.	Dry.	been in force and their prior history (7)	and if so, when and how ?, (8)	4
n—51	Turaiyur	•	Karisal . Seval . Manal .	,	88. A. 10 12 8 6 6 5 4 11	3 0	No the	afam.	10		8	Karisal Seval Manal Kalar	••	1	0	3 3 0	Rent is paid in cash from time immemorial	Ragi. Cholam. Kambu. Plantains. Gingelly. Varahu. Turmeric. Groundnut. Sugarcane. Cotton. Chillies. Thinai. Kadaikanni. Sweetroot. Onions, etc. 2 crops a year Occasionally	Paddy. Ragi. Cholam. Kambu. Plantains. Varahu. Tobacco. Turmeric. Sugarcane Cotton. Chillies. Thinai. Samai. Kadaikanni. Sweetroot. Gingelly. Castor seeds. Groundnut. Onions.	Paddy. Cholam. Kambu. Varahu. Samai . Caster seeds. Gingelly. All grams. Groundnut. Cotton, etc. One crop a  year. In well por- tions two crops a year	During final settlement in the year 1802-03.	Never enhanced. The same rates fixed in 1802-03, still continue with-out any change or dispute by both tenants and lancholder.	
	Surathur .	•			10 1: 8 6 6 4	; (	ייייי	aram.	10	3	8	Karisal Seval Manal Kalar	••	2 1	0 8	3 3 0	Do.	three crops. Do.	Do.	Do	Do.	Do.	į
	Kilakkuvadi .		Seval Manal	•••	6	2 8 8 3 5 (	} 1	Do,	10	3	6	Kalar Karisal Seval Manal Kalar	••	1	  8	9	Do.	Do.	Do.	Do.	Do.	Do.	
	Keeramboor		Seval Manal	•••		9 ( 8 (		Do,	10	3	6	Karisal   Seval   Manal   Kalar	••	2	11 0	6 3 9	Do.	Do.	Do.	Do.	Do.	Do.	1
	Maruvattur	••	Karisal Seval Manal	•••	8	1 (6 6 (6	} 1	Do.	10	3	6	Karisal   Seval   Manal	••			0' 3 6	Do.	Do.	Do.	Do.	Do.	Do.	1
	Murugur	• •	Karisal Seval Manal	• • •	7 : 5 1:	) ( 7 ( 5 (	) } }	Do.	10	) 4	. 0	Kalar   Karisal   Seval   Manal	••	2 2	12 12 4	9 3 0 9	) Do.	Do.	Do.	Do.	Do.	Do.	
	Sirunatham	••	Karisal Seval Manal	• •	7 6	•			10	3	6	Kalar   Karisal   Seval   Manal	••	2 2 2	5 0	9 6	Do.	<b>.Do.</b>	Do,	Do,	Do.	Do.	!
			Kalar	• •	•	•	j					.) Kalar	• •	1	10	6	,				· .	1000	

	Wet (tanks)	Garden (wells)	Dry (manavari).		Nature and	number of crops	raised.	Date which the existing rates of rent have	Whether the rent was enhanced and if so,	
o. and name of the village.	Taram and Rate quality of per acre. the soil.	Taram and Rate quality of per acre. the soil.	Taram and Rate quality of per sore. the soil-	Whether rent is paid in kind or in cash  (6)	Wet	Garden. (6)	Dry.	been in force and their prior history. (7)	when and how. (8)	
(1)	(2) 28. A. F.	(8) RS. A.		P.		•		•		
Perumalpalayam.	Karisal 10 12 Seval 8 16	3 \ 3 \ No taram 10 3	Karisal . 2 11 Seval . 2 0 Manal . 1 8	3 3 0 Do.	Do.	Do.	Do.	Do.	Do.	
ikkathamboor.	Kalar	6 \ \ \ \ \ \ \ \ \ \ \ \ \ \ \ \ \ \ \	Kalar . 1 2 Karisal . 3 6	6			_	<b>T</b> D :	<b>T</b> -	
	Seval 6 5	3 Do. 10 3	6 Seval	6 Do.	Do.	Do.	Do.	Do.	Do.	
enkatesapuram.	Karisal 10 12 Seval 8 6	3 3 Do. 10 3	Karisal . 2 4   Seval . 2 1   Manal . 1 15	9 3 6 Do.	Do.	Do.	Do.	Do.	Do.	•
ladhurapuri	Kalar 4 11 Karisal 10 12	0 ) 3 }	Kalar 1 13 Karisal 2 9	3 } 9 { Do.	Do.	Do.	Do.	Do.	Do.	
	Manal 6 6 Kalar 4 11	Do. 10 3	Manal . 1 11 Kalar . 1 4	3 3	Do.	20.	20.			
oviadapuram.	Seval 8 6	3 3 0 Do. 10 3	Karisal 2 11 Seval 2 0 Manal 1 8	3 3 0 Do.	Do.	Do.	Do.	Do.	Do.	
ingalandapuram,	Kalar 4 11 Karisal 10 12	0 } 3   Taram 1 11 4	Kalar . 1 2 Karisal . 2 9 Seval . 2 2	9 J 6 \ Do	Do.	Do.	Do.	Do.	Do.	
	Manal 6 5 Kalar 4 11	0 Taram 2 8 7	0 Manal 1 11 Kalar 1 3	3 \ Do. 6 \ \ 3 \ \ 3 \ \ \ 3 \ \ \ \ \ \ \ \ \	Do.	<b>100</b> ,	20,	20.		
mmapatti	Karifal 10 12 Seval 8 6 Manal 6 5	$\begin{cases} 3 \\ 3 \\ 0 \end{cases}$ No tharam. 10 3	Seval 2 0 Manal 1 8	3 Do.	Do.	Do.	Do.	Do.	Do.	
ijayapuram	Kalar 4 11 Karisal 10 12	0) 8) 3) Do 10 %	Kalar 1 2   Karisal 2 11   Seval 2 0	9 ] 3 3 3 Do.	Do.	Do.	Do.	Do.	Ďо.	
31.	Manal 6 5 Kalar 4 11	3 Do. 10 3	Manal . 1 8 Kalar . 1 2	§ <b>5</b>	20,	20.	20,		•	
ardharaja- puram,	Karisal	} Do. 7 10	6 Seval 2 11 Manal 2 0	5 Do.	Wet lands Nil.	Do.	Do.	<b>D</b> 0.	$\mathbf{Do}_{\bullet}$	
engadathancor.	Kalar Karisal	}	Kalar 1 8   Karisal 2 11   Seval 2 0	6 } 3 } 3 { Do.	Wat arons	Do.	Do.	Do.	Do.	
	Kalar	0 Do. 9 11	Manal 1 8 Kalar 1 2 lands also in villages whe	9	Wet crops.					

REMARKS.—There are some compound lands, i.e., sign controls, sank, also in villages where fixed rent is prevalent for the field. If water be taken for cultivation from water sources, sank, river, stream, etc., to dry lands water-rate is charged. Such rate is as follows:—For a double crop at Rs. 6 per cawny, Rs. 4 for a single crop paddy and Rs. 2 for a single dry crop. For baling (@mpdu) dry land charges are calculated as follows:—For a double crop Rs. 4-8-0 per cawny, Rs. 3 for paddy and Rs. 1-8-0 for single (1 Kani = 1-32 acres). If Gingelly, Horsegram, Cattlegram (saturable) are raised in Manavari dry lands only Rs. 0-12-2 is charged as a special rate in all the villages. All wet and garden lands have got wells in all the villages.

STATEMENT No. 2.

Statement showing the number of tanks and their condition and extent of ayacut under them in the Estate of Turaiyur, Musiri taluk, Trichinopoly district.

n q.p.	Name of tank.		Name of village tankli si	in which	h the		P	resent c	ondition	•	•	Ayacut area.	Extent assigned in tank beds.	Amount spent for the im- provement of tanks shown in column 1.	Remarks.
φ.	(1)		(2)	)				0	3)			(4)	(5)	(6)	(7)
1-1			_									ACS.		B8.	
₹	I Two tanks one big and the other co	ompari-	Turaiyur .		• •	• •	Almost	Good	Minor :	epairs	re-	601-71		4,000	'
ŀ	tively emall.					•	quire.								
<b>€</b> 1	2 Keerambur Tank or Eri						Good					<b>390-44</b>		6,000	
10	3 Sellipalayam tank	• ••	Ma 4h	• •	••	••	New	••	••	••	••	171-53		800	Repair is being done this year also.
	4 Saevikkavandan Kuttai		Murugur	••	••	• •	Good	••	• •	••	••	75· <del>4</del> 0	Ni.	••	Kudimaramath by immemorial practice.
	5 Kuttai		Sirunatham				Do.					20.71	H		Do.
	6 Kuttai		M. Ab			• •	Do.		••		••	56-35		••	Do.
	7 Tank or Eri		A111 A1 1				Almost			• •		415-14		3,500	
	8 Kanappadi River		De				Good		• • •			140-4		•••	
	9 Two tanks one big and the other co		Singalandapuran			•	Do.					219-42		1,500	
	tively small.					• •		••	• •	••	* *	#4V 44		-,000	
	10 77.44.		Ammapatti				Do.					35-27		450	
	11 Works		Perumalpalayam	• •		••	Do.	••	••	••	••	19-20			Kudimaramath by immemorial
	II Admin	• ••	- Camarparayan	•	••	•	20,	••	••	••	••	18.20		••	practice.

		STATEMENT No. 3.	
Statement showing t	he particulars of accounts kept for Revenue In the office.	•	
Treasury Branch.  Day Book.  Villagewar kiet Ledger.  Pay Bills.	General Branch.  (1)  Petition Register.  Patta transfer Register.  Darkhast Register.  Disposal Register.  Despatch Register.  Stationary Register.  Issue of Register for kist Receipt books.  Land Attachment Register.	In the village.  (2)  Cultivation Note and account (No. 1).  Adangal (No. 2).  Sivajama account (2-a).  Tree pattes and Sornadayam account (2-a).  Water rate account (6).  Cess account (9).  Chitta (10).  Powthi list (Varskosam Register) (10-A).	System of accounting.  (3)  Cash accounts are checked daily and others periodically.  Village accounts are thoroughly checked every year during jamabandi.
	Revenue sale Register. Record issue Register	Pattes and Muchalikas.  Roshpara (12). Thandal (13). Kist receipt books. Rokkah Virasu (14). Irusalanama (15). Demand, Collection and Balance (16) Fasli kammi and jasti account. Beiraz account,	•

STATEMENT No. 4.

Statement showing demand, collection and balance of rent (kist) from each village in the Estate of Turaiyur, Musiri taluk, Trichinopoly district.

		Fasii 1344.			Fasli 1345.		·	Fasil 1846.		Arrears till the end of
Number and name of village.	Demand.	Collection.	Balance on 1st April 1938.	Demand.	Collection.	Balance on let April 1938.	Demand.	Collection.	Balance on 1st April 1988.	fasii 1848 as is stood on 1st April 1938.
(1)	(2)	(8)	(4)	(5)	(6)	(7)	8)	(9)	(10)	(11)
1 Turaiyur 14 Surathur 18 Kilakkuvadi 2 Keeramboor 3 Maruvathur 4 Murugur 5 Sirunatham 54 Perumalpalayam 6 Sikkathambur 7 Venkatesapuram 74 Madhurapuri 8 Govindapuram 9 Singalanthapuram 10 Ammapatti 104 Vijayapuram 11 Varadarajapuram 12 Vengadathanoor	RS. A. P. 5,578 12 6 149 1 9 95 5 9 7,245 12 11 6,318 14 0 3,457 6 4 2,711 6 5 1,524 10 5 4,617 5 5 1,125 8 4 1,169 5 7 1,951 7 2 3,239 0 7 1,095 12 11 168 4 3 2,308 0 6 1,507 13 5	R8. A. P. 5,578 12 6 149 1 9 95 5 9 7,245 12 11 6,314 14 0 3,457 6 4 2,711 6 5 1,524 10 5	Balance nil.	RS. A. P. 5,464 0 1 148 15 7 94 7 3 6,860 7 4 6,223 5 10 3,630 10 4 2,700 0 4 1,517 0 1 4,628 6 8 1,134 5 9 1,064 9 2 1,945 3 9 3,057 9 5 1,093 11 10 1,64 9 1 2,350 4 6 1,509 5 0	R8. A. P. 5,417 12 3 148 15 7 94 7 3 6,830 14 7 6,221 2 4 3,630 10 4 2,688 15 6 1,517 0 1 4,594 11 0 1,134 5 9 1,052 14 4 1,945 3 9 3,038 2 10 1,093 11 10 163 9 10 2,350 4 6 1,509 5 0	29 8 9 2 3 6 11 0 10 33 11 8 11 10 10 19 6 7 0 15 3	RS. A. P. 5,114 15 7 140 6 6 96 1 3 5,664 8 5 5,918 15 2 3,611 8 8 2,671 11 0 1,496 11 10 4,473 7 5 1,112 8 1 1,051 15 1 1,879 15 11 3,037 4 3 1,008 11 11 145 10 3 2,200 6 3 1,456 14 11	RS. A. P. 661 8 1 1,400 0 0 0 184 1 1 415 0 0 1 8 0 332 12 4 252 12 2 1 4 0 1,300 0 0 135 0 0	1,112 8 1 1,051 15 1 1,627 3 9 3,037 4 3	Balance nil.
· ·	44,264 0 3	44,264 0 3	•••	43,587 0 0	43,432 2 9	154 13 3	41,090 12 6	4,683 13 8	36,408 14 10	••

REMARKS.—No summary suits have been filed for the last 40 years. Average number of cases in which the holdings were brought to sale range from 30 to 40 per year.

# Statement showing the number of under-tenants and the amount realized by the pattadars by sub-letting their lands in the Estate of Turaiyur, Musiri taluk, Trichinopoly district.

			Total	How- many	Wet (tan	iks).	Gard	en (wells).	Dry (mai	avari).
Number and name of (1)	f village.		number of pattadam. (2)	pattadam have sub-let- (S)	Number and nature of grops raised. (4)	Amount realized per acre by the pattedar by sub-letting. (5) Rs.	Number and nature of crops raised. (6)	Amount realized per acre by the pattadar by sub-letting. (7)	Number and nature of crops raised. (8)	Amount realized per acre by the pattadar by sub-letting.
1 Turaiyur 1 Surathur 1 BKilakkuvadi	 	••	985 77 33 1,174	16  20						
3 Maruvathur 4 Murugur 5 Sirunatham 5 Perumalpalayam 6 Sikkathamboor 7 Venkatesapuram 7 Madhurapuri 8 Govindapuram 9 Singalandapuram 10 Ammapatti 10a Vizayapuram 11 Varadarajapuram 12 Vengadathanoor	** ** ** ** ** ** ** ** ** ** **		836 451 483 259 709 185 208 316 464 250 37 403 257	3  15  10	Paddy, ragi, cholam, kambu and sugar-cane.  N.B.—One crop a year if tanks are full and rains are plenty two crops will be raised and rarely a few of the ryots will raise a third crop also.	Rs. 75 per acre.	Crops raised same as wet lands.	Rupees 80 to Rs. 95 per acre.	Cholam, kambu, varahu, samai, castor-scede, All grams, groundnut and cotton, etc.  Generally one crop year. Paddy also i raised in well portion punja lands.	<b>5</b>
	Total .	••	7,127	64 —	••					grade Warran

### STATEMENT No. 6.

Statement showing the rates of rent prevailing in respect of enfranchised whole or minor inam lands comprised in the villages of Turaiyur Zamin,

Musiri taluk, Trichinopoly district.

																LLJ C	·····	ш,	TIL	ייאוניי	"Lv.	yw	W OL I											
Name of village.			:	Deva	laya	m (11	ste p	er ac	re)		Br	shmad	ayam	(rat	e pei	acre	)		I	harm	aday	am (r	ate j	ber m	cre)			Ser	vice	inams	(rate	per k	cre)	Remarks.
at fluid of Atheres.			W	t.		lard	en.		Dıy		W	et.	G	rder	1,	1	Эгу.		v	ot.		Gard	ien.		Dry.	•		Wet.		G	arder	λ.	Dry.	APCILIAL ED.
<b>(1)</b>		R	s. A	. P.	R	(2) 5. A	. P.	B	). A.	Ρ,	RS.	A, P,	(3) RS	J., A.	P.	RS	. <b>.</b> .	P.	RS.	A. P	. RS	(4) . A.	P.	В	is. A	. P.	R.	. A.	P.		(5) A, P.	. #	s. A.	(6) . P.
Turaiyur	٠.		• •			••					•					• •				•					••					•			••	Sarvamanyam, i.e., free of rent (kist).
Surathur Kilakkuvadi	••		••			• •								• •					•			• •			io 1	īΩ	•						0 10 10 10	Ardhamanyam, i.e., balf of rent.
Keeramboor Maruvattur		4	4	6	5 4		9	1	0	6 5	4	6	5 4	i	9	1	0	6 5	4	4 6	5	ï	9	1	0	6	4 .	4 6	3	5 1	9	ì	0 6	Ardhamanyam and shrotriyam Ardhamanyam.
Murugur Sirunattam	• •		••		-	••		į	4	6.				• •	•		-	6	•	1		••			4	6	•	•		• •		ī 1	6 0	
Perumalpalayam	• •	5	8	0		• •		1	7	Ŏ.	• • •			• •				0	5			• •		ī		ő	5	8 0		• • •		1	7	Do.
Sikkathamboor	••	2	14	0		••		1	12	0	••		•	•		•	•		•			••			••		2 1	4 0	,	••		11	. Z (	Brahmadayam and Dharma. dayam Sarvamanyam, i.e., rent free: the rest Ardha; manyam, i.e., half of rent
Venkatesapuram						•:	_		12													••	-							• •		0 1	2 0	Ardhamanyam.
Madurapuri	• •		• •		4	8	0	Ü	12 4	0	• •			•		•	•		•	,		• •			• •		•			• •			•	Do. Sarvamanyam,
Govindapuram Singalandapuram	• •	2	12	0	4	8	0	î	0	ň	• •			•					•			• •			• •		•			• •			O	Ardhamanyam.
Ammapatti		_		•	_			Õ	lž	ŏ				2	0								* *				:					0 1		Do.
Vijayapuram	• •		• •			• •			::					• •			•		•	•	•				• •					• •		•	•	Nil.
Varadharajapuram Vengadathanoor	l		• •			• •			11 4		• •		4	5	6				:			••			• •					• • •		1	4 (	Sarvamanyam, Ardhamanyam,
										-				-	•	•			•	•		٠,٠			-			-						<b>-</b>

380

ESTATES LAND, ACT COMMITTEE

[Turaiyur Zamin

Statement showing the extent of ]	nannai landa	(privata landa)	in the E	etata of Turaiyan	Musiri taluk	Trichinonal	v district
presentation amountil and evolute of 1	houmer remme	(httane terros)	III OHO TO	statos or Turariyui	, musiii ooluk	, ույսաասիս	y district.

Number a	nd na	me of <b>v</b>	illage.			Name of pannai	Wet.	Garden.	Dry.	Whether old or recent origin and the nature of acquisition.
		(1)				(2)	(8)	(4)	(6)	(6)
Turaiyur Surattur Kilakkuvadi Keeramboor Maruvattur Murugoor Sirunattam Perumalpalayam Sikkathamboor Venkatesapuram Madurapuri Govindapuram Singalandapuran Ammapatty Vijayapuram Varadharajapura					::	No special name is given to the pannai lands except adding the name of the "concerned village" itself to pannai lands.	4·85  0·78	Acs. 7-32 3-59 7-73  0-41	46-36 152-51 12-27 2-68 39-62 2-72 94-67  26-67	Major portion of lands are purchased for pannel in Turajyur, Kilakkuvadi and Keeramboor. In other villages the pannailands are taken in revenue sale for arrears of rent or kist from year to year.  In Turajyur alone a smallest portion of pannai wet lands are got from time immemorial.
Vengadathanoor	••	**	••	• •	ر	j	• •	0-64	1.34	J
							90-86	20-03	458-45	

# ESTATES LAND ACT COMMITTEE

# LANDHOLDERS' STATEMENTS

## PART IV



MADRAS
PRINTED BY THE SUPERINTENDENT, GOVERNMENT PRESS

## CONTENTS

		••			PAGE
7	Memorandum by the	Zamindar of Gampalagudem (West)	• •		1
2	**	Zamindar of Gampalagudem (East)	••		18
3	Memorandum by the	Zamindar of Elamarru	• •	•••	28
4	23	Manager and Agent of Kasimkota	***		49
5	Jaggampeta estate	** ** ** ** ** ** **	••	• •	61
6	Madgole estate		••		84
7	Memorandum by the	Zamindar of Gollapalli	••	• •	90
8	Kutamukkala estate	** ** ** ** ** **		• •	<b>94</b>
9	Memorandum by the	Zamindar of Chikkavaram			101
10	* ***	Receiver of Chinchinada		• •	105
11	,,	Senior Proprietor, Choutapapayapalle agraharam		••	171
12	<b>&gt;</b>	Zamindar of the Sirasavilli Savaram estate			174
13	Letter from the Esta	te Collector, Bezwada			176
14	Memorandum by the	Zamindar of Punganur			180
15	**	Proprietor, Voletivaripalem			181
16	3)	Zamindarni of Chevendra estate			182
17	Letters from the Col	lector, West Godavari district			184
18	Memorandum by the	Proprietor, Karvetnagar estate			187
19	<b>99</b> .	Minor Proprietor, Surendranagaram estate	• •		190
20	>>	Zamindarni, Cherukuru estate			191
21	**	Diwan of Parlakimedi samasthanam	••		193
22	"	Zamindar of Chanubanda estate	• •	• •	195
23	**	Manager, Kalahasti samasthanam		• •	20 <b>2</b>
24	>>	Minor Proprietors of West Shermahamedpuram estate	<b>&gt;</b>		218
25	**	Representative of the Poligarni of Kallurpalayam			234
26	>>	Agent for the Zamindar of Chintalapadi Vontu estate	ļ		279
27	**	Representative of the Poligar of Pulicherlapalayam	••		288
28	**	Manager of the Panagal estate	• •	• •	310

### DEAR SIR,

The Parliamentary Committee elected by the Madras Legislature to enquire into the conditions, prevailing in zamindari and proprietary areas, after having called for memoranda from the interested parties and the public, began its deliberations on the 6th December 1937. During the course of its deliberations, the Committee has found that information on the following points is required for its consideration of the various problems raised in the memoranda received by it:—

- (1) The rates of rent prevailing in villages in the estates with particular reference to crops grown and the quality of the soil and facilities for irrigation. In cases where rent is paid in kind, the share of the produce to which the zamindars or proprietors are entitled and how the share is computed; the date since which the existing rates of rent have been in force and their prior history.
  - (2) Any customary levies or cesses collected by the zamindars or proprietors.
- (3) The number of tanks and other water-sources in the estates and their condition, the amount spent by the zamindars or proprietors on the maintenance of such sources; the extent of tank-beds which have been assigned for cultivation.
  - (4) The extent of waste land that has been assigned for cultivation since 1908.
- (5) The accounts which are kept for revenue administration and the system of accounting.
  - (6) The total demand and collection from each village in the estates.
- (7) Whether and if so how many of the pattadars sublet their patta lands and the rate or amount the pattadars realize by such sub-letting.
- (8) The prevailing rates of rent in Mokhasas, Inams, Agraharams or Shrotriyams within the estates.
- (9) The nature of the forest, the extent of the reserved and unreserved area and the rate of forest fees which are in force.
- (10) The extent of "Private land"; whether it is old or of a recent origin and if so the nature of the acquisition.
- (11) Whether survey has been done in the estates and if survey was made, whether it is a private or a Government survey.

The Committee, therefore, desires you to give a concise statement on the above points in so far as your estate is concerned and make it available for the Committee, before the 7th January 1938 on which date the Committee will begin to take oral evidence at particular centres in this Presidency.

You are also requested to send to the Committee authentic copies of the sanads and other historical documents in your possession showing the origin of the estate, your title and enjoyment thereof.

As the points raised are of great importance, I trust you will pay urgent and careful attention to the matter.

Yours faithfully,

T. VISWANATHAM,

Secretary.

## ESTATES LAND ACT COMMITTEE

### LANDHOLDERS' STATEMENTS—PART IV

Memorandum by the Zamindar of Gampalagudem (West), Tiruvur taluk.
Kistna district.

This Zamindari consists of 5 villages, and formed part of the Zamindari of Gampala-gudem east, till 1927, when it was partitioned out. Therefore the state of affairs of this Zamindari till 1927 was the same as that of the Gampalagudem East, on behalf of which a separate memorandum has been filed.

The various statements filed herewith contain detailed answers to the questionnaire issued by the Estates Land Act Enquiry Committee. From Statements Nos. 1 and 7, it is seen that the rate on wet lands is mostly between Rs. 3 and Rs. 10; in a very few cases it is more than Rs. 10 and less than Rs. 12-8-0, the reason for these few high rates being the fact that at the request and with the consent of the ryots, vast expenditure was incurred by the Zamindar to provide extra irrigational facilities to these lands; and the Collector also approved of these rates. As regards dry lands, the rate varies between Re. 0-8-0 and Rs. 3-8-0 and in most of the lands for which the rate is more than Re. 1 or Rs. 1-8-0, the ryots raise valuable crops like chillies, groundnut, etc. These moneyrents were fixed in faslis 1307-10, when there was a private survey of the whole estate made; and they have not been enhanced ever since; there being no suits either for reduction or enhancement. There has been again a private resurvey of the whole estate in faslis 1342-45.

Statement No. 2.—It is seen herein that in addition to the road-fund cess collected for the Government, two other kinds of cesses are levied, viz.. Mazumdari and Mahassuldari, totalling about Rs. 690 a year, most of which is spent on the artisan classes, for which they had originally been intended as per immemorial custom.

Statement No. 3—Irrigation sources, etc.—There are twelve irrigation sources in all, including 'Pucca' tanks and channels. All of them are kept in good repair always, by the Zamindar and the annual expenditure during the last ten years for their repairs, etc., by the Zamindar, it is seen, is nearly 10 per cent of the annual demand on the total 'ayacut.'

Statement No. 4.—From this it is seen that since 1908, there have been newly cultivated as dry, wet and Zarib, nearly 1,450 acres, 174 acres, and 3 acres of land respectively, and that explains the increased collections of the estate ever-since 1908. All these lands are being held by the ryots at rents agreed to by themselves.

Statement No. 5.—Is that of 'demand and collection'; It is seen therein that the amount realized through processes of court during the last 10 fashs, is almost negligible; the amount so realized during that period being Rs. 328-15-1, for a total collection of Rs. 1,78,886-2-10. Remissions were given to the extent of Rs. 3,156-2-0, and there are arrears up to fash 1346, to the extent of Rs. 5,536-14-11.

Statement No. 8.—There are no 'Mokhasas' or 'Agraharams' in this estate.

Statement No. 9.—There is forest, nearly 673 acres in extent, which was reserved till fasli 1346; but unreserved ever-since. There are no valuable trees, etc., therein, except, bushes, fencing, etc.; and nominal fees for grazing cattle, etc.; and for carting the bushes, etc., are levied.

Statement No. 10.—Shows the extent of 'Kamatam' lands in the estate, which is very small, and most of them had been such from a long time prior to 1908.

### ైన 8 రు స్ట్రేటుగుంటు.

ృష్టా కిల్లా-తిరువూరు తాలూకా.

### గంకలగూడం భడమరబంటు ఎస్టేటు.

		•	చెరువు చే	రు.			x≰ 10	ห่os	<b>نا</b> ر	Уr _
్రామం చేరు.		ఆయకట్టు పిస్టీర్ణం.		ಯಕ್ಕ ಕ್ರಂ	K.	ి శేరుభయొక్క_ స్ట్రీరి.	రంల <b>ా</b> కు ఖ	<u> ಪ</u> ರುಶ್ರ	ราช	<b>ಆಪಾರಕ ಸ8ವಿಸ</b> - ಕಾರ್ಯಸ್
		۵.	ঠ	. <del>y</del>	. <u>7</u> .		రూ.	<b>y</b> .	<u>3</u> .	
			Xo	సల <b>గూ</b>	<b>75</b> 0, 1	పడమర.				
య్రకుంట		88.88	820	2	1	మంచిస్తిరిలా భ్రస్త్రది.	628	14	0	లేదు.
పాఠమ్మ గారి చౌరుత్ర		14-10		12	10	å	148	1	2	లేదు.
పాముదాయం చెరుత్ర	•••	24.84	170	1	6	&65°.		••		లేదు.
				ស	-ವಿಶಿಕ.					
<b>చ</b> ాడలకుంట		67.92	573	9	5	మంచి స్థితిలా అన్నది.	128	10	6	లేదు.
కృష్ణసాగరం		161.59	966	9	5	åe	36	2	8	లేదు. లేదు.
లణ -ఈదులచెరువు		181.57	1,971	14	9	డిటో.	82	13	7	లేదు.
<b>మా</b> మిళ్ల చేరువు		169.12	1,312	9	11	å€5°⁴.	784	12	5	లేదు.
<b>ప</b> రి కెలవాడికుంట	•••	•••	•	•••		డెటో.	9	1 3	6	లేదు,
				కాస	್ಗು ಕಡ್ಡಿಕ	<b>2</b> .				
గుర్రంపాగు కంట కాల	ు వలు.	18.58	160	1	3	మంచిస్థితిలో తృన్న ది.	1,118	6	1	లేదు.
				کیرلا	ე <del>-ప</del> ე-მ	•				
<b>య</b> ్రర చెరువు	•••	15.01	180	11	10	మంచిస్థితిలా తృన్నది.	176	18	5	లేదు.
<b>ಸಂ</b> ಟಲ <b>ತೆ</b> ಯಕ್ಕ		41.85	858	8	10	డటా.	65	7	9	లేదు.
మాధవసాగరం	•••	16.09	201	2	0	åe5⁴.	4,891	9	10	లేదు.
							7,486	8	11	

రిమార్కులు.— ఈ చెరువు రామిక్క మరమ్మతులు వైగాలు గంపలగాడెం తూర్పు వంటు రామ్ట్ మూరివైయున్నవి. దీపి ఆయకట్టు భూమి యావత్తు వారి జమీవాటాకు చెంది యీ స్టేటు మెంకుు బాఖలాయ 24.64 లు మాత్రం మా ఈ స్టేటుకు చెందియున్నది.

[🕇] మరమ్మతు గోరలేదు.

 $[\]pm$  🛱 කි වූ විසි කරනුණ වීරා ස්ථානයි කරනුණ කරනුණ කරනුණ කරනුණ කරනුණ වීරා සිත් විසිය.

[💲] ఇది చిన్న చెరుఖ యు 10.00 లు తీరుజా సాగుఆఖతుంది.

[။] ಈ ಕಾಲ್ಸ್ಟ್ ಕೆಂಡ 1346 ವ ಭ $\ddot{\gamma}$ ಶಿ ಸಾಲ್ಸ್ನು ಯ 75.01 ဧ ಶಿರುತ್ ಸಾಗುಆಯಿನದಿ.

[్] ఈ చాఖలా 12 చెకువులలా 9 చెరువులు ల్యాండు ఆక్టుకు పూర్వం వండబడినవిస్తే మీగతా 3 న్ను డికి మీలా యేర్పడినవిస్త్రీ ఆయుభన్నవి.

Gampalagudem West ]

నె 4 రం ప్రేటు మెంటు. కృష్ణా జిల్లా, తిరువూరు తాలూళా. గంపలగూడెం పడమరవంటు యెస్టేటు.

ಸಂಪರ್ಣ-ಆಂ ಪಡಪಾಂಶರವು ಯಾ _{ಲಿ} ವಾ.													
		1908 జు సంజత్భరం లాగాయతు సాైగ్ర బంజర్లు.											
్రామం చేరు.	సంక కు. తృరం క భస్తు.		•	1	మిరక	•	⇔ຽ້ໝ.						
		ేరీటు.	<u> စစ်ုံဗ္</u> တဝ.	්ර්කා.		పి స్ట్రీర్ణం.	"గ్రేమ.	వి.స్టీర్ణ <b>ం.</b>					
		రూ. ఆ. ై.	۵.	రూ. ఆ.	3.	۵.	రూ. ఆ. ై	.	<b>ې</b> .				
1 ముష్ట్రిగుంట .	1817	–		1 6	0	1.40		_	•••				
**		• •	•••	1 0	0	2.86	•••	1	•••				
	1818		•••	3 0	0	0.15			•••				
	1319		1	0 14	0	8.75			•••				
				3 8	Ü	0.27		1	•••				
			•••	2 0	0	0.34		-	•••				
		<b></b>	•••	3 0	0	0.50		}					
	1320	***		2 0	0	14.20	5 0	0	1.20				
		<b>]</b>	• • •	1 8	0	3.06		ļ					
	1821	న జూరతు	P +4			•••							
	1322	నదారత:	***	\$ a #			•••						
	1323		***	2 0	0	1.58		- 1	•••				
			4 1 1	1 6	0	2.78			•••				
	1824	,	•••	3 8	0	4.05	4 8	0	0.15				
	1325			,		***	4 8	0	0.88				
	1326	భ దారతు	***						•••				
	1327	≭హారఈప				39.44		1	2.28				
	1328	న బారతు	•••	,									
	1329	న చారశు	•••		,	•••							
	1330	న చారతు							•••				
	1831	న <b>దారకు</b>	•••										
	1832	∵ దారతు		l									
	1333			1 0	0	30-66							
				1 8	0	3.06			•••				
	1834	≎ చారతు		] .,.		,	i	ı	•••				
	1835	న దారతు						]					
	1836			2 0	0	0.75	4 8	0	0.18				
			• • •	3 0	0	0.48							
	1337	బారతు	•••						•••				
	1338	్ చారతు	• • •				•••	ļ					
	1339			2 0	0	1.00		]					
	1840	వదారతు				***	1	- 1					
	1341	≭బారతు	•••			, , ,			***				
	1342	ಸಹಾರಕು	• • •		1	•••		Ì					
	1348	<b>నబారతు</b>	•••			•••	144						
	1344	<b>రబారతు</b>						- 1					
	1345		•••				4 0	0	0.38				
	1846		•••	2 8	0	2.81	•••						
1. 50% XOA	ವರ ೩.	[				78.20	<del></del>	—ļ	2.79				
<b>≥</b>	12	· · · · · · · · · · · · · · · · · · ·			0	1.72		_	4.19				
2. గాల్ల ఫూడ		•••		3 0 2 0	0				•••				
		<b>i</b>	•••	2 0	v	7.17		1	•••				

	సంక												
ాామం చేరు.	త్సరం భసరీ.	<b>కల్ల</b> 0	•		•	మెరక	•	<b>ຂ</b> ື້ <b>ນ</b> ນ.					
		ేకేటు.	သည်ဳိဗ္တဝ.		්ර්මා.		వి స్ట్రీక్లం.	76 e.v.	<u>ఖ సీర్</u> ణం				
	<u> </u>	రూ. ఆ. పై.	۵.	రూ.	<b>ಅ</b> .	<u>z</u> .	ఎ,	రూ. ఆ. పై.	۵.				
. గొల్ల ఫూడి— కేషము.	1817			1	6	0	89.10	··· ⁻ ]	•••				
***	• • • •			1	0	0	3.37		•••				
e.	• • •			0	12	0	18.92		•••				
				1	4	0	15.80	<u> </u>	•••				
	1319	7 0 0	17.22	1	•••		••• ,		***				
	•••	8 0 0	8-80	1	•••		•••		•••				
	•••	9 0 0	12.13	1	•••		•••		•••				
	1319	,,,	,	1	6	0	7.58						
	•	•••	•••	1	0	0	80.17		•••				
	1318		•••	1	6	0	10.42		• • •				
			,	1	0	0	14.00	•••					
	1320	7 0 0	8.06	2	0	0	22 40	• • • •					
		•••	•••	1	8	0	19.24	] •••	• • •				
,	•••	•••	•••	1	4,	0	10.02						
	1321	న చారతు	,	]	•••	:	•••	•••					
•	1322	న చారత:	• •	١.	•••	_	• •		•••				
* *	1323	. •••	•	3	0	0	8.31	i · i	•••				
		•••	•••	1	6	0	3 90		• • •				
	Ì	•••	•••	1	0	0	5.06	•••	• • •				
	1324	9 0 0	0.24	1	•••		***						
	1325	9 0 0	1.16	.	•••	_ !	•••	]	• • •				
	1326	•••	• • •	1	0	0	14.09						
	•••		•••	0	14	0	2.4 i		•••				
	1327		•••	2	8	0	8.50		•••				
	•••.	9 0 0	0.50		• • •	j	•••						
	1328	≉దారతః	•••						• • •				
	1329	***		2	8	0	10.21	]	•••				
	1330	***	•••	3	0	0	0.33	1	•••				
,	1331	్వచారతు		1			• • •		• • •				
	1332	న చారతు	•••	1	• • •		. • •						
•	1333		•••	1	8	0	2.62						
	1334	రచారతు			•••				•••				
	1335	కణారలు		1	•••			<b></b>	•••				
•	1336	<b>వదార</b> తు	•••		•••								
	1337	12 0 0	0.30	2	0	0	1.87		•••				
		10 0 0	0.18		•••,	1	***		• • •				
	1338	12 0 0	1.14	2	8	0	20.97						
	<b> </b>			1	8	0	5-06						
•	1339	***		2	<b>8</b> ,	0	10.08		•••				
•	1340				• • •	,			• • •				
	1341			2	8	0	3.68		***				
				1	0	0	6.73	•••	•••				
	<b> </b>		<i>.</i>	0	14	0	2.79	•••	•••				
	L 15-1		•••	0.	12	0	8.15		•••				
	1342	1	•••	2	8	ð	37.78						
	1	1		1	0	0	0.66						

		1908 వ సంవత్సరం లాగాయతు పానైన బంజర్లు											
్రాహం చేరు.	సంవ <b>క్స</b> రం భసరీ.		శుక్ష	, o.				"మీర!	ś.	සරීෘ	w.		
		÷	ోరటా.		పి స్టీస్టరం.	ැප් සහ .		•	విస్తేక్టం.	ెరేటు.	వి స్ట్రీక్లం.		
		రూ.	ಆ. ೣ	3.	۵.	ბნ∙.		Q	۵.				
2. గొల్లపూడి — శేవము	1343		• •	-	• •	2	8	0	15.87				
	1344	12	8	0	0.11	2	8	0	7-11	•••			
		,	8	J	• • •	2	0	0	4.55	•••			
	1345	•		0	0.80	2	8	0	4.22				
	1848	্	వారతు		• • •		***		•••				
2. గాల్ల పూడి వరశ		•	•••	-	6.99				288.78	•••			
3. జావిలేల	1817	11	0	-	2.44	3	0	0	0-15	<del></del>			
రి. జాబిలేల	1	6		ŏ	2.41	2	8	0	0-15	· • • •	• • • • • • • • • • • • • • • • • • • •		
	,	7		0	2.41	2	0	0	0.54	• • • :	1		
				`		1	8	0	21.80	• • •			
					•••	1	6	0	67.25	•••	1		
i			••		•••	1		0	85.71				
				-		1	4 2	0	21.56		1		
				ı	•••	1	Ú	0	62.29				
	1318	9		0	24.82	2	8	0	8.53				
:		8		0	6.94	2	0	0	37.16	• • •			
į	•••	8	0 (	0	28.08	1	8	0	128.43	•••			
		7	.o (	0	1.25	1	6	0	70.69				
	•••				,	1	4	0	32.37	• • • •			
				1		1	0	0	23.01				
						1	12	0	6.36				
	1319			1		3	0	O	0.33				
					1	2	8	0	35.84				
				-		2	0 8	0	3.37				
			••			1	8	0	15.78		,,,		
	1320	.12	0	0	12.74		•••		•••				
•	1821	12		0	2.13	1	• • •	i	•••				
	•••	ŀ		0	8.00				• • •	• • • •			
	1822	12		0	1.00		• • •		•••				
		10	0 (	ր	0.57				•••	•••			
	1323		• •		·	1	6	0	23.60	- 6.4			
	1324		••		3	2	B	0	4.50		.,.		
	1005	9		0	0.84	0	12	C	5.61	•••			
	1825	12		0	1.88	_			, , ,	•••	••		
	1326	12		0	1.20	2	8	0	88.57	•••			
	1827	12		0	14.64	2	8	0	25.90				
	1 900	10		0	0.15		• • •			•••			
	1328 1329	# គਾ			4 7 3	ļ	•••			•			
	1380	12		0	4.7 J	ļ	•••			•••			
	1881	<b>ਨ</b> ਹਾ 4	2	۱,	4 07	_		Λ			• • • • • • • • • • • • • • • • • • • •		
	1.001	•	v '	0	6.87	2	8	0	0.37				
	1882	12	8	o (	0.01	2	0	0	6.30	•••			
	1006	1 4	0	<b>"</b>	8.21	1 *	v	U	40.81	•••			

		1908 జ సంజక్సరం లాగాయతు ప్లానేన బంజర్లు.											
ామం చేరు.	సం <b>వ</b> త్సరం ఫస్టరీ.	పల్లం	•			పొరక		<b>±</b> 5w.					
		్ రేటు.	పి స్టేర్లం.		ఖ్ణణు.		వి స్ట్రీస్టరం	ోకటు.	వి స్ట్రీగ్లం				
	<del>'</del>	రూ. ఆ. పై.	٦.	<b>منت</b> .	ಆ.	<b>3.</b>	<b>ఎ</b> .	<b>ა ა. ა.</b>	۵.				
🖟 వావిలేల—ౌశేషము.	1832	12 0 0	1.50	l _	•••			•••	•••				
•	1333	12 8 0	3.78	2	0	0	0.50	•••					
	1834	· · · · ·	• • •	. 2	8	0	33.44						
		4		2	0	0	2.86	•••	•••				
	1335	.12 8 0	1.10	2	8	0	1.00	•••					
			••	1	. 0	0	2.86						
	1336	12 8 0	3.55	2	0	0	4.00	*** `	)				
	1837	12 8 0	7.80	-2	8	0	34.16	<u> </u>	••				
- >				2	0	0	0.06		• •••				
	1838	12 8 0	2.41	4	4 . 4				}				
	1339	12 8 0	1.00	2	8	0	5.60.		j				
		•,••	<b> </b>	1	0	0	3.66.		1				
	1340		1	2	38	0.	2.00						
* 1 -	1841	,		2	: 8	0	4.00		<b> </b>				
• 1.1	1342	ు దారశ.		<b> </b>	;		. •••		<b></b>				
	1343	వ <del>భా</del> రతు		1	• • •	4		•••	]				
	1344	<b>చ</b> బాదతు		}									
	1345			2	8	0	1.88		<b></b>				
	13,46	• • •	···	2	;8	0	56.05						
ావిలేలౖగామం. ఔరశ.			141-87		•••		916.35						
4. కొమ్మిరెడ్డిపబ్లి	1317	•••	<del></del>	_			***	4 0 0	0.2				
ാ ≃ മാത്ര				2	8	0	0.37						
•		• • •	• • •	l 1	8	0	18.39						
				1	0	0	11.58		ļ				
•	1318			2	8	0	0.11	4 0 0	0.85				
				1	8	0	13.07						
	1319	8 6 0	8.03			_			<b></b>				
	1320			8	0	0	4.00		ļ				
• •	1321	<del>న దారతు</del>							<b> </b>				
	1322	۰۰۰۰	· · · ·	2	0	0	7.62		·				
	1323	పడారతు				_			Į				
•	1324	,	<b></b>	2	B	0	40.00	,					
	1325	ా. వదారతు		ŀ		Ť			<b>!</b>				
	1326	ಸಹಾರತು	1	1					ļ . <i>.</i>				
	1327	ಸಹಾರಕು		1					i				
	1328	నదారతు -	•••		• • • •								
	1329	్ సదారతు ≈దారతు		1					}				
	1330	* దారతు * దారతు		1	• • •				<b> </b>				
	1331	సదారతు వదారతు					:	•••					
	1382		•••!	1	8	0	5.79	: •	]				
	1333	 వచారతు		*		•		; •••					
	1334	, పదారతు కదారతు	<u> </u>	1	4			•••					
	1335	1 :	• • • • • • • • • • • • • • • • • • • •		-			· ••	:::				
	1999	న దారతు	'''	1	• •		• • •	. ***	l				

		1908 వ సంవత్సరం లగాయతు సాైనేవ బంజిస్లు.											
ౖనామం. చేరు.	సంవ త్నరం ఫసరీ.	<b>కల్ల</b> రె.			ఘరక	•	æ8ns.						
		- tex-	వి స్టర్టం.	ౌకేటు.			పి స్ట్రీర్ణం.	ారేటు.	వి స్ట్రీక్లం.				
	<u> </u>	రా. ఆ. పై.	ఎ.	హ	<b>ಅ</b> .	3	<b>.</b>	రూ. ఆ. ా్ట్రా	ಎ.				
4. కొమ్తిరెడ్డిపల్లి.	1336	≮ దారశు			• • •				•••				
- · · = · · · · · · · · · · · · · · · ·	1337	ಸಿದ್ದಾರ್ಗ	• - •		• • •								
	1839	ಸಬ+ರ€ ಶ	•••			, .	•••		•••				
	1339	వదారతు	•••	1.				1					
•	1840	సభారతు	•••	1			•••		•••				
	1841	నచారతు	•••	1			• • •	ľ					
-	1342	· · · · ·		72	8	0	0.53	1. 1.17					
•		f [		3	0	U	1.17		<u> </u>				
	·}		***:	4	0	0	0.04	1 . 50 2 2	••:				
			•	2	0	0	0.08						
	1343	[	•	2	8	0	0.69		· · · · ·				
	1344	్ల దారతు			• • •				•••				
	1345	వారతు	•••	}	• • •	i		•••	· · ·				
	1346	న చారతు	• • •		•••			•••					
4. కామృరాజ్జ్ఞ్ జెరింం.			8.03				98.44		0.45				
5. గంచలగూడెం చడ	1317	≭ చారశు	•••	1				<b></b>					
మర్థంటు.	1318		•••	2	0	0	.74						
			•••	0	12	0	5.81						
				i ir	8	0	38.72						
	1319	8 0 0	7.25			į			<b></b>				
	1320	8 0 0	8.81	1	0	0	7.00						
	1321		•••	1	0	0	4.82		<b></b>				
	1822	న చారతు	***	1	•••	4	•••		<b></b>				
	1323	8 0 0	0 17	1	8	0	2.16		[				
	1324	≂ దారతు		1									
	1825	ಸವಾರತು			•••				•••				
	1326	6 0 0	0.91		• • •								
	1327	స్థారతు	• • • • • · · ·	1			•••		• • •				
	1328	న చారతు	e e e	<u> </u>		~							
•	1329	న చారతు	• • •		• • •								
	1330			0	8	0	3.69						
	1381	్ సదారతు			•••			•••					
	1332	<b>ి చారతు</b>			•••		,	<b></b>	. ars.:				
	1333	10 0 0	2.57		•••				.,,				
	1334	<b>ಸ</b> చార <b>తు</b>		1	•••				•••				
	1835	సదారతు	•••	{	•••		•••						
	1336	జబారతు	• •	1	•••		.,,						
	1337	సాదారతు		1	•••				•••				
	1338	పడారతు	• • •	Į	•••								
	1339	ుచారతు	•••		•		,.,						
	1340	10 0 0	0.82	1	•••	ļ			ነ ''				
	1841	10 0 0	1.08	0,	8	Ų	1.90						
	1342	ಸಹಾರಕ್ಟ		1			,	4					

	సొంద త్సరం ఫసరీ.	1908 జ సంజక్సరం అనాయతు పానైన బంజర్లు.											
్రామం చేరు.			*	<del></del> ဖ်ဗ္ဘ _ဝ	•			ಮಿರತ	·	<b>#</b> Özu.			
		ŧ	iew.		వ <u>ిస్ట</u> ిర్ణం.		ేకట	).	బ్రాస్ట్రీర్ణం.	ోంటు.	బ_క్ట్రీస్టం.		
		రూ.	<b>.</b>	<b>-</b> 3.	۵.	థా.	4	-B.	a	రూ. ఆ. కె.	۵,		
5. గంకలగూడం ಕಡಮರ	1343	12	8	0	0-07	1	8	0	1.54				
వంటు— శేవను.		!			•••	0	1,2	0	0.80	•••	• • •		
•	1844	್ ಬ	ారతు		•••	1		ļ		<b></b> [			
:	1845	10	0	0	0.25	1			•••				
; ;	1346	న దు	•రతు :		•••		•••				•••		
5. గంఖలగూ ఉం బడమర వెరశి,		,			16.93				67-68		•••		
6. గంపలగూడం తూర్పు వంటు ఖనివాటా.	•••	ಕ್ಷದ	ారతు		•••		•••	<del></del>			•••		
7. జ్యారుకోపాడు ఖనిఖా		್ ದ್	•రతు										
tr.						-				-			

### හැබ්టා **කාල්ක**.

		1 [		78.20	• • •	2.79
		6-99		285.73	• • •	
		141.87		916.35	• • •	<b></b>
,	•••	8.03		98.44	•••	0.45
		16.93	•••,	67.68		•••
•••	•••	•••	• • •		•••	•••
•••	- • •	•••	• • •		***	•••
	•••	173.82		1,449.40	•••	8.24
			6.99 141.87 8.03 16.93	6.99 141.87 8.03 16.93	6.99 289.73 141.87 916.35 98.44 16.93 67.68	6.99 285.73 141.87 916.35 98.44 16.93 67.68

## నె 8 రు ప్లేటుమెంటు.

కృష్ణా జిల్లా, తిరుపూరు తాలూకా, గంపలగూడెం శుతమరవంటు దాస్టేటు.

		-	రేట్లు. _∧				
*	(၁)		<b>≥</b> 85€.	as	an.	థాన్యరూ <b>పక</b> ైపైన శిస్త్రు లేక	రిమార్కు
వి స్ట్రీస్టం.	-^	<b>ఐ ఓ</b> ర్టం.	· Św.	వ <u>ి</u> స్టర్లం.	· dew.	చంట భాగం.	e e e e e e e e e e e e e e e e e e e
۵.	రూ <b>. ఆ.</b>		రూ. ఆ. పై.	a.	రూ. ఆ. ాై.		\$ * **
		<b>హ</b> డానేటుల	ී <b>ಆಃ</b> గ <del>మ</del> •రములు	T. 2000 207	<del>ా</del> (నామములునా	ង ទីស	

## నె 6 రు హ్టేటు మెంటు.

కృష్ణా జిల్లా, తిరుపూరు తాలూ కా.

గంపలగూ ఈ పడచుర వంటు యె స్టేటు.

				ಗಂಪಲಗು	, <u>120</u> 0	DO:	യാള കാഴ	W .C	ယ ညူ	30.					,
ళస్తులే.	డి మెండు మొక్		ဆာ	వానుాలు మొత్త రూ	యెం_స్టేక ్ం.	ဃ	~			ದಾವಾಲ				r€.	
	రూ.	₩.	. 3	• రూ.	₩,	<b>3.</b>	రు	₽.	ఆ. ൂ	. రూ.	<b>e</b> .	ે.	రూ.	ಅ.	<u>.</u>
					1	. ഔ	) లేల ₍ గామ	O.							
1337	18,289	1	1	18,289	1	1	•								
					2.	<b>ము</b> ప్టి	xoob ر <del>xr</del> s	యం.							
1338	18,590	12	3	18,428	14	3	161	14	0		•••			•••	
					3.	కామ్రి	రెడ్డిపల్లె ౖ⊼ా	యం							
1339	18,250	3	8	18,143		-	-		11			, :	40	4	3
				4.	X0 ప	లగూ	కిం భడామర	L	యం.						
1340	18,413	5	5	17,779	1	0	609	1	11				25	2	6
					5.	<b>%</b> -6	పూడి ౖనాగ	śю.							\$
1 34 1	17,976	7	11	17,761	13	4	180	8	11	,			34	ľ	8
					ఖదు	י נאריג	సముల మొ	<b>ತ್ತ</b> ಿ.			•				
1342	19,094	0	0	18,079	9	5	942	1	6	15	11	0	56	10	1
1343	19,243	5		18,764	6	10	3 <b>59</b>	5	1		•••		119	.9	6
1344	19,013	10	10	18,646	2	7	77	8	0	63	12		226	4	0
1345	19,469	2	2	17,139	1	3	492	3	11	99	2	4	1,738	10	8
1346	19,568	2	6	15,854	4	0	267	4	9	150	5	6	3,296	4	3
మొత్తం.	1,87,908	2	10	1,78,886	2	10	3,156	2	0	328	15	1	5,536	14	11

ేనె 9 రు బ్లేటుమెంటు.

కృష్ణా జిల్లా, తిరుపూరు తాఱాకా, గంకలగూడెం కడమరవంటు.

ఆడు :	్డ్రీర్ణం.				केण	ాహ్లు	ఫీజా రేట్లు. ^		ఫారెస్టు ఫిజా
రిజర్వుడు.	ఆ౯_ 8జర్వుడు.	'ఫల్ల	•. •.		ాలు. చాలు.	ន់	యొరుఖలకొరకు ఆకుల ారేట్లు.	ఇకర మాలు వైగారా.	వాసూలుపర చే విభానం.
۵,	۵.	దూ. అ	. 2.	రూ.	<b>y.</b>	⊉.	రూ. ఆ. పై.	రూ. ఆ. పై.	•
				1	. ক্র	) ရှိစ	ౖనామం.		
		<b>పశు</b> భ	కు.	go	ಬ ಖಂ	å.			
672.55	•••	0 8		0	8	0	•••		<b>జాబిలేల రైతులకు క</b> ంక
		ోవీ:	కు.						න රම් දීම් ජ ලින
		0 1	. 0			4	7		ేటు భున్నది. ఇక
			සුවර ැ	గామముం	లకు.				ర గామములకు
		భశు:			ပ် ဆဝ	<b>å</b> .			🏷 ສະໝາຍເ
		0 8	i 0	0	8	0	•••	•••	ఈ ౌరీటు చొప్పన
		<b>ే</b> మీక							တယည်း ထားကျွ
		0 1	. 6		•••			_	j <b>క</b> ్టు,

రమార్కు....ఈ ఆడవి 1846 వ ఫస్టరీ వరకు రిజబ్వడుగా ఖంటూ యీ ఫస్టరీలో ఆ $\mathbb{E}$  -రిజర్వడుగా ఖార్చినాడు. దీనిమీద బెబ్బేటుకు గత ఫస్టరీలో ఫిల్లరి రూ 124-7-0 లున్నూ, కంపమాలు రూ 89-8-0 లున్నూ రాబడినది. ఈ ఆడవి కాపలా జవానులకు సాలుసరి జీతం రూ 144 లు ఆగుచున్నది. ఇందులో విలువగల వెట్లు లేఖు. కంపమ్మాతం ఖన్నది.

నె 10 రు ోబ్టటుమెంటు.

కృష్ణా జిల్లా, తిరుపూరు తాబాకా, గంపలగూడెం పడమరవంటు.

		5 sc.	:	కమతం విస్టీర్ణం.		పురాతన మైనదా	•	ప్పిండా సంశ్రీక
ేసెంబరు,	رمتض	ಪ <b>ು.</b>	శుల్లం.	ಮರಕ.	සර්නා.	<u> </u>		మించినది.
			۵. ٔ	۵.	ے.			
1 ສາ໓ລີ	Ð	•••	117.45	359-42	•••	<b>పూరాక</b> నమైనది.		•••
2 గంపలగ చం	టాడం టు.	పడ్తమర	17.91	54.51	2.46	డేటా•.		•••
<b>3 కొ</b> మ్మిర	డ్డిపల్లి	•••		12.67	•••	ြေးရို့ ရေးရ	• • •	ఖరీమ యిచ్చి కుడి <del>వా</del> రం హక్కు, కొనడ ైపునది.
4 గొల్ల ఛ	<del>უ</del> -ઢ	•••	13.62	23.28	•••	డిటా	•••	డి <b>ట</b> ో
5 గంపలు కం	హడెం టు.	<del>ఠ</del> ార్ప	•••	33.60	•••	పురాతనేస్తానది.		•••
🐧 නොරාහි	ే పాడు		•••	56.16		čto4.		•••
	300 <u>5</u>	o	148.98	539.64	2.46	•		•

Gampalagudem West]

## నె 2 రు ోప్టటుమెంటు.

కృష్ణా కిల్లా, తిరువూరు తొలూశా, గంపలగూడొం పడమరవంటు.

<b>ప్పాబతు</b> లు.		7	න දේ ර		బాబతులు.		7	‱ඡු <b>්</b>	
			છ.				రూ,		
<ol> <li>Xoがるなっる。</li> </ol>	<b>ప</b> డమర			-•	5. Reg	<del>აე-</del> ბ ლ			_
డ్డు ఫండు		~ A	10	3	రోడ్డు ఫండు		133	5	10
ಯಿಂದಾರಿ		67	5	7	ശ ചെയ്യാപ്പാർ			12	0
• <b>ഴു</b> യ <del>മ</del> •8	•••	22	4	11	<b>మహళ్ళులుదారి</b>	• • •		3	7
෩ෟඁ෮ඁ෮	•••	209	4	9	'మ <u>ు త</u> ్త	o	234	5	5
2. వాఖిలే	e (∡∽ao	o.			6. койокта <del>ко</del>	ర్పు వంటు	<del>ఫబ</del> ాలా	وسي	۰۰.
స్త <b>్రమ్</b>	• • •	449	8	5	రోడ్డు ఫండు	• • •		2	6
ುಂದಾರಿ	• • •	254	1	10	ಮಯುಂದಾರಿ	•••		10	6
ళ్ళులు <del>దా</del> రి	•••	84	12	10	మహళ్ళులుదా <b>రి</b>	• •	0	3	6
<b>ක</b> ල් ර	•••	788	2	1	<u>කා ජ</u>	(o	2	. 0	6
3. ముష్ట్రిగు	ייצ <i>ו ק</i> ס	- <u></u> మం.			7. యెరుకోపా	ండు ఖవాక	ూ (గామం	١,	
స్ట్రఫండు	٠	86	1	4	రోడ్డు ఫండు		1	_	6
 ೧೯೦ <b>ದ</b> ಾರಿ		49	1	3	ತುಯಿಂದ∙ರಿ		1	5	4
ళ్ళులుచారి	•••	16	6	5	మహళ్ళులు దారి		0	5	8
<u> ము త</u> ్రం	• • •	151	9	0	<b>*5</b> 00_ <u>6</u>	jo	3	4	6
4. కామ్తిరెడ్డి	த் ஜ	చుం.			කා <u>ල</u> ලා වූ්හාව	వాసూలు (	 ಆರ್ಮೈ <b>ತ</b> ಿ	ర్శలు.	
క్టు ఫండు	• • •	189	5	5*	రోడ్డు ఫండు		930	6	3
ುಂದ್⁵ರಿ			13	4	ത്യാന്തർ		519	1	10
• <b>ళ్ళు</b> లు <del>చ</del> ారి	• • •	23	9	11	మహాళ్ళులు దారి		172	14	10
<i>ම</i> ාමුර		233	12	8	ాణ్య చ	·	1.522		11

 $[\]bullet$  రిగార్కు...ఈ బాఖలా రోడ్డు భండు, విద్యాభండు సహారా. 1 కి  $\Theta$   $10\frac{1}{2}$  లు చొప్పుననూ, మయిం బారి | రూ. 1 కి  $\Theta$  సైసల చొప్పుననూ, మహచ్చుబదారి రూ. 1 కి 2 సైసల చొప్పుననూ వాస్తూలు చేయబడు చున్నవి.

శే 1—7 ర్లు ప్లేటుమెంటు.

ಕ್ರಿಘ	కల్సా,	<b>తిరువూరు</b>	తాలూ కా.
-------	--------	-----------------	----------

		i	కాస్తు '	రీక్తూ.	and B	eow Fe	5) ar 20, 60	සි දිරි දිරි කි. ගි.	సాభారణంగా	,5040 k		\$ \$50 \$50	ෂි"නා <b>ය</b> ත්දී ිර්න	ു <b>ൻ ಅമ</b> ൻർ ം	
వరుగా కొంబరు, గాయాం వేరు.		కరం <b>1</b> చేటు.	^ §	విస్టేర్లం.	హాలిపేలు శదలి ఆర్హ నచ్ భాగముల వివరం.	రేటు సిధ్ధారణ నక్తుడు దాని ా కర్మత	భూమి స్వభావము.	के अर्थ के किया है। के विश्व के किया के किया के किया के किया के किया के किया के किया के किया के किया के किया के किया के किया के कि	శండించే శంటలు.	మీటా చేసి కి	<b>S</b>	కొలుబాద్ద స్వాధీనం తో భండబధిన బెస్టీనం.	గూపకరాగా.	నగడు రూశకంగా	
(1)		(2)		(3)	(4)	(5)	(6)	(7)	(8)	(9)	$(t_0)$	(11)	(12)	(13)	ESTATES
	రూ.	છ.	3.	ఎ.	_							<b>ఎ.</b>	రూ. ఆ. >ై.	రూ. <del>ఆ</del> . ై	5. A
1 கூறிச்ச்	12	8	0	74.86			వరిపాలం.	<b>చెరుభ్ర</b> లు.	≾ి.	283			0 15 0		<b>₩</b> 8
•	12	0	0	56.00		•••	డిటా.	డిట <b>ి.</b>	డిటా.		•		0 15 V	• • •	
	11	0	0	10.61	***	•••	డేటా•ే.	డిటాకే.	డిటా.				0 15 0	• • •	LAND
	10	0	0	19.53		- • •	డిటా.	డిటో.	డిటా.				0 15 0	1.24	
	9	0	0	23.46		***	డిటా.	<b>డిట</b> ో.	డిటా.	•		<i>.</i> -	0 15 0		ACT
,	8	8	0	98 47	***	• • •	డిటో.	డిటా•.	డిటో.	• • •			0 15 0		Ä
	8	0	0	79.36	***	••	<b>డి</b> ట <b>ో.</b>	డిటా.	డిటో.	•••			0 15 0	***	CC
	7	0	0	5.40		• • •	å€5°€.	డిటా.	å&**.	•••			0 15 0	• • •	COMMITTEE
	6	8	0	9.46	***	***	డేటో.	<b>ఉ</b> ట్ర∙శ.	åe~.	***			0 15 0	• • •	M
	6	0	0	84.36	• • •		డిటా*.	డేటా.	å65°.	•••		_	0 15 0	• • •	TT.
	4	8	0	24.12	***	• • •	డిటా*.	<b>డి</b> ట <b>ో</b> .	డిటా•ి.	•••	X	<b>3</b> 80000	0 15 0	-••	Ę
	4	0	0	ก-65	• • •	•••	డిటా•.	åట್•.	å₩.	•••	<b>3900</b> 000	ಕ ೯	0 15 0	7*	
	3	0	0	85.18	•••	• • •	ā €5 ⁻⁴ .	డిటా.	డిట್•,	•••	Ď.	<b>LD</b>	0 15 0	•••	<b>‡</b>
				530.76											
	5	0	0	6.00	- • •	•••	<b>జ</b> రీబు <b>లు</b>	బ్రాఖ్ <b>లు</b>	భగాకు, మిర్పి వై⊼ా.	••			• • •	-	0 <b>₹</b>
	4	0	0	3.00			డేటో.	&45°4.	డిటా.				•••		
	3	0	0	40.41	***		డిట <b>్</b> .	۵±۰۰.	డిటా.				•••		0
	2	8	0	281.93	•••	•••	శ్ర్మ చేగడి భూ ములు,	వర్డం.	జా _న ్న, _[ త <b>ల్తి</b> , పేరుశ్వగ.				•••	6 0 (	[Gampalagudom West

							లు.	•									
	2	0	0	121-14	<b>*</b> • ¢		Ĝer.	eu	డిటా.			***	•••	6	0	0	
_	1	14	0	147.60	•••	•••	డిటో.	డిటో.	జాన్న, ్ౖరత్తు వేరుళనగ		•••	***	•••	6	0	0 3	Gampalagudem
									వైగాలు.							ت	
7									_								9
		12	0	12.84	***		డిటా.	č65°4.	倕•.	•••	•••	•••		6	0	0	Te T
ž	1	10	0	11.44	• • •	• • •	డిటో.	Sage.	డిటా.			•••	•••	5	0	0	B
<b>4</b>	1	8	0	186-97			డిటా.	å65°.	also.			***		5	0	0	
L	1	6	0	224.28		• • •	倰.	č€5°€.	a154.	• • •	•••	•••	• • •	5	0	0	Ļ
	1	4	0	198.96	•••	•••	డిటా.	å65°6.	۵45°.	•••	***		•••	5	0	0	LANDHOLDERS'
	1	2	0	413.24		•••	డిట్లా*.	å&°.	&e5°.			•••		5	0	0	DF
	1	0	0	926.63	•••	•••	å€5°€.	åe5€.	డిటా.	•••	•••	•••	• •	4	0	0	0
	0		0	28.43	•••	•••	ē15°.	డిటాి.	å65°€.	•••	•••	• • •		4	0	0	aı
		12	0	78.20	•••	***	æs.	డిట్లా.	\$65°.	•••	-4.1			.4	0	0	E
		10	0	24.98	•••	••	åe5°.	2er4.	۵6°.	•••	•••	•••	•••	4	0	0	S
	0	8	0	12.97	•••	••*	డిటో.	<b>å</b> €5°•.	å15°4.	***	***		•	4	0	0	
				2,683.65													ATEN
2 కామ్రిక్డ్ క	12	8	0	9.29			စ်စ္တဝ భూము	చెరుళ్లలు.	<b>3</b> 58.	110	,	144	6 හ <u>ත</u> ුන.		•••		STATEMENTS-PART IV
₽.							<b>్లు.</b>						_				S
4-9	12		0	12.44		***	aes.	డిటా.	åts⁴.	•••		•••	ಡಿಟ್.				PA
	8	8	0	21.66		•••	డిటో.	డిటా.	åer.	***	141	***	&£**.		•••		Ę
	8	0	0	1.00	•••	•••	డిటా•ే.	డిటా.	âis.	•••	• • •	•••	åto.		•••		r II
		8	ဖ်္တဝ.	44.39													•
	4	0	0	57.48	•••	•••	జగీబులు.	భాత్రలు.	మిర్సి, 77నును	•••	•••	***	<b>ટ</b> ેક્ <b>∵</b> •.	20	0	0	
									మెంక్క జాం ను								
	3	8	0	11.84	•••	***	å&⁴.	å65°4.	_{డే.}			•••	•••	20	0	0	18

[•] ఈ భూములు చెరుభల గీటిపారుదలను మాగానిగా సాగు ఆభకూభన్నవి. 🕂 కెలుదార్లు సంఖ్య శెలియడు. ‡ జరీబు భూములు. 🖇 మెట్ట భూములు

కరు న ానెంబరు,	4 <u>4</u>	ు రేటు. 	G GOW Kame D	4000 41-85	ఖకామి	ఆఛార్యమి.	क्रक्रिक्रक	·Schoo!	,500%	బ్యార్లు ప్రాస్త్రిక బ్యాండజికిన బ్యాందజికిన బ్యాందజికిన బ్యాందజికిన బ్యాందజికిన బ్యాందజికిన బ్యాందజికిన బ్యాందజికిన బ్యాందజికిన బ్యాందజికిన బ్యాందజికిన బ్యాందజికిన బ్యాందజికిన బ్యాందజికిన బ్యాందజికిన బ్యాందజికిన బ్యాందజికిన బ్యాందజికిన బ్యాందజికిన బ్యాందజికిన బ్యాందజికిన బ్యాందజికిన బ్యాందజికిన బ్యాందజికిన బ్యాందజికిన బ్యాందజికిన బ్యాందజికిన బ్యాందజికిన బ్యాందజికిన బ్యాందజికిన బ్యాందజికిన బ్యాందజికిన బ్యాందజికిన బ్యాందజికిన బ్యాందజికిన బ్యాందజికిన బ్యాందజికిన బ్యాందజికిన బ్యాందజికిన బ్యాందజికిన బ్యాందజికిన బ్యాందజికిన బ్యాందజికిన బ్యాందజికిన బ్యాందజికిన బ్యాందజికిన బ్యాందజికిన బ్యాందజికిన బ్యాందజికిన బ్యాందజికిన బ్యాందజికిన బ్యాందజికిన బ్యాందజికిన బ్యాందజికిన బ్యాందజికిన బ్యాందజికిన బ్యాందజికిన బ్యాందజికిన బ్యాందజికిన బ్యాందజికిన బ్యాందజికిన బ్యాందజికిన బ్యాందజికిన బ్యాందజికిన బ్యాందజికిన బ్యాందజికిన బ్యాందజికిన బ్యాందజికిన బ్యాందజికిన బ్యాందజికిన బ్యాందజికిన బ్యాందజికిన బ్యాందజికిన బ్యాందజికిన బ్యాందజికిన బ్యాందజికిన బ్యాందజికిన బ్యాందజికిన బ్యాందజికిన బ్యాందజికిన బ్యాందజికిన బ్యాందజికిన బ్యాందజికిన బ్యాందజికిన బ్యాందజికిన బ్యాందజికిన బ్యాందజికిన బ్యాందజికిన బ్యాందజికిన బ్యాందజికిన బ్యాందజికిన బ్యాందజికిన బ్యాందజికిన బ్యాందజికిన బ్యాందజికిన బ్యాందజికిన బ్యాందజికిన బ్యాందజికిన బ్యాందజికిన బ్యాందజికిన బ్యాందజికిన బ్యాందజికిన బ్యాందజికిన బ్యాందజికిన బ్యాందజికిన బ్యాందజికిన బ్యాందజికిన బ్యాందజికిన బ్యాందజికిన బ్యాందజికిన బ్యాందజికిన బ్యాందజికిన బ్యాందజికిన బ్యాందజికిన బ్యాందజికిన బ్యాందజికిన బ్యాందజికిన బ్యాందజికిన బ్యాందజికిన బ్యాందజికిన బ్యాందజికిన బ్యాందజికిన బ్యాందజికిన బ్యాందజికిన బ్యాందజికిన బ్యాందజికిన బ్యాంద బ్యాందజికిన బ్యాందజికిన బ్యాందజికిన బ్యాందజికిన బ్యాందజికిన బ్యాందజికిన బ్యాందజికిన బ్యాందజికిన బ్యాందజికిన బ్యాందజికిన బ్యాందజికిన బ్యాందజికిన బ్యాందజికిన బ్యాందజికిన బ్యాందజికిన బ్యాందజికిన బ్యాందజికిన బ్యాందజికిన బ్యాందజికిన బ్యాందజికిన బ్యాందజిక బ్యాందజికిన బ్యాంద బ్యాం బ్యాంద బ్యాం బ్యాం బ్యాం బ్యాం బ్యాం బ్యాం బ్యాం బ్యాం బ్యాం బ్యాం బ్యాం బ్యాం బ్యాం బ్యాం బ్యాం బ్యాం బ్యాం బ్యాం బ్యాం బ్యాం బ్యాం బ్యాం బ్య బ్యాం బ్య బ్యాం బ్య బ్య బ్య బ్య బ్య బ్య బ్య బ్య బ్య బ్య	శాలుచారు శే ర	ల్లించే టు. 人	ಆವರ	<b>4</b> 14	i ,
్రామం పేరు.	constro 1 in the constraint of the constraint of the constraint of the constraint of the constraint of the constraint of the constraint of the constraint of the constraint of the constraint of the constraint of the constraint of the constraint of the constraint of the constraint of the constraint of the constraint of the constraint of the constraint of the constraint of the constraint of the constraint of the constraint of the constraint of the constraint of the constraint of the constraint of the constraint of the constraint of the constraint of the constraint of the constraint of the constraint of the constraint of the constraint of the constraint of the constraint of the constraint of the constraint of the constraint of the constraint of the constraint of the constraint of the constraint of the constraint of the constraint of the constraint of the constraint of the constraint of the constraint of the constraint of the constraint of the constraint of the constraint of the constraint of the constraint of the constraint of the constraint of the constraint of the constraint of the constraint of the constraint of the constraint of the constraint of the constraint of the constraint of the constraint of the constraint of the constraint of the constraint of the constraint of the constraint of the constraint of the constraint of the constraint of the constraint of the constraint of the constraint of the constraint of the constraint of the constraint of the constraint of the constraint of the constraint of the constraint of the constraint of the constraint of the constraint of the constraint of the constraint of the constraint of the constraint of the constraint of the constraint of the constraint of the constraint of the constraint of the constraint of the constraint of the constraint of the constraint of the constraint of the constraint of the constraint of the constraint of the constraint of the constraint of the constraint of the constraint of the constraint of the constraint of the constraint of the constraint of	వి స్ట్రీర్ణం.	ಕಾಶಿಕೆಲ ಕಷ್ಟ ಆಯು ಕಷ್ಟ್ ಕಾಗಕುಲ ಗ್ರ ವಿಷರಂ.	\$ \$ \$ \$ \$ \$ \$ \$ \$ \$ \$ \$ \$ \$ \$ \$ \$ \$ \$	స్వభావము.	2 Kas	చం <b>టలు.</b>	కట్టాడార్లు సంఖ్య.	E .	25 E E E E E E E E E E E E E E E E E E E	్ జాన్యం రూకకంగా.	రూ	క గడు కక <i>ా</i>	•	
(1)	(2)	(§)	¹⁶ (4)	(5)	(6)	(7)	(8)	(9)	(10)	້ (11) ລ.	(12) రూ. ఆ. పై.	(1 მ ბუ.	မ မ	<b>3.</b>	
2 కొమ్మ రెడ్డి కల్లి—- శేశుము.	రూ. ఆ.ై≊. 3 0 0	34.02	•••	•••	'మిట్టి భూము లు.	వర్షం.	జూన్న, చేరుసన గ, ట్రెత్తి వ ైగె రాలు ఆ చారాలు.	•••	•••	•••		6	9	ESTATES	
	2 8 0		•••	•••	åe. •	åe	డిటా.			•••	441	6 6	0	- 11	
	2 0 0		•••	* * *	۵٤5°€.	شون. * اسط	డిట <b>್.</b> డిట <b>్.</b>	4 6 4	•••	***	•••	6	0	LAND	
	1 8 0	·= •	•••	• • •	డటా. డిటా.	డిట <b>ి.</b> డిట <b>ి</b> .	డిట <b>్.</b>		•••	•••	***	5	0	o X	
	1 6 0		•••	***	డలా. డిటా.	డట". డిట⁴.	డబ <b>ి.</b> డిటా.	• • •	•••	•••	• • •	5	0	0 &	
	1 4 0		***	•••	డలా. డిటా.	డలా. డిటా.	డిట <b>ి.</b>	•••	•••	•••	• • •	5	Ŏ	O	
	1 2 0 1 0 0		***	***	డటా. డిటా.	డటా. డి <b>టా</b> .	డల <b>ి.</b> డిటో.	•••	•••	***	•••	4	0	Λ	
	0 14 0		•••	•••	డిటో.	డిట <b>ి.</b>	డట <b>ి.</b> డిటో.	•••	•••	***	•••	4	0	O ZOM	  -  -
	කෝස් කිරම වෙ	837-45												COMMITTEE	
8 ముష్టికుంట్ల,	12 8 0	0.24	•••	•••	వల్లం భూ-ము లు.	<b>చెరు</b> ళ్ళలు.	చరి.	•••	•••	•••	6 ఖస్తాలు.	,		E	
	12 0 0	18.34	•••	***	డిటో.	డిటా.	డిటా•.	***	•••		č€*.		•••		
		18.58												[ Сапр	
	<b>5</b> 8 0	8.02	•••	హేట్లు సిన ఇ	ສຽ້ນນສາ.	భాత్రలు.	తπకు, మిర్పి, కాక్క జా	•••	***	***	***	80	0	Gampalagudem West	
	5 0 0	1.85		Ψŏ _	åe5⁴.	ઢೆಲ್•.	న్న. డిటా.		•••	4 • •	•••	80	0	0 # B	
	4 8 0			<b>T</b> 64	డిట <b>ి.</b>	డేటా.	డిటా.	•••	•••	•••	•••	25	0	0	
	0		444	and .					• • •	• • •	• - •		_	_	

•

	<b>3</b> 2		<b>G</b>	47 84 5.32		, గామం 1808 ముంచబడ్లవి	లు. డిట <b>ో</b> . డిట <b>ే</b> .	డేట <b>ే.</b> డిట <b>ే.</b>	చేరుశ _న గ లు వ <del>ై. రా</del> లు. డిట <b>ే.</b> డిటో.	•••	•••	•••	•	8 6	0	0 9	Gampalagudem Wast 1
			0	15.34	***	<b>₹</b> ?	డట <b>్.</b>	డట <b>ా.</b> డిటా.	డిట <b>ి.</b>	•••	•••	***	•••	6	0	V -	
	2		0	99.18	***					•••	•••			6	0	0	2
	2	0	U	39.10	***	• • •	<b>మ</b> ుకక	<b>కర్హం.</b>	తాన్న, కల్లె,	•••	•••	•••	•••	U	v	U	den
							భూములు.		వేరుశనగ, సజ్జ								
	4	12	0	7.50			۵ښ۲.	<u>ځي</u> ځ.	వ <del>ైగాలు.</del> డిటో.					E	0	0	
	1		0	3.15	• • •	•••	డల <b>ి.</b> డేటో.	డలో. డిటో.	డటా. డిటా.	• • •	•••	•••		5 <b>5</b>	0	0	L/
	1		0	213.06	• • •		డల <b>ి.</b> డిటో.	డబా. డిలా	డలా. డిటో.	•••	•••	•••	• • •	5	0	0	×
	1		0	80.18	• • •		డలా. డిటా.		డలా. డిటో.	• • •	•••	•••	•••	4	0	0	D.F.
	0		0	72.84		• • •		åe5⁴.		• • •	• • •	• • •	•••	4	0	0	ō
	U	14	U	12.54		• • •	<b>گ</b> ట*•.	<b>å</b> €5°••	&£5~€.	• • •	• • •	•••	•••	*	U	U	UJ
				605.80									<b>:</b>				ERS'
<ul> <li>Koకలగూడెం</li> <li>కడ్డరవా</li> <li>కూ.</li> </ul>	12	8	0	0.07	2+ 1	•••	శల్లం భాములు.	చెరుళ్రలు.	£8.	217	•••	•••	7 బ <u>స్</u> శాలు.		***		LANDHOLDERS' STATEMENTS-PART IV
<b>.</b>	12	0	0	1.86			డిటా.	Če5~6.	డిటా*				åట⁴.				Ň
	10	0	Ö	64.26	• • •	•••	డిట <b>ే.</b>	డిట <b>ే.</b>	డిటో.				åe.⁴.				×
	8	0	Õ	44.69	•••	•••	డిట <b>ి.</b>	డిట <b>ా.</b>	డిట <b>ే.</b>		•••	•••	6 ఐస్టాలు.		•••		ŢŞ
	7	0	Õ	5.05	***	•••	డేటా.	డబా. డిటా.	డిట <b>ే.</b>	•••			<u>دس.</u>		,		
	6		0	2.80		• • •	డిట <b>ే.</b>	åss*.	డట <b>ి.</b>				డిటా.				2
	U	v	U	2.00	•••	• • •	GE:	G-BJ	Geo.	•••	•••	•••	•••		•••		RT
	3	8	0	8.59	* * *		డిట్లా.	å₺5°•.	పిటా⁴.	•••	•••		5 బస్తాలు		•••		IV
		<b>ప</b> ల్ల	o	127.32													
	18	12	0	0.80	•••		జరీబు తోటలు.	ళావులు.	పూరు, మిగ్సి, మెక్క జూన్నం గౌనును జ <u>ౌగ</u> ాం.	•••	•••	•••		80	0	0	15
	10	0	0	1.87	• • •		డిటో.	డిటా	<u>a</u> w.	•••	•••			30	0	0	
	4	8	0	6-40	***	4 4 4	&£5-€.	åe5°.	å65°.		•••		• • •	80	0	0	
	4	0	0	33.78	•••		als.	డిటా.	ēe∽.				. • •	20	0	0	

<b>జరు</b> స్సాంబరు,		<b>*</b> ∰ * † †		<b>в</b> есм Хже 7.	ణ ఆయి తార్వ క.	భూమి	<del>نو،</del> ۵٥.	ते क्व•४क∘ऋ•	જેવ્જું	<b>∵</b> 04%	్లేద్దు స్వాధీనం త్రండబడిన కోట్టరం.	శౌలుచారు చె రేట 	<u>ਹ</u> ੍ਹੇਹਰੀ ( ).	ಆಷರೆ:	•	Ġ
్రామం పేరు.	యకరం 1 ేటు,	6	) <u>ဆက်ို</u> ဗ္တဝ.	ాలకులు చడల ఆర్హ సచో కాగముల విచరం.	కేటు సిధ్ధారణ నమ్మడు చాని ` జరిత్	స్వభావము.	ಘಿಗುಬಡಿ ಅಧಾರಂ.	శండిం <b>చే</b> శంటలు.	<b>Serta</b> 38	కౌజుచార్లు సంఖ్య.	சூல <del>வ</del> ஆல் சூர் கூல் கூல்	థాన్యం రూపకంగా.		≼ ೫ ದು ಕು ಕ ೦ ಸ	(a. 1	
(1)	(2)		(3)	(4)	(5)	(6)	(7)	(8)	(9)	(10)	(11)	(12)	(	(18)		
4 หอฆ่อสภาสิอ	రూ. ఆ. ; 3 8	<b>≅.</b> 0	ა. 11.38		•••	ಚಿಂಡ ಚ	వర్థం.	జాను, (చర్తి,		***		రూ <b>. ఆ</b> , ై.	రూ. 8	<b>⊌</b> .	<b>3.</b> 0	ESTATES
భడ్తరవా టా— శేభము.						భూములు.		కొన్న, (క <u>ల</u> ి, వేదుకనగ, ఆపరాధాన్య ములు								LAND
	2 13	2	10.58	•••	•••	åట <b>∙</b> .	å&∵°.	à₩•.			•••	• • •	6	0	0	ACT
	2 2	0	12.75			డిట <b>ే.</b>	å65°.	åe∾.	•••	•••			6	0	0	
	2 0	0	58.24		• • •	డిట <b>ే</b> .	åట <b>್</b> .	డిటా.		•••	***	•••	6	0	0	COMMITTEE
	1 14	0	1.30			å65°.	డిటాం.	డిటో.		• • •	•••	•••	5	0	0	Z
	1 12	0	26.88	***	• • •	డిటా*.	dest.	డిట్ .	• • •				5	0	Ú	IŢ
	1 10	0	8.50		• • •	డిటో.	å55°4.	å&•⁴.		• • •			4	0	0	T.E
	1 8	0	125.08	•••	4 • •	å&•*.	å <u>1</u> 5-8.	å6√.	•••		•••	•••	4	0	0	स्य
	1 6	0	74 44	* * 1	• • •	<b>ઢ</b> ట್••.	డిటా•.	<u> </u>		• • •		•••	4	0	0	
	1 4	0	32.87			డిటా.	డిట్ .	2454	• • •	•••	•••		4	0	0	
	1 2	0	10.78	•••	• • •	డేటా.	డిటా.	<u> 664€.</u>		•••	• • •	•••	4	0	0	
	1 0	0	49.40		•••	2e~.	డిటా.	డిట*.		•••	•••	•••	4	0	0	
	0 14	0	90.91		• • •	åw.	<u>گ</u> فت•.	هُف ^{يء} .	•••	•••	•••	V	4	0	0	퉏
	0 12	0	105.93	•••	•••	ه»٠٠٠.	డిటా•.	\$45°.		- • •		•••	4	0	0	
	0 8	0	53.57			å64.	Ges.	డిటో.	•••	•••	•••		4	0	0	tseW mebugalagma£]
		మెట్ట. అ	714.89	_												4 3

⊍ ਸ਼∽ਲ ਦਾਵ.	} &	0	ν	! <b>! ¥.4</b> 0	•••	•••	ఖ్లాం భూములు.	ై చెరుభ్రులు.	<b>క</b> ర,	110		•••	0 ఖన్నాలు.	•••		
	12	0	0	5.28		• • •	ã5.	డిట⁴.	డిటో.		• • •		డిటో.			4.
Ħ	10	0	()	0.22	•••	•••	645°.	åe54.	డిటా.				డిట <del>ో</del> .	•		₩.
P	9	0	0	17.26		•••	డిట <b>ే</b> .	డిటా.	&£5**.				7 బ <u>స్</u> నాతు.			윤분
Į.	8	0	0	7-48			<b>₫</b> 55™.	dere.	డిటో.		•••		డిటా.			<b>a</b>
Q—PART	7	0	0	23.53		•••	å85°.	డిటా.	డిటో.	•••	• · ·		డిటా.		•	Gampalagudem] West]
<b>₩</b>				72.95												E
<b>~</b> .	3	0	0	85.34	•		සර්කාය:-	భాత్రలు.	ప్రనాకు మిర్పి.				•••	25	0, (	Ť
-	2	A	0	115-97	• • •	***	ిసింగు బ	వర్దం.	జూన్న, (ప_లై, వేరుశనగ	•••		•••	•••	6 (		
							•		ఆళర థాన్యా డులు.							IOLI
	2	0	O	63.90			åe~.	å&5 <b>~</b> €.	డులు. డిటా ⁴ .	, •				.6	) 0	Œ
		12	Q	6.28			<u>گو</u> ن.	ق <i>ن</i> *.	డిట <b>ి</b> .		•••	• • •	***	5		S
	1	8	0	27.33			å±5~€.	Ges-1	డిటా.				•		) 0	
	1	6	0	399.07		•••	å±5⁴.	âes-	å£5°€.		,,		•••		) 0	
	1	4	0	21.51		* * *	<b>ઢ</b> ા~•.	డిటో.	āes-					,4	_	TE
	1	0	0	160.23		• • •	<b>å</b> €5°•.	డిటా.	åer•.						) 0	M
	0	14	0	59.47			څ <b>و</b> ي٠٠.	åe∽.	డిట <b>ా</b> .						) 0	Z
	0	12	0	113.41-			డిటా•.	డిటాం.	డిటా.					3	-	TS
	0	8	0	89-19		• • •	åer.	<u>ځوي.</u>	āu-			• • • •	***	8		P
				1041.70												-PART
3 +ం కలగూడెం శూర్పు జోంటుకా	0	10	0	\$3.66		•••	ື້ນຂ່າ.	<b>వ</b> క్షం,	•••	ı			•••	••	*	11
ವ ರ <del>ಲು ಕ</del> ್ ಪ್ರಾಂಶ್ ^{ಲೆ} ,																
7 యొండ్ కోపాడు బాటా లా	0	12	0	21.16	• • •	•••	åe™.	డిటో.	•••	1	•••	•••	•••		. •	
·	0	10	0	5.32			&45°4.	డిటా.							_	<b>P</b>
	0	-8	0	29.68	•••		డిటా*.	డట <b>ా.</b> డిటా.	•••	* • • •	•••		• • •		_	14
					•••	• • •	u⇔.	Gen.	• • •	• • •	• •	• • •	• • •	••	•	

[•] స్వంతకమకం.

## Memorandum by the Zamindar of Gampalagudem (East).

The various statements filed herewith contain in detail the answers to the supplementary questionnaire called for by the Committee. It may be noted from the statement No. 1, that the rates of rent for dry lands vary from 4 annus to Rs. 5-8-0 per acre; on wet lands it is from Rs. 4 to Rs. 14 per acre and on garden lands from Rs. 6 to Rs. 12. But the lands on which the dry rates exceed Rs. 3 are either, what are called 'pattiperallu' where the ryot has got exceptional facilities and grows valuable crops like tobacco, or building sites. In the wet lands also rates of rent above Rs. 10 are charged on lands for which new irrigation facilities were provided by way of new channels and new tanks constructed at the expense of the estate and the rates themselves were fixed with the consent of the parties and also with the approval of the Collector. Thus it will be seen that except in portions where either special irrigational facilities are given at the expense of the estate or where remunerative industrial crops are grown the rate is only between 4 annas and Rs. 3 in dry lands and Rs. 4 and Rs. 10 in wet lands. Before fasli 1307 the system of grain rent prevailed. In some cases this sharing system was in the proportion of 1: 1 and in other cases in the proportion of 2: 3 between the ryot and the zamindar. In fasli 1307 and 1310 there was private survey and the rents were commuted into money rents and they have remained stationary since then without any enhancement. In fasli 1340 and 1345 there was again a private resurvey. There have been no suits either for enhancement or for reduction in the estate. A statement showing details as regards the sale of holdings in the estate and the prices they fetch has also been filed from which it will be seen that the holdings are greatly valued by the ryots. A statement showing the amounts paid by under-tenants to the pattadars and the rent due to the estate is given, from which it can be clearly seen that there is a very high margin of profit to the pattadar even after paying the highest prevailing rate in the estate. A large extent of land both under wet and dry has been brought under cultivation as is shown by the comparison of the extent at the time of patta badhi, i.e., 1307 to 1311 and fasli 1346.

				1307-11.	1346.	Difference.
				ACS.	ACS.	ACS.
Dry		 		6,823-36	10,000.80	3,187.4
Wet	• •	 	• •	647.71	2,197·17	1,549.46

As regards the irrigation sources it will be seen from statement No. 3 that there are 24 tanks and 4 river channels. Of these 24 tanks 10 were old tanks. Six tanks which were in a ruined condition by fasli 1299 were restored from fasli 1300 onwards and 8 tanks were newly constructed after the Estates Land Act. All the tanks and canals are kept in a good condition by repairs from time to time. The expenditure on repairs will be seen from the detailed statement to be Rs. 1,91,100 spent between fasli 1299 and fasli 1346. It will be seen from another statement filed that while the average yearly demand of the estate for villages served by the irrigation works for the last ten years is Rs. 44,815, the average annual expenditure for the maintenance and repair of the irrigation works for the last ten years is Rs. 4,965. Thus the expenditure on this account is about 10 per cent of the demand.

In statement No. 9, details about the forest are given, it may be noted that it was held in O.S. No. 174 of 1902 on the file of the District Munsif, Bezwada, a suit between the estate and its ryots, that estate was absolutely entitled to the forests and that the ryots had no rights of any kind in the same, and the decision of the learned District Munsif was confirmed in Appeal No. 325 of 1903 by the Sub-Court of Kistna. The copies of those judgments are also filed.

There have been no assignments of any tank beds in the estate to the ryots or to any-body else nor have there been any encroachments thereon by anybody.

A copy of the title-deed of the estate is also enclosed.

The estate has given remissions during fasli 1339, 1340, 1341, 1342 and 1347, although there is no right on the part of the ryot to demand the same.

(పశ్న నె 1 రం.

ల్యాండు హెళాల్డర్సు స్టేటు మంటు. కృష్ణా జిల్లా, తిరుపూరు తాలూశా, గంపలగూడెం తూర్పు వంటు ఆండు వినగడప ఉత్తరపు వంటు యస్టేటు వైగారా సామాడులలోని ారేట్లయొక్క వివరములు, యాస్ట్రేకుతుకచ్చే ఆచాయము తెలియగల స్టేటుమెంటు.

<b>గుడిక</b> ట్ట్ర	ಮುರಕ ಶೆಕಿ	్ర ప్రవత్తముఖన్న	వి స్ట్రీర్ణం.	18 <b>சு essurabole</b> . பீது மூல்லள் குக _த ் கி.	చు భంటయొక	1 శీ క _{్ర} ివివరం.	ĺνου	ఎస్టేటుకుజా	ೈ ಆಧಾಯಕು
ముగ్రము.	శల్లం.	ేరేట్లు,	<b>u</b>	Jos Te wy Hen	శప్పేలు.	బస్తాలు.	వసతులు.	పాలె వీలు.	ெலு_ண.
	<u> </u>		1. Xox	లగూడెంతు	ార్సు వంటు	) ಸಾಹಂ.		_	
98 23	ಕ್ಟ್ಲಂ.	రూ. ఆ. <u>పె</u> .	3. 87.48	1	వరి.	12	- බීරා _ව .	రూ. ఆ. పై	3,731 9 2
		7 0 0 8 0 0 10 0 0	10.94 7.75 10.87		జాన్మలు.	3	వర్షము.		
		12 0 0 • 12 8 0 •	84.87 15.03	8	ేవేరుశ్నగ.	10			
		18 0 0+ 14 0 0+	0.84				   		
:			170.44	వెబ్లులా త్రస్త్ర బ			}		
; ;	మొరక.	0 6 <b>0</b> 0 8 0	0.23	18 38 78					
	·	0 8 0 0 10 0 0 14 0	156.82 0.28	* 6					
		1 0 0	100.61 24.59	భసతివరకు యీ శ్రీ ల గాసుభండిల్లన్నది.		<u> </u> 	,		
		1 6 0 1 10 0	102.38 42.15	25 80 80 80 80 80 80 80 80 80 80 80 80 80					
		1 12 0 2 0 0	108-98 64-11	6 A					
		2 2 0 2 8 0	84.86 19.22	48					
: :		2 9 0 3 0 0 ‡	8.50 4.52	AS AN			İ		
		8 9 0 ± 4 0 0 ± 4 2 0 ±	20.18 25.81 1.62	47.50 87.50 88.00 88.00			;		
		4 2 0 18 12 0	0.23	18 2					
			767.42	1807 2 1807					
ľ	<b>≅</b> ∂ໝ.	10 0 0	16.64	25-	భావులు.				
				కోపాడు ౖా	ా <b>మ</b> ం.				<u>;</u>
52 59	శుల్లం.	7 0 0 8 0 0	36.48 2.80		ಪರಿ.	16	చెరుత్ర.		3,429 8 7
		9 0 0	24.97 21.17	[ ]	·		ii.		
	<u> </u>	11 0 0 12 0 0	4.26 14.02				- <b> </b>		•

టనర్ కాలుబ్మకింద ఈ రోట్లు కౌరెక్ట్రరుగారు రిజిస్టరు చేసియున్నారు.
 తోటలు పల్లంగా చేయుచున్నందున ఆ రేబు తుర్పడినది.

[;] పాటి పెరట్ల.

[§] సివేశ్న స్థాముకు యోర్పడిన రోటు ఆయు_{లోనే}ది.

[။] మిక్సి పాగాకు వైగా పయిద్దువేయు జరిబు భూములు ಆಯುಶ್ರಸ್ತ್ರದಿ.

<b>గుడి</b> క ట్టు	ಹುರಕ ಲೆಕ	(భ*్తసుతముఖన్న	<b>పి స్ట్రీ</b> ర్థం.	ಎಂತ ಕ್ ಲಮುಸುಂಡಿ ನಾರೆಟು ಆಸಂಬ <b>ಲ್</b> ಕನ್ನಡಿ.	య భంట యొక	1 కే ఓ బివరం.	సీటి	ఎస్టేటుకువళ్	్ట్ర ఆచాయము.
<u>మి ల</u> ైము.	పల్లం.	ేట్లు.	<u></u>	206 Tr	<b>కప్పే</b> లు.	బస్తాలు.	<b>వ</b> ాసతులు.	పాలి పేలు.	రాకైము.
	-		2. ಹ	 రుకో పాడు	(గామం	ేషము.			
1762 59	శుల్లం.	రూ. ఆ. పై. 12 8 0 13 0 0 13 8 0	3. 7.80 0.52 0.50	20 00 00 00 00 00 00 00 00 00 00 00 00 0				<b>15</b> €. 3.	ŏ~, ⊌.
	ెము <b>ర</b> శ.	0 12 0 1 C 0 1 4 0 1 8 0 1 10 C 2 0 0 2 4 0 2 8 0 3 0 0 3 8 0* 4 8 0* 5 0 0*	122.99 246.07 5.16 294.63 25.55 377.79 12.90 87.05 45.66 7.85 14.73 25.65	స్ప 1310 షస్తు లగాయతు స్పె 1346 షస్తువర్తి. యా లులో బ్రస్తమి. ఆంతమ పూర్వణు వల్లం పాల్పిలు వడ్డిరాగాను జుక్తాలు తుమ్కం మర్వాలుగా బ్రస్తితి.		3 10	ක තිර ක		
870 7	శుల్లం.	5   0   0   0   0   0   0   0   0   0	20.34 26.33 4.13 4.94 3.90 2.13 1.50	Description of the control of the control of the control of the control of the control of the control of the control of the control of the control of the control of the control of the control of the control of the control of the control of the control of the control of the control of the control of the control of the control of the control of the control of the control of the control of the control of the control of the control of the control of the control of the control of the control of the control of the control of the control of the control of the control of the control of the control of the control of the control of the control of the control of the control of the control of the control of the control of the control of the control of the control of the control of the control of the control of the control of the control of the control of the control of the control of the control of the control of the control of the control of the control of the control of the control of the control of the control of the control of the control of the control of the control of the control of the control of the control of the control of the control of the control of the control of the control of the control of the control of the control of the control of the control of the control of the control of the control of the control of the control of the control of the control of the control of the control of the control of the control of the control of the control of the control of the control of the control of the control of the control of the control of the control of the control of the control of the control of the control of the control of the control of the control of the control of the control of the control of the control of the control of the control of the control of the control of the control of the control of the control of the control of the control of the control of the control of the control of the control of the control of the control of the control of the control of the control of the control of the control of the co	ాడు ₍ గామం. వర.	16	ସ୍ଥି <b>ଧ୍ୟ</b>		3,142 5
	<b>ెప</b> ురక,	13 (0 0+ 14 (0 0+ 15 (0 0+ 1 0 0+ 1 0 0 1 4 0 1 6 0 1 8 0 2 0 0 2 2 0 2 8 0	9.57 1.48 1.55 191.40 64.54 27.57 13.46 58.75 71.01 19.39 23.02	స్త్రే 1810 ఫస్టర్ లనాయతు స్త్రే 1846 ఫస్టర్మని త్రస్తే మండ్రిస్తో పూర్వము పల్లముకు పాత్రిపేలు వడ్డతిన్ని సహకాలుగా త్రండిత్రన్నవి.	జాన్మం వేరుశేసి*.	3 10	చెం.		A to the first

# ఇవి పాటి పెరట్ల. మెరకరేజు చేరిన దెయున్నది. 🕇 ఇవి పాటివెరట్ల. కాంశ కాలము. తీరువా యిచ్చి సాగుచేస్తూ, మామాల కల్లంగా మార్చమని కోరినందున తీరువా రేటు గూ 10 లు.

3 6 em	ಹುರಕ ಶೆಕ	[ <b>మ</b> స్టు	త ము	లగ్న	వి స్టోర్లం.	ಎಂತ ಕ್ ಅಮುಸುಂಡಿ ರಾ ರೇಬ ಅಮಲಲ್ ಪ್ರಸ್, ಡಿ.	కంట యొ	1 కి కృ _{డ్} వివరం.	సీట	<b>ఎ</b> స్టేటు <b>కువ</b> శె	్నే ఆచాయము.
<b>త్తమ</b> ు.	కు్ల్లం.	1	్ట్లా.			8 2	<u>                                      </u>	బస్తాలు.	వస్తులు.	పారి విలు.	రొఖ్ <u>ర</u> ము
				-	მეი	စ်စဆာတ် (7	ామం శేష	.మ			-
7	ాపురశ .	8 3 5 5	0 8 0	2. 0. 0. 0. 0.	3. 43.41 2.20 19.89 1.30					రూ. ఆ. <mark>పె.</mark>	రూ. అ. ై.
•	' '			•		4. చిల్టేం	్గామం.	•			
3 72	ಕಲ್ಲ ೦.	8 9 10 12 12 14	00008	0 0 0 0 0 0	15.05 0.30 7.45 106.58 181.42 4.13 15.45	రేట్లు ఆడుకునా ⁴ డిన్నవి. యిం సమక్రాలులుగా ఉండిత్రన్నవి.	<b>వ8.</b>	16	<b>చె</b> రు <b>వు</b> .		6,389 11  1
	ెమరిక .	0 0 0 0 1 1 1 1 1 2 2 2 8 4	6 8 12 0 2 4 6 8 10 0 4 8	3 0 0 0 0 0 0 0 0 0 0 0 0 0 0	9.45 28.09 17.39 128.05 274.20 1.50 42.36 16.62 10.42 23.55 35.92 9.91 18.88 20.47 43.14	66 - 21 1311 478 om cook 21 1346 478 886 com-	జూన్న. వేరు శనగ.	10	వర్హం. కర్హం.		
1 78	కల్లం.	6 8 10 12 12	0 0 0 8	0 0 0 0	76.60 12.28 39.12 9.36 0.54		<b>88.</b>	12	చెరుభ్రఖ.		2,135 2 0

[•] పాటెపెరళ్లు.

[†] ఈ రేటు టుర్పడుటకు కౌర్మం నల్ల చౌరుత్ర తీసివేసి లాశట్టు భూమి నజారానలేకుండా 12 మంది రయితులు రూ 1,500 లు య్రార్ మరమ్మతు నిమి క్రం నూటికి ఆ 8 లు వస్టితో యిచ్చినంమన ఈ రేటుకు యివ్వహైనది. రూ 1,500 లు తీసుకున్న తారీఖు 1901 వ $_{\psi}$ బవరి 6 జ తేది.

<del></del>				-	CINIES I	UNNU A	CI COM.	MIIIE	Ľ	( Gar	rrb <del>aru</del> Arrosa.
గుడిక ట్లు కా	ಮರಕ ಲೆಕ	( <b>భ</b> స్త్రుత	ముఖ్ర	٤.	వి స్టీర్ణం.	್ರಿಂಕ ಕ್ಕಾಪುಸ್ಕಂಡಿ ಯಾ ರೆಟು ಅತುಲುಲ್ ಪ್ರಸ್ತಿ ಡಿ.	cas :	1 6	ಸಿಹ	ఎస్టేటుకువా	్త్రీ ఆచాయక
<b>హ</b> రైము,	శల్లం.		ట్లు.			Loss Ten	కప్పేలు.	8학생.	వస్తుకు.	పారి వీలు.	8747_66
					5. ⊖ილ	ಸೆಯಭುರಂ	ౖ⊼ామ0 శే	<b>మరుు.</b>			· · · · · · · · · · · · · · · · · · ·
1171 73	పారక.	0		3.	ა. 13.42	f	కాన్నలు.	3	వర్ష ం.	రూ. ఆ. 🔁	
ŀ		1	12		89.33			- •			
	1	1	0		158.30 51.57		వేరుశ్వగ.	10	వర్షం.		
		1 1	6		3.43	‡			1		
		i	1 1	0	47.49	+	<u> </u>				
	i E	1		0	0.50						
ļ	1	2	1 1	0	76.71	]	}		] ]		}
		2	4	0	23.87			ı			
1	l i	¦ 2	8	0#	39.59	<u> </u>	1 1		i j	, , , , , , , , , , , , , , , , , , ,	1 1
}	ł	3	0	0 🛊	27.24						
<u> </u>	ļ	3	8	0 #	0.85		ļ.	1			
					527.30						}
1		l	1 (		<del></del>	1 .			J (		1 1
_						6. ల <u>క్ష</u> ిపుర	<b>ం</b> గ్రామం. ్				
2588 81	<b>పల్ల</b> ం	6			1.96	§	<b>చ</b> 8	16	చెరుభ్రలు.		7,191
		8	8	0	31.36		<u> </u>				
		9	1 1	0	16.73 74.37						1
		10	1 1	0	85.96	•	] ]	1	}		
	1	11	o l		0.67	§			]		
		12	0		125.09	,	1		İ		
		12	8		9.44			•			
					345.58		<u> </u>				
}	మెంక	0		1)	11.00	×8 *	#ాన్నలు	8	వర్హం		
ŀ	]	0		0	338.01 24.78	1346 x 470 x680 000068047765660.	ارد به درې	1.0			
		0		0	17-55	13. 3	చేరుశ _ర x	10	<b>వర్ష</b> ၀		j
j	1	1		0	146.75	25 X					1
]		ī		0	62.23	8 8 8					
]	}	1	1 1	4	316.90	13	jj		]		
		1 1		0	14.42	S. 6					
İ		1	8	0	105.22	18 18 15 15	1				
		1	10	0	50.76	1 8 F					
Ì		1		0	73.34	k a	[ [		]		
		2		0	577.96	వ ఫస్టర్లీ లగాయకు స్ట్ర రేట్లు ఆమలలో ఉన్నవి.					
	} .	2		0	23.39	35 E					
	1	2 6		0	30.98	" E			[		
1		٥	U	۷ţ	2.89	1807	] }				1
{					1795-18	1	]				
					1.30.10	150		!		] [	
<u> </u>	-	<u> </u>	<u>,                                     </u>		ı- <del></del>	I ·	, 1	İ	ı	) j	£ '

**^{≉.}** పాటి పెర•్లు.

త్రవైది.  $\ddagger \frac{1811}{1811}$  క ఫసీ లగాయకు ప్ర1346 క ఫసీ కరకు ఈ రేట్లు ఆమలులా భండియున్నవి. అంతకు పూర్వం కల్లం పారిపేలుక పారక తుఖు మెక్టాలు నజరు మెక్టాలుగా యుండియున్నవి. \$ స్న1307 క ఫసీలీ లగాయకు స్న1346 క ఫసీలీ కరకు యీ రేట్లు ఆమలులో ఉన్నవి. యంతకు పూర్వము పాట్టి పేలు సరికి.

పాలీ పీలు భద్దతి.

<b>సడి</b> కట్టు	<b>කර</b> ණ විණ			ష	వి స్ట్రేక్టం.	Jos Tretan Role	الم يادي. الم يادي	l —	1 కి క _{ర్} విజరం	సీటి	ఎస్టేటుకుకశ	్చే అదాయము.
An jam.	శుల్లం.	-E	ట్లు.		> & 	José Tro	Þ	శక్సీలు.	బస్తాలు.	వసతాలు.	హాల్ పేకు.	రొభ్డము.
					-	7. మర్ల	ရှိစ (	<del>గామ</del> ం.				
56 95	శుల్లం	రూ. 4 4 5 6	9. ( 8.0 10 0 8 0	)	3. 2.35 5.87 13.44 25.08	5 4 20 25 56 20 20 20 20 20 20		వరి	16	<b>వ</b> ెరువు		రూ. ఆ. ై. 6,961 4 2
		6 7 7 8 9	8 0 0 0 0 0 0 0 0	)	22.89 51.21 2.54 7.53 5.15	ఫసరీలనాయకు స్ప 1346 ఇ లాయణక్తువి. ఇంతకు పూర్వను						
		10 11 12 12 13	0 0 0 0 8 0	)	167.83 25.89 19.79 5.87 20.93	స్ప 1311 వ ఫస్టరీలనాయణ్ ఈ రేట్లు ఆమాబ్యాయణ్వవి.	xxxx 3 3 3 3 3 5 5 5 5 5 5 5 5 5 5 5 5 5					
					376.37	26 %	, X & &					
	ెమరక	0 1 1 1 1 2 2 2 3	8 14 0 2 4 6 8 10 0 4 8 0	0 0 0 0 0 0 0 0 0 0 0 0	88.64 194.46 35.76 198.29 13.15 445.83 20.16 112.99 235.79 10.40 85.30 28.06 7.35	the example of $1346$ and $1346$ and $1346$ and $1346$ and $134$	ు నజిరుమక్కాలుగాత్రన్నవి.	టాశా] పేరు శేదగం	3 10	<b>జర్జ</b> ం		
			. ما	٠.		కూర్పు	మా I	భ వరం ౖ గా		3×4 1	1 1	19664 I 1. 3
93	<b>శ</b> ల్లం	6 7 8 9 10 11	0 0 0 6 0 8	0 0 0 0 0 0 0	10.80 0.46 22.67 1.00 3.85 66.13 3.28 0.65			పరి.	16	<b>ెబెరు. ప్ర</b> ు		2,964 1 3
					108.89							ామకాని ఆ వెరువ

[#] ఈ రేబు యేర్పడుటకు కాగణం కటికినేని విజయామయ్యగారు రముతుంద్ద జీరాయితీ భాములుకొని చెరువు పాసుకొని ఆ చెరువు ' కల్లం దరికట్టు సాగుచేయలోక తిరిగి మెబ్ట్లేటు జమీంజారుగారికి రూ 4,000 లకు ఆమ్హినందున కొనివారు యా భాములు నజరానాలే గా రయితులకు యిచ్చినందున ఈ రేటు యేర్పడినైద్ యున్నది. 1912 ద సంగ్రామ 30 ద తేదిన మరిమృతు విశ్వాయం. † పాటికెరిట్లు.

					JIMIES E						nhereRagem
గుడికట్టు మొత్తను.	మొనక లేక పల్లం		మువు స్ట్రు.	ేష	విస్టర్లం.	ಎಂಕ ಕ್ ಲಮುಸಂದೆ ಭಾ ಕೆಬು ಅಕುಹಲ್ ಕ್ರಸ್ಪತ್ತಿ.	య కంట యొక	i	స్టీటి వసతులు.	ఎ స్టేీకుుకువ	చ్చే ఆచాయము
_	,		14)			2006 W	కప్పేలు.	బస్తాలు.		పాలి వీలు.	5ு ஷ்டு ≾வ
		]		!	8 35-7	<u>ి గె</u> స్ప్రమాధ≲రం	 	<u>ತ</u> ್ವಸ <i>ು</i>			
1	1	<b>ბ</b> თ.		<b>3</b> .	) ಎ.	-ಎ + I		1	,	11	හැ.  ఆ.
	పురక.	0	12	0	78.23	<b>§</b>	8, 2,9	3	వర్దం. డిటా.		
		1	0	0	31.62		వేరు శనగ.	10	డిటా*.		
		1	8	0	68.94 93.05						
	1	i	10	o	1.70	ļ ·	!	Ì			
	1	2	0	0	410.32	‡		·			
	1	2	8	0.			· !	İ			
		4	0	0*	0.35	]		ļ.			
					688-18						
'	ļ	<b>i</b>				·  9. పడమర:	 మాధ్వర <b>.</b>				1 - 1
09,1 4	<b>పల్ల</b> ం.	6	:0	0	7.62	<b>3</b> 8 8 8 8 8 8 8 8	ಪರಿ.	16	ెబెరువు.	11	3,108 1
	i	8		0	18.23	[ 16					
	1	10 12	,	0	38.85 11.57	* 3kg, 60,000					
		12		۱		(2007)	ŀ				
-			.		76.27	¦ <b>x</b> 8			. !		
	"మొరక.	0	6	0	3.38	58 xX xx 8.	జూంన్న.	3	వర్షం.		
		0		0	16.75	72. ₹	ವೆರುಕ್ಸ್.	10	వర్హం.		
İ		i	12	0	33.90 178.44	1346 K					
		1 1		ŏ	141.59	1					
	!	1		0	2.66	124 BE			1		
		1		0	67.77	2 %	ļ				
}			i I	0	88.20	errowski					
1		<b>2</b>	ł i	0 0	108.29 49.31	1 2	-				
]	<b>,</b>	2		0	36.49	4750 ey	1		}		}
1		4		0	1.44	79 20					
1		5	0	0	0.58	1307 52, 3.					
					728.80	1307 478 evek evek evek evek evek evek evek eve					
Ì						12 13 12 13 14 14 14 14 14 14 14 14 14 14 14 14 14 1					
1	'	,	'	•	10	. విన×డావు,	කු <u>ම</u> ුරනු සෙට	600.	•		•
056 83	√ల్లం.	10		(0	18.18	‡	<b>≥8.</b>	16	చెరువు.		3,784
		12	0	0	123.64			ļ			
		12 13	12	0	2.24 1.50						
-		14		0+	5.46				l .		
ı		16		0	5.24	§					
	1										
					156.26	-		<u> </u>			

^{*} పాటి పెరట్ల. † పాగతోటలు పల్లంగా చేసినండున యీ తేటు యేర్పడినది.

‡ స్ప 1307 ఫసరిలగాయతు స్ప 1346 ఫసరి వరకు మూ రేట్లు ఆమలులో భున్నవి. ఇంతకు పూర్వం పల్లంపారి వీలున్ను మెర తుఖుం నజరు మక్తాలుగా భున్నవి.

§ స్ప 1320 వ ఫసరీ లగాయతు స్ప 1346 వ ఫసరీ వరకు ఈ రేట్లు ఆమలులో యుండియున్నవి. ఇంతకు పూర్వం పల్లం పా ఫీలు పద్ధలి యాంన్నవి.

<b>స</b> డిక ట్రు	ಮರಕ ಶೆಕ	్రభాస్తుక	కము	లన్న	n å Ko	208 5° e xwx 02	రేటు <b>ఆ</b> మలులో తన్నది.	య పంటయొక	1 కి ్రా వివరం.	<b>ಸಿ</b> ಟಿ	<u>ه</u>	్దేటుకు	ងដ		దాయ	సము	•
ක <u>මූ</u> නා.	కుల్లం.		కీట్లు.		బ్ స్ట్రీర్ణం.	30886	معية مست والج	శక్సీడా.	ఖస్తాలు.	వసతులు.	ಘ	Dీపీలు <b>.</b>		δ	ొఖ్రా	_ము	
					10. a	 ನ ಸ್ಕೃಷ್ಣಕ	6 <del>6</del> <u>€</u> 5	ಕು ಸಂಟು—	- శోషము								
1	)	రూ.	ಆ.	3.	) a.	X O S	30 Q		ł	]	రూ.	₩.	<b>2</b> ·	రూ	<b>~.</b> ∶	၂မ.	3.
	పొంరక.	0 1 1	8 0 8	0	10.00 165.01 182.78 6.08	40 x 220	Later & Die	జూన్న. చేరుశనగ.	3 10	వర్తం. వర్తం.				•			
		1 2 2 2	12 0 4 12	0 0	97.47 100.67 215.60	1 13 x 13	8. G048							4			
		3 4 6	4 0	0 <b>*</b> 0 <b>*</b>	11.11 1.26 1.32	Sid erace	రేట్లు ఆమాలలోయున్నవి. ఆం 10 సుక్తాలు నశివ మక్రాలుగా			,				٠			
		:	  - 		791.30	1 .	<u> </u>				ļ.	ļ.					
E (	ļ 1	·	1	I	11.			। ్ పడచుర్ వర	) මො:			1	i	;		l	ſ
1 77	కల్లం.	12	0	0	54.86			వరి.	16	≅හ්නු.		İ	1	2,0	27	12	9
	మెరిక .	2	0 4	0	36.08 63.79	भूः व्यवस्थि स्थ	కల్లం పాల్ క్రండీయున	జాన.	3	వర్గం.				1	1		
		2 3 4	12 4	0 0 0	60.87 177.70 8.41	× 1846	్ చూర్వడు కట్టం పాలిపీలు ఒకుక్తాలు గాభండీయున్నవి.	ేవేరు శేనగ.	10	వర్హం.							
		, ,			346.85	m color	). ఆంత్ర కాలువజి										
	සරික.	8 10 12	0	0+ 0+ 0+	2.01 7.57 12.51	88 124 134 135 136 136 136 136 136 136 136 136 136 136	জ্ব শুস্থ্য కుట్తుకి మ			భావులు. డిటా. డిటా.					1		
					22.09	1320 E	్రేస్తుు ఆమబల్లో భన్నవి. అంతేకు 'చ కథరి మరక తుఖుని మక్కోలునజను ష								1		
	' . '		•	•	12. ఆనువు	ာရငန္ ၂	తూన్ను మాయ్ప	ූ ක <b>ංහා</b> 1/8	్రామం.	'		ኒ ፣ -	'			1	ſ
54 93	ಹುರಕ.	0	12		8.88	37.		జాన్న.	3	వర్హం.			1	;	992	6	1
		1	0 4	0	98.67	8	,	వేరుశ _న x.	10	åe∽.							
	; ;	1	1 .	0	5940 85.31	800					i	:	1				
1		2	8	1	62.09	T & towarton						11	1				
	1	8	0	0	1.50	χ, φ,	•	: 1									
		3 8	8	0	46.66 24.54										ı		!
		4	0	0	5.21	\$ 12.0g	^χ φ.										·
1		. 4 5	8	0	3.20 8.60	1328 ₺	\$ 22 & x x y y	[			i 						
	1	_	1 21	140	1 71.00												

• పాటికెరట్ల.

🕇 పాగాకు, మిర్చి వైగాలకు ఏర్పడిన రేటు ఆయిఖన్మది.

												_		LJ	Cast	
<b>గు</b> 1ిక ‱_త్త	es es	ಮರಕ <b>ಶೆ</b> ಕ	_	ముత్రన ట్లు.	<b>.</b>	వి స్ట్రీక్టం.	ಎಂಕ ಕ್ರಾಲನುನಂಡಿ	్తేటు ఆమబలా ఉన్నది.	ـــ دا	1 8 6- 9580.	þв	يُرِد	టుక	పవ ₹	్న్ ఆధాయ	5 <b>15</b> 00.
		కల్లం.		~··			<u> </u>	8	కప్పలు.	ജു്ളം.	భసతులు.	ಕಾರಿ	వీలు	٠.	5 <b>~</b> 4)	.ము.
						18	. <del>'</del>	್ಷ ಕೃತ್	ായ വ്യാ	) <b>.</b>	_					
• •		1	రూ.	<del>હ</del> . ] ;	3.	<b>.</b>	1			<u> </u>	l i	థా.	છ.	<b>3.</b>	రూ.	ا . <del>و</del> . ا
1313	94	గుల్లం.	5	0 0	i	17-11	8.		<b>ಷ</b> ರಿ.	12	చెరువు.		.	٦- ا	2,127	
i			5	14 0		0.86	80									
}		ļ	6	1 0		51.27 3.17	ste fab Bonds		•							
			6	2 0		10.98	ريا	ı	ļ							
1		<b>j</b>	6	8 (		1.00	SS					:				
		1	8	0 0	•	39.75	\$ 55.00			i				ļ		
			8	2 0		0.72					i i				į	
			8	6 0		0.12	S.		<u> </u>							
			8 10	12 0		0.10 1.88	1345									
,			12	1	, ) #	7.88		4								
			12	1 1	#	0.60	150	, d								
			12		#	0-56	88	offine A.								
			16	8 0	*	0.03	€ සයිදිහි.	જ								
						135.63	5500 me 5005 to	<u>ಶಿರ್</u> ಶಚಿಕೆಸಿ								
1		<b>ా</b> తురక:.	0	8 0	)	25.65	¥.	a o	1	:					:	
				10		30.21	35	de S		1						
			0	11 0	)	7.54	18	ဂ္ဂ		i i	l					
1			0	12		43.89	1822	విలువరంచి								
			0	13 ( 15 (		33.53 9.25										
			1	0 0		190.57	1,50	ကိုအ					ľ			
- 1			1	1 0		97-10	ş	β								
	-		1	2 0		1.72	ر کا	8	]							
			1	3 0		22.95	8	12	Ì							
Ī			1	4 0 5 0		78.94 16.16	3	কু কু		!			i			
			1	6 0		1.00	E	<b>D</b>								
			1	8 0		40.93	6	<b>ම</b>		j						
		[	1	9 0	)	0.16	B	ఠశ్వవి. ్ని 1345 జ శస్త్రతా ఆ శిస్తున్న యకారాలమీద	ĺ							
			1 1 1	10 0 12 0		63.25	ß	NS SR								
1			1	12 0 14 0		4.24 21.70	Š	<b>8</b>								
İ				14 0 15 0		81.70 6.90	رها	<b>-</b>								
1			2	0 0		23.74	\$	120								
ĺ			2	2 0	, [	21-17	45	o ,								
			2			0.80	13	& 								
	-		2	4 0		1.52	127	3 3								
1			2 9	5 0 6 0		0.29 0.13	98	þ			Ī					
1			2	7 0	1	0.13	رغ	ž Ž								
			1 2 2 2 2 2 2 2 2	8 0	Ì	1.31	OUT ( TIESO K)	శిస్తు నిధారణ కాబడీతన్నవి.	1		-			-		
			2	11 0	ļ	7.97	υ,	ž1	1						į	
- 1		<u> </u>			-			:		. ,			$\bot$			

పాగతాటలు పల్లంగా సాగుచేస్తువున్నందున ఈ రోటు యేర్పడినది.

	East]						· · · · · · · · · · · · · · · · · · ·		
డిక టు	ಾಜಕ ಶೆಕ	్ర <u>ఖ స్ప</u> ుతనుఖక <b>్త</b> ్త	£ <u>సీర్</u> లం	Feedback & feed was every feed was so of feed feed feed feed feed feed feed	ಯ ಪಂಟ <b>ಾ</b> ಯಕ್ಕ		సీట	్టేట క వశ	్పీ ఆచాయము.
, <u>ජ</u> ్తము.	<b>క</b> ల్ల <b>ం</b> .	**************************************	1.6	Dos Treaments &	శవ్సీలు.	బస్తాలు.	వాగతులు.	పారి ఫీలు.	రొఖ్యము.
			18. ~~	. మర్పు <del>చిం</del> తం	ూమం—శే	X to,	•		
		රාං. පු. වූ. 2 1 2 0	ಎ. ೦.೦೨	13 e		!		హ. ఆ [పై.	రూ. <b>ఆ. 3</b> .
		8 0 0	0.04	్యం హాగ్గా కొన్నాడు. ఈ గాడం స్ట్టుకిని వహ్హ వహసీపరకు ముత్తాలబడకు శిమ్కృధారణ కాబడియున్నవి. ఎకారాలమీద బిలువరించి రేటు సిన్గారణ చేసియున్నాము.					
		8 12 0 •	0.28	1822 a r 228 com 2 su.					
		4 0 0*	0.79	(4.40 Kg)				1 1	
		4 18 0#	2.40	A ST CR					
		6 0 0 .	2.02	Start Start Start Start Start Start Start Start Start Start Start Start Start Start Start Start Start Start Start Start Start Start Start Start Start Start Start Start Start Start Start Start Start Start Start Start Start Start Start Start Start Start Start Start Start Start Start Start Start Start Start Start Start Start Start Start Start Start Start Start Start Start Start Start Start Start Start Start Start Start Start Start Start Start Start Start Start Start Start Start Start Start Start Start Start Start Start Start Start Start Start Start Start Start Start Start Start Start Start Start Start Start Start Start Start Start Start Start Start Start Start Start Start Start Start Start Start Start Start Start Start Start Start Start Start Start Start Start Start Start Start Start Start Start Start Start Start Start Start Start Start Start Start Start Start Start Start Start Start Start Start Start Start Start Start Start Start Start Start Start Start Start Start Start Start Start Start Start Start Start Start Start Start Start Start Start Start Start Start Start Start Start Start Start Start Start Start Start Start Start Start Start Start Start Start Start Start Start Start Start Start Start Start Start Start Start Start Start Start Start Start Start Start Start Start Start Start Start Start Start Start Start Start Start Start Start Start Start Start Start Start Start Start Start Start Start Start Start Start Start Start Start Start Start Start Start Start Start Start Start Start Start Start Start Start Start Start Start Start Start Start Start Start Start Start Start Start Start Start Start Start Start Start Start Start Start Start Start Start Start Start Start Start Start Start Start Start Start Start Start Start Start Start Start Start Start Start Start Start Start Start Start Start Start Start Start Start Start Start Start Start Start Start Start Start Start Start Start Start Start Start Start Start Start Start Start Start Start Start Start Start Start Start Start Start Start Start Start Start Start Start			}		
		6 4 0 •	0.06	క్రియం _{హెగ్గ} ా కొన్నారు. వ ఫస్లీజరకు _{క్} డతి సెంబడకు ఎక్రాలమీజ బిలుజరించి రేటు					
		6 6 0 •	2.01	දිරණිට යා _ද හා තින් න දාදුව්කරුහි දක්ව තිය ఎక					
		6 8 0*	0.62	ho :r- treat	; 				
		8 0 0 •	4.93	1					
		8 2 0 *	0.49	345 gre 1345 9975075					
		8 4 0#	0.08	350					
		8 10 9*	0.87	500 1/2 1/2 1/2 1/2 1/2 1/2 1/2 1/2 1/2 1/2 1/2 1/2 1/2 1/2 1/2 1/2 1/2 1/2 1/2 1/2 1/2 1/2					
			767-17	5 8 20 5 5 5 5 5 5 5 5 5 5 5 5 5 5 5 5 5 5					
1	<b>!</b>	[	14.	Xogent-Bo	- ఖడకుర నం	Ano.	ļ I	(   1	[ ]
91 5	ి మొందక.	0   8   0	7.29		కాన్న.	3	కర్గం.	1 1 1	79   8  8
		0 14 0	81.40	क्रा १ तर ०			<b>A</b>		
		4 0 0+		ا ھ	ವೆರುಕನಗ.	10			
			41.94	1307 872.20					
	శుల్లం.	4 0 0	7-1 t	# 50 CO	<b>5</b> 8.	12	ਜ਼ੋ ਹੈ.		
						_			

మిర్చి, పాగాకు వైగారాలు వేయు జరీబు భాములకు యేర్పడిన గోకం అయివున్నవి.

3. జే. త్రామయ్య, రెవిన్నూ జ౯ెస్పెక్ట్ర్లు.

[🕇] కోటగిరి జగన్నా భరాయునిగారి గార్డియను.

## Memorandum by the Zamindar of Elamarru, etc., estates, dated Nuzvid. the 8th April 1938.

A ratewar statement A for money rents—(impartible and partible) is appended herewith. There are a few cases where rent is paid in kind and a separate statement B therefor (partible and impartible) is also enclosed. So far we are able to gather, it would seem that asars or sharing system was in vogue first, and it was followed by joint ijars system which, in turn, was replaced by money rents called visabadi system between the years 1870 and 1880. The money rents seem to have been fixed by the ryots themselves having reference to asars principles, i.e., nature of the crop, nature of the land, and the share to which the zamindar is entitled.

- 2. Meras at varying rates from half a pie to two annas eight pies per acre are being levied in some of the villages of both partible and impartible estates. There is only one instance where meras are levied at one and a half pies in the rupee. All these are being paid to the artizans for some village service. There are rusums in only one village Amberpeta at one pie per rupee and six pies per each patta for the two deities Siva and Vishnu in the village and they are being paid to the village communities whenever demanded. They are printing charges at three pies per patta in 12 villages. All these exist in the West Godavari villages and were in vogue even during the time of the receiver, prior to 1916, i.e., long before the estate was handed over to me. Orders have been issued to discontinue all these except meras the continuance of which is being demanded by the villagers themselves as they want the services of village artizans during the times of God's festivals recurring every year and for agricultural purposes as well.
- 3. The water sources in the estate partible and impartible are (1) estate irrigation tanks and their supply channels in the upland villages.
- (2) Canal water of Godavari and Kistna under the anicut system in the delta portions. The total number of irrigation tanks in my estate (big and small) is about 90.

A statement C showing the amounts spent for irrigation purposes since fasli 1322 is enclosed. The tanks and other water sources are being repaired whenever occasion arises. No irrigation tank bed lands were assigned for cultivation purposes.

- 4. Waste lands are being assigned to cultivating tenants as occasion arises. A statement D showing assignment of such lands since 1908 is herewith enclosed. A separate statement E showing assignments of private lands is also herewith appended.
- 5. The estate revenue and cash accounts are being maintained in accordance with the Village Manual and Court of Wards Manual.
- 6. Statements F and F-1 showing the Demand, Collection and Balance of each village in my estate for fasli 1344 separately for partible and impartible have been prepared and are enclosed herewith.
- 7. The information regarding the total number of pattadars who sublet their lands is not available as our estate accounts show only pattadars who pay rent direct to the estate. However enquiries show that pattadars sublet their wet lands for 10 to 15 bags of paddy per acre and zarib or garden lands at Rs. 100 to Rs. 120 per acre. Statement G hereto appended gives particulars of some of the registered leases relating to wet, dry and lanka lands in the estate and show the rent realized per acre in sub-letting.
- 8. The information regarding rents prevailing in mokhasas, inam villages, etc., is not being maintained in my office as the mokhasadars pay to the estate a lump sum as kattubadi or jodi.
- 9. There are forest areas in 9 villages of my estate. Grazing rights are allowed in the forest on permits and subject to payment of fee. A statement H showing the rates of grazing fees levied is herewith enclosed.
- 10. There is an extent of about 4,300 acres of private land in my estates. These have been private lands from time immemorial.
- 11. All the villages except four in my estate have been got surveyed either by the Government for water-rate purposes or by the Court of Wards during its management and the same is now in force in my estate. The four excepted villages were got surveyed by a special agency and the said survey has been in force.

True copies of the sannads are herewith enclosed.

Enclosures.

Statement A of rates of money (visabadi) rent prevailing in the villages of Elamarru, Penjendra, Amberpeta and Viravalli, etc., estates.

Kovvus Taluk.

						_			·							EC	> <b>∀∀</b> Ū	в Та	LUK.		<u>-</u>				,			Lates adjoir	preval ling G villag	ling in overnmen.	the nent	_			; ;
Seriai number and Villago	name	of the	D		Up to AA. 8.	Above At. 8 to Be. 1.		Re. 1 to Re. 1-8-0,	\$	EST. 1-0-0 VO EST. P.	Be. 2 to Be. 2-8-0.		Be. 2-8-0 to Be. 3.	0 8 4 4 4 6 8 6 8 6 8 6 8 8 8 8 8 8 8 8 8		Bs. 8-8-0 to Ba. 4.		Bs. 4 to Bs. 5.	Ba. 5 to Ba. 6.	•	. Ka. 6 to Ma. 7.	Ba. 7 to Re. 8.	B. 8 to 9.	Total.		Grand total,		Particulars of land.		Rate per sorts.			R	em <b>arlo</b> ,	
1. Settipeta 2. Atlapadu 3. Munupalli 4. Korupalli	•	Total	1	• • • • • •	2 '9 11		8  5  13	5 9 2 16	٠.	1 5 	1 19  20		8 5 17  25	2 3	27 35 2 	14 40 61 		37 67 119 46 269	684 86 177 193		15 7 13	10 3 2 3 	2   2	896 246 456 266 1,864		396 246 465 266 1,864	•	Dry.		4 12	•		Kal	dhari.	
				-									Dry.			<b>T</b> .	AN UZ	T/	LUK.							Bal	bat we	t.	•			6	Rate In the	prevailing adjoining ment villag	(ca.
Berial number and name of the villages.	Above As. 8 to Re. 1.	Be 1 to Be 1-8-0.	Re. 1-8-0 to Re. 2.	Be 2 to Bs. 2-8-0.	Be 2-8-0 to Ba S.	Rs. 8 to Rs. 8-8-0.	Ba 3-3-0 to Ba 4.	Bs. 4 to Bs. 5.	Ba. 5 to Ra. 6.	Rs. 6 to Rs. 7.	Bs. 7 to Bs. 8.	Ra. 8 to Ba. 9.	Ba. 0 to Ba. 10.	Bs. 10 to Bs. 11.	Rs. 11 to Rs. 12.	Ba. 12 to Ba. 18.	Ba, 18 to Be, 14.	Bg. 14 to Bg. 15.	Ba. 15 to Ba. 16.	\$ 42 18		Es. 20 to Es. 21.	Total.	Up to Be. 2.	Above Rs. 2 to Rs. 3.	Ba. 3 to Ba. 4.	Ba. 4 to Ba. 5.	Ra. 5 to Ra. 6.	Above Ra. 6.	Total,	Grand total.	Dry	Particulars of land.	d Bate per sore.	<b></b> ,
	,					· 28 · 28 8	54 22 11 61	166 224 109 402	882 256 105	95 44 45	19 11 1		•										809 648	•	••					••	801	Wet	••	110 10 11 14	Ů. Q

Statement A of rates of money (visabadi) rent prevailing in the villages of Elamarru, Penjendra, Amberpeta and Viravalli, etc., estates—cont.
Tadepalligudem Taluk.

													LAD	BPA	mignn	<b>3</b> 7	ALUE.	•											
					:	Dry.						Wet	unde nks.	- c		М	amel a	et (del	te).			Baj	pat (we	<del>ե)</del> .		Rates p adjoinin	revall g Gov illager	ling in the rerument	•
Serial number and of the village	name	Up to 44. 8.	Above As, 8 to Re. 1.	Be. 1 to Bs. 1-8-0.	Bs. 1-8-0 to Bs. 2.	Re. 2 to Be. 2-6-0.	B.s. 2-8-0 Be. 3.	Ra. 8 to Rs. 8-8-0.	Bs. 4-4-0.	<b>25.</b> ←8-0.	Total,	Up to Bs. 4.	Above Es. 4 to Es. 4-8-6.		Up to Be. 8. Adove Be. 8 to Be. 4.	Be. 4 to Be. 5.	Bs, 5 to Bs. 6.	Bs. 6 to Ba. 7.	Rs. 7 to Bs. 8.	B. 8 to B. 9	Total.	Up to Bs. 2.	Adove Bs. 2 to Be. 3.	Total.	Grand total.	Particula of land	re	Rate per agre,	Rem <b>erks</b> .
1 Anumulianka		 1,161	891   895	491 2 9  502	172 4   176	108  160 	12 1   18	8   		2	169		••••	. 2	1 70 - 48	10	87 79	639 42	10 2	·	547 777 877 1,701	19	114 221 257 692	221 276 611	1,167 {	Dry Wet Wet Wet Wet	••	2 13 0 4 7 0 8 0 0 9 8 0 4 12 0 10 10 0	Potavaram, West Vipparru and Pari- melia.

ELLOBE TALUE,

			· · · · · ·	D	IY, 20	rib.			·	-	_				Wet (	unde	r tar	ıks).				М	emul 1	ret (de	ilta).		1	Вара	t (wel	<b>b</b> ).	Rate adjo	prova ining G Villa	lling in the overnment gos.
Serial number and name of the village.	Tp to As. 8.	Above &s. 6 to Ba. 1.	Be. 1 to Be. 1-8-0.	Rs. 18-0 to Rs. 2.	Re. 2 to Be, \$-8-6.	Rs. 2-8-0 to Rs. 8.	Be. 9-8-0 to Be. 4.	Rs. 8 to Bs. 9.	R4. 10-8-0.	Ba. 12.	Total	Up to Ra. C.	Above Bs. 4 to Bs. 4-8-0.	Ba. 4-8-0 to Ba. 5.	Bs. 5 to Bs. 6-8-0.	Ra. 5-8-0 to Bs. v.	Ba. 6 to Ba. 6-8-0.	Ba. 6-8-0 to Ba. ".	Rs. 7 to Rs. 7-8-0.	Total.	Up to Be. 6.	Above Bs. 4 to Bs. 5.	Ba. 5 to Ba. 6.	Ba. 6 to Ba. 7.	Be. 7 to Be. 8.	Total.	Up to Ra. 2.	Above Ra. 2 to Ba. 3.	Ba, 8 to 4.	Total.	Grand total,	Particulars of land.	object of the state of the state of the state of the state of the state of the state of the state of the state of the state of the state of the state of the state of the state of the state of the state of the state of the state of the state of the state of the state of the state of the state of the state of the state of the state of the state of the state of the state of the state of the state of the state of the state of the state of the state of the state of the state of the state of the state of the state of the state of the state of the state of the state of the state of the state of the state of the state of the state of the state of the state of the state of the state of the state of the state of the state of the state of the state of the state of the state of the state of the state of the state of the state of the state of the state of the state of the state of the state of the state of the state of the state of the state of the state of the state of the state of the state of the state of the state of the state of the state of the state of the state of the state of the state of the state of the state of the state of the state of the state of the state of the state of the state of the state of the state of the state of the state of the state of the state of the state of the state of the state of the state of the state of the state of the state of the state of the state of the state of the state of the state of the state of the state of the state of the state of the state of the state of the state of the state of the state of the state of the state of the state of the state of the state of the state of the state of the state of the state of the state of the state of the state of the state of the state of the state of the state of the state of the state of the state of the state of the state of the state of the state of the state of the state of the state of the state of the state of the state of the state of the state of the state of the state of the state of the state of the state of the state of the stat
1 Kondalaraopalem	557	163	65	16		••	6	10	1	5 8	28	88	••	••	••		••			33	••	••	••		••	••	••	••	••	••	856	Dıy	$$ $\left\{ \begin{array}{ccc} 1 & 12 & 0 \\ 8 & 0 & 0 \end{array} \right.$
2 Vegivada	594	516	296	50		••				1,6	56	21	85	6		••	••	••	121	183		••	••			••			••		1,639	Wet	{ 8 12 0
8 Amberpeta	19	590	194	785 5	18		::	::	::	1,0	808 5	47	61 	108	78 		38 44	12 	:-	845 44	87 	885	492	855 	25 	1,244	<b>7</b>	20 ••		<b>3</b> 0	8,227° 49		
Total	1,170	1,260	555	856	18	2	•	10	<u></u>	5 3,8	92	101	96	114	78	6	82	12	121	605	87	835	492	866	25	1,244	7	20		30	5,771		

^{*} Bamasingavaram, Pulls and Vatiur.

		Dry.		Wet (under tanks).	Rates prevailing in the adjoining Government villages.	
Serial number and name of the village.	Up to 4s. 8. Above 4s. 8 to Be. 1.	Ba, 1 to Ba, 1-6-0.  Ba, 1-6-0 to Ba, 2.  Ba, 2 to Ba, 2-8-6.  Ba, 2-6-0 to Ba, 3.	Ba. \$-8-0 to Ba. 4. Ba. 4 to Ba. 5. Ba. 6 to Ba. 7.	Up to Bs. 4. to Above Bs. 4 to Bs. 6. Total	Particulars of land. Bate per sore.	Remarks.
1 Kamavarapukota 2 Tadicherla 3 Maddukur	128 829 2 94 322	193 97 273 5 9 273 6 4 1 2 470 97 280 7 9	1 1 2 810 1,236 423 1 1 2 2,469	26      26     1,262          423       26     9     35     2,504	Dry 0 12 0 Wet 3 0 0	Tadikilapudi. LAN
•	Dry	<b>7.</b>	Nuzvid Taluk, Wet (under	r tanks).	Zerib.	Rates prevailing on the adjoining
Serial number and & T	Be. 1 to Be. 1—8-0  Be. 2 to Be. 2—6-0	Be. 4. Be. 4 to Be. 5. Be. 5-9.0.	Ba. 4 to Ba. 4-8-0.  Ra. 4-8-0 to Ba. 5.  Ba. 5 to Ba. 5-8-0.  Ba. 6 to Ba. 6-8-0.	Ba. 7 to Ba. 7.6-0. Ba. 7 to Ba. 7-6-0. Ba. 8 to 9. F. Total.	Ba. 15 to Ba. 16. Ba. 16 to Ba. 18. Total. Grand total.	Government villages.
3 Do. 1/12 38 48 48 48 48 5 Telagalakhandrika	100 198 100 22 50 100 23 120 120 120		7 68 2	8 16 94 94, 94 	7 7 760 1 1 44 214 214 3 68 127 58 127 38 8 1,720	ENTS
	Dry.		Rhearks,Velavadam, Tiruvur Taluk. Wet (under tanks).		erib,	Hates prevailing
Serial number and name of the village.	Be.1 to Ba. 1-9-0. Ba. 1-9-0 to Ba. 2 to Ba. 2-9-0.	Rs. 2-8-0 to Rs. 3.  Rs. 3 to Rs. 3-8-0.  Rs. 4 to Rs. 5.  Total.  Up to Rs. 4.	Above Bs. 4 to Bs. 5 to Rs. 5-9-0. Bs. 5-8-0 to Bs. 6. Bs. 9 to Rs. 10.	Total. Up to Es. 8. Above Es. 8 to Es. 10 to Es. 12.	Bs. 12-18-0. Bs. 14-8-0. Bs. 14-8-0. Call Bs. 16 to Bs. 18. Total,	Paring to the state of the state of the state of the state of the state of the state of the state of the state of the state of the state of the state of the state of the state of the state of the state of the state of the state of the state of the state of the state of the state of the state of the state of the state of the state of the state of the state of the state of the state of the state of the state of the state of the state of the state of the state of the state of the state of the state of the state of the state of the state of the state of the state of the state of the state of the state of the state of the state of the state of the state of the state of the state of the state of the state of the state of the state of the state of the state of the state of the state of the state of the state of the state of the state of the state of the state of the state of the state of the state of the state of the state of the state of the state of the state of the state of the state of the state of the state of the state of the state of the state of the state of the state of the state of the state of the state of the state of the state of the state of the state of the state of the state of the state of the state of the state of the state of the state of the state of the state of the state of the state of the state of the state of the state of the state of the state of the state of the state of the state of the state of the state of the state of the state of the state of the state of the state of the state of the state of the state of the state of the state of the state of the state of the state of the state of the state of the state of the state of the state of the state of the state of the state of the state of the state of the state of the state of the state of the state of the state of the state of the state of the state of the state of the state of the state of the state of the state of the state of the state of the state of the state of the state of the state of the state of the state of the state of the stat
1 Somsvaram . 69 22' 2 Kottagudem . 225 14 3 Arugolanupeta . 225 14 Total . 294 42	6 566 58 9 27 21		11 2 3 3 19 80 19 11 169 2 8  REMARES.—Remasingavaram.	16 2 1 145 2 12 6 49 2 210 4 18 6	1 4 8 16 18 3 5 4 4 8 39	694 Dry 1 12 0 885 Wet 8 12 0 476

## Statement A of rates of money (visabadi) rent prevailing in the villages of Elamarru, Penjendra, Amberpeta and Viravalli, etc., estates—cont. Gannavaran Talue.

				Dry.										<del></del> -	Wet (under tanks.)													
	rial number and name of i	the villa	ige.	As. 8 to Re. 1,	Above Re, 1 to	144, 1-4-0,	Re. 1–8–0 to Re. 2.	Ba. 2 to Ba. 2-3-0,	Be. 2-8-0 to Be. 3.	Bs. 8 to Bs. 3-8-0.	Rs- 3-8-0 to Rs. 4.	Rs. 4-2-0	Bs. 4-9-8.	Bs. 6.	Rs. 6-5-11.	. 89 . 89	<b>12</b> 6. 12.	Bs. 13-4-0.	Be. 14-8-0.	Total.	Tro to 38. 4.		Bs. 4 to Bs. 4-8-0.	Bs. 5.	Rs. 5 to Bs. 5-8-0.	8s. 5-8-0 to Ba 6.	Ba. 7 to Ba. 7-8-0.	Bs. 7-8-0 to Bs. 8.
1)	(2)			(8)	(4	.)	(6)		(7)	(8)	· (9)	(10)	(11)	(12)	(18)	(14)	(15)	(16)		(18)	(19		(20)	(21)	(22)	(28)	(24)	(25)
1	Mullapudi				20	) )		9.	••	••		••		••		• •				29	•		••			•••	• 1	
	Yakamuru	•••	٠	• •	•	•	••	• •	113	• •	• •	• •	• •	• •	• •	• •	• -	• •		113	•		••	••	••		• •	` • •
	Jabarlapudi Tadanki	• •	• •	٠٠٠ ٠٠٠	•		• •	64	50 75	•••	ä	• • •	• • •	4	• • •	• •	• •	• •		50 152	. •		• •	••	• •		• •	
•	Jakkulanekkalam	••	•••	. 3	• •		31	837		•••	•	••	•••	•	• • • • • • • • • • • • • • • • • • • •	• • •	• • • • • • • • • • • • • • • • • • • •	• •	••	371	•		••	• •	• •	••	• •	• •
3	Phiryadinainavaram		. • •	••	35	6	136	4	7				.:				• •			503			••	•• -		Ø	••	••
	Payakapuram	• •	••	• •		. •	426	41	17	9	• •	• •	• •	• •	• •	• •	::		••	493	ς.		• •	• •	••	••	••	• •
}	Lankapalli lanka Ilur lanka	• •	• •	• •	•		• •	••	• •		••	• •	• •	• •	• •	• •	25 23			25 58	\L	anka	land	••	• •	••	••	••
ĺ	Veeravalli	••	• •	291	314		000	28	••	8	'n	·i	• •		••	••	40			1,538	3	4	9	34	6	15	22	* *
l	Pathelanka	••	• • • • • • • • • • • • • • • • • • • •		•		••	••	74	••	••	••	4	• •		••	• •			78			••	• •		• •	••	• • •
2	Agniparru	••	• •	••	•	•	••	40	• •	• •	• •	••	• •	• •	::	• •	• •		••	40	٠.	•	••	• •	••	• •	••	••
3 4	Lankapalli lanka Ilur lanka	* •	• •	••	• •	• •	• •	• •	••	•••	• •	••	••	••	26	ii	. 5 10		••	31 47	չ Լ	anka	land					••
=	Mai lette	• •	• •			<u>.</u>	<u></u>			<del></del>							· —							<u> </u>				
		Total		294	69	0 . 1,	493	523	336	12	10	1	4	4	26	11	6:	3 5	7 4	3,528	8	34	9	34	6	21	2 <b>2</b>	2
11 2 3 4	Serial number and name of  (2)  Mullapudi  Yakamuru  Jabarlapudi  Tadanki	f the vi	illage.			. (SE) Total.		(30) 	8 78 01 2 78 (31)	(82) (83) (83)	(38) 196 	(34) 196 		% % 52 % 636) 	7 8 8 01 8 7 8 8 (37) 			설 (40) (4 333	1) (42) 233 347 . 452 8 137	(83)			 (46)	1903 pureb (47) 458 460 502 487	(48) Dry 	Gov Vi Bate	7 8	0 0 0 0
B	Jakkulanekkalam	••								••			119	42	91		••	1 .	. 253	я	2	7	6	630			9 8 0 10 1 14	Ō
Ď	Phiryadinainavarar	ma	• •	• • •	12	18	••	•••	•••	••	••	•••	٠.,			••	••	• •	. 200		•••	•	••	521	••		vadam	
7	Payakapuram	• •		• •	••	• •	• •		• •	• •	- •	• •		••		••	••	• • •			• •		••	493	• •		<b>Larr</b> u	4
8	Lankapalli lanka	••	••	• •	• •	••	••	••	••	••	••	••	••	••	••	••	••	••	• ••	••	• •	• •	••	25	••		amanur Judivad	
	Ilur lanka	••	••	• •	••	131	i.	501	 36		 3	55 <b>6</b>	672	475	 78	348	2		. 1,578		••		ïi	58 3,811		U	4aaia#0	un.
11 12 18	Veeravalli Path∘lanka Agniparru Lankapalli lanka Ilur lanka	••	••	9	••			•••	•••	••	•	••	••	••	202 374	••	••	•••••	. 202 . 374		••	15	i4 	280 428 31 47				
9 10 11 12 18 14	Pathelanka Agniparru	Total	••	9 :: :: -:	•••		••	••			••	••	••		374	••	••	·· ·			::	15	i4 	428 31				

Statement 'A' of rates of money (visabadi) rent prevailing in the villages of Gudivada taluk of Elamarru and Penjendra and Amberpeta and Veeravalli estates—cont. GUDIVADA TALUK.

																	2220	<b>~</b> .														
Ħ						D:	гу. —					·	Man	ul we	t.					Bapa	.t wet.	·			Jari	b.	~~	,	Rates pr adjoini	ng Go Villag	ng in the vernment	_
6-AI LEVE-D	ial number au name of the villago.	<b>id</b>	Rs. 1-8-0 to Bs. 2-0-0.	Above Re. 2-0-0 to Re, 2-3-0.	Re. 2-8-0 to Rs. 3-0-0.	Ra. 8-0-0 to Rs. 3-8-0.	Re. 8-8-0 to Re. 4-0-0.	Ra. 4-8-0.	Ba. 7-0-0.	Total.	Ba. 4-0-0.	Above Be. 4-0-0 to Bs. 5-0-0.	Es. 5-0-0 to Es. 6-0-0.	Be. 6-0-0 to Be. 7-0-0.	Ba. 8-0-0 to Ba. 9-0-0.	Re. 11-6-0.	Total.	Bs 2-0-0 to Bs, 3-0-0,	Rs. 3-0-0 to Bs. 4-0-0.	Bs. 4-0-0 to Bs. 5-0-0.	Rs. 5-0-0 to Rs. 6-0-0.	Bs. 8-0-0.	Total.	Es. 8-12-0 to Es. 6-4-0.	Above Rs. 6-4-0 to Re. 10-4-0.	Es. 10-4-0 to Re. 10-15-0.	Total.	Grand total.	Particulars of land.		Bate per sore.	n
	lamarru :damaddall	 	 		555 407	••	81 	••	••	586 407	••	••	••	••	••	··	••	 1,818	2,904	232 1 <b>5</b>	<b>\$</b> 0	••	3,166 1,828	••	••	••	••	3,752 2,235	Dry	••	∫ 4 12 (	
8 N	ibhanpad	••	45	••	12	••	••	2	••	59	••	**	••	• •	••	••	••		• •	322	18	45	385		••			144	Wet		{10 10 11 14	ŏ
6 Vt 6 Pe 7 Go 8 Kc 9 Ju 10 Pc	enjendra olivepalli urumaddali ughavaram olavaram ondrapud	···		402 4  1 2 6	87 42 	187	**	::	ï	406 2 11 37 42 188 2 6	75	841	192	101	860	18	863 709	::	766 1,486 422 177 845	881 .: .: .: 8 110 .: .:	116 :: :: ::		387 116 655 766 1,494 532 177 346	6	:: :: :8 ::	5	:: :: :8 11 ::	1,156 118 1,875 809 1,554 731 179 862		••		Ų
	Total .	٠	45	415	1,057	195	81	2		1,746	75	841	192	101	850	18	1,072	2,466	6,102	1,069	170	45	9,862	6	18		29	12,699				

[•] Dokiparru, Komáravole, Pamarru and Gudlavalleru.

Statement 'A' of rates of money (visabadi) rent prevailing in the villages of Elamarru and Penjendra estates.

KAIKALUR	TALUK.
----------	--------

	Dry.	Hamul wet (delta.)	Bapat wet.	Rates prevailing in the adjoining Government villages.
Serial number and name of the village.	Bs. 1-8-0 to Bs. 2-0-0. Total.	. 7-4-0.	Total. Rs. 2-0-0 to Rs. 8-0-0. Total.	Grand total. Particulars of land. Bate per acre.
	ā ß	ā ā	H H H	E 2
1 Gannavaram	45 45	675 77 7	76 <b>2 2</b> 5 25	822 Dry 2 6 0 Mandavalli,
Total	45 45	676 77 7	752 25 26	822

Statement 'B' showing the villages where asara or sharing system is in force in (1) Elamarru and Penjendra estates and (2) Amberpeta and Veeravalli estates.

						How the sh		
Serial number as	nd name (1)	of the V	illage.		Extent. (2)	Zamindar's (8)	Ryot's	Remarks, (6)
					1. Impartible	<b>.</b> '		
1 Tadicherla 2 Kamavarapukota 3 Maddukur 4 Somavaram 5 Malliboinapalli			    Total	•••	69-19 82-11 10-99 59-42 11-00	9/20 9/20 9/20 1/2 1/2	11/20 11/20 11/20 1/2 1/2	All the lands are wet lands.
1 Nugondapalli 🕳		, ma	*** TOPST	••	2. Partible. 68:34	11/20	9/20	All the lands are wet lands.

Statement 'C' showing the amount spent on repairs for the irrigation tanks and channels in (1) Elamarru and Penjendra estates and (2) Amberpeta and Veeravalli estates.

					Amour	t spent on th	ne works in
	Fas	di.			Impartible estate.	Partible	Total,
	(	1)			(2)	(3)	(4)
					rs.	RS.	rs.
1322	• • •				2,416	121	2,537
1323			• •		6,639	276	6,915
1324					11,996	190	12,186
1325					13,625	562	14,187
1326					3,842		3,842
1327					3,160	747	3,907
1328			• •		1,775	79	1,854
1329					7,073		7,073
1330			• •		2,163	95	2,258
1331					3,650		3.650
1332					991	46	1.037
1333					1,535		1,535
1334					2,293	378	2,671
1335					1,968	300	2,268
1336					2,163	1,950	4,113
1337					1,876	662	2,538
1338		• •			3,042		3,042
1339					3,153	396	3,549
1340					3,181	1,793	4,974
1341					4,025	257	4,282
1342					3,501	372	3,873
1343			• •		3,534	120	3,654
1344					2,760	1,106	3,866
1345			••	• •	3,251	1,766	5,017
1346	• •	• •	• •	••	5,693	1,195	6,888
			Total		99,806	12.411	1.11.716

Statement 'D' showing the waste lands assigned on patta since 1908 in (1) Elamarru and Penjendra estates and (2) Amberpeta and Veeravalli estates.

Nam	e of the	village,			Wet.	Dry.	Total.
		(1)			(2)	(8)	(4)
					ACS.	ACS.	ACS.
		Elama	rru and F	enjem	ira Estates.		
Maddukur						9.75	9.75
Tadicherla	•••	• •	* •			48.39	48.39
Kamavarapukota	• •	• •	• •		3.00	17:14	20.14
Vegivada					17-36	122-09	139-45
Sunkollu					58.73	83-17	141-90
Kottagudem	• • •	• •			6-13	33-26	39-39
Kondalaraopalem	• • •	• •			,,	26.86	26.86
Phiryadinarayana				• •	•••	21.63	21.63
Yakamur		• • • • • • • • • • • • • • • • • • • •		• •	0.06	31.08	31-14
Elamarru	• • • • • • • • • • • • • • • • • • • •	• • • • • • • • • • • • • • • • • • • •		• •		1.80	1.80
Gannavaram	• • •	• • • • • • • • • • • • • • • • • • • •	•••		129-13	7.70	136-83
T7	• • •				11.14	2.21	13.35
Somavaram		• •	• •	• •	1.44	135.90	137.34
Jakkulanekkalam	• •			• •	0.73		0.73
A SEK CIVILLY POINT	• •	• •	• •	••	0-10	••	0.10
			Total		227.72	540·98	768-70
•							
		Amberz	eta and	Veerav	alli Estates.		
Amberpeta					89-52	571.76	661-28
Munupalli					• •	0.52	0.52
Arugolanupeta					6.31	21.73	28.04
Nuzvid						8.59	8-59
Nugondapalli						27.96	27.96
Kommara				• •	10.00		10.00
Jagannadhapuran					• •	0.32	0.32
Vundrapudi				• •		0.10	0.10
Veeravalli					36-47	111-98	148-45
Settipeta		• • •	•••	•••		13.65	13.65
Anumullanka	• • • • • • • • • • • • • • • • • • • •	• • •	• • •	•••	••	16.75	16.75
Atlapadu	• • •	• • •	• • •			0.69	0.69
Vallur	• • •	• •	• • •	• •	0.64	0.03	0.64
Kanur	• •		•••			5.34	5.34
Nadupalli	•••	••	••	• •	• •	1.46	1.46
			Total	••	142-94	780-85	923.79
		Gra	nd total	٠.	870-66	1,321.88	1,692-49

Statement 'E' showing the private lands assigned on patta since 1908 in (1) Elamarru and Penjendra estates and (2) Amberpeta and Veeravalli estates.

:	Маша (	of the	village.			Wet.	Dry.	Total.
		(1	)			(2)	(3)	(4)
						ACS.	ACS.	ACS.
			Elamat	ru and I	Penjena	ira Estates.		
Payakapuram							4.19	4.19
75 Same 1 1 1 1 1					• •	17-57	1.38	18-95
7/		• •		• •		17.07	1.04	18-11
Phiryadi Nara;				• • •	• •		16.49	16.49
Sunkollu			•	• • • • • • • • • • • • • • • • • • • •		2.46	15.00	17.46
Veg vada	••	• • • • • • • • • • • • • • • • • • • •	• • • • • • • • • • • • • • • • • • • •			13.93	119-26	259.19
Jakkulanekkal			• • •	••	• •	0.73	263-53	264-26
0		-		••	• •	0.97		0.97
	• •	• •	• •	• •	• •	96-56	10-06	106.62
Lankapalli lani	 l-o	• •	• • •	• • •	• •		71.01	
verresberr rem	K.O	• •	• •	••	• •	• •	71.01	71-01
				Total		275-29	501-96	777-25
			Amber	peta and	Veera	valli Estates.		
Amberpeta .						68-54	16-33	84-87
Kurumaddali	• •			• •	• •	1.15	10 00	1.15
Lankapali Lan	ba	• •	••	• •	• •		39.86	39.86
Menvehen men	V0	••	• •	••	••	••	08.00	29.00
				Total	••	69-69	56 19	125 88
			Gran	id total		844-98	558-15	908-13

Statement 'F' showing the Demand, Collection and Balance for fasli 1344 of Elamarru and Penjendra estates.

					•		Duc.	
Serial number and nam	e of vil	lage.	Demand.	Collection	1.	Amount covered by suite.	Not covered by suits.	Totaldues.
			RS. A. P.	R9. A.	-	RS. A. P.	RB. A. P.	RS. A. P.
				Impa	rti <i>ble.</i>			
1 Elamarru:	••	• •	15,574 15 0 6,511 8 3	13,478 2 5,938 12	4	699 8 0 474 4 4	1,397 4 8 98 7 10	2,096 12 8 572 12 2
3 Kanumuru 4 Penjendra	••	• •	7,135 12 9 5,460 2 8	6,817 4 4,399 11	4	108 4 9	318 8 9 952 2 7	318 8 9 1,060 7 4
5 Nibhanpudi 6 Mullapudi	• •	• •	2,155 12 8 3,823 2 11	3,589 0	11 2	42 8 6 13 0 2	253 2 8 221 <b>2</b> 7	295 10 9 234 2 9
7 Yurutur 8 Yakawur	• •	• •	2,909 12 0 1,903 5 0	2,539 4 1,684 15	8 0	223 14 1 57 0 5	146 9 8 161 5 7	370 7 4 218 6 0
9 Jabarlapudi 10 Tadanki	• •		2,479 9 0 2,910 0 0	2,248 13 1,975 5	2	174 2 8 88 18 1	56 <b>9 2</b> 895 18 10	290 11 10 934 10 11
11 Jakkula Nekkalam 12 Ganuavaram			1,701 5 9 6,151 4 7	1,510 <b>6</b> 5,892 <b>7</b>	8	113 2 5	190 15 1 145 10 <b>6</b>	190 15 1 258 12 11
13 Kamavarapukota 14 Maddukur		• •	2,019 14 9 434 12 3	1 645 5	7 10	87 10 2	286 15 0 39 7 5	374 9 <b>2</b> 39 7 5
15 Tadicherla 16 Sunkollu			2,668 2 4 2,645 8 1	2 538 13 1 920 2	6	61 13 6 51 10 8	67 7 4 673 11 1	129 4 10 725 5 P
17 Somavaram 18 Kottagudem		•••	1,630 4 0 1,670 10 10	919 13 1.267 15	5	81 6 1 152 13 7	629 0 6 249 14 3	710 6 7 402 11 10
19 Vegivada 20 Nuzvld 1/12	::		3,859 11 8 978 15 0	3,340 15 913 7	9 4	218 1 6 18 1 4	300 10 5 47 6 4	518 <b>11 11</b>
21 Nuzvid, 1/18			860 3 7 1.989 5 0	670 11 1.941 0	9	10 12 6	189 7 10	189 <b>7 10</b>
22 Phiryadi Narayanav 23 Payakapuram		::	1,285 12 5 355 13 0	938 10 355 13	δ 0	259 15 0	37 7 11 87 3 0	48 <b>4 5</b> 847 <b>2 0</b>
24 Lankapalli Lanka 25 Liur Lanka			758 1 9 155 12 4	461 1	9	12 12 6	297 0 0	297 0 0
26 Maliiboyinapalli 27 Telagalakhandrika	::	::	10 9 3 127 8 7	104 1 4 12	8		38 14 4 10 9 3	51 10 10 10 9 8
28 China Tallavalli 29 Kondalraopalem	••		806 10 0	806 10	ő	••	22 12 4	22 12 4
	Total	••	80,874 5 5	70,158 15	1	2,899 11 8	7,815 11 1	10,715 6 4
				Mokhasas and A	1 graho	aram.		
1 Digavalli			1,020 0 0	1,020 O	Q 8	••	• •	••
2 Kalatur · · · 3 Chittapur · ·	• •	::	389 10 8 480 0 0	889 10 480 0	0	• •	• •	••
4 Potanapalli 5 Bogolu Mutha	• •		96 0 0 268 12 7	96 0 268 12	7	••	• •	• •
6 Katrenipadu · · · 7 Thotapalli · · ·		::	283 14 1 231 1 0	283 14 231 1	0	··		
8 Marrivada 9 Kanakavalli	• •	••	1,332 12 0 200 0 0	994 6 1 14 7	11 9	58 4 6	280 0 7 185 8 8	838 <b>5 1</b> 185 <b>8 8</b>
10 Daggumilli	••	••	302 0 0		_	••	802 0 0	30 <b>2 0 0</b>
	Total	••	4,604 2 4	3,778 Б	0	58 4 6	767 8 10	825 18 A
				Other prop	erties			
1 Açiripalli 2 Mülleswaram	••	••	29 6 6 85 7 6	23 11 85 7	8	••	5 11 8 	5 11 g
3 Pinnamareddipalli 4 Chirivellakunta	••	••	122 0 6	122 0	6	••	••	::
	Total		286 14 6	231 2	8	••	5 11 8	5 11 8
Grand	i total	••	1,85,715 6 3	74,168 <b>7</b>	4	2,957 15 9	8,588 15 2	11,546 14 11
				Partible.				
1 Amberpeta 2 Settipeta		••	18,808 6 11 5,414 11 0	12,962 11 5,126 1	9	810 8 1 279 1 5	80 8 1 9 8 7	340 11 <b>2</b> 288 10 0
3 Atlapadu 4 Nadupalli	::	•••	1,311 6 10 3,408 <b>3 2</b>	1,273 11 3,848 10	5 1	84 14 8 26 8 8	9 8 7 2 12 9 38 5 10	37 11 B. 64 9 1
5 Munupalli · ·	::		2,298 12 0 1,611 15 10	2,231 2 1,589 15	2 7	18 6 9 9 8 6	49 8 1 12 12 9	67 9 10 22 0 8
7 Kanur	::	•••	6,611 11 2 5,267 7 0	6,572 1 4,990 0	5 3	14 6 10 277 6 9	25 2 11	39 9 9 277 6 9
9 Tadiparru	::		2,763 1 11 1 169 15 1	2,623 4 1,169 15	8		139 13 3	139 13 8
10 Ajjaram	::	••	4,220 5 9 8,292 2 9	4,164 3 8,115 10	8	56 2 1 65 10 0	110 14 5	56 <b>2 1</b> 176 8 <b>5</b>
13 Jagannadhapuram	::		3,740 2 9 2,981 4 2	3,630 <b>2</b> 2,979 9	0	17 10 <b>2</b>	92 6 7 1 11 2	110 0 0 1 11 2
15 Jeedigunta Lanka	::	•	407 <b>12 6</b> 2 786 15 9	407 12 2,381 9	6 4	••	405 6 5	405 6 5
17 Kurumaddali		• •	6,277 0 8 665 0 0	5,430 <b>5</b> 583 <b>5</b>	2 7	28 2 1 24 14 6	818 9 5 56 11 11	846 11 <b>6</b> 81 10 <b>5</b>
19 Vundrapudi			1,272 4 2 1.087 9 3	894 15 831 8	8 1	195 15 7 168 1 8	181 4 11 87 15 11	377 4 6 256 1 2 216 4 5
21 Aginipartu · ·	::		2,207 12 10 2,948 6 1	1,991 8	5 11	178 13 1	216 4 5 548 7 1	216 4 5 717 4 2 23 5 4
23 Nugondapalli	::		624 1 6 2,073 14 10	600 12 2,069 15	2 5	•••	23 5 4 3 15 5	23 5 <b>4</b> 3 15 <b>5</b>
24 Arugolanupeta 25 Vaddigudem —	::		321 0 10 13,762 3 6	309 13 12,821 11	6	221 3 9	11 8 4 719 4 3	11 8 4 940 8 0
26 Viravalli 27 Nuzvid	••		816 9 9 210 1 3	818 0	5	3 8 8	$\begin{smallmatrix}0&0&8\\210&1&3\end{smallmatrix}$	8 9 4 210 1 8
28 Lankapalli Lanka 29 Ilur Lanka	••		541 13 1	345 8	2	••	198 4 11	198 4 11
	Total	••	98,397 4 4	92,485 2	8	1,925 4 5	3,986 13 8	5,912 2 1
				Mokhasas a	nd Ag		001 5 4	001 E 4
1 Daggumilli 2 Janardhanavaram	::	::	301 5 4 336 0 0	836 0	o	::	801 5 4	301 5 4
3 Katranipadu 4 Sarabhapuram		••	283 14 1 8 0 0	289 14 8 0	1	••		 9 0
5 Gopigunta 6 Kanur Agraharam	•••	••	20 4 0 1,240 10 0	19 11 1,216 18 567 9	0	••	0 9 0 28 12 11	23 12 11
7 Cherukuganama 8 Veereswarapuram		::	613 0 0 355 0 0	308 7	10 0	••	45 6 2 46 9 0	45 6 2 46 9 0 5 5 10 ··
9 Kalvacheria	••	••	657 7 4	652 1	6	••	5 5 10	5 5 10

Statement F-1 showing the Demand, Collection and Balance statements for fasli 1344 of Amberpeta and Veeravalli estates—cont.

				Due.	
Serial number and name of partible village.	Demand.	Collection.	Amount covered by suits.	Not covered by suits.	Total dues.
	Mokha	eae and Ayvaharan	sscont.		
10 Jeedigunta 11 Raghavapuram 12 Vuppalapadu Jagannadhapuram 13 Ohelikanivani Potepalli 14 Kodigudem 15 Vakapalli 16 Velagapalli 17 Mylavarapuvanigudem 18 Velagalapalli Appanaveedu 19 Aukampalem	BS. A. P. 506 6 0 415 4 3 839 5 11 440 12 5 800 0 0 327 0 0 250 0 0 158 16 9 63 6 6	ES. A. P. 501 0 8 415 4 3 839 5 11 440 12 6 800 0 0 299 14 4 225 15 1 136 5 9 63 6 138 10 9	28. A. P.   15 13 11 23 12 4	11 3 9 10 4 7 22 10 0	88. A. P. 5 5 6 27 1 8 34 0 11 22 10 0
Total	7,765 6 4	7,258 4 0	89 10 8	472 8 1	512 2 4
Grand total 1,	06,162 10 8	99,738 6 8	1,984 14 8	4,459 5 9	6,424 4 5

Statement G showing the specimen instances of some villages of which the pattadars realize profit by sub-letting based on the information collected from the registered leases.

Serial num- ber, docu- mont number	No. 20		Sa	•	Amount o	f lease 1	oer year.	Rat		cre ac lease.	cording to	Rei acre	pay	7a-	
mo	nt number and date.	Name of the	лин <b>в</b> е.	Survey number.	Area.	In kind	l.	In cash,	In	kind.		In cash.	za:	e to he nin ar.	
	(1)	(2)		(3)	(4)	(5)		(6)		(7)		(8)		9)	
						Bags.		BS. A.	P. E	IAGS.		BS. A. P.	R9.	۸.	P.
1	1108/35.	Pedamaddall	••	84-1 78-2	1 04 1 27	}34-21	••	• •	14-79			• •	2	10	9
2	1105/35,	<b>D</b> 0.	••	861-2 450-2		}³9∹8	•• •	••	13	••	••	• •	2	10	9
3	2038/36.	Elamarru		899 <b>-2</b> 899 <b>-</b> 1	6-98 <b>0-1</b> 8	91 paddy, carts of and tra charges.	8 hay nsit	••	12-73	•••	••	••	4	0	0
4	1451/37.	Golivepalli	••	67-1	1.08	14-105 lb.	••		14				. 3	8	0
5	8049/97.	Jujhavaram	••	<b>2</b> 11-3	0.99	13 paddy, bandies Pati et for man	of of orth nur-	••	13	••	••				0-
6	1091/37.	Do.	••	220 159	1·00 0·60	20-134 and carts of l		**	13	••	••	• •	3	12	0
7	1630/36.	Do		70–1	3-07	41 paddy hay Rs. 1- and may ing Rs. 5-	-8-0 nur-	••	13–37	••	••	••	•	•	
8	1215/37.	Pedamaddali		516-1	2.81	B. 32~112 I			14-24			••	2	10	•
9	1132/87.	Riamarru	••	748-1 749-1 748-4 829-8	0.24 1.00 0.38 1.46	}42 <u>4</u>	••	••	13-88			••	4	0	•
10	1569/35.	Veorav <b>e</b> lli	••	701–1 & 2.	3.76	40 paddy an carts of		••	10-66			••	2	0	0-
11	1511/36,	Do.	••	726-2 726-4 724-1 724-3 724-4	2·48 0·06 4·66 0·20 0·08	}82			10-10	l.			{ 2 1	0	O O
12	2861/37.	Do.	••	286-1	4.71	47	••	••	10	••	••	••	1	0 and	1
18	2922/35.	Jabarlapudi	••	61 & 62	12.50 0.50	} ¹⁹⁵ ··	••	••	15	••			1 5	2 0	0·
14	1815/37.	Tadanki	••	159 Kattu- badi Inam,	5-43	60	••	••	11	••	••	••	•	•	
16	1541/37.	ъо	••	122–3 Inam,	0.73	10	••	••	13-73	seers					
16	2768/36.	Jagannadhapu	ilvau	103 117-2 119-3 120-5 38-2 88-4	3-81 0-57 0-47 1-30 0-39 0-281	62			9 and	ođđ.	••			•	
17	2561/37.	Vallur	••	170 171-2 168-\$	2.00 1.22 0.03	Half of the and 10 b of paddy Rs. 2 car charges second of half of grop.	ags and ting and trop			••		••	•	•	
18	2899/37.	Do	••	53-2 52-1 52-3 105-4 108-5, 110-4	3-67 0-62 1-40 1-26 2-6 3-194	114 bags wo: Rs. 484-8		••	9 wor Re.	th <b>38–4–</b> 0	),			0 8 0 5 5	00000
	1	I Q—PART	IA-										. 0		•

Statement G showing the specimen instances of some villages of which the pattadars realize profit by sub-letting, based on the information collected from the registered leases—cont.

Serial number document		Name of the villag	re. Survey	Area.	Amount of lease	per year.	Bate per acre acre acre acre acre acre acre ac		Rent per acre paya- ble to
ות	umber and date.		number.		In kind,	In cash.	In kind,	In cash.	the Zamin- dar, (9)
	(1)	(2)	(8)	(4)	(5)	(6) 28. A. P.	(7)	(6) RS. A. P.	
19	2119/36.	Korupalli	. 146 172	1.17		55 O O	About	30 O O	
:20	629/36.	Kanur	. 702 718	1.49 0.40	<b>.</b>	110 0 0	Do	50 0 g	
21	1189/85.	Do	706 - 60 58	0·35 0·71 0·39	<b>}</b>	60 0 0	Do		
22	1963/87.	Settipeta	59	0.70 0.52	Half produce	15 0 0	Do	38 0 0 81 0 0	
28	1135/35.	Do	70-1	2-47	worth.  Haif produce  worth.	80 0 0	Do	<b>32 0 0</b>	
24	1587/86.	Manupalli Nadupali	j. 19 15 117-4 118-9	1.61 1.40 1.05	}	180 0 0	••	25 0 0	
25	1638/35.	Munupalli	7 O A	1·22 2·14 4·09	<b>}</b> "	200 0 0	••	82 0 0	
26 27	924/35, 1301/87.	Atlapadu Munupalli	3- I	0·92 2·66	<b></b>	28 0 0 99 0 0	••	25 0 0 24 12 0	
28 29 80	1502/85. 621/36. 1004/27.	Nadupalli Korupalli Theeparru .	31-8 170	1·84 ] 0·95 ] 2·90 2·00	<u>}</u> .:	85 0 0 75 0 0	••	88 0 0 26 0 0	
<b>0</b> 0	100*;21.	Incebatta .	114 115	1.00 1.00	}	800 0 0	••	75 O O	
81	984/37.	Do	4000	1.45		40 0 0	••	80 O O	
32 -88	186/36. 1144/86.	Do Tadiparru	59	20-9 1-80	16 bags and dry assessment.	120 0 0	About 9 bags and odd.	60 O O	
-34	2422/87.	Kommara	. 285–2	3-28	291 bags	••	9 bags.		
					(9)				

Statement H showing the forest areas and rates of grazing fees levied in (1) Elamarra and Penjendra Estates and (2) Amberpeta and Veeravalli Estates.

	Serial numbe	er and o	ame of	village.			Extent.	Remarks,
							ACS.	
					3	l. Im	partible.	
						-	-	Rates of grazing—
1	Kothagudem						385-577	8 annas per buffalo.
2	Somavaram						535-69	4 annas per goat.
3	China Tallavalli			• •			340-00	Rs 10 for 100 sheep or
4	Sunkollu						2,045.00	As. 1-6 for each sheep when they are few.
45	Kamavarapukota gro	up				• •	1,106.00	4 annas per bull or cow (outsiders).
6	Kondal-Raopalem						448.00	2 annas per bull or cow (villagers).
7	Phiryadinainavaram	• •	••	• •	• •	••	433-00 )	
					Total		5,29826	•
					2	2. Par	tible.	
	Arugolanupeta Amberpeta	••			::		3,567·71 684·70	4 annas per calf buffallo.
				•	Total	••	4,252-41	6 annas per bull or cow. 3 annas per calf. 4 annas per goat.
				Grand	total	• •	9,545-67	2 annas per sheep.
							J	

Sannad, dated 8th December 1802.

Sannad-I-Milkent Istimuar (torn) permanent property granted by the Right Hon'ble Edward Lord Clive Baron Clive of Walcot, in the County of Salop Baron Plassy of the Kingdom of Ireland, Governor in Council of Fort St. George, on the part of the Hon'ble the United Company of Merchants of England trading to the East Indies, to Narasimma Apparao, Zamindar of that portion of Nuzvid, situated in the Circar of Ellore.

It is known to the zamindars (torn), talukdars merrapyadars, ryots (torn), all cultivators of land in the territory subject to the Government of Fort St. George, that from the earliest until the present period of time the public assessment of the land revenue has never been fixed but that according to the established practice of Asiatic Governments the assessment of the land revenue has fluctuated without any fixed principles for the determination of the amount and without any security to the zamindars or other persons for the continuance of a moderate land tax on the contrary frequent enquiries have been instituted by the ruling power whether Hindu or Muhammdan, for

the purpose of augmenting the assessment of the land revenue, and it has been customary to regulate such augmentations by the enquiries and opinion of local affairs appointed by the ruling power for the time being. In the attainment of an increased revenue on such foundations it has been usual for the Government to deprive the zamindars and to appoint persons on its own account to the management of the zamindaris, thereby reserving to the ruling power the implied right, and the actual exercise of the proprietary possessions of all lands whatever. It is obvious that such a mode of administration must be injurious to the permanent prosperity of the country, by obstructing the progress of agriculture, population and wealth, and destructive to the comfort of individual persons, by diminishing the security of personal freedom and of private property.

- 2. The British Government, impressed with a deep sense of injuries arising to the State and to its subjects from the operation of such principles, has resolved to remove from its administration so fruitful a source of uncertainty and disquietude, to grant to zamindars and other landholders, their heirs, and successors, a permanent property in their land in all time to come, to fix for ever a moderate assessment of public revenue on such lands, which shall never be liable to change under any circumstances, to institute courts of judicature for the protection of these valuable rights, and to secure to every description of its native subjects, under the operation of fixed and defined laws, the free exercise of the religious institutions and domestic usages of their ancestors.
- 3. In conformity to these principles, the assessment of your zamindari has been fixed, for the first three years, or from the commencement of faslis 1212 to 1214 inclusively, at the annual sum of Star Pagodas (56,000) fifty-six thousand, and from the commencement of fasli 1215 at the annual sum of Star Pagodas (60,000) sixty thousand, which said sum of Star Pagodas (60,000) sixty thousand, shall be fixed, and is hereby accordingly declared by this sannad, to be the permanent annual Jamma of your zamindari, payable in the current coin of the province, in fixed monthly instalments, agreeably to the separate kistbandi signed by you.
- 4. This permanent assessment of the land tax on your zamindari is exclusive of the revenue derived from the manufacture and sale of salt and saltpetre, exclusive of the sayer, or duties of every description, whether by sea or land, the entire administration of which the Government reserves to itself exclusive of the abkari or the tax on the sale of spirituous liquors and intoxicating drugs, exclusive of the excise, which is or may be levied on commodities or articles of consumption exclusive of all taxes personal and professional as well as of that from markets, fairs and bazaars exclusive of lakhiraj lands (lands exempt from the payment of public revenue and of all other alienated lands paying a small quit-rent (which quit-rent unchangeable by you, is included in the assets of your zamindari) and exclusive of all lands and russunes heretofore appropriated to the support of police establishment. The Government reserves to itself the entire exercise of its discretion in continuing or abolishing, temporarily or permanently, the articles of revenue included, according to custom and practice of the country, under the several heads above stated.
- 5. You shall regularly pay in all seasons the amount of the permanent assessment above fixed. The remissions, which have occasionally been granted according to the custom of the country on account of draught inundation, or other calamity of the season, shall now cease, and never be revised and if (which God forbid) you shall fail to discharge your engagements, your zamindari and your personal property shall be answerable for the consequence of such failure.
- 6. In this event, your personal property will be liable to attachment in the first instance and your lands will ultimately be liable to be sold and transferred from you for ever for the payment of the public revenue. But under the moderate terms of the assessment on your zamindari, this event can never happen except in consequence of your own default for the Court of Judicature will protect you against such an injury unless warranted by your failure.
- 7. You shall be at free liberty to transfer, without the previous consent of Government or of any other authority to whomever you may think proper, either by sale, gift or otherwise, your proprietary right in the whole or in any part of your zamindari; such transfers of your land shall be valid, and recognized by the courts and officers of Government, provided they shall not be repugnant to the Muhammadan or the Hindu laws or to the regulations of the British Government; but unless such sale, gift or transfer shall have been regularly registered at the office of the Collector and unless the public assessment shall have been previously determined and fixed on such separated portions of your estate by the Collector, such sale, gift or transfer shall be of no legal force or effect nor shall such transaction exonerate you from the payment of any part of the public land-tax assessed on your entire zamindari previously to such transfer, but your whole zamindari shall continue to be answerable for the total land-tax in the same manner as if no such transaction had occurred.

- 8. In the event of the sale of any part of your zamindari for the liquidation of arrears of the assessment or in satisfaction of the decree of a Court of Judicature or in the event of the transfer of any part of your zamindari by gift, sale or otherwise, you shall furnish the Collector with true and correct accounts of your entire zamindari and of the portion of your zamindari to be separated for a period not less than the three years preceding such sale or transfer in order that the due proportion of the public revenue may be fixed thereon. The assessment to be settled on the separated parts of your lands shall always bear the same proportion to the actual produce of the separated portion as the total permanent jamma on your zamindari bears to the actual produce of the whole zamindari, so that if the accounts to be furnished by you should be correct, no partial assessment can happen, nor any increase of the fixed jamma be ever made, under whatever changes or improvements your interest or your pleasure may lead you to introduce into the zamindari.
- 9. Although you shall have free right and liberty to transfer by sale, gift or otherwise, any part of your zamindari not repugnant to the regulations of Government, ver it shall not be competent for you nor for any zamindar, to form any part of your lands into a separate estate paying it jamma directly to Government unless the public assessment on such separate estate shall amount to the annual sum of five hundred Star Pagodas (500) and upwards.
- 10. In order that you may at all times be enabled to comply with the conditions of the 8th article of the sannad, by which you are bound to furnish true correct accounts of your zamindari, when required by the Collector you shall support the regular and established number of karnams in the several villages of your zamindari. The karnams shall be appointed from time to time by you and shall obey all regular orders issued by your authority, but they shall not be liable to be removed from the offices, except by the sentence of a Court of Judicature. In the event of your having or of your underfarmers, tenants or ryots having, cause of complaint against the karnam of any village for breach of duty, you shall be at liberty to institute, at your own a peril, a suit in the adalat of the zila for the purpose of bringing such karnams to trial and punishment, but in the event of your dispossessing a karnam of his office, without such previous regular process, you shall be liable to make such satisfaction for the injury as the adalat of the zila may decree. Where a karnam may be dismissed from his office by the sentence of a Court of Judicature. you shall in first instance select a successor from the family of the last incumbent, provided any member of that family shall be capable of the duty of karnam, but, if no member of it shall be capable of discharging that duty, you shall exercise your discretion in the appointment of the proper person. The name of the person appointed to succeed shall be reported to the Collector.
- 11. The Government, having charged itself with the maintenance of the Police of the country, will defray the entire expense of that establishment you shall nevertheless aid and assist its officers in apprehending and securing offenders of all description and you shall enquire and give notice to the Magistrates of all robbers and disturbers of the public peace, who may be found or who may seek refuge in your zamindari.
- 12. You shall enter into engagements with your ryots either for a rent in money, or in kind and shall within a reasonable time grant to each ryot a patta or cowle, clearly defining the amounts to be paid by him, and explaining every condition of the engagement and you shall grant or cause to be granted, regular receipts to the ryots for all discharges in money or in kind made by them to you or for your account. If after the expiration of a reasonable period of time from the execution of your kabuliyat you shall neglect or shall refuse to comply with, the demand of your under farmers or ryots, for the patta and receipt at above mentioned, you shall be liable to be sued in the adalat of the zila and you shall also be liable to such damages as may be decreed by the adalat to the complainant.
- 13. The foregoing conditions contain an abstract of the obligations and duties, which you shall incur, and of the ryots which you have acquired under the new constitution erected for the security, protection and prosperity of the subjects of the British Government. But, for the enlargement of that constitution and gift, as the progress of human affair renders necessary, such regulations will be administered by independent judges in constituted Courts of Judicature, governing their decisions by the laws only. The decree of these courts will be founded on the regulations of Government, printed, published and translated for the information and security of its subjects, and on the institute of the Hindu or Muhammadan laws, which are also open to the enquiry of all persons. The proceedings of the adalat will be held in open courts accessible to persons of every description, all parties will be at liberty to attend to their own interest by their presence in the courts during such proceedings, or to employ their vakils with such instructions regarding the mode of prosecution or defence, as may appear to be most eligible to themselves, the sentences of the courts will be pronounced in the same public manner and executed by

civil authority without the interposition of military force, the Collector and other public servants of the Government will be compelled to appeal to the Courts of Judicature for the adjudication of all cases, in which by virtue of their offices they may be parties and finally the greatest practicable degree of security has been extended to the native subjects of the British Government by the establishment of a gradation of appeals from the zilla court to the Provincial court, and from the Provincial court to the court; of Sadar adalat at the Presidency and in the last resort from the Court of Sadar adalat to the Governor in Council of Bengal.

- 14. Being therefore sensible of the benefits conferred on you by these institutions, and confident of enjoying the fruits of your industry you shall be punctual in your engagements with Government. You shall conduct yourself with good faith towards your ryots, whose prosperity is inseparably connected with your own; you shall treat them with tenderness, encourage them to improve and extend the cultivation of the land, and lay the foundations of your own happiness in the permanent prosperity of your zamindari,
- 15. Continuing to perform the above stipulations, and to perform the duties of allegiance to the British Government, its laws and regulations, you are hereby authorized and empowered to hold, in perpetuity, to your heirs, successors and assigns at the permanent assessment herein named, the zamindari of.

Given in Fort Saint George, this eighth day of December 1802 by and in the name of the Right Honourable the Governor in Council.

Entered in the Secretary's office.

(By order of the Right Honourable the Governor in Council)

(Signed) CLIVE. ( ,, ) N. STUART. ( ,, ) W. PETRIB. ( ,, ) MONK.

List of the villages in the zamindari of that portion of Nuzvid situated in Sircar of Ellors.

	Seri	villag	764.				14	okhasi	vil.	lages.			
Nidadavole casba		•••			•••	1	Goparroo			•••			1
Cannooroo	***	•••	4	éés	des		Soorampoody	•••		***	•••	***	1
Muddooroo	.,,		•••	***	***	1	Comaravaram		•••	***	***	***	1
Singavaram	111		.44	4	det	1	Zoottezah		•••		***	4+4	
Markondapandoo		***	•••	440	•••	1	Poorshothapullu	4	•••	•••	•••	***	1
Darravaram		411	• • •	•••	***	1	Panlunghy		•••	•••	•••	444	ī
Nalatooroo		•••	4 **	•••	***	1	Coyatypandoo		•••		***	•••	ī
Satepettah	•••	***	•••	***	•••	1	Chelampandoo	•••	•••	•••	***	•••	ī
Attapandoo	•••	•••			•••	1	Mooppavaram	•••		•••	•••	•••	ī
Lyenepurroo	•••	•••	***	•••		1	Calvacherlah		•••	•••	•••		ī
Pundoolapurroo		***	***	***	•••	1	Julycontah	•••	•••	•••	•••	•	i
Corroopally	•••	•••	•••	***	•••	1	Nimdamooroo	•••	•••		•••	•••	1
Mundapaniah	•••	•••	•••	***	•••	1	Bramahanagooden	1	•••	•••	•••	•••	ī
<b>V</b> urreyandoo	•••	•••		•••	•••	1	Singavaram	•••		•••		•••	1
Ajaram	•••	•••	•••	646	***	1	Illendapurroo	•••	•••	•••	•••	•••	1
Canpanaram	***	•••	•••	•••	***	1	•	•••	•••	•••	•••	***	I
Voged <del>y</del>					•••	1							7.5
Monta			***		***	1							15
Tandeparroo		•••	•••	4=+		1		4					
Pendalah			***	***	•••	1	_	Agra	hata1	ma.			
Eragavaram	***	•••		14-	***	1	Dummanoo	•••		•••			1
Rolupamah	***			***	•••	1	Gopavaram	•••			***	•••	Ì
Vamavaram			***	4		1	Cottapadoo	***	•••			10.0	1
Condeeah			444		***	1	Vegesavaram	•••	•••		***	•••	ī
Moonepullah		•••	***		4.11	1	Nundegupandoo		•••	•••	***	•••	1
Nadupallah	•••	•••		•••	•••	1	Sujaperam	***		•••		***	1
Voondranzavaram		•••	•••	•••		1	Chemantum cond	uc	•••	***		•••	ī
$\nabla$ alenennoo			•••	•••		1	Moopavaram Siv	ABUF		•••	***	•••	î
Chimatum	**:	•••			•••	ī	Timmarazepollem		***	***	•••		7
Tupurroo		***	•••		1	1	Sunkarapuram	***	•••	•••	•••	•••	,
Pydeparros			•••	***	***	i					***	***	
Suttavandah	***	•••	411	454	***	ī							11
Ralughy	***	***		***	•••	i							
Goompurroo	•••	***		•••		i	Pentapad	. Por					
Gomampandoo	***	•••		***	***	1	Pentapadu casba	- 1 (S)		4613 W	wages.		
•				•••	***		Mandavaram		•••	***	•••	•••	1
						-	Vapuripo	***	~-	***	•••	•••	1
						80	Cancarlamoody	***	***	•••	***	•••	1
						-	Daresaparroo	•••	***	***	44.	•••	I
							-				***		Ŧ

List of the villages in the Zamindari of that portion of Nuzvid situated in Sircar of Ellore—cont.

Pentapadu						Car	OI .	Enore—cont.					
	Parga	naseri	villag	es	cont.			Baharsalli Parganaseri	villa	76800	ont.		
nalapully	. •	•••	•••	***	***	***	1						_
								Padacan pavaram	***		•••	***	1
Anroogoopa	oohu				***		1	Cronedy		***			1
			***	•••	***		ī		***	***	•••	•••	_
Cangoopano		***	***	***	•••	***		Bunpiahpolem	•••	•••		***	1
Vannelavar	am				***	***	1	Channmilly	***	***	***	***	1
Manrallamo	wye				***		1	Yanukapally	***	***	***		1
		•••	***	***	***	•••	_		***	***	***	***	-
Annapando		***	•••	***			1	Andyelancor	***	***		4++	1
Singarazepi	slem			•••	***	•••	1	Venkatapuram	• • •	***	4	***	1
Madananoo							1	Nidomona		-			1
			•••	***		***			•••	***		***	_
Rancherlah		***		***		***	1	Padanindra Colanco	100	***	***	***	1
Bandampoo	ndv	•••			***		1	Davarayepavaram			***	***	1
Voongootro							1	Aumoodalapully					1
			***		***	•••	_		400	***	***	***	_
Jugganatap	ouram					***	1	Toculapullu	***	401	***	***	1
Conanlah		•••		•••	***	***	1	Mundalapurroo	***				1
,	17		***				_	Jugganadapooram	•				
Manrumpa)	ПA	•••	149	•••	***	***	1		***	***	***	***	1
Cadyadah					***		1	Ganapavaram	***	***	***	***	1
Tandepallal	h '				•••		1	Comara			***	***	1
_		***	***		***	***	_	17-11	***	•••	•••	***	
- Cansapando		•••		•••	***	***	1	1 :	***	447	***	***	1
Rancolparr	00	4.	***		***		1	Casavaram		•••			1
Chabaloo	-						1	Anrdavaram		-			1
•		•••	•••	***	***	•••	_		***	•••	***	•••	
Veerampale	ema	•••	***		***	***	1	Cottapully	***	***	***		1
Puttempale	m	•••	•••		***	•••	1	Petadoorah			•••	•••	1
Commoogue							1	Kooppoolooroo					1
		11.2		.**5.	***	***	_			***	***	•••	
Parsametta	ı <b>h</b>	•••	•••	•••		***	1	Calamooroo	***	•••	***	***	1
Rannupand	loo .	400	***	. ,	***		1	Pamulapooroo	•••		•••	•••	1
Ranchooro				•			_	Anradu condica					ī
		7" 1	• • • •	3	***	•	torn)		•••	***	•••	•••	
Goonaparro	00		•••	***	***	(1	torn)	Calegattah	•••	***	•••	•••	1
Anevaduga	padoo	,		•••	•••	Ċ	torn)						_
Esugapetta		1				•	•	1					-00
	177	•••	•••	***	***	+	1						<b>32</b>
Mocapolu			***	•••	***		1	Į.					
Tullapoora	m		•••			•	. 1		•		. ,	ι,	
Ittapalem					7.77	*		Mokhan	o vill	apes.	11/11/11	1 , :	
		***	•••	• • • •	***	***	1	Ajumooroo		_			_
Cadamtla		***	•••		***	•••	3	1. •	***	***	•••	***	1
Yangarlap	allv			•••	•••		1	Tertanah		***		•••	1
Bommedy	0					***		Timmaramgoodem		. 64 5			1
•		•••	•••	• • •	***	• • • • •	_ 1	1 To 11			•••	•••	
Padanlah		***	•••	4	***	***	. 1		***	***	•••	•••	1
Gopanalap:	alem				•••		1	Chenanendracolanco	• • •	•••	•••		1
Prattypavo			•••	•••	***	***		Joovanapullee					
		·	•••			•••	1			••• •	***	•••	1
Dundagara	h	•••	•••		***		1	Saurpallee	***		***	***	1
Vellamilly			•••				1	Kalagapallee		•••			1
	7 3 4 .	110	•••			•••	_	Kacupallee					1
Swanroo V		. Kan	roome	<b>00-de</b>	m	•••	1	Potadoora condica	•••	•••	•••	•••	
							1	Loradoora condica	•••	•••	•••	•••	1
Juggampet	ah	•••	***	•••	#**						•		_
Juggampet		•••	;···	***	***	, asi		f .					
Juggampet Chabalooco	ndeca	•••		•••	***	, 444	1		_	18.			
Juggampet Chabalooco Edoopapat	ndeca tah		***		***	, asi		Agra	haran				
Juggampet Chabalooco	ndeca tah	•	•••				1	• .					
Juggampet Ghabalooco Edoopapat Coonchena	ndeca tah pally	••••		•••	•••	•••	1 1 1	Doompagadapah	haran 	***	٠٠٠ ۽ دوم	***	1
Juggampet Ghabalooco Edoopapat Coonchena Condrapol	ndeca tah pally oo	***		•••		•••	1 1 1 1	Doompagadapah Durmapooram		:	f**.	***	. 1
Juggampet Chabalooco Edoopapat Coonchena Condrapole Condapand	ndeca tah pally oo	••••		•••	•••	•••	1 1 1	Doompagadapah	***		•••	•	. 1
Juggampet Chabalooco Edoopapat Coonchena Condrapole Condapand	ndeca tah pally oo	***	•••	•••	•••	•••	1 1 1 1	Doompagadapah Durmapooram Sidapooram	***	•••	•••	•••	1
Juggampet Ghabalooco Edoopapat Coonchena Condrapol	ndeca tah pally oo	***	•••	•••	•••	•••	1 1 1 1	Doompagadapah Durmapooram Sidapooram Kuruapooram	***	•••	•••	•	111
Juggampet Chabalooco Edoopapat Coonchena Condrapole Condapand	ndeca tah pally oo loo ygodem	•••		•••	•••	•••	1 1 1 1	Doompagadapah Durmapooram Sidapooram Kurnapooram Nanganamilly	***	•••	•••	•••	1
Juggampet Chabalooco Edoopapat Coonchena Condrapole Condapand	ndeca tah pally oo loo ygodem	***		•••	•••	•••	1 1 1 1	Doompagadapah Durmapooram Sidapooram Kuruapooram Nanganamilly Naursimmapooram	•••		***	•••	1 1 1 1
Juggampet Chabalooco Edoopapat Coonchena Condrapol Condapand Tandupully	ndeca tah pally oo loo ygodem Call	   oobud		•••	   	•••	1 1 1 1 1	Doompagadapah Durmapooram Sidapooram Kuruapooram Nanganamilly Naursimmapooram	•••		•••	***	111111
Juggampet Chabalooco Edoopapat Coonchena Condrapole Condapand Tandupully	ndeca tah pally oo loo godem Call	•••		•••	•••	•••	1 1 1 1 1 1	Doompagadapah Durmapooram Sidapooram Kuruapooram Nanganamilly Naursimmapooram Chenaramachandrapoor	 		***	•••	1111111
Juggampet Chabalooco Edoopapat Coonchena Condrapole Condapand Tandupully Chintalapu Corremilly	ndeca tah pally oo loo ygodem Call	   oobud		•••	   	•••	1 1 1 1 1 1	Doompagadapah Durmapooram Sidapooram Kuruapooram Nanganamilly Naursimmapooram Chenaramachandrapoor Vurdaraujapuram	•••		***	***	1111111
Juggampet Chabalooco Edoopapat Coonchena Condrapole Condapand Tandupully Chintalapu Corremilly	ndeca tah pally oo loo ygodem Call	  oobud	   g Agr	  ahas	  		111111111111111111111111111111111111111	Doompagadapah Durmapooram Sidapooram Kuruapooram Nanganamilly Naursimmapooram Chenaramachandrapoor Vurdaraujapuram Veeraswarapuram	 	•••	***	•••	1111111
Juggampet Chabalooco Edoopapat Coonchena Condapand Tandupully Chintalapu Corremilly Kalooroope	ndeca tah pally oo loo ygodem Call ully	  oobud 	    	•••	   		111111111111111111111111111111111111111	Doompagadapah Durmapooram Sidapooram Kuruapooram Nanganamilly Naursimmapooram Chenaramachandrapoor Vurdaraujapuram Veeraswarapuram	 		***	•••	1 1 1 1 1 1 1 1
Juggampet Chabalooco Edoopapat Coonchena Condapand Tandupully Chintalapu Corremilly Kalooroope Kudapund	ndeca tah pally oo loo godem Call ally ettah	  oobud  	   y Agr 	  ahas	  		111111111111111111111111111111111111111	Doompagadapah Durmapooram Sidapooram Kuruapooram Nanganamilly Naursimmapooram Chenaramachandrapoor Vurdaraujapuram Veeraswarapuram Chermooconamah	 		***		1 1 1 1 1 1 1 1
Juggampet Chabalooco Edoopapat Coonchena Condrapole Condapand Tandupully Chintalapu Corremilly Kalooroope Kudapund Davarache	ndeca tah pally oo loo godem Call ally ettah loo rvoo c	 oobud	    	  ahar	   	•••	11 11 11 11 11 11 11 11 11 11 11 11 11	Doompagadapah Durmapooram Sidapooram Kuruapooram Nanganamilly Naursimmapooram Chenaramachandrapoor Vurdaraujapuram Veeraswarapuram Chermooconamah Agraharagopavaram	 		***	•••	1111111111111
Juggampet Chabalooco Edoopapat Coonchena Condrapole Condapand Tandupully Chintalapu Corremilly Kalooroope Kudapund Davarache	ndeca tah pally oo loo godem Call ally ettah loo rvoo c	 oobud	    	ahar	  		11 11 11 11 11 11 11 11 11 11 11 11 11	Doompagadapah Durmapooram Sidapooram Kuruapooram Nanganamilly Naursimmapooram Chenaramachandrapoor Vurdaraujapuram Veeraswarapuram Chermooconamah Agraharagopavaram Moogoolah	 		***		11111111
Juggampet Chabalooco Edoopapat Coonchena Condrapol Condapand Tandupully Chintalapu Corremilly Kalooroope Kudapund Davarache Senaur Vo	ndeca tah pally oo loo godem Call ally ettah loo rvoo coomans	oobud	, Agr at	ahar	   		11 11 11 11 11 11 11 11 11 11 11 11 11	Doompagadapah Durmapooram Sidapooram Kuruapooram Nanganamilly Naursimmapooram Chenaramachandrapoor Vurdaraujapuram Veeraswarapuram Chermooconamah Agraharagopavaram Moogoolah	 		***		111111111111
Juggampet Chabalooco Edoopapat Coonchena Condrapole Condapand Tandupully Chintalapu Corremilly Kalooroope Kudapund Davarache Senaur Ve	ndeca tah pally oo loo godem Call illy ettah loo rvoo coomams enkatae	oobud	, Agr at	ahar	   		11 11 11 11 11 11 11 11 11 11 11 11 11	Doompagadapah Durmapooram Sidapooram Kurnapooram Nanganamilly Naursimmapooram Chenaramachandrapoor Vurdaraujapuram Veeraswarapuram Chermooconamah Agraharagopavaram Moogoolah Padaramachendrapoora	 		***		11111111111
Juggampet Chabalooco Edoopapat Coonchena Condrapole Condapand Tandupully Chintalapu Corremilly Kalooroope Kudapund Davarache Senaur Ve	ndeca tah pally oo loo godem Call illy ettah loo rvoo coomams enkatae	oobud	Agr	ahar	   		11 11 11 11 11 11 11 11 11 11 11 11 11	Doompagadapah Durmapooram Sidapooram Kuruapooram Nanganamilly Naursimmapooram Chenaramachandrapoor Vurdaraujapuram Veeraswarapuram Chermooconamah Agraharagopavaram Moogoolah Padaramachendrapoora Dorobust	 		***		111111111111
Juggampet Chabalooco Edoopapat Coonchena Condrapole Condapand Tandupully Chintalapu Corremilly Kalooroope Kudapund Davarache Senaur Vo Senaur Vo	ndeca tah pally oo loo godem Call ally ettah loo rvoo coomams enkatae	oobud	Agr	ahar	   			Doompagadapah Durmapooram Sidapooram Kuruapooram Nanganamilly Naursimmapooram Chenaramachandrapoor Vurdaraujapuram Veeraswarapuram Chermooconamah Agraharagopavaram Moogoolah Padaramachendrapoora Dorobust Canooramilly	 		***		111111111111
Juggampet Chabalooco Edoopapat Coonchena Condrapole Condapand Tandupully Chintalapu Corremilly Kalooroope Kudapund Davarache Senaur Vo Senaur Vo Dontanura Narasimha	ndeca tah pally oo loo godem Call ally ettah loo rvoo coomams enkatae	oobud	Agr	ahar	   		11 11 11 11 11 11 11 11 11 11 11 11 11	Doompagadapah Durmapooram Sidapooram Kuruapooram Nanganamilly Naursimmapooram Chenaramachandrapoor Vurdaraujapuram Veeraswarapuram Chermooconamah Agraharagopavaram Moogoolah Padaramachendrapoora Dorobust Canooramilly	**************************************		***		11111111111
Juggampet Chabalooco Edoopapat Coonchena Condrapole Condapand Tandupully Chintalapu Corremilly Kalooroope Kudapund Davarache Senaur Ve Senaur Ve Dontanura Narasimha Aurollah	ndeca tah pally oo loo godem Call illy ettah loo rvoo coomame enkatae	oobud	Agr	     	   			Doompagadapah Durmapooram Sidapooram Kuruapooram Nanganamilly Naursimmapooram Chenaramachandrapoor Vurdaraujapuram Veeraswarapuram Chermooconamah Agraharagopavaram Moogoolah Padaramachendrapoora Dorobust Canooramilly	**************************************		***		111111111
Juggampet Chabalooco Edoopapat Coonchena Condrapole Condapand Tandupully Chintalapu Corremilly Kalooroope Kudapund Davarache Senaur Ve Senaur Ve Dontanura Narasimha Aurollah	ndeca tah pally oo loo godem Call illy ettah loo rvoo coomame enkatae	oobud	Agr	ahar				Doompagadapah Durmapooram Sidapooram Kuruapooram Nanganamilly Naursimmapooram Chenaramachandrapoor Vurdaraujapuram Veeraswarapuram Chermooconamah Agraharagopavaram Moogoolah Padaramachendrapoora Dorobust Canooramilly	**************************************		***		111111111111
Juggampet Chabalooco Edoopapat Coonchena Condrapole Condapand Tandupully Chintalapu Corremilly Kalooroope Kudapund Davarache Senaur Vo Senaur Vo Senaur Vo Ontanura Narasimha Aurollah Veporta (C	ndeca tah pally oo loo godem Call illy ettah loo rvoo coomams enkatae a Appa	oobud	Agr	     	   			Doompagadapah Durmapooram Sidapooram Kuruapooram Nanganamilly Naursimmapooram Chenaramachandrapoor Vurdaraujapuram Veeraswarapuram Chermooconamah Agraharagopavaram Moogoolah Padaramachendrapoora Dorobust Cancoramilly	**************************************		***		111111111
Juggampet Chabalooco Edoopapat Coonchena Condrapole Condapand Tandupully Chintalapu Corremilly Kalooroope Kudapund Davarache Senaur Vo Senaur Vo Dontanura Narasimha Aurollah Veporta ( Darabust	ndeca tah pally oo loo godem Call illy ettah loo rvoo coomameenkatae	oobud	Agr	     				Doompagadapah Durmapooram Sidapooram Kurnapooram Nanganamilly Naursimmapooram Chenaramachandrapoor Vurdaraujapuram Veeraswarapuram Chermooconamah Agraharagopavaram Moogoolah Padaramachendrapoora Dorobust Cancoramilly	**************************************				111111111
Juggampet Chabalooco Edoopapat Coonchena Condrapole Condapand Tandupully Chintalapu Corremilly Kalooroope Kudapund Davarache Senaur Vo Senaur Vo Senaur Vo Ontanura Narasimha Aurollah Veporta (C	ndeca tah pally oo loo godem Call illy ettah loo rvoo coomameenkatae	oobud	Agr	     			1 1 1 1 1 1 1 1 1 1 1 1 1 1 1 1 1 1 1	Doompagadapah Durmapooram Sidapooram Kuruapooram Nanganamilly Naursimmapooram Chenaramachandrapoor Vurdaraujapuram Veeraswarapuram Chermooconamah Agraharagopavaram Moogoolah Padaramachendrapoora Dorobust Cancoramilly	**************************************				111111111
Juggampet Chabalooco Edoopapat Coonchena Condrapole Condapand Tandupully Chintalapu Corremilly Kalooroope Kudapund Davarache Senaur Vo Senaur Vo Dontanura Narasimha Aurollah Veporta ( Darabust	ndeca tah pally oo loo godem Call illy ettah loo rvoo coomameenkatae	oobud	Agr	     				Doompagadapah Durmapooram Sidapooram Kuruapooram Nanganamilly Naursimmapooram Chenaramachandrapoor Vurdaraujapuram Veeraswarapuram Chermooconamah Agraharagopavaram Moogoolah Padaramachendrapoora Dorobust Cancoramilly	**************************************				1111111111111
Juggampet Chabalooco Edoopapat Coonchena Condrapole Condapand Tandupully Chintalapu Corremilly Kalooroope Kudapund Davarache Senaur Vo Senaur Vo Dontanura Narasimha Aurollah Veporta ( Darabust Commavar	ndeca tah pally oo loo godem Call illy sttah loo rvoo co comams enkatae Appa Condica Condica	oobud	Agr	ahar	am		1 1 1 1 1 1 1 1 1 1 1 1 1 1 1 1 1 1 1	Doompagadapah Durmapooram Sidapooram Kuruapooram Nanganamilly Naursimmapooram Chenaramachandrapoor Vurdaraujapuram Veeraswarapuram Chermooconamah Agraharagopavaram Moogoolah Padaramachendrapoora Dorobust Canooramilly  Goondoogalanoog Goondooyolanoocusbah	**************************************				111111111111111111111111111111111111111
Juggampet Chabalooco Edoopapat Coonchena Condrapole Condapand Tandupully Chintalapu Corremilly Kalooroope Kudapund Davarache Senaur Vo Senaur Vo Dontanura Narasimha Aurollah Veporta ( Darabust Commavar	ndeca tah pally oo loo godem Call illy sttah loo rvoo co comams enkatae Appa Condica Condica	oobud	Agr	ahar	am		1 1 1 1 1 1 1 1 1 1 1 1 1 1 1 1 1 1 1	Doompagadapah Durmapooram Sidapooram Kuruapooram Nanganamilly Naursimmapooram Chenaramachandrapoor Vurdaraujapuram Veeraswarapuram Chermooconamah Agraharagopavaram Moogoolah Padaramachendrapoora Dorobust Cancoramilly  Goondoogalanoog Goondooyolanoocusbah Poonlah	**************************************		villag		111111111111111111111111111111111111111
Juggampet Chabalooco Edoopapat Coonchena Condrapole Condapand Tandupully Chintalapu Corremilly Kalooroope Kudapund Davarache Senaur Ve Senaur Ve Senaur Ve Dontanura Narasimha Aurollah Veporta C Darabust Commavar	ndeca tah pally oo loo godem Call illy ettah loo rvoo coomams enkatae m Appa Condica am	oobud	Agr	ahar			1 1 1 1 1 1 1 1 1 1 1 1 1 1 1 1 1 1 1	Doompagadapah Durmapooram Sidapooram Kuruapooram Nanganamilly Naursimmapooram Chenaramachandrapoor Vurdaraujapuram Veeraswarapuram Chermooconamah Agraharagopavaram Moogoolah Padaramachendrapoora Dorobust Cancoramilly  Goondoogalanoog Goondooyolanoocusbah Poonlah	**************************************		villag		111111111111111111111111111111111111111
Juggampet Chabalooco Edoopapat Coonchena Condrapole Condapand Tandupully Chintalapu Corremilly Kalooroope Kudapund Davarache Senaur Vo Senaur Vo Dontanura Narasimha Aurollah Veporta ( Darabust Commavar	ndeca tah pally oo loo godem Call illy ettah loo rvoo coomams enkatae m Appa Condica am	oobud	Agr	ahar	am		1 1 1 1 1 1 1 1 1 1 1 1 1 1 1 1 1 1 1	Doompagadapah Durmapooram Sidapooram Kuruapooram Nanganamilly Naursimmapooram Chenaramachandrapoor Vurdaraujapuram Veeraswarapuram Chermooconamah Agraharagopavaram Moogoolah Padaramachendrapoora Dorobust Cancoramilly  Goondoogalanoog Goondooyolanoocusbah Poonlah Sporapagoodem	**************************************		villag		111111111111111111111111111111111111111
Juggampet Chabalooco Edoopapat Coonchena Condrapole Condapand Tandupully Chintalapu Corremilly Kalooroope Kudapund Davarache Senaur Ve Senaur Ve Senaur Ve Dontanura Narasimha Aurollah Veporta C Darabust Commavar	ndeca tah pally oo loo ygodem Call ally ettah loo rvoo coomame enkatadam Appa Condica Condica	oobud	Agr	ahar	am		1 1 1 1 1 1 1 1 1 1 1 1 1 1 1 1 1 1 1	Doompagadapah Durmapooram Sidapooram Kuruapooram Nanganamilly Naursimmapooram Chenaramachandrapoor Vurdaraujapuram Veeraswarapuram Chermooconamah Agraharagopavaram Moogoolah Padaramachendrapoora Dorobust Cancoramilly  Goondoogalanoog Goondooyolanoocusbah Poonlah Soorapagoodem Crottagoodem	**************************************		villag		111111111111111111111111111111111111111
Juggampet Chabalooco Edoopapat Coonchena Condrapole Condapand Tandupully Chintalapu Corremilly Kalooroope Kudapund Davarache Senaur Ve Senaur Ve Senaur Ve Dontanura Narasimha Aurollah Veporta C Darabust Commavar	ndeca tah pally oo loo ygodem Call ally ettah loo rvoo co oomams enkatad am Condica Condica am	oobud	Agr	ahar	am		11 11 11 11 11 11 11 11 11 11 11 11 11	Doompagadapah Durmapooram Sidapooram Kuruapooram Nanganamilly Naursimmapooram Chenaramachandrapoor Vurdaraujapuram Veeraswarapuram Chermooconamah Agraharagopavaram Moogoolah Padaramachendrapoora Dorobust Cancoramilly  Goondoogalanoog Goondooyolanoocusbah Poonlah Soorapagoodem Crottagoodem (torn)	am		villag		111111111111111111111111111111111111111
Juggampet Chabalooco Edoopapat Coonchena Condrapole Condapand Tandupully Chintalapu Corremilly Kalooroope Kudapund Davarache Senaur Ve Senaur Ve Senaur Ve Senaur Ve Dontanura Narasimha Aurollah Veporta C Darabust Commavar	ndeca tah pally oo loo ygodem Call illy ettah loo rvoo co oomams enkatad an Condica Condica an dah oody	oobud	Agr	ahar	am		1 1 1 1 1 1 1 1 1 1 1 1 1 1 1 1 1 1 1	Doompagadapah Durmapooram Sidapooram Kuruapooram Nanganamilly Naursimmapooram Chenaramachandrapoor Vurdaraujapuram Veeraswarapuram Chermooconamah Agraharagopavaram Moogoolah Padaramachendrapoora Dorobust Cancoramilly  Goondoogalanoog Goondooyolanoocusbah Poonlah Soorapagoodem Crottagoodem (torn)	am		villag		111111111111111111111111111111111111111
Juggampet Chabalooco Edoopapat Coonchena Condrapole Condapand Tandupully Chintalapu Corremilly Kalooroope Kudapund Davarache Senaur Ve Senaur Ve Senaur Ve Dontanura Narasimha Aurollah Veporta C Darabust Commavar	ndeca tah pally oo loo ygodem Call illy ettah loo rvoo co oomams enkatad an Condica Condica an dah oody	oobud	Agr	opool	am villages		11 11 11 11 11 11 11 11 11 11 11 11 11	Doompagadapah Durmapooram Sidapooram Kuruapooram Nanganamilly Naursimmapooram Chenaramachandrapoor Vurdaraujapuram Veeraswarapuram Chermooconamah Agraharagopavaram Moogoolah Padaramachendrapoora Dorobust Cancoramilly  Goondooyolanoocusbah Poonlah Sporapagoodem Crottagoodem (torn) Gacavaram	am		villag		111111111111111111111111111111111111111
Juggampet Chabalooco Edoopapat Coonchena Condrapole Condapand Tandupully Chintalapu Corremilly Kalooroope Kudapund Davarache Senaur Ve Senaur Ve Senaur Ve Senaur Ve Contanura Narasimha Aurollah Veporta C Darabust Commavar  B Ankoovadoo Mandanan Cooppanap Callupurro	ndeca tah pally oo loo godem Call illy ettah loo rvoo coomams enkatae am Condica am charsai	oobud	Agr Agr aram oparac orum	ahas	am villages		1 1 1 1 1 1 1 1 1 1 1 1 1 1 1 1 1 1 1	Doompagadapah Durmapooram Sidapooram Kuruapooram Nanganamilly Naursimmapooram Chenaramachandrapoor Vurdaraujapuram Veeraswarapuram Chermooconamah Agraharagopavaram Moogoolah Padaramachendrapoora Dorobust Cancoramilly  Goondooyolanoocusbah Poonlah Sporapagoodem Crottagoodem (torn) Gacavaram Ankapully	am		villag		111111111111111111111111111111111111111
Juggampet Chabalocco Edoopapat Coonchena Condrapole Condapand Tandupully Chintalapu Corremilly Kalooroope Kudapund Davarache Senaur Ve Senaur Ve Senaur Ve Senaur Ve Commana Narasimha Aurollah Veporta C Darabust Commavar  Ankoovadoo Mandanan Cooppanap Callupurro Encomoolo	ndeca tah pally oo loo ygodem Call illy ettah loo rvoo co comams enkatad an Condica Condica dah coody oo	oobud	Agram oparaco	opool	am villages		1 1 1 1 1 1 1 1 1 1 1 1 1 1 1 1 1 1 1	Doompagadapah Durmapooram Sidapooram Kuruapooram Nanganamilly Naursimmapooram Chenaramachandrapoor Vurdaraujapuram Veeraswarapuram Chermooconamah Agraharagopavaram Moogoolah Padaramachendrapoora Dorobust Cancoramilly  Goondooyolanoocusbah Poonlah Sporapagoodem Crottagoodem (torn) Gacavaram Ankapully Comurapullee	am	Sari	villag	    	111111111111111111111111111111111111111
Juggampet Chabalooco Edoopapat Coonchena Condrapole Condapand Tandupully Chintalapu Corremilly Kalooroope Kudapund Davarache Senaur Ve Senaur Ve Senaur Ve Senaur Ve Contanura Narasimha Aurollah Veporta C Darabust Commavar  B Ankoovadoo Mandanan Cooppanap Callupurro	ndeca tah pally oo loo ygodem Call illy ettah loo rvoo co comams enkatad an Condica Condica dah coody oo	oobud	Agr Agr aram oparac orum	opool	om		1 1 1 1 1 1 1 1 1 1 1 1 1 1 1 1 1 1 1	Doompagadapah Durmapooram Sidapooram Kuruapooram Nanganamilly Naursimmapooram Chenaramachandrapoor Vurdaraujapuram Veeraswarapuram Chermooconamah Agraharagopavaram Moogoolah Padaramachendrapoora Dorobust Cancoramilly  Goondooyalanoocusbah Poonlah Sporapagoodem Crottagoodem (torn) Gacavaram Ankapully Comurapullee	am	Sari	villag		111111111111111111111111111111111111111
Juggampet Chabalocco Edoopapat Coonchena Condrapole Condapand Tandupully Chintalapu Corremilly Kalooroope Kudapund Davarache Senaur Ve Senaur Ve Senaur Ve Senaur Ve Commana Narasimha Aurollah Veporta C Darabust Commavar  Ankoovadoo Mandanan Cooppanap Callupurro Encomoolo	ndeca tah pally oo loo ygodem Call illy ettah loo rvoo co comams enkatad an Condica Condica dah coody oo	oobud	Agram oparaco	opool	willages		1 1 1 1 1 1 1 1 1 1 1 1 1 1 1 1 1 1 1	Doompagadapah Durmapooram Sidapooram Kuruapooram Nanganamilly Naursimmapooram Chenaramachandrapoor Vurdaraujapuram Veeraswarapuram Chermooconamah Agraharagopavaram Moogoolah Padaramachendrapoora Dorobust Cancoramilly  Goondoogolanoocusbah Poonlah Sporapagoodem Crottagoodem (torn) Gacavaram Ankapully Comurapullee	am 	Sari	villag	    	111111111111111111111111111111111111111

List of the villages in the Zamindari of that portion of Nuzvid situated in Sircar of Ellore—cont.

			п оп	OCHT .	,, <u>.</u> ,		<b>.</b> .	*27		_4		
Goondoogalanoopurgh	Sari	village	taco—es	t.	5	1 merpettah mootah	Seri	villag	68CO	NÇ.		•
		•••	•••	•	1	Cockarapundoo			***			1
Mooppuvaram Singavaram		***	•••	•••	1	Carab a +-	•••	•••	•••	***		i
Nullamurroo	•••	***	***	•••	1	2 00200	•••		•••		•••	ì
Tirroomalempaulem	***	•••	•••		1	WYGYOU'S ALL WALL	•••	•••	•••		•••	ì
Anuntapalee	•••	***		•••	1	OGEO	•••	***	***	***	***	ì
Cowlooroo	***	***	***	•••	1	Occupant Prize	•••	•••	***	***		ī
Collapallu	•••	***	•••		1	TET CHANGE A-1-	•••	•••	•••	•••	***	ī
Collapallu	•••	***	***	•••	1		•••		•••	***	•••	1
Doobacherlah		•••	***	•••	11	Potupally Yapagoontah	***	•••	•••	***	***	1
Goonumpully	•••	•••	***	•••	1	~ "11" 11	•••	•••	•••	•••	•••	1
Nullacherlah	•••	***	•••	•••	1		•••	400	•••	***	***	1
Cheepooroogoodem	•••	***	•••	•••	1	Wooppalapandoo	•••			•••		1
Nullamandoo	•••	•-•	•=•	•••	1	Part of Inosyaly			•••	•••	***	1
Coochempoody	•••	***	•••		11	Cundesa Sutaram					•••	1
Codooroopandoo	***	•••	477	***	1	Canada para						
${f Jugganadapoodram}$	•••	•••	•••	***	1		Mo	cassas.				
Tadualapoody	•••	**-	•••	•••	- 1	Potapally	***				***	1
Ramuoumpandoo	•••	•••	•••	***	il	Nangooladanepaud				•••		1
Chrutapallee	•••	•••	***	•••	- 1	Senaur Madinera	onale		•••	***	•••	1
					27	Ankalampudoo		•••	***		•••	1
					41	Cndlacheruvoo			٠.,		•••	1
						Sivaur Gauliah G	ooder	m.	•••		***	1
	<b>L</b> okhas	as.				Sivaur Gopanapo	lem	٠.			***	1
_					<b>1</b>	Sivaur Churayag	ooden	1	•••		•••	1
Mangoolapallee	•••	•••	•••	•••	i	(torn)		•••	***		•••	1
Goodegoontah	•••	***	***	•••	1	(torn)	•••	•••	•••	•••	***	1
Caumavarapuootah	•••	•••	•••		1							
Commarah Anjenavaram	•••	•••	***	•••	ī	Bilt	nucta	. Agra	haram	<b>s</b> .		
	•••	•••	***	•••	ī	Vagavaram		•••	***		141	. 1
Raulagoontan Danjorlagoontah	•••	•••	***	•••	ī	Sivanur Vooppoo	good	em.		***	***	1
Suttanagoodem	•••	•••	•••	•••	1	Sivanur Curnape	oram	l-	***	•••	***	1
Mullasanigoontah		***	***	***	1	Sarabhapooram	•••	***	•••		***	1
Yadanelly	•••			***	1	Cannoogemettah		•••	•••	***	***	1
Tadecalapoody		***	***	***	1	Three Gift Moca	988	•••	•••	***	•••	1
Muncanapullee	•••	• 4•	***	•••	1	}		~ 1				
						I.	htee	Gift 1	Mocaso	i <b>s.</b>		
<b>A</b> ;	grahan	ims.				Padavaghy	.***	***	***	•••	***	1
Dadavelly		•••		•••	1	Tailamoody	•••	***	***	***,	***	1
Suttulah	***	*	•••	(	torn)	Vuddagoodem	•••	***	• • •	***	***	1
Raumanpolem	•••	***	•••	•••	1	Gopoolapandoo		*** .		***	***	1
Amerpettah	maatak	Somi	willoge			Chavendra, etc.		***	•••	***	•••	1
<del>-</del>	TILOU LUI	Der	viitage	•		Chavendra	•••	•••	***	***	***	1
Amberpettah cusha	•••	•••	***	***	1	Penjendra	•••	***	***		•••	1 1
Dooyyeralah	***		***	***	1	1	•••	•••	•••	•••	***,	1
Moondoor	•	***	•••	•••	1		•••	•••	•••	***	***	1
Comadavole			***	***	1			***	.,,	•••	••••	1
Gokenapally Dondapaudoo			•••	•••	-	, , ,	•••	***	***	***	***	1
Tungalamoodee			***	**,*	•	_	•••		***	400	***	
Chodymullah	***		•••	. ***	•	<b>3</b>				Total		274
Penacademy			***	•••	•					TAMPI	•••	
	- 100		***		•	1						

Sannadi Milkeat Istimrar or Deed of permanent property granted by the Right Honourable Edward Lord Clive Baron Clive of Walcot, in the country of Salopan, Baron Plassey, of the Kingdom of Ireland, Governor in Council of Fort George, on the part of the Honourable the United Company of Merchants of England trading to the East Indies, to Ramachandra Rao, zamindar of the six Paragannas of Nuzvid, in the Kondapalli Circar.

It is known to the zamindars, talukdars, mirasidars, ryots, and all cultivators of land in the territories subject to the Government of Fort St. George, that, from the earliest until the present period of time, the public assessment of the land revenue has never been fixed, but that according to the established practice of Asiatic Governments, the assessment of the land revenue has fluctuated, without any fixed principles for the determination of the amount, and without any security to the zamindars, or other persons for the continuance of a moderate land tax. On the contrary, frequent enquiries have been instituted by the ruling power, whether Hindu or Muhammadan, for the purpose of augmenting the assessment of the land revenue; and it has been customary to regulate

such augmentations by the enquiries and opinions of the local officers appointed by the ruling power for the time being. In the attainment of an increased revenue on such foundations it has been usual for the Government to deprive the zamindars and to appoint persons on its own account to the management of the zamindaris, thereby reserving to the ruling power the implied right and the actual exercise of the proprietary possession of all lands whatever. It is obvious that such a mode of administration must be injurious to the permanent prosperity of the country, by obstructing the progress of agriculture, population and wealth, and destructive to the comfort of individual persons, by diminishing the security of personal freedom and of private property.

- 2. The British Government, impressed with a deep sense of injuries arising to the State and to its subjects from the operation of such principles, has resolved to remove from its administration so fruitful a source of uncertainty and disquietude, to grant to zamindars and other landholders, their heirs, and successors, a permanent property in their land in all time to come, to fix for ever a moderate assessment of public revenue on such lands, which shall never be liable to change under any circumstances, to institute Courts of Judicature for the protection of these valuable rights, and to secure to every description of its native subjects, under the operation of fixed and defined laws, the free exercise of the religious institutions and domestic usages of their ancestors.
- 3. In conformity to these principles, the assessment of your zamindari has been fixed, for the first three years, or from the commencement of faslis 1212 to 1214 inclusively, at the annual sum of Star Pagodas (25,000) twenty-five thousand, and from the commencement of fasli 1215 at the annual sum of Star Pagodas (28,000) twenty-eight thousand, which said sum of Star Pagodas (28,000) twenty-eight thusand, shall be fixed, and is hereby accordingly declared by this saunad, to be the permanent annual jamma of your zamindari, payable in the current coin of the province, in fixed monthly instalments, agreeably to the separate kist bandi signed by you.
- 4. This permanent assessment of the land tax on your zamindari is exclusive of the revenue derived from the manufacture and sale of salt and saltpetre, exclusive of the sayer, or duties of every description whether by sea or land, the entire administration of which the Government reserves to itself exclusive of the abkari or the tax on the sale of spirituous liquors and intoxicating drugs, exclusive of the excise, which is or may be levied on commodities or articles of consumption exclusive of all taxes personal and professional as well as of that from markets, fairs and bazaars exclusive of lakhirai lands (lands exempt from the payment of public revenue) and of all other alienated lands paying a small quit-rent (which quit-rent unchangeable by you, is included in the assets of your zamindari) and exclusive of all lands and russunes heretofore appropriated to the support of Police establishment. The Government reserves to itself the entire exercise of its discretion in continuing or abolishing, temporarily or permanently, the articles of revenue included, according to custom and practice of the country, under the several heads above stated.
- 5. You shall regularly pay in all seasons the amount of the permanent assessment above fixed. The remissions, which have occasionally been granted according to the custom of the country on account of draught inundation, or other calamity of the season, shall now cease, and never be revised and if (which God forbid) you shall fail to discharge your engagements, your zamindari and your personal property shall be answerable for the consequence of such failure.
- 6. In this event, your personal property will be liable to attachment in the first instance and your lands will ultimately be liable to be sold and transferred from you for ever for the payment of the public revenue. But, under the moderate terms of the assessment on your zamindari, this event can never happen except in consequence of your own default for the Court of Judicature will protect you against such an injury unless warranted by your failure.
- 7. You shall be at free liberty to transfer, without the previous consent of Government or of any other authority to whomever you may think proper, either by sale, gift or otherwise, your proprietary right in the whole or in any part of your samindari; such transfers of your land shall be valid, and recognized by the courts and officers of Government, provided they shall not be repugnant to the Muhammadan or the Hindu laws or to the regulations of the British Government; but unless such sale, gift or transfer shall have been regularly registered at the office of the Collector and unless the public assessment shall have been previously determined and fixd on such separated portions of your estate by the Collector, such sale gift or transfer shall be of no legal force or effect nor shall such transaction exonerate you from the payment of any part of the public land-tax assessed on your entire zamindari previously to such transfer, but your whole zamindari shall continue to be answerable for the total land tax in the same manner as if no such transaction had occurred.

- 8. In the event of the sale of any part of your zamindari for the liquidation of arrears of the assessment or in satisfaction of the decree of a Court of Judicature or in the event of transfer of any part of your zamindari by gift, sale or otherwise, you shall furnish the Collector with true and correct accounts of your entire zamindari and of the portion of your zamindari to be separated for a period not less than the three years preceding such sale or transfer in order that the due proportion of the public revenue may be fixed thereon. The assessment to be settled on the separated parts of your lands shall always bear the same proportion to the actual produce of the separated portion as the total permanent jamma on your zamindari bears to the actual produce of the whole zamindari, so that if the accounts to be furnished by you should be correct, no partial assessment can happen, nor any increase of the fixed jamma be ever made, under whatever changes or improvements your interest or your pleasure may lead you to introduce into the zamindari.
- 9. Although you shall have free right and liberty to transfer by sale gift or otherwise, any part of your zamindari not repugnant to the regulations of Government, yet it shall not be competent for you nor for any zamindar, to form any part of your lands into a separate estate paying it jamma directly to Government unless the public assessment on such separate estate shall amount to the annual sum of five hundred Star Pagodas (500) and upwards.
- 10. In order that you may at all times be enabled to comply with the conditions of the eighth article of the sannad, by which you are bound to furnish true correct accounts of your zamindari when required by the Collector you shall support the regular and established number of karnams in the several villages of your zamindari. The karnams shall be appointed from time to time by you and shall obey all regular orders issued by your authority, but they shall not be liable to be removed from the offices, except by the sentence of a Court of Judicature. In the event of your having or of your underfarmers, tenants or ryots having, cause of complaint against the karnam of any village for breach of duty, you shall be at liberty to institute, at your own a peril, a suit in the adalat of the zilla for the purpose of bringing such karnams to trial and punishment, but in the event of your dispossessing a karnam of his office, without such previous regular process, you shall be liable to make such satisfaction for the injury as the adalat of the zilla may decree. Where a karnam may be dismissed from his office by the sentence of a Court of Judicature, you shall in first instance select a successor from the family of the last incumbent, provided any member of that family shall be capable of the duty of karnam, but, if no member of its shall be capable of discharging that duty, you shall exercise your discretion in the appointment of the proper person. The name of the person appointed to succeed shall be reported to the Collector.
- 11. The Government, having charged itself with the maintenance of the police of the country, will defray the entire expense of that establishment you shall nevertheless aid and assist its officers in apprehending and securing offenders of all description and you shall enquire and give notice to the magistrates of all robbers and disturbers of the public peace, who may be found or who may seek refuge in your zamindari.
- 12. You shall enter into engagements with your ryots either for a rent in money, or in kind and shall within a reasonable time grant to each ryot a patta or cowle, clearly defining the amounts to be paid by him, and explaining every condition of the engagement and you shall grant or cause to be granted, regular receipts to the ryots for all discharges in money or in kind made by them to you or for your account. If, after the expiration of a reasonable period of time from the execution of your kabuliyat you shall neglect or shall refuse to comply with, the demand of your under-farmers or ryots, for the patta and receipt as above mentioned, you shall be liable to be sued in the adalat of the zilla and you shall also be liable to such damages as may be decreed by the adalat to the complainant.
- 13. The foregoing conditions contain an abstract of the obligations and duties, which you shall incur, and of the rights which you have acquired under the new constitution erected for the security, protection and prosperity of the subjects of the British Government. But, for the enlargement of that constitution and gift, as the progress of human affair renders necessary, such regulations will be administered by independent judges in constituted courts of judicature, governing their decisions by the laws only. The decree of these courts will be founded on the regulations of Government, printed, published and translated for the information and security of its subjects, and on the institute of the Hindu or Muhammadan laws, which are also open to the enquiry of all persons. The proceedings of the adalat will be held in open courts accessible to persons of every description, all parties will be at liberty to attend to their own interest by their presence in the courts during such proceedings, or to employ their vakils with such instructions regarding the mode of prosecution or defence, as may appear to be most eligible to themselves, the

sentences of the courts will be pronounced in the same public manner and executed by civil authority without the interposition of military force, the Collector and other public servants of the Government will be compelled to appeal to the Courts of Judicature for the adjudication of all cases, in which by virtue of their offices they may be parties and finally the greatest practicable degree of security has been extended to the native subjects of the British Government by the establishment of a gradation of appeals from the zilla court to the Provincial Court and from the Provincial Court to the Court of Sadr Adalat at the Presidency and in the last resort from the Court of Sadr Adalat to the Governor in Council of Bengal.

- 14. Being therefore sensible of the benefits conferred on you by these institutions, and confident of enjoying the fruits of your industry you shall be punctual in your engagements with Government. You shall conduct yourself with good faith towards your ryots, whose prosperity is inseparably connected with your own; you shall treat them with tenderness, encourage them to improve and extend the cultivation of the land, and lay the foundations of your own happiness in the permanent prosperity of your zamidarı.
- 15. Continuing to perform the above stipulations, and to perform the duties of allegiance to the British Government, its laws and regulations, you are hereby authorized and empowered to hold, in perpetuity, to your heirs, successors, and assigns at the permanent assessment herein named, the zamindari of

Given in Fort Saint George, this eighth day of December 1802, by and in the name of the Right Hon'ble the Governor in Council.

Entered in the Secretary's office.

(By order of the Right Hon'ble the Governor in Council.)

(Signed) CLIVE.
( ,, ) N. STUART.
( ,, ) W. PETRIE.
( ,, ) MONE.

List of villages in the zamindari of the six Pargannas of Nuzvid in the Kondapalli Sircar.

Vuyyur	Paraate	na-S	eri v	illages.		Darobastu Agraharams.	
Kasba Vuyyur						Mamillapalli	1
Élamarru		···				1	4
Pedamaddelli	•••	•••				1 1	
		-			•••	Nunnasthalam Parangana Seri villag	)es.
Katur Mudunur	***	•••		•••		Kasaha Nunna	1
	•••	•••	•••			Vodumnomilum	
Ventrapragada Manikonda		•••	•••			1 Keenmanalli	
	•••	•••	•••	•••		1 Fordensversen	•
Pamulapadu	.***	•••	•••	•••		t Duddamana	4
Indupalli	•••	•••	•••	•••	•••	Montage	_
Kalavapamula	***	•••	•••	•••	•••	1 Tomicanania	-
Golivepalli	•••	***	•••	***	•••	4 Allowane	
<b>V</b> anapamala	***	•••	•••	•••	***	• Van maken	1
Edulamaddali	•••	•••	•••	•••	•••	-	1
Gurazada			•••	•••	•••	1	
Dintakarru	•••	•••		•••	•••	Billamaktha agraharams.	
Pedaparupudu	***	•••	•••		•••	1 Buttoto	1
Akunuru		•••		***	•••	Watanalli	1
Davulur		***	•••	***	•••	Of the Paris and the same of the same of the same of the same of the same of the same of the same of the same of the same of the same of the same of the same of the same of the same of the same of the same of the same of the same of the same of the same of the same of the same of the same of the same of the same of the same of the same of the same of the same of the same of the same of the same of the same of the same of the same of the same of the same of the same of the same of the same of the same of the same of the same of the same of the same of the same of the same of the same of the same of the same of the same of the same of the same of the same of the same of the same of the same of the same of the same of the same of the same of the same of the same of the same of the same of the same of the same of the same of the same of the same of the same of the same of the same of the same of the same of the same of the same of the same of the same of the same of the same of the same of the same of the same of the same of the same of the same of the same of the same of the same of the same of the same of the same of the same of the same of the same of the same of the same of the same of the same of the same of the same of the same of the same of the same of the same of the same of the same of the same of the same of the same of the same of the same of the same of the same of the same of the same of the same of the same of the same of the same of the same of the same of the same of the same of the same of the same of the same of the same of the same of the same of the same of the same of the same of the same of the same of the same of the same of the same of the same of the same of the same of the same of the same of the same of the same of the same of the same of the same of the same of the same of the same of the same of the same of the same of the same of the same of the same of the same of the same of the same of the same of the same of the same of the same of the same of the same of the same of the same of t	
Chalivendrapale	m	• • •		•••	•••	Simon Simon management	1
Balliparru		•••			•••		1
Jalerlapudi	***		•••		•••	Silver Venkatarajugudem	1
Addada				***		1 Lankapalli	1
Nandamur						1 Kaigurapadu	1
Madirapadu				***		Zakkulnekkalam	1
-			_			Chinasvitipalli	1
K	attub <b>ad</b> i	Agto	skara	ms.		Chirivada	1
Vurutur		•••	***		•••	1 Vandrampadu	1
Valapuru		•••	•••	***	***	1 Lingola	1
Srirangapuram	ì				•••	1 Dibanapudi	1
Hanumanthapu	ram			•••	•••	1 Dantagunta	1
Gopuvanipalem		•••				1 Olipadu	1
						}	
	Umaktho	a don	ahara	vms.		Chaturbhagams.	
Paidamukkala	•••	•••	•••	•••	• • •	1	
Kanakavalli	•••	• • •	`			1 Validipadu kandrika	1
Daggunalli	•••					1 Sivara Venkatapuram	1
Chinnurivanipa	lem		•••	•••	•••	1 Nagarampadu	1
Mulakalapalli	***		• • •	•••	•••	1 Vinnuthala	1
-							_

## List of villages in the zamindari of the six Pargannas of Nuzvid in the Kondapalli Sirear—cont.

	4			_		Medur 1	ara anna		milla		ont	
- 14 191	Agraha	rame.			1		mı ceğittişti	- 17019	VIIIQ	965-0	one.	
	•••		***	•••	i	Kanumole Kankolapadu	***		***	•••	•••	Ţ
Buttapallipadusiva Goparupugudem			•••	•••	î l	Veeravalli	***	•••	***	•••		1
Venkatanarasimha	 Mana	•••		•••	ī	Ogírala	***	•••	•••		•••	î
A GUY PASURE SOUTH	-		•••	***	-	Kandupuvilur		•••	•••	•••	***	1
	Agraho	urms.				Elnapadu		•••	•••	•••	•••	ī
Nuvakondapalli	•••			*** •	1	Ponukupadu	194	•••	•••	•••	•••	ī
<b>P</b> ennamanudipalli	***	***	• • •	***	1	Garapadu	•••	•••	,	•••		ī
Malleswaram .		***	***	•••	1	Amidalapalli			•••	441	•••	ī
		•••	***	•••	1	***	•••	***			•••	1
		***	•••	***	1	kge 311		***			•••	1
Akkireddigudem	***	*!*	•••	•••	1	Mattapalli	•••	***		***	•••	1
Ananthasingaram	•••	•••	•••	•••	1	Boddanupalli		•••	***			1
Melleswaram .	•••	***		***	1	Purushothapat	am	***	•••		•••	1
Sa	rva agri	aharam4				Gannavaram	4,44	***	4.0	•••	***	1
Nilaru		•••			1	Sagguri Ama			•••	•••		1
<u>.</u> .		•••		***	1	Tarigoppalaks	ndrika		•••	***	•••	1
				***	1	Antakur			***	- • •	•••	1
Vampadu .		***	444	***	1	Bandarvanigu		***	4.44	•••	•••	1
		**1	***	***	1	Chaguntypad	• •••	•••	•••	•••	•••	1
Mullaboyinapalli	***	411	•••	***	1	Veerapanenig		***	•••	•••	•••	ı
Tallapalli .		•••	•••	,	1	Korrotuguden		***	•••	•••	***	1
Rillm	aktha a	grahara	ma.		Ī	Bulliparru	•••	•••	•••	•••	•••	1
Akireddigudem					1	Parnayanavar		•••	•••	•••	***	1
- 11 TI	***		•••	***	•	Vampadu Pedavarapadu	.••	•••	•••	•••	***	1
Bellanapalli Marasupudi Pelin		•••	•••	•••	1	Poyakapuram Poyakapuram			***	•••	***	1
-	•				^	Part of Adiv		•••	•••	•••	•••	1
Vizayarayi	Paraga	ıa—Seri	villag	7 <b>68</b> .	j	Bannapalli k		ш.	•••	•••	•••	1
Kasab Vizayarayi	•••			***	1	Vudalamar		•••	•••	•••	•••	1
Konigirla .			***	•••	1	Sagoru		•••	•••	•••	•••	ī
			***	***	1	Kuriparala	•••		•••	•••	•••	î
		•••	***	•••	1	Jagannadhapı		•••	•••	•••	•••	ī
	.:	***	•••	***	1	Gopulapuram	sivaru		•••	•••	•••	ī
Kondrubrampallen	ì											
' '		•••	***	***		Gollan	illi Para		Sani			
		***	***	•••	1		ılli Para	gana-	Seri	village	: <b>#</b> .	
Kalayanigudem		•••	•••	•••	1	Kasaba Golla	palli	***	Seri 	village 		1
Kalayanigudem Moparru		***	•••	•••	1 1 1	Kasaba Golla Tukkulur	palli 	•••	•••	481	•••	.1
Kalayanigudem Moparru Mukapadu .		*** *** ***	***	•••	1 1 1 1	Kasaba Golla Tukkulur Pallerlamudi	palli 	•••	***	401	***	.1 1
Kalayanigudem Moparru Mukapadu Venjarampadu .		•••	***	•••	1 1 1 1 1	Kasaba Golla Tukkulur Pallerlamudi Koyuru	palli 	***	***	***	•••	.1 1 1
Kalayanigudem Moparru Mukapadu Venjarampadu Chikinala		*** *** ***	***	•••	1 1 1 1 1 1	Kasaba Golla Tukkulur Pallerlamudi Koyuru Madicherla	palli  	***		***	•••	1 1 1 1
Kalayanigudem Moparru Mukapadu Venjarampadu Chikinala Akunuri		•••		•••	1 1 1 1 1	Kasaba Golla Tukkulur Pallerlamudi Koyuru Madicherla Chintalavalli	palli  	***	***	***	***	1 1 1 1 1
Kalayanigudem Moparru Mukapadu Venjarampadu Chikinala Akunuri Kasisipudi Vamenda		•••	***	•••	1 1 1 1 1 1 1 1 1 1 1 1	Kasaba Golla Tukkulur Pallerlamudi Koyuru Madicherla Chintalavalli Musunur	palli	***	***	***		1 1 1 1 1
Kalayanigudem Moparru Mukapadu Venjarampadu Chikinala Akunuri Kasisipudi Vanilanta				•••	1 1 1 1 1 1 1 1 1 1	Kasaba Golla Tukkulur Pallerlamudi Koyuru Madicherla Chintalavalli	palli  		***			1 1 1 1 1 1
Kalayanigudem Moparru Mukapadu Venjarampadu Chikinala Akunuri Kasisipudi Vamenda Appikutta					1 1 1 1 1 1 1 1 1 1 1 1 1 1 1 1 1 1 1 1	Kasaba Golla Tukkulur Pallerlamudi Koyuru Madicherla Chintalavalli Musunur Reddipalli	palli	***				1 1 1 1 1 1 1 1 1
Kalayanigudem Moparru Mukapadu Venjarampadu Chikinala Akunuri Kasisipudi Vamenda Appikutta Kat		       			1 1 1 1 1 1 1 1 1 1 1 1 1 1 1 1 1 1 1 1	Kasaba Golla Tukkulur Pallerlamudi Koyuru Madicherla Chintalavalli Musunur Reddipalli Annavaram	palli		***			1 1 1 1 1 1 1 1 1 1
Kalayanigudem Moparru Mukapadu Venjarampadu Chikinala Akunuri Kasisipudi Vamenda Appikutta Kat		       Mokhasa			1 1 1 1 1 1 1 1 1 1 1 1 1 1 1 1 1 1 1 1	Kasaba Golla Tukkulur Pallerlamudi Koyuru Madicherla Chintalavalli Musunur Reddipalli Annavaram Mukkallapadu Ramanakkapa Yanamadala	palli					1 1 1 1 1 1 1 1 1
Kalayanigudem Moparru Mukapadu Venjarampadu Chikinala Akunuri Kasisipudi Vamenda Appikutta Kat Murrivada Venapudi		       Mokhasa			1 1 1 1 1 1 1 1 1 1 1 1 1 1 1 1 1 1 1 1	Kasaba Golla Tukkulur Pallerlamudi Koyuru Madicherla Chintalavalli Musunur Reddipalli Annavaram Mukkallapadu Ramanakkapa Yanamadala Sankollu	palli					1 1 1 1 1 1 1 1 1 1
Kalayanigudem Moparru Mukapadu Venjarampadu Chikinala Akunuri Kasisipudi Vamenda Appikutta Kat Murrivada Venapudi		       Mokhasa			1 1 1 1 1 1 1 1 1 1 1 1 1 1 1 1 1 1 1 1	Kasaba Golla Tukkulur Pallerlamudi Koyuru Madicherla Chintalavalli Musunur Reddipalli Annavaram Mukkallapadu Ramanakkapa Yanamadala Sankoliu Bolwa	palli					11111111111111
Kalayanigudem Moparru Mukapadu Venjarampadu Chikinala Akunuri Kasisipudi Vamenda Appikutta Kat Murrivada Venapudi Veeravalli Kallanada		       			1 1 1 1 1 1 1 1 1 1 1 1 1 1 1 1 1 1 1 1	Kasaba Golla Tukkulur Pallerlamudi Koyuru Madicherla Chintalavalli Musunur Reddipalli Annavaram Mukkallapadu Ramanakkapa Yanamadala Sankollu Bolwa	palli					111111111111
Kalayanigudem Moparru Mukapadu Venjarampadu Chikinala Akunuri Kasisipudi Vamenda Appikutta Kat Murrivada Venapudi Veeravalli Kadavakollu Bollapadu	tubadi	        	 		111111111111111111111111111111111111111	Kasaba Golla Tukkulur Pallerlamudi Koyuru Madicherla Chintalavalli Musunur Reddipalli Annavaram Mukkallapadu Ramanakkapa Yanamadala Sankollu Bolwa Dharmavaram	palli					111111111111
Kalayanigudem Moparru Mukapadu Venjarampadu Chikinala Akunuri Kasisipudi Vamenda Appikutta  Kat Murrivada Venapudi Veeravalli Kadavakollu Bollapadu  Kat	tubadi	        	 		1 1 1 1 1 1 1 1 1 1 1 1 1 1 1 1 1 1 1 1	Kasaba Golla Tukkulur Pallerlamudi Koyuru Madicherla Chintalavalli Musunur Reddipalli Annavaram Mukkallapadu Ramanakkapa Yanamadala Sankoliu Bolwa Dharmavaram Mirzapuram Buttalavarigu	palli					
Kalayanigudem Moparru Mukapadu Venjarampadu Chikinala Akunuri Kasisipudi Vamenda Appikutta  Kat Murrivada Venapudi Veeravalli Kadavakollu Bollapadu  Katt	tubadi	        	 		111111111111111111111111111111111111111	Kasaba Golla Tukkulur Pallerlamudi Koyuru Madicherla Chintalavalli Musunur Reddipalli Annavaram Mukkallapadu Ramanakkapa Yanamadala Sankollu Bolwa Dharmavaram Mirzapuram Buttalavarigu Chopuramalli	palli lli dem					111111111111111111111111111111111111111
Kalayanigudem Moparru Mukapadu Venjarampadu Chikinala Akunuri Kasisipudi Vamenda Appikutta  Kat Murrivada Venapudi Veeravalli Kadavakollu Bollapadu  Katt Sayapuram Orupadu	tubadi	Mokhasa	   		111111111111111111111111111111111111111	Kasaba Golla Tukkulur Pallerlamudi Koyuru Madicherla Chintalavalli Musunur Reddipalli Annavaram Mukkallapadu Ramanakkapa Yanamadala Sankoliu Bolwa Dharmavaram Mirzapuram Buttalavarigu	palli lli dem					
Kalayanigudem Moparru Mukapadu Venjarampadu Chikinala Akunuri Kasisipudi Vamenda Appikutta  Kat Murrivada Venapudi Veeravalli Kadavakollu Bollapadu  Katt Sayapuram Orupadu Gurivendagunta	itubadi	       grahara,			111111111111111111111111111111111111111	Kasaba Golla Tukkulur Pallerlamudi Koyuru Madicherla Chintalavalli Musunur Reddipalli Annavaram Mukkallapadu Ramanakkapa Yanamadala Sankollu Bolwa Dharmavaram Mirzapuram Buttalavarigu Chopuramalli	palli lli dem					111111111111111111111111111111111111111
Kalayanigudem Moparru Mukapadu Venjarampadu Chikinala Akunuri Kasisipudi Vamenda Appikutta  Kat Murrivada Venapudi Veeravalli Kadavakollu Bollapadu  Katt Sayapuram Orupadu Gurivendagunta	itubadi	Mokhasa	   		111111111111111111111111111111111111111	Kasaba Golla Tukkulur Pallerlamudi Koyuru Madicherla Chintalavalli Musunur Reddipalli Annavaram Mukkallapadu Ramanakkapa Yanamadala Sankollu Bolwa Dharmavaram Mirzapuram Buttalavarigu Chopuramalli Polusanipalli	Palli dem		     			111111111111111111111111111111111111111
Kalayanigudem Moparru Mukapadu Venjarampadu Chikinala Akunuri Kasisipudi Vamenda Appikutta Kata Venapudi Veeravalli Kadavakollu Bollapadu Sayapuram Orupadu Gurivendagunta Ranoulapadu	tubadi	       grahara,			111111111111111111111111111111111111111	Kasaba Golla Tukkulur Pallerlamudi Koyuru Madicherla Chintalavalli Musunur Reddipalli Annavaram Mukkallapadu Ramanakkapa Yanamadala Sankollu Bolwa Dharmavaram Mirzapuram Buttalavarigu Chopuramalli Polusanipalli	Palli dem	       				111111111111111111111111111111111111111
Kalayanigudem Moparru Mukapadu Venjarampadu Chikinala Akunuri Kasisipudi Vamenda Appikutta Katunuri Kasisipudi Vamenda Appikutta Katunuri Kasisipudi Vamenda Katunuri Kasisipudi Vamenda Katunuri Kasisipudi Vamenda Katunuri Katunuri Katunuri Katunuri Katunuri Katunuri Katunuri Katunuri Katunuri Katunuri Katunuri Katunuri Katunuri Katunuri Katunuri Katunuri Katunuri Katunuri Katunuri Katunuri Katunuri Katunuri Katunuri Katunuri Katunuri Katunuri Katunuri Katunuri Katunuri Katunuri Katunuri Katunuri Katunuri Katunuri Katunuri Katunuri Katunuri Katunuri Katunuri Katunuri Katunuri Katunuri Katunuri Katunuri Katunuri Katunuri Katunuri Katunuri Katunuri Katunuri Katunuri Katunuri Katunuri Katunuri Katunuri Katunuri Katunuri Katunuri Katunuri Katunuri Katunuri Katunuri Katunuri Katunuri Katunuri Katunuri Katunuri Katunuri Katunuri Katunuri Katunuri Katunuri Katunuri Katunuri Katunuri Katunuri Katunuri Katunuri Katunuri Katunuri Katunuri Katunuri Katunuri Katunuri Katunuri Katunuri Katunuri Katunuri Katunuri Katunuri Katunuri Katunuri Katunuri Katunuri Katunuri Katunuri Katunuri Katunuri Katunuri Katunuri Katunuri Katunuri Katunuri Katunuri Katunuri Katunuri Katunuri Katunuri Katunuri Katunuri Katunuri Katunuri Katunuri Katunuri Katunuri Katunuri Katunuri Katunuri Katunuri Katunuri Katunuri Katunuri Katunuri Katunuri Katunuri Katunuri Katunuri Katunuri Katunuri Katunuri Katunuri Katunuri Katunuri Katunuri Katunuri Katunuri Katunuri Katunuri Katunuri Katunuri Katunuri Katunuri Katunuri Katunuri Katunuri Katunuri Katunuri Katunuri Katunuri Katunuri Katunuri Katunuri Katunuri Katunuri Katunuri Katunuri Katunuri Katunuri Katunuri Katunuri Katunuri Katunuri Katunuri Katunuri Katunuri Katunuri Katunuri Katunuri Katunuri Katunuri Katunuri Katunuri Katunuri Katunuri Katunuri Katunuri Katunuri Katunuri Katunuri Katunuri Katunuri Katunuri Katunuri Katunuri Katunuri Katunuri Katunuri Katunuri Katunuri Katunuri Katunuri Katunuri Katunuri Katunuri Katunuri Katunuri Katunuri Katunuri Katunuri Katunuri Katunuri Katunuri	tubadi	Mokhasa			111111111111111111111111111111111111111	Kasaba Golla Tukkulur Pallerlamudi Koyuru Madicherla Chintalavalli Musunur Reddipalli Annavaram Mukkallapadu Ramanakkapa Yanamadala Sankollu Bolwa Dharmavaram Mirzapuram Buttalavarigu Chopuramalli Polusanipalli Jangamgudem Edaru Valupucherla	palli lli dem Mokha.					111111111111111111111111111111111111111
Kalayanigudem Moparru Mukapadu Venjarampadu Chikinala Akunuri Kasisipudi Vamenda Appikutta Kata Murrivada Venapudi Veeravalli Kadavakollu Bollapadu Sayapuram Orupadu Gurivendagunta Ranoulapadu	tubadi	Mokhasa			111111111111111111111111111111111111111	Kasaba Golla Tukkulur Pallerlamudi Koyuru Madicherla Chintalavalli Musunur Reddipalli Annavaram Mukkallapadu Ramanakkapa Yanamadala Sankollu Bolwa Dharmavaram Mirzapuram Buttalavarigu Chopuramalli Polusanipalli Jangamgudem Edaru Valupucherla Digavalli	palli lli dem Mokha.					
Kalayanigudem Moparru Mukapadu Venjarampadu Chikinala Akunuri Kasisipudi Vamenda Appikutta Kat Murrivada Venapudi Veeravalli Kadavakollu Bollapadu Katt Sayapuram Orupadu Gurivendagunta Ranoulapadu Dare Somavarappadu Bokkinala	tubadi	Mokhasa			111111111111111111111111111111111111111	Kasaba Golla Tukkulur Pallerlamudi Koyuru Madicherla Chintalavalli Musunur Reddipalli Annavaram Mukkallapadu Ramanakkapa Yanamadala Sankollu Bolwa Dharmavaram Mirzapuram Buttalavarigu Chopuramalli Polusanipalli Jangamgudem Edaru Valupucherla Digavalli Bogolu	palli lli					
Kalayanigudem Moparru Mukapadu Venjarampadu Chikinala Akunuri Kasisipudi Vamenda Appikutta  Kat Murrivada Venapudi Veeravalli Kadavakollu Bollapadu  Katt Sayapuram Orupadu Gurivendagunta Ranoulapadu Bokkinala  Medur Pa	tubadi	Mokhasa  grahara grahara	ms,		111111111111111111111111111111111111111	Kasaba Golla Tukkulur Pallerlamudi Koyuru Madicherla Chintalavalli Musunur Reddipalli Annavaram Mukkallapadu Ramanakkapa Yanamadala Sankollu Bolwa Dharmavaram Mirzapuram Buttalavarigu Chopuramalli Polusanipalli Jangamgudem Edaru Valupucherla Digavalli	palli lli					
Kalayanigudem Moparru Mukapadu Venjarampadu Chikinala Akunuri Kasisipudi Vamenda Appikutta  Kat Murrivada Venapudi Veeravalli Kadavakollu Bollapadu  Katt Sayapuram Orupadu Gurivendagunta Ranoulapadu Bokkinala  Medur Pa	itubadi	Mokhasa  grahara grahara	ms,		111111111111111111111111111111111111111	Kasaba Golla Tukkulur Pallerlamudi Koyuru Madicherla Chintalavalli Musunur Reddipalli Annavaram Mukkallapadu Ramanakkapa Yanamadala Sankollu Bolwa Dharmavaram Mirzapuram Buttalavarigu Chopuramalli Polusanipalli Jangamgudem Edaru Valupucherla Digavalli Bogolu Mudicherla	palli dem					
Kalayanigudem Moparru Mukapadu Venjarampadu Chikinala Akunuri Kasisipudi Vamenda Appikutta  Kat Murrivada Venapudi Veeravalli Kadavakollu Bollapadu  Katt Sayapuram Orupadu Gurivendagunta Ranoulapadu  Dare Somavarappadu Bokkinala  Medur Pa Kasapa Medur Kapileswarapuram	itubadi a	Mokhasa  grahara grahara			111111111111111111111111111111111111111	Kasaba Golla Tukkulur Pallerlamudi Koyuru Madicherla Chintalavalli Musunur Reddipalli Annavaram Mukkallapadu Ramanakkapa Yanamadala Sankollu Bolwa Dharmavaram Mirzapuram Buttalavarigu Chopuramalli Polusanipalli Jangamgudem Edaru Valupucherla Digavalli Bogolu Mudicherla Timmareddipa	palli dem	sa ville				
Kalayanigudem Moparru Mukapadu Venjarampadu Chikinala Akunuri Kasisipudi Vamenda Appikutta  Kat Murrivada Venapudi Veeravalli Kadavakollu Bollapadu  Katt Sayapuram Orupadu Gurivendagunta Ranoulapadu  Dare Somavarappadu Bokkinala  Medur Pa Kasapa Medur Kapileswarapuram Godavarru	tubadi a	Mokhasa  grahara grahara	m.		111111111111111111111111111111111111111	Kasaba Golla Tukkulur Pallerlamudi Koyuru Madicherla Chintalavalli Musunur Reddipalli Annavaram Mukkallapadu Ramanakkapa Yanamadala Sankollu Bolwa Dharmavaram Mirzapuram Buttalavarigu Chopuramalli Polusanipalli Jangamgudem Edaru Valupucherla Digavalli Bogolu Mudicherla Timmareddipa Nayanampalli	palli lli	sa villa				
Kalayanigudem Moparru Mukapadu Venjarampadu Chikinala Akunuri Kasisipudi Vamenda Appikutta  Kat Murrivada Venapudi Veeravalli Kadavakollu Bollapadu  Katt Sayapuram Orupadu Gurivendagunta Ranoulapadu  Dare Somavarappadu Bokkinala  Medur Pa Kasapa Medur Kapileswarapuram Godavarru Vanakorru	itubadi a	Mokhasa  grahara grahara			111111111111111111111111111111111111111	Kasaba Golla Tukkulur Pallerlamudi Koyuru Madicherla Chintalavalli Musunur Reddipalli Annavaram Mukkallapadu Ramanakkapa Yanamadala Sankollu Bolwa Dharmavaram Mirzapuram Buttalavarigu Chopuramalli Polusanipalli Jangamgudem Edaru Valupucherla Digavalli Bogolu Mudicherla Timmareddipa Nayanampalli Boyidipalem	palli lli	sa villa				
Kalayanigudem Moparru Mukapadu Venjarampadu Chikinala Akunuri Kasisipudi Vamenda Appikutta  Kat Murrivada Venapudi Veeravalli Kadavakollu Bollapadu  Katt Sayapuram Orupadu Gurivendagunta Ranoulapadu  Bokkinala  Medur Pa Kasapa Medur Kapileswarapuram Godavarru Vanakorru Panumaluru	itubadi	Mokhasa  grahara grahara	m.		111111111111111111111111111111111111111	Kasaba Golla Tukkulur Pallerlamudi Koyuru Madicherla Chintalavalli Musunur Reddipalli Annavaram Mukkallapadu Ramanakkapa Yanamadala Sankollu Bolwa Dharmavaram Mirzapuram Buttalavarigu Chopuramalli Polusanipalli Jangamgudem Edaru Valupucherla Digavalli Bogolu Mudicherla Timmareddipa Nayanampalli Boyidipalem Lingagudem	palli lli	sa villa				
Kalayanigudem Moparru Mukapadu Venjarampadu Chikinala Akunuri Kasisipudi Vamenda Appikutta  Kat Murrivada Venapudi Veeravalli Kadavakollu Bollapadu  Katt Sayapuram Orupadu Gurivendagunta Ranoulapadu  Bokkinala  Medur Pa Kasapa Medur Kapileswarapuram Godavarru Vanakorru Panumaluru Pedavogirala	itubadi	Mokhasa  graharai	m.		111111111111111111111111111111111111111	Kasaba Golla Tukkulur Pallerlamudi Koyuru Madicherla Chintalavalli Musunur Reddipalli Annavaram Mukkallapadu Ramanakkapa Yanamadala Sankollu Bolwa Dharmavaram Mirzapuram Buttalavarigu Chopuramalli Polusanipalli Jangamgudem Edaru Valupucherla Digavalli Bogolu Mudicherla Timmareddipa Nayanampalli Boyidipalem Lingagudem Nadipulla	palli					
Kalayanigudem Moparru Mukapadu Venjarampadu Chikinala Akunuri Kasisipudi Vamenda Appikutta  Kat Murrivada Venapudi Veeravalli Kadavakollu Bollapadu  Katt Sayapuram Orupadu Gurivendagunta Ranoulapadu Bokkinala  Medur Pa Kasapa Medur Kapileswarapuram Godavarru Vanakorru Panumaluru Pedavogirala Suravaram Telaparah	itubadi	Mokhasa  graharai	m.		111111111111111111111111111111111111111	Kasaba Golla Tukkulur Pallerlamudi Koyuru Madicherla Chintalavalli Musunur Reddipalli Annavaram Mukkallapadu Ramanakkapa Yanamadala Sankollu Bolwa Dharmavaram Mirzapuram Buttalavarigu Chopuramalli Polusanipalli Jangamgudem Edaru Valupucherla Digavalli Bogolu Mudicherla Timmareddipa Nayanampalli Boyidipalem Lingagudem	palli					

# List of villages in the Zamidari of the six Pargannas of Nuzvid in the Kondapalli Sircar—cont.

				VOI	idaba	шо	ircar—cont.					
	Agra	ahara:	ms.			ŀ	Bilmukta	Monno	ue De .			_
***		•••				1	Sunnarapugudem		•••	•••	•••	1
***	***		•••			1	Sivar Ambapuram		•••	•••	•••	1
Bedlavarru		•••		•••	•••	1	Adurupadu	•••	•••	***	•••	1
Allivadu	•••		•••			1	Surmupalli	•••	•••	***	•••	1
Malluvaripuvarig				111		1	Ramachendrapuram			•••	•••	1
Rayampalem	•				***	1	Suggurru	•••	•••	•••	•••	1
	•••	•••	***		•••	1	Sivar Kristnavaram	•••		***		1
Akkireddigudem	·	•••	•••	•••	•••		Part of Adivinekkalam	***	•••	***		1
C.	hatras	n Par	ragana.				Bommalur	•••		•••		1
Komakuru		,		•••	•••	1	Narasingapalem	***		•••	•••	1
Borrogudem	•••				444	1	Kanasampalli		***	***	•••	1
Kotapadu			•••		***	1	Sivar Rayinipuram	4.4		•••	•••	1
Arugolanupeta	•••			•••	•••	1				•••	•••	1
<del>-</del> .	. ***	•••				1						1
Tummagudem	•••	•••	•••	***		1	Ramalla	. • • •	***	***	•••	1
Achammapalem	•••	•••	•••	•••	•••	- 1	<u></u>	••••		•••	•••	_
	Мо	khasa	28.				Sivar Ramannagudem	•••	•••	•••	•••	1
Chatarai		•••		•••	•••	1	Sivar Dantaguntala	***	***	•••	•••	1
Janardanapuram				•••	•••	1	Avirasapudi	•••	•••	•••	•••	1
<del>-</del>		•••				ī	Aroyitami		•••	•••	•••	1
Purugutupuram	•••	•••	•••	•••	***	1	Pentapadu	•••	•••	•••		1
Potamapalli	•••	•••	***	•••	***		Pempalli				•••	1
Polavaram	•••	***	***	•••	•••	1	Gollanapalli			4	,	1
Konduparava	•••	***	***	***	***	1	Pedaavitipalli	•••	•••	• • •		1
Chettipura	•••	•••	•••	***	•••	1	Murasapudi			•••		1
Krottagudem		•••	•••	•••	•••	1	Cl 1-1 115	•••				1
Chinaogirala		•••	***	•••		1	**	•••	***	•••	•••	1
Kummamur	•••			***		1	•	•••	•••		•••	_
Tadiyenkeri			***		•••	1	Hanumanthunigudem	•••	•••	•••	•••	1
Kanumoru	•••	•••	411	•••		1	Idulagudem	***	•••	***	•••	1
Kurumaddali			***	444	***	ī	Cantramepadu	***			•••	1
Jujavaram	•••	***		•••		1	Devaragunta	•••	•••	•••	•••	1
	•••	•••	***		-	1	Yallapuram		•••	***	•••	· 1
Lankapulli	***	•••	•••	•••	•••	_ }	Kottapalli	***	•••	•••		1
Kuderu	***	•••	***	•••	***	1	Korlagunta		•••	***		1
Iyanapur	.***	•••	•••	•••	•••	1	· · · · · · · · · · · · · · · · · · ·	4	•••	• • •		1
Krishnapuram	•••	•••	***	•••	•••	1	*** *** ***		***	•••		1
Churagudi	***	•••	•••	•••	***	1	Bapulapadu	•••		•••	•••	1
Miliyanampudi	•••	•••	•••	•••	•••	1	Surapalli	•••	•••	•••	•••	1
Mintapudi	•••	•••	•••	•••	•••	1	Nuzvid					1
***	•••	•••	•••		***	1	Chillaboyinapalli		***	***	•••	1
***	•••	•••	***	•••	•••	1	Ontaboyinapani	•••	•••	•••	•••	_
	•••	•••		•••	***	1	Sarva	Mokh	asas.			
		•••		•••	***	1	Gopavaram					i
AD* 400	•		***	•••		1	Pamaberla				***	1
***		•••	•••			1	Vattikuttipadu	•••	•••			1
Polavaram	•••			•••		•	Sivar Ramanagudem	•	•••	•••	•••	1
Kattubadi mokh	•••	•••	•••	•••	•••		Venkatayapalem	•••	•••	***	•••	
Ilur	4343	***	***	•••	•••		T =	***	***	•••	•••	1
	•••	***	•••	•••	•••	1	Buragavancha	•••	•••		•••	1
Enamalakudru	***	•••	•••	•••	•••	1	Sivaru Cherivelakunt	a	•••	•••	•••	1
Ekamuru	•••	•••	***	***	•••	1	Niribandam	•••	***	•••	•••	1
Gulivendapalli	•••	***	•••	***	***	1	Narasimhapalem	•••	•••	•••		1
Gurralalank <b>a</b>	•••	•••	•••	•••		1	Munukollu	•••	•••	•••	•••	1
Undrapudi	•••	•••	•••	•••	•••	1	Somavaram	•••	***	•••	•••	1
Aminpuram			•••	•••	•••	1						
Pamidikondalap	lem	***		,,,	•••	1				Total		288
Mantada	•••	•••	•••	***	•••	1				-		_
•			- · •		-	-	1					

# Memorandum by the Manager and Agent, Kasimkota Estate, dated 4th March 1938, R.C. No. 20/47.

Rates of assessment in Kasimkota estate.

	Serial number and name, of the village.	amo of the village.		Quality of the soil.	Fasli from which the existing rates are generally prevailing.			
	(1)	(2)			(3)		(4)	(5)
				RS.	. Δ.	P.		
,	Kasimkota	River channel .			10	5	1	
•	IZABIILKULA	Do.		14		4	_	
		Tank			12	2	Dry.—Sandy loam in general.	
_		Do.		6	l	7 10	Wet.—Clayey loam in general.	
	Aravapalem	River channel . Do	•	18 10	5 8	4		•
3	Bayyavaram	Tank		5	ĭ	ī	** **	
		Gedda		4	10	2		
4	Kottapalli	River channel .		12	6	4	Сторя raised.	
	Venkupalem	Tank		6	ï	11	Dry lands	
_	Pishinikadu Ghantavanipalem.	River channel .		13	6	_	(1) Gardens such as graft	
•	Outside Asimbarem.	Do.		9	ĭ	7	mango, Battavia orange,	
8	Perantalapaiem	$D_0$ .		6		-	plantain and guava, (2)	
	Sampathipuram	Tank		. 7		0	tobacco, (3) onion, (4) gin-	
10	Veduruparthi	River channel .	-	13	4	8	gelly, (5) dry sugarcane,	
	Donnah . 440 mm o 70	Do		13	3 13	7 4	(6) chillies, (7) cumboo and 1 (8) other pulses.	
11	Purushottapuram.	Do	:	12	-9	9	(o) conor pursos.	
12	Melupaka	Gedda channel .		10	8	-	Wet lands-	
		Do		10	3	7	(1) Paddy, (2) sugarcane and	
		Tank		10	14	0	(3) gingelly.	
							Irrigation facilities.	
12	Challamalla	Gedda channel .	_	5	9	11	Wet area has got good facilities	,
= =	Ganaparthi	Do		12	Õ		the irrigation source to most	The existing rates
	Jagannadhapuram .	$\mathbf{p_0}$ .		11	3	-	of the wet lands being river	are generally
	Kumarapuram	D ₀	•	11	11	9	Sarada. Some of the dams	those that were
	Narendrapuram	Do	•	11	0	8	in the said river and some	existing in
	Cherlopalem Madakapalem	Tank		6	iò	9	channels which take their head from the same are being	fasli 1293 (1883)
	Chuchikonda	Gedda channel .		10	12	2	maintained by Government.	with some changes here
		Do		8	6	8		and there. The
	Somalingapuram .,	River channel .	•	9	. 9			estate is not
	Gollagunta	Do Do	•	6 10	11	1		settled.
	Jampapalem Mulajampa	Do Gedda channel .		7	15	_		!
	manalamba	Tank		3	4	5		
25	Narasingabilli	River channel .		9	14	-		
	-	Gedda channel .	•	5	0	9		
00	Ohimaa lama lam	Tank		6	3 13	5 4	ı	
20	Chintalapalem	Gedda channel . Tank			10	ì		
		D ₀		7	Š	ô		
		Do		7	10	8		
		Do		_5	2	3		
	Yenuguthuni Nuthulagunta-	River channel . Do	•	10 9	3 14	_		
29	palem. Gobburupalem	Gedda channel . Tank		2 5	15 9	11 1		
30	Gobburu	Gedda channel .		7	5	8		
	Atcherla	Tank			15	_		
		Gedda	•			10		
	Ameensahebpeta	River channel .		8	2	-		
	Somavaram	Do		9	1 12	- 8 - 5	i	
32	Jattapureddituni	Gedda channel .	-	_	10	7		
		Tank		-	14	5		
		Do		7	2	8	İ	
		$\mathbf{D_0}$		1	12	9	ُ <b>ر</b>	•

Information regarding expenditure incurred on irrigation works in Kasimkota estate.

Serial number (1)	t. Irrigatio (2		:e.	Number. (3)	Remarks. (4)
1	Sarada river		••	1	The irrigation works are in good condition-
2	Geddas		••	6	The average annual expenditure for the maintenance of
3	Tanks	••	••	,111	irrigation sources such as dams, channels, tanks, etc., is $\mathbf{Rs.}\ \mathbf{4,735-2-6.}$
					The assessment in all wet land is Rs. 54,227.

The extent of tank bed assigned is 64-62 acres.

4. The extent of waste land assigned since 1908 in Kasimkota estate.

11	Q-PART IV		••	1,082- 8
	(2) Wet	• •	••	38-21
	(1) Dry	••	• •	994-12
				<b>2</b> 03:

5. The accounts maintained in the estate for revenue administration are generally those adopted in the Government villages.

The karnams prepare accounts Nos. 1, 2, 3, 3-A, 6, 7, 9 and 10 and cowles and kadapas. No. 10 account is the most important account as it shows the names of the registered holders, the details of holding and the cist thereon. The revenus inspectors maintain No. 14 account for every village which shows the demand, collection and balance on each patta. They issue printed receipts (account No. 18) retaining counterfoils for every payment of land revenus made by the ryots and remit the amounts to Husur treasury with remittance challens. After the close of the fasli jamabandi will be held and 14-A statements will be prepared which show the balance of arrear outstanding on each patta. All excess collections will be adjusted in the dues on the pattas in subsequent faslis.

Name of the village.	Pasi.	Demand (arrear and current.)	Collection (arrear and current).	Remission granted.	Balance.
(1)	(2)	(3) RS. A. P.	(4) 189. a. p.	(6)	(6)
Kasimkota village	1337	13,925 15 7	12,244 2 1	RS. A. P.	RS. A. P. 1,681 13 6
· ·	1338 1339	13,630 9 3 14,071 2 5	11,484 12 8 12,147 10 8	141 1 4 75 5 0	2,004 11 3 1,848 2 9
	1340	13,487 13 8	10,691 10 5	3 . 3 6	2,792 15 9
	1341 1342	13,105 5 9 15,767 13 8	10,482 6 10 11,947 4 8	25 13 11	2,597 1 0 3.820 9 0
	1343	15,191 7 0	11,352 11 7	1 3 3	3,837 8 2
	13 <del>44</del> 1345	15,145 14 7 13,255 9 4	13,134 7 11 10.682 2 10	* *	2,011 6 8 2,573 6 6
	1346	13,944 9 11	10,212 1 9	••	3,732 8 2
Bayyavaram village	1337 1338	7,758 15 2 8,179 15 9	5,921 0 9 5,570 8 5	• •	1,837 14 5 2,609 7 4
	1339	8,994 10 5	6,315 10 0	413 11 1	2,265 5 4
	1340 1341	8,932 6 1 9,792 3 4	5,842 15 11 6,258 12 5	39 1 3 52 10 9	3,050 4 11 3,480 12 2
	1342	10,097 6 6	6,816 2 5	105 13 9	3,175 6 4
	1343 1344	9,825 13 3 9,826 5 10	6,708 3 11 6,638 3 7	••	3,117 9 4 3,188 2 3
	1345	9,474 4 11	3,775 3 4	••	5,699 1 7
Pishinikada village	1346 1337	11,992 9 6 2,909 7 6	5,886 9 3 2,605 15 0	1 9 0	6,106 O 3 301 15 6
Lishimkada Amage	1338	2,948 9 0	2,421 12 2	190	525 3 10
	1339 1340	3,168 4 8 2,929 1 10	2,743 13 9 2,249 9 11	1 9 0	422 13 11 679 7 11
	1341	3,343 13 8	2,561 10 3	••	782 3 5
	1342 1343	3,344 2 3 3,367 4 3	2,661 11 6 2,785 8 10	••	682 6 9 581 11 5
	1344	3,247 5 5	2,349 4 1	••	898 1 4
	1345 1346	3,378 5 8 3,619 4 11	2,346 1 4 2,250 6 10	••	1,032 <b>4 4</b> 1,368 14 1
Vencupalem village	1337	1,151 9 5	1,019 13 8	• •	131 11 9
	1338 1339	1,175 0 0 1,224 13 8	991 9 6 1,043 12 7	$\begin{array}{cccc} 1 & 13 & 0 \\ 79 & 1 & 5 \end{array}$	181 <b>9 6</b> 101 15 8
	1340	1,163 3 8 1,225 12 4	1,013 0 10 1,082 8 10	6 10 1	143 8 9
	1341 1342	1,216 13 2	1,023 12 1	• •	143 3 6 193 1 1
	1343	1,266 10 9 1,266 11 5	1,066 6 5 1,126 3 1	085	199 12 0
	134 <u>4</u> 1345	1,266 11 5 1,208 3 3	1,037 6 1	••	140 8 4 170 13 2
	1346	1,238 10 9 2,524 12 3	1,021 13 0 2,253 3 1	15 14 2	216 13 9 255 11 0
Kothapalle village	1337 1338	2,476 12 3	2,151 11 4	24 8 1	255 11 0 300 8 10
	1339 1340	2,508 14 7 2,499 0 4	2,192 9 1 2,135 9 8	26 3 6 48 12 3	290 2 0 314 10 5
	1341	2,562 14 8	2,203 0 6	63 11 0	296 3 2
	1342 1343	2,548 13 4 2,668 3 9	2,112 0 3 2,219 9 9	14 2 6	422 10 7 448 10 0
	1344	2,680 1 4	2,317 4 11	••	362 12 5
	1345 1346	2,594 10 9 2,705 5 1	2,123 10 2 2,226 0 10	• •	471 0 7 479 4 3
Arabhupalem village	1337	2,721 11 2	1,993 0 0	••	728 11 2
•	1338 1339	2,574 1 7 2,809 3 2	1,614 8 5 2,372 1 6	53 15 3	959 9 2 383 2 5
	1340	2,229 15 9	1,508 11 10	••	721 3 11
•	1341 1342	2,584 5 10 2,757 15 5	1,683 2 3 1,875 9 4	••	901 3 7 882 6 1
	1343	2,739 1 <b>1</b> 1	1,851 8 9	0 10 0	886 15 2
	1344 1345	2,738 13 8 2,790 0 10	1,800 11 6 1,832 7 6	• •	938 2 2 957 9 4
	1346	2,809 0 9	1,790 8 1	• •	1,018 8 8
Gantavanipalem village	1337 1338	4,954 13 7 4,554 10 10	4,621 9 6 4,243 14 8	20 9 0	333 4 1 290 3 2
	1339	4,529 7 10	4,230 7 9	2 5 6	296 10 2
	1340 1341	4,514 8 10 5,276 14 11	3,547 2 0 4,254 5 1	82 10 0	967 6 10 939 15 10
	1342	5,241 10 3	4,644 3 11 4.178 15 I	15 9 8	597 <b>6 4</b>
	1343 1344	4,864 1 8 4,925 6 7	4,364 1 2	10 9 8	669 8 11 561 5 5
	1345	4,786 7 5 4,815 8 10	4,200 4 0 $4,171$ 2 11	• •	586 3 5 644 5 11
Parentalapalem village	1346 1337	1,100 10 8	843 8 9		257 1 11
	1338 1339	1,180 2 8 1,206 12 8	859 0 4 1,082 3 11	51 7 10 5 14 11	269 10 6 118 9 10
	1340	1,053 1 7	729 4 0		323 13 7
	1341 1342	1,255 10 11 1,295 14 10	798 10 5 911 13 10	78 8 10	378 7 8 384 1 0
	1343	1,301 6 2	898 15 9		402 6 5
	1344 1345	1,313 11 7 1,176 0 10	1,050 3 I 769 1 11	••	263 8 6 406 14 11
	1346	1,319 7 3	735 7 0	121 13 7	462 2 8

QUESTION	No.	6—cont.

				QUESTION No.			
Name of the	village.		Fasii.	Demand (arrear and current).	Collection (arrear and current).	Remission granted.	Balance.
(1)			(2)	(3)	(4)	(5)	(6)
(1)			• •	RS. A. P.	RS. A. P.	RS. A. P.	RS. A. P.
			. 1337	1,278 1 6	1,147 4 3	••	130 13 3
Purushothapura:	<b>133.</b>		1338	1,117 3 9	960 12 6	••	156 7 3
			1339	1.143 10 10	1,033 13 11	• •	109 12 11
			1340	1,096 3 5	927 13 4	• •	168 6 1
			1341	1,174 11   4	98I 1 10	• •	193 9 6
			1342	1,197 2 8	1,051 13 11	• •	145 4 9
			1343	1,148 13 11	970 12 10	• •	178 1 1
			1344	1,176 2 2	1,044 8 5 825 5 1	••	131 9 9
			1345	1,1 <del>0</del> 0 15 9 1.310 10 0	825 5 1 1,083 9 3	• •	305 10 8 227 0 9
	•		1346	1,310 10 0 1,493 2 9	1,431 4 2	5 7 9	56 6 10
Sampathipuram		•• •	1337 1338	1,383 1 4	1,329 1 9		53 15 7
			1339	1,381 3 7	1,324 1 7	22 2 10	34 15 2
			1340	1,375 1 5	1,195 9 8		179 7 9
			1341	1,592 3 11	1,243 7 6	• •	348 12 5
			1342	1,754 13 11	1,468 3 4		286 10 7
			1343	1,691 15 4	1,343 9 10	169	346 14 9
			1344	1,744 9 3	1,328 3 2 1.417 6 2	• •	416 6 1 397 10 2
			1345	1,815 0 4 1.794 6 9	1,417 6 2 1,331 3 10	• •	463 2 11
			1346 . 1337	1,794 6 9 4,323 0 7	3,925 13 7	••	357 3 0
Voduruparty	• •		1338	4,161 9 4	3,595 8 2	•••	566 1 2
			1339	4,370 7 6	3,980 14 2	6 2 0	383 7 4
			1340	4,187 13 8	3,539 4 11	• •	648 8 9
			1341	4,532 14 11	3,824 1 6	100	707 13 5
			1342	4,577 6 10	3,609 0 10	••	968 6 0
			1343	4,840 15 5	3,855 3 3	• •	985 12 2
			1344	4,830 5 2 4.743 12 7	3,935 <b>4 6</b> 3,809 2 11	• •	895 0 8 934 9 8
			1345	77. 2	3,809 2 11 3,877 12 11	- •	902 8 8
			1346 . 1337	4,780 5 7 8,718 10 8	6,556 6 3	1,209 5 5	952 15 0
Melupaka	• •	••	1338	8,635 6 2	5,643 5 8	1,069 13 3	1,922 3 3
			1339	9,638 11 10	6,914 15 1	998 15 11	1,724 12 10
	_		1340	9,489 8 10	5,644 6 8	1,009 2 3	2,835 15 11
			1341	10,666 11 7	5,629 8 11	992 10 2	4,044 8 6
			1342	11,880 12 9	7,322 15 6	836 10 2	3,721 3 1
			1343	11,571 8 5	6,880 13 8	694 12 4	3,995 14 5
			1344	11,825 0 7 10,178 3 6	8,762 15 0 6,510 0 8	681 12 3 767 7 8	2,380 5 4
			1345 1346	10,178 3 6 10,740 13 0	6,510 0 8 6,148 8 2	653 5 11	2,900 11 2 3,938 14 11
35 1 1			. 1337	2,139 13 0	1,758 9 3	141 3 8	240 0 1
Mulajarupa	• • .		1338	2,193 5 7	1,598 15 3	102 1 10	492 4 6
			1339	2,451 3 11	1,693 8 4	112 1 10	645 9 9
			1340	2,606 7 6	1,423 1 6	122 1 10	1,061 4 2
			1341	3,035 7 9	1,335 12 4	314 14 8	1,384 12 9
			1342	3,358 15 6	2,241 0 7	215 10 2	902 4 9
			1343 1344	2,877 12 7 2,889 12 9	1,612 11 2 1,865 12 5	351 0 2 222 4 4	914 1 3 801 12 0
			1344	2,779 15 6	1,845 11 7	222 3 6	712 0 5
			1346	2,691 13 1	1.614 11 2	229 3 6	847 14 5
Chuchikonda			. 1337	1,437 4 10	1,334 0 4	5 11 8	97 8 10
Oligonia			1338	1,270 15 6	1,122 15 10	1 8 3	146 7 5
			1339	1,326 2 3	1,247 9 2	183	77 0 10
			1340	1,238 14 11	1,045 10 10	1 8 3	191 11 10
			1341	1,381 3 8 1,391 0 0	1,184 9 5 1,187 12 1	6 12 3 1 8 3	189 14 0 201 11 8
			1342 1343	1,383 12 10	1,153 11 7	1 8 3	230 8 5
			1344	1,403 4 0	1,279 12 10	183	132 3 11
			1345	1,306 8 11	1,187 4 3	8 10 9	115 5 1
			1346	1,307 12 5	1,194 13 3	10 14 3	105 0 6
Madakapalem			. 1337	979 12 8	856 4 1	• •	123 8 7
<b></b>			1338	933 5 Q	778 14 9	• •	154 6 3
•			1339	963 5 2	811 10 1	••	151 11 1
			1340 1341	967 14 5 1,118 13 2	666 7 11 693 9 7	••	301 6 6 425 3 7
			1342	1,243 11 3	946 4 1	••	425 3 7 297 7 2
			1343	1,115 14 11	722 6 2	••	393 9 6
			1344	1,242 6 0	1,012 2 1	13 1	234 1 4
			1345	1,066 4 3	621 5 0	24 0 0	421 8 1
			1346	1,262 12 1	764 14 3	21.	499 6 11
Somalingapalem			. 1337	3,452 9 3	3,033 1 0	34 0 0	385 8 3
			1338	3,401 14 5	1,364 4 11	34 0 0	2,003 9 6
			1339 1340	5,017 11 11 5,011 6 0	2,960 3 4 2,141 6 7	78 0 0 56 0 0	1,979 8 7 2,813 15 5
			1341	5,861 7 3	2,449 13 3	104 8 0	2,813 15 5 3,297 2 0
			1342	6,335 3 4	4,259 8 5	127 1 8	1,948 9 3
			1343	5,003 1 7	3,460 8 4	82 0 0	1,469 2 5
			1344	4,515 1 3	3,124 8 6	83 0 8	1,312 7 11
			1345	4,358 14 4	3,273 8 8	82 0 0	1,015 4 11
			1346	4,075 0 8	2,793 8 2	82 0 0	1,200 10 6
.Jampapalem	• •		1337	5,737 4 4 5,059 4 9	4,470 11 1	41 8 8	1,225 0 7
			1338 1339	5,953 4 8 7,476 15 0	2,624 9 9 3,725 2 5	587 5 3 631 11 4	2,741 5 8 3,120 1 3
			1340	7,855 10· <b>7</b>	3,725 2 0 3,111 13 1	584 0 I	3,695 12 <b>2</b>
			1341	8,470 0 10	4,169 11 11	703 10 1	3,596 10 10
			1342	8,367 13 0	5,247 14 6	727 0 0	2,292 14 6
			1343	7,079 1 6	4,288 0 7	532 3 3	2,258 13 8
			1344	7;049 9 10	5,145 15 2	319 1 6	1,584 9 2
			1345	6,369 8 4	4,355 8 1	305 15 8	1,708 0 7
			1346	6,499 2 1	3,887 11 0	309 15 8	2,301 7 5

#### QUESTION No. 6-cont.

Name of the village.	Fasil.	Demand (arrear	Collection (arrear	Remission	Balance.
(1)	(2)	and current). (3)	and current.) (4)	granted. (5)	(6)
Gollagunta	1337	RS. A. P. 1.651 5 0	BS. A. P. 1,385 7 5	_ 28. A. P. 123 10 0	RS. A. P. 142 3 7
	1338	1,621 12 6	1,133 4 0	100 1 0	388 7 6
	1339 1340	1,900 4 3 2,087 6 5	1,225 5 10 1,032 11 3	126 1 0 126 1 0	548 13 5 928 10 2
	1341	2,463 13 2 2,717 9 1	1,090 3 10 1,653 0 1	198 5 5	1,175 3 11
	1342 1343	2,399 14 1	1,274 3 4	198 5 5 229 1 4	866 3 7 908 15 5
	1344 1345	2,430 0 6 2,466 9 4	1,244 12 10 1,221 1 10	218 6 4 215 14 11	982 10 10 1,033 0 6
Oballanall.	1346	2,531 10 4	1,262 4 7	220 6 9	1,053 14 4
Challamalla	1337 1338	765 8 2 830 8 11	568 1 4 562 11 6	86 7 0 71 7 0	110 15 10 196 6 5
	1339	921 2 <b>10</b> 899 5 5	662 13 9	71 7 0	186 14 1
	1340 1341	943 14 3	615 5 2 720 10 2	71 7 0 68 15 2	212 <b>9 3</b> 154 <b>4</b> 11
	1342 1343	899 5 7 948 13 4	632 9 11 682 4 9	58 4 0 58 4 0	208 7 8 209 14 7
	1344	943 15 0	726 5 3	58 4 0	168 13 3
	1345 1346	891 5 10 . 922 6 3	664 7 10 651 9 5	58 4 0 58 4 0	168 10 0 212 8 10
Cherlopalem	1337	780 13 10	541 7 4	,,0 1 0	239 6 6
	1338 1339	892 1 6 733 12 11	823 6 10 676 4 6	• •	68 10 B 57 8 5
	1340	741 5 7	609 5 1	••	182 0 6
	1341 1342	696 15 4 980 7 1	551 4 3 684 5 1	••	145 11 1 29 <b>6 2</b> 0
	1343 1344	988 0 0 1.097 5 9	588 12 0 699 7 8	••	400 5 3
	1345	1,097 5 9 1,074 11 1	699 7 8 647 4 0	• •	405 4 1 435 14 7
Ganaparty	1346 1337	1,092 9 6 4,034 5 11	497 7 9 3,658 14 9	79 5 0	595 1 9
Classaparty	1338	3,702 0 11	3,306 5 10	79 5 0 100 5 0	296 2 2 295 6 1
	1339 1340	3,718 6 11 3,741 15 9	3,273 11 4 3,030 8 2	$ \begin{array}{cccccccccccccccccccccccccccccccccccc$	337 6 <b>7</b>
	1341	4,075 11 6	3,370 6 4	124 5 0	604 2 7 581 0 2
	1342 1343	4,043 9 2 3,979 6 7	3,396 9 10 3,302 14 0	118 15 0 10 <b>6</b> 15 0	528 0 4 593 5 7
	1344	4,012 2 6	3,532 5 11	175 2 0	347 14 10
	1345 1346	3,735 9 11 3,876 11 6	3,193 12 0 3,375 4 5	120 4 6 120 0 4	457 <b>5</b> 6 439 <b>7</b> 5
Jagannadhapuram .	1337	4,528 7 10	4,253 3 10		275 4 0
	1338 1339	4,244 9 5 4,362 12 2	3,873 10 6 3,741 2 1	••	370 14 11 621 10 1
	1340 1341	4,637 10 10 5,131 12 7	3,514 9 6 3,786 3 6	15 0 0	1,108 1 4
	1342	5,438 2 4	3,786 3 6 4,034 12 4	••	1,354 14 9 1,403 6 0
	1343 1344	5,435 10 2 5,771 3 7	$\begin{array}{cccccccccccccccccccccccccccccccccccc$	••	1,739 3 9
	1345	6,105 13 5	3,726 15 11	**	2,063 14 10 2,396 9 1
Kumarapuram	1346 1337	6,453 15 9 2,125 5 1	3,448 13 0 2,030 12 6	••	3,005 2 9 94 8 7
	1338	2,102 4 2	1,877 5 5	••	224 14 9
	1339 1340	2,233 7 3 2,198 9 4	1,985 13 2 1,871 6 10	••	247 10 1 327 2 6
	1341	2,362 3 1	1,931 11 7	• •	430 5 <b>6</b>
	1342 1343	2,479 4 9 2,331 12 0	2,158 14 2 1,932 13 8	• •	320 <b>6 7</b> 399 15 6
•	1344 1345	2,412 12 4	2,235 13 10 1,884 1 10	• •	176 14 8
	1346	2,113 8 4 2,225 11 5	1,884 I 10 1,864 9 5	• 1	242 15 7 361 2 0
Narendrapuram	1337 1338	1,370 3 5 1,428 0 3	1,184 3 7 1,051 0 6	••	185 15 10
	1339	1,583 12 2	1,406 12 0	••	376 15 9 177 0 2
	1340 1341	1,422 11 4 1,545 4 7	1,065 3 5 1,173 11 <b>3</b>	••	357 7 11 365 10 7
	1342	1,670 2 11	1,132 4 2	• •	537 14 9
•	1343 1344	1,786 14 2 1,817 4 0	1,224 5 8 1,249 5 0	••	567 15 10 567 15 <i>U</i>
	1345	1,807 5 8	1,288 13 6 1,220 7 8	••	525 <b>4</b> 9
Aminsahebpeta .	1346 1337	1,767 14 2 1,736 15 0	1,632 7 11	103 9 4	547 6 6 0 13 9
	1338 1339	1,735 1 0 1,736 11 4	1,631 7 8 1,577 9 3	103 <b>9 4</b> 103 <b>9 4</b>	• •
	1340	1,801 14 7	1,476 4 8	103 <b>9 4</b>	222 0 7
	1341 1342	2,005 1 3 2,766 1 10	952 11 10 2,243 0 9	63 8 0 267 0 6	988 13 5 256 0 7
	1343	2,033 5 5	1,673 10 11	178 11 10	180 14 8
	1344 1345	9,535 12 4 1,857 12 6	1,659 4 9 1,527 0 2	165 <b>4 3</b> 165 <b>4 3</b>	111 3 4 165 8 1
Atcherla	1346	1,912 1 3	1,529 12 3	165 4 3	217 0 9
Atcheria	1337 1338	2,973 15 6 3,098 12 0	2,603 10 1 2,533 12 2	6 3 10 6 3 10	364 1 7 558 12 0
	1 <b>339</b> 1340	3,276 10 3 3,278 10 6	2,593 15 5 2,131 2 2	6 3 10 6 3 10	676 <b>7</b> 0
	1341	4,273 0 6	2,713 5 1	282 10 2	1,141 4 6 1,277 1 3
	1342 1343	4,427 4 4 4,737 6 8	2,772 15 2 2,845 1 3	64 9 5	1,589 11 9 1,892 5 5
	1344	5,016 5 8	3;521 9 5	••	1,494 12 3
	1345 1346	4,421 2 4 4,438 5 1	2,791 8 5 3,124 2 7	44 6 1	1,629 9 11 1,269 12 5
	-740		-, <del>-</del> -	🕶 •	-, 14 <b>G</b>

Name of the village	Fasii.	QUESTION No.	and the second second second second second second second second second second second second second second second second second second second second second second second second second second second second second second second second second second second second second second second second second second second second second second second second second second second second second second second second second second second second second second second second second second second second second second second second second second second second second second second second second second second second second second second second second second second second second second second second second second second second second second second second second second second second second second second second second second second second second second second second second second second second second second second second second second second second second second second second second second second second second second second second second second second second second second second second second second second second second second second second second second second second second second second second second second second second second second second second second second second second second second second second second second second second second second second second second second second second second second second second second second second second second second second second second second second second second second second second second second second second second second second second second second second second second second second second second second second second second second second second second second second second second second second second second second second second second second second second second second second second second second second second second second second second second second second second second second second second second second second second second second second second second second second second second second second s		
(1)	. Fasti, (2)	and current). (3)	Collection (arrear and current). (4)	Remissions granted, (5)	Balance. (6)
Chintelapalem	1337 1338 1339 1340 1341 1342 1343 1344 1345	RS. A. P.  1,550 14 8  1,446 8 6  1,393 7 3  1,367 12 8  1,604 0 8  1,586 8 8  1,536 11 0  1,438 15 9  1,493 0 2  1,719 11 2	RS. A. P. 1,491 10 5 1,422 0 2 1,376 8 9 1,145 15 1 1,401 11 0 1,470 2 4 1,484 8 2 1,331 14 8 1,159 3 10 1,281 12 11	RS. A. P.	88, A. P- 59 4 3 24 8 4 15 3 8 221 13 7 202 5 8 116 8 4 52 2 16 107 1 4 938 12 4 437 14 8
Gobburu	1337 1338 1339 1340 1341 1342 1343 1344 1845	1,632 12 1 1,634 9 4 1,654 18 10 1,665 16 10 1,789 5 7 1,833 0 3 1,827 0 6 1,827 12 1 1,804 9 5 1,875 7 2	1,612 14 10 1,599 11 3 1,623 9 4 1,548 11 7 1,625 15 2 1,699 2 2 1,684 11 5 1,650 13 8 1,580 6 7 1,548 11 8	2 9 5	19 18 8 34 14 1 31 4 6 122 4 9 163 8 1 133 14 1 139 11 8 176 14 5 224 8 10 326 11 11
Gobburupalem	1987 1338 1339 1840 1841 1342 1343 1344 1345	724 5 2 724 14 9 732 9 8 748 0 7 925 8 7 1,010 3 11 968 9 10 1,082 11 9 1,173 12 4 1,246 15 11	728 11 7 716 10 8 708 14 3 562 5 4 634 8 0 761 2 5 582 14 10 607 0 4 624 18 4 626 14 7	20 0 0 20 0 0 37 6 0 37 6 0 37 6 0 83 2 0	7 9 4 6 23 11 5 185 11 3 270 11 7 229 1 0 348 5 5 5 5 5 11 9 0 536 15 4
Jattapureddituni	1337 1338 1339 1340 1341 1342 1343 1344 1345	1,417 9 3 1,371 4 1 1,371 4 1 1,422 7 10 1,711 6 8 1,721 7 11 1,665 2 0 1,500 10 4 1,602 9 3 1,857 3 8	1,417 9 8 1,365 1 7 1,313 13 10 1,112 13 7 1,391 11 2 1,468 2 4 1,538 15 5 1,288 4 4 1,021 12 5 1,182 4 5	8 2 6 6 2 8  3 12 0	51 3 9 309 10 3 319 11 6 253 5 7 112 6 0 580 12 10 674 15 3
Narasingabilly	1397 1338 1339 1340 1341 1342 1343 1344 1346	2,675 12 11 2,728 2 7 2,692 11 2 2,892 14 0 3,110 5 2 3,447 4 6 3,388 11 5 3,345 13 11 3,342 14 8 3,763 0 9	2,560 0 11 2,647 11 9 2,442 0 7 2,185 11 2 2,452 11 1 2,752 1 9 2,666 2 5 2,577 4 8 2,160 1 1 2,110 8 11	5 0 0 5 0 0 5 0 0 5 0 0 5 0 0 5 0 0 5 0 0	110 12 0 75 6 10 245 10 7 702 2 10 657 10 1 695 2 9 717 9 0 763 9 3 1,177 13 7 1,647 7 10
Nootulaguntapalem	1337 1338 1339 1340 1341 1342 1343 1344 1345	2,873 13 5 2,937 11 5 2,937 9 9 3,078 3 8 3,624 9 5 3,662 6 9 3,390 7 11 3,283 11 8 3,164 15 1 3,636 8 3	2,615 11 0 2,661 2 8 2,519 0 7 2,172 7 7 2,552 5 10 2,958 9 6 2,769 5 10 2,753 2 1 2,162 12 4 801 2 0	23 10 8 23 10 8 16 6 0 16 6 0 29 15 10 22 3 0 25 10 6 24 7 9 24 7 9	234 7 9 252 14 1 402 3 2 889 6 1 942 3 9 681 10 3 595 7 7 506 1 10 977 11 0 2,810 14 6
Somavaram	1337 1338 1339 1340 1341 1842 1343 1344 1345	1,974 7 8 1,962 4 1 2,005 2 3 2,064 10 5 2,260 13 10 2,418 4 3 2,230 12 0 2,214 15 1 2,172 2 1 2,292 10 0	1,936 13 3 1,881 11 6 1,865 1 6 1,766 3 5 1,805 0 5 2,149 15 1 1,964 3 0 1,993 10 0 1,829 13 9 1,975 13 7		37 10 5-80 8 7 140 0 9 298 7 0 455 13 5 268 5 2 266 9 0 221 5 1 342 4 4 316 12 5
Yenugutuni	1937 1898 1339 1340 1341 1342 1343 1344 1346 1346	3,080 10 1 3,072 12 8 3,113 6 10 3,185 4 10 3,468 6 2 3,519 8 1 3,364 2 8 3,257 5 2 3,298 7 11 3,416 11 6	3,049 7 4 3,019 9 9 8,001 5 10 2,822 4 11 3,056 5 11 3,250 2 9 3,178 12 11 3,025 8 7 2,949 7 6 3,092 12 7		31 2 9 53 2 11 112 1 0 362 15 11 412 0 3 269 5 4 185 5 9 231 12 7 349 0 5

Kabuliat or instrument of assent and agreement on the part of the Meerjah Rajah Narrain Guzzepetty Rauze Bahader Munna Sultan Zamindar of Cassimcottah, to the Sunnudi-Milkeut Istimrar, or deed of permanent property granted to him by the Right Honourable the Governor in Council of Fort St. George, bearing date the Twentieth day of May in the year of Christ 1803, or Roatheerauthgauree Vishaugah Boulah Ammavashah Soocroovarum.

- I Meerjah Rajah Narrain Guzzeputty Rauze Bahadur Munna Sultan Zamindar of Cassimcottah being fully impressed with the beneficient intentions of the Honourable Company, as distinctly enumerated in the Sunnud-i-Milkeut Istimrar, or deed of permanent property conferred upon me by the Right Honourable the Governor in Council of Fort St. George; and being duly sensible of the important advantages which, under the blessing of God, may result to myself and the people of my zamindari from the arrangements established for the administration of justice, and of the public revenue on permanent foundations, do by this my kabuliat or instrument of assent and agreement covenant and agree as follows, viz. :-
- 2. Whereas the assessment of my zamindari or estate has been fixed at the annual sum of Arcot Rs. 14,010 (Fourten thousand and ten) or Star Pagodas 4,002: 36 (Four thousand and two and thirty-six fanams), which said sum of Arcot Rs. 14,010 (Fourteen thousand and ten) or Star Pagodas 4,002: 36 (Four thousand and two and thirty-six fanams) shall be fixed, and is hereby accordingly acknowledged by me to be the permanent annual land tax of my zamindari or estate, payable in the current coin of the Province in fixed monthly instalments, agreeably to the separate kistbandi hereunto annexed and signed by me.

Particular list of the villages to the Hoondah.

(1) Casba Cassimcottah.

(2) Pisnecaudah.

(3) Venkoopottom. (4) Byavaram.

(5) Sumpattyporum.

(6) Auravapollum.

(7) Cottapolly.(8) Vadoroopurty.

- 3. This permanent assessment of the land-tax on my zamindari or estate, I consider to be exclusive of the revenue derived from the manufacture and sale of salt; and saltpetre; exclusive of the sayer or duties of every description whether by sea or land, the entire administration of which the Government reserve to itself; exclusive of the abkari or tax on the sale of spirituous liquors, and intoxicating drugs; exclusive of the excise which is or may be, levied on commodities or articles of consumption; exclusive of all taxes personal or professional, as well as of those from markets, fairs and bazaars; exclusive of lakheraj lands (lands exempt from the payment of public revenue), and of all other alienated lands paying a small quit-rent (which quit-rent unchangeable by me is included in the assets of my zamindari or estate); and of all lands and rascoms or fees heretofore appropriated to the support of Police establishments. I consider also that Government reserves to itself the entire exercise of its discretion in continuing or abolishing temporally or permanently, the articles of revenue included, according to the custom and practice of the country, under the several heads above enumerated.
- 4. I undertake regularly to pay in all seasons, the amount of the permanent assessment above fixed and acknowledged by me. The remissions which have occasionally been granted, according to the custom of the country, on account of drought, inundation or other calamity of the season, shall now cease and never shall be reviewed by me; and if (which God forbid) I should fail to discharge my engagements, my zamindari or estate, and my personal property, shall be answerable for the consequence of such failure.
- 5. In this event I understand that my personal property will be liable to attachment in the first instance, and that my lands will ultimately be liable to be sold and transferred from me for ever, for the payment of the public revenue.
- 6. I am at free liberty to transfer, without the previous consent of Government or of any other authority to whomsoever I may think proper, by sale, gift or otherwise, my proprietary right in the whole, or in any part of my zamindari or estate; and such transfers of my land are to be valid, and recognized by the courts and officers of Government, provided they shall not be repugnant to the Muhammadan or to the Hindu laws, or to the regulations of the British Government. But unless such sale, gift or transfer, shall have been regularly registered the office of the Collector, and unless the public assessment shall have been previously determined, and fixed on such separated portions of my estate by the Collector; I hereby consent and agree that, such sale, gift, or transfer shall

be of no legal force or effect; nor is such transaction to exonerate me from the payment of any part of the public land-tax assessed on my entire zamindari previously to such transfer; but that my whole zamindari is to continue answerable for the total land-tax, in the same manner as if no such transaction had occurred.

- 7. In the event of the sale of any part of my zamindari or estate for the liquidation of arrears of the assessment, or in satisfaction of the decree of a Court of Judicature, or in the event of the transfer of any part of my zamindari by gift, sale or otherwise; I promise and agree to furnish the Collector with true and correct accounts of my entire zamindari or estate, and of the portion of it to be so separated, for a period not less than three years preceding such sale or transfer, in order that the due proportion of the public revenue may be fixed thereon, and that the assessment to be settled on the separated parts of my lands, may always bear the same proportion to the actual produce of the separated portion, as the total permanent jumma on my zamindari or estate bears to the actual produce of the whole zamindari. Thus the accounts to be furnished by me being correct, no partial assessment can happen; nor can any increase of the fixed jumma be ever made, under whatever changes or improvement my interests, or my pleasure may lead me to introduce into my zamindari or estate.
- 8. But although I am by the 7th article of my sannad empowered to transfer by sale, gift or otherwise, any part of my zamindari or estate, not repugnant to the regulations of Government; yet, I do hereby declare that it is not competent for me, and I accordingly bind myself not to form any part of my lands into a separate estate paying its jamma directly to Government, unless the public assessment on such separated estate shall amount to the annual sum of five hundred Star Pagodas (500), and upwards.
- 9. In order that I may at all times be enabled to comply with the condition of the 7th article of this my kabuliat, by which I am bound to furnish true and correct accounts of my zamindari or estate when required by the Collector, I promise to support the regular and established number of karnams in the several villages of my zamindari. The karnams are to be appointed from time to time by me, and are to obey all regular orders issued by my authority; but I engage that they shall not be removed from their offices, except by the sentence of a Court of Judicature. In the event of my having or any of my underfarmers, tenants, or ryots, having cause of complaint against the karnam of any village for a breach of duty; I am at liberty to institute at my own peril a suit in the adalat of the zila for the purpose of bringing such karnam to trial and punishment; but in the event of my dispossessing a karnam of his office, without such previous regular process, I consider myself liable to make such satisfaction for the injury as the adalat of the zila may decree. Where a karnam may be dismissed from his office by the sentence of a Court of Judicature, I will in the first instance, select a successor from the family of the last incumbent, provided any member of that family shall be capable of discharging the duty of karnam; but if no member of that family should be capable of discharging the duty, I am at liberty to exercise my discretion in the appointment of a proper person taking care to report to the Collector, the name of the person so appointed to succeed.
- 10. The Government having charged itself with the maintenance of the Police of the country, is to defray the entire expense of that establishment. I nevertheless engage to aid and assist its officers in apprehending and securing offenders of all descriptions and to enquire and give notice to magistrates of all robbers and disturbers of the public peace, who may be found or who may seek refuge in my zamindari.
- 11. I promise and agree to enter into engagements with my ryots either for a rent in money or in kind, and will within a reasonable time grant to each ryot a patta or cowle clearly defining the amount to be paid by him, and explaining every condition of the engagement: and I will grant or cause to be granted, regular receipts to the ryots for all discharges in money or in kind made by them to me. or for my account. If after the expiration of a reasonable period of time from the execution of this my kabuliat, I should neglect, or refuse to comply, with the demand of my underfarmers or ryots, for the pattas and receipts above mentioned; I shall consider myself liable to be sued in the adalat of the zila, and to be liable also to such damages as may be decreed by the adalat to the complainant.
- 12. Sensible of the benefits conferred on me by these institutions, and confident of enjoying the fruits of my industry, I engage and bind myself to be punctual in my engagements with Government; to conduct myself with good faith towards my ryots, whose prosperity is inseparably connected with my own; I promise to treat them with tenderness; to encourage them to improve and extend the cultivation of the land; and thus to lay the foundations of my own happiness, in the prosperity of my zamindari.
- 13. So long as I continue to perform the above stipulations, and discharge the duties of allegiance to the British Government its laws and regulations which I now solemnly engage to do; I consider myself authorized and empowered to hold in perpetuity for

myself, my heirs, successors and assigns at the permanent assessment herein named the zamindari of Cassimcottah—in testimony of all which I have hereunto affixed my seal and signature, in the presence of the undermentioned witnesses, this twenty-eighth day of December in the year 1803, corresponding with the Gentoo year, Rootheerouthgauree Pushea Soothau Pouvernamee Boothvaram.

(Signed)

(Sealed by sealing wax in Farshi letters.)

Witnesses-

(True copy)

(Signed) [Illegible],
Acting Deputy Collector.

### Kistbundi of the Cassimcottah Hoondah.

				Perpetuity 170m						
				Faell 1212.	Fasii 1218.	Fasii 1214.	Fasii 1215.	Fasti 1216.	Fasii 1217.	
				RS.	RS.	RS.	rs.	RS.	RS.	
lat kist, 15th October	- •			1,010	1,010	1,010	1,010	1,010	1,010	
2nd kist, 15th November			• •	• •			• •	• •	••,	
8rd kist, 15th December				2,000	2,000	2,000	2,000	2,000	2,000	
4th kist, 15th January			• •	4.		••			4.	
5th kist, 15th February				2,500	2,500	2,500	2,500	2,500	2,500	
6th kist, 15th March				3,0∪0	3,000	3,000	3,0 <b>00</b>	3,000	<b>3</b> ,000	
7th kist, 15th April				3,000	3,000	3,000	3,000	3,000	8,000	
8th kist, 15th May	- 4	••	• •	2,500	2,500	2,500	2,500	2,500	2,500	
	Tot	al	••	14,019	14,010	14,010	14,010	14,010	14,010	

Kabuliat or instrument of assent and agreement on the part of Meerjah Raja Narrain Guzzepetty Rauze Bahadar Munna Sultan Zamindar of Mellopauk; to the Sunnud-i-Milkeut Istimirar, or deed of permanent property granted to him by the Right Honourable the Governor in Council of Fort St. George, bearing date the twentieth day of May in the year of Christ 1803, or Rootheerouthgauree, Vishaugah Boulah Ammahvaushah Soocroovaurum.

I, Meerjah Rajah Narrain Guzzepetty Rauze Bahadur Munna Sultan, Zamindar of Melloopauk, being fully impressed with the beneficient intentions of the Honourable Company, as distinctly enumerated in the Sunnud-i-Milkeut Istimirar or deed of permanent property conferred upon me by the Right Honourable the Governor in Council of Fort St. George; and being duly sensible of the important advantages which, under the blessing of God, may result to myself and the people of my zamindari from the arrangements established for the Administration of Justice, and of the public revenue on permanent foundations, do by this my kabuliat or instrument of assent and agreement covenant and agree as follows, viz.

Particulars—List of the villages of the Hoondah as follows:—

- Casba Melloopauk.
   Jugganauthpoorum.
   Gunnapurtey.
   Choochey Condah.
   Somayarum.
- (5) Somavarum.(6) Jumpahmootah.(7) Yanogatoney.

- (8) Gobboor.
- (9) Chintalapaulem.
- (10) Juttapooreddytoney.
- (11) Nursingoapilley.
- (12) Ancharlah Aggraharam.
- (13) Cherlopaulum.
- 2. Whereas the assessment of my zamindari or estate has been fixed at the annual sum of Arcot Rs. 19,500 (nineteen thousand and five hundred) or Star Pagodas 5,571:18 (five thousand five hundred and seventy-one and eighteen fanams) which said sum of Arcot Rs. 19,500 (nineteen thousand and five hundred) or Star Pagodas 5,571:18 (five thousand five hundred and seventy-one and eighteen fanams) shall be fixed; and is hereby accordingly acknowledged by me to be the permanent annual land-tax of my zamindari or estate payable in the current coin of the province in fixed monthly instalments, agreeably to the separate kistbandi hereunto annexed and signed by me.
- 3 This permanent assessment of the land-tax on my zamindari or estate, I consider to be exclusive of the revenue derived from the manufacture and sale of salt; and salt-petre; exclusive of the sayer or duties of every description whether by sea or land, the entire administration of which the Government reserves to itself; exclusive of the abkari or tax on the sale of spirituous liquors, and intoxicating drugs; exclusive of the excise

which is, or may be, levied on commodities or articles of consumption; exclusive of all taxes personal or professional, as well as of those from markets, fairs and bazaars; exclusive lakheraj lands (lands exempt from the payment of public revenue), and of all other alienated lands paying a small quit-rent (which quit-rent unchangeable by me is included in the assets of my zamindari or estate); and of all lands and roosooms or fees heretofore appropriated to the support of Police establishments. I consider also that Government reserves to itself the entire exercise of its discretion in continuing or abolishing, temporarily or permanently, the articles of revenue included, according to the custom and practice of the country, under the several heads above enumerated.

- 4. I undertake regularly to pay in all seasons, the amount of the permanent assessment above fixed and acknowledged by me. The remissions which have occasionally been granted, according to the custom of the country, on account of drought, inundation, or other calamity of the season, shall now cease and never shall be revived by me; and if (which God forbid) I should fail to discharge my engagements, my zamindari or estate, and my personal property, shall be answerable for the consequence of such failure.
- 5. In this event I understand that, my personal property will be liable to attachment in the first instance, and that my lands will ultimately be liable to be sold and transferred from me for ever, for the payment of the public revenue.
- 6. I am at free liberty to transfer, without the previous consent of Government or of any other authority to whomsoever I may think proper, by sale, gift or otherwise, my proprietary right in the whole, or in any part of my zamindari or estate; and such transfers of my land are to be valid, and recognized by the courts and officers of Government, provided they shall not be repugnant to the Muhammadan, or to the Hindu laws, or to the regulations of the British Government. But unless such sale, gift or transfer, shall have been regularly registered at the office of the Collector, and unless the public assessment shall have been previously determined, and fixed on such separated portions of my estate by the Collector, I hereby consent and agree that, such sale, gift or transfer, shall be of no legal force or effect; nor is such transaction to exonerate me from the payment of any part of the public land-tax assessed on my entire zamindari previously to such transfer; but that my whole zamindari is to continue answerable for the total land-tax, in the same manner as if no such transaction had occurred.
- 7. In the event of the sale of any part of my zamindari or estate for the liquidation of arrears of the assessment or in satisfaction of the decree of a Court of Judicature, or in the event of the transfer of any part of my zamindari by gift, sale or otherwise; I promise and agree to furnish the Collector with true and correct accounts of my entire zamindari or estate, and of the portion of it to be so separated, for a period not less than three years preceding such sale or transfer, in order that the due proportion of the public revenue may be fixed thereon, and that the assessment to be settled on the separated parts of my lands, may always bear the same proportion to the actual produce of the separated portion, as the total permanent jamma on my zamindari or estate bears to the actual produce of the whole zamindari. Thus the accounts to be furnished by me being correct, no partial assessment can happen; nor can any increase of the fixed jamma be ever made under whatever changes or improvement my interests or my pleasure may lead me to introduce into my zamindari or estate.
- 8. But although I am by the 7th article of my sannad empowered to transfer by sale, gift or otherwise, any part of my zamindari or estate, not repugnant to the regulations of Government; yet, I do hereby declare that it is not competent for me, and I accordingly bind myself not to form any part of my lands into a separate estate paying its jamma directly to Government, unless the public assessment on such separated estate shall amount to the annual sum of five hundred Star Pagodas (500) and upwards.
- 9. In order that I may at all times be enable to comply with the condition of the 7th article of this my kabuliat, by which I am bound to furnish true and correct accounts of my zamindari or estate when required by the Collector, I promise to support the regular and established number of karnams in the several villages of my zamindari. The karnams are to be appointed from time to time by me, and are to obey all regular orders issued by my authority; but I engage that they shall not be removed from their offices, except by the sentence of a Court of Judicature. In the event of my having or any of my underfarmers, tenants or ryots, having cause of complaint against the karnam of any village for a breach of duty; I am at liberty to institute at my own peril a suit in the adalat of the zila for the purpose of bringing such karnam to trial and punishment; but in the event of my dispossessing a karnam of his office, without such previous regular process, I consider myself liable to make such satisfaction for the injury as the adalat of the zila may decree. Where a karnam may be dismissed from his office by the sentence of a Court of Judicature, I will, in the first instance, select a successor from the family of the last incumbent, provided any member of that family shall be capable of discharging the duty of karnam; but if no member of that family should be capable of discharging the duty, I am at liberty to exercise my discretion in the appointment of a proper person, taking care to report to the Collector, the name of the person so appointed to succeed.

- 10. The Government having charged itself with the maintenance of the Police of the country, is to defray the entire expense of that establishment. I nevertheless engage to aid and assist its officers in apprehending and securing offenders of all descriptions, and to enquire and give notice to magistrates of all robbers and disturbers of the public peace, who may be found or who may seek refuge in my zamindari.
- 11. I promise and agree to enter into engagements with my ryots either for a rent in money or in kind, and will within a reasonable time grant to each ryot a patta or cowle clearly defining the amount to be paid by him, and explaining every condition of the engagement: and I will grant or cause to be granted, regular receipts to the ryots for all discharges in money or in kind made by them to me, or for my account. If after the expiration of a reasonable period of time from the execution of this my kabuliat, I should neglect or refuse to comply, with the demand of my underfarmers or ryots, for the pattas and receipts, above mentioned; I shall consider myself liable to be sued in the adalat of the zila, and to be liable also to such damages as may be decreed by the adalat to the complainant.
- 12. Sensible of the benefits conferred on me by these institutions, and confident of enjoying the fruits of my industry, I engage and bind myself to be punctual in my engagements with Government; to conduct myself with good faith towards my ryots, whose prosperity is inseparably connected with my own; I promise to treat them with tenderness; to encourage them to improve and extend the cultivation of the land and thus to lay the foundations of my own happiness, in the prosperity of my zamindari.
- 13. So long as I continue to perform the above stipulations, and discharge the duties of allegiance to the British Government, its laws, and regulations, which I now solemnly engage to do. I consider myself authorized and empowered to hold in perpetuity for myself, my heirs, successors and assigns at the permanent assessment herein, named the zamindar of Melloopauk—in testimoney of all which I have hereunto affixed my seal and signature in the presence of the undermentioned witnesses, this twenty-eighth day of December in the year 1803. Corresponding with the Gentoo year Rootheerouthgauree Pushseau Soothau Pauvernomee Boothavarum.

#### Kistbandi of the Mellopauk Hoondah.

						Propetu	tey from.		
				Faeli 1212.	Fasii 1213.	<b>Basli 1214.</b>	Fasii 1215.	Pasli 1219.	Faeli 1217
				RO.	RS.	RS.	RS.	RS.	RS.
		• •		1,500	1,500	1,500	1,500	1,500	1.500
	• •			2,000	2,000	2,000	2,000	2,000	2.000
				3,000	3,000	3,000	3,000	3,000	3,000
				<b>4</b> ,000	4,000	4,000	4,000	4,000	4,000
				5,000	5,000	5,000	5,000	5,000	5,000
• •	• •	• •	• •	4,000	4,000	4,000	4,000	4,000	4,000
		Total	••	19,500	19.500	19,500	19,500	19,500	19,500
	• •				R8	R8. R8.  1,500 1,500 2,000 2,000 3,000 3,000 4,000 4,000 5,000 5,000 4,000 4,000	Fauli 1212. Fasii 1213. Fasii 1214.  R8. R8. R8.  1,500 1,500 1,500 1,500 2,000 2,000 2,000 3,000 3,000 3,000 4,000 4,000 4,000 5,000 5,000 5,000 4,000 4,000 4,000	R8. R8. R8. R8. R8.	Faeli 1212. Faeli 1213. Faeli 1214. Faeli 1215. Faeli 1219.  R8. R8. R8. R8. R8.  1,500 1,500 1,500 1,500 1,500 1,500 2,000 2,000 2,000 2,000 2,000 2,000 3,000 3,000 3,000 3,000 3,000 3,000 4,000 4,000 4,000 4,000 4,000 4,000 5,000 5,000 5,000 5,000 5,000 5,000 4,000 4,000 4,000 4,000 4,000

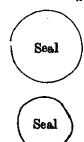


ထားကည် ဧဝန် ဆာစာ စာ။ ဂွာဆီရှ 'ဂုံဂါဝဝ စာ။' နာဝ စီ[†]ဂုံး —

BA 6  30	
ಯಿಕ ೬೪೮೪೪೦ ೧೭೦೪೭ ಕ <b>ಕ್ಕಾ</b>	5
səliz 400x	
Olise33	•
	ァ 용마 ၣႜႜႜႜၯႜႜႜၯႜႜႜၯ XSOINO ႜႜႜႜႜ႘ၹႜၯႜၯၣၭၣၯ႞ၣ႞႞ႜၮႜႜၭႜၑဿႜ႙ၣၯၟၟ ၜၭၣ႓႞ၣ႞႞၀ႍႍႍႍၟႜ
,	رقبية <u>هـ ۱۱۱ با ۱۱۵ م. ۱۱۵ م. ۱۱۸ م. ۱۱۸ م. ۱۱۸ م. ۱۱۸ م. ۱۱۸ م. ۱۱۸ م.</u>
9	×000Solol≤
72	ముక్ _{రా} ్భతుల <b>బా</b> ॥
COXFEE 8-1	
భాస్తుాలు ————	
ഠ്വ്വറ×്യാ	Us o
P47	
0    —   0soo∩ €305	)  이   ㅊ×దు
	—   xమ్ముఖ జూశుణ x ပossပ႙   ပ   ≦
<del></del>	х 1కి రు 35 లు చౌగ
Ooose	Oj
لاعواااحااا لعمي	
വുവിവുന	
·	Usioillo

విశాఖకట్నం జిల్లా డిప్యుటి కౌరెక్టరుజారి ఆఫీసు 1864 సంగ జూరై 16 వ లేది తనిఖి అందుకూరి నర్సయ్య ఆగ్రామండరు ఆసి పున్నది.

జయంతి కౌంకటనర్నయ్య రిజిజ్జరు వాలంటరు ఆని త్రన్నది.



భడిత్తు కృష్ణయ్యాకు..... గరాజరే దాసం॥ జూలై గాజ వారేది. కాదంబరి రామస్వామి వెండరు ఆని భన్నది.....

ಹುಕುರ್ಕು ಕುಂಡಾ ಜಂಪ ಮುಠಾ ಕಾ॥ ಸ್ಟ್ರ ೧೧೯೯ ವ ಭನಶಿ ಸಾಮ್ಯ ಸಂಪತ್ಸರಂ ಕಾ॥ ಖಾಂಟ್ ಗಟ್ಟಾಕು ಕಶ್ಸಿಕು ನಕಲುಸ್ಥಿ ಇಕಳಿಂಗಳು ವಸಯುರಾ ಮ್ರೀಪಯಿಕುಸುವಿ ಕರವುನ ಯಾ ಸ್ಟಾಂವು ದಾಖಲು ಕೌಯಡಮಯನದಿ..... 1864 ವ ಸಂಖ ಜಾ  $\overline{g}$  16 ವ ಕೆದಿ.

కుక్క నిల్లి బుచ్చి రావయ్య, గుమస్తా ఆని వున్నది.



```
భాంభోగట్టా ము। జంక ముతా కు॥ ఆన్కాపిల్లి ఖమాబుజని తెపాని రేవుండనిల్లి నరిశింకాబ్వలు కులకరణి కూ॥
స్త్ర ဂ೧೯% a ఫస్టరీ విశ్వావను సం॥
     ೨३೧೨ЩO хкы ಆಸರ శిస్తు ভা॥——
     ౧౬౨౯౹౹౩ మల్వతీ---
     %3∩|||○ வீல ஸ்ஜு சுள்—
     ೧೨೪೦ ಮಟ್ಟು ಘಾಸಂ ಠಾ॥
     ဂဗျဝ ညာန်ပခဲ့---
          ဖြစ်ဆည္က လာဖန္တီလာ ဂနီ ဇာဘာလာ မ်ားသွာန—
          ာ ဒီစီစာ လာရွာ ခနီ—
          റക്കുട്ട് ട്രാംഗോ റട്
          3|| ranger on 3 g
          Ugll
     ೧೨೪೦ ಮವಿಶಿ ಸಂ ತ್ಉ ಡುಪಿ ಗುತ್ತ.....
     OS2 ఫాజలు వాసూలు----
     ౬౩౬౹౹ౖ౽_ మాన్యాల వీస్త బక్లు ___
     *AOKEI当 *XW---
     এনের্বারি।। মহা এক্তিরার দ্বার্ক্তির প্রক্রিক বিশ্বর ক্রান্ত্র ক্রান্ত্র ক্রান্ত্র ক্রান্ত্র ক্রান্ত্র ক্রান্ত্র
                  Ololo@301K
             ౡకతతిమా్త—
                   OSOSဗျူટ ခဲ့ာဗေ xမ္ဘာ___
                  SES=050|12
                మినహా ఆదై తరుగులు చిల్లర హినేబులు భర్త ఖర్చులు వగైరా
                  38EIII-9113
                ಸಾಕಿ ಕಠಿಮ್ಡ್ ಅಯಿನ-
                  § €ile8E∪8∃s
                ముక్రా (పతులకా॥
     Sae All ट्रा
     റഠുദ്യ——|| മൂറ്റ്ര ചെ
     ೧೯೦SO ನಾಲುಗು ಜನ್ತು ಪ್ ಕೆ.—
     O2073Ks
     వాసూలు---
     光୬೯೬ አአል
     2183ES
     والادو
     080-3%s
     ఖర్చు-
     அ0Eப | 2_ Xஜு பீத முல்ல—
             عادلالك
     అంగ్రిడ్ సాదరువారు ఖర్చులు—
     OZOJKS
```

విశాఖనట్నం కిల్లా డి ఫ్యూటి కెలెక్ట్రువారి ఆఫీసు 1864 వసంగ జూలై 16 వ లేది తనిఖి అందుకూరి నర్నయ్య ఆగ అండరు అనిఖన్నది.

జయంతి వెంకటనర్పయ్య, రిజిస్టరు తాలంటరు ఆనివున్నది.

ఖడత్తు కృష్ణయ్యక్తు----





1864 ස න න ව 16 ස වීඩ.

కాడ**ు** రామస్వామి వెండరు ఆవి ఖన్నది.

సుభువాక కాబండా తా $\parallel$  జంప ములా స్నై 1185 వ ఫసరీ విశ్వావాసు సంవత్సరం తా $\parallel$  భాం భోగట్టాకు 1185 వ ఫసరీ విశ్వావాసు సంవత్సరం తా $\parallel$  భాం భోగట్టాకు 1185 వ ఫసరీ విశావాసు సంవత్సరం తా $\parallel$  భాం భోగట్టాకు 1185 వ ఫసరీ విశావాసు సంవత్సరం తా $\parallel$  భాం భోగట్టాకు

మక్కవిల్లి బుచ్చి రామయ్య, గుమాస్తా ఆని వున్నది.

Jaggampeta estate.

Statement I showing the average prices of rice, cholam and ragi in seers of 80 tolas per rupee in the Peddapur taluk.

Serial num- ber.	Year.		Rice.	Cholam.	Ragi.	Serial num- ber.	Year,		Rice.	Cholam	Ragi.
			ACS.	ACS.	AOS.				AOS.	ACS.	ACS.
1	187475		19-6	38.4	39:5	1 1	1898-99		13.2	20.2	25.4
2	1875-76	• •	21-3	39.8	41.2	2	1899-1900	••	11.2	17·0	18.9
3	1876-77	• •	13-4	23.2	21.9	3	1900-01		9.7	17·1	19.6
4	1877-78		8.2	12.2	13.4	4	1901-02		11-2	21.4	23.4
5	1878-79		9.7	16-5	17.2	5	190203		12.4	28.4	29.7
6	187980		16-9	25.7	30.0	6	1903-04		13.2	29.8	35.4
7	1880-81	• •	17-9	32-1	37.9	7	1904-05		11.8	21.6	24.2
8	1881-82		17-5	33-3	35-8	8	190506		9.9	16.9	17.9
9	1882-83		16-9	31.5	31.9	9	1906-07		8.3	15.6	17-1
10	1883-84		15-4	30-7	33-1	10	1907-08	• •	8.1	13.6	14.0
11	1884-85		15-6	30.7	35.9	11	1908-09		7.6	11.5	13.7
12	1885-86		14-5	27-2	31.5	12	1909-10		9.9	15-4	17.8
13	1886-87		14-4	30-7	33.1	13	1910-11		10.4	17.0	21.3
14	188788		14.8	26.0	29.4	14	1911-12		7.3	13.3	15-0
15	1888-89		14.7	25.2	26-2	15	1912-13		7.0	12.5	14.3
16	188990	• •	15-6	26.0	30-4	16	191314		8.7	16.2	16-4
17	189091		15-9	27.6	30.3	17	1914-15	• •	8.3	17-6	15.7
18	1891-92		11.3	18-8	21.1	18	1915-16		8.8	14.8	15· <del>9</del>
19	1892 – 93		12-1	20.0	25.6	19	1916-17		9.9	15.8	17.2
20	1893-94		12-7	22.5	30.9	20	<b>1917</b> –18		9.10	12.5	15.40
21	189495		14-4	23.8	32.8	21	1918–19	• •	7.50	8.5	10.30
22	1895-96		15-2	28.1	36.0	22	1919-20		5.80	6.6	7.50
23	1896-97	• •	10-8	16-6	18-1	23	192021		5.70	9-0	8.70
24	189798		9-6	14.0	16.9	ŀ					

Statement II showing the comparative rates of assessment in the wet villages of the estates and of similar Government villages adjoining it.

కర్స్ సెంబం	ౖ గామం పేరు.	ಹಜ್ಞಾಯಿಂಳು ಕಲ್ಲಂ ಕರಿಮಿಡಿ.	శల్లవు శిస్తు.	య 1 కి భామాపా శిస్తు.	ఈజ్ఞాయింపు మొరక చరి మిలి.	ెమరక్ శ <u>ిస్తు</u> .	య 1 కి జామాపా శిస్త్రు.	రిభూస్కు_లు.
(1)	(2)	(3)	(4)	(5)	(6)	(7)	(8)	(9)
		۶.	రా. ఆ. 3.	రూ. అ. పై.	۵.	రూ <b>. ఆ. <u>పై</u>.</b>	రూ. ఆ. పై.	!
1	శాౖటాభ్రలపల్లి	786.64	12,475 11 10	15 14 0	739.39	1,645 0 1	2 3 6	
2	బూర్గు ఫూడి	. 559.93	10,146 18 1	18 1 10	280.00	1,525 i5 6	5 7 2	
3	್ಷಿಪಾರುವಾರಂ	. 116-00	2,098 3 6	18 0 8	70.00	280 18 0	4 0 0	
4	್ನೆಕ	. 487.00	9,677 5 10	•••	340.00	58 4 0	100	యా ౖానమం తెలూకు మెరక శల్లం భూముల శిస్తు కలశిళుక్కడి.
5	్రక్షికరం	. 193.00	4,715 4 0	24 6 11	396.50	1,960 10 0	4 15 8	

గవర్నమెంటు గామముజు, కట్టమారు, కాండ్రోట, కాగ్గన్న తిమ్మాపుకం. పల్లం భూములు య 18 రూ 8-4-0 లు మొదలు రూ 18-8-0 లు వరకు పుశ్వవి.

Statement IV showing the comparative rates of assessment in the dry villages of the Estates and of similar Government villages adjoining them.

nder Bonds.	్రామం పేరు.		డేజొ _{న్} యింపు కల్లం కరిమితి.	కల్లపు శిస్తు.	ಯ 1 ಕೆ ಬಾ <b>ಮಾನಾ ಕಿ</b> ಸ್ತು.	ఉజ్జాయిం <b>పు</b> హెరక పరిమితి.	మొరక శ <u>ిస్త</u> ు.	య 1 కి బామాపు శిస్తు.	ిమార్కులు. ఆ
(1)	(2)		(3)	(4)	(5)	(6)	(7)	(8)	(9)
			۵.	రూ. ఆ. పై.	రూ. ఆ. పై.	۵.	യം. `ఆ́. ഉ.	రూ. ఆ. పై.	à.′
1	<del>ංසරු</del> යී .		292.00	2,460 10 1	8 6 9	1,000.00	5,285 6 4	5 4 7	్ మా ామముకు మెరక, పల్లం కలసిన స్వ
2	మార్ల సాల		185.00	1,788 10 4	9 10 8	700.00	4,103 14 6	5 10 11	d N
3	మన్యంబారిపా లెం		195.00	1,801 9 4	9 3 10	400.00	2,144 0 2	5 5 9	H(
4	~ · · · · · · · · ·		105.00	1,058 0 10	10 1 8	350.00	1,438 5 8	4 1 9	)L
5	<b>ొండ</b> బాక్లములా .	••	95.24	248 5 5	2 9 10	545.71	754 10 6	1 6 2	DE
6	ಲ್ಲು ರಿವೇಕ್ .		500.00		•••	857-00	•••	• • •	ియా గామముకు మెరక, పల్లం కలసిన ర్వ
7	సేయువరం .		40.00	270 2 3	6 12 0	752.00	3,956 2 2	5 4 2	-4 × 0 100 15 0
8	మామిడాడ .		260.00	• • •	•••	570.61		•••	† యా గ్రామముకు మెరక, కల్లం కలసిన ఏ
9	కాం ₍ చేగులు .		217.00	2,785 4 4	12 13 4	581.00	1,326 4 6	2 4 6	
10	సీతం పేట .	• •	288.00	2,878 1 1	9 15 11	157.77	250 0 0	1 9 4	శాస్త్రు రూ 4,386-9-5 లు. ఇ కో ఫోయా గామముకు మొరక, మల్లం కలస్మిన శాస్త్రు రూ 1,009-14-4 లు. ఇ
11	గౌల్లుగుంట .		175.00			875.00			‡ యా గామముతు మొరక, కల్లం కలసిన
12			98.00	652 8 5	6 10 6	- 552.00	1,016 0 3	1 13 6	ిస్తు రూ 1,009-14-4 బ.
18	గుర్పాతం .		75.00	331 7 3	4 6 9	514.00	1,071 0 8	2 1 4	<u> </u>
14	రామవరం ,		396.75	4,629 11 5	11 10 7	1,380.50	3,611 4 11	2 9 10	
15	తాళ్ళూరు .		889 50			293.00	,		) இ வுரு மேல் நாக்கையை கொர்க்கி விரும் இ
16	n v.L		100.00			220.40			X 3 x 8 x x 4 71 0 10 0
17	ఈ స్పల <del>పాలెం</del> .		236.56	8,058 8 9	12 15 4	1,950.65	2,406 11 3	1 3 9	or.
18			135.40	1,290 2 3	9 8 11	200.44	689 10 9	3 3 1	
19	తిరుపతిరాజుపోట .		25.00	177 0 0	8 0 9	405.06	854 8 5	2 1 9	
20	<b>జగ్గ</b> ావే <b>ట</b> .		315.00	•••		1,540.52			f యా ₍ గామముకు మొరక, పల్లం కలసిన
21						396-00	875 3 0	2 8 4	శిస్తు రూ 3,884_3_11 లు.
22			172.50	2,008 15 9	11 10 2	1,076.50	1,851 10 11	1 9 0	
28	ಕಿಶ್ಕಾಸಗರಂ .	••	260.00	1,043 6 8	4 0 2	491.00	300 0 0	1 0 0	ි. ශූ.

గవర్న మెంటు గామములు, 1 ఏలేశ్వరం, 2 మాల్లేషల్లి, 8 నేరేంద్ర పట్నం. పల్లం భూముల శిస్తు రామ 1 కి రూ 2-4-0 లు మొదలు రూ 7-12-0 లు వర్కు... మొరక భూముల శాస్త్రు రామ 1 కి రూ. 0-8-0 మొదలు రూ 2-8-0 లు వరకు.

ైటుకొంటు  $\nabla$ . ఇగ్గం పేట డెంస్ట్రేట్స్లు ములాకా ౖగామముల తాలూకు విర్ణయకరచిన జిరాయితీ భూముల శిస్తు శిలియ చేయు స్టేటుకొంటు.

	•	. 9							•	- <b>u</b> .	,
	•		ప్రావేజులలోని				l gcx	i ays-	మికి	ء مده	
<u>పట్టా</u>	్రకీయ భూమి	200	8,0.	•			ເຮືອ	70	బనా	డి <b>స్ప</b> జ్	
సెంబరు.	ేపేరు.		<b>^</b>	<b>ို့ထား</b> ဝ ဒ	ga= 50	٥.	- 38	్ల వల్గి	<b>ఏ</b> న	<b>సె</b> ంఖరు	ి <b>మార్కు</b>
		ಮುರಕ್ಕ	శుల్లం.	•			•	^{గా} • ను.	`	<b>≈0</b> 1100.	
(1)	<b>/9</b> s	<b>/9</b> \		/ =				_		/ <del>~</del> \	4.5
(1)	<b>(2)</b>	(3)	(4)	(8				(6)		(7)	(8)
			۵.	More.	⊌.	≥.	యా.	₩.	<b>a</b> .		
_				కోనేడ ౖనాక	<b>6</b> 0 c	ాలూ	కు.				
7	పాలెప్ప చేను.	•••	<b>3.</b> 00 \	5,500	0	0	277	15	1.0	121/36	, Bosso
129	å 15°6.		11.00	-,0	v	•			- 0	,	ုဒီတာဝ.
దర్శిలా యి	<b>క</b> ి నెలవీసం చంపు.		1.50							•••	• • •
నాం ⁸ ్వ											
ണമാണ	కాపన్న	•••	4.18							• • •	
9663	మాన్యం ప <mark>ం</mark> ఫ.										
	· ·										
17/ఎ	సన్నవరి దొడ్డి కం	••	1.50	225	0	0	1				
,	ఫు బాటా.						33	9	0	169/86	మరక, శుల్లం
	డిటా.	•••	0.50	100	0	0	1			,	పూరా.
15/ఎ-	సన్నవరి దొడ్డి పం		2.00	500	0	0	50	6	3	20/37	్రియం.
13	<b>ာ</b> ဆ					•					Ç-satısı.
12	<b>చణగు దొడ్డి.</b>		10.00	10,000	0	0	186	7	9	15/38	the die
	a.	• • • •						•	•	10/30	కట్టా పూ: యం.
	-		33.68	16,325	0	0	48477	~~	1 A	రూ 495 లు వర	
				10,020	•	٧	٠٨٠	٠		m. 455 m 20	യ ജനത.
			امهر	မာာနာမဆ်စ္က (7	గామం	ਲਾ	లూరు.				
26	పెద్ద చేను కుంపు.	• - •	6.00 <u>)</u> ´		0	0	188	19	۵	1 // /9 9	<b>8</b>
	బీడు	10.00	}	4,900		v	100	14	9	10/28	(ಕಯಂ.
8		15.00		1,500	0	0	12	. 8	0	11/28	డిటా.
23	్లక్ష్మీ కోపి దొడ్డి కుం		9.00 J								
	దకం పంపు.		Ţ	1,000	0	0	116	8	0	9/28	డ్టు•్.
	మొగక రేవళు స	27.00		•						,	
	హా.										
12	ముద్దుల దొడ్డి వాసా		0.50	250	0	0	15	7	2	8/28	åes.
	బ కంపు.									-/	
24	మేట్ల కాసాలు కం		1.00	500	0	0	24	12	0	7/28	డిటా.
	<b>ॐ</b> .		7 00	•	•	•			_	. [-0	
8	తుమ్మ దొడ్డి <b>కం</b> పు.		12.00	4,000	0	0	209	0	0	6/28	డిటో.
20	వోది కంపు		5.1	2,460	Ö	0	48	0	0	5/28	డిట <b>ి</b> .
	<b>ె.ద</b> చేను సంపు		0.65	200	0	0	17	5	5	190/36	డట <b>ి.</b> డట <b>ి.</b>
19/ఎ	బాటా.	• •	0.00	200	v	v		•	e e	100/00	~ຍ ·,
9.0	۵-30۰.		1.00	600	0	0	19	5	Δ	110/27	2 Lord
20	• • •	• • •	1.00	300			12 3	11	0	110/37	åere.
58	*** * ***				0	0				14/38	Gest.
15/2	మద్దుల దొడ్డి	• • •	2.00	430	0	U		15	11	16/32	డిటా.
6 <b>/</b> Đ	క న్నయ్య పంపు.	40.00	8.00				154	5	3	<b>ප</b> රි 22/37	• • •
	ముంగలఖంద దేవరి.	12.68	10.00	0.000	_	^	13	8	0		
	బంశముక్క దో		12.66	9,000	0	0 <	119	3	1		
	నెల వసాలు						]	_	_		_
_	పాట్లు దేవడి	8.00	ال				8	8	4	#coor (	ಯಾಳುಾಲು ಆಕ
<b>⇒</b> 6/ವಿ-1	కన్నయ్య సంపు.	• • •	8.00				154	5	8	చూడగా పెంరక	
-	బంచేముక్క పం	• • •	11.66	***			119	1	1	లున్నూ, కల్లం,	య 1 కి రూ
	<b>\$.</b>									නන්නු දුරිරණය	ಆಯಿನದಿ.

## స్టేటూ పెంటు V— $\overline{q}$ వ.ము

జగ్గం పేట యెస్ట్రేట్స్లు యిలాకా గామముల తాలూకు వి_{డ్}కయపరచిన ఉరాయితీ భూముల శిస్తు తెలియచేయు స్టేటు మెంటు— శేవము. కాటాభలపల్లి గ్రామం— శేవము

ින න ාසුරා.	్రకీయ భూమి చేరు.		ేవేజులలోని 2.6. మం. మల్లం.	ု ရီထားဝ ဒ	သာ_နှဴ	)a			ునా	డిస్పోజలు సెంబరు, సంవత్సరం.	రిమార్కు_లు.
(1)	(2)	(3)	(4)		)			(6)		(7)	(8)
		۵.	<b>.</b>	రూ•	₩.	<u>.</u>		ψ.	_		
	పాట్టుదేవడి	5.00		• • •					0		
	బంక≣ముకౣ దో ⊼లవనాలచే వడి.	12.36					12	9	6		
	ెపెంక్రి వనాలు దే వడి.	4.00		•••			4.	10	6		
*			\$72.	ర్లు ఫూడ్ ౖగా	మం క	ెలూ	కు.				
7	చుాలబాడ్వ		2.50	1,000	0	0	62	8	0	å 6/32 <b>9</b> 5	్రకియం.
3/2	ິ	6.00	6-00		0	0		15		a 23/37	
3 g ₄ /8	လာမီနီ ဆစည်ဆုံး	. 0.50		45	0	0	2	4	0	a 29/37	*
,	ోనేరేడు <b>కొడ్డి</b> కుం పు.		2-00	700		0		8		a 98/37	్రకియం. 😻
3 ఎ/1	<b>మ</b> ర్జ్లు		1.20	400	0	0	17	12	0	a 150/37	å&5°*.₩
•			బార్లుపూడి అ	ఆండు పాలెం	్గావ	యుల	తాలూ:	<b>≶</b> ú•		•	
i/Đ	పాణింగ పల్లి వారి పం పు	•••	3.00	600	0	0	59	12	0	148/36	్ కియం.
'/ <del>\$</del>	కురిమిడి భంపు.		3.38	600	. 0	0	58	0	0	149/36	۵6°°.
•		+ ప్లుం,	య 1 కిరూ	400 లను	<b>گ</b> ر، ۽	పురక	oos l	కి సా	90	•	

## జగ్గంపేట గామం తాలూకు.

హె బరు.	్కియ భూమి వేరు.	కీయ దై స మేరక.	స్తావేజులోని కైతి. నాలాలు పల్లం	ැදීරණ ව	ఋత్త	o <b>.</b>	ૼૼૼૼૼૼૼૼૼૼૼૼૼૼૼ	భూం సాలు వలసి; స్తు.	১ল	ī	<del>ల్</del> పేజలు కెంబరు ం॥రం.	రిమా క్క్లులు,
1)	(2)	?. (3)	(4) 2.	రూ.	( ⁵ ) ಆ.	₹.		(6) ಆ.	<b>.</b>		(7)	(8)
0	శామాయ వెర్వు కంపు. మెగక	6.00	20.00	2,900	<b>0</b>	<b>`</b> 0	48	8	ີ0	<b>a</b> 8	322/33	కట్టా మొత్తం రూ 101 లు జాయిం టుగా చేర్చినారు. దీసికి రూ 50 లు దస్తావేజులా: త్ర నృది.
4	ನೆರಕ್ಷ ತುಲಕ	16.00		1,900	0	0	9	6	0	<b>8</b> 5	71/33	్యాం. 
4/0	<b>س</b>	17.00		2,100	Ō	Õ	30	Ō			70/33	_
5-1	• • •		0.50	187	8	0	5	Ō	٥٦		-/	•••
5-2			0.70	262	8	0	7	0	- t	9₽	88/36	ုနီတာ်ဝ
5-8	•••		0.50	187	8	0	5	0	0		1	(
10	. OPART TV1'	7							•			

			- <u>-</u>	dur tockus V	/¥	<b>15.5</b> 00						
జగ్గం పేట	ಯಸ್ಥೆಟ್ನು ಯಾಲಾಕಾ	్గాపుము	లాలూకు ఏ	, 1 ಕಯಪರ ವಿನ	ਛਿਹਾ	တာစီ	భూతంత	9.1 <u>5</u>	ร์ ซู	D Signal Signal Signal Signal Signal Signal Signal Signal Signal Signal Signal Signal Signal Signal Signal Signal Signal Signal Signal Signal Signal Signal Signal Signal Signal Signal Signal Signal Signal Signal Signal Signal Signal Signal Signal Signal Signal Signal Signal Signal Signal Signal Signal Signal Signal Signal Signal Signal Signal Signal Signal Signal Signal Signal Signal Signal Signal Signal Signal Signal Signal Signal Signal Signal Signal Signal Signal Signal Signal Signal Signal Signal Signal Signal Signal Signal Signal Signal Signal Signal Signal Signal Signal Signal Signal Signal Signal Signal Signal Signal Signal Signal Signal Signal Signal Signal Signal Signal Signal Signal Signal Signal Signal Signal Signal Signal Signal Signal Signal Signal Signal Signal Signal Signal Signal Signal Signal Signal Signal Signal Signal Signal Signal Signal Signal Signal Signal Signal Signal Signal Signal Signal Signal Signal Signal Signal Signal Signal Signal Signal Signal Signal Signal Signal Signal Signal Signal Signal Signal Signal Signal Signal Signal Signal Signal Signal Signal Signal Signal Signal Signal Signal Signal Signal Signal Signal Signal Signal Signal Signal Signal Signal Signal Signal Signal Signal Signal Signal Signal Signal Signal Signal Signal Signal Signal Signal Signal Signal Signal Signal Signal Signal Signal Signal Signal Signal Signal Signal Signal Signal Signal Signal Signal Signal Signal Signal Signal Signal Signal Signal Signal Signal Signal Signal Signal Signal Signal Signal Signal Signal Signal Signal Signal Signal Signal Signal Signal Signal Signal Signal Signal Signal Signal Signal Signal Signal Signal Signal Signal Signal Signal Signal Signal Signal Signal Signal Signal Signal Signal Signal Signal Signal Signal Signal Signal Signal Signal Signal Signal Signal Signal Signal Signal Signal Signal Signal Signal Signal Signal Signal Signal Signal Signal Signal Signal Signal Signal Signal Signal Signal Signal Signal Signal Signal Signal Signal Signal Signal Signal Signal Signal Signal	ರೆಯ ಸ್ಟ್ರೆಖಾ	6.25 Tax
**		-	స్తా వేజుల								<b></b>	
κίδτο	్రకీయ భూమి	ల⊸¢న					ုနီတ	<b>ф 4</b> У-	ನಿಕಿ		డిస్పోజర్	
పట్టా ఇెంబరు.	ౌకరు.		<u> </u>	ု ^{ရှိ} ထားဝ	<u>ము త</u>	0.	క్రత	ಸ್ಅು	<b>ت</b>		నెంబరు,	<b>ిమార్కు</b>
,,,,,,,,,,,,,,,,,,,,,,,,,,,,,,,,,,,,,,,	<b>.</b>	మురక.	పల్లం.				-నిల్ల వర	ಲನಿನ 1	<b>మ</b> .	ì	సంవత్సరం.	
(1)	(9)			/ E	`			(4)			<b>(7</b> )	(9)
(1)	(2)	(8)	(4)	(5)	•			(6)	_		(7)	(8)
		۵.	<b>ఎ</b> .	హ-,	₩,	3.		. <b>y</b> .	3.			
			ako.	<b>್ಯಾಸ್ಕ್</b> ಚಿಜಿ	س	కు	Take.					
5-4	••	• • •	0.50	187	8	0	5	0	0			·
5-5			1.00	375	0	0	10	0	9			
5_7	•••		0.50	198	0	0	1	6	6	_	a 7/87	_[ ဦဏဝ
5-8	వీరన్న చెగ్యు	5.00		300	0	0	9	8	0		60/37	&e∽.
17	ని మేబడియ్యం.	40.00	50.00	32,000	U	0	88	0	9		4 17/38	• • •
		మరా.—ె	ಹಾರಕಯ 1					€ී රෝ	⊸ 40	0 თ	)•	
			4	తంకేట గ్రామ	<b>රා</b> ට ම	w-E	<b>ა.</b>					
28/2-2	పోటు పంపు		0.80	192	0	0		11	2		177/36	్రకియం.
.8	డిట <b>్</b>	•••	1.00	240	0	ø	6	7	9	å		డటా.
81	• • •	157.77	• • •	14,000	0	0	264			å	,	ås∽.
1 Ò	<b>ு வைவை</b>	•••	1.00	200	0	0	3	5			28/84	&&r⁴.
20	డేటా		1.61	370	0	0		1	0		5 22/84	•••
8	400		0.30	400	0	0	4	8	0	ļ	es 68/8	37 aust.
		•••	0.55	•	••		7			J		
మరా	.—మొరక భూములు	co. 1 8 c	హ 90 లు,	కల్లం భూము	න ර	మ. 1	కే రూ	280	ಉ -	వొ <b>క్పు</b>	ನ <del>ಅ</del> ಯಿನವಿ.	
				ത്രായം ച്ച								
•	~~~~~~~~~~~~~~~~~~~~~~~~~~~~~~~~~~~~~~	60.00		2,300	0	0	126	10	9		143/86	్రకీయం.
1	శంభుడచెర్పు జీరా యితీ పెద్ద	00.00	• • •	2,00-	v	Ū		_	_			Canada
	యితే పెడ్డ గరువు.											
	7.00 fg.		5n-40	೧೯ <i>೯</i> ೯೩೯೯	. Transio	റ അം	യാള്റ					
<b>.</b> .				ಂಶ್ ಚರಿಗಡಲ್ಲ	_	_		a	Δ	A	116/36	, Botto
15/0	ಕ್ಷರಸಟ್ಟು ಕಂಪ	***	0.50	100	0	0	4	U	v	4	110/00	Como.
	ୱେ ରି ପର୍ବ ଅ											
	ర్వు <b>హంపు.</b> డిట <b>ే</b>		2.70 ገ	600	0	0	30	0	0	٦		
15	Geo	•••	0.30			•			•	1		
1 8 /1	డిట <del>ో</del>	• • •	1.00	200	0	0	10	0	0	اهر	5132/37	åes•.
$\frac{15}{1}$ $\frac{15}{2}$	డిట్		0.50	100	0	0	5	10	0		•	
$\frac{15}{3}$	åట~		0.06				•	9	9	j		
15/3-1	క్ <b>ర</b> గట్టు కంపు		2.00	400	0	0	18	14	6	ಆಕ	5185/37	å£5⁴.
	ణ్ముర <b>చెర్వుల</b> ో											
	వాటా కల్లం.							_	_	_	4.40.10.00	9
2/15	•••		3.00	500	0	0	25	3	6		146/37	å <b>.</b>
4/a-1	ముష్టిశేశెట్టి శెలక	3.00	•••	154	0	0	8	12	0		174/27	డిట⁴. డిట⁴.
14/১	ಹಾರಕ, ಸ್ಲಂ	• • •	1.00	50	0	0	*	14	8		174/37	
. ' শ্ৰুত	షన్యంబారిపారెం	పొందక భూచ	<b>ులయు. 1</b>	క్రూ 50 ల	ಬ, ಕ್ಯ	ည်ဝ 🛊	ఈ ములు	თა.	1 8	రూ :	200 თ დ	ಯಂ ಆಯಿನರಿ.
	· છ ·	-		ယ _ု 8ဆ•§ ု×ာ								
			4.00	475	0	0	28	z	0	Ą	149/37	, Borrer
5/Đ		•••	3.00	600	0	0	28	2	0	_	199/37	్రకీయం. ఈ ళూమిస్మ్మీ
డిటో.	గోపాలుడు వెర్వు	•••	<b>U</b> -VV		•	•			-		1	కాంత భా
	్రకింద చంవు.											102 _[ 1

 $\sqrt[7]{4}$ ນ Booku  $\sqrt[7]{--}$  ទីជ.ము.

జగ్గం వేట జెబ్బాక్ట్లు యిలాకా ైగామముల తాలూకు విక్రయపరచిన జిలాయితీ భూముల శిస్తు శిలియ జేయు స్టేటు పొంటు......శేవము.

కట్టా _[ కీయ భూమి ంబరు. పేరు.	ද්දිරණ කි <u>ල්</u> ජරණ කිල් ජර්දිව	్డా వేజాల	م محدد من و ام	8 0	CW6	ಭಾಮು. ¦ ಕಿಯ			యుజయా స్ట్రియి క డిస్పాజ <b>్</b>	oocu.—. ∓a. 600 .	
		^		ုဗီတာဝ ဆ	<u>, ಕ</u> ಂ.		<b>်</b> ည်ပေ -			ేనెంబరు,	రిమార్కు <b>ాలు</b> .
		<b>た</b> なぎ	కల్లం.	•			<u>बिश</u> ्लुटा १ व	వవలనీ స్తు.	సే	సంవత్సర <b>ం.</b>	
(1)	(2)	(8)	(4)	(5)			(6	6)		(7)	(8)
		۵,	۵.	<b>ა.</b>	, <u>Z</u> ,		రూ.	₩.	3.		
			<del>2)</del> •	మవరము ౖ⊼ాః	ನುಂ ಕ	ూలూక	<b>ś.</b>				
5/బ	పాటివీడు	1 00	• • •	600	0	0	1 2	10	6	å 188/37	ఈ ఆస్త్రిస్త్రి మరి
7	యరశాయల <b>పె</b> ద్వ పంపు.		0.70			-			-		కొంత ఆస్పిస్న్మీ కెలెపి పారీకతు
	ಯಕಕಾಯ ಪಟ್ಟು ಪುಕಕ.	1.00	• • •		•		• •	• •		•••	 ਕੁਨ੍ਹਾ ਹੋੜਾ.
	య రకాయ చెర్వు భంపు.		0.70				•	••		•••	
<b>e</b> /1	***	2.00	0.25	100	0	0	8	15	4	e5159/37	్రీయం.
€5~€.	పాటిపంపు	1.00	0.70	200	0	0	8	15	4	ಆ೯202/37	ఈ ఆస్త్రి మరికొంత ఆస్త్రి క <b>రిపి</b> కి యాం.
		•	బల	భ(జపురం [నా		ഔഡ∵ (					
3/2	మాధభ్రడు గండి.	150-00		2,425 1,950	0	0	75	0	0	å 186/37	్రికియం మొదట ౖకియం రెండవసారి.
•			<b>తి</b> రుశ	లై ఆడ్లాజున్నారు.	గామం	<b>ಕೌ</b> ಲು	ాకు.				
5	•••	7.00	• • •	700	0	0		1	2	å 69/37	ုဒီయ၀.
8	అడ్డుచారికద్ద పో డు.	2.00		150	0	0	7	10	6	e5 70/37	
5	కంద్ బెల్క •••	4 50	•••	400	0	0	9	11	8	ಆ೯160/37	ఇదిస్ప్లే మరికొంత భూమి కలస్త్రీ యం.
<b>e</b> 2/1	సూరుల చెర్వు కంపు.	}	4-87	848	0	0	14	8	4	<b>⊖</b> 5206/37	్క్రియం.
			ຜາເ	ַ פּיּ יבּט	మం శ	కాలూ కి	<b>б.</b>				
6-0	పారిచేశిర చుప్పు.	•••	1.50 0.50	400	0	0	20	0	0	•	Fection .
10	•••	• • •	0 8 0	••			5	10	4	ಆ೯187/37	
11		0.60	• • •	160	U	0	9		4	** *	కల్లఁయ 1కిదూ∙
10	•••	2.00	11. 1. R.D	••	•			8 10	4		200 m.
10 11	• • •	1.20	0.80	275		0			7	h • •	
• •	•••	1.60	•••			.,	e.	0	5	•••	,

స్ట్ బుమెంటు V-— శేషము

జగ్గంపేట యన్ట్లేట్ను యిలాకా గామముల తాలూకు విక్రయకర్చిన కిరాయితి భాముల శిస్తును శెలియజేయు స్టేటు మెంటు — శేశుము,

	•	್ತಿಯ ಕನ್ನ					ုနီတာ	etter ?	77g			
శట్టా	್ರಿಕೆಯ ಉ-ಮಿ	ور المرابق المرابق	ಕo. ——	ုရီတာ အား	<b>.</b>		(K8)	సాలు	ਲਾ		్పేజులు సెంబరు,	రిమార్కులు
్లుయ.	ేపేరు.	మరక.	ಶ್ಲಂ.					వలసి స్తు.	<b>ર્સ</b>		జత్సరం.	
/45	(0)											
(1)	(3)	(3)	(4)	(5)			(	(6)			(7)	(8)
		۵.	۵.	రూ.	<b>9</b> .	⊋.	రూ.	ಆ.	<b>Z</b> .			
		•	1	ో వింద పురశు	אן מ	కుం•						
4 &	•••	• • •	3.00	675	0	0	45	13	5	ভ	68/33	<b>క</b> యం, •
10	ాజా చెరుఖ్రకింద	•••	0.90	300	0	0	4	8	0		28/36	[ξαιο. ,
9 2	శల్లం. గంగన్న చెరువులా పలనుస్స్ల మీద		1.50									
	చెర్వ కల్లం.		0.20	600	0	0	81.	5	6	å	83/36	్రక్ యుం.#
	డయ్యాలచింత పో డు మీరాశ ది బృ.	$   \begin{array}{c}     3.00 \\     0.80 \\     2.00   \end{array} $	6.10				•				,	
1	డిటో	080	ر									•
		<b>∌</b> మ.౮	- ಕಾರ್ಡ ರ	స1కిచా∵	137	లు. శ	ဗ္ကဝ တာ	1 1	కీరూ	270	නා,	
226 దర్షి లాయినాం	<b>ಕಶಿ</b> ಷ್ಟಿಕೆಯಂ	1.16	•••	•••			• •				•••	•••
8.2	<b>పూరచెర్వు వెన</b> ుక		1.00	800	0	0	7	0	0	୯୮	7/87	. Berra
	<u>ౖ</u> మక్ల్.		1.00								•	ုဗီဏ၀.
2 2	-ವಿಂತ ಷಲ್ಪ	3 14		300	0	0		10	0		189/37	డిటో.
9 2	రాజుచేర్వు వెనక పల్లం.	•••	1.50	475	0	0	7	8	0	e <b>5</b> 1	163/37	డేటో.
21	కొండనాళము రా ణా.	12.72	•••	1,500	0	0	15	14	5	ā	10/38	మీద క్రయం.
23	24.	3.50		800	0	0	6	6	3	å	16/38	్రకియం నేట
	•••											සාන _ී ස _ු වූ උ සානී පැබු උ
	#	డాచే	ახ _ს თრ 1	. 8 cc− 13	7 ex.	. పల్లర	οσώ <b>1</b>	8 8	ნ 27	70 లు.		ي ا اسب
			. ನ್	యకంశబ్లి ౖా	ామం-	—తా	<b>ూకు</b> .					
18	ాయుడుకుంట లోపల <b>పో</b> డు,	2.70	•••	300	0	0	5	14	3	୯5	9/27	్రకియం.
<b>2</b> 2	పాచిగొయ్యపోడు.	11.00		1,000	0	0	19	0	0	ఆర్	10/27	డిటా•.
5 1			1.00	100	0	0	11	0			119/86	డేటా•ే.
21 ປີ	భోగంవాని రేకడి.	2.10	• • •	150	0	0	3	5		å	160/36	æ25°6,
41 <b>q</b>	• • •	4.00 ]					9	14		8	176/86	<b>&amp;</b> er•.
42 JS		9.00	•••	800	0	0	19	7		_	110/00	
41 3		• • •	1.00	200	4)	0		5	6 9	å	179/36	డిటో.
42 0	•••	•••	0.50				7	4	9		•	
52 A		3.00	• • •	100	0	0	1	2		&	6/37	ā&**.
28 æ-1	మామిడితోటవద్ద గరువు	2.00	•••	400	0	0	7	15	2	ఆర్	77/37	åe∽.
28 4-2	_	2.00		600	0	0	4	4	4	<b>e</b> 95	78/37	&e5.
56	మామిడిలోట	0.80				•					•	
6 Đ	కుంటలో శల గరు	2.50	• • •	200	0	0	8	6	0	å	113/37	å65°-
4	<b>જ</b> -											

ಸ್ಟ್ ಪ್ರೀಯ ಹಿಂಋ V--- ಕೆಷಮು జగ్గం కోట య స్టోట్స్లు యిలాశా గామముల తాజాకు విశ్రయ పరచిన జిరాయితీ భూముల శిస్తు శెలియ జేయు స్టేటు కొనంటు.

	.,	18000 K	్స్తా వేజుల	_					•	_		•
		645 I	6 8 <b>8</b> .					th of			డి <del>స్టా</del> జులు	
<u>కటా</u>	్క్ య్ఖూచ్స్ పేరు.		~~~~~~~~~~~~~~~~~~~~~~~~~~~~~~~~~~~~~~	( දි රක්	Too f	<b>آ</b> م.		ම ක්ලෙ			సౌంఖరు,	రిమా <b>ర్క్లులు.</b>
Pond.	(3 cm to sm sm s			ومسا			<b>'</b> ą	బ్లి ఇం				020,001,000
		ಕಾಂಕ.	శుల్లం.	•				<del>।</del> ঠ্যু.			సంకత్సరం.	
(1)	(2)	(8)	(4)	(5)	)			(6)			(7)	(8)
		۵.	, <b>.).</b>	₭.	<del>હ</del> .	<b>ુ</b> .	ರ	ír. 😝	. 3.			·
			రాజాపు	ిడి ౖనామం	తాలు	 -5i	– శేశుము					
7	ANG. NISK. BAN		0.40)	•								
•	య గ్రామార్వ చెనక తోట బంపు.	•••	0.40									
	€ంగారాజు చేను ఆ	<b>3</b> .50										
	ಸ್ ಕ⊀ಡಿ.		>	400	0	0	19	4	0	å	115/87	g cono.
	డిటో	0.20										-
	<b>ే</b> .దుపుకుంటల <b>ే ప</b>	8.40	. ]									
	ల గర్వు.		ال ا									
42 5	జూని కంపు	• • •	0.50									
	• • •	• • •	0.50									
	పిల్లి, గుట్టపాడు	4.00	}	200	0	0	18	13	ø	ā	148/87	డిటా•.
	Mar ve	2.00	ļ									
24 ఎ	To Kang	8.00	٠ ر	800	۸	Λ	9.0	Λ	۸	oo E	. 155 <i>1</i> 25	. B. south
24 S 27	కంక కుంపు	3.80	•••	360	0	0	30 7	0 8	0		155/37	
21	య్మర వెర్వు కొమ్తు గర్వులా వాటా.	9.50		900	v	U	•	0	v	90	213/37	Gert.
	at T	∞	య. 1 కి ర	ა 225 e	ي. ت <u>ح</u>	<b>ురక</b>	<b>cs</b> 1	<b>ම්</b> රජ	- 10	04 ex	<b>).</b>	·
. <b>.</b>	•••	6.19		500	0	0	11	4	0	ಆರ್	69/33	įšcoso.
1	కొండఖ్లిపాడు.		0.757								•	•
	దిబ్బచలకచల్లి		8.00	1,500	0	0	23	1	U	å	58/84	డిటా*.
స	్ఞ గట్టుజారపోడు.	3.00	••••	300	0	0	6	10	6	a	138/36	డిట <b>ి.</b>
		2.50		200	0	0	8	12	0		189/36	డిట <b>ి</b> .
•	***	9-00	***	800	0	0	11	9	Ö		140/36	åట್•.
ఎ	•••		0.50	160	0	0	10	0	6		141/36	డిటా.
64	~ కొ తపాడు	6.00		300	Ō	0	9	0	0	å	25/37	
0/8		1.25									•	•••
•		0.50		200	0	0	3	5	9	2	43/37	🛎 ్కయం.
Ð/89	ညာဝင်, ရာဗ္ဘဝ	4.89		489	0	0	17	5	0	ā	95/37	<ul><li>క్రయం.</li></ul>
7			1.50	400	0	0	17	9	8		147/37	యుదిస్ప్రీ మరి కొంత కలెప్కకయాం.
		8-47		800	0	0	9	. 0	0	ā	17ฮ/87	( <u>g</u> azo,
· <b>D</b>	ಹುಕಕ, ಕ್ಲೂಂ	1.00		5.0	0	0		**=			174/37	ုန်တာ် ဆည့ <b>့ေစ•8</b>
å			2.50	400	0	0	25	0	0	କହ	2/37	<del>ತ</del> ್ ಶಂ. (ಕಯಂ.
۵/۱	••		0.88	800	Ō	Ö	6	9	Ö	₩5	3/37	ಯಕ್ಕಳ ಆತ್ಮಿ ಇದಿ ತ
7	••	•••			·	J	•		•		-/0.	ల <b>సి శెటిఫ్ పెం</b> ం
/1			2.50	7 E A	Λ	^	0.9	8	Λ	••	10/9~	టు దస్తావేజాం.
0/10	<b>Χ</b> ΑΥΘΚΟ ΈλΑ	. • •	3.00	750 800	0	0	23 10	0	0		10/37	*** 
7/10	గంగయ్య చెర్పు. వివశవీడు.	•	שטיע	QVV	U	v	10	V	U	<del>-0</del> 0	17/87	మెరక పల్లం, ₍ క యం.
D/19	•		8.00	1,300	0	0	82	2	0	ಆರ್	17/37	lacoro.
ప	రాళ్ల కౌలక	6.00	• •	855	0	0	7	0	0	ఆర్		డటా.
2	ఖార్గుచుట్ట		5.00	1,400	0	0	31	4	0		142/36	డిటా•.
<b>o</b> /	ామరక, ఖల్లం	***	8.60	700	Ŏ	0	9	10	0		134/37	å65⁴.
10 b	- <del>(*)</del>			_		-					1	-

п **Q—Р**АВТ IV—18

 $\frac{1}{2}$  who show  $\sqrt{--}$   $\frac{1}{2}$   $\frac{1}{2}$   $\frac{1}{2}$ 

war of the first owners on the

<b>2</b> 07	್ರಂತಟ ಹುಸ್ಟೆಟು ಯೀ	ചെ ചെ	_{బల} తాలూక	ಶಿಕ್ಷ ಕ್ಷಣ ಪ್ರಕ್ಷಣೆ ಕ್ಷಣೆ ಕ್ಷಣೆ ಕ್ಷಣೆ ಕ್ಷಣೆ ಕ್ಷಣೆ ಕ್ಷಣೆ ಕ್ಷಣೆ ಕ್ಷಣೆ ಕ್ಷಣೆ ಕ್ಷಣೆ ಕ್ಷಣೆ ಕ್ಷಣೆ ಕ್ಷಣೆ ಕ್ಷಣೆ ಕ್ಷಣೆ ಕ	ವಿಕ	ਹੈ ਹਾ	သ <b>စ် ဆ</b>	ముల	<b>৭</b> ঠান	<b>35</b> ù	ಯ ಕೆಯ ಕ	್ಷಕರು ಹಾಂಕುಂ.
పట్టా ఫెంబరు.	ုန်တာ <b>နာ</b> သော ဒီလှဲ့	हिळा <b>ब</b> ्		ု နိတာ	သ <u>ာ ခ</u> ွဴဝ	•	្រីវម	क कर्न अर्थ	-تون	7	స్పాజర్ సెంబరు,	రిమార్కు
		ెమరక్.	కల్లం.				శెల్ల క	י האש	<u>.</u>	631	ంవత్సరం.	
(1)	(2)	(8)	(4)	(5	)			(6)			(7)	3)
		ఎ.	۵.	రూ.	ಆ.	3.	యా	. <b>v</b> .	3.			
			ত প্ৰত	രമ്ഹ്യ ഉപ	ಶ್ಉ	-xi	- <b>ಕೆಪ</b> ಮು					
120/102	•••	0.981	4.	180	10	0	2	10	0		134/37	(ಕ್ಷಯಂ.
12 <b>ð/1</b> 0	ౌమరక, పల్లం		5.00	1,000	0	0	18	5	9		e w.	డిలా.
12 อ/	Ges-		0.851	188	10	0.	2	6	8	i	3 25mg.	Zer.
10 a'												
9 Đ	•••		1.12	290	0	0 [	7	0,	. 0	ఆర్	143/36	ass.
6 D/1 m	•••	3.00		300	0	0	8	0	0		158/87	å₩•.
6 න්/ඍ	•••	4.00		200	0	0	.12	0	0	ಆಕ್	162/87	<u>څو</u> ٠٠.
5/1	***	• • •	0.80	200	0	0	9	0	0	ಆ೯	209/37	åer.
24/1	మొరక, శల్లం		7.75	600	0	0	17	8	1		208/37	<b>å</b> ట⁴.
51, 51/1,	/ M	4.00		1,500	0	0	16	14.	0	a	11/88	fection.
52/1												
•	<b>మ</b> రా	.—. ಹುರಕ ರ	<b>ప. 1</b> కి దూ	109 లు,	శుల్లం	య.	1 8 05	- 17	5 ex	•		
	•			యల్ల మిఖ్లి ౖా								
0 /n	KKY. KKY	10.00		800	0	0	20	0	0.3	1		
9/Đ	సరక్ష ⊀రుభ్ర	2.00		375	Ô	0	8	8	4	<b>9</b> 6	2/27	ု့ဗီတာဝ.
9/J 22	్గే రేడు గర్వు గోతులచేను రేవడి.	2.00 ๅ		010	•••	v	U	J	<del>-</del> ,	ı	•	
ZZ		2.00		200	U	0	8	4	0	<b>ყ</b> ნ	32/7	ုဗီတာ်၀.
•	ార్గరువు	2.00	0.40	200	0	0	8	8	0		•	å45*.
-	గోతులచేను		0.10	100	ő	0	0	0			• • •	
<b>.</b>	 	 0 £0	0.10		Ö	0	4	0	٥٦	ı	• • •	•••
23	రాళ్ల చెలక <b>గోతు</b> లచేను.	2.50	•••	100	v	U						
	<b>মট্রুন্মত্যে নির্ম</b>			• • •	•		5	8	0	<b>≻</b> e2_	4/27	(gapor
	శ్ర <u>త్</u> ర <u>ె</u> పు మం											
92/5	వు. ≅ా—3ే∠						3	8	0			
23/2	గోనెలవాడిచేను.	4.0 <b>0</b>	• • •	300	0	0	7	5	رړ	<b>ఆ</b> 5	5/27	డిటా.
. 83	మద్దిగొయ్య చేసు రేవడి.		•••		•				• •	J <b>J</b>	0/2.	ue ·
45	నూతిచేను, మల్లే. చెనె 255	5.50	•••	500	0	0	13	i D	٥٦			
	పల్లైన 255 రు, చ <b>్</b> డే								Į	> <b>~</b> 5	6/27	å€**.
	య్మ్ కుు.	3.21							í	•	,	
45/1	/ a = 3 /	5 50		500	0	0	13	15	0			
45/J	م ف م	2.00		100	0	0		12	9	පරි	7/27	å&**.
48 62	మారేడుచెను పొడమాను చేను.	3.00 }									•	
		8.00	•••	500	0	0	80	9	3 6	ఆర్	8/27	å65°.
1	సంఘాలువాని రేవ	3.27	• • •	170	0	0	3	1	•	ఆర్	27/36	డిటా.

నేరాడుచేనులా స 2.00 ...

5.00

ెనేరెడుచేను రేవడి. 1.00

38-1

38

ີ 62/ລ

100 0 0 2 13 0 95 41/36

50 0 0

400 0 0

1 6 6 95 45/86 10 15 8 & 123/86

å69°4.

2 cm.

74కర్ మెంటు

ವೆæ.

స్టేటు ఘెంటు V— శేషము.

జగ్గంపేట యస్ట్రేట్ను యిలాకా గామముల తాబాకు విశ్రయపరచిన ఉరాయితీ భూముల శిస్తు, కెలియచేయు స్టేటు మెంటు.

		်နှင်က န	్ స్టాపేజుల	•									
·•—	×	్లాని	ಕ್ಷತ್ರಿ.				ုနယား	ა გარი	<b>ඩා</b> දී		డిస్పోజర్		
<u>හි</u> න	ౖకయ భామి ేవరు.		<b>∼</b>	ည်နှင်တ	ಹ್ಮಾಕ್ಷ	0.	ି ଅନ୍	क्रेन्ट	ಬರ್		నెంబరు,	రిమారు	_లు.
>బరు.	20.	ಹುರಕ.	శుల్లం.				ಕ್ಟ್ರಾಪ್ಟ್ರಿ ಪ	ාබ්න ම	<u> </u>	ř	సంవత్సరం.	-	•
111	(%)	(3)	(4)	• (	5)			(6)			(7)		/e\
[1)	(2)					_	X-		_		(.)	•	(8)
		۵.	۵.		<b>e</b> .			ų.	₹.				
			ಯಲ್ಲವಿ	ပစ္ကို နက္သာလ ဧ	ూలూ	·50	TX XX						
38	దేవళ్లేచలక రేవడి.	2.00		20 <b>0</b>	0	0		0	0		124/36	ုဒ္ဓီဏ <b>ം</b>	
8\$	శెల్లాయxర్వు	2.00		200	0	0		10	0		13/37	డిటా.	
9-	భడ్డి చెర్వు వెన:క భ్యం.			1,000	0	0	28	5	1	<b>ප</b> 8	5129/37	డిటా.	
	గోతిచంపు	3.00		• •	•			•••				,	
1/2	వడ్డి చెర్వు ౖకిండ ఆ లం πేడి చంపు.	•••	8.00	2,000	0	0	38	0	0		5141/37	డిటా.	
	హాద్దులచేను <b>'రే</b> వ డి.	10.00	•••	••	•			12	2				
	గార్ల చేసు రేవడికి.	7-00		+ • (	•		20	4	0				
	వెంక్టరాయుడు కుంట.	20.00	***	• 1	•			11	5				
9	కొండ _{కు} ల్లివారి గ ర్వు.	3.00	• • •	180	0	0	8	7	0	땅	5200/37	డిటో.	
9_8	డిటా.	5.00		800	0	0	14	1	0	46	7201/27	డిటా.	
		×0	ಶಾರಕಯ 1	కి దూ 75	లు.							٠.	
			హా 7	ည္က လူျပ <del>စ</del> ်းမေဖ	ామం	स्व [®] esz	-కు.				•		
	v o -= ==		2.50	200	0	0	8	0.	0		150/96	· · · · ·	
:0	మాదివారి చెర్వు లోపలి మొరక	•••	2.00	200	U	U			Ü	<b>G</b>	150/36	(s coso.	
\ <u></u>	కల్లం బాసా గోనయ్య	2.50		160	0	. 0	4	8	0	8	170/86	డిటా.	
<b>⊅</b> ⊑	<b>కాసా</b> గోనయ్య పోడు.	2.50	•••	100	V	V	*	·	Ů		110/00	(a E)**.	
5	ნ ^ო ხა	2.00		150	0	0	4	1	0	å	168/37	. డిట <b>ి</b> .	
1	పాళ్లుకు మతులు.		•••	300	0	0	10	-1	0	å	170/37	డిటా.	
J_2	మరక పల్లపు <del>ప</del> ోడు.		85.00	4,300	0	0	86	0	0		171/37	åe.	
۵	Tහර්දී	16.50			ı		68	1	Ω		డెట్డా.	డిటో.	
. 3	చల్లవు మొదక	••	1.00	200	0	0	4	0	0	å	195/37	డిటా.	
	ెపెద్దివా <b>స్</b> దిబ్బ చం పు.	•••	0.75	140	0	.0	6	0	0		.197/37		
a	చవిటి చంపు	• • •	5.00	1,500	0	0	86	7	8	₩.	18/37	డిట~.	
	లోట	4.00	+ • •	•••			8	2	0		డిటా.		
	రాలయ్య చెలకొను రకావ్యం.	***	0.50	100	0	0	1	8	0	<b>e</b> 8	164/37	<b>థా న</b> పట్టా	(ECOD)
Ð-1	పాణింగపల్లివారి చె లక్.	4.00	•••	800	0	0	11	1	7	ಆಕ	207/37	(ಕಯಂ.	
Đ	కు <u>ర</u> ్శి కంపు	•••	13.00	3,000	0	0	146	4	0	ā	13/38	డిటా.	
	ಮರ್ಕ ರ	డు 1 కి దూ	44 లు, భ్య	ეი <b>თ</b> ა1 8	రూ	164	හා.				•		
			•	ి ామకరం _{గా} నాజ									
<b>b</b> -1	లయిను యివికల పంగిడి పంపు.	•••	8.10	_		-			8.,	å	145/36	్కయం.	
<b>8</b>	విగ్గడ బరవు. డిటో.		8.10	800	0	0	51	O	3	à	146/36	å&5°-6.	
-	పారావుచేను			1,000		0	112			å	,	డటా. డిటా ⁴ .	
1.8.25	m-refinite ere	4.00		100		0	4		6		,	డిటా ⁶ .	
7	ామరశ్వీడు	2.62	• • •	854	0	Ö	14	Õ	0		81/37	&±	
•					_	-		-	_				

ESTATES LAND ACT COMMITTEE

77,127 6 4

5,501 8 2 4,192 12 3

9,094 4 5

1,5921 1,820

67,686 0 9

4,901 1 10 3,832 6 7

8,783 8 5

Serial number a	nd nam	ie of Vi	illages.		Rentin fasli 1271.	Rent in fasli 1281,	Rent in fasli 1291.	Rent in fasli 1301.	Rent in fasii 1311.	Rent in fasii 1321.	Rent in fasli 1331.	Rent in facil 1341 (enhanced rent under the provisions of	Remarks,
					, RS. A. P.	RS. A. F.	BS. A. P.	25. A. P.	ES. A. P.	RS. A. P.	28. A. P.	the Act).	Jungle and waste area.
								A and D E	tales.				
(1)  1 Katravulapalli 2 Burugupudi 8 Palem 4 Goneda 5 Kristnavaram			   Total	••	9,318 12 0 7,417 0 0 1,400 0 0 6,493 6 0 2,924 2 6 27,558 4 6	9,905 2 0 9,897 7 11 1,911 0 0 7,747 6 10 3,472 15 9 32,935 0 6	10,790 15 0 9,712 12 0 1,833 0 0 7,334 4 7 3,805 4 5	Wet villages und (5) 11,300 6 9,982 1 10 2,005 3 9 8,354 3 3 3,826 0 0 35,467 15 7	(8) 11,494 14 1 11,639 1 8 2,448 14 0 10,017 10 3 5,137 2 0 40,737 10 0	11,816 14 11 10,627 0 0 2,344 8 0 8,578 11 11 5,918 12 11 89,285 15 9	12,086 7 9 12,627 0 0 2,344 8 0 8,580 8 0 5,938 14 2 42,477 5 11	11,928 10 2 \ 2,625 0 6 \ 9,719 10 1	(10) (11) 6,282 6,510 ·· 30 visame. 4,501 2,635
6 Irripaka 7 Somevaram 8 Mamidada 9 Kandrogula 10 Sitampeta 11 Golialagunta 12 Marripaka 13 Gurappalem 14 Ramavaram 16 Rajapudi 16 Mallisala 17 Manyamvaripale 18 Govindapuram 19 Uppalapalem 20 Talluru 21 Balabhadrapurar 22 Tirupatirajupeta 23 Borrampalem 24 Jaggampeta 25 Yerrampalem 26 Sitanagaram	 n				1,246 0 0 1,594 8 0 819 4 0 1,260 0 0 500 0 0 1,025 4 0 500 0 0 3,024 0 0 1,000 0 0 427 0 0 0 1,215 0 0 1,215 0 0 1,215 0 0 1,215 0 0 1,215 0 0 1,215 0 0 1,215 0 0 1,215 0 0 1,215 0 0 1,215 0 0 1,215 0 0 1,215 0 0 1,215 0 0 1,215 0 0 1,215 0 0 1,215 0 0 1,215 0 0 1,215 0 0 1,215 0 0 1,215 0 0 1,215 0 0 1,215 0 0 1,215 0 0 1,215 0 0 1,215 0 0 1,215 0 0 1,215 0 0	2,297 14 0 1,890 0 0 1,931 11 0 1,435 0 0 1,370 13 0 1,471 0 0 534 9 0 4,201 0 0 1,200 0 0 1,300 16 1 215 13 8 1,095 0 0 1,566 6 0 600 0 0	2,000 0 0 1,872 0 0 1,872 0 0 1,821 8 9 1,966 0 0 1,049 8 0 203 0 0 1,113 18 0 502 7 0 3,888 0 0 1,834 0 0 1,932 0 0 742 0 0 525 0 0 1,720 0 0 1,720 0 0 1,720 0 0 1,720 0 0 1,720 0 0 1,720 0 0 1,720 0 0 1,720 0 0 1,720 0 0 1,720 0 0 1,720 0 0 1,720 0 0 1,720 0 0 1,720 0 0 1,720 0 0 1,720 0 0 1,720 0 0 1,720 0 0 1,720 0 0 1,720 0 0 1,720 0 0 1,720 0 0 1,720 0 0 1,720 0 0 1,720 0 0 1,720 0 0 1,720 0 0 1,720 0 0 1,720 0 0 1,720 0 0 1,720 0 0 1,720 0 0 1,720 0 0 1,720 0 0 1,720 0 0 1,720 0 0 1,720 0 0 1,720 0 0 1,720 0 0 1,720 0 0 1,720 0 0 1,720 0 0 1,720 0 0 1,720 0 0 1,720 0 0 1,720 0 0 1,720 0 0 1,720 0 0 1,720 0 0 1,720 0 0 1,720 0 0 1,720 0 0 1,720 0 0 1,720 0 0 1,720 0 0 1,720 0 0 1,720 0 0 1,720 0 0 1,720 0 0 1,720 0 0 1,720 0 0 1,720 0 0 1,720 0 0 1,720 0 0 1,720 0 0 1,720 0 0 1,720 0 0 1,720 0 0 1,720 0 0 1,720 0 0 1,720 0 0 1,720 0 0 1,720 0 0 1,720 0 0 1,720 0 0 1,720 0 0 1,720 0 0 1,720 0 0 1,720 0 0 1,720 0 0 1,720 0 0 1,720 0 0 1,720 0 0 1,720 0 0 1,720 0 0 1,720 0 0 1,720 0 0 1,720 0 0 1,720 0 0 1,720 0 0 1,720 0 0 1,720 0 0 1,720 0 0 1,720 0 0 1,720 0 0 1,720 0 0 1,720 0 0 1,720 0 0 1,720 0 0 1,720 0 0 1,720 0 0 1,720 0 0 1,720 0 0 1,720 0 0 1,720 0 0 1,720 0 0 1,720 0 0 1,720 0 0 1,720 0 0 1,720 0 0 1,720 0 0 1,720 0 0 1,720 0 0 1,720 0 0 1,720 0 0 1,720 0 0 1,720 0 0 1,720 0 0 1,720 0 0 1,720 0 0 1,720 0 0 1,720 0 0 1,720 0 0 1,720 0 0 1,720 0 0 1,720 0 0 1,720 0 0 1,720 0 0 1,720 0 0 1,720 0 0 1,720 0 0 1,720 0 0 1,720 0 0 1,720 0 0 1,720 0 0 1,720 0 0 1,720 0 0 1,720 0 0 1,720 0 0 1,720 0 0 1,720 0 0 1,720 0 0 1,720 0 0 1,720 0 0 1,720 0 0 1,720 0 0 1,720 0 0 1,720 0 0 1,720 0 0 1,720 0 0 1,720 0 0 1,720 0 0 1,720 0 0 1,720 0 0 1,720 0 0 1,720 0 0 1,720 0 0 1,720 0 0 1,720 0 0 1,720 0 0 1,720 0 0 1,720 0 0 1,720 0 0 1,720 0 0 1,720 0 0 1,720 0 0 1,720 0 0 1,720 0 0 1,720 0 0 1,720 0 0 1,720 0 0 1,720 0 0 1,720 0 0 1,720 0 0 1,720 0 0 1,720 0 0 1,720 0 0 1,720 0 0 1,720 0 0 1,720 0 0 1,720 0 0 1,720 0 0 1,720 0 0 1,720 0 0 1,720 0 0 1,720 0 0 1,720 0 0 1,720 0 0 1,720 0 0 1,720 0 0 1,720 0 0 1,7	Upland vills 2,000 0 0 1,646 0 0 2,040 0 0 1,745 6 1 1,212 13 0 0 1,319 2 2 557 10 9 4,123 10 5 2,013 8 0 2,170 8 0 1,147 12 9 650 0 0 0 1,147 12 9 650 0 0 1,598 8 0 120 8 0 1,598 8 0 120 8 0 2,010 8 0 2,010 8 0 1,598 8 0 120 8 0 2,010 8 0 1,598 8 0 120 8 0 1,598 8 0 120 8 0 1,598 8 0 120 8 0 1,598 8 0 1,598 8 0 1,598 8 0 1,598 8 0 1,598 8 0 1,598 8 0 1,598 8 0 1,598 8 0 1,598 8 0 1,598 8 0 1,598 8 0 1,598 8 0 1,598 8 0 1,598 8 0 1,598 8 0 1,598 8 0 1,598 8 0 1,598 8 0 1,598 8 0 1,598 8 0 1,598 8 0 1,598 8 0 1,598 8 0 1,598 8 0 1,598 8 0 1,598 8 0 1,598 8 0 1,598 8 0 1,598 8 0 1,598 8 0 1,598 8 0 1,598 8 0 1,598 8 0 1,598 8 0 1,598 8 0 1,598 8 0 1,598 8 0 1,598 8 0 1,598 8 0 1,598 8 0 1,598 8 0 1,598 8 0 1,598 8 0 1,598 8 0 1,598 8 0 1,598 8 0 1,598 8 0 1,598 8 0 1,598 8 0 1,598 8 0 1,598 8 0 1,598 8 0 1,598 8 0 1,598 8 0 1,598 8 0 1,598 8 0 1,598 8 0 1,598 8 0 1,598 8 0 1,598 8 0 1,598 8 0 1,598 8 0 1,598 8 0 1,598 8 0 1,598 8 0 1,598 8 0 1,598 8 0 1,598 8 0 1,598 8 0 1,598 8 0 1,598 8 0 1,598 8 0 1,598 8 0 1,598 8 0 1,598 8 0 1,598 8 0 1,598 8 0 1,598 8 0 1,598 8 0 1,598 8 0 1,598 8 0 1,598 8 0 1,598 8 0 1,598 8 0 1,598 8 0 1,598 8 0 1,598 8 0 1,598 8 0 1,598 8 0 1,598 8 0 1,598 8 0 1,598 8 0 1,598 8 0 1,598 8 0 1,598 8 0 1,598 8 0 1,598 8 0 1,598 8 0 1,598 8 0 1,598 8 0 1,598 8 0 1,598 8 0 1,598 8 0 1,598 8 0 1,598 8 0 1,598 8 0 1,598 8 0 1,598 8 0 1,598 8 0 1,598 8 0 1,598 8 0 1,598 8 0 1,598 8 0 1,598 8 0 1,598 8 0 1,598 8 0 1,598 8 0 1,598 8 0 1,598 8 0 1,598 8 0 1,598 8 0 1,598 8 0 1,598 8 0 1,598 8 0 1,598 8 0 1,598 8 0 1,598 8 0 1,598 8 0 1,598 8 0 1,598 8 0 1,598 8 0 1,598 8 0 1,598 8 0 1,598 8 0 1,598 8 0 1,598 8 0 1,598 8 0 1,598 8 0 1,598 8 0 1,598 8 0 1,598 8 0 1,598 8 0 1,598 8 0 1,598 8 0 1,598 8 0 1,598 8 0 1,598 8 0 1,598 8 0 1,598 8 0 1,598 8 0 1,598 8 0 1,598 8 0 1,598 8 0 1,598 8 0 1,598 8 0 1,598 8 0 1,598 8 0 1,598 8 0 1,598 8 0 1,598 8 0 1,598 8 0 1,598 8 0 1,598 8 0 1,598 8 0 1,598 8 0 1,598 8 0 1,598 8 0 1,598 8 0 1,598 8 0 1,598 8 0 1,598 8 0 1,598 8 0 1,598 8 0 1,598 8 0 1,598 8 0 1,	\$645 0 0 3,041 3 2 2,496 7 0 2,583 0 0 2,115 15 8 329 0 1,654 4 0 8,88 4 0 8,282 1 9 4,818 12 0 2,263 0 0 1,800 0 0 2,263 0 0 0 1,800 0 0 2,263 0 0 0 2,263 0 0 0 2,263 0 0 0 2,263 0 0 0 2,263 0 0 0 2,263 0 0 0 2,263 0 0 0 2,263 0 0 0 2,263 0 0 0 2,263 0 0 0 2,263 0 0 0 2,263 0 0 0 2,263 0 0 0 2,263 0 0 0 2,263 0 0 0 2,263 0 0 0 2,263 0 0 0 2,265 0 0 0 2,265 0 0 0 2,265 0 0 0 0 2,265 0 0 0 0 0 0 0 0 0 0 0 0 0 0 0 0 0 0 0	5,697 0 0 3,778 4 0 3,435 14 0 3,528 6 0 2,580 4 0 1,611 0 0 1,235 0 0 7,115 5 6 6,923 8 7 5,404 8 7 5,404 13 4 2,700 0 0 4,904 13 4 2,700 1 8 5 1,994 10 7 3,559 10 7 3,526 0 0 1,043 6 8	5,547 0 0 3,778 11 1,043 6 8	4,514 6 11 4,165 8 10 2,878 1 1 1,009 14 4 1,688 8 8 1,402 7 11 7,737 0 3 7,752 7 2 5,887 8 4 3,889 1 11 3,602 7 5 5,431 8 6 4,021 4 11 875 3 0 1,031 8 5 1,930 0 7	2,180 2,838 1,232

31,223 9 8

8,053 14 0 1,838 4 0

4,892 2 0

B. Estate.

49,745 8 0

4,092 15 0 2,614 11 0

6,707 10 0

67,509 1 0

4,898 7 10 3,832 6 7

8,730 14 6

28,442 1 2

2,125 4 0 2,218 8 0

4,843 12 0

26,667 1 7

2,326 8 0 2,320 0 0

4,648 8 0

21,035 9 0

1,800 1,200

0 0

8,000 0 0

Total

Total ..

27 Nayakampalli 28 Yellamilli

Statement VI showing the history of rents of Jaggampeta A, D and B estates, from fasli 1271 to the end of fasli 1341.

## Statement VII—Extract from the Register of Transfers of landed property in the zillah of Rajahmundry.

# 주	Name of the village.	Original value of each village as ascertained at the time of forming the permanent settlement.	Permanent annual jamma of this whole estate on its first formation.	Name of the samindar or proprietor holding the original estate.	Name of the person on whose account or subdivision has been made.	Date of subdivision or transfer.	Mode of transfer whether by sale gift or otherwise.	Number of villages transferred.	Names of villages transferred.	Value of the villages transferred.	Total annual jumms to be paid for the subdivision.	Names of the villages remaining to the original proprietor.	faggampeta]
Į,	(1)	(2)	(8)	(4)	(6)	(6)	(7)	(8)	(9)	(10)	(11)	(12)	₽.
PART		78. A. V.	35. A. P.					<b>*</b>		25. A. P.	RS, A. P.		
+3					•	Jaggempulu Z	islate,						
	Jagampeta Mailasaia Guravapapaiem Boorgapoodi Ramavaram Mannemvaripalem Golialagunta Pydipilii Balabhadrapuram Rajapoodi Wooppalapadu Ragampeta Maumedada Irrepauka Scmavaram Krishnavaram Gonadah Vagiraju Verrampalem Maikampillas Veilamilies Kandrogoolah Sectiapeta Marrepauka Marrepauka Marrepauka Tailooru	1,977 8 0 966 0 0 395 8 0 6 6 10 0 0 0 2 317 0 0 0 6 10 0 0 0 0 0 0 0 0 0 0 0 0 0 0	83,211 5 0	Baja Rao Venkata Neeladry Rao Bahadur.	Raja Bao Venkata Bao.	28th April 1826,	: . Aig VE	• Twenty-six villages.	Jaggampeta Mailasaia Guravappalem Boorgapoodi Ramavaram Manuemvatipalem Gollalagunta Pydipilli Balabhadrapuram Rajapoodi Wooppalapadu Ragampeta Maumidada Irripauka Somavaram Krishnavaram Gonadah Vagraju Yerrampalem Naikampaili Yellamillee Kandragula Sectiapeta Marripauka	2,180 8 0 2,838 8 9 2,835 8 0 4,501 0 0 1,736 0 0 1,592 0 0 1,820 0 0 1,020 0 0 375 0 0	33,211 8 0	Baja Rao Ven- kata Neela- dry Rac Bahadur.	ERS'
	Tailooru Katravulapalli Beetanagaram Borrampalem	6 282 2 6	<b>)</b>	( <u>.</u>	•	:			Katravulapalii	} 6,282 8 0	}		STAT'EMENTS-
						Dontamooru l	Belate.						
	Dontamooru Velooduru	2,471 0 0 2,296 0 0 4,767 0 0		Raja Rao Venkata Neeladry Rao Bahadur	Raja Rao Ven- kata Rao.	28th April 1826.	By gift	Two (2) villages.	{Dontamooru Valcoduru	2,471 0 0 2,296 0 0 4,767 0 0	8,248 0 0		PART
				^		Rayasaruh 1	Tainta						ĮΨ
	Rayavaram		} 1,998 8 0	Baja Rao Venkata Neeladry Bao Bahadur.	Raja Rao Ven- kata Rao.	-		Three (3) villages.	Rayavaram Timmapuram Jaggampeta	<i>f</i>	} 1,908 8 0	••	·

		- T	<b>~</b>			_	_	· •
కరుస్తాంబరు.	ౖ⊼ామంెపీరు⊾	ఉజ్ఞాయింపు శల్లం శరిమి <b>తి.</b>	<b>పల్ల</b> ఫ ^{్రా} స్తు.	యకరం 1 కి బామాషా శాస్త్రు.	ఉజ్జాయింపు శారక చరిమితి.	మరక శి <u>స్త</u> ు.	యకరం 1 కి చామాపా శిస్తు.	రిమార్కు_లు.
(1)	(2)	(3) . 3.	(4) రూ. ఆ. పై.	(5)	(6) 	(7) రూ. ఆ. <u>ప</u> ై.	(8)	(9)
1	ಕ್ಟ್ ಟ್ರಾಕ್ಟ್ರ್ಲ್	786.64	12,475 11 10	15 14 0	739-39	1,645 0 1	2 8 6	యా గామ కల్లపు భూములు యేకేటి నీటి కల్ల సాగుబడి ఆగును. కరి, చెఱకు,
•			·					ఆరటి, భనుపు, దుంశ శండును. మొరశ గర్వులలో నుల్వ, గంటి, ఉల శలు శండును.
2	బూర్లు పూడి	559.98	10,146 18 1	18 1 10	280.00	1,525 15 6	5 7 2	కల్లపు భూమంలలో పైన జాసిన కంటలు, మెరక భూములలో పై గర్వులలో ఫరించు కంటలు.
3	శివారుపారెం	116.00	2,093 8 6	18 0 8	70.00	280 13 0	4 0 0	డిట <b>ే</b> .
4	ก* ที่ส	487.00	9,677 5 10	•••	840.00	58 4 0	***	యా గామ కల్లం, పురక శాసులు కలసి భున్నవి. పంటలు పై కౌరం ఈ డును.
5	రాజపూడి ,	292.00	2,640 10 1	8 6 9	1,000.00	5,285 6 4	5 4 7	యా గామ పల్లకు భూములు చెర్వు సీటి వల్ల వరి పండును, మొరక భూములు పై కారం పంపును.
6.	మర్లేసాల	185.00	1,788 10 4	9 10 8	700-00	4,108 14 6	5 10 11	č₩•. ·
7	మన్యంవారిపారం	195.00	1,801 9 4	9 3 10	400.00	2,144 0 2	5 5 <del>9</del>	డిట <b>ే</b> .
8	గోవిందవురం .	105.00	1,058 0 10	10 1 2	850.00	1,438 5 8	4 1 9	డిటో.
9	ొండవాళ్ల ముఠా	95-24	248 5 5	2 9 10	545.71	754 10 <b>6</b>	162	å84.
10	ယာ _ု ဝိသ-နိ	500.00	<b></b>	•••	857.00	•••	••	యా గ్రామం మెరక, కల్లం, కల్లే శాస్త్రు రూ 6,188-15-0 లు యూ గ్రామంలో మెరక రేజడి భూములు కలకు. బాటిలో (పల్లి, కంది, మిర్చి, కండును.
11	సోమకరం	40.00	270 2 8	6 12 0	752.00	8,956 2 2	5 4 2	యా గామం కల్లం భూములు చెర్వు సీటి కల్ల వరి కండును. మొరకొరేకర్లలో శకత్తి, కండి, మిర్వి కండునుం

Jaggampeta]	LAN	LANDHOLDERS' STATEMENTS-PART IV	ERS.	STATE	MEN	rs—p,	ART II			75
\$ \\ \\ \\ \\ \\ \\ \\ \\ \\ \\ \\ \\ \\		50 50 4 50 4 50 50 50 50 50 50 50 50 50 50 50 50 50	ر ج آه	યો ક.	٠. کر	ల్ల రు హ	6-8	<del>5 6</del>	is S	

18 క్షకరం 198.00 4,715 4 0 24 6 11 896.50 1,960 10	0 4 15		రూ, 4,886-9-5 లు, మరక గడు భలా నుళ్ళ, గంటి ఉలవలు పండున. యూ గామం పల్లం, భూములు కటి నీటివల్ల వరి, చెటుకు, ఆరటి, ఇసుప సన్నా, మరక, కర్లలో (పత్తి, కంది,
Co			యా గామం కల్లం, భూములు కోటి సీటివల్ల జరి, చెఱుకం, ఆరటి, శసుప
14 Total 217.00 2,785 4 4 12 13 4 581.00 1,826 4	6 2 4		మిర్చిస్తే పండును.
		l 6	యా గామం కల్లం భూములు చెర్వ గీటివల్ల కండును. మెరక గర్వులో నుభ్వ, గంటే, ఉలవ, చోడికండును.
15 కేశంకేట 288.00 2,878 1 1 9 15 11 157.77 250 0	0 19	4	å€.**.
16 గాల్లలగుంట 175 00 375.00			యా (గామం మెరక, భల్లం, కలసిన శిస్తు రూ. 1,009-14-4 లు భంటలు హై భకారం భండును.
17 ಮೃತಿಕ್ಕ್ 98.00 652 8 5 6 10 6 552.00 1,016 0	8 1 13	3 6	యా గామ కల్లం, ఖాములు చౌర్య గీటి ఇంజ్ల వరి కండును. మొరక గరువుల
			లా నుభ్వ, గంపు, ఉలఙలన్నూ, మొరకి రేవళ్లలో (చత్తి, కంది, మిస్ప స్త్రీ మండును.
18 గురప్పారం 75.00 331 7 8 4 6 9 514.00 1,071 9	8 2 1	4	పల్లం, భూములు పై బ్రాకారం చండును. మెరక్ గూర్వులు పై బ్రాకారంచండును.
	11 2 9	9 10	కల్లం భూముల కొన్ని ఏటిగీరు, కొన్న చెర్వు గీటికల్ల కండును చెర్వుగీటికల్ల పరిశండును. ఏటి గీటికల్ల, వరి, చెరు కు, ఆరటి, మొరక గర్వులు, రోవళ్లకూ
			డా ఖన్నది.
20 తాళ్లురు 839-50 293-00	•••		మొరక కల్లం, కలసిన శిస్తు సెన్సు సహా రూ. 4,231-12-2 లు
21 ఇంటర్ల ములా 100.00 220.40	.4 # #		మొరక కల్లం, కలసిన $\frac{1}{2}$ సౌస్సు సహా రూ. $851-5-6$ లు.
			యా రెండు గామములు భల్లం, చెర్వ
	_	_	సీటివల్ల వరి కుండును. మొందక గర్వు లు, వేవక్లుకూడా భృన్నది.
22 ఆప్పలపాలెం 236.56 3,058 8 9 12 15 4 1,950.65 2,406 11	8 1 3	3 9	యా గామం శల్లం భూములు, చౌడ్య సీటివల్ల వరి వండును. పౌరక భూ
			ములు గర్వులు, వాటిలా నుఖ్వ, గం పె, చోడి, తెలవలు వండును.

వయాస్త్రాన్లు	ౖౡమం చేరు.	ఉజ్జాయింపు శల్లం శరిమితి.	<b>కల్లభు శి</b> స్తు.	యకరం 1 కి బామాషా శిస్తు.	ఉజ్జాయింపు మెరక భరిమితి.	పెంరక శ <u>ాస్త</u> ు.	యశరం 1 కి బామాపు ిన్ను.	రిమార్కు_ <b>లు</b> .	76
(1)	(2)	(3)	(4)	(5)	(6)	(7)	(8)	(9)	
		٥.	రూ. ఆ. ై.		۵.	<b>రూ.</b> ఆ <b>. ై</b> .			
23	బ్భోరంపాడం ,,,,	135.40	1,290 2 8	9 8 11	200-44	639 10 9	8 3 1	యా గామం శల్లం భూములు కొర్వు నీటి వల్ల వరి శుండును. మొరక రేవళ్ల లో భత్తి, కంది శుండును.	ES
24	తిరభత్రాజు పేట	25.00	177 0	8 0 9	405.06	854 8 5	2 1 9	యీ గామం కల్లం భూడులు చెర్వసీటి కల్ల కరి కండును. మెరక, గర్వలు, భూడులు నుళ్ళ, గంటె, చోడి, ఉం క కండును.	ESTATES LA
25	జగ్గరావేట	815.00	•••	•••	1,540.52	<b></b>	•••	యా గామం మొరక, కల్లం, కలిగిన శాస్తు రూ 3,884-3-11 లు కల్లం భూ ములు కొన్ని ఏటి సీటికల్లనూ, కొన్ని మొర్క గర్వలు, కొద్దిగారేవళ్లున్నవి.	LAND ACT CO.
26	ಯ್ಮಗಂ <del>ಪ</del> ಿಕಾ	172.50	2,008 15 9	11 10 2	1,076.50	1,951 10 11	1 9 0	యా గాాామం పల్లములు వేరువు నీటివల్ల వరి పండును. పొరక గర్వులు, రేవర్లు	COMMITTEE
27	సీతానగరం	260.00	1,043 6 8	4 0 2	491.00	300 0 0	1 0 0	భున్నవి. జూన్న కూడా కండును. డిటో.	EK
	· -	*		B အားဦးယ စ	₹ాలూఈ.			,	
1	నాయకంపర్లి	268.00	8,023 14 8	11 4 6	1,102.50	2,469 3 1	2 3 10	యా గామం కల్లం భూములు చెరువు నీటివల్ల వరి కండును. మొరక్ గట్వ లలా గంకుల, నువ్వులు, తెలవలు కండును.	[Jaggampeta
2	<b>మాల్ల మీ</b> ల్లి	114.00	1,092 10 6	9 1 8	1,425.50	8,089 15 5	2 2 8	యా గామం చల్లం భూములు మొర్వసీటి చల్ల వరి చండును. మొరశ రేవళ్లలో, మైత్త, కొంది చండును.	npeta.

ಷ.  $\sigma$ . — ಯಾ ಹಾಸ್ಟ್ ಟು ಭಕ್ತ ತಾರ್ಗೆಯ ಭಕ್ತತ್ತು ಕರ್ಷಸರಿಂವಿ ಕರಿಮಿಕುಲು ವೆ. ಸುಡಿಕುಯಿಕಡಿ,

2 వ ్రహ్మ్. 2 వ ్రహ్మ్. 4 జగ్గం పేట 4 and 4 జున్స్ట్ బ్లూ 4 కుమ్మాల్లు కుమ్మ్ కుమ్మ్ కుమ్మ్ కుమ్మ్ కుమ్మ్ కుమ్మ్ కుమ్మ్ కుమ్మ్ కుమ్మ్ కుమ్మ్ కుమ్మ్ కుమ్మ్ కుమ్మ్ కుమ్మ్ కుమ్మ్ కుమ్మ్ కుమ్మ్ కుమ్మ్ కుమ్మ్ కుమ్మ్ కుమ్మ్ కుమ్మ్ కుమ్మ్ కుమ్మ్ కుమ్మ్ కుమ్మ్ కుమ్మ్ కుమ్మ్ కుమ్మ్ కుమ్మ్ కుమ్మ్ కుమ్మ్ కుమ్మ్ కుమ్మ్ కుమ్మ్ కుమ్మ్ కుమ్మ్ కుమ్మ్ కుమ్మ్ కుమ్మ్ కుమ్మ్ కుమ్మ్ కుమ్మ్ కుమ్మ్ కుమ్మ్ కుమ్మ్ కుమ్మ్ కుమ్మ్ కుమ్మ్ కుమ్మ్ కుమ్మ్ కుమ్మ్ కుమ్మ్ కుమ్మ్ కుమ్మ్ కుమ్మ్ కుమ్మ్ కుమ్మ్ కుమ్మ్ కుమ్మ్ కుమ్మ్ కుమ్మ్ కుమ్మ్ కుమ్మ్ కుమ్మ్ కుమ్మ్ కుమ్మ్ కుమ్మ్ కుమ్మ్ కుమ్మ్ కుమ్మ్ కుమ్మ్ కుమ్మ్ కుమ్మ్ కుమ్మ్ కుమ్మ్ కుమ్మ్ కుమ్మ్ కుమ్మ్ కుమ్మ్ కుమ్మ్ కుమ్మ్ కుమ్మ్ కుమ్మ్ కుమ్మ్ కుమ్మ్ కుమ్మ్ కుమ్మ్ కుమ్మ్ కుమ్మ్ కుమ్మ్ కుమ్మ్ కుమ్మ్ కుమ్మ్ కుమ్మ్ కుమ్మ్ కుమ్మ్ కుమ్మ్ కుమ్మ్ కుమ్మ్ కుమ్మ్ కుమ్మ్ కుమ్మ్ కుమ్మ్ కుమ్మ్ కుమ్మ్ కుమ్మ్ కుమ్మ్ కుమ్మ్ కుమ్మ్ కుమ్మ్ కుమ్మ్ కుమ్మ్ కుమ్మ్ కుమ్మ్ కుమ్మ్ కుమ్మ్ కుమ్మ్ కుమ్మ్ కుమ్మ్ కుమ్మ్ కుమ్మ్ కుమ్మ్ కుమ్మ్ కుమ్మ్ కుమ్మ్ కుమ్మ్ కుమ్మ్ కుమ్మ్ కుమ్మ్ కుమ్మ్ కుమ్మ్ కుమ్మ్ కుమ్మ్ కుమ్మ్ కుమ్మ్మ్ కుమ్మ్ కుమ్మ్ కుమ్మ్ కుమ్మ్ కుమ్మ్ కుమ్మ్ కుమ్మ్మ్ కుమ్మ్ కుమ్మ్ కుమ్మ్మ్ కుమ్మ్ కుమ్మ్ కుమ్మ్ కుమ్మ్ కుమ్మ్ కుమ్మ్ కుమ్మ్ కుమ్మ్ కుమ్మ్ కుమ్మ్ కుమ్మ్ కుమ్మ్ కుమ్మ్ కుమ్మ్ కుమ్మ్ కుమ్మ్ కుమ్మ్ కుమ్మ్ కుమ్మ్ కుమ్మ్ కుమ్మ్ కుమ్మ్ కుమ్మ్ కుమ్మ్ కుమ్మ్ కుమ్మ్ కుమ్మ్ కుమ్మ్ కుమ్మ్ కుమ్మ్ కుమ్మ్ కుమ్మ్ కుమ్మ్ కుమ్మ్ కుమ్మ్ కుమ్మ్ కుమ్మ్ కుమ్మ్ కుమ్మ్ కుమ్మ్ కుమ్మ్ కుమ్మ్ కుమ్మ్ కుమ్మ్ కుమ్మ్ కుమ్మ్ కుమ్మ్ కుమ్మ్ కుమ్మ్ కుమ్మ్ కుమ్మ్ కుమ్మ్ కుమ్మ్ కుమ్మ్ కుమ్మ్ కుమ్మ్ కుమ్మ్ కుమ్మ్ కుమ్మ్ కుమ్మ్ కుమ్మ్ కుమ్మ్ కుమ్మ్ కుమ్మ్ కుమ్మ్ కుమ్మ్ కుమ్మ్ కుమ్మ్ కుమ్మ్ కుమ్మ్ కుమ్మ్ కుమ్మ్ కుమ్మ్ కుమ్మ్ కుమ్మ్ కుమ్మ్ కుమ్మ్ కుమ్మ్ కుమ్మ్ కుమ్మ్ కుమ్మ్ కుమ్మ్ కుమ్మ్ కుమ్మ్ కుమ్మ్ కుమ్మ్ కుమ్మ్ కుమ్మ్ కుమ్మ్ కుమ్మ్ కుమ్మ్ కుమ్మ్ కుమ్మ్ కుమ్మ్ కుమ్మ్ కుమ్మ్ కుమ్మ్ కుమ్మ్ కుమ్మ్ కుమ్మ్ కుమ్మ్ కుమ్మ్ కుమ్మ్ కుమ్మ్ కుమ్మ్ కుమ్మ్ కుమ్మ్ కుమ్మ్ కుమ్మ్ కుమ్మ్ కుమ్మ్ కుమ్మ్ కుమ్మ్ కుమ్మ్ కుమ్మ్ కుమ్మ్ కుమ్మ్ కుమ్మ్ కుమ్మ్ కుమ్మ్ కుమ్మ్ కుమ్మ్ కుమ్మ్ కుమ్మ్ కుమ్మ్ కుమ్మ్ కుమ్మ కుమ్మ్ కుమ్మ్ కుమ్మ్ కుమ్మ్ కుమ్మ్ కుమ్మ్ కుమ

			_	_	••	-	
రూ.	<b>e</b> .	<u>.</u>					
50	9	4					క్నాటాభులపల్లి.
46	13	3					బూర్గుపూడి.
10	4	0					శివారుపాలెం.
87	15	5					గౌనేడి.
12	11	9	•				మామిడాడ.
12	7	9					సోమవరం.
14	5	7				• • •	మల్లెఫాల.
26	1	5					్డ్రేష్టవరం.
: 1	8	10					సీతం పేట.
6	8	10					మ్మరిపాక్.
27	10	6					రామవరం.
4	0	6					తిరుపత <del>ి రా</del> జాపేట.
18	3	8					జగ్గం పేట.
278	15	10					

N.B.— ಯಾ ಪಯಿನ ಕನುಪರವಿನ ಮಾತ್ರಂ ಅಯ್ ಸ್ಥಾಮಮುಲಯುತ್ತು ಕಕ್ಷುಪಯಿನ ವರವಳ 1 ಕೆ ಆನಸಾ దా 4 బకు 8 పైలు చెప్పన వాసూలు.

3 వ $\lfloor x \neq y \rfloor$ .

	(, , , , , , , , , , , , , , , , , , ,	· ,	eo %		- <b>.</b>
వరుస ౌనెంబరు.	్రగామం చేరు.		<b>කිරා</b> නු <b>නා.</b>	ఏటి కాలువలు.	కురిమిట్ల.
			(3)	(4)	(5)
(1)	(2)		2	12	(5) 8
1	కాటాభలచల్లి		ĩ	17	1
2	బూర్లు ఫూడి, పాలెం		•	5	
8	ਨ⁴ ਲੈਂਫ	• • •		Ð	
4	<del>ాజ ప</del> ూడి	••	6	•••	- • •
5	మల్లెసాల	•••	4	• • •	• • •
6	మ న్యంచారిపాలెం	• • •	6	•••	• • •
7	గో బంద పురం	• • •	8	•••	
8	<u>ယာ_{ပြီ} အ</u> န		2	•••	• • •
9	<del>మా</del> మి డాడ		5	1	•••
10	క్షిక్షకరం			7	
11	<u>ම</u> ං ස්ථාන		6	1	
12	సీశం పేట		1		
13	గొల్లలగుంట		2	•••	•••
14	మ్మరిపాక్		2	1	***
15	พงชาว ออ		2	2	•••
16	లామవరం		2	4	2
17	ఉప్పలపా రెం		5		
18	శాహ్లరు		3	•••	
19	బ్రాలు		4		
20	జగ్గంపేట		8	1	
21	ದ್ಯ ಕಂಡಾ ಕಾ		3	_	•••
22	య్మరంపారం సీతానగరం	•••	1	•••	•••
28	త్రిరు <b>చత్రా జూ</b> వేట	•	i	•••	• •
40	900 99 0-8- 50	. • •	•	• • •	• • •
A	. J T) == = = = = = = = = = = = = = = = = =		64	51	12
A. a.i	nd D တားညီလာသည္ခရ	•••	0 %	01	12
			D == =4		
•			Bangsen e	9 <b>.m.</b> 80	
1	నాయకంతల్లి		8	• • •	•••
2	<b>జాం</b> ల్ల మి <b>ల్లి</b>	• • •	8	•••	***
				******	-
	B రాంక్ట్రామ మాత్రం	•••	6	• • •	•••
			<del></del>		

11 Q-PART IV-20

8 వ (పశ్న. ్రీ జగ్గం పేట A and D డిబ్బేట్స్ తాలూకున్నూ, B యెబ్టేటు తాలూకున్నూ, జలాభారముల మరమ్మత్తు స్టేటు మెంటు.

వరుస్తారింబరు.	భస్త్రీ తప్పీళ్లు.	చెరుళ్రలకు మరమ్మత్తు.	కురిమిర్లు, శాలవ మరిమృత్తులు, వాలంక మరమృత్తు సహే.	యోలేటి సీటివ <b>ంతులు,</b> ఆప్పారాయసాగరం కొలవ ము <b>జ</b> రాలు. సీడకట్టు సహాం.	ఆన్ని బాపతుల మరమ్మత్తు మొత్తం.	రిమార్కు అు.
(1)	(2)	(3)	(4)	(6)	(7)	(8)
		రూ. <b>ఆ.</b> ై.	<b>హా. ఆ. ై</b> .	రూ <b>. ఆ. ై</b> . రూ. ఆ. <b>ై</b> .	రూ. ఆ. 🥦.	(8) ESTATES
				f A and $f D$ ఉంస్టేట్స్ తాబాకు.		
1 2 3 4 5	1842 1843 1844 1845 1846	1,811 12 0 791 9 0 5,976 14 7 18,049 7 4 6,994 5 3 28,124 0 2	1,465 15 6 2,323 10 8 2,208 5 6 4,709 3 8 3,673 0 7	454 12 0 424 12 8 598 9 4 424 12 8 458 9 6 424 12 8 634 0 0 424 12 8 599 9 0 424 12 8 2,740 7 10 2,123 15 4	3,657 4 2 4,138 9 3 9,061 10 8 18,817 7 8 11,691 11 6	సాలు $1$ కి Average ్రకారం మరమ్మత్తులకు $N$ రాలు $1$ కి Average ్రకారం మరమ్మత్తులకు $N$ రాలు $1$ కి $1$ కి $1$ కి $1$ కి $1$ కి $1$ కి $1$ కి $1$ కి $1$ కి $1$ కి $1$ కి $1$ కి $1$ కి $1$ కి $1$ కి $1$ కి $1$ కి $1$ కి $1$ కి $1$ కి $1$ కి $1$ కి $1$ కి $1$ కి $1$ కి $1$ కి $1$ కి $1$ కి $1$ కి $1$ కి $1$ కి $1$ కి $1$ కి $1$ కి $1$ కి $1$ కి $1$ కి $1$ కి $1$ కి $1$ కి $1$ కి $1$ కి $1$ కి $1$ కి $1$ కి $1$ కి $1$ కి $1$ కి $1$ కి $1$ కి $1$ కి $1$ కి $1$ కి $1$ కి $1$ కి $1$ కి $1$ కి $1$ కి $1$ కి $1$ కి $1$ కి $1$ కి $1$ కి $1$ కి $1$ కి $1$ కి $1$ కి $1$ కి $1$ కి $1$ కి $1$ కి $1$ కి $1$ కి $1$ కి $1$ కి $1$ కి $1$ కి $1$ కి $1$ కి $1$ కి $1$ కి $1$ కి $1$ కి $1$ కి $1$ కి $1$ కి $1$ కి $1$ కి $1$ కి $1$ కి $1$ కి $1$ కి $1$ కి $1$ కి $1$ కి $1$ కి $1$ కి $1$ కి $1$ కి $1$ కి $1$ కి $1$ కి $1$ కి $1$ కి $1$ కి $1$ కి $1$ కి $1$ కి $1$ కి $1$ కి $1$ కి $1$ కి $1$ కి $1$ కి $1$ కి $1$ కి $1$ కి $1$ కి $1$ కి $1$ కి $1$ కి $1$ కి $1$ కి $1$ కి $1$ కి $1$ కి $1$ కి $1$ కి $1$ కి $1$ కి $1$ కి $1$ కి $1$ కి $1$ కి $1$ కి $1$ కి $1$ కి $1$ కి $1$ కి $1$ కి $1$ కి $1$ కి $1$ కి $1$ కి $1$ కి $1$ కి $1$ కి $1$ కి $1$ కి $1$ కి $1$ కి $1$ కి $1$ కి $1$ కి $1$ కి $1$ కి $1$ కి $1$ కి $1$ కి $1$ కి $1$ కి $1$ కి $1$ కి $1$ కి $1$ కి $1$ కి $1$ కి $1$ కి $1$ కి $1$ కి $1$ కి $1$ కి $1$ కి $1$ కి $1$ కి $1$ కి $1$ కి $1$ కి $1$ కి $1$ కి $1$ కి $1$ కి $1$ కి $1$ కి $1$ కి $1$ కి $1$ కి $1$ కి $1$ కి $1$ కి $1$ కి $1$ కి $1$ కి $1$ కి $1$ కి $1$ కి $1$ కి $1$ కి $1$ కి $1$ కి $1$ కి $1$ కి $1$ కి $1$ కి $1$ కి $1$ కి $1$ కి $1$ కి $1$ కి $1$ కి $1$ కి $1$ కి $1$ కి $1$ కి $1$ కి $1$ కి $1$ కి $1$ కి $1$ కి $1$ కి $1$ కి $1$ కి $1$ కి $1$ కి $1$ కి $1$ కి $1$ కి $1$ కి $1$ కి $1$ కి $1$ కి $1$ కి $1$ కి $1$ కి $1$ కి $1$ కి $1$ కి $1$ కి $1$ కి $1$ కి $1$ కి $1$ కి $1$ కి $1$ కి $1$ కి $1$ కి $1$ కి $1$ కి $1$ కి $1$ కి $1$ కి $1$ కి $1$ కి $1$ కి $1$ కి $1$ కి $1$ కి $1$ కి $1$ కి $1$ కి $1$ కి $1$ కి $1$ కి $1$ కి $1$ కి $1$ కి $1$ కి $1$ కి $1$ కి $1$ కి $1$ కి $1$ కి $1$ కి $1$ కి $1$ కి $1$ కి $1$ కి $1$ కి $1$
				B <b>జు</b> స్టేటు తాలూకు.		, ত্র
1 2 8 4 5	1842 1848 1344 1845 1846	6 0 0 34 0 0 726 15 2 1,144 12 8 650 8 6 2,561 14 11			6 0 0 34 0 0 726 15 2 1,144 12 8 650 8 6 2,561 14 11	సాలు 1 కి Average ్రభారం మరమ్మత్తులకు రూ 512-6-2 లు ఆయినది. బెర్వుగర్భములు సాగుబడికి యిచ్చినవి విమిస్త్రీ లేదు.

4 వ భక్న.

్ళి జగ్గంపేట f A and f D డాస్ట్రోట్ను తాలూ గున్నూ, f B డాస్ట్ర్ తాలూ కున్నూ, f 1818 వ ఫసరీ ఆనగా f 1908 వ సంవత్సరం తరువాత రైతీ ల్యాండుగా పట్టాలు యిచ్చిన పోట్ల వనైరా భూముల కబ్సీలు స్టేటుకొంటు.

				చ8మి <b>తి.</b>				
్గామం చేరు.	కటా సెంబర్ల బి వివరం.	భూ ముల వివరం.	್ಷಾಕಕ.	కల్లం.	మొత్తం.	శాస్త్రులు గ శాస్త్రు ముంత్ర		రిమార్కు అు.
(2)	(3)	(4)	(5)	(6)	(7)	(8)		(9)
			۵.	-	۵.	ఈ. ఆ	·.	
ఖూర్గు పూడి.	50, 52, 53.	ఆశవిపోడు, పోళ్లు.	261.72	•••	261.72	95 2	4	
రాజపూడి.	36-108	్రే పోత్రి.	£1.46		21.46	80 15	1	
	109115	ສ້າຊຸ	28.49		28.49	99 8	2	
మామిడా క.	54-121	కొండ పార్లు.	208.85		208-85	400 3	8	
ಮ್ಮರಿಕಾಕ್	24 - 30	పాట్ల	5.60		5-60	16 7	1	
రామవరం	117-120	పార్ల, గయా శీలు.	224.36	• • •	224.36	814 9	9	
To the.	33, 38— 40.	పాట్ల	5.59	•••	5.59	13 13	11	
య్రంపారం.	<b>35</b>	Хохтф	15.00		15.00	12 10	6	
	A and D జుస్టేట	္သည္တန္ဝ	771.07		771.07	1,033 6	6	
			${f B}$ యెస్ట్రేటు.					
နာ-တာနီ ဂဆ်ရွို့	70, 71	<del>ခဲ</del> ံဇ္က်	6.59	<u>.</u>	6.59	7 6	5	

#### 5 **వ** (పశ్_{స్ట్}కు.

#### రెవిన్యూ ఆక్కౌంట్సును గురించి.

ఎస్టేటు తాలూకు ఆన్మి గామములకున్నూ, జిరాయితీ, మెరక, కల్లం భూములకు ఆ సాంవారీగా ఆమర్క ఫొల్లు, బ ఆనగా శిస్తు జాకితాలు, ప్రతి పాలినా తయారుచేయించబడుచున్నవి. మా యెస్టేటు తాలూకు రెవిన్యూ క్షాన్ శిస్తులు వానూలుచేయు ఉద్యోగస్తులకు సముద్దార్లు ఆనే చేరు వాడబడుచున్నది. ఆ సముద్దార్లకు వాక్కాక్టి 88 4, 5 లేక 5, 6 గామములు యేర్పరచి ప్రతి గ్రామముకున్నూ, శిస్తు జాకితాల నమసరించి డిపొండు ప్రశారం ఆయా సములకు సముద్దారీ కెవిన్యూ ఆవర్థాలను వారివల్ల బాయుఖడుచుండును.

దాస్తు వాసూలు ఆయినక్పడు (కతి ౖితుకున్నూ, సముద్దార్ల వల్ల ఆచ్చు రిశీడులు యివ్వబడును. ఆ రశీడులు Counterfoils ను బట్టి సముద్దార్లు వారివద్ద భుడే చితాలలో జమకట్టుకొని వారమునకునాని 10 రోజులకునాని డాస్తు ఆఫీసుకు యిహ్మాలునామా ఫారములలోను, వార్తి చితాలోను మంపించుచుందురు.

ఆ యిచ్చాలునామాల ననుపరించి ఆఫీసులో ఆస్పై గామములకు కెవిన్యూ ఆవర్జాలలో పోస్టు చేస్తూ. అందురు. ఆఫీసులోని కెవిన్యూ ఆవర్జాలున్నూ, సముద్దారీ ఆవర్జాలున్నూ, మతి సాలాఖసన సముద్ధార్లున్నూ, కెవిన్యూ నుమాస్తాలున్నూ, ఈజుఖమాచి కాకీలు లేల్చుచుందురు.

ఆఫీసులో ్థులిస్త్రము జరిగే ఖర్చలకున్నూ, జమలకున్నూ, జమ వర్శద్దు, ఖర్చు వర్శద్దు గలన్ల. వాటిస్ట్రి చిలా ఆవర్థా స్టాన్ కలి రోజున కయారు చేయబడును. రెబిన్యూ ఆవర్థాలున్నూ, మిస్టరేనియ్స్ జమలకు ఆవర్థాలున్నూ కావకువారీగా పోస్టు చేయబడును.

పట్టాటాన్సుఫరు రిజిజ్జర్లు, వడంబడిక దరఖాతుల రిజిజ్జరు, నీటి తీర్వా అవర్జాలు, ఫారెస్టు వైగారా మిస లేనియస్ రెవిన్యూ బాకుతు అవ్యాలు, రెంటు సూటు రిజిజ్జర్లు, శె 112 ను చర్యల రిజిజ్జర్లు, శివిలు సూట్సు రిజిజ్జర్లు, శివిలు చేయబడును.

ఆస్ని బావతుల జీతములకున్నూ, ఆక్స్ టెన్స్ రోల్పు జీతముల బిల్లులుకూడా తయారు చేయబడును.

మరమృత్తులు ఇ $\overline{\chi}$ ాలకు యిక్కించే ఆడ్వాన్స్ సొమ్మలకు ఆడ్వాన్స్ చీఠా ఆవర్థాలుకూడా శయారుకాబడు చుండును.

6 వ (పశ్న. (4) జగ్గం కేట A, B and D డాస్ట్రేట్స్ తాలూకు రెవిన్యూ డిమేండు వానూలు స్టేటు మెంటు. 1346 వ ఫస్త్రీ.

1040 \$ 450.													
వరుస ఫైంఖరు.	్రామం చేరు.		డి మేలక	మేలడు.		వాసూ	వాసూలు.		రిమార్కు_లు.				
			రూ.	ಆ.	3.	యా.	€.	<b>3</b> .					
A and D ఎస్టేట్సు.													
1	<b>క</b> ్టావులపల్లి		15,030	14	11	14,559	8	7					
2	ఖూర్లు ఫూడి		12,920	8	0	11,000	8	4					
3	ಬಾಗಿಕಿಗೆ ಫೇರೆಂ		2,789	7	8	2,573	5	5					
4	గోనిడ		10,319	5	7	9,004	15	2					
5	రాజాపూడి		8,189	15	2	7,821	8	7					
6	మల్లెసాల		6,307	6	7	5,229	1	11					
7	మన్య౦జారిపా 🕏		4,177	2	10	3,536	8	8					
8	గోవిండ పురం		2,712	7	5	1,973	15	2					
9	కొండబాళ్ల ముఠా		1,054	11	8	948	8	4					
10	ಯ್ಮ ರಿವಾಕ		6,474	10	11	1,998	18	5					
<b>1</b> l	స్థామవరం		4,473	13	11	3,302	14	11					
12	్రకిష్ణవరం	• • •	7,070	7	7	5,479	5	10					
13	మామిడాడ		4,621	6	1	8,741	1	4					
14	<b>ఉ</b> ప్పలపా లెం	•••	5,726	8	1	4,711	12	4					
15	కాళ్లూరు		4,231	12	2	8,241	10	7					
16	వంటర్ల్ల ముఠా		851	5	6	592	1	6					
17	బ్ '్రంపాలెం		2,035	6	2	1,829	11	8					
	తిరుపత <del>ి రా</del> జు పేట	•••	1,190	4	2	988	2	8					
19	<b>ಜ</b> ಗ್ಗ <b>ಿ</b> ಪೆಟ		4,274	5	0	8,687	5	9					
20	නවඇ කිනුරිර	• • •	923	0	10	397	8	11					
21	ా సీశం పేట	• • •	3,322	5	6	2,646	3	9					
22	<b>కా</b> ం డేగుల	•••	4,295	0	4	3,486	4	4					
23	గాల్లలనుంట	•••	1,114	0	4	993	0	5					
24	మ్మరిపాక	•••	1,787	13	1	1,466	0	4					
25	- గురప్పాలం	•••	1,484	9	10	1,179	5	5					
26	ాయవరం		8,215	12	8	6,080	2	6					
27	య్రంఫాెం	•••	4,112	9	3	8,835	4	11					
	సీతా <b>న</b> గరం		1,516	15	11	1,249	2	7					
	<u>హుత</u> ్తం		1,31,223	13	9	1,07,558	12	4					
B ఎస్టేటు.													
1	ನ್ ಯ ಕಂಕಶ್ಲಿ	•••	5,801	2	4	4,899	12	ı					
2	<u>ಹಾಲ್ಲ</u> ಮಿಶ್ಲಿ	•••	4,424	1	9	4,029	8	9					
	<u> </u>		10,225	4	1	8,929	4	10					

7 వ స్థుశ్మ.

్ట్ జగ్గం పేట A and D ఎస్టేట్స్లు, B ఎస్టేట్స్ గాబముల తాలూకు జిగాయితీ రహితులలో ఆమర్క్ ముబ చేసినవారి సంఖ్యయున్నూ, కారక, పల్లం భాముల పరిమితిస్త్రీ, తెలువు స్టేకు పొంటు.

~ * * *			ఆమరకం చేసిన	శల్లం	మేరక								
వరుస సెంబరు.	ైగామముల చోర్లు.		శట్టా <b>డార్ల</b> స <b>ాఖ్య</b> .	<del>చ</del> ిల్లం భరిమితి.	చరమితి.	రిమార్కు_లు•							
			_	۵.	۵.								
A and D ఎస్టేట్సు.													
1	<b>క</b> ్టాభలశక్లి		10	80.00	40.00								
2	బూర్ <del>గ ప</del> ూడి	•••	24	123.00	71.50								
3	₹ <b>ಪ್</b> ರುವ್ ರ೦	•••	2	19.00	• • •								
4	గో సీడ	•••	14	156.00	108.00								
5	· రాజ <b>ా</b> భాడి		28	121.00	175.00								
6	మల్లెనాల		23	48.00	270.00								
7	మన్యంబారిపా 70	•••	9	47.00	121.00								
8	గో బందవురం	•••	7	11.86	28.75								
9	ငယ္စ <del>ုစီဆ</del> ံနိ		11	79.00	51.00								
10	<del>లి </del> మవరం		9	•••	182.40								
11	<b>మామిడా</b> డ	•••	11	22.78	98.44								
12	్రక్షిష్ణ సరం	•••	10	59.00	64.50								
13	<del>రా</del> మనరం		10	43.75	•••								
14	గొల్ల లగుంట		4	• • •	148.00								
15	సీతం పేట	•••	1	•••	170.00								
16	<b>ఉ</b> ప్పలపా లెం	•••	5	•••	120.00								
17	<b>తాళ్లూ</b> రు	•••	4	***	27.60								
18	బొ ₍ రంపా <b>ె</b> ం	•••	8	1.20	6.00								
19	<b>ဏ်ျှၓ၀</b> အ•	•••	20	115.90	132.00								
20	<b>है ख</b> ैर ४४०	•••	8	181.00	469.00								
	<i>စာ</i> ာ <u> စ</u> ိုဝ	•••	213	1,048.99	2,283-19								
				<del></del>									
			B ఎస్టేటు.										
1	నాయకంపల్లి		15	21.65	45.50								
2	ಹುಲ್ಲ ಮಿ <b>ಲ್ಲಿ</b>	•••	<b>9</b> —	17.87	130.50								
	<i>ක</i> දුර	•••	24	89.52	176-00	•							
	п <b>Q—</b> РАКТ IV—21				<del></del>								

_		ત્ર્યું.				ుస్సెంఖరు, గావతులు.		ారీయి.		రిహా ర్క్షులు,
3	ఇగ్గం పేట A and D రాజు రోట్లను కెలియనే	***		గ్లాసు క్లు		(1)		(2)		(8)
	జరుస్తాంబరు,	_	~p <del>io</del> ,	రిమా	26 aw	တို့ နှုံ့စုသ စာဝ	à	1 0	0	• •
	రాభతులు.	- ర్జత్తు,			27 ಕ	I ≊∙ ఐఘ≿ర్థలు బం	8	1 8	0	
	(1)	(2)		(3)		1 5.				
1	వంట $\overline{a}$ ర్క (బార్క $\widehat{\phi}_{s}$ క్కి బండి $1$ క్కి	0 12	0			ికి. 1 కి.		2 0	0	
2	వంట చెరుకు ఈ తాలు ఖండి 1 కి.	1 0	0			ంటి కోలలు ఖం 1 కి.	්	2 0	0	
8	చింత కలప బండి 1	0 14	0			ກ <b>ື່ນ</b> ນວ໕ 1 <b>6</b> .		4 0	0	
	§.	4 6	0		gi sz	ందటిపోటి బొం బండి 1 కి.	<b>%</b>	2 0	4)	
	వొడురు ఖండి 1 కి. వొడురు కరశ ఖండి 1	4 Ø 1 19	0		32 ng	ຊຸ <b>ວນ ນ</b> ວ໕ 1 ຊື້.		2 0	0	
	8.	~ **	-		<b>3</b> 3 5	ည်းကား စဝင် 1 ရီ	•	2 0	0	
6	ముళ్లకంభ ఖండి 1 కి.	0 6	0		පී∔ නි	i i Bou ceck		2 8	•	
	ಕ್ಷಾನ ಕಂಪ ಏಂಡಿ 1 ಕಿ.	2 0	0	}	35 v	ີ່ ຮວສ <del>ອະ</del> 1 ຮີ.	<b>.</b>	0 1	Ô	
8	బడితెలు ఒండి 1 కి.	1 8	0		86 ಭ	్చికంక హూఫు	1	0 0	6	
	కుంకుడు కాయలు	0 4	0		87 .s	్. • త్రమంచం 1 క	1	Λ 1	Ω	
	ఖండి 1 కికుం. 24,25 లు				_	a Common ny		0 4	ő	
10	చింతపండు మణుగు 1 కి.	0 1	0	ļ :	39 <i>a</i> :	1 కి. ప్రేశ్ జావడి	1	0 2	9	
11	වීඛ නාවාර 1 🕏	0 6	0.			š.				
12	ಮಯಿನಂ ಮಣುಗು 1 ಕೆ.	0 8	, <b>0</b>		40 దు	్ప్రీక్ష్మాలు వైగా మణుగు 1 కి.	<del>-</del>	0 1	0	
13	ఫల్లలు కావడి 1 కి.	0 0	6		41 e	ర్లికంభ ఖండి 1	ŝ.	0 6	0	
14	పుల్లలు పూరాపు 1 కి. పొడురు ఈడిక 1 కి.	0 0	8		42 మ	್ಟ್ ಇತ್ತಿಗೆ	ಬ	0 4	Ò	
15	వెదురు ఈడిక 1 కి.	0 0	6			か, 1 %.				
	బొగులు శావడి లేక బండి 1 కి.				43 <del>y</del>	-17 ని పడితెలు ఏ 1 కి.	a a	1 8	0	
17	కొండ తంగోడు క్ర లు ఖండి 1 కి.	2 0	0.		44 <del>\$</del>	న్నపూరాయు : డి1 కి.	00	0 6	Ò	
18	చెరుకు గానుగకంప బండి 1 కి.	0 8	0		45 r	వ్వల క్రలు ఖం 1 కి.	a	1 8	0	
19	ాతి గోలెములు బం	2 0	0		46 —	8 XA 1 8		0 υ	6	
	2 1 s.		_			డి లేట్ట్ల 1 కి. అతముగ్గు శావడి		0 0	6	
20	రాత్మింభములు బం డి 1 కి.	1 0	. 0			<b>\$.</b>	-	- •		
21	వీడే రార్లు అండి 1 కి.	0 12	0			తిముగ్గు <b>గంప</b> 1		0 0	8	
22	మలుపురాయి బండి 1 కి.	0 12	0		49 భ	కసక్రలు బండి కి.	1	2 0	0	
23	శారురాయి బండి 1	0.4	0			্রী রিক্স 1 है.		1 0	# 0	
	8.					ను×చక్పు బా⊅ }ీ.	مڌ	<b>U 1</b>	U	
24	దుసలాంచేర్వు మాణ గాశం 1 కి	A 1	0			'ి. చక్పూ అస్తా	1	0 4	0	
25	కొత్తూరు మెట్ట్ల కంక ర బండి 1 కి	0 2	0	'		8.				

## . 10 ৰ ধ 📜 :

 $\hat{\phi}$  ဆင်္ဂဝ $\hat{p}$ န္နာ A and D အာ္ဂ်ာလာ နာမာနှန် Home-Farm Lands တာန $\hat{p}_{\mu}$  ရည်လ စိုဆိုး

రూ 135 0 0 y్టార్లు y

15 0 0 हि 27 రు A పట్టా సుర్యాలడుర్బులవంపుజాటా. దీఫినే బత్తాయిలోట లంక ఆగ్లి శౌన్నదర్లు, ప్రశ్నమిగి రాష్ట్ర, 2 లు.

40 0 0 78 80 ರು ಪಟ್ಟ್ ಸೆರಮ್ಸ್ರಕ್ ಟ ಆ ಸೆ ಪದಿಂದ್ ಡ್ಡಿ ಸರುವು, ಕನ್ನ್ಯಾರ್ಯ ಸಂಭ ಸರುವು ಆ ಸೆವ ಯುಪೆ ಖಂಸಾಳ್ ಕ್ ಟ ಯ 80 ಲು.

185 0 0 ವರ 4.

59 గి 0 మార్లు పూట నె 46 రు పట్టా తాటివొడ్డిగరువు, య్రక్షుచేను, ఖౖడాయకంపు, తాటివొడ్డి పంపు ఖ $\overline{\chi}$ ా గరువులు, య 25 లు.

59 0 0 శిస్తు. 141 0 0 ఆజరాజ. ———— రేయు శిస్తు.

2 4 2 రాజాపూడి. నె 36 రు పట్టా బాఖలా పాటి పెరడు. యీ భూమి చిలుకూరి నర్సమ్మ కు పట్టాయిచ్చి వేయక మైనది.

70 0 0 თაცხითი ში.

20 0 0 \$ 32 & sky.
20 0 0 \$ 33 & sky.
80 0 0 \$ 34 & sky.
70 0 0 \$ 36.

గర్వు బోర్డు రాముడు మెర్వులా మల పంపు ఆధి గమా జు భ్రస్త్రది. యికే ఇత్తరాజుగారు, జరి రాజు గారి తోకులు. రోడ్డు యివతల, ఆవశల భ్రస్త్రవైవి. య. 55 లు.

528 0 0 సీతాగగరం నె 1 రు పట్టా ఫీఢేళుఖంపు యా. 100 లు మెరక పల్లములు. యా పంత కైరాతీ స్థతముకు యిచ్చివేసిశారు.

794 4 2 మృత్తం కాస్తు.

Madgole estate.

Demand posting statement of Rajalanchanams payable by several muttadars and group pattadars of Hill Madgole muttas lying in Paderu firka for fasli 1346.

Serial number.	Name of the m group.		or.	Tamarind.	Jack fruits.	Pumpkin'.	Mangoes.	<b>9</b>	Chama rice.	Palegn nda.	Cheekayl.	Boney (kunchams).	Ghes.	Kiger.
(1)	(2)			(3)	(4)	(6)	(6)	(7	(8)	(9)	(10)	(11)	(12)	(18)
			. 1	KAVIDI9.	KAVIDIS.	KAVIDI	B.	¥166.			VIBO.			KUN-
						35	. <b></b> =	_						CHAMS.
	1 ddumanda						OLE TANA				_			
1 1	Addumanda Sanyasammapa	lem.	••	••	6 8	12 8 8	••	2 4	::	::	2	• •	• • •	••
1 <u>4</u> 3 4 5	Gaduthuru Dokuluru	.::	::	••	4	6	••	8	••	• •	8	• •	••	
<u>4</u> 5	Gangarajumadı Gemmili	gole 	• • •	••	10 6	10 10	•••	• •	••	• • •	••		••	••
6 6▲	Ginnelakota Nadımivada		• • •	• •	••	••	••	8		• •	••		••	
7	Gondila 🕠		• •	• •	4	ž	300	4	::	::		• • •	• •	4
7 <u>▲</u> 8	Sampila Guttulaputlu	• •	::	• •	4 5	8 10	••	4	••	• •	4	• •	• •	
9	Kilagada	• •	• •		12	12	10 kavi.	4	• •	5	4	1	• •	"
10	Kumudupalii Kinchumanda	::	• •	••	в		• •	4	••	• •	4 2	••	••	4
11 12 18	Kodapalli	::	• •		5	5		. 4	••	••	4	••	••	4
18 14	Lagisipalli Burja Egasonat	a and I	Olga-	••	5 8	8 16	.400	4	• •	• • •	4	• • • • • • • • • • • • • • • • • • • •	••	4
15	sonaba. Gattu <b>m-Korra</b>				6	12								
16 17 18 19 20 21 21 21	Kilagada Lochila	• •	••	••	12 5	12 10	10	4	••	5	. 4	1		
18 18	Neclamputu Pattum	• •		• •	5	10	::		• •	::	••	••	::	••
20	Paderao and Ba	risingi	::	•••	5	6	300	•••	••	•••	• • •	•••	••	•••
21 214	Rudhakota Koravangi	• •	• •	::	5	10	::	8 4	••	• •	••	1	••	8 2
22 28	Solabham Sukuru and Bar	analli	• • •	• •	5 10	10 26	1,000	••		• •	••	••	• •	
28 23A 24 25 26 27 28 29 30	Mattam Sindeputu		::	••	-6	12	• •		••		• •	••	::	: <i>:</i>
25	Vanjangi	• •	• •	• •		8	••	8	::		8	::	•••	
26 27	Vanjari Vantala	• • •	::	::	8 6 5	8 10	••	• • • • • • • • • • • • • • • • • • • •	••	••		••	••	••
28 29	Uppa Yengada	••	• •	• •	5 5	12 10	••	••	••		••	• •		**
30	Yirudupalli	••	••	••	5	5	kavi.	4	••	• • •	4	::	::	2
81	Sujankota	••	••	5	10	10	15	4	5	8	4	. 2	. 6	••
31A	Talabirada					2	kavi.		puttis. k		18. K	ınchams.	Kunchan	n. 
81B	Doduputu					٠.		1	tunchams.	•				
310 31D	Panasa Valibiri	::	••	••	• •	1	• •		5 1	••	••	• •	••	5 <b>5</b>
31E	Godugulaputu					2		1	kunchams.	. 2		• • •		10
314	Sunnapukota of	Kilaga	da ada	• •	2	4 2	••	Ē	• •	5 1	2		••	
31 <i>6</i> 32	Karrimukhiput Aradakota	Or Terroré	ierre.	::	·· 5	10	600	1 2	••	*	2	••	••	Б 10
32A 82B	Mandiba Gamparayi	• •	•••	::		10 10	400	8	••	::	8	1	• •	Б
320 32D	Sirasupalli Seekari		• •	••	5 8	10 6	2 kav	7	••	••	1	::	• •	
82 <i>b</i>	Duggam group	of Suku	ru	••	3 5	10			•••		1 basket.	::	::	::
32c	Ukkuruba group	of Suk	curu	••	5	10 2			• •	••	••			• •
32d 32e 32/	Pedagaruvu gro Santhari group	of Suku	iru.	••	. 6	12	**	•••	••	•••	••	• • •	•••	••
32f 32g	Pathakota group Balroda group (			• •	7	14	• •	••	• •	• •	• •	• •	• •	• •
33	Sobhakota Kodela	• •	·:: }											
33 <b>A</b> 33B	Konthelu	• •	::}	••	15	30	••	••	••	••	• •	••		
330 33D	Dulgummidi Bhurenu		٠. ʃ		E	••	400							
34 34a	Minumulura Thumpada	::	::	••	5 3	10 6	400	· · · 4	• •	••	8	••	••	••
34B 340	Vanampalli Thamarapalli	••	• •	••	3 2 5	6 4	500 300	8	••	••	8 8	• •	••	4
35 36	Bakuru Siviti	• •	••	••	5 2	4 5 4	400	•••	••	••	••	••	•••	- 4
36A	Paderumuttah G				1	4 2 2	• •	2 2	• •		2	• •	••	≰
36P 360	Panasapalli Gab Bheemasingi Ga		::	••	1 2	4	••	2	••	••	2	::	::	4
						F		••						
	_			_		TORD	TAB							
87 87A	Devapuram Ayimada	::	••	8 2 5	::	2.	1,000	• • •	::	••	••	::	••	• •
37a 38	Salugu Jarrakonda	• •	• •	5 1	8	5 4	1,000 500	••	••	• •	••	• • •	••	••
89	Pedakota · ·		••		4	4	600 600	••		••	•••	••		
40	Pinakota	••	٠. ،						5 puttis		58 viss.			
		Total	••	16	271	498	8,210 and 82 kavidis.	105	and 11 kuncham	21 	and 16 backets	6	5	112

Demand posting statement of Rajalanchanams payable by several muttadars and group pattadars of Hill Madgole muttas lying in Paderu firka for fasli 1346—cont.

Serial number.	Name of the mu group.	i <b>ttah</b> g	o <b>r</b>	(14) Brooms.	(5) Mustard.	(16) Gerilo.	(17) Sweet granges.	(E) Plantain bunches.	(61) Goats.	ක්දූල් ක්දූල් (20)	(B) 함 해당 한 자.	B OW F WKOW.	(జా రచీర.	次 分 次 た (24)
1	Addumanda		• •		•	•••	Trace	**	-		*	••	••	••
14	Sanyasammapale	111	٠.	bundles.	-	••	••			••	•.•		••	
	Gaduthuru	_		bundles.										
8	Dokuluru		• • • • • • • • • • • • • • • • • • • •	• • • • • • • • • • • • • • • • • • • •	••	::	••	••	••	•••		::	• • •	••
4	Gangarajumadgo Gemusii	ole	••	••	• •	••	800	• •	• •	••	••	••	• •	••
5 6	Ginnelakota	::	::		•••	••	••	••	• •	::	::	•••	• • • • • • • • • • • • • • • • • • • •	••
6▲ 7	Nadimivada Gondila	• •	• •			••	• •	••	• •	••	••	•••	• •	••
7▲	Sampila	• •	• • •	::	• •	• •	::	• • • • • • • • • • • • • • • • • • • •	• •	•••	::	::	•••	• •
8	Guttulaputlu Kilagada	••	••		• •	• •	800	••	• •	••	••	• •	••	• •
10	Kumudupaili	• •	• • •	*	••	••	900	••	• •	• • • • • • • • • • • • • • • • • • • •	••	• • •	• •	• •
11	Kinchumanda	• •	• •	5 bundles	• •	••	••	• •	• •	••	••	••	••	••
12	Kodapalii			Darrichter.	• • •							••		••
13 14	Lagislpalli Burja Egason	aha	and	• •	••	••	••	••	• •	• •	• • •	• • •	••	••
	Digasonaba.	₩U4	-84	••	••	••	••	••	• •	••	••	••	••	••
15 16	Gattum-Korra Kilagada	• •	• •	•••	• •	- • •	800	• •	• •	••	••	• •	••	• •
17	Lochila			٠	• •	• •		••	• •	••	••		••	••
18 19	Neclamputu Pattum		••	••	••	••	••	••	••	• • • • • • • • • • • • • • • • • • • •	••	••	••	• •
20	Padereo and Bar		::	- ::	• • • • • • • • • • • • • • • • • • • •	::	••	••	••	::	::	::	• •	••
21 214	Rudhakota Koravangi	••	• •	• •	1	• •	400	• •	••	• •	• •	••	••	••
22	Balabham			::	::	::	::	•••	::	::	::	• •	• • •	• •
28 23▲	Sukuru and Bar Mattam	apalli	• •	• •	••	• •	• •	••	••	• •	• •	• •	••	••
24	Sindiputu		••	• •	• •	• •	• •			•••	::		••	• • • • • • • • • • • • • • • • • • • •
25 26	Vanjangi Vanjari	• • •		••	••	••	• • •	•••	• • •	••	• •	• •	- •	••
27 28	Vantala	:-	•••				::	::	::	•••	•••		• • •	•••
28 29	Uppa Yengada		• • • • • • • • • • • • • • • • • • • •	• •	••	• •	::	• •	••	• •	••	• •	• •	• •
30	Yirudupalli			• • •			::	::			::	••	• • • • • • • • • • • • • • • • • • • •	•••
81	Sujankota	••	••	• •	kunch:	ATTIL.	••	••	1	••	••	• •	• •	* *
81▲	Talabirada		••	1			••		1	. 1	1	1	. 1	
818	Doduputu	••	••	••	kun.	vis,	••	••	••		••	••	••	kavidi.
810	Panasa	• •	••	1	••	• •	••	••	••	1	į		1	
31D 81B	Valibiri Godugulaputu		• • • • • • • • • • • • • • • • • • • •	1	• • • • • • • • • • • • • • • • • • • •	• • • • • • • • • • • • • • • • • • • •	• •	••	•	• • •	1		• • •	• •
314	Sunnapukota of Karrimukhiput o	Kilag	ada ocodu		• •	••	• •	••	• .	••	••	••	••	• •
81 <b>5</b> 92	Aradakota		-Baran	5	::	::	::		••	••	• • • • • • • • • • • • • • • • • • • •	• • •	• • • • • • • • • • • • • • • • • • • •	
82A	Mandiba Gamparayi	• •	••	3	••	• •	• •	••	• •	• •	••	••	• • •	• •
82B 820	Sirasupaili	::		ī	::	•••		••	. ::	• • •	• •	**		••
82D 32b	Seekarl Duggam group o	f Sukt	ren.		• •	• •	••	**	• •	• •	• •	• •	••	• •
320	Ukkurubu group	of Suk	curu.				*:		1		::	•••	•••	::
824	Pedagaruvu g Sukuru	TOUD	of		••			• •						
820	Santhari group of	f Buku	ıru.	• •	• • •	• •			• •	••	••			••
32 <i>f</i> 32 <i>g</i>	Pathakota group Balroda group of	ot Suku f Suku	KUTU. ITU.	••	• • •		• • •	•••	• •	• • • • • • • • • • • • • • • • • • • •	• • •	••	• •	••
33	Sobhakota	• •	••`	) ።	••	••	400	• •			•••			::
33A 33B	Kodela Konthela	•	4.	<b>.</b> ::	• • •		::	• •	• •	••	• • •	::	••	••
330	Dulgommidi	••	• •		••	••	• •	••	• •	••	••	•••	••	
83D 84	Bhureru Minumulur		• • •	J ::	:-	• • •	••	•••	••	• • •	::	• • •	••	••
84A	Thumpada		• •	• •	••	• •	800	•• .	• •	••	••	••	••	
84B 840	Yanampalli Thamarapalli		• • •	• • •	• •	• • •		• • •		••	• • •	•••		
35	Bakuru	• •	• •	• •	- •	••	• •	5	• •	• •	••	••		•••
36	Siviti				••	••		kavadis.						••
36A	Paderu muttah G Panasapalli Gabi	labbai	ngi.	• •	::	::	••	••	• •	••	••		• •	• •
860 860	Bheemasingi Gal		ı ::	::	::	::	··	••	• • •	• • •	::	::	•••	••
87					••		TURU:	VOLE TAN. 8	<b>4.</b>					
-	Devapuram	••					****	kavidis.	••	••	••	• •	••	••
97▲ 87₄	Ayimada Salugu		• •	• •	••	••	.,	2	• •	• •	• •	••	••	• •
38	Jarrakonda		••	••	••	- *	• •	2	• •	• •	••	•••	• •	••
89 40	Pedakota · · · Pinakota · · ·		• •	• • •	• • •		• • • • • • • • • • • • • • • • • • • •	4	• •	• •	• • •		••	••
				60	6	4								
	•	Total	• • •				1,100	24	8			1		

Statement showing extent "under different village average rates and number of tenants" in jirayati villages.

Rate.			rea.	Number of tenants.		Rate.	Area,		Number of tenants.		
			Dry.	Wet.	Dry.	Wet.		Dry.	Wet.	Dry.	Wet.
			ACS.	ACS.			Rs. 9	42	696	27	138
Rupee	and u	nder.	13,291	248	8 <b>94</b>	8	Rs. 10	58	611	23	146
Rs. 2	• •		3,205	88	655	6	Rs. 10 to Rs. 15.	35	1,275	21	375
Ra. 3	• •		1,052	320	304	74	Rs. 15 to Rs. 20.	6	354	2	116
Rs. 4			788	1,422	202	331	Rs. 20 to Rs. 25.	ī	52	8	28
Ra, 5			737	955	205	260	Rs. 25 to Rs. 35.		25		10
Ra. 6	• •		322	728	75	197	Rs. 35 to Rs. 40.	• •	127	• • •	12
Rs. 7			158	713	45	210					
Ra. 8	• •	• •	98	845	57	229	Total	19,796	8,459	2,316	2,150

స్ట్రామంటు 738 రు.

వరుస	<del></del>		1323	7 6-8	1827	′ ಉಣ್ಣಿ ಮುತ್ತರ ವಿ	ర్డార్థం.	184	5 ∞•		8
Foods,	ములా చేరు.		డుర్లు సంఖ్య.	కాటకలు.	Bosso.	శుల్లం.	ము క్రం	యేర్లు సంఖ్య.	ొటికలు.	— రిమార్కు.	<b>O</b>
(1)	(2)		(3)	(4)	(5)	(6)	(7)	(8)	(9)	(10)	
			•		ಎ.	<b>.</b>	۵.				
1	ఆత్తునుండ	•••			51.00	184.00	185.00	115	•••	:	
2	ఆర్డికోట		• • •	• • •	1,093.00	569.00	1,622.00	607	48		
8	గంభాలు గ్రమాబ్		•••		•••	***	•••			Included in Aradakota.	
4	<b>හ</b> රුර	• • •	•••	•••	292.00	157.00	449.00	247	88	•	
5	<b>ಬ</b> ರಿತ <b>ಿ</b>	•••	•••	• • •	• • •	• • •		83		• •	E
6	ఖూర్జ		•••	•••	682.76	242.30	870.0 <b>6</b>	171	•••		ESTATES
7	<b>කි</b> න්නුර <b>ු</b>		•••	• • •	124.90	180.00	304.00	471	70	:	4T
8	<b>డ</b> ేకులూరు		•••	•••	56.00	46.50	102.50	189	***		ES
9	గంగాాజు మాడ్డుల			• • •	1,507.99	2,032.13	3,540.12	1460			
10	గణుతూరు	•••	• • •	• • •	75.00	189.00	264.00	48		·	LAND
11	7నమ్మిలి	•••	• • •		229.00	417.00	646.00	274			ם
12	దెన్నెలకోట		•••	•••	552.00	241.00	798.00	216	199		A
18	గెందిల		•••		78.50	106.50	185.00	169	•••	_	ACT COMMITTEE
14	గుత్తులపుట్టు				102.00	105400	207.00	188		•	Ö
15	<b>ໝ</b> ້ຽ <b>ຄ</b> ວຊ		••	••	87.00	27-00	64.00	46			MC
16	జీన కూడు	•••	•••		330.00	66 00	896.00	406	•••	: :	N N
17	కేలగాడ	•••		***	1,792.00	1,100.25	2,892.25	1581		•	7
18	⁸ ముతుపల్లి		•••	•••	170.00	55.50	225.50	106	22		
19	కించుమండ		•••		29.00	81.00	11000	67	,		ह्य
20	⁶ ోడాకల్లి		•••	***	124.00	75.50	199.50	162	84		
21	<b>క</b> ్రారా గత్తుం		•••	•••	378.32	74 94	448.26	140	•••		
22	లగిశ్వబ్లై	***	•••	•••	87.00	279.00	866.00	182			
28	Dest	•••	. • •	•••	18.69	21.27	39-87	17	•••		
24	er-⁴450	•••	•••	•••	28.00	53.00	81.00	93			
25	<u>వి.నుములూరు</u>	***	* * *	•••	216.00	265.00	481.00	470	45		K
26	తామరవల్లి ₍ నూఫ్	•••	•••	•••	***	• • •	•••	. •	•••	Included in Minumulur.	<u> </u>
27	ສະວະຊຸ ໃກ້5	***	•••	•••	•••	•••	••• =	•••	•••	Do.	Madgole

28	pలావుల్లు			•••	20.00	16.00	36.00	20	
29	ాడేరు	•••	•••	•••	143.00	888.00	531.00	<b>82</b> 8	•••
80	కట్టం			•••	120.00	9.00	129.00	87	
81	ాందరోట మారకోట		***	•••	105.00	92.00	197-00	200	
32	పి _{డ్} క [ా] ట			•••	42.00	89.00	81.00	194	
33	రూడ <b>ో</b> ట	•••		•••	778.00	494.75	1,272.75	726	24
84	ည်းစမ္	***		•••	38.00	165.00	203.00	134	
85	శాభకోట	•••			148.00	272.00	420.00	408	
36	చూకూరు	•••	a + +	•••	1.755.50	1,185.00	2,940.50	1,012	61
87	సుజన <b>్</b> ట				2,143.50	1,065.00	3 209 00	1,606	
88	సిందిపుట్టు	•••		•••	95.00	58.00	153.00	80	1
89	<b>త్రక్క</b>	•••		. • •	213 00	118.00	331.00	192	7
40	ಪಂ≊ಂಗಿ	•••	ę s •	• • •	15.00	21.00	36.00	41	
41	ಕಂಪರೆ	•••	•••	, , ,	36.00	25.00	61.00	19	5
42	దంతాల	•••	• • •	• • •	103.00	268.00	371.00	85	
48	ಯ ನಿಂಗಡೆ	•••		•••	112.28	48.75	161.03	114	13
44	యిరుడు <b>శ</b> ల్లి	•••	•••	•••	32.50	51.50	84.00	112	•••
				+ + •	13,877.95	10,794.89	24,672.34	12,761	607
						<del></del>	<del></del>		· ——

Statement of items of reduced rates and increased rates in comparison with the Vizianagram and Government rates.

Serial number	and bi	nd of		R:	ste i	n C.W	•			Ra	te at	resul	t.		Rat	e fi	n Vi	sienes	Jr 6 T	D),	Rate	) (	m	Gov	ern	M	nt
produ		01	Ex	por er loa		Loc	er		_ [	por t-lo	rt ad.	Loca po cart	r		Ex pe		-		er	use oad.		er -lo		_	pe pe	Ť	Ī
			B5	. Д.	P.	H.S.	. A.	P.	RS.	٨.	P.	R8.		P.	RS.	٨.	P.	RS.	٨.	P.	2.6	. 🛦	. P.	. 1	RS.	٨.	₽.
1 Sal																											
Rough Squared	••	••	7 11	8	0	7 11	_	_	12 18	_	_	6	_	-	7 11	8	_	7 11	-	0	7 11		0		7 11		0
2 Rosewood-	•			_	•		_			_	-	_	•	•		_	•		_			•	٠	•		•	٠
Rough Squared	••	••	7	8 4	0	7	8	-	12 18	0	_	6	0	-	7	-	0	7 11		0	7		0				0
8 Teak—	••	••	4.4	-	v	**	-	v	10	U	·	•	U	٧		•	U	11	-	v	44	*	v	,		•	0
Rough			7	8	0	7	8	0	20	0	0	4			7	8	0	7	8	0	7	8	0		7	8	0
Squared	• •	••	11	4	0	11	4	0	80	0	0				11	4	0	7	8	0	11	4	0	1	1	4	0
4 Yegisa—																											
Bough	••	••	7	8	0	7	8	0	12		0	. 6	0	0	7		0	7	8	0	7		0				0
Squared	••	• •	11	4	0	11	4	0	18	0	0	9	0	0	11	4	0	11	4	0	11	4	0	3	1	4	0
5 Odisa—																											
Rough Squared	::	••	7 11	8 4	0	7 11	8 4	0	1	4	0	1	4	0	} 28	8 12	0	<b>2</b> 8	8 12	0	}Not	t ka	10W	711.			
6 Tamarind—																											
Squared	••	••	0	1	0	0	1	0	with s		-	0	0	9	0	1	0	0	1	0	0	1	0		0	1	0
											6																
								7	vithou	L 80 2	0 9																
7 Bamboos			1	4	0	1	4	0	0 2	0	0	1	0	0	1	4	0	1	4	0	1	4	0		1	4	o
8 Fuel	••		1	0	0	1	0	0	0	6	0	0	6	ō	1	0	0	1	0	0	0	18	0		0 1	_	-

Note.—The timber rates of this estate on all other reserved trees is only Rs. 6 per cart-load rough and Rs. 9 per cart-load squared while as it is Rs. 7-8-0 per cart-load rough and Rs. 11-4-0 per cart-load squared in the Visianagram estate.

త్రీ జయాపూరు సంస్థానం మాడగులుడు။, తురువోలు లాణా తాలూకు, యోజగ్స్లీ మంఠాలు తాలూకు రాజలాందగముల తెలియజేయు స్టేటు మొంటు.

కరుస్త సెంబరు.	ముౡ్∖ామముల ేద్దు.	<b>5</b> 000000000000000000000000000000000000	ধর্ম ১ ধতক্রে.	గమ్మతి కండు.	హా చిండి కండు.	కమలా చలం కుండు.	स्टर्ध र्यट्यू तेल्था.	రిమారు _{గ్ర} ్తా.
(1)	(2) .	(3)	(4)	(5)	(6)	(7)	(8)	(9)
1	దేవపురం ముఠా	3		4	1,000	400	8	్రమతి సంవత్సరం వచ్చు
	ಆಯಿನ್	2		2			2	రాజలాంభనములు వో
	స్థలుగు	5	5	• • •	1,000		2	టు చేయడపైనది.
2	ఖుర్గొండ ముఠా	1	3	4	500		2	ఆరియర్పు వాకీ యేమీ
3	పినకోటకుంతా	• • •	4	4	400		4	లేదు.
4	ాండకోట ముఠా		4	4	600	• • •		
5	జేనఖాడు ముఠా	• • •	•••		. •	•••		•
		11	16	18	3,500	400	22	

# Village average rates.

Medivada fir	ta.		Turuvolu firka.	
	Dry.	Wet.	•	
	ES. A. P.	RS A. P.		Dry. Wet.
1 Ajjapuram (Thamaracherla).	3 2 0	7 8 0		BS. A. P. BS. A. P.
2 Badanapadu	1 1 0	4 10 0	1 Adivi Agraharam	
3 Bennavaram	2 3 0	4 15 0	2 Arjanagiri Agraharam	
4 Bhatlova	2 12 0	10 0 0	3 Bailipudi	5 0 0 14 0 :0
5 Chinapachala	2 12 0	10 12 0	4 Bhupathipalem	5 10 0 8 8 0
6 Diddi	3 10 0	6 6 0	5 Cheedipalli Agraharam	••
7 Dharmavaram	1 2 0	5 1 0	6 Chettupalli	2 8 0 6 8 0
8 Dondapudi	1 5 0	8 0 0	7 China Gogada	4 10 0 8 4 0
9 Gantikorlam	3 1 0	11 3 0	8 China Gangavaram	0 10 0 6 8 0
10 Garnikam	4 6 0	10 2 0	9 Chinanandipalli Agraharam	••
11 Gogamchidipalli mokhasa	•••	••	10 Chukkpalli Agraharam	••
12 Gummallapadu	3 0 0	8 12 0	11 Dikshitula Agraharam	
13 Kanada	1 4 0	5 6 0	12 Dibbapalem 13 Garisingi	6 12 0 11 6 0
14 Kalayanapulova	0 5 0	3 14 0	14 Gogada Agraharam	5 0 0 9 13 0
I5 Komira	0 12 0	4 0 0 8 2 0	15 Jagannadhabhupalapura	••
16 Kontalam	1 4 0	8 2 0 10 12 0	Agraharam.	••
	1 0 0	3 12 0	rog r writter town.	
18 Kotnabilli		J 14 ()	16 Jaithavaram Mokhasa	••
Agraharam	• •		17 Kandivaram Agraharam	
20 Lingabhupalapuram Agra-	•	••	18 Kattuvani Agraharam	
haram.			19 Kondasompuram Agraharam	••
21 Lopudi	4 0 0	9 0 0	20 Kothapalli	200900
22 Luluru:	2 12 0	5 4 0	21 Lingabhupalapatnam	7 2 0 13 4 0
23 Machapuram	0 4 0	15 0 0	22 Mamidipalli Agraharam	••
24 Matchavanipalem	2 2 0	4 6 0	23 Manchala Mokhasa	••
25 Marrivalasa	1 5 0	4 0 0	24 Mangalapuram	4 8 0 9 6 0
26 Medivada Appallamma (	5 11 0	11 12 0	25 Marepalli	4 6 0 10 2 0
palem.	5 4 0	11 8 0	26 Neelampeta Mokhasa	••
27 Nimmalova	7 6 0	9 4 0	27 Pedanandipilli Agraharam	•• .
28 Pulakondam Ponnavolu	4 8 0	9 5 0	28 Pothanavalasa Agraharam.	••
29 Ravikavatam	4 12 0	8 13 0	29 Ramayogi Agraharam 30 Sirijam Mokhasa	••
1 Avuruvada	1 15 0	4 5 0	21 Singa-mana	••
3 Chinteluru			32 Sitaramapuram Agraharam.	6 4 0 18 0 0
4 Gadirayi	3 10 0	 11 15 0	33 Sivaramachainula Agraharam,	**
5 Sagaram	1 2 0	4 0 0	34 Thangudupilli Mokhasa	••
6 Jammadevipeta	2 8 0	8 12 0	35 Than Agrahamam	••
7 Jampina			36 Thenugupudi	4 0 0 10 0 0
8 Kintali (Seri)			37 Timiram	- "
(Jirayati)	1 1 0	<del>-</del>	38 Thunivala	3 0 0
Average for seri and	4 0 0	9 0 0	00 Manuary 1.	2 19 0
jirayati.	_		40 Ugginavala Agraharam	3 12 0 8 10 0
9 Kinthali Vallapuram	I 8 0	6 14 0	41 37-1 221	4 4 0 10 6 0
10 Kotapadu	1 12 0	7 6 0	42 Varahapuram Agraharam	40
11 Kotapadu Vallapuram	1 14 0	6 14 0	13 Vellanki	
12 Krishnapuram Mokhasa	••		14 Venkatarajapuram	••
14 Lovagavaravaram	0 10 U		15 Vintipalem	••
TH Are decoude		40 ^		2 2 0 7 4 0
16 Mukundapuram Agraharam.				3 0 0 7 0 0
17 Pongalipaka	2 8 0			1 0 0 7 12 0
18 Pothanapudi Agraharam			9 Koduru Mokhasa	• •
19 Satyavaram	2 8 0	4 10 4		0 4 0 0 10 40
20 Vammali	- · ·	v ;	il Kurmanadhapuram Agra-	••
21 Vammali Jagannadhapuram,	1 12 0	7 2 0	haram,	•
22 Veeranarayanam Mokhasa.	••	· . · · ·	i2 Sankaram Group	0 11 0
23 Veeravilli Agraharam	• •		3 Tatipatri Mokhasa	••
24 Yerukuvada	4 6 0 1	2 10 0 8	4 Valabu	940300
			•• •• ••	

### Memorandum by the Zamindar of Goliapalli estate, dated 27th March 1938.

- I Submit herewith the statement called for in your D.O. No. 74/37 G. Confdl., dated 8th December 1937 as detailed in the annexed schedule.
- 2. In regard to rents so far as it has been possible to ascertain the asara or sharing system was vogue first, it was followed by joint asara system, which in turn was replaced by money rents or veesabadi rents, between the years 1870 and 1880. The money rents seem to have been fixed by ryots themselves, having reference to asara principles, i.e., nature of the crop, nature of the land and the share to which the Zamindar is entitled.
- 3. The Government system of maintaining accounts both in the villages and in the huzur is being followed.
- 4. No accounts are maintained in the estate showing how many of the pattadars sublet their patta lands and the rate and amount the pattadars realized by their subletting.
- 5. The prevailing rates of rent in mokhasas, agraharams and inams in the estate is not available in this office. They pay only a fixed kattubadi or shrotriyam to the estate.
- 6. A statement showing the private lands assigned on pattas since 1920 will be submitted later on. 1908 to 1920 not available with the undersigned as he came in possession of the property only in 1920.
- 7. A copy of the sanad granted to Nuzvid Estate is furnished by the Zamindar of Vuyyur with his report.

#### SCHEDULE.

- 1. Statement showing the extent in-
  - (a) Acres covered by various rates at a graded scale in Gollapalli Estate delta villages in Nuzvid Revenue Division.
  - (b) Statement showing the acres held with different rates as graded in the delta villages of Gollapalli Estate, Nuzvid Revenue Division.
  - (c) Statement showing the extent in acres covered by various rates at a graded scale in Gollapalli Estate's upland villages in Nuzvid Division.
  - (d) Statement showing the acres held with different rates as graded in the upland villages of Gollapalli Estate in Nuzvid Division.
  - (e) Statement showing the acres held with different rates as graded in the village of Lankapalli Lanka of Gollapalli Estate.
- 2. Statement showing the rate of customary levies in the villages of Gollapalli Estate.
- 3. Statement showing the amount spent for irrigation in the villages of Gollapalli Estate will be submitted later on.
  - 4. Statement showing the waste lands assigned on pattas since 1920.
- 5. Statement is not furnished as the system of maintaining accounts is the same as that of the Government.
- 6. Statement showing demand and collection for faslis 1344, 1345 and 1346 of Gollapalli Estate.
- 7. Statement showing the specimen instances of the villages which the pattadar realized profits by sub-letting leases on information collected by the village officers.
- 8. Statement showing the prevailing rates of rent in mokhasas, inams, agraharams or shrotriyams within the Gollapalli Estate.
  - 9. Statement showing the forest information.
- 10. Statement showing the private lands assigned on pattas since 1920 will be submitted later on.
  - 11. Statement showing the villages which were surveyed and not surveyed.

## స్టేటు పుంటు నెం XI

	(2) గొల్ల కల్లి ముర్ప పూడి. కక్కిన్లమూడి. కొయ్యూరు.	డెల్లా లేక మొరక గామం. (8) మొరక గామములు. డిటో. డిటో. డిటో.	స్ట్ ఆయిన యె జల గవర్న మం టు స్ట్వే ఆ యినది, పై) వేటు స్ట్వే ఆయినది. (4) గవర్న మెంటు స్ట్వే ఆయినది. డిటో. డిటో. డిటో.	<ul> <li>గవర్మ మెంటు సగ్వే ఆయిన మెడల బ్లాకు సార్వే ఆ యునది లేక డి టైల్లు సార్వే ఆయునది.</li> <li>(5)</li> <li>బ్లాకు సార్వే.</li> <li>డిటా.</li> <li>డిటా.</li> <li>డిటా.</li> </ul>		ై ఏ నేటు సార్వే ఆయి శ్రామండం యొవరిలేక చేయబడినది, ప్లాను, ఫ్రేబ్ర బుక్కులు, ల్యాండు రిజిస్టర్లు ఖన్మదీ లేనిది. (7) మోస్టేటులో ఖన్మల్యాం డు రిజిస్టర్లు, ఫీబ్రు బుక్కులు, ప్లాక్లును బట్టి లెక్కలు త యూరు చేయబడి	(8) (8) :
	9)	•				<b>నవి.</b>	
5 6	వరసన <b>్డ పా</b> లెం. దిగవర్లి	డిటో. డేటో.	Gert.	డి పైల్లు స్ట్రే డిట <b>ే.</b>	1928	మెరక్ గ్రామములు ఆఖ్టవల్ల గశర్వ మెంటువారికీ చెల్లే రోడ్డు శాన్సు క్వి బెంటు కట్టిన యినాములు మా తెం సౌక్య శాబడి నవి యెన్టేటు మా ములు సౌక్య శా లేదు.	•••
	లంకశబ్ది అంకం	aer.	ైై నేటు సౌక్య.	•••	•••	కృష్ణా నదిలా ని లుక ఆయ్మి సంవత్స రం పెరుగు, విరుగు స్వభావంగల దాగుట చేత మరి సంవత్స రం యెస్టేటు ఆఫీ సర్లవల్ల సార్వ్ చే యుండి సదరు సార్వే నమసరించి లెక్క లు తయారు చేయ బడుతున్నవి.	•••

## Statement IX of Gollapalli Estate.

	Extent	of forest-		Rates of th	e forest fees,			
Number and name of the village.	Reserved.	Unreserved.	Grazing.	Fuel	Manure leaves.	Other materials.	System of collecting forest fees.	Remarks.
1 Morsapudi 2 Digavalli	. 847 98 . 1,707 05	100 0}be	Free of charging collected	res for the c	attle and sh	espowners by	the tenants	and charges

Statement VIII showing the prevailing rates of rent in mokhasas, inams, agraharams or shrotriyams within the Gollapalli Estate. Not available.

	Name of agraharam		Ratos.			
Setial number.	i nam or Moklasa.	Wet	Dry.	Garden,	If waram of	Bemark s.
		Butent. Rate.	Extent. Rate.	Extent. Rate.	brognos.	

్ట్లేటు మంటు abla VII రు--- గొల్ల కల్లి డాస్ట్లేటు యిలాకా గొల్ల కల్లి కabla T గామాదుల తాలూళు.

వర్తూ సెంబరు. బ	వట్టాణాన్ల చేరు. బ	రయితు ఎవరికి ఆమరశ్వత్విశది.	స్త్వే సెంబర్కు రెటరు.	် ရ ရ ရ	45-20 BAGO.	ஷு-ல.ஸ். தல்கி க்கி ⊌்க்சு க்கி 1 கீ.	రైతుకు యిజ్వ సిర్ణయిం చుకున్న కట్టుబడి ఛాన్య రూపకంగా లేక సొమ్హురూపకం గా ఎంక.	λ 45.1 	ఎవరు శెబ్దించే యోల్పాటు.
1)	(2)	(3)	(4)	(5)	(6)	(7)	(8)	(9)	(10) (

Not available as all transfers of sale or alienation is being recorded in the accounts.

Statement VI showing the demand and collection for faslis 1344, 1345 and 1346 of Gollapalli Estate.

Number and name of the village.			1844,							_	1845.							
Manufel Stat Jestife Ct	CTO AIII	age,	Den	and.	Colle	ctlo	n,	Remiss grante		Suits filed.	.Ba	апов		Dema	nd.		Collec	obio <b>n</b>
			RS.	A. P.	R8.	<b>A</b>	P.	R8. A	P.		es.	A. 1	P.	B8.	٨.	P.	RS.	4
1 Gollapalli 2 Morsapudi 3 Pallerismudi 4 Koyyur 5 Narasannapalem 6 Digavalli	•••		6,855 3,358 5,944 5,702 1,308 10,336	2 1 8 2 14 10 8 10	6,157 2,797 4,774 4,183 1,177 6,811	4 6 9	1 87 47 8		5 9		560 712 1,413	12 1 15	4 5 2 8 1	5,692 3,404 5,559 4,902 1,222 8,199	5 12	10	4,295 1,994 8,561 1,740 1,129 5,258	12 1 9 1 4
	Total	••	88,506	4 11	25,902	0	11	568 9	2	••	7,040	10 1	0	28,981	8	11	17,978	18

Number and name of the		1345-eont,		1846.						
Munici and name of the	111980.	Remission granted.	Suits filed.	Balance,	Demand.	Collection.	Remission granted.	Suits filed.	Balance	
		R8. A. P.		RS. A. P.	RS. A. P.	BS. A. P.	BS. A. P.		RØ. A,	
1 Gollapalli		440 1 4 521 7 0 1,540 2 6 2,906 11 1 263 7 1	••	957 8 7 888 2 1 458 7 6 245 6 7 93 6 4 2.692 15 6	6,447 9 4 2,928 14 2 5,927 12 2 6,268 11 10 1,307 6 6 9,011 4 11	5,485 10 6 2,071 15 10 4,725 11 1 4,585 10 7 1,101 6 8 0,898 11 0	194 10 6 460 8 2 107 0 1	···	961 14 1 662 8 1 741 8 1 1,575 7 206 0 2,112 9	
	tal	5,671 18 0		5,335 14 7	81,891 0 11	24,869 1 8	762 2 9		6,259 19	

#### Statement IV-Nil.

Statement II—Nil except local and education cesses as per Madras Local Boards Act, Section 80.

Statement I-E. showing the acres held with different rates (as graded) in the upland villages of Lankapalli lanka of the Nuzvid Revenue Division lanka lands (Lankapalli Lanka).

RS. A. P. ACS. RS. A. P. 13 10 2 205·14 13 10 2

It is the subject matter of the Privy Council Appeal No. 64 of 1937.

#### Gollapalli Estate.

Statement I-B showing the acres held with different rates (as graded) in the delta villages of Nuzvid Revenue Division—Nil.

Statement I-A showing the extent in acres covered by various rates at a graded scale in Gollapalli Estate.

Statement showing the acres held with different rates (as graded) in upland villages of Nuzvid Revenue Division.

	Rates and extent.		A	Rates and extent.			Average rates	
Above Rs. A. P.	To RS. A. P.	Extent.	Average rates per acre. RS. A. P.	Above'	To ES. A. P.	Extent.	per acre. Bå. A. P.	
0 8 0 1 0 0 2 0 0 5 0 0 10 0 0	Dry. 0 8 0 1 0 0 2 0 0 3 6 0 4 0 0 16 0 3 26 0 0	1496'19 1454'41 2906'36 120 55 53'25 1'15 1'72 6015'52	1 2 6	1 0 0 5 0 0 10 0 0 20 0 0 30 6 0	Zari. 5 0 0 10 0 0 20 0 0 80 0 0 36 9 11	59-57 99-31 39-85 7-51 87-42 243-06	12 10 0	
4 0 0 0 0 0 0 0 0 0 0 0 0 0 0 0 0 0 0 0	Mamul vet.  4 0 0  5 0 0  6 0 0  7 0 0  8 0 0  9 0 0  10 0 0	12:04 110:01 9:59 71:21 293:82 2:9:36 647:38 3:51 1896:92	8 7 6					

Statement showing the extent (in acres) covered by various rates at a graded scale in Gollapalli Estate upland villages in Nuzvid Revenue Division.

				D	ry,						Mamul we	t	
lumber and ame of the village,	Upto Re. 0-8-0.	Above Re. 0-8-0 to Re. 1.	Re. 1 to Rs. 2.		Ra. 3 to Ra. 4,	Rs. 4 to Rs. 8.	Rs. 5 to Rs. 10.	Rs. 10 to Rs. 25.	Total.	Upto Bs. 4.	Rs. 4 to Rs. 5.	Rs. 5 to Rs. 6.	Rs. 6 to Rs. 7.
Golispalil Morsapudi, Palieriamudi Koyyeru Narasanna- palem. Digavalii	A08. 11·74 11·98 1,052·78	A08. 15-64 65-08 249-28 114-79 1,011-72	ACS. 810-45 849-42 914-17 448-78 462-96	AGS. 5-15 5-73 17-58 1-06 91-04	A08. 12-06 0-50 8-72 11-97	  	ACS. 1-16	1.54	ACS. 344-31 444-22 2,218-17 473-08 590-77 1,944-97	ACS. 2-51	2:38 11:62  96:01	A08. 7-61 1-98	408. 1-90 60-68 6-68
Total	1,496-18	1,456-41 Ma	2,906-31 mul wet	120-55	88-25	14	1-15	1.72	6,015·52 Zai	12·04	10-01	959	71.21
ame of the village.	Rs 7 to Ra. 8.	Ra. 8 to Ra. 9.	Rs. 9 to Rs. 10,	Rs. 10 to Rs. 15.	Total.	Re. 1 t Rs. 5.	o Rs. 5 Rs. 1		to Rs. 20	to Re. S	0 to -9-11.	Total.	Grand total.
	A08.	<b>≜08.</b>	ACS.	ACS.	ACS.	ACS.	. 405	I. AOS	. AOS.		A08.	AOB.	AOS.
Gollapalli Moraspudi, Palleriamudi, Koyyeru Narasanna- palem,	10-81 28-29 49-10 70-58	194·78 27·82 87·81	15-82 188-60	2·19 1·32	210-58 137-10 249-32 891-05	8-57	2·5 7·5 0·8 10·7	3 15·8 4·2 2 5·1	\$ 2.21 2 1.59 2		37·42 •• •• ••	44·94 29·14 5·81 5·94 10·76	599-83 610-46 2,473-80 870-07 601-53
Digavalli	140-59		160-66	••	408-8	7 56-0	10 77-	68 18-	89		••	147.07	2,600-91
Total	298-82	249-3	6 647-38	8.51	1,896-92	59-5	7 99-8	39.8	5 7-51		87-42	243-86	7,858.10

Statement showing the amounts spent for irrigation works in Gollapalli Estate villages, Nuzvid revenue division, since fasli 1330 (1920).

Serial number and name of the village. (1)  1 Gollapalli 2 Morsapudi 3 Palleriamudi 4 Koyyur 5 Narasannapalem 6 Digavalli Total	1330. (2) 88. A. P. 271 9 9 5 11 3 21 0 6 523 0 6 621 5 6	1381. (8) R8, A. P. 173 7 9 19 5 4 1,588 11 0 119 6 8 1,895 14 4	1832. (4) Rs. A. P. 58 1 8 2,532 12 0 158 13 1 2,744 10 4	1833. (5) RS. A. P. 185 12 0 1,148 9 0 510 15 6 861 9 6 2,176 14 0	1334. (6) R8. A. P. 409 5 0 30 4 10 529 0 7 726 0 0 2,016 10 5	1836. (7) RS. A. P. 194 13 0 77 15 0 215 10 10 598 0 7 700 0 0 1,786 7 5
Serial number and name of the village.	1336.	1397.	1338,	1339.	1840.	1841.
1 Gollapalli 2 Morsapudi 3 Fallorlamudi 4 Koyyur 5 Narasannapalem 6 Digavalli Total	(8) BS, A. P. 1,059 5 2 8,413 2 11 6 0 0 516 6 7 4,993 15 8	(9) RS. A. P. 127 6 4 100 0 0 338 15 6 744 12 7 58 15 7 1,370 2 0	(10) 185, A. P. 9 10 0 7 14 11 1,230 15 4 1,248 8 8	(11) BS. A. P. 132 7 9 288 12 0 82 2 0 164 7 0 667 12 9	(12) B8. A. P. 176 6 3 7 8 1 50 1 2 793 8 3 22 0 0 143 2 8	(18) R8 A. P. 22 5 1 10 0 79 8 8 764 10 7 42 0 0 457 9 7 1,375 12 6
Serial number and name of the village.	1342,	1848.	1344,	1845.	1346.	Total.
1 Gollapalii	(14) RS. A. P. 29 4 0 13 7 4 38 1 2 60 1 0 20 13 6 820 10 5	(15) R8. A. P. 163 15 0 87 6 6 455 1 5 514 15 3 1,273 9 0 2,494 15 2	(16) RS. A. P. SS 14 S 110 12 6 446 8 4 218 9 0 670 9 11 1,480 6 0	(17) BS. A. P. 4 7 3 10 0 0 288 10 10 253 2 1	(18)  88. A. P. 10 10 6  91 6 9  102 1 8	(19)  8.5. A. P.  3.022 11 1  \$,889 7 0  7746 4 7  5,410 15 2  84 13 6  7,443 1 2  27,597 4 6

II Q-PART IV-24

### మహా రాజ్మ కి మ్మాచాను యాస్టేటు త్యాండు ఆక్టు పార్లమెంటగీ గమిటి పై కటరీగారి

#### దివ్య సముఖమునకు.

్రోష్ణా డిస్ట్రిక్స్, బెజవాడ లాబాళా, హటుముక్కల యస్టేటు జమీంచార్లు  $\binom{4}{2}$  రాజా కుండారు లడ్డీ కాంక రాఖ సహద్దరు జమీంచారువారు చాఖలు రోసుకున్న మిహిం.

కూటముక్కల ఆగే ్ గాముకుు మయవరం య స్టేటులా చేరిన దైయున్న ది.

యా గామమును స్న 1839 వ ఫసలీలో ఆవ్యటి కరి స్థితులనుబట్టి రూ 8,02,000 ల (మూడు లక్షల రెండు పేల రూపాయీల)కు నగదు మిచ్చి క్రయమునపొంది ఆప్పడే యూ గామము క్రవేశ్ యస్టేటుగా కృష్ణా డిస్ట్రిక్టు కొలక్టరుగారి ఆఫీసులో రిజిస్టరీ చేయించి ఖన్నాము.

యా గామములా మెరక సుమారు విస్టీర్లం య 1,600 లున్ను, శల్లం భూమి విస్టీర్లం  $\frac{475}{200}$  లున్ను, ఆరణ్యం య 1,800 లున్ను కరిస్పిన్నది. యా గామం మీడను గవర్నమంటువారికి చేవ్కువు గా 665 లున్ను, ల్యాండు శాస్సు రూ 525 లున్ను, వెరశి రూ 1,190 లు ప్రతి సంవత్సరం చెల్లిందుచున్నాడు.

యా గామముకు మాడు చెరుఖలున్నవి. యా చెరుఖలకు కొండలమీద వర్షించిన వర్షాథారవు సీరున్న బుడమేటినల్ల సీటి వరవయున్న కలదుగాని కొండవాగుల సీటిచెబ్బలవల్ల తరి సంవత్సరం చెరుఖలకు మర మ్మకులున్ను బుడమేటి సీటికి ఆడ్డుకట్ట కట్టి తేనేగాని చెర్వలకు సీరు రానేరదు. ఆడ్డుకట్ట కట్టిన వెంటనే వర్షము కురిసినయడల ఆశాడే ఆ కట్ట్మ సవాహములో కలసీపోఖను. ఆందువల్ల వెంటనే రిరిగి ఆడ్డుకట్టవలసి ఖంటుంది. ఇదే స్థారం సాలు 1 కి ఆనేక సారులు కట్టించవలసి వస్తుంది. ఈ కారణములచేత స్థితి సంవత్సరం మరమ్మతుల కిరింవ చాలా డబ్బు ఖర్చు వడుతూళ్నన్నది.

యా గామములో మరక భూములకు నగదు సీసబడి శిస్తున్న కల్లం భూమిలో కండినకంట మీద పుట్టి 1 కి రైతుకు ఛాన్యం 12 తూములు యాస్టేటుకు 8 తూములు కొంతయున్న, రైతుకు 11 తూములు రూస్టేటుకు 9 తూములు కొంతయున్న, రయితులకు యాస్టేటువారికి ఇది సఖముగా కొంతయున్ను ఆనాధినుంచి జరుగుతూ ఆ ర్థ కౌరం 8 కౌర్హు ఆయుఖున్నది.

మరక భూముల నగడు ప్రభుడి శిస్తుకూడా కాలాకాలము ్రకిందట ఏర్పడినదిగాని యోస్టేట్స్లు ల్యాండు ఆక్టు డరిమిలా ఏర్పడిన శిస్త్ర ఏమిలేదు.

ఈ యాస్ట్రేటకు సనదు మయవరం జమీంజారు $\pi$ ర్లకు పుట్టినది. ఖారిశల్ల మేము  $\xi$ యమునుపొందిన ఖారణ ముచేత సనదు మా వద్ద $\bar{\gamma}$ డు.

గనుక విశేదశుర్చుకున్నాము.

Kutamukkala]
LANDHOLDERS' STATEMENTS-PART IV

		<b>∓</b> (1.—	7) (పశ్నేలు.	కూటముక్కల య	న్టేటు తాలూకు, క	ృష్ణ జిల్లా, బెజ	ವಾಜ ಕೌಲು ಕೌ	•		<b>w</b> n	Q.
<b>శ*</b> స్తు ⁻	రేటు.	ఆంఖారం మద్దతి ఎన్న వవంతు ఆ		యీ కేట్లు యోష్మడు పుట్టినది, వాటిపూర్వ చరి[త.	భూమి తరహాం.	<del>జలాభ</del> ారం.	మామాలుగా పండే పంటలు.	, 50 egg.	కారీ రైతుల సంఖ్య.	ණ ව <b>ි</b> න්න නොකින් නොකිරීය	వట్టాబార్లకు లోవాయకారీ లైతు లు ఇబ్లించు చేము.
රණ 1 දී රසා. (1) රූප. ප. ෑ.	<u>బ్రేస్ట</u> రం. (2) ఎ.	శరిమితి. (3)	ేటు. (4) రూ. ఆ పై.	(5)	(6)	(7)	(8)	(6) (6) (8) (8)	(10)	SEASOFFE (11)	(12)
•				కూ ఓ ము	క్కల గామం						
0 8 0 0 9 0 0 10 0 0 11 0 0 12 0 0 13 0 0 14 0 0 15 0 1 0 0 1 4 0 1 6 0 1 8 0 1 10 0 1 12 0 2 0 0 2 4 0 2 8 0 2 12 0 8 0 0 8 4 0 8 12 0	23.21 17.03 118.67 18.87 166.22 77.43 103.50 42.94 825.62 233.77 30.25 109.81 12.00 80.65 43.15 77.56 80.24 11.80 30.28 27.85 18.63 7.87	బండిన బంటలో భుట్టి 1 కి జమీం బారుంకు వచ్చే పాలు. డిటో. డిటో. ఏర్పాటు ఆయిళ్ళ న్న వి.	0 8 0  0 9 0 0 10 0	మెరక భాములకు 8 మాడవ కాలములో భదవారించిన రేట్లు న్ను. పల్ల భూములకు 6 వ కాలములో భదవా రించిన రేట్లున్ను, ఆ నాగా ధాన్యం పాలు పద్ధతిస్ని, ఆనాది నుంచిన్ని ఆదే విధ ముగా జరుగుచున్న ది.	మరక భాములు 1 గర్వు. 2 ఆగుక. 3 తుక్వ. 4 గేవడ. 5 పాడు. పల్లం భూములు 1 పాటి భూమి. 2 శూడవ. 3 గరుళ్ళ.	లకు వర్హాథా రము. శల్లంభూమ:లకు వెడుఖలు ఆ థారం.	ెమరక — 2 కొన్న. 3 కంది. 4 పెసర. 5 త్రలవలు. 6 వేరుశేశగ. మల్లం— వరి. జనుము.	212	24	69.50	చె8 సఖం పా <b>ట</b> మాక్కి.*

96

	•	<b>ನ</b> (1—7) (ಜನ	్నేలు. శు	ాటముక్కాల యాస్టేటు క	కాలూకు, కృష్ణా జిల్ల	గ్లా, వౌజవాడ త	ాలూ శా—ాశేవశ	ώο _•		<b>9</b> 22	
<b>8</b> <u>5</u> 3.	ew.	ఆంకారం శద్ధతి ఎన్న ఇవంతు		యీ రేట్లు యొక్పుడు పుట్టినది, వాటిపూర్వ చరిత్ర.	భూమి తరహా.	జలాభారం.	మామూలుగా భండే భంటలు.	కటాచార్గంఖ్య.	దకారీ జీతుల సంఖ్య.	హియారి దైకులు సాగుచే యు బస్తీరం.	్లుకు ల <del>ోపాయకారీ</del> - - -
ර කි. ජ්නා.	వి స్ట్రీస్టరం.	<b>పరిమితి.</b>	ేకేటు.	l .				Sebra S	లోపాయ్కారీ	\$ \$	26 5 5 5 5 5 5 5 5 5 5 5 5 5 5 5 5 5 5 5
(1) రూ. ఆ. <u>ఇ</u> .	(2) 2.	(3)	(4)	(5)	(6)	(7)	(8)	(9)	(10)	(11)	(12)
4 0 0 4 4 0 4 8 0 4 12 0	8.24 22.25 1.79 11.80	,			<b>హాటముక్</b> డల ౖామం–	— శేవ. <b>ము</b> .					
<b>3</b> 53	1,594.88										
•			·		<del></del>						
					ానె 2 రు (కళ్న.						
	•				<mark>వాడ తాలూ శా, హాటు</mark> గా వా <del>రు</del> ాలు చేయుచున్న						
		కరుస శెంబరు.	్రామం చే	ids. ————————————————————————————————————	<b>బ</b> జరం.	<b>T</b> യള് o.	రిమార్కు	•			
		(1)	(2)		(8)	(4) రూ. ఆ. ైపె.	(5)				
		1 <b>5</b> 7-	ట ముక్కైల	వి ర్పాటు ఆం ములా సఖం	1 కిరూ. 0-1-9 బుభున్నది. ఆ మొత్త రూ. 1 కి రూ. లు రైతులవల్ల క	156 0 5	ఈ శాస్పులు ఈ బావతులు ఏవి లవల్ల ఖాసూ డములేదు.	ு கர			

నె 8 రు [ పశ్చ. కృష్ణా జిల్లా, ఔజవాడ తాబూకా, కూటముక్కల యాస్ట్రేటు. బానికి మరవు ఈ నినిమ నం. ఎర

9 <u> </u>	ವ <b>ರ್ಯ್ಯ</b> ಎ ಶೆಕಿ <b>ಧಕ</b> ರ ಜಲ	ాధారముల పేర్లు.	<b>ఇర్పులు లేక ఇశర</b>		దానికి మరమ్మశ	ნ გლ	సు_త్రంఖర్చు.	<del></del>	చెర్పు గర్భములు పారి చేసినచో ఆ వి <u>స</u> ీర్హ	మ <b>కా</b> టు (ం.	
్ క్రామం చేవు.	ಆಯಕಟ್ಟು.	శిశ్వు.	జలాభారములు ఏ స్థితిలో		నగడు.			భాశ్యం.			రిమార్కు
25 P	00000	<u> </u>	య് న్నది.	៍ដុង្គ៦.	సౌమ్తు.		భస్త్రి.	థాశ్యం	జెర్వు యొక్క చేదు.	<u> సి</u> ర్ణం.	
(1)	(2)	(8)	(4)	(5)	(6)	ı	(7)	(8)	(9)	(10)	(11)
										۵.	
1 కూటముక _{్రా} ల.	జడమేటినల్ల సీటినరజ గా తూర్పు చెరు భు. 225.00 డిటా ⁴ బుడమీటివరవ గల పడ మర చెర్పు. 250.00	పాలుకడ్డతి. 52 9 26 70 0 0	సీజ్వరవలు, మెరుఖులు మంచిస్థితిలో నున్న పి. 80 సంవత్సరముల యూ మధ్య మెర్వు ల మరమ్మతు లోళ మువల్ల నష్టం రా లేదు.	1337 1338 1389 1340 1341 1342 1343 1344 1845	668 4 162 10 611 4 148 6 45 7 86 10	0 0 2 6 6	1839 1840 1341 1342 1348 1344 1345	10 8 25 26 14 34 7 19 1 0 14 41 14 19 12 5 0 2 4 11 41 8 1 8	చెర్వు గర్భములు దెవా వరికేన్ని ఏవిభ మైన పొండుతాట్లున్ను చేసియుండ గేదు.	}	1337, 1338 భస్తిల కొను పించాలేదు.
మ <u>ు</u> త్తం	270.00			1040	1,667 10	5 0	1940	76 8 44	పుట్టి 1 కి రూ 60 లు చొప్ప ఆయిన భర (పళారం సొక్తు.		

₹84... 6,867 10 5

78 4 రు ( కళ్ళ.

1908 వ సంజన్మ జరిమిలాడు అమరక బర్చబడిన గయాడు చూడుల తప్పేటు.

కృషా కిల్లా, బెజవాడ తాలూకా, నూటముక్కల.

వరుస సెంబరు,	ైగామం చేరు.		<b>ΧΟ</b> ΟΥ <b>Κ</b>	al of use aff v		
poss.	(A-mo mo.	ಾಹಕ.	සර්තා.	శుల్లం.	Emaj o.	రమారు్గు
(1)	(2)	(8)	(4)	(5)	(6)	(7)
1	హాటుగుక్కి కి యవైటు.		••	•••	•••	గయాకు భూములు యొవ రికేస్త్రి యొట్టి పొందుకా ట్లున్ను చేసి-ముండ లేదు.

ా 5 రు (కశ్మ.

్రృష్టా జిల్లా, బెజవాడ రాలూశా, కూటముక్కల యెస్టేటు రాలూకు.


వరుస సెంబరు.	్రామం చేరు.	ఎన్టేటు లెక్కలు యో స్థితలా భిన్న ది.	రిమారుμ.
(1)	(2)	(8)	(4)
1	గుంటాబ్లోల	హ్యాస్యూలు (శకారం ఆత్రసరంగలవై త్రన్నవి	
		ెనె 2 రు ఆడంగర్	ఈ క్రారం, మ్యాన్యూలు క్ర
		ేనే 3 రు మార్భులు	కారం, ఆభ్రసగంగల లెక్టలు
		ానె 6 రు తీరువ చాంప్లీలు	మాౖ≆ం ౖపతి <b>≍ంవ</b> త్సరం భం
		7 గ మస్తులేనియస్	టూభ్రన్నవి.
		ఇ 9 రు శాన్పులు	-
		ā 10 రు <del>అ</del> మరకం	
		ఇ 12 రు శివిండు	
		నె 13 రు వాసూలు బిలా	
		ాన 14 రు ఖాతా	
		78 15 రు ఇ <del>ర్పాలు</del>	
		ెన 18 రుర∳దు.అు	

78 6 రు (కశ్మ. కృష్ణా జిల్లా, ఔజవాడ తాలూశా, కూటకుక్కాల యన్టేటు.

జరుగ నెంబరు,			నగ <b>దు తాలూ</b> కు.	Χe	ా కాలూరు.		ఇవ్వబడిన	బాఖలుకా		
్రామం చేరు.	భసౌలీ.	డి మేండు.	వాస్తూలు.	engi	డి మేండు.	జానూలు.	vē.	ముజరాలు.	ఖడిన బా మలు.	ANDHO
(1)	(2)	(8)	<b>(4)</b>	(5)	(6)	<b>(7</b> )	(8)	(9)	(10)	LANDHOLDERS
						•			•	_
1 15-4: 1500	1837	•••				• • •	• • •			1337, 1338 1338 జెల్లు ససీల జెల్లు రెఖలు NTS
క,_ల.	1888	• • •			• •	•••	• • •	• • •	- * -	1838
·	1339	2,843 4 10	2,745 6 8	97 14 2	75 14 <b>6</b> .	75 14 6		• •		. ఫస్టరీల 🔄
	1840	<b>2,</b> 858 <b>4</b> 5	2,688 13 0	169 7 5	111 0 0	111 0 0				ెఖలు 🖔
•	1841	2,854 8 0	2,750 15 10	103 8 2	131 6 6	181 6 6		• • •		(⊼ကဆဴ ငိုဂ်
	1842	2,910 8 4	1,727 10 5	1,182 8 11	118 8 19	118 8 19	*** *	• • •	<b>:••</b>	ముమా 👆
	1343	2,869 7 5	1,538 13 6	1,385 9 i1	99 9 24	99 9 24	• • •			ము మా ల కుస్మడ్ హ మించక
	1344	8,563 12 3	2,189 10 4	1,374 1 11	110 10 11	1.10 10 1.1				మించక 🗒
	1345	8,697 12 2	1,927 1 2	1,770 11 0	110 15 84	110 15 84			58 11 0	\$ ¥
•	1846	8,424 2 5	1,720 4 4	1,708 14 1	122 9 26	122 9 26	•••	•••		ర్వం గనుక
										మా వడ్డ లేఖ

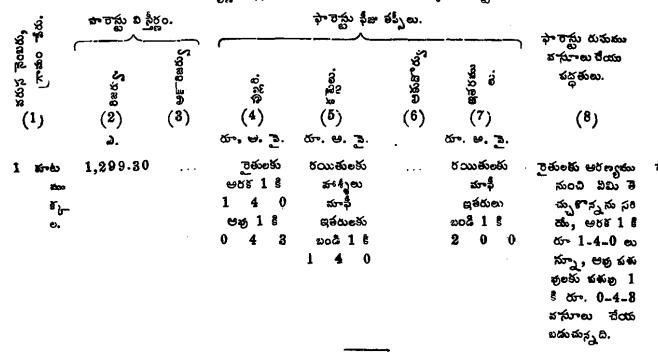
## 78 రు ౖబశ్చ.

కృష్ణా కల్లా, బెజవాడ తాలూకా, కూటముక్కల యాక్టేటు తాలూకు.



79 కు (క€}.

కృష్ణా జిల్లా, ఔజకాడ తాలూశా, హటముక్కల యన్టేటు.



7 10 రు (కశ్చ.

కృష్ణా కిల్లా, బెజవాడ తాలూకా, కూటకుక్కాల యన్లేటు.

<b>జరు</b> స <b>ెసెంబరు</b> ,	క్రమతం	) భూముల క	్ష్మీం.	ಮುಕ್ಕ _{್ಕ} ್ಕ	రిమారు _{గ్రా} ం
ౖగామం చేరు•	ెమరక.	සර්වා.	శుల్లం.		
(1)	(2) ಎ.	(3)	(4) 2.	(5) రూ. ఆ. మై.	(6)
1 మాటముక్కాల	181.86		74.20	255 5 6	ఈ భూములు యెగ్టేటుఖారి స్వా ధీనమందున్నవి. ఆశాదినుండి స్వంతకమతం, ఆనగా స్వంత శేవ్యము చేయించుకుంటూళు న్నారు.

7 11 రు భ శ్ఞ.

కృష్ణా జిల్లా, బెజవాడ తాలూకా, కూటముక్కల యస్ట్రేటు.

<b>వ</b> రుస		ರಾಷ್ಟ್ರೆ ಬಿಜ್ಜು, ಬಿಜಿಪಿ ಬಿ ರ ಬಿ ಕಿ ಕ್ರಿಕ್ಕ್ ಆಯಿನ ಹಾ, ಆಯಿನ ಟ್ಲಿಯ ಕೆ	
సెంబరు.	ౖనామం చేరు.	గవర్న ఉంటు సర్వేయా లేక పై) వేటు	8 <b>ათ</b> -ა.
		సర్వేయా.	
(1)	(2)	(3)	(4)
1	హ [.] టముక్క_ల	పూర్వపు జమీంచారుగారి కాలములో సోక్వ చేయించి లెక్కాలు వాసూలుచేయించి నట్లు కనుపడుతుందిగాని సోక్వ రికార్డు విమిన్ని లేదు.	యా శత్తు భూములకు సోర్వే శెంఖర్లు అన్నవి.

# Memorandum by Sri Raja Janardhana Krishna Rangarao Bahadur, Zamindar of Chikkavaram, etc., Estates Kistna district.

While generally adopting the memorandum submitted on behalf of the Madras Landholders' Association it is proposed to make a few observations on some of the questions formulated by the Committee by way of a supplement.

1. (a) There does not seem to be any unanimity of opinion in the Hindu Sastras on this point, but the term Bhagadeya which is the Sanskrit word for the King's share of the produce of land suggests that the king and the ryot are co-owners of the land. That this view is in accord with the opinion of certain eminent modern scholars will be shown later on.

Coming now to the Muhammadan theory of land revenue a quotation extracted from the Calloway's "Law and Constitution of India" will be found to be illuminating "when the inam, the leader of the faithful conquers the country by force of arms, if he permits the inhabitants to remain he imposes the Khiraj on their lands and Jazia on their heads. The land then remains the property of the conquered." It will be seen from the above quotation that the writer assumes the right of the conqueror to take the land itself. The conqueror as an act of prudence or generosity permits the conquered race to continue in the land. The Moghul theory of land revenue was thus based upon the assumption that the king was the owner of the soil, though he chooses to recognize private property. In Kistna district there are what are called Haveli lands which were divided into muttahs in December 1802 and brought under the permanent settlement. The present Challapalli and Vallur Estates organized in this manner. Haveli lands were those intended for the maintenance of troops or Muhammadan officers which were under the direct management of the fouzdar or the khilladar. These Haveli lands were not under the Deshmukhs and Deshpandyas who were responsible for the collections of the rest of the country.

The term zamindar literally means zamin land, darholder. The term talukdar, however is different. The term talukdar means a dependency. The literal meaning of the term zamindar seems to suggest that he is entitled to the land itself. Baden Powell in his "Land revenue in British India" makes the following observations: "The later rules of the countries that once were provinces of the Moghul Empire had come to claim to be owners by conquest of all land, at any rate they reckoned among state rights, not only the administration of justice, the command of the military force, etc., but most chiefly the right to the land including its revenue and other perquisites which they spoke of as the zamindari right. When the management of this was made over to the Raja or capitalist farmer, they called him the zamindar. In Oudh the Government was too tenacious of its own zamindari right to allow the trubulent local rajas to call themselves zamindar, lest they should assume that they had really recovered their old territorial claims. They therefore called them talukdars. These Oudh landholders never were pleased with this distinction. Nor to this day is the appellation regarded by them with much favour."

Baden Powell further points out that "Even in Akbar's time and in the Aini Adbien there are allusions to the term zamindar and it mean not the revenue farmer of the later time but the term zamin was used as synonimous with Bhumi". Baden Powell, Volume 1, page 505. (Evidently the Hindu term for the natural properietor or lord of the soil.) He further points out that many zamindaris were created for restoring cultivation or on condition of clearing the waste (jangalbari). This circumstance necessitated and facilitated the recognition of a hereditary right in the zamindaris. However, for a long time these zamindars were not permitted the right to alienate their lands, but about the year 1793, the East India Company, not only recognized the right of alienation but even called the zamindars right a proprietary one.

We now come to the British period. Various were the causes that led to the permanent settlement. When Warren Hastings ignored the rights of the zamindars and ousted many of them they complained to the House of Commons and as a result of their outcry Statute 24, George III, Chapter XXV, was passed in 1784, by which the East India Company, was commanded to institute as enquiry into the complaints that had prevailed that various rajas, zamindars and other landholders within the British territories had been unjustly deprived of or compelled to relinquish or abandon their respective lands to give orders for settling or establishing upon principles of moderation and justice according to the laws and constitutions of India and to establish permanent rules by which the tributes, rents and services of the rajas, zamindars and other native

holders should be in future rendered and paid to the company. It was thus deemed necessary to conciliate the various zamindars and persons occupying a similar position and so the system of permanent settlement was introduced and as above submitted the British Government itself created some new zamindaris.

That the East India Company deliberately recognized the right of these zamindars to the soil itself is clear from the provisions contained in some of the revenue realization laws of Bengal. When a permanently settled estate was sold for arrears of revenue, it involved the consequence not only of avoiding encumbrances, such as mortgages except leases in favour of Europeans, but also existing contracts about rentals. Soon after the permanent settlement regulations had been passed and were in force in Bengal, the Governor-General and the subordinates at Home began to call for a zamindari settlement in Madras also. But the district officers reported very unfavourably. But in 1799 positive orders were issued and threats conveyed that officers found slack in introducing the system will be removed. It was then that Regulation XXV of 1802 was passed in Madras. Section (1) of that regulation purports to grant to the zamindars and other landholders, their heirs and successors a permanent property in the land for all time to come. Section 2 of the same regulation declared that the proprietary right of the soil shall become vested in the zamindar or other proprietors of land and in their heirs and lawful successors for ever.

At the time the above regulation was passed the Government evidently thought that they had the proprietary right in the soil that they were conferring that right upon the zamindars and therefore they did not think it necessary to regulate the rights as between the zamindar and his ryots and left the same to be determined by contract between the ryot and zamindar (section 14 Regulation 25 of 1802). In the discussions which preceded the permanent settlement in Bengal, however Lord Cornwallis in his minute, dated 3rd February 1790 (fifth report Volume 1, page 615) expressed the opinion that the proprietary right of the soil conferred on the zamindars was not inconsistent with the right of the ryots to hold possession of the lands they cultivated so long as they paid the rent thereon, though the zamindars could not demand from them anything more than the accustomed rent nor dispossess them. The only inference that can reasonably be drawn from the absence of specific reference to the occupancy right of the ryot in the permanent settlement regulation is that while the Government is aware of the rights of the ryots arising by custom or otherwise they recognized that the zamindar is the owner of the soil. However 20 years after the passing of the permanent settlement regulation the Government thought it necessary to give some kind of legislative recognition to the rights of the ryots whatever they are and whatever their basis is. So, Regulation IV of 1822 was passed interpreting the Regulation of 1802. The later regulation declared that the earlier one was not intended to define, limit, infringe, or destroy the actual tights of any description of tenants.

The Rent Recovery Act VIII of 1865 did not deal with the subject of the nature of the rights to the soil. The Madras Estates Land Act was therefore the first enactment on the statute book of this Presidency defining the substantive rights of ryots and landholders. It is modelled generally on the Bengal Tenancy Act of 1885 but goes further than that Act in extending occupancy right to every ryot now in possession or who shall hereafter be admitted by a landlord to possession of ryoti land. By the term "ryoti land" is meant the public land of an estate as opposed to the private or home-farm lands in the special possession of the proprietor. The Hon'ble Mr. Forbes in introducing the original Estates Land Act Bill said in the course of his speech: "The Government have to hold the scales evenly distributing the benefits of the Act both to the landlord and the tenant"—and after summarizing the provisions of the Bill observes: "Looking at both sides, it must be admitted that the Government has as far as it lay in its power discharged with equal justice its obligations to safeguard the established rights of both zamindars and ryots in the sense of the old Regulation IV of 1822."

Thus though gradually the tenant is given the right of occupancy and protection against rack-rents it is not laid down anywhere that the zamindar has no right to the soil. On the other hand the Madras Estates Land Act confirms the view that the zamindar is the owner of the soil subject though to the occupancy rights of the ryots in ryoti lands. It is unnecessary to refer to the various decisions which laid down both before and after the passing of the Madras Estates Land Act that the State and zamindars are entitled to the soil. Whatever might be the conflicting theories of the Hindu Sastras, it is held at any rate since the Muhammadan conquest that the State is entitled

to the soil and the zamindar is a representative of the State, and as such has a right to the soil. It cannot be said that all the zamindars or even most of them were mere farmers of rent, and as submitted above, certain zamindaris were granted for improving agriculture by clearing forests and some were purchased from the British Government. It will be found that the zamindars did a lot to clear forests, form new villages, construct works of irrigation and generally contributed in various ways to the improvement of agriculture. In this connexion the opinion of Mr. Marshall will be found highly illuminating. He says: "In early times and in backward countries, even in our own age all rights to the property depended on general understandings rather than on precise laws or documents. The ownership of land is vested not in an individual but in a firm of which one member or group of members (it may be a whole family) is the working partner. The sleeping partner is sometimes the ruler of the State, sometimes he is an individual who inherits what was once the duty of collecting payments due to the ruler from the cultivators of a certain part of the soil but what in the course of silent time has become a right of ownership. If as is generally the case he retains the duty of making certain payments to the ruler of the State, the partnership may be regarded as containing three members of whom two are sleeping partners. The sleeping partner or one of them is generally called the proprietor or landholder or even the landowner." The relationship between the zamindar and ryot may therefore be described as one of partnership.

It is therefore submitted that the zamindar may also be called the owner of the soil subject to the right of occupancy of the ryot in ryoti lands.

- (b) The interest which the ryot has in the land is to cultivate it, to make improvements thereto, to increase its fertility, and to have a permanent heritable right of occupancy for purposes of cultivation at a fair rate of rent. The zamindar is the owner of the soil so that when it becomes unfit for agriculture whether by the discovery of mines or for other reasons the landlord becomes entitled to the land to the exclusion of the ryot to enjoy it in such manner as its altered character admits of.
- (c) As there is no provision for remission of peshkash due by the zamindar, it is not just to give the benefit of remission to the ryot.
  - 2. (e) Revision of rents in zamindari areas by executive action is not proper.
- 4. (a) Right to water-supply is not inherent as being appurtenant to the land. A source of irrigation can serve only a limited extent of land. If right to water is appurtenant to the land, every ryot will be entitled to claim irrigation facilities irrespective of the capacity of the source of irrigation. The landholder must have power to fix the ayacut of a particular source of irrigation and to regulate the supply as between the various lands included in the ayacut. Appropriate provisions may be made to protect ryots against arbitrary refusal of the landlord to afford irrigational facilities within the limits of the ayacut.
- (b) If the landholder is the owner of the soil, he has a superior right to the water-sources. The extent of the right however may thus be limited. He has a right to irrigate his home-farm land and distribute the surplus among the ryoti land fixing the ayacut. He can charge a fair water-rate and will be under an obligation to effect all necessary repairs.
  - 5. (a) Survey and record of rights is absolutely necessary.
- (b) The ryot should bear two-thirds of the expense of the survey and the land-holder one-third in respect of ryoti land.
- 6. Customary dues called "Miras" are being levied in several estates. These miras are usually paid to village servants and artisans such as washerman, potter, carpenter, etc. They are intended to encourage those people to settle in the village and be of use to the villagers. They are still necessary. They may be continued and appropriate provisions may be made to ensure their payment to the persons for whom they are extended.
- 7. (a) to (c) It is customary in certain zamindaris to allow the tenants free grazing rights in the waste land and also to permit them to take wood for agricultural purposes and also for purpose of fuel. They cannot however sell the wood. The existence of this right does not take away the right of the zamindar to assign portion of the waste land so long as there is a reasonably sufficient quantity of land available for the exercise of

the rights of the ryots. But the question arises whether the exercise of this right is limited to ryots holding ryoti lands or to all residents of the village concerned. An indiscriminate and unfettered exercise of the right would be disastrous. There is a necessity to preserve forests. In a few zamiudaris where quarries exist ryots are allowed according to custom to quarry stone for their personal use. The rights may be exercised freely subject to the control and regulation of the landholder apart from established custom the ryots have no rights. The unrescried portion of the forest is more than sufficient to satisfy the needs of the villagers for fuel, grazing of cattle and agricultural implements. It is particularly necessary to reserve forests in order to preserve hill slopes from arosion, to preserve the neighbouring villagers from floods, and to conserve water-supply. Reserve forests are also necessary to preserve and encourage animal life which is in a state of total annihilation. In the reserve forest, though zamindars go out for shooting, generally they observe some game-laws and also take adequate precautions against poaching. Consequently the number of animals will not be reduced. On the other hand if the whole forest is unreserved both tranquillity and the food-resources will become very scarce due to the cutting of wood and forest grazing, and the starving animals will be left to the mercy of the people at large. Communal lands and public paths so long as they are necessary must be set apart. But when they become unfit for the purposes for which they are set apart, they will be at the disposal of the landholder who may according to convenience convert them into ryoti lands or retain them as part of his home-farm.

- 8. (a) The existing provisions with regard to irrigation works are adequate. Where the landholder wilfully neglects the maintenance or repair of a work of irrigation, the Government may undertake the work on the application of the aggrieved parties after giving the landholder reasonable opportunity to undertake the work himself.
- 9. A yearly jamabandi is necessary both in the interests of the landholder and the ryot.
- 10. This is very important question and must be very carefully examined. The professed object of the Estates Land Act, viz., that a right of occupancy should be conferred upon the actually tiller of the soil has not been achieved till now. To ameliorate the condition of such tenants holding under a pattadar, legislation on the following lines may be contemplated:—
  - (1) Tenant holding under a pattadar acquires occupancy rights as against the pattadar by continuous occupation for 12 years and the pattadar to that extent acquires the status of a tenure-holder as under the Bengal Tenancy Act.
  - (2) No pattadar can eject his tenant so long as he pays the stipulated rent regularly.
  - (3) No pattadar can eject his tenant except by means of a suit.
  - (4) If at any time before a decree in ejectment is passed against him, a tenant of a pattadar pays all arrears of rent and the costs of suit, the claim for ejectment should be disallowed.

The tenant of a pattadar can as of right pay the rent due to the zamindar and claim credit for the same in the rent payable by him to the pattadar.

The tenant of the pattadar must have a right to get his name entered in the village accounts and in all precedings by the zamindar for recovery of rent by way of suit or distress the pattadar's registered tenant should be a necessary party. Subject to the above condition, the rent due to the zamindar shall be a first charge upon the crop raised by the pattadars as well as the land itself.

- 11. (a) & (b) The jurisdiction of the Board of Revenue as well as that of revenue courts should be abolished. Jurisdiction to try all cases under the Estates Land Act should be transferred to the ordinary civil courts, the court of first instance being invariably that of the district munsif.
- 12. (b) The zamindar should be given a charge for the amount of the jodi, kattubadi, etc., upon the inam or mokhasa concerned. The term 'rent' originally included jodi also but the same was excluded from the definition by a later amendment. The amendment was uncalled for. The original definition of rent including claim like jodi, kattubadi, etc., may be restored in the Madras Estates Land Act.

# Memorandum by Sri Bhamidipati Satyanarayana, Receiver of Chinehinada, Narasapur taluk, dated 6th January 1938.

భడమటి గోబావరి కిల్లా, నార్పాపురం తాలూకా, చించినాడ ఎస్టేటు, చించినాడ ౖగామము. తాలూకు పైనల్ రెంటురోలు రిజిజ్జరు.

		చైనల్	<u>ඉං</u> ආද _ු න ද	కిజిక్టురు.						
			* <u>*</u>		ණිර <b>ු</b>	4 <u>5</u>		క్రమ <b>మం</b> ఇ సంగ		-చ్చ
<b>పట్టా</b> సౌంబరు, పట్టాచారుని పేరు.	ని స్ట్రాలురు, సబ్డుజ్.	<u>చర్తి</u> తం.	88°% ఆఫ్ లెట్టు [వకారం శిమ్మ	* os to so so so so so so so so so so so so so	(4), (ర్) కలుములభిదం.	2) The section of the control	্ড বাত্তমন্ত গ্ৰহণ	क्ष्याद्वस्त्र ५०॥४०	क्रक्टर्स रंगाठ०	& 2011 % 50 11 % 50 11 % 50 11 % 50 11 % 50 11 % 50 11 % 50 11 % 50 11 % 50 11 % 50 11 % 50 11 % 50 11 % 50 11 % 50 11 % 50 11 % 50 11 % 50 11 % 50 11 % 50 11 % 50 11 % 50 11 % 50 11 % 50 11 % 50 11 % 50 11 % 50 11 % 50 11 % 50 11 % 50 11 % 50 11 % 50 11 % 50 11 % 50 11 % 50 11 % 50 11 % 50 11 % 50 11 % 50 11 % 50 11 % 50 11 % 50 11 % 50 11 % 50 11 % 50 11 % 50 11 % 50 11 % 50 11 % 50 11 % 50 11 % 50 11 % 50 11 % 50 11 % 50 11 % 50 11 % 50 11 % 50 11 % 50 11 % 50 11 % 50 11 % 50 11 % 50 11 % 50 11 % 50 11 % 50 11 % 50 11 % 50 11 % 50 11 % 50 11 % 50 11 % 50 11 % 50 11 % 50 11 % 50 11 % 50 11 % 50 11 % 50 11 % 50 11 % 50 11 % 50 11 % 50 11 % 50 11 % 50 11 % 50 11 % 50 11 % 50 11 % 50 11 % 50 11 % 50 11 % 50 11 % 50 11 % 50 11 % 50 11 % 50 11 % 50 11 % 50 11 % 50 11 % 50 11 % 50 11 % 50 11 % 50 11 % 50 11 % 50 11 % 50 11 % 50 11 % 50 11 % 50 11 % 50 11 % 50 11 % 50 11 % 50 11 % 50 11 % 50 11 % 50 11 % 50 11 % 50 11 % 50 11 % 50 11 % 50 11 % 50 11 % 50 11 % 50 11 % 50 11 % 50 11 % 50 11 % 50 11 % 50 11 % 50 11 % 50 11 % 50 11 % 50 11 % 50 11 % 50 11 % 50 11 % 50 11 % 50 11 % 50 11 % 50 11 % 50 11 % 50 11 % 50 11 % 50 11 % 50 11 % 50 11 % 50 11 % 50 11 % 50 11 % 50 11 % 50 11 % 50 11 % 50 11 % 50 11 % 50 11 % 50 11 % 50 11 % 50 11 % 50 11 % 50 11 % 50 11 % 50 11 % 50 11 % 50 11 % 50 11 % 50 11 % 50 11 % 50 11 % 50 11 % 50 11 % 50 11 % 50 11 % 50 11 % 50 11 % 50 11 % 50 11 % 50 11 % 50 11 % 50 11 % 50 11 % 50 11 % 50 11 % 50 11 % 50 11 % 50 11 % 50 11 % 50 11 % 50 11 % 50 11 % 50 11 % 50 11 % 50 11 % 50 11 % 50 11 % 50 11 % 50 11 % 50 11 % 50 11 % 50 11 % 50 11 % 50 11 % 50 11 % 50 11 % 50 11 % 50 11 % 50 11 % 50 11 % 50 11 % 50 11 % 50 11 % 50 11 % 50 11 % 50 11 % 50 11 % 50 11 % 50 11 % 50 11 % 50 11 % 50 11 % 50 11 % 50 11 % 50 11 % 50 11 % 50 11 % 50 11 % 50 11 % 50 11 % 50 11 % 50 11 % 50 11 % 50 11 % 50 11 % 50 11 % 50 11 % 50 11 % 50 11 % 50 11 % 50 11 % 50 11 % 50 11 % 50 11 % 50 11 % 50 11 % 50 11 % 50 11 % 50 11 % 50 11 % 50 11 % 50 11 % 50 11 % 50 11 % 50 11 % 50 11 % 50 11 % 50 11 % 50 11 % 50 11 % 50 11
445	15	<b>/0</b> >		κο Ο	4	pa (a)	QQ QQ	\\\\\\\\\\\\\\\\\\\\\\\\\\\\\\\\\\\\\\		
(1)	(z)	っ. (3)	(4) ∞	(5)	(6) పె. రూ.	(1) ∞.	(მ) ბნი.	( ⁹ ) రూ.	(10) ლ.	(11) ఈ.
			రూ.ఆ.ై. మూలు శల్లం.	రూ.ఆ.	<u>.</u>	w	<b>.</b>	ω-,	<b>w</b> -,	
1 రుదాలా నారాయణరా	15–7	0.35			0				•	
് കൂട്ട് ക് ക് സ് ഡ് ജ്.	20-12 50-8 67-6 88-2 5 99-1 A 107-6 109-1 110-1 110-1 117-12 138-2 174-2 4 182-5 199-3 208-3 A 210-1 211-3	0.44 0.98 1.58 0.72 0.29 2.83 0.54 1.79 5.37 2.59 1.11 0.47 0.12 0.22 0.46 3.75 0.38	0 I 10 1 5 7 4 8 8 4 12 3 2 11 2 0 14 11 0 13 8 2 0 0 6 1 1 7 3 7 8 7 5 0 4 11 2 10 1 1 0 0 1 1 0 0 1 1 5 2 12 10 8 1 0 2	3 10 8 1 16 13	000000000000000000000000000000000000000				·	
		24.46	69 10 10	217 1	0					
			పొరక.				,			
	139-2 182-10 183-15 197-14 232-1 B	0·07 0·04 0·15 0·14 1·16	0 3 9  0 7 7 3 5 7	0 3 0 2 0 14 0 7 3 8	0 0 0 0					
		1.56	4 0 11	5 2	<u> </u>					
						7 0	0	0	8	•
		26.02	73 11 9	222 3	148	103	133	162 13	192	22
								<del></del>	. —	-
		మా	ఘాలు శ్రస్త్రం	•						
కి రు్దారాజు కలరామకృష్ణం రాజు మైనరు గార్డియ్ కల్లి భ్రదాయమ్మ.	19-1 7 20-7 30-5 A 74-2 87-3 B 3 D 98-1 B 122-1 A 133-1 179-1 186-3 188-3 189-4 191-2 B 198-7 B 200-1 B	0.47 0.82 0.19 1.15 4.58 0.42 1.02 1.63 4.18 3.36 4.56 0.27 0.02 0.54 1.28 0.30 0.35 0.98	0 14 4 3 1 1 0 9 0 0 5 6 1 6 3 0 14 2 2 2 4 0 7 11 1 3 6 1 4 3 0 0 11 1 15 5 0 11 1 5 0 11 1 3 1 8 0 2 9 8	6 12 1 9 9 8 48 11 3 0 7 4 13 7 34 8 27 12 32 8 2 14 0 3 4 7 2 0 12 3 2 14 3 5 7 0	0 0 0 0 0 0 0 0 0 0 0 0 0 0 0 0 0 0 0 0					

11 Q-PART IV-27

.808	ESTATI	ES LAN	ID ACT C	OMMITT	LEE	•		LOD	menu	124
	<b>2</b> 18 18		<b>ৰ</b> ক্ৰু		S KO	4 স্থ্য		కుము? స్ట్రాస్ట్రాస్ట్రాస్ట్రాస్ట్రాస్ట్రాస్ట్రాస్ట్రాస్ట్రాస్ట్రాస్ట్రాస్ట్రాస్ట్రాస్ట్రాస్ట్రాస్ట్రాస్ట్రాస్ట్రాస్		<b>*</b>
<b>పట్టా సెంబరు,</b> పట్టాడారుని <b>పే</b> రు.	నోర్వ సెంబరు, స <b>్తో పి</b> విజిక్	క: <u>ర్తి</u> <del>క</del> ం.	8 4 2 2 2 2 2 2 2 2 2 2 2 2 2 2 2 2 2 2	SK OWOSERRY	(4), (5) కలముత భేగం.	क्रांट्रं १०॥४०	<b>む</b> のなま 次のE なっ	Karks Kollo	TEKK KORKO	Sough Mosto
(1)	(3)	(3)	(4)	(5)	(6)	(7)				(11
, ,		۵.	గా. <b>ఆ.</b> హై	రూ <b>.ఆ.</b> ై		-	రూ.	. ლ.	రూ.	` \$*
	100 17	0.47	<b>™</b>	0 0 4						
	139–17 232–1 A	0·67 1·19	1 15 9 3 7 0	2 0 (	<u>,</u>					
		1.86	5 6 9	5 9 (						
		28.22	31 4 3	229 4 (	, <del>-</del>	13 0	9	0	0	•
•		20 22	02 1 0	<b>22</b> 0 x .	198	0	110	150	189 10	Ž
		<del></del> హ	———— •మూలు ప్ల్లం.							
🤔 ర్ముదాాజు బాలవిజయ వెంక	98-1 A 100-1	1·50 3·81	0 7 3		<b>)</b>					
<b>6υ χ Ο δο 30- 10-20-20-</b>	100-1 102-2 122-I B 123-2 B 177-2 5 186-4 191-2 A 194-1 196-4 7 198-1 B 2 3 7 A 202-3 5 6 203-2 206-2 3 208-3 B	3.81 3.22 0.82 2.40 1.61 0.01 0.24 0.60 3.05 0.47 0.23 0.47 0.23 0.47 0.02 1.95 0.60 2.195 0.60 2.151 0.60 2.151 0.60 2.151 0.60 2.151 0.60 2.151 0.60 2.151 0.60 2.151	1 2 5 0 15 6 0 3 5 1 7 0 5 6 5 0 0 6 1 1 1 1 12 5 9 0 4 1 3 2 0 10 10  0 13 3  0 13 3  7 2 1 2 12 11 7 12 0 1 10 6 7 3 5 0 1 5 50 13 11 3 50 5 6 1 5 6 5 1 6 7 8 8 8 8 8 8 8 8 8 8 8 8 8 8 8 8 8 8	26 9 6 12 19 13 13 5 0 1 2 0 5 11 29 0 3 14 2 3 4 7 2 3 2 11 2 14 0 6 0 3 18 8 5 11 20 2 4 14 23 14 0 5						
		29.36	56 11 7	246 6	189 10 0	0 01 1	o ,	8	•	•
•					188	. <del></del>	133	170	<b>\$08</b>	l sas
ఫామంత పూడి వెంకట నుం దరామ రాజు, నుబ్బ రాజు, బెలాసూర్యనా రాయణ రాజు మైనర్లు నాగ్డియక్ తల్లి బెల్తి ఫిరానుందరమ్మ.	5 79–6 9 82–2 83–7	5.33 1.11 0.84 0.12 0.14 1.33 1.23 0.76 2.46 2.49 0.49 0.02 0.85 0.47	*************************************	1 4 1 8 14 2 8 12 5 7 17 8 26 7 3 8 0 2 7 0	0 0 0 0 0 0 0 0 0 0 0 0 0 0 0 0					

			* <u>*</u> *	·	• <b>शै</b> ळ <b>े.</b>	3 <u>5</u>	್ಮಕ್ಷ್ಮ ಆಮೈ	క్రమ <b>ము</b> సంగత్	ਨਾ ਹੈ? )ਲਾਬੇ	c c
శుట్ట్రా సెంబరు, శుట్ట్రా చారుని పేరు.	స్ క్ కెంబరు, స <b>బ్ డిబజ్</b> .	<u>కర్తి</u> కం.	8 8 2 2 8 2 8 2 8 2 8 2 8 2 8 2 8 2 8 2	A CONCESSORY	(4), (5) కలముల భేదం.	කානස් අග  රි ි	DOMES NO BOO	<b>Б</b>	क छारस यंशाय	Conde Folido
(1)	(2)	(3)	(4)	(5)	(6)	<b>(</b> ⁷ )	(8)	<b>(9)</b> (	(10)	(11)
		ఎ.	రూ.అ.ై.	్డ్.అ.ాదు	రూ.	యా.	యా.	రూ.	హ.	œ.
			ఘౌరక.							
	197-2 B 234-3	1·10 0·67	2 8 3 1 6 4	3 5 0 2 0 0						
		1.77	3 14 7	5 5 0						
		70.47	40 0 0	170 10 0	3	•	3	0 0	14 0	9
		19-41	43 8 6	172 12 0	139	69	96	121	146 1	172 12
		<del></del>		<del> </del>	<del></del>					
⁵ రు _{డ్} రాజు <b>గు</b> ్రాజు	19-8	0-92	మూలు పల్లం. 3 5 7	7 9 0						
	1072 1082 1752	0·42 2·48	1 1 4 6 7 1 0 12 7	3 7 0 20 7 0 2 14 0						
•	177–3 202–1	0·27 3·03 1·89	7 9 9 4 12 4	25 0 0 17 15 0						
	206-1	2.93	7 6 3	27 13 0						
		11.94	31 6 11	105 1 0	•					
,	13 <del>9-8</del>	0.34	ెమరక. 1 2 1	1 0 0						
•	230-5 232-9	0.97 1.17	$\begin{array}{cccccccccccccccccccccccccccccccccccc$	1 0 0 2 15 0 3 8 0						
		2.48	4 13 1	7 7 0						
					0	0	•	0	0	0
		14-42	36 4 0	112 8 0	76 4	8 11 8	66 12	82	<b>1</b>	113 8
		చూ	- మూ <b>లు</b> సల్లం.					<del></del>		
್ రుడ్రాజు నరశింహ రాజు	107–5 108–1	0·40 2·29	1 0 6 5 15 1	3 5 0 18 14 0	; ;					
్(గోపాల రాజు కుమా రుడు).	134 <u>4</u> 141–2	0·87 1·01	0 4 11 2 10 8	6 3 0 9 10 0	) i					
రుడు).	179-2 194-2 198-8	2.69 1.34	4 9 10 3 13 0	28 9 0 12 12 0	•					
	1900	9.52	$\begin{array}{c ccccccccccccccccccccccccccccccccccc$	8 12 0	,					
					•					
	179–9	Q·08	<b>ొ</b> మరికే.	0 8 0	•					
	183–3 7	0·49 0·82	1 10 0 1 10 2	2 15 0 4 15 0	<b>)</b>					
	9 1973 2313	0·44 1·12 0·60	0 13 6 2 9 0 1 11 1	2 10 0 3 6 0 1 13 0	);					
	15 234–14	0·46 0·31	1 8 1 0 11 5	1 6 0 0 15 0	)					
		4.32	10 9 3	18 8 0	) 			_		
			<del></del>		0 =	O 60	0	0 8	0 8	-0
		13.84	37 7 10	106 9 (	(C	9	61.8	76	91 8	106 9
			+		-	-				

400	TOIAI	es lar	VD ACT	COMMIT	TEE			Į O.	unch	nada.
•			<b>8</b> ;	ను.	् हि	15		క్రమము ఇక్కాసంగ		. _{ep} 7
<b>పట్టా</b> సొంఖరు, పట్టా చారుని పేరు.	స్త్యంబరు, సబ్డిముజ్	క <u>ి</u> కం.	8 8 5 8 5 1 8 5 1 8 5 1 8 5 1 8 5 1 8 5 1 8 5 1 8 5 1 8 5 1 8 5 1 8 5 1 8 5 1 8 5 1 8 5 1 8 5 1 8 5 1 8 5 1 8 5 1 8 5 1 8 5 1 8 5 1 8 5 1 8 5 1 8 5 1 8 5 1 8 5 1 8 5 1 8 5 1 8 5 1 8 5 1 8 5 1 8 5 1 8 5 1 8 5 1 8 5 1 8 5 1 8 5 1 8 5 1 8 5 1 8 5 1 8 5 1 8 5 1 8 5 1 8 5 1 8 5 1 8 5 1 8 5 1 8 5 1 8 5 1 8 5 1 8 5 1 8 5 1 8 5 1 8 5 1 8 5 1 8 5 1 8 5 1 8 5 1 8 5 1 8 5 1 8 5 1 8 5 1 8 5 1 8 5 1 8 5 1 8 5 1 8 5 1 8 5 1 8 5 1 8 5 1 8 5 1 8 5 1 8 5 1 8 5 1 8 5 1 8 5 1 8 5 1 8 5 1 8 5 1 8 5 1 8 5 1 8 5 1 8 5 1 8 5 1 8 5 1 8 5 1 8 5 1 8 5 1 8 5 1 8 5 1 8 5 1 8 5 1 8 5 1 8 5 1 8 5 1 8 5 1 8 5 1 8 5 1 8 5 1 8 5 1 8 5 1 8 5 1 8 5 1 8 5 1 8 5 1 8 5 1 8 5 1 8 5 1 8 5 1 8 5 1 8 5 1 8 5 1 8 5 1 8 5 1 8 5 1 8 5 1 8 5 1 8 5 1 8 5 1 8 5 1 8 5 1 8 5 1 8 5 1 8 5 1 8 5 1 8 5 1 8 5 1 8 5 1 8 5 1 8 5 1 8 5 1 8 5 1 8 5 1 8 5 1 8 5 1 8 5 1 8 5 1 8 5 1 8 5 1 8 5 1 8 5 1 8 5 1 8 5 1 8 5 1 8 5 1 8 5 1 8 5 1 8 5 1 8 5 1 8 5 1 8 5 1 8 5 1 8 5 1 8 5 1 8 5 1 8 5 1 8 5 1 8 5 1 8 5 1 8 5 1 8 5 1 8 5 1 8 5 1 8 5 1 8 5 1 8 5 1 8 5 1 8 5 1 8 5 1 8 5 1 8 5 1 8 5 1 8 5 1 8 5 1 8 5 1 8 5 1 8 5 1 8 5 1 8 5 1 8 5 1 8 5 1 8 5 1 8 5 1 8 5 1 8 5 1 8 5 1 8 5 1 8 5 1 8 5 1 8 5 1 8 5 1 8 5 1 8 5 1 8 5 1 8 5 1 8 5 1 8 5 1 8 5 1 8 5 1 8 5 1 8 5 1 8 5 1 8 5 1 8 5 1 8 5 1 8 5 1 8 5 1 8 5 1 8 5 1 8 5 1 8 5 1 8 5 1 8 5 1 8 5 1 8 5 1 8 5 1 8 5 1 8 5 1 8 5 1 8 5 1 8 5 1 8 5 1 8 5 1 8 5 1 8 5 1 8 5 1 8 5 1 8 5 1 8 5 1 8 5 1 8 5 1 8 5 1 8 5 1 8 5 1 8 5 1 8 5 1 8 5 1 8 5 1 8 5 1 8 5 1 8 5 1 8 5 1 8 5 1 8 5 1 8 5 1 8 5 1 8 5 1 8 5 1 8 5 1 8 5 1 8 5 1 8 5 1 8 5 1 8 5 1 8 5 1 8 5 1 8 5 1 8 5 1 8 5 1 8 5 1 8 5 1 8 5 1 8 5 1 8 5 1 8 5 1 8 5 1 8 5 1 8 5 1 8 5 1 8 5 1 8 5 1 8 5 1 8 5 1 8 5 1 8 5 1 8 5 1 8 5 1 8 5 1 8 5 1 8 5 1 8 5 1 8 5 1 8 5 1 8 5 1 8 5 1 8 5 1 8 5 1 8 5 1 8 5 1 8 5 1 8 5 1 8 5 1 8 5 1 8 5 1 8 5 1 8 5 1 8 5 1 8 5 1 8 5 1 8 5 1 8 5 1 8 5 1 8 5 1 8 5 1 8 5 1 8 5 1 8 5 1 8 5 1 8 5 1 8 5 1 8 5 1 8 5 1 8 5 1 8 5 1 8 5 1 8 5 1 8 5 1 8 5 1 8 5 1 8 5 1 8 5 1 8 5 1 8 5 1 8 5 1 8 5 1 8 5 1 8 5 1 8 5 1 8 5 1 8 5 1 8 5 1 8 5 1 8 5 1 8 5 1 8 5 1 8 5 1 8 5 1 8 5 1 8 5 1 8 5 1	इ.च.९.४ का वेशक्र ११४ का व्यक्ति १९४० व्यक्ति	(4), (5) ferme	Toward Follo	चटद्वस र्राठा	\$60185 \$60185 \$60185 \$60185	क्रकार्य २०१४०	CONER FOILES
(1)	(2)	(3)	(4)	(5)	<b>(6)</b>	(7)	(8)	(9) (	(10)	(11)
		ఎ.	<b>రూ.ఆ</b> .ై	<u>.</u> రూ.ఆ.	<u>ა</u> . თ	. <b>დ</b> -	. ბრ	. రూ.	యా.	థా.
		మా	యూలు శల్ల	0.						
7 రుడ్రాజు మహలడ్ఞీ రాజు.	67-7 88-4 107-4 111-2 A 116-6 141-3 6 144-9 196-1 198-4 205-5 210-3 212-2	1·19 0·31 0·58 0·21 2·46 0·33 0·74 0·04 0·40 2·25 0·44 0·08 2·22 11·25	3 0 1 0 14 3 1 7 10 0 8 4 6 7 7 0 13 11 1 15 3 0 1 7 0 13 10 6 3 3 1 7 0 0 3 9 5 10 7	12 10 3 5 4 13 1 12 20 5 3 2 7 1 0 6 3 13 21 6 4 3 0 14 23 9	000000000000000000000000000000000000000					
			ಮರಕ.							
	232 <b>–8</b> 233–5 234–2	1.08 0.37 0.68	3 1 11 1 2 8 2 0 2	1 2	0 0 0					
		2.13	6 4 9	6 7	0					
		13.38	36 0 0	113 10	77 10 0	51 8 0	67 0	83 8	98 1 0	) or ett
		- <del></del>								
· 8 * * ****	1–7	av•a 1∙33	మూ <b>లు</b> పల్లం 3 5 2		0					
ి ఈ డారాజు నరశించా రాజు (సూర్య రాజు కుమా రుడు).	11-1 9 25-1 51-2 5 52-8 54-3 79-2 113-12	1.40 0.40 0.64 0.15 0.78 0.60 0.58 0.09	3 13 9 1 1 8 2 10 8 0 9 2 2 15 5 2 8 0 2 12 0 0 3 0 0 7 2	11 9 3 5 5 5 1 4 6 7 4 15 4 13 0 15	000000000000000000000000000000000000000					
			_		0	0	•	-	•	
		6-17	20 6 0	51 3	30 13	80 84	32 10	38 13	\$	10
		మా	మూలు శల్లు	) <b>.</b>						
ి ర్ముదారాజు సూర్య ారాజు మైనరు గార్డియక్ బం గారయ్య.	2-10 12 15-2 5 A 16-1 3 20-8 79-8 111-13	0·24 0·22 0·68 0·35 0·84 0·41 0·18	0 10 1 0 8 11 1 11 7 0 14 3 2 3 2 1 0 8 0 8 8 0 5 0 0 3 10	1 13 5 10 2 14 6 15 3 6 1 8	0 0 0 0 0 0 0 0 0 0 0 0 0 0 0 0 0 0 0 0				<b>1</b>	-
		<b>3</b> ·21	8 2 2	26 14	0 81 81 81 81	***************************************				-

i	, Lagg		* žy	•	朝女0.	* 2	_	క్రమ <b>కుం</b> <b>క</b> ్గుంగ		
కట్టా సెంబరు, కుట్టాణాడుని ేవరు.	pol ponce, hardone	కర్తి కు.	8 T & B & B & B & B & B & B & B & B & B &	PAC WORKER	(4), (6) texture that.	Tank & Follo	उठाउँ र राजि	Konsta Kolito	PERK KOUEK	CONER SOUR
(1)	(2)	(3)	(4)	(5)	(6)	(7)	(8)	(9)	(10)	(11)
		۵.	రూ.ఆ.₹.	రూ.ఆ.పై.	రూ,	రూ.	<b>5</b>	రూ.	రూ.	రూ.
		మా	మూలు పల్ల <i>ం</i> .							
10 ర్కువాలు వెంక్రటాజు ("వెంక్రబాజు కుమారు	82-4 104-4	0·78 0·61	2 3 1 1 9 11	6 7 0 5 1 0		<del></del>				
డు).		1-39	. 3 .13 0	11 8 0	7 11					
		మా	మూలు పల్లం.	<del></del>		•				
¹¹ రు _{గ్} దాంజు చిన నరశింహ	109-2	2-29	5 15 1	18 14 0						
11 రుదాలజు చిన నరశింహ ాజు.	134-3 141-4 8 175-1 191-1 194-8 199-2 200-1 A 204-4 5 205-3 208-8 218-1 6	0.92 0.18 0.90 0.20 1.98 1.38 0.36 0.76 0.16 0.36 0.42 2.31 3.35 1.10	0 5 1 0 7 8 2 6 1 0 9 4 5 10 7 3 14 10 0 15 11 3 4 3 0 8 5 1 2 11 1 5 3 5 13 6	6 9 0 1 11 0 8 9 0 2 2 0 18 13 2 0 3 7 0 1 8 0 3 7 0 4 0 0 21 15 0 23 14 0 7 13 0	.:					
		16-67	32 6 11	143 0 0	•					
			ಕ್ರುರೆ ಕ	·:						
	112-11 228-9 234-13	0-03 0-31 0-78	0 1 3 0 10 9 1 12 6	0 2 0 0 15 0 2 5 0						
		1.12	2 8 6	3 6 0						
		17-79	34 15 5	146 6 0	4.	8	1 0	12 0	1 0	9
				,	. 11	51	19	101 12	124	146
		•								
12	111-4 A	0-12	మూలు పల్లం. 0 711	1 0 0	•					
12 రుడ్డరాజు సుబ్బ రాజు (సూర్య రాజు కుమా రుడు).	130-2 5 8 131-6	0·14 0·07 0·27 0·32 0·20	0 7 2 0 3 7 0 10 6 0 11 7 0 8 7	1 0 0 1 3 0 0 9 0 2 4 0 2 5 0 1 7 0	 					
•	8 146 <b>–5</b> 151– <b>2</b> 165–6	0·15 0·52 0·12 0·34	0 6 0 1 2 4 0 5 0 0 11 9	1 1 0 4 15 0 1 2 0 2 13 0	i 13 1					
	172–15 17 <b>20</b> 192–4	0·03 0·14 0·15 0·12	0 1 0 0 4 9 0 5 1 0 4 8	0 5 0 1 8 0 1 10 <b>0</b> 1 2 0	<del> </del>					
		2.69	6 9 11	23 4 0	•					
I Q-PART IV	7—28	•								

220	DUINI	J LIAN	D AUI U		13 13		Ľ	) TITTI (I	mond	,	
	୍ମ୍ୟୁ ଜୁନ୍ତ କୁଷ୍ଟ		* <u>*</u>	·	න්න o.	43	) ( <b>೯ಮ</b> ) ಆಮ್ಮೆ	క్రామము సంగ —	ਨਾ "ਹੈਾ ਰਿਲਾ•ੀ	¢5	
శుట్టా సెంబరు, శుట్టాబారుని చేరు.	స్తోన్ సెంబరు, సబ్దేవిజిక్	<u>పర్త</u> <b>క</b> ల.	83 % 65 78 (18)	ads Own San San San San San San San San San Sa	(4), (6) forme \$50.	Budde Holldo	चंद्रिस र्वाउँ	for Ka Sollo	WENTE YOUTO	CONE FOIR	
(1)	(2)	(8)	(4)	(5)	(6)	(7)	(8)			(11)	
	` '	۵.	రూ.ఆ.పై.	రూ.ఆ.పై			రూ.	రూ.	యా.	თ	
			హిరక్.	•							
	233-7	0-10	0 3 4	0 5 0							
	9	0.11	0 3 8	0 5 0							
		0.21	0 7 0	0 10 0							
		2.90	7 0 11	-23 14 0	13 0						
		2.00	, 0 11	-23 14 U	19						
				<del></del>			_		. ——		
•	100 E		యాలు శల్లం.		•						
13 ర్మదారాజు రామారాజు (*సు బృహాజు కుమారుడు).	120-5 130-9 11 137-3 7	0·21 0·16 0·22 0·48 0·24	0 8 3 0 6 3 0 8 8 0 13 3	1 12 0 1 5 0 1 13 0 3 7 0 1 11 0	1						
	142–1 . 3 A	1.53 0.89	3 10 9 2 8 11	1 11 0 14 9 0 8 7 0							
	151–1 6	0·24 0·18	0 13 5 0 4 4	2 5 0 1 11 0	ı						
	165–5 7	0·35 0·38	0 12 2 0 13 2	2 14 0							
	168-2 169-8	1·14 0·54	110	5 12 0							
	172–14 21	0·42 0·37	0 14 1 0 12 5	4 7 0 3 15 0							
		7-35	16 2 0	69 4 0							
			హుందక.	<del>,                                    </del>							
	136-6 9 10	0·55 0·41 0·12	1 1 3 0 10 5 0 3 3	1 10 0 1 4 0 0 6 0	i						
	12 16	0.86 0.11	1 7 8 0 3 0	2 9 0	1						,
	20 233–1	0·02 0·12	0 0 6	0 1 0	1						
	. 6	0·11 0·10	0 3 8 0 3 4	0 5 0	ì						
	8 11	0·11 0·10	0 3 8 0 3 4	0 5 0 0 5 0							
		2.61	4 11 8	7 13 0	•						
			<del></del>	<del></del>	0	•	0	•	c	•	
		9.96	20 13 8	77 1 0	+ 99	328	43 5	9	65 13	11 1	
			<del> </del>								
		భూభ	యాలు చల్లం.								
14 రృద్ధాజు సౌమ రాజా (ల	32-2 33-1	0·80 •	0 13 9	3 2 0 6 10 0							
చ్చి రాజు కుమారుడు).	113-10 11	0·18 0·21	0 6 6	1 8 0 1 12 0							
		1.57	3 11 10	13 0 0	•						
			మొరకి.		•						
	228-5	0.05	0 2 1	0 2 0							
		1.62	3 13 11	13 2 0							

Cninchinadaj	LANDAO	UDERS	DIALDM	7214 I D.—I	аш	4.7			1	.1.1	
7	98 G		శి సు 	•	(전) (전)	4%			్రీకమయా హెచ్చు సంగతితా		
్ <b>శట్టా గె</b> ంఖరు, పట్టాచారు <b>ని పే</b> రు	Bec. Box Sook Sov	<u>క ి</u> కం.	88°% 68°%.	Baron est de de la la la la la la la la la la la la la	(4), (5) కలముల భేదం	Book Kolibo	चेठद्वर १०॥ ४०	Sorte Solido	Renks Solido	COMBE TOHE	
(1)	(2)	(3)	(4)	(5)	(6)	(7)	(8)	( <del>9</del> )	(10)	(11)	
	\ /	۵.	రూ.ఆ.ై.	రూ.ఆ.ౖౖౖౖ.		దా.		య	యా,	యా.	
			 ചെയ്യുട	_,							
:15 ర్మదాజు పెద వింక్షటాణ (సుబ్బ రాజు కుమాడ డు).	719-0	0.55 1.71 1.14 0.31 0.77 0.48 1.04	3 12 8 5 15 7 3 2 3 1 0 8 2 15 5 1 2 5 3 5 5	4 9 0 14 2 0 8 2 0 2 15 0 6 6 0 3 15 0 11 1 0	i I						
		6-00	21 6 5	51 2 0							
			ಮರಕ.								
	136-21 232-3	0-03 2-90	0 13 4	0 1 0 8 11 0				•			
	102-0	2-93	0 13 4	8 12 0							
		8-93	22 3 9	59 14 0	01 +	29 12 0	37 4 0	44 12	52 5 0	69 14 0	
			<del></del>			<del>`</del>			<del>-</del>		
		మా	ామూలు శల్లం	)•							
∷16 రు _{ట్} డాజు నారాయణా జు (మా _{ట్} రాజు కుమార డు).	79-14 B	0·21 0·28 0·20 0·24 0·30 0·12	0 5 7 0 9 4 0 6 6 0 7 11 0 10 0 0 7 4	2 4 0 3 0 0 2 2 0 2 9 0 2 14 0 1 0 0							
		1-35	2 14 8	13 13 0							
			మిరక.								
	232-10 B	0.16	0 5 5	0 8 0							
		1.51	3 4 1	14 5 0	+11 1 0						
	•										
17 K. X 20 To Ection / 2	g 15-1	సూ 0-48	ామూలు శల్లం. 1 3 5	3 15 0	0						
ికి రుద్దాజు సౌంకయ్య (భ బంగ్నారాజు).	15-4 19-4	0.08 0.32	1 3 5 0 3 2 1 3 1	0 11 0 2 10 0	9						
		0.88	2 9 8	7 4 0	+						
		మా	ഷണയ ജ്ലാ	•							
18 రుడ్రాజు సుబ్బ రాజ	32_5	0·43 1·12	0 6 5 1 15 10	3 9 0 9 4 0							
.(లచ్చి రాజు కురూర కు).	•	1.55	2 6 3	12 13 0	+10 7 0[+						

119	POINTE LAND ACT COMMITTEE						Chinchinada				
	åbæf⊤.		<b>ৰ</b> ক্ৰ		₹Q.	శిస్త్రమ్మ సంగతిలా - ఆయ్య సంగతిలా -					
శట్టా నె <b>ంబరు, శట్బాదారుని పే</b> రు.	1 1 1 1 1 1 1 1 1 1 1 1 1 1 1 1 1 1 1	<u>త</u> ్తి తం.	Barco a few.	E SKOWOSE E SKA	(4), (b) terme Aso.	The K & YOUGO	TOTAL SCIEN	Berka Kollo	FEXX YOUR	CONSTS TOBOO	
(1)	(2)	رع) (ع)	ద 'శ (4) రూ.ఆ.పై.	້ (5) ຜາ.ຍ. <u>ວ</u> .	<b>(</b> 6)	ر7) ض.	წ (8) ლ.	49 (9) 55	(10) თ.	(11) (5-	
		మా	యూలు పల్లం.								
¹⁹ రు _{డ్} దాజు న <b>ిశింహ రాజు</b> (చిన రామ రాజు తుమా రుడు).	20-11 111-12 111-14 116-2	0·29 0·30 0·25 0·51	0 13 3 0 7 9 0 13 2 1 1 1	2 6 0 2 8 0 2 1 0 4 3 0						٠,	
		1-35	3 3 3	11 2 0	+ 7 15						
		<u></u>	<u> </u>								
20 x x m = 2000 / 200	32–6	మా 0-48	మూలు శుల్లం. 1 4 7	3 15 0							
20 ర్ముడారాజు వెంకయ్య (భర్త గోపాల రాజు).	114-4	0.21	<u> </u>	1 12 0							
-		0-69	1 13 8	5 11 0	+3 13						
·			· <del></del>		*******						
91	145–3 <b>F</b>	<b>a.</b> 0∙35	ామూలు శుల్లం. రి11 8	3 5 0							
²¹ ర్మవారాజు మ్మారాజు (రా మారాజు కుమారుడు).	146-3 153-4 A 170-9 170-15 172-18 A	0.99 0.10 0.16 0.28 0.26	2 11 3 0 6 2 0 4 3 0 15 1 0 13 7	9 7 0 0 13 0 1 11 0 3 0 9 2 12 9							
		2-14	5 14 0	21 0 0							
	-		<del></del>								
	000 10 19		obě.								
	232–10 <b>F</b> 234–16 A	0·16 0·06	$\begin{array}{cccc} 0 & 5 & 6 \\ 0 & 2 & 0 \end{array}$	0 8 0							
		0-22	0 7 6	0 11 0	•						
		2-36	6 5 6	21 11 0	+ 16 6						
•			మూలు పల్లం.								
²² రుడ్రాజు సుబ్బయ్య (భ రైముబ్బ రాజు).	79 <b>–3</b> 79 <b>–7</b>	0.40 0.49	0 13 3	4 4 0 5 3 0							
		0-89	1 14 9	9 7 0	7 88 0						
		_	<del></del>								
		మా	ဆားေသ စ်စ္ကဝ.								
²³ రు _{ట్} డాజు కేరాజు (మా ₍ ాజు కుమారుడు).	79-13 A 14 A 14 C 15 B 145-3 C 153-4 F	0-17 0-29 0-20 0-20 0-39 0-12	0 4 5 0 9 8 0 6 6 0 6 7 0 13 0 0 7 4 2 15 6	1 13 0 3 1 0 2 2 0 2 2 0 3 11 0 1 0 0			•				
			<del></del>	<del></del>							

Chinchinada, 3	JANDRULDE	748U - L	/		•	
	25 36 36	•	<del>శిస్తు</del> .		4×52_	కమ్మకమముగా హెచ్చు ఆయ్యే సంగతిలో
పట్టా సెంబరు, పట్టాచారుని వేరు.	රු දිරි මහත් , රා <b>ഡම්</b> වසරිං මෙම පිරි මෙම පිරි		8 8 8 8 8 8 8 8 8 8 8 8 8 8 8 8 8 8 8	Ryconosings and and become a	Bw & & Yoll &	Total political services of the political services of the political services of the political services of the political services of the political services of the political services of the political services of the political services of the political services of the political services of the political services of the political services of the political services of the political services of the political services of the political services of the political services of the political services of the political services of the political services of the political services of the political services of the political services of the political services of the political services of the political services of the political services of the political services of the political services of the political services of the political services of the political services of the political services of the political services of the political services of the political services of the political services of the political services of the political services of the political services of the political services of the political services of the political services of the political services of the political services of the political services of the political services of the political services of the political services of the political services of the political services of the political services of the political services of the political services of the political services of the political services of the political services of the political services of the political services of the political services of the political services of the political services of the political services of the political services of the political services of the political services of the political services of the political services of the political services of the political services of the political services of the political services of the political services of the political services of the political services of the political services of the political services of the political se
		•	80 C. 84	4		
(1)	(2)	(\$)		(5) (6)		(8) (9) (10) (11)
	*	<b>.</b>	దా.అ.ై.	<b>రూ.ఆ.</b> ై ర	r. <b>.</b> . <u>3</u> .	
			್ಷಾಂಕ್.			
	232–10 Å	0-16	0 5 5	.0 8 0		
	•	1.53	3 4 11	14 5 0 +	-11 0 0	
			యూలు ప్లుం.		<del></del>	
<b>~4</b>	70 15 C			9 11 0		
²⁴ రు్దారాజు కుమారుడ (మాగ్రాజుకుమారుడ	79–15 C 83–2 96–2 97–11 145–3 A 153–4 D	0.25 0.23 0.34 0.03 0.31 0.13	0 8 4 0 14 0 0 1 8 0 10 4 0 8 1	2 11 0 2 7 0 3 4 0 0 4 0 2 15 0 1 1 0		
	100-2 2	1.29	2 10 0	12 10 0		
			<del></del> ,	<del></del>	4	
			ಾಂರಕ.	•	e *	
	232–10 C	0-15	0 5 1.	070		
		—			<del></del>	
		1.44	2 15 1	13 1 0 -	+10 2 0	
	ş ·		<del></del>			
		మా	యాలు పల్లం.			
25 రుద్రాజు రామ రా <b>జ</b>	(5 95-1	0.70	2 0 9	6 10 0		
రశింహ రాజు కుక్తు	ra 3	0·32 0·34 0·71	1 2 8 1 3 10	3 1 0 3 4 0 6 12 0		
డు).	218-3	1.07	2 3 8 47 3	7 10 0	<u>.</u>	
			· ,			
		3-14	11 2 2	27 5 0-	+16 3 0	¥.
		—				
•		ش	ాయాలు చల్లం.			
³⁶ రుక్రాజు - రామ - ర	145–3 C 153–4 B	0.32	0 10 8	3 1 0		
(మాాజు కుమారుడ	(o). 205-1	0.09	0 5 7	. 0 12 0		
		1.68	7 4 7	15 14 0		
		`	<u>ಹ</u> ುಕಕ.			
	23210 E 23416 C	0·16	0 5 6	0 8 0		
	200 000	0p32		1 0 0		
		2.00	7 15 5	16 14 0	+8 15 0	
II Q-PART IV	-29	~	m	A		

ŸYZ	ESTATES LAND ACT COMMITTEE					, [Canacamaga					
	No doek.		<b>€</b> 5	• <u>*</u> 50.		ిస్టు క్రమ్మకచముగా హెచ్చు ఆయ్యే సంగతితా					
ళట్లా సెంబరు, శట్టాబారుని వేరు.	స్తో తెలబరు, సాణ	వ <u>ి</u> తం.	8 - 2 - 2 - 2 - 2 - 2 - 2 - 2 - 2 - 2 -	Post Construction of the construction of the construction of the construction of the construction of the construction of the construction of the construction of the construction of the construction of the construction of the construction of the construction of the construction of the construction of the construction of the construction of the construction of the construction of the construction of the construction of the construction of the construction of the construction of the construction of the construction of the construction of the construction of the construction of the construction of the construction of the construction of the construction of the construction of the construction of the construction of the construction of the construction of the construction of the construction of the construction of the construction of the construction of the construction of the construction of the construction of the construction of the construction of the construction of the construction of the construction of the construction of the construction of the construction of the construction of the construction of the construction of the construction of the construction of the construction of the construction of the construction of the construction of the construction of the construction of the construction of the construction of the construction of the construction of the construction of the construction of the construction of the construction of the construction of the construction of the construction of the construction of the construction of the construction of the construction of the construction of the construction of the construction of the construction of the construction of the construction of the construction of the construction of the construction of the construction of the construction of the construction of the construction of the construction of the construction of the construction of the construction of the construction of the construction of the construction of the construction of the construction of the c	4, 6 Feature 240.	Took to Folico	केट्ट्रेड २०१४०	SOUTH NORTH	POKE FOCEO	CONTR NORDO	
(1)	(2)	; <b>(3)</b>	(4)	(5)	<b>(6)</b>	(7)	(8)	(9)	(10)	(11)	
``		۵.	దూ.ఆ.ై.		3. or.	రూ.	రూ.	రూ.	రూ.	దా.	
			ామూలు శల్లం								
³⁷ ఈ డారాజు నర్నయమ్మ (ళ రైపుల్లం రాజు).	157–2 160–3	0·22 0·88 ———	0 14 5 2 0 4		<u> </u>						
	ı	1-10	2 14 9	9 1	0 +6	2 0				:	
		—— మా	-మూలు <u>శల</u> ం	•	<del></del>						
28 ర్ముతాలు పెంక్టటాలు పై నరు గార్డియకొ తల్లి సూరయ్య.	104-3 111-2 B 115-2 5	0.51 0.10 1.11 0.51	1 5 7 0 4 0 2 8 2 2 1 1	4 3 0 13 9 3	0 0 0 0						
		2.23	6 2 10	18 6	0 +12	3 0					
	,	 మా	ామాలు శల్త		- —						
²⁹ రు _{ట్} డారాజు ారాజు (రామ రాజు కుమారు డు).	141-7 170-2 171-3 172-27	2·13 0·78 2·44 0·03	6 6 4 1 11 1 5 7 2 0 1 1	20 4 8 5 25 15	0 0 0					· · · · · · · · · · · · · · · · · · ·	
		5-38	13 9 8	54 13	<del>0</del> -						
			పొరక.		_						
	139-3 19 197-11 234-11	0-17 0-98 0-22 0-23	0 8 11 2 0 8 0 8 2 0 7 8	2 15 0 11	0 0 0					1	
		1-60	3 9 5	4 13	<u> </u>						
		6-98	17 3 1	59 10	442 7 0	25 10 0	34 2 0	42 10 0	51 2 0	59 10 0	
		 మ	ామాలు క్ల్లు	·							
30 ర్మడాలు వెంక్మటాజు (ా మారాజు కుమారుడు).	143-2 144-6 8 150-1 165-4 170-5 11 173-1	2.80 0.18 0.66 3.67 1.32 0.22 0.18 0.69	7 2 8 0 6 8 1 9 9 9 6 2 2 14 7 0 9 10 0 5 8 2 1 8	26 10 1 11 6 4 34 14 10 14 2 5 1 15	0 0 0 0 0 0						
		9-72	24 9 0	91 14	0						
			ಕಾರಕ.		-						
	197-6 228-2 231-6 234-17	0-88 0-18 1-10 0-18	1 2 2 0 7 6 2 1 11 6 6 0	0 9 3 5 0 9	0 0 0						
		2-34	4 1 7	7 1	<del>.</del>	_					
	gen L	12-06	28 10 7	98 15	+70 4 0	48 11 0	66 12 0	70 13 0	94 14 0	98 15 0	
							<del></del>		, —		

	గ్రే జ జ జి					శిస్తు క్రమ్మక్రమముగా హెచ్చు ఆయ్యే సంగతిలో					
కట్టా సొంబరు, కట్టాబారుని కేరు.	ಸರ್ಕೃಹೀಖರು, ನೆಬ	<u>ಕಲ್ತಿ,</u> ಕಂ.	8 % eş 36m) (8 8 %.	By Concession	4, 5 tems 克克o.	BWK & KOIIKO.	308% %0118p.	KOTEN NORTH.	GONES NOITE		
(1)	(2)	(3)	(4)	(5)	(6)	<b>(7</b> )	(8)		0) (11)		
		۵.	దా.ఆ.ౖ౾.	రూ.ఆ.ై.	రూ.	రూ.	రూ.	హా. రూ	. ბ <b>ა</b> .		
		మా	యూలు పల్గం.		-		,				
31 రుద్రాజు సర్యహారాయణ రాజు (వెంక్టటాజు కు	111-15 116-3	0·25 0·51	0 13 2 1 1 1	2 1 0 4 3 0							
మారుడు).		0-76	1 14 3	6 4 0	+4 (	3 0					
·	•		- കോല ചല്ലാ								
³² రు _{డ్} వారాజు సత్యనారాయణ ారాజు (మాబ్రాజు కుమా రుడు).	145-3 D 153-4 C 172-13 B 196-5	0·39 0·10 0·31 0·76	0 13 0 0 6 2 1 0 2 0 14 8	3 11 0 0 13 0 3 5 0 7 4 Q 15 1 Q				. •			
		<del></del>	ಹುಕಕ.								
	232-L0 D 234-16 B	0·15 0·07	0 5 0 0 2 4	0 7 '0 0 3 0							
•		0.22	0.74	0 10 0							
		1-78	3 9 4	15 11 0	+12	2 0					
28 v. v v v	140-5	1 69	∗మజా¤లు మల్ల <u>α</u> 4. € 0								
³³ రు ₍ దాజు *సూర్య చాజు (చామాజు కుమాట డు).	141-6 142-5 143-1 151-14 15 169-1 170-6	0·76 1·90 0·52 1·68 0·12 4·29 0·33	4 6 2 2 14 11 3 14 3 1 5 4 1 11 11 0 2 0 8 7 2 1 2 6	12 1 0 7 4 0 18 1 0 4 15 0 15 15 0 1 2 0 45 9 0 3 8 0							
		11-29	24 0 3	108 7 0							
		•	<b>్రాంధక.</b>						•		
	231-7 233-10 234-5 10	1·12 0·10 0·17 0·14	2 2 7 0 3 4 0 5 8 0 4 8	3 6 0 0 5 0 0 8 0 0 7 0			м т.				
		1-53	8 0 3	4 10 0							
		<del></del> .	•	·	0 0	4 t	1 0	•			
		12-82	27 0 6	113 1 0	0 0 98+	44	19	78 IV	113 1		
		హ	tera tea.					-	<del></del>		
84 రుద్రాజు గోకాల రాజు	142- <b>6</b> 152-3	0·07 1·35	0 2 6	0 11 <b>9</b> 11 2 0							
(రామ రాజు కొమారు డు).	*	1-42	3 2 11	11 13 0				* * *			

		•	• <u>*</u>	گھن. 2	శిస్త్రమ్మముగా హెచ్చు ఆయ్యే సంగతిలా					
కట్టా సౌంబరు, పట్టాచారుని వేరు.	సర్వే సెంబరు, సబుడివిజికా	చ్చర్తి. తం	8 T & E E E E E E E E E E E E E E E E E E	# at & m the state of the state of the state of the state of the state of the state of the state of the state of the state of the state of the state of the state of the state of the state of the state of the state of the state of the state of the state of the state of the state of the state of the state of the state of the state of the state of the state of the state of the state of the state of the state of the state of the state of the state of the state of the state of the state of the state of the state of the state of the state of the state of the state of the state of the state of the state of the state of the state of the state of the state of the state of the state of the state of the state of the state of the state of the state of the state of the state of the state of the state of the state of the state of the state of the state of the state of the state of the state of the state of the state of the state of the state of the state of the state of the state of the state of the state of the state of the state of the state of the state of the state of the state of the state of the state of the state of the state of the state of the state of the state of the state of the state of the state of the state of the state of the state of the state of the state of the state of the state of the state of the state of the state of the state of the state of the state of the state of the state of the state of the state of the state of the state of the state of the state of the state of the state of the state of the state of the state of the state of the state of the state of the state of the state of the state of the state of the state of the state of the state of the state of the state of the state of the state of the state of the state of the state of the state of the state of the state of the state of the state of the state of the state of the state of the state of the state of the state of the state of the state of the state of the state of the state of the state of the state of the state of the state of the state	4, 5 ಕ್ರಮುಲ ಬೆಎಂ.	<b>a</b> wate %0∥80	TOKK YOUTO	Korks Souto	TENT TOILE	HONEK SOLEGO
(1)	$\binom{2}{2}$	(8)	<b>(4</b> )		(6)	(7)	(8)	(a)	(10)	(11
	` '	<u>.</u> `2.	ത്നം ఆ, ഉം,	<b>ဲထ</b> ာ.မ <u>ည</u>		œ.	యా.	œ.	యా.	`&
			ಮುರಕ್ಷ.							
	139–13 233–3 234–4 B 9	0·32 0·41 1·54 0·11	1 1 1 1 4 8 3 3 5 0 3 8	1 4 4 10	0 0 0 0					
		2.38	5 12 10	7 2	_ 0 					
		<b>3-8</b> 0	8 15 9	18 15	0 +9	15 0				
		మా	-మాలు పల్లం	· .		•	e e			
³⁵ రుద్దాజు పల్లం రాజు (రామరాజు కొమారు డు).	152-9 163-4 7 164-2 165-4 166-1 2 169-11 170-10	1.65 0.26 0.50 2.46 3.16 0.74 0.08 0.22 0.21	4 6 1 0 13 2 1 4 6 5 13 9 6 13 6 1 12 2 0 7 7 0 8 1 0 6 7	13 10 2 2 4 2 20 5 26 1 6 2 0 11 2 5 2 4	0 0 0 0 0 0 0 0			•		
		9.28	22 5 5	77 10	0					
		-	ಕಾರಕ.							
	136-4 231-5 233-4 13 14 234-6	0·23 0·35 0·37 0·38 0·20 0·18	0 11 8 0 10 10 1 2 8 0 12 5 0 10 2 0 6 0	1 1 1 2 1 2	0 0 0 0 0					
		1.71	4 5 9	5 3	<u> </u>			<u> </u>		
		10-99	26 11 2	82 13	0 7 99 +	37 14 0	49 1 0	60 5 0	71 9 0	82 13 0
	•				<del></del>	<del></del>				
		మా	ామూలు పల్లం	•						
³⁶ రుడ్డాలాజు వెంకయ్య, స రిశల్లి భ్రజియ్య, చిలు పూరు శీవయ్య.	2-11	1.52	3 13 7	12 9	0 + 8	- 11 0				
3		يز.	ామూలు శల్లం							
37 రుడ్డ <del>రుడు</del> సుబ్బయ్య, ఇంకయ్య.	8-2	2·18	5 12 10		0 +12	3 0				
						_				
		మా	-మూలు పల్లం	•						
³⁵ రుద్దాజు మారాజు, 30 కృటాజు మార్య రాజు, (రామ రాజు కుమాక్లు).	150-2	0-34	0 13 11	3 4	0 +2	8 · 0	,			
(0-20 0-20 20).										

الم			<del>१</del> :మূ.			శిస్తు క్రమ్మక్రమముగా హామృ						
₩ ••••••••••••••••••••••••••••••••••••			- رـــ ـــــــ	वैद्र	ಅ <b>ಹ್ಯು</b> ಸಂx0ಕ್							
శట్టా 7ెంబరు, భట్టాబారుని చేర	To South, The Bose	ಪ <u>ರ್ಷ</u> ಿ ಕ <b>್ಕ</b>	ork es zew esto sz	188 a. a. 88 8 8 8 8 8 8 8 8 8 8 8 8 8 8	4, 5 seems also.	Ewaris Kollo.	dogs holido.	fords hollo.	R Solldo.	ಆಯಿಪನ ಸಂಗಿರೆಂ.		
(1)	<b>(2</b> )	(3)	(4)	(5)	(ē)	(7)	(8)		$\binom{10}{}$	(11)		
	- '	۵.	రా.♥.ై.	రూ.ఆ.పై.	రూ.	రూ.	రూ.	రూ.	థా.	<b>წ</b>		
		మా :	జూలు ఖ్లాం.									
39 ర్ముదారాజు, నరిశించా రా జు, చిన మారెయ్య, సు బ్బయ్యా.	8-3 10-1 31-2 32-7 33-2 51-10 A 10 C 104-6 105-12 181-1 6	0·72 3·32 0·54 1·26 1·73 0·15 0·23 0·88 0·45 1·03 0·24	1 7 10 9 2 4 1 2 6 3 12 6 3 7 4 0 4 11 0 7 5 1 12 5 0 14 11 4 3 9 0 15 3	5 15 0 27 6 0 4 7 0 10 6 0 14 4 0 1 14 0 1 14 0 3 11 0 10 15 0 2 9 0								
		10.55	27 11 2	89 15 0								
			పురక్,									
•	181-10	0.04	,••	.0 4 0;					,			
		10-59	27 h1 2	90 3 0	+62 8 0	40 3 0	62 11 0	66 3 0	0, 11 14 14	0 8 06		
		<del></del>		-, -		• ——						
40 ಯಿಂದುಕೂರಿ ವಿಂಕ್ಟರ್ಟಾ	203-7 B	0-38	1 4 0	3 10 0	+2	6 0						
		మా	హూలు శల్లం.									
41 ഡാത്രങ്ങർ മാട്ട്യ്രാത നയ, മുമ്ത്യം	179-3 215-2	0·49 0·66	1 14 9 1 10 2	5 3 0 7 0 0	<del></del>	•						
,		1-15	. 3 8 11	12 3 0	+8	10 0				•		
		<del></del>	<del></del>	•		•						
⁴³ రుద్రాజు, పొంక్టులు, పుల్లం రాజు (చామ హ జు కుమార్లు).	169–13	మా 0·11	• කොමා නිලූ o 0 3 6	1 8 0	+0	15 O						
- <del> </del>	•											
		మా	యూలు శల్లం.	•								
43 రుబ్రవారాజు, ప్రాంజు, నా రాయణ రాజు, బంగా	516	0-20	<b>5</b> 0 € 8	1 10 0			-					
్రాజు, (మారాజుకు	107-16	0-08	0 3 7	0 4 0								
మార్లు).		0-28	0 12 3	1 14 0	+1	2 0						
n q-part iv9	0					-						

	333	· — ,	14	).	শ্রীর্কত,	శిశ్రు ౖక్రమ్మక్రమముగా హెచ్చు ఆయ్యే సంగతిలో				
<b>శట్టా నెంబరు,</b> శట్టాచారుని చేరు.	7 of med, 12 of the	త_దై తం.	83°C 850, 850,	S CS CONTROLL SECTION OF SECTION OF SECTION OF SECTION OF SECTION OF SECTION OF SECTION OF SECTION OF SECTION OF SECTION OF SECTION OF SECTION OF SECTION OF SECTION OF SECTION OF SECTION OF SECTION OF SECTION OF SECTION OF SECTION OF SECTION OF SECTION OF SECTION OF SECTION OF SECTION OF SECTION OF SECTION OF SECTION OF SECTION OF SECTION OF SECTION OF SECTION OF SECTION OF SECTION OF SECTION OF SECTION OF SECTION OF SECTION OF SECTION OF SECTION OF SECTION OF SECTION OF SECTION OF SECTION OF SECTION OF SECTION OF SECTION OF SECTION OF SECTION OF SECTION OF SECTION OF SECTION OF SECTION OF SECTION OF SECTION OF SECTION OF SECTION OF SECTION OF SECTION OF SECTION OF SECTION OF SECTION OF SECTION OF SECTION OF SECTION OF SECTION OF SECTION OF SECTION OF SECTION OF SECTION OF SECTION OF SECTION OF SECTION OF SECTION OF SECTION OF SECTION OF SECTION OF SECTION OF SECTION OF SECTION OF SECTION OF SECTION OF SECTION OF SECTION OF SECTION OF SECTION OF SECTION OF SECTION OF SECTION OF SECTION OF SECTION OF SECTION OF SECTION OF SECTION OF SECTION OF SECTION OF SECTION OF SECTION OF SECTION OF SECTION OF SECTION OF SECTION OF SECTION OF SECTION OF SECTION OF SECTION OF SECTION OF SECTION OF SECTION OF SECTION OF SECTION OF SECTION OF SECTION OF SECTION OF SECTION OF SECTION OF SECTION OF SECTION OF SECTION OF SECTION OF SECTION OF SECTION OF SECTION OF SECTION OF SECTION OF SECTION OF SECTION OF SECTION OF SECTION OF SECTION OF SECTION OF SECTION OF SECTION OF SECTION OF SECTION OF SECTION OF SECTION OF SECTION OF SECTION OF SECTION OF SECTION OF SECTION OF SECTION OF SECTION OF SECTION OF SECTION OF SECTION OF SECTION OF SECTION OF SECTION OF SECTION OF SECTION OF SECTION OF SECTION OF SECTION OF SECTION OF SECTION OF SECTION OF SECTION OF SECTION OF SECTION OF SECTION OF SECTION OF SECTION OF SECTION OF SECTION OF SECTION OF SECTION OF SECTION OF SECTION OF SECTION OF SECTION OF SECTION OF SECTION OF SECTION OF SECTION OF SECTION OF SECTION OF SECTION OF SECTION OF SECTION OF SECTION OF SECTION OF SECTION OF SECTION	(4), (5) కలముల బేదం.	100mm   100mm   100mm   100mm   100mm   100mm   100mm   100mm   100mm   100mm   100mm   100mm   100mm   100mm   100mm   100mm   100mm   100mm   100mm   100mm   100mm   100mm   100mm   100mm   100mm   100mm   100mm   100mm   100mm   100mm   100mm   100mm   100mm   100mm   100mm   100mm   100mm   100mm   100mm   100mm   100mm   100mm   100mm   100mm   100mm   100mm   100mm   100mm   100mm   100mm   100mm   100mm   100mm   100mm   100mm   100mm   100mm   100mm   100mm   100mm   100mm   100mm   100mm   100mm   100mm   100mm   100mm   100mm   100mm   100mm   100mm   100mm   100mm   100mm   100mm   100mm   100mm   100mm   100mm   100mm   100mm   100mm   100mm   100mm   100mm   100mm   100mm   100mm   100mm   100mm   100mm   100mm   100mm   100mm   100mm   100mm   100mm   100mm   100mm   100mm   100mm   100mm   100mm   100mm   100mm   100mm   100mm   100mm   100mm   100mm   100mm   100mm   100mm   100mm   100mm   100mm   100mm   100mm   100mm   100mm   100mm   100mm   100mm   100mm   100mm   100mm   100mm   100mm   100mm   100mm   100mm   100mm   100mm   100mm   100mm   100mm   100mm   100mm   100mm   100mm   100mm   100mm   100mm   100mm   100mm   100mm   100mm   100mm   100mm   100mm   100mm   100mm   100mm   100mm   100mm   100mm   100mm   100mm   100mm   100mm   100mm   100mm   100mm   100mm   100mm   100mm   100mm   100mm   100mm   100mm   100mm   100mm   100mm   100mm   100mm   100mm   100mm   100mm   100mm   100mm   100mm   100mm   100mm   100mm   100mm   100mm   100mm   100mm   100mm   100mm   100mm   100mm   100mm   100mm   100mm   100mm   100mm   100mm   100mm   100mm   100mm   100mm   100mm   100mm   100mm   100mm   100mm   100mm   100mm   100mm   100mm   100mm   100mm   100mm   100mm   100mm   100mm   100mm   100mm   100mm   100mm   100mm   100mm   100mm   100mm   100mm   100mm   100mm   100mm   100mm   100mm   100mm   100mm   100mm   100mm   100mm   100mm   100mm   100mm   100mm   100mm   100mm   100mm   100mm   100mm   100mm   100mm   100mm   100mm   100mm   100mm   100mm   100mm   100mm   100mm   10	松子なお 公回ばっ 不をとれま 次の日本の ほの砂蔵は 次の日本の			
(1)	)2 (2)	(3)	(4)	ω ( <b>5</b> )	(6)	(7) (8)	$ \begin{array}{cccccccccccccccccccccccccccccccccccc$			
		ົລ.	యా <b>.ఆ.ై.</b>	రూ.ఆ. పై.	యా.	రూ. రూ.	<b>రూ.</b> రూ <b>. రూ.</b>			
		మా	<del>మూలు</del> పల్లం	•						
19 రుద్రాజు నికింహ రాజు (చిన రామ రాజు కుమా రుడు).	20-11 111-12 111-14 116-2	0·29 0·30 0·25 0·51	0 13 3 0 7 9 0 13 2 1 1 1	2 6 0 2 8 0 2 1 0 4 3 0			, d.			
		1.35	3 3 3	11 2 0	+ 7 15					
		మా	మూలు <b>శ</b> ల్లం.	,						
²⁰ రు _{ట్} డారాజు వెంకయ్య (భర్త గోపాల రాజు).	32-6 11 <b>4</b> -4	0-48 0-21	1 4 7 0 9 1	3 15 0 1 12 0						
	; ; <del>s</del>	0.69	1 13 8	5 11 0	+3 13					
	•	మ	- మాలు పల్లం							
²¹ రు ₍ తారాజు మా _{ర్} రాజు (రా మ <b>ారాజు</b> కుమారుడు).	145-3 F 146-3 153-4 A 170-9 170-15 172-18 A	0·35 0·99 0·10 0·16 0·28 0·26	0 11 8 2 11 3 0 6 2 0 4 3 0 45 1 0 13 7	9 7 0			e profession			
		2-14	5 14 0	21 0 9			en <del>de</del> la companya de la companya de la companya de la companya de la companya de la companya de la companya de la companya de la companya de la companya de la companya de la companya de la companya de la companya de la companya de la companya de la companya de la companya de la companya de la companya de la companya de la companya de la companya de la companya de la companya de la companya de la companya de la companya de la companya de la companya de la companya de la companya de la companya de la companya de la companya de la companya de la companya de la companya de la companya de la companya de la companya de la companya de la companya de la companya de la companya de la companya de la companya de la companya de la companya de la companya de la companya de la companya de la companya de la companya de la companya de la companya de la companya de la companya de la companya de la companya de la companya de la companya de la companya de la companya de la companya de la companya de la companya de la companya de la companya de la companya de la companya de la companya de la companya de la companya de la companya de la companya de la companya de la companya de la companya de la companya de la companya de la companya de la companya de la companya de la companya de la companya de la companya de la companya de la companya de la companya de la companya de la companya de la companya de la companya de la companya de la companya de la companya de la companya de la companya de la companya de la companya de la companya de la companya de la companya de la companya de la companya de la companya de la companya de la companya de la companya de la companya de la companya de la companya de la companya de la companya de la companya de la companya de la companya de la companya de la companya de la companya de la companya de la companya de la companya de la companya de la companya de la companya de la companya de la companya de la companya de la companya de la companya de la companya de la companya de la companya de la companya d			
		7	adš.		-					
•	232-10 F 234-16 A	0·16 0·06	$\begin{array}{cccc} 0 & 5 & 6 \\ 0 & 2 & 0 \end{array}$	0 8 0						
	201-10 H	0.22	0 7 6	0 11 0						
	: 	2.36	6 5 6	21 11 0	15 5 0					
	4.4			, I »	+					
		మా	<b>ഞൌയ</b> ഒ്ലറം	•						
²² రుద్ధాజు సుబ్బయ్య (భ ర్త సుబ్బ రాజు).	79–3 79–7	0·40 0·49	0 13 3 1 1 6	4 4 0 5 3 0	·		。 夏蘭			
		0.89	1 14 9	9 7 0	7 8 0					
							4			
²³ రు _{ట్} డారాజు (మా ౖాజు కుమారుడు).	79-13 A 14 A 14 C 15 B 145-3 C 153-4 F	0·17 0·29 0·20 0·20 0·39 0·12	2 ජනා වා කිලුර 0 4 5 0 9 8 0 6 6 0 6 7 0 13 0 0 7 4	1 13 0 3 1 0 2 2 0 2 2 0 3 11 0 1 0 0			en e			
		1.37	2 15 6	13 13 0						

	.•											
	in 83 43	-	<b>8</b> -	స్తు . ^		, 20,	•	శిస్త	මේ මේ	్క్ మజ బ్య సం	XBerg wx. z	ాడు చ
కట్టా శెంబరు, కట్టాచారుని	25	శ <u>ర్తి</u> కం.	8 T & C T T & S	ੱ ਹੁਤੂ & ਕਾਰੈਬ <b>ਦ</b> ਸ਼	Po concave	4. 5. šezne zao.		ක්කරණ ද්ර <u>ම</u> ාජර	s rollso.	Signetic Solide.	SPENKS SCHOO.	GONZE FOIISO.
	\$0°	•	<b>b</b> 9	ex ex	, ,,	4	•	ã	do Ka	Ę,	. 8	රි
(1)	(2)	(3)	(4)		(5)	(6	) (	7)	(8)	(9)		(11)
( )	( )	ີລ.	రూ.ఆ.	્રું.	దూ.ఆ	•	•		•	, ,	` .	, ,
			ాపింరక.	_		_						
51 అబ్లారి నుబ్బయ్య, రాజు, నుబ్బారాజు	י, סי	2-07	4 13	3	+ 6 3	0		· 	•			
మ రాజు (సుబ్బ కుమారుడు) రుడ జు, నరశింహ రాజ	) రాజు వారా -	2-07	4 13	3	6 3	0	0 9 1					
చ్చి రాజు మైనర్లు యు౯్ శర్లి చెంక	<del>గా</del> ర్డి య్య,			<del></del>			<del>-</del>					
ర్కుడ ారాజు, సుబ్బ (మాది ారాజు & మ ముబ్బయ్య.			రుడు) దు య్య, దు									
			ాయాలు క				_					
	యన్ •మం <b>క</b>	3-47	11 13	8	24 12	0	+ 12 14 0					
"ఫ్రాడి వెంకట న	సందరామ <del>ా</del> జు	.—	<del></del>									
			ామరక.									
ညာန <b>ယ</b> ကင္မီတာ။	టాజు	0-25	0 13	3	0 12	0	+0 1 0					
ctig.			<del></del>			<del></del>						
		_	హా <b>మరాలు</b> 1	(4)	_	^						
⁵⁴ ర్మద రాజు, సుబ్జ బంగారయ్య.	112-5 130-10 172-16 19	0·16 0·25 0·16 0·21	0 4 0 9 0 5 0 7	8 10 5 1	1 5 2 1 1 11 2 4	0				٠		
		0.78	1 11	0	7 5	0	••					
	139–15	0.39	ನು ಶಕ್ತ 1 4		1 3	0	••					
		1-17	2 15	9	8 8	0	+ 5 8 0					
			ాయాలు క	ည် ဝ. 								
⁹⁵ రుడ్డాజు, రామ	– ਹਾਣਾ, 170–12	0.73			7 12		0					
వ్యాజు, పెంక్ట ప్రస్థాలు, శరా జు.	. ''s''		1 7			_	+ 6					
<del>-</del>			మొదకే.					٠				
⁵⁶ రు _{ట్} డాలు, రామ మారాజు, పొంక,	ాజు, 112-10 టాజు, 236-3	0·04 3·43		. 8	0 2	3 0 5 0						
ామార <b>క చాజు,</b> రాజు, ఫుల్లం రా	గోచాల జూ, ఆ	3-47	6 12	3	10 . '	7 0	8 11 0					
ల్లూరి చిన రామ ఆల్లూరి వెంక్టలా! జూరుడు లచ్చి రా	er ši	~	· · · · · · · · · · · · · · · · · · ·	<u>.</u>			+					

##A	BSTAT	CES LA	IND ACT	COMMI	TEE			[Ohi	nohim	ada j
	4 8 8 8 8 8		ه	<b>ૐ</b> .	E X	4 2	್ಷ ( <b>೯</b> ನ ಆಡ	్రమతు ప్య సంగ	o⊼• ₹ (∂er•	T SO
భట్లా సెయిరు, భట్టాచారుని చేరు.	\$ 2 4 4 3 30 a 50 5 5 5 5 5 5 5 5 5 5 5 5 5 5 5 5 5	<u>క క</u> ైకం.	8 8 7 8 8 8 8 8 8 8 8 8 8 8 8 8 8 8 8 8	# 3# కుజాగికలక కినియుంకజిడిక # కేస్తు.	4, 5, Fotoe	mores holldo.	TOKK NOUNG.	tords fords.	TONKE FORKO.	COX SE STREET
(1)	(2)	(8)	(4)	<b>(5</b> )	(6)	(7)	(8)		(10)	(11
•	` *	۵.	రా.ఆ. పై.	రూ. <b>ఆ</b> .ౖ౾.			(*)	(-)	(10)	(
			<i>5</i> , 5, 5, 5, 5, 5, 5, 5, 5, 5, 5, 5, 5, 5,	•						
⁵⁷ రు _{డ్} దాజు <b>, మ</b> ారాజు <b>, ప</b> ం	228-10	0-92	1 14 9	2 12 0						
కటాజు, ఫిల్లం రాజు,	)									
గోపాల రాజు, చామ					0					
రాజు, మూర్ప రాజు,		0.92	1 14 9	2 12 0	13					
ఆల్లూరలచ్చి రాజు, ఆ ల్లూరి <b>వి</b> గ <b>ా</b> రామ రాజు,	•				<u> </u>					
ల్లూర్ చివ్ రామ్ రాజు, ర్ముద్ రాజు, బలరామ										
కృష్ణం రాజు మైనరు గా										
ဥ္မီတား နည္ကို က်ပ္ေတာ့ ရွိတား နည္ကို က်ပ္ေတာ့										
మ్మ.	• .									
		మా	మూలు శల్లం	D ₄						
58 Ku X	133–2	0.73	0 8 0	5 3 0	.0					
జు, బుచ్చి రాజు మైనరు గారియ్ కల్లి వెంక	400 =	0.10	0 8 0	0 3 0	+4 11					
ows.		<del></del>								
·			పొరక.							
⁵⁹ රාූ <b>ර</b> ු පැති කත්ව දිර	182_9	2-25		<b>1</b> 2 0 0	•					
⁵⁹ రు _డ డారాజు, బాలవిజయ వెం కట నరశింహ రాజు,	, 100-2	2-40	4 13 1	13 8 0	77					
యా ఖలరామకృష్ణం					<b>~</b>					
ాజు మైనరు <del>గా</del> ర్డియక్				<del>- · · · · · · · · · · · · · · · · · · ·</del>						
<b>శ</b> ర్హి భ్రాయమ్మ, యుం		•								
డుకూరి నర్న రాజు, జగ్గ										
రాజు, సామంతేపూడి										-
బాల్చతిపురసుందరమ్మ.										
60	107 4	0.00	<b>₹</b>	9.17.0						
60 Kg a ora, 501050 or	13	0·98 0·16	2 3 10 0 8 8	2 15 0 0 8 0						
జు, మచాల <u>మ్తి</u> రాజు, గు ₍ రాజు, చిన నరిశించం										
'ਹ• <b>ਣਾ</b> •					-					
•		1.14	2 12 6	3 7 0	10					
					0+					
				<del></del>					,	
			పొందక.							
61 రుడ్డ రాజు, ఖాలశిజయ	197-5	1-41	3 3 8	4 4 0	0 0					
వెంకట నరశింహా రాజు,					<del>-</del>					
బలామకృష్ణం రాజు			<del></del>		<u> </u>					
మైనరు గార్డియ౯ తల్లి భ _ా చాయమ్మ, రుడ్ర రా					•					
జు, మారాజు, రామ ^{ార}	ాజు, ఫుల్లం	రాజు,	చూర్ప రా	జూ, గోపాలా	r <b>æ,</b> 0	000 Zis 8	<b></b> #	<b>1</b> 465 −2	<b>-æ</b> ,	8A C
ರಾಜ್. ಸ್ಥಾಯಣ ರಾ	ఞం, నర∖ా	జాం, రృద	ాజు, 3	ింక్యా, మ	హాలత్త్మర	ω,	<del>ಅ</del> ್ಟ್ ಟ	≨r>ŏ e	ייס איט <i>אי</i> ט	πέζ.
<del>గాదిరాజు, మారయ్య,</del>	రు _{డ్} ద రాజు,	వెంక్ట	గాజా, సామ	্র স্থান ফা	. [94 ₀	మందర	<b>న్ను</b> .			-

	Lag		87	మ్. ^	ő		ஞ்§ வைவா செவி கூர సంగతిలో
భట్టా సెంబరు, భట్టాబారుణ చేరు. (1)	ఈ నర్వే సెంబరు, నివేడిపిజిక్	(g) sé giểo.	84.8 CM 2000 (4)	8 38 & 8 8 8 8 8 8 8 8 8 8 8 8 8 8 8 8 8	⊕ 4, 6 seme \$ao.	CA Toward Solito	(8) (10) (11) oblico oblico oblico oblico oblico oblico oblico oblico oblico oblico oblico oblico oblico oblico oblico oblico oblico oblico oblico oblico oblico oblico oblico oblico oblico oblico oblico oblico oblico oblico oblico oblico oblico oblico oblico oblico oblico oblico oblico oblico oblico oblico oblico oblico oblico oblico oblico oblico oblico oblico oblico oblico oblico oblico oblico oblico oblico oblico oblico oblico oblico oblico oblico oblico oblico oblico oblico oblico oblico oblico oblico oblico oblico oblico oblico oblico oblico oblico oblico oblico oblico oblico oblico oblico oblico oblico oblico oblico oblico oblico oblico oblico oblico oblico oblico oblico oblico oblico oblico oblico oblico oblico oblico oblico oblico oblico oblico oblico oblico oblico oblico oblico oblico oblico oblico oblico oblico oblico oblico oblico oblico oblico oblico oblico oblico oblico oblico oblico oblico oblico oblico oblico oblico oblico oblico oblico oblico oblico oblico oblico oblico oblico oblico oblico oblico oblico oblico oblico oblico oblico oblico oblico oblico oblico oblico oblico oblico oblico oblico oblico oblico oblico oblico oblico oblico oblico oblico oblico oblico oblico oblico oblico oblico oblico oblico oblico oblico oblico oblico oblico oblico oblico oblico oblico oblico oblico oblico oblico oblico oblico oblico oblico oblico oblico oblico oblico oblico oblico oblico oblico oblico oblico oblico oblico oblico oblico oblico oblico oblico oblico oblico oblico oblico oblico oblico oblico oblico oblico oblico oblico oblico oblico oblico oblico oblico oblico oblico oblico oblico oblico oblico oblico oblico oblico oblico oblico oblico oblico oblico oblico oblico oblico oblico oblico oblico oblico oblico oblico oblico oblico oblico oblico oblico oblico oblico oblico oblico oblico oblico oblico oblico oblico oblico oblico oblico oblico oblico oblico oblico oblico oblico oblico oblico oblico oblico oblico oblico oblico oblico oblico oblico oblico oblico oblico oblico oblico oblico oblico oblico oblico ob
(-)	(-)	ر°) ۵.	రా.ఆ		• •		
		_,	మరక.	•	<del></del>		
⁶² రు _డ ద రాజా, మా _{ట్} రాజు, రామరాజు, పొంక్మ <b>టా</b> జు, పుల్లలరాజు, "నూ ర్ప రాజు, గోపాల రా	197-7 233-12 15 234-7 8	0-11 0-62 0-19 0-04 0-09	0 2 4 1 4 5 0 9 8 0 1 4 0 3 0	1 14 0 9 0 2	0 0 0 0 0		, ÷
జు.		1.05	2 4 9	3 2	-0 0 +0 13 0		
			ಾಂಕಕ.				
⁶³ రు _{డ్} డాజు, మహల <b>్ష్తీ రా</b> జు, నరశింహ రాజు.	197–17 234–12	0·11 0·40	0 4 11 0 18 2		<u> </u>		
		0.51	1 2 1	1 8	0 9 0+		
	* v *			•			
⁶⁴ రు్ద ాజు, వెంక్రటాజు (వెంక్రటాజు కుమారు	22 <b>8–2</b> 1	0-51	1. 1 2002.	1 9	o	, , , , , ,	
డు), ద్వదాజు, జాత య్యారాజు కుమారుడు వెంక్మటాజు మైనరు గా	*	0.51	1 1 8	1 9	o 9		
శ్రీయ్ కల్లి సూర య్య.			, d	<u></u>		•	
	<u>.</u>		<b>₹</b>		:		
⁶⁵ నామంత <b>పూడి బాల</b> ్తిపు ర నుంచర <u>మ</u> ృ, రు _డ ర రా జు, నరశింహ రాజు.	228-24	0-29	0 12 10	0 14	+ 010		
66 కొడవటి నర్నయ్య		మా 0-21	యాలు పల్లం 0 10 9	). j	0 T3 0		
⁶⁷ రుడ్డ ారాజు, మహల <u>మ్మే</u> రా జు, సామంశ పూడి బా ల త్రిఫరనుందరమ్మ, రు	<b>232–2</b>	0 <b>-48</b>	ಮುರಕ. 1 6 3	1 7	+ 0 1 0		
డ్ రాజు, బలాామకృ కృం రాజు మెనరు గార్డి య్ ్ భ్బాయమృ.			<b>₹</b> 200€.				
68 ఘంటా మారియ్య, కెంక య్య, నర్సయ్య, వారా యడు.	23620	0-35	0 12 0	1 1	+ 0		
11 <b>9—</b> PART 1V—31	L	4					

2.00	ESIAI.	ES LA	ND ACI C	OWNER 1	10 A			Comp	CUITIF	4
			a <b>∕</b>		Ġ	9 మ		క్రామతు క్రామం సంగ	ਲਾ ਹੈਾ '0ਰਾ⁴	đ
శట్టా సెంబరు, భట్టాబారుని పేరు. (1)	Tace by the cook the same.	(3) 2,000 3.000 3.000 3.000	2. (4) 2. (4) 2. (4) 2. (4) 2. (4) 2. (4) 2. (4) 2. (4) 2. (4) 2. (4) 2. (4) 2. (4) 2. (4) 2. (4) 2. (4) 2. (4) 2. (4) 2. (4) 2. (4) 2. (4) 2. (4) 2. (4) 2. (4) 2. (4) 2. (4) 2. (4) 2. (4) 2. (4) 2. (4) 2. (4) 2. (4) 2. (4) 2. (4) 2. (4) 2. (4) 2. (4) 2. (4) 2. (4) 2. (4) 2. (4) 2. (4) 2. (4) 2. (4) 2. (4) 2. (4) 2. (4) 2. (4) 2. (4) 2. (4) 2. (4) 2. (4) 2. (4) 2. (4) 2. (4) 2. (4) 2. (4) 2. (4) 2. (4) 2. (4) 2. (4) 2. (4) 2. (4) 2. (4) 2. (4) 2. (4) 2. (4) 2. (4) 2. (4) 2. (4) 2. (4) 2. (4) 2. (4) 2. (4) 2. (4) 2. (4) 2. (4) 2. (4) 2. (4) 2. (4) 2. (4) 2. (4) 2. (4) 2. (4) 2. (4) 2. (4) 2. (4) 2. (4) 2. (4) 2. (4) 2. (4) 2. (4) 2. (4) 2. (4) 2. (4) 2. (4) 2. (4) 2. (4) 2. (4) 2. (4) 2. (4) 2. (4) 2. (4) 2. (4) 2. (4) 2. (4) 2. (4) 2. (4) 2. (4) 2. (4) 2. (4) 2. (4) 2. (4) 2. (4) 2. (4) 2. (4) 2. (4) 2. (4) 2. (4) 2. (4) 2. (4) 2. (4) 2. (4) 2. (4) 2. (4) 2. (4) 2. (4) 2. (4) 2. (4) 2. (4) 2. (4) 2. (4) 2. (4) 2. (4) 2. (4) 2. (4) 2. (4) 2. (4) 2. (4) 2. (4) 2. (4) 2. (4) 2. (4) 2. (4) 2. (4) 2. (4) 2. (4) 2. (4) 2. (4) 2. (4) 2. (4) 2. (4) 2. (4) 2. (4) 2. (4) 2. (4) 2. (4) 2. (4) 2. (4) 2. (4) 2. (4) 2. (4) 2. (4) 2. (4) 2. (4) 2. (4) 2. (4) 2. (4) 2. (4) 2. (4) 2. (4) 2. (4) 2. (4) 2. (4) 2. (4) 2. (4) 2. (4) 2. (4) 2. (4) 2. (4) 2. (4) 2. (4) 2. (4) 2. (4) 2. (4) 2. (4) 2. (4) 2. (4) 2. (4) 2. (4) 2. (4) 2. (4) 2. (4) 2. (4) 2. (4) 2. (4) 2. (4) 2. (4) 2. (4) 2. (4) 2. (4) 2. (4) 2. (4) 2. (4) 2. (4) 2. (4) 2. (4) 2. (4) 2. (4) 2. (4) 2. (4) 2. (4) 2. (4) 2. (4) 2. (4) 2. (4) 2. (4) 2. (4) 2. (4) 2. (4) 2. (4) 2. (4) 2. (4) 2. (4) 2. (4) 2. (4) 2. (4) 2. (4) 2. (4) 2. (4) 2. (4) 2. (4) 2. (4) 2. (4) 2. (4) 2. (4) 2. (4) 2. (4) 2. (4) 2. (4) 2. (4) 2. (4) 2. (4) 2. (4) 2. (4) 2. (4) 2. (4) 2. (4) 2. (4) 2. (4) 2. (4) 2. (4) 2. (4) 2. (4) 2. (4) 2. (4) 2. (4) 2. (4) 2. (4) 2. (4) 2. (4) 2. (4) 2. (4) 2. (4) 2. (4) 2. (4) 2. (4) 2. (4) 2. (4) 2. (4) 2. (4) 2. (4) 2. (4) 2. (4) 2. (4) 2. (4) 2. (4) 2. (4) 2. (4) 2. (4) 2. (4) 2. (4) 2. (4) 2. (4) 2. (4) 2. (4) 2. (4) 2. (4) 2. (4) 2. (4) 2. (4) 2. (4) 2. (4) 2.	(5)	த <u>த</u> 4, 6 sections ಭೆக	00110% <b>9</b> 00mg (7)	00 dog % 00 dog % 00 dog % 00 dog % 00 dog % 00 dog % 00 dog % 00 dog % 00 dog % 00 dog % 00 dog % 00 dog % 00 dog % 00 dog % 00 dog % 00 dog % 00 dog % 00 dog % 00 dog % 00 dog % 00 dog % 00 dog % 00 dog % 00 dog % 00 dog % 00 dog % 00 dog % 00 dog % 00 dog % 00 dog % 00 dog % 00 dog % 00 dog % 00 dog % 00 dog % 00 dog % 00 dog % 00 dog % 00 dog % 00 dog % 00 dog % 00 dog % 00 dog % 00 dog % 00 dog % 00 dog % 00 dog % 00 dog % 00 dog % 00 dog % 00 dog % 00 dog % 00 dog % 00 dog % 00 dog % 00 dog % 00 dog % 00 dog % 00 dog % 00 dog % 00 dog % 00 dog % 00 dog % 00 dog % 00 dog % 00 dog % 00 dog % 00 dog % 00 dog % 00 dog % 00 dog % 00 dog % 00 dog % 00 dog % 00 dog % 00 dog % 00 dog % 00 dog % 00 dog % 00 dog % 00 dog % 00 dog % 00 dog % 00 dog % 00 dog % 00 dog % 00 dog % 00 dog % 00 dog % 00 dog % 00 dog % 00 dog % 00 dog % 00 dog % 00 dog % 00 dog % 00 dog % 00 dog % 00 dog % 00 dog % 00 dog % 00 dog % 00 dog % 00 dog % 00 dog % 00 dog % 00 dog % 00 dog % 00 dog % 00 dog % 00 dog % 00 dog % 00 dog % 00 dog % 00 dog % 00 dog % 00 dog % 00 dog % 00 dog % 00 dog % 00 dog % 00 dog % 00 dog % 00 dog % 00 dog % 00 dog % 00 dog % 00 dog % 00 dog % 00 dog % 00 dog % 00 dog % 00 dog % 00 dog % 00 dog % 00 dog % 00 dog % 00 dog % 00 dog % 00 dog % 00 dog % 00 dog % 00 dog % 00 dog % 00 dog % 00 dog % 00 dog % 00 dog % 00 dog % 00 dog % 00 dog % 00 dog % 00 dog % 00 dog % 00 dog % 00 dog % 00 dog % 00 dog % 00 dog % 00 dog % 00 dog % 00 dog % 00 dog % 00 dog % 00 dog % 00 dog % 00 dog % 00 dog % 00 dog % 00 dog % 00 dog % 00 dog % 00 dog % 00 dog % 00 dog % 00 dog % 00 dog % 00 dog % 00 dog % 00 dog % 00 dog % 00 dog % 00 dog % 00 dog % 00 dog % 00 dog % 00 dog % 00 dog % 00 dog % 00 dog % 00 dog % 00 dog % 00 dog % 00 dog % 00 dog % 00 dog % 00 dog % 00 dog % 00 dog % 00 dog % 00 dog % 00 dog % 00 dog % 00 dog % 00 dog % 00 dog % 00 dog % 00 dog % 00 dog % 00 dog % 00 dog % 00 dog % 00 dog % 00 dog % 00 dog % 00 dog % 00 dog % 00 dog % 00 dog % 00 dog % 00 dog % 00 dog % 00 dog % 00 dog % 00 dog % 00 dog % 00 dog % 00	(8)	02:0% axasis	(11 &~.
కి రుడ్డు తాజు, ఖలరామకృష్ణం రాజు మైనరు గార్డి మక్ తల్లి భ్యచాయమ్మ, రుడ్డ రాజు, నరశింపు రాజు.	236–5	0.25	0 8 6	0 12 0	+0 8 0					·
, .			ಮುರಕ.							
*** కుండు మారి చెంద ాహా, సుబ్బయ్య, నంబూరి నా ాాయణ ాహా, రుద్ద	228–23	0.87	1 14 8	2 10 0	+0 12 0					
ాజు, సోమ రాజు, ఈ										
దుసూరి నరిశింహ రాజు,	సామంత పూ	<b>å</b>	య్య ప్రైవేరు 🛪	ర్డియ <b>్ ముద</b>	సూరి					
నరిశించా రాజు, సామంతా (భర్త వెంక్షటాజు).	<del>ప</del> ూడి <del>రా</del> మన	<u>রু</u> (భ <u>ু</u>	హ్చాజా), ము	డుసూరి సెంక	య్య,					
		మా	మూలు వల్లం.							
71 ఆల్లూరి సెంక్మటాజు (నుబ్బ రాజు కుమారుడు).	21-4 27-1 A 51-8 A 52-10	0·24 1·23 0·20 0·64	0 3 3 3 15 2 0 8 10 2 0 0	2 0 0 10 2 0 1 10 0 5 6 0						
		2:31	6 11 3	19 1 0	+12 60					
			మూలు కుల్లం.	10 0 0						
12 ఆల్లూరి సూరయ్య (భక్త నారాయణ రాశా).	8-1 105-11 153-9 156-5 157-4 161-2 162-6 168-1 3 4 5 170-1	2·20 0·47 0·52 0·28 0·73 2·33 1·07 0·69 0·57 0·64 0·26	4 7 9 0 18 9 1 3 11 1 4 4 3 2 0 9 13 2 3 4 9 1 2 10 0 15 6 0 4 4 1 1 5 0 8 5 2 6 4	18 2 0 3 14 0 4 5 0 6 0 0 19 4 0 8 13 0 6 1 0 1 11 0 6 13 0 2 12 0	•					
•		-			0	•	•	•	0	c
		11.10	30 8 6	99 14 0	+ 60	4		78 8	98	71 00
		మా	<del>యాలు</del> పబ్ల <b>ు</b> .							
78 ఆల్లూరి నుబ్బ రాజు (లచ్చి రాజు కుమారుడు).	22-4 23 8 27-6 106-4	0·53 1·08 0·40 0·13	0 7 11 1 0 1 0 12 7 0 1 9	4 6 0 8 15 0 3 5 0 1 1 0						

2 6 4

17 11 0

	, m	శిస్తు.					శిస్తు క్రమ్మకమమూ హెచ్చు ఆయ్యే సంగతిలో				
చట్టా నెంబరు, చట్టాచారుని	ని సర్వే శెంబరు, సబ్డిపిజిక్.		(%) 181	γ. *8	7	4, 5 · Kokwe 弱松.	ە.				
చేరు.	, (1000)	_	రికౌడ్డు ఆఫ్ లైట్లు [పకౌరం శి <u>శ్</u> తు	a Drown Brok Stoworskie Aconorskie Aconorskie	•	8 exwe	OBIIOS SERVED	(8) Todas Souto	Soll Sc	(10)	χε Ω <u>Θ</u>
»	25 00 00 00 00 00 00 00 00 00 00 00 00 00	(3)	ا الان الان	6 20 20 20 20 20 20 20 20 20 20 20 20 20 2		4, 5	Bw Z 65	<b>3</b> 022	80°8 X	ราย. ห	y OWK
(1)	(2)	( <del>3</del> )	(4)	(5)		(6)	(7)	(8)	( ⁹ )	(10)	(11)
•		۵.	రూ.ఆ.పై పెంరక.	. రూ.ఆ.	3.	రూ.					
	106–10	0.02	**	0 1	U						
	-	2-16	2 6	4 17 12	, o	+15 60					
		మా	యూలు పల్ల	o.							
⁷⁴ అబ్లారి కృష్ణంరాజు	23-7 26-3 27-4	0·60 1·15 0·39	0 8 1 0 15 0 12		0						
				-		0 9					
·		2.14	2 4	8 17 11	0	+16 60		,			
		మా	మాలు పల్ల	D.							
⁷⁵ ఆబ్లూరి బంగ్రాజు (సుఖ్బ రాజు కుమారుకు).	26-4 27-1 B 51-8 B	0·90 0·81 0·20	2 15 8 2 9 3 0 8 10	7611	0						
0-2-000-00-00	52–12 31–7 A 107–3 B	0·30 0·33 0·29	0 15 ( 0 13 2 1 2 (	28	0						
	101-515	<u></u>		·	_	•					
		2:83	9 0 1	23 6	0	+14 8					
		మా	మాలు కల్ల	D•							
^{- 78} ఆల్లూగి వెంక్ టాజు	31-7 B 107-3 A	0-30 0-25	0 12 0	2 8	0						
		0.55	1 12 (	4 9	<b>,</b>						
				-		+2 13					
		మా	మూలు పల్ల	٥.				,			
17 అల్లారి మారెయ్య, ర్మతా జు, మారయమ్మ.	15–9	0.05	.0 2 3	0 7	0	0 9 0+ ]					
· Mo	<b>-</b> -		-ಯ-ಲು ಕ್ಯ								
⁷⁸ కుండునూరి చెంకటపతి రా జు (చెంక్షటాజు కునూ రుఖు).	51-1 77-4 B 79-5 B	0.50 0.10 0.06	1 14 6 0 6 6 0 3 2	.1.1							
<b>₩₩).</b>	·	0.66	2 8 ]	5 13	0	+8 60					
			<del></del>								

	åbaff.		4	<del>స్తు.</del>	ిస్టు (కథుక్రభుముగా హెచ్చు ఆడ్యు సంగతిలా
శట్టా సెంబరు, శట్టాబారుని చేరు.	ಸ್ವಸ್ತ್ರ ಕಾಂಬಯ, ಸಪ್ಪಡಿಕಾಡಕ್ಕ್	8.08.00.	8 8 7 8 8 8 8 8 8 8 8 8 8 8 8 8 8 8 8 8	Ses Chardaek Rowowalka A. D. Ferme Eldo	100   100   100   100   100   100   100   100   100   100   100   100   100   100   100   100   100   100   100   100   100   100   100   100   100   100   100   100   100   100   100   100   100   100   100   100   100   100   100   100   100   100   100   100   100   100   100   100   100   100   100   100   100   100   100   100   100   100   100   100   100   100   100   100   100   100   100   100   100   100   100   100   100   100   100   100   100   100   100   100   100   100   100   100   100   100   100   100   100   100   100   100   100   100   100   100   100   100   100   100   100   100   100   100   100   100   100   100   100   100   100   100   100   100   100   100   100   100   100   100   100   100   100   100   100   100   100   100   100   100   100   100   100   100   100   100   100   100   100   100   100   100   100   100   100   100   100   100   100   100   100   100   100   100   100   100   100   100   100   100   100   100   100   100   100   100   100   100   100   100   100   100   100   100   100   100   100   100   100   100   100   100   100   100   100   100   100   100   100   100   100   100   100   100   100   100   100   100   100   100   100   100   100   100   100   100   100   100   100   100   100   100   100   100   100   100   100   100   100   100   100   100   100   100   100   100   100   100   100   100   100   100   100   100   100   100   100   100   100   100   100   100   100   100   100   100   100   100   100   100   100   100   100   100   100   100   100   100   100   100   100   100   100   100   100   100   100   100   100   100   100   100   100   100   100   100   100   100   100   100   100   100   100   100   100   100   100   100   100   100   100   100   100   100   100   100   100   100   100   100   100   100   100   100   100   100   100   100   100   100   100   100   100   100   100   100   100   100   100   100   100   100   100   100   100   100   100   100   100   100   100   100   100   100   100   100   100   100   100   100   10
(1)	<b>(2)</b>	(3)	(4)	(5) $(6)$	(7) (8) (9) (10) (11)
	•	<i>۵.</i>	రూ.ఆ.పై. -మూలు శల్లం	దా.అ.పై. రూ.	రూ. రూ. రూ. రూ. రూ.
⁷⁹ రు _{డ్} చాజు ~ మారయుమ్మ.	51-11	0.54	0 15 11	4 7 0	
· (c o (a o o	54-6 13 104-5 117-4 10 131-1	0·18 0·36 0·54 0·18 6·15 1·24	0 7 7 1 7 0 1 1 1 0 5 0 0 5 4 3 4 6	1 8 0 3 0 0 4 7 0 1 8 0 1 4 0 8 13 0	
	191-1				
		3-19	7 14 5	24 15 0	••
		మా	<del>ထား</del> သ		
⁸⁰ ఆల్లూరి చిన రామరాజు, లచ్చి రాజు.	83-1 149- <b>2</b> 171-2	0·38 0·07 1·16	0 12 7 0 2 1 1 13 9	4 1 0 0 11 0 12 5 0	
_	T-1	1-61	2 12 5	17 1 0	
			మేరక•		
	228–1	0.10	0 4 1	0 5 0	
				9	
		1.71	3 0 6	17 6 0	
	1. 2	మే	 •మూలు శల్లం	o,"	
🚯 ಅಲ್ಲಾಕಿ ಸ್ಟ್ರಾಯಮ್ಮ	1381	1.27	0 5 8	9 1 0 1 8 +	
82 ఆల్లారి లచ్చి రాజు (కొంక	140–4 B	0.35	0 9 8	2 8 0	•
్ట్రీటాజు కుమారుడు).	142-8 143-3 149-1 B	0·03 0·64 1·60	0 0 10 1 0 11 3 0 3	0 5 0 6 1 0 15 3 0	
	1 D · 151–13	0·28 0·98	0 8 5	· 2 11 0 9 5 0	
	164-4 196-6	0·58 0·34	1 0 4 0 7 7	4 13 0 3 4 0	
		<del></del>	7 12 3	44 2 0	
	139–18 A	0-13	2005. 0 4 4	0 6 0	
	18 C 197–10	0·35 0·11	0 11 8 0 3 1	1 1 0 0 5 0	
	232–5 B 7 A 234–4 A	0·21 0·62 0·07	0 7 4 1 3 8 0 2 4	0 10 0 1 14 0 0 3 0	
		1-49	3 0 5	4 7 0	
		<i>p</i> .60		- 8	• • • •
		6.29	10 12 8	48 9 0	18 5 25 14 41 0 48 9
		<del></del>			- a a 4 4

	<b>ن</b> گرهو							శిస్త్రు క్రమ్మ కమ్మ హామ్బ ఆయ్య సంగతిలో					
బట్టా సెంబర్కు పట్టాబారు <b>ని పేరు</b> .	(8) (8) (8) (8) (8) (8)	ప <u>ర్త</u> కం.	8 * * * * * * * * * * * * * * * * * * *	a de combres.	4, 5 ಕಲ್ಯುಲಭ್ರ.	Tended Follo	ত ক্রম গতাত	Karks Vollso	Renta polito	0200% xxxxxxxxxxxxxxxxxxxxxxxxxxxxxxxxxx			
(1)	(2)	(3,	(4)	ຶ (5)	(6)	(7)	(8)	(9)	(10)	$(1\overline{1})$			
` '	( )	ે ఎ.	<b>రూ.ఆ.ై</b> .	<b>హ.</b> .ఆ. _{డౌ} .	రూ.	రూ.	రూ.	రూ.	`రూ.	`రూ.			
		మ	<del>നമ്മാര</del> ജല്ല	٥.									
83 ఆల్లూరి చిన-గామ రాజూ.	140-4 A 144-7 145-2 146-1 149-1 A 1 C 164-1	0·36 0·62 0·41 0·50 1·60 0·27 1·32	0 16 0 1 3 1 0 13 8 1 0 8 3 0 3 0 8 2 2 7 7	2 9 0 5 14 0 3 14 0 4 12 0 15 3 0 2 9 0 10 14 0									
		5-08	9 11 5	45 11 0	-								
			ఇంరక.							•			
	139-18 B 197-15 232-5 A 7 B	0-50 9-05 0-21 0-62	1 0 8 0 2 2 0 7 4 1 3 9	1 8 0 0 2 0 0 10 0 1 14 0	) )								
•		1-38	2 13 11	4 2 0									
					4	0	7 0	•	0	• •			
		6-46	12 9 4	49 13 0	+37	20	27	34 14	3	49 13			
	•							. <del></del>	- —				
84 అల్లారి మారెయ్య (భ ర నా రాయణ రాజు, సామం శావాడి పెంకటనుందిర	230-8	0.59	1 1 10	1 12 0	+0 10 0								
రామ గాజు పైనరు గా క్రియక్ తల్లి బాల _్ తిఫుర న ^ర ్స్ రాజు.	'సుందరమ్మ,		<del>4-</del>		<del></del>	•							
98	119		ాయాలు పల్లం							,			
⁸⁵ యిందుకూరి నారాయణ రా జా (జోగి రాజు కుమా	11-3 5	0·11 0·24	0 7 1	0 15 0 2 0 0									
రుడు).				,	•								
		0.35	1 6 7	2 15 0	1 8								
		<del></del>	<del></del>		7	•							
86 onest to a state	79–10		ಆಯರ್ ಲಾಸ್ಟ್ರಂ ೧೯೦										
86 యిందుకూరి భోమ రాజు.	73-10 87-3 b 68-9 145-4 146-4 165-7 8 156-1 6 161-7 182-3 188-2 5 192-2 5 196-2 211-5 216-4	0.20 0.48 0.78 0.86 2.83 1.03 0.79 2.28 0.35 0.82 0.41 1.21 0.36 0.23 1.59 0.51	0 8 2 1 0 2 1 10 3 1 14 4 6 3 10 3 9 9 4 6 9 3 1 4 2 2 7 1 1 4 3 10 8 2 8 1 1 0 15 10 3 2 8 1 5 8	2 2 0 3 7 0 5 9 0 6 3 0 26 14 0 8 8 0 18 13 0 2 14 0 6 12 0 2 15 0 10 0 0 2 3 0 15 2 0 6 1 0 8 8 10 0	,								
II Q-PART IV-39	3		<del></del>										

	<b>. 20 8 %.</b>			鈔. 人.	- <del></del>			ċ		<b>පිත්</b>	; % 	X <b>∂</b> or•	-
కట్టా నె <b>ంబరు,</b> కట్టాబారుని చేరు.	35	<u>≼8</u> _	क्षे कुंग	}	2 kg	ì	•	चैं इं	ە_	0		20	 %
es	S Postory	ಕಂ.	88.00 es	א א א	s es distribues ngomosénes ngomosénes	٤٩		5 general	Book & Solido	BOKK KORKO	Kork Kolido	FONT SOUTO	South
(1)	(2)	(3)	(4) &		ر (5) ض.و			ক (6) জ্ঞা,	్డి (7) ఈ.	මි (8) ජා.	(9) &r.	້າ (10) ຜ້າ.	ر (11) هر
		-	<b>2</b> ∞00,	•			="	-,			٠.	ω,	w-,
	182-8	0.13	••	_	0	6	0	•		•	•	_	_
		16-69	43 9	6	141	7	O	+97 13 (	63 8	82 19 (	102 6 0	121 14 0	141 7 0
			-మాలు శల్ల	 .o.									
87 యుందుకూరి నారాయణ రా జు (నర్సరాజు కుమా	179-5 181-7 215-1	0·51 0·31 0·80	2 0	1 9 2	5 3 8	7 5 8	0						
రుడు).	, ,	1.62	5 10	0	17	4	0						
	350.4		పొరక.		_		_						
	179-6	0.04		<b>-</b>		4	<u> </u>	0					
	:	1.66	5 10	0	7	8	0	<b>7</b> 1 11,+					
	i.	మా	మాలు ప్ల	_ ၃၀.									
88 ഡാందుకూరి <b>జగ్గ</b> ాజు	42-5 A 79-11 82-1 88-3 181-5	0·20 0·15 0·21 0·36 0·26	0 10 0 6	3 1 0 1	1 1 2 3	7 10 4 13 12	0 0 0 0		·	:			
	. ,	1.18	3 9 1	_		14	_						
			పురశ.	_									
	17 <del>9-8</del>	0.03	••	<b>_</b>	0	3	0 —				:		
	-	1-21	3 9 1	0	12	1	0	+8 +					
	- <del>-</del>		<del>యా</del> లు కల్ల	_			_	•					
89 యిందుకూరి • వెంక్ టాజు (సోమరాజు కుమారు	<b>82–3</b> 88–1	0·47 0·74	1 10 2 2	2	5 7	0 14	0	è					
డు).		1-21	3 12	7	12	14	0	<b>-</b> +					
,		' <del></del>	¥	-									
⁹⁰ ഡාංක්ණ ව ව න ත ක ත ක න	236–1	1-12	ಾರ್ಯ 2 2	9	. 3	6	0						
ర్ముడారాజు, పెంక్యా, మహలక్ష్మయ్య, తోట	•	1-12	2 2	9	3	6	0	 0 8					
కూరి బంగారయ్య, శాది రాజు సూరయ్య, సా	•	; <del></del>	· · · · · · · · · · · · · · · · · · ·	_	·			+					

	22 23			Ó	శిస్తు క్రిమ్మకమముగా హెచ్చు ఆయ్యే సంగతిలా					
<u>శట్టా సౌ</u> ంబరు, శట్టాచారుని పేరు.	(2) Hotels, (3)	చర్తి తం.	88 6 5 260)	e of warder	<b>4, 5</b> Seesons 对A0.	BWKE COIDO	DOM NOTES	क्ष्याद्वय ५०॥४०	# 6.78 %0800 # 80.80 % 80.80	
(1)	(2)	(3)	(4)	(5)	<b>(</b> 6)	(7)	(8)	(a) (	10) $(11)$	
		ఎ. మా	రూ.ఆ.ై. మూలు కల్లం.	డూ.ఆ.ెకై.		రూ.	రూ.	రూ.	రూ. రూ.	
91 ర్ముడాలాజు వెంకయ్య, చవా లక్ష్మయ్య, తోటకూర బంగారయ్య, గాడిచాజు సూరయ్య.	88-7 10 157-3 160-1 161-3 4 6 163-8 182-4 192-1 3 193-1 5 6 196-3 211-4 216-3	0.95 1.04 1.29 1.32 0.35 0.18 0.09 0.64 0.45 1.01 0.76 0.33 0.39 0.66 0.33 1.02	2 0 0 2 3 0 2 0 5 4 1 8 0 15 8 0 8 1 0 4 1 2 12 11 0 13 9 0 15 11 2 3 7 2 4 0 0 15 7 1 2 6 1 15 2 0 14 0 2 11 5	6 12 0 7 7 0 10 10 0 10 14 0 1 8 0 0 12 0 5 5 0 2 4 4 0 9 10 0 7 4 0 3 11 0 6 4 0 2 6 0 7 4 0				7	e.	
		11-15	28 13 9	92 6 0						
	88-11 182-9	0-09 0-06	మెరక్. 	0 4 0 0 3 0		·				
		0-15	••	0 7 0						
		11-30	28 13 9	.92 13 0	+63 16 0	41 10 0	64 6 0	67 3 0	80 0 0 92 18 0	
			పారక.						<del></del>	
జగ్గ రాజు, నారాయణ	139-20	0-55	1 2 4	1 10 0	<del>-</del>					
ారాజు, <b>షరిశించం రాజు,</b> రుద్రాజు మా _{ట్} రాజు, రామరాజు వొంక్రటాజు,		0-55	1 2 4	1 10 0	8 0+					
ఫల్లం రాజు, సూర్ప రాజు, గోపాల రాజు,	రామరాజు :	—— మబ్బ రాజ	<b>க. செ</b> ஜ்க்	నుబ్బయ్య (	কু হু হচ	శింహ	ক্ত	<b> •</b>		
⁹³ యిందుకూరి స్టోమ రా <b>జు</b> ,	170-13	మా: 0-38	మూలు పల్లం. 0 12 0	4 1 0	0	•			· <del>·</del>	
జగ్గ రాజు, నారాయణ					63 50					
రాజు, నర్సరాజు, రుడ్డ రాజు, వెంకయ్య, మహ				· · · · · ·	<del>+</del>					
ల <u>శ</u> ్త్తియ్య, తోటకూర బంగారయ్య, గాదిరాజు సూరయ్య.										
94 panakistral < K	179-4	మా- 0-57	మాలు పల్లం. 2 310	6 1 0						
94 యుందుకూరి వర్న ారాజా	181-2 193-2 196-8 196-9 215-3	0-19 0-09 0-24 0-32 0-77	0 10 0 0 4 3 0 11 3 0 15 2 1 14 7	2 0 0 0 14 0 2 5 0 3 1 0 8 3 0						
		2.18	6 11 1	22 8 0	•					
		·	<del></del>	<u></u>	•					

						_
	<b>3</b> 084, 12 to 884.		4 <u>5</u>	<b>.</b>		శిస్తు క్రమ్మక్రమమునా హెచ్చు ఆయ్యే సంగతిలా
	525	40	<u> </u>	\r.	ర్ కొలముల బోదిం.	
ఇట్టా 7నుందు, పట్టాదాగుని చేరు.	,- 	ప <u>∃</u> , తం.	2 31	क विष क्षिका ठेड हर हुए के क्षार्थिक व्यक्ति क्षेत्रके	Б	S 0 0 2 2 2 2 2 2 2 2 2 2 2 2 2 2 2 2 2
₩ ₩	88 20	00.	id S	80 cg	eston	Burgel Colloo Bora Colloo Fruk Solloo Fruk Solloo
	pë.		% es	န္မွ်ဳိ လွှင့်နဲ့။	NA CO	E N N X X
	15 503		శిశార్థు ఆఫ్ (శశాకం	(D)	4,	South Town
(1)	(2)	(3)	(4)	(5)	(8)	(7) $(8)$ $(9)$ $(10)$ $(11)$
( )	( )	ે ઢે.	రూ.ఆ. పై.	യം.అ. ചൂ.	రూ.	రూ. రూ. రూ. రూ. రూ.
				٠		
	1=0 =	0.00	ಮೆರಕ.			
	179-7	0.02		0 2 0		
					20	•
		2.20	6 11 1	22 10 0	+15 16	
					+	
			మరక			
⁹⁵ పామలత మాడి బాల,తిపుర	183-6	0.30	0 12 0	1 13 0	•	
⁹⁵ సామంత పూడి బాల _్ తిఫుర మందరమ్మ, యిందుకూరి			V V	- 20 0	_	
నర్న రాజు, జిగ్గ రాజు,					<u> </u>	
າດ / ກາ <del>ບ</del> າໝ່ອຍ ບາສາ.			<del></del>	<del></del>		
•			್ಹಾರಕ.			
⁹⁶ సామంతాపూడి బాల త్రిప్రర	183-8	0-38	1 2 1	2 5 0	0	
సుందరమ్మ, యిందుకూరి					63	
జగ రాజు, నర్న రాజు.					+	
		మ	ాయాలు శల్ల	0.		
97 భైరాజు హానుమంత రాజు.	151 <b>–4</b> 172–18	0-30 0-03	0 8 4	2 14 0 0 5 0		
•	173 <del>-4</del>	C-76	2 10 5	8 1 0		
		1-09	3 3 9	11 4 0		
			<b>పొంర</b> క్.			
	231–17	0-37	1 2 4	1 2 0		
	•				0	
		1-46	4 6 1	12 6 0	•	
	•.•				· 20	
				_ <del></del>		•
	115–4	0.37	ా <b>మూ</b> ణు, పల్ల, 1 8 1	3 1 0	•	
98 చిలుపూరి వెంక్టటాజు	118-7 131-4	0·43 0·50	1 5 2 1 8 7	-3 9 0		
	154-7	10.32	108	2 10 0		
	155-2 160-5	0-22 0-40	1 1 11	1 13 0 3 5 0		1
	162-2 163-5	0·37 0·89	$egin{array}{cccc} 1 & 5 & 2 \\ 2 & 10 & 1 \\ 2 & 8 & 3 \end{array}$	3 1 0 7 6 0		•
	170-7	0-72	<del></del>	7 10 0		,
		4.22	13 9 3	36 0 0		
			<b>™</b> 58.			
	136–2 231–8	0·41 0·71	1 4 10 2 3 3	$\begin{array}{cccc} 1 & 4 & 0 \\ 2 & 2 & 0 \end{array}$		
	12	0.67	2 1 3	2 0 0		
		1.79	5 9 4	5 6 0	<u>:</u>	
					**	
		6.01	19 2 7	41 6 0	25 25	
					+23	

	# G G G G G G G G G G G G G G G G G G G			<b>8</b> 7	స్తు.	শ্ৰন্থ ও,	శిస్తు క్రమ్మకమముగా హాచ్చ ఆయ్యే సంగతిలా						
ង់ខ្លា	్ 7ెంబరు, వట్టాచారుని వేరు.	See See See See See See See See See See	<u>చక</u> ్తి తం	BET SO BEN	8 dg Constant	(4), (రీ) శలముల జేదం.	madel follo.	BOKK NOIIDO.	Karks Kolido.	PRYK FOIIGO.	(11)		
	(1)	(2)	(3)	(4)	(5)	(6)	(7)	(8)	(9)	(10)	(11)		
			۵.	దూ.ఆ.ై.	డా.ఆ.పై.	రూ.				• /	` ,		
00		115.0		యాలు శల్లం.									
99	చెలుపూరి ాయ రాజు	115-3 118-8 130-1 131-3 6 151-10 170-8 16	0·18 0·24 0·28 0·38 0·19 0·15 0·25 0·16	0 11 8 0 11 10 0 13 8 1 2 8 0 6 11 0 5 3 0 14 0 0 7 4	1 8 0 2 0 0 2 5 0 2 11 0 1 6 0 1 7 0 2 11 0 1 11 0								
		136-3	0.29			,							
		231-9 11	0·30 0·41	0 14 8 0 14 11 1 4 4	0 14 0 0 14 0 1 4 0	ſ	٠.	•					
			1.00	3 1 11	3 0 0								
						10 0 0							
			2-83	8 11 3	18 11 0	10							
			• .	<u>ಹ</u> ುರಕ್ಕ		_							
100	- ವಿಲವುಾರಿ ನರ <b>ೇ</b> ಂಹ+ಿ ರಾಜ•	231–10 13	0.29	0 14 5	0 14 0			~					
	ఆ గే వెంక్టబాజు.	10	0.38	1 1 10	1 1 0	-							
			0-65	2 0 3	1 15 0	0 1 0							
		•	<del>-</del>	ಕಾಂಕಕ.	<del>-</del>	<del></del>							
101	చిలువూరి నరిశింహం రాజు ఆగో పొంకట్టాజు, రామ	231-14	0-06	0 3 0	0 3 0								
	ాహ.		٠ .										
102	చిలువూరి రామ రాజు, ఆ	131-2	1.36	ాలు కుల్లం. 3 9 7	9 11 0	0-4							
	ల్లూరి ముఖ్బయ్య్ (భర్త				•	9	•						
	నరశించా రాజా), రుద్ర రాజా నుఖ్యయం,	•	<del></del>										
	ాజా నుఖ్బయ్య, బంగారయ్య.			•									
			మామ	ాలు పల్లం.									
103	చేమారి ఖారాయణ రాజు.	116-1	0-24	0 8 0	2 0 0	0		ı					
					4	F 12							
			<u> </u>			<del>-</del>							
104	చేగిరాజు నరశించం రాజు.	117-6	ನು•ನ: 0-17	ాలు ఖల్లం. 0 8 3	160	•							
	, , , , , , , , , , , , , , , , , , , ,					+0 14 0							
				<del></del>		<del>+</del>							
105	Throw h. man dan	231_14	0-54	ెమరక్, 119 ల	1 10 0	•							
	చేగిరాజా వ్రాజా, నర<ం మారాజా, భలశి సత్తి	,	U-OR	1 12 2	1 10 0	0 8 0	•						
	ాజు, చెందుకూరి వెంక						•						
	etty.			•									
	II QPART IV99	)											

		· =	· · · · -			
	Speri.		<u>۴</u> ^	y.	die.	శాస్త్రు క్రమ్ము క్రామ్మ్మ్మ్మ్మ్మ్మ్మ్మ్మ్మ్మ్మ్మ్మ్మ్మ్మ
<b>శట్టా</b> నెంజరు, శట్టాచారుని వేరు.	Not None No	ಕ <u>ರಿ</u> ಕಂ.	8 ਬਾਲ ਦਨ ਹੁਲੇ ਕੁਬਾਲੇ ਬਿਲੇ:	ह चह	(4), (5) forma diso.	(4) (8) (8) (8) (1) (11) (8) (8) (8) (10) (11) (11) (8) (8) (8) (10) (11) (11) (11) (11) (11) (11) (11
(1)	$\binom{32}{2}$	(3)	(4)	(5)	(6)	(7) $(8)$ $(9)$ $(10)$ $(11)$
(*)	(-)	٠ <u>,</u>	ూ.ఆ.ై.	రూ.ఆ. <u>ా</u> .	(°)	(7) $(8)$ $(9)$ $(10)$ $(11)$
			ామాలు త్వ అ			
¹⁰⁶ నంబూరి చిన నుబ్బ రాజు.	12-5	0.39	2 3 7 5 2 0		)	
	6	0.90	5 2 0	7 7 (		
		1 00	~ * * =	30.11	, m	
		1.29	7 5 7	30 11	an ————————————————————————————————————	
				· .		
		2	ాయాలు కల్ల	0.		
107 power to to the total	12 <b>–7</b> 13–8	1·24 0·08	7 0 11 0 7 3			
మ రాజు కుమారుడు).					-	
		1-32	782	IO 15		
					+	
		 	<del>———</del> మాలు శల్లం			
108 నంఖూరి పుల్లం రాజు	13-2 23-8	0.72	2 1 2	5 15 (		
· • •	23-3	0.09	0 3 6	6 11 (	-	
		0.91	2 4 8	0 11 (	-	
			ಾಂಕಕ,			
	228-8	0.06	0 2 6	0 3 0	<u> </u>	
					0	
		Q-87	2 7 2	6 14 (	4	
		మా	්ණා පහ නිද්ද	OL.		
109 నంబూరి మహంశాళి రాజు.	<b>13–3</b>	0.71	2 0 8	5 14 (		
					+3 13	
	•				÷ 	
		మా	•మూలు శల్లం	)•		
110 నంబూరి వెంకయ్య (భర్త	12-4	0.48	1 11 9		, ,	
పుల్లం రాజు).⁺					æ ⇔ +	
			-	·		
			ామూలు పల్ల	٥,		
111 నంబూరి బుచ్చి రాజు	19-3 23-2	0·15 0·67	0: 4 8 1:10 3	1 4 ( 5 8 (	) )	
			<del></del> -	-		
		0.82	1 14 11	6 12	+4 13 0	
			·	<del></del>	. <del>_+</del>	
			మొరక.			
112 నంబూరి నారాయణ రాజు,	228-17	0.52	1 2 4	19(		
రు(దారాజు భోమ రాజు,	•		<del></del>		. +	

		4 DEF		. * <u>*</u>	<u>ś</u> .	類な の	a- <u>4</u>	ಸ್ತ್ರೀಕ್ಷ ಆಡೆ		∞ಸ್ ಪ ≾9ಿಲ್.	-చ్చు
-పట్టా	ెనెంబరు, కట్టా చారుని పేరు.	స్తో సెంబరు, సబ్	<u>చర్త</u> తం.	BT'K CF DEWN	# OF Kantages	(4), (5) Kersone \$100.	500 Kes 701150.	BOKK KONKO.	100 KM 100100.	RENKE KOUKO.	SOME KOLIKO.
	<b>(</b> 1)	(2)	(8)	(4)	(5)	(6)	(7)	(8)	(9)	(10)	(11)
	•		ົ່ລ.	<b>రూ.ఆ.</b> ై.	రా.ఆ.ై.			. •	• •	•	` '
			మాల	<del>డాలు క</del> ల్లం.							
113	నంఖూరి ఈసూర్ప రాజా, (ల చ్చిరాజా కుమారుడు).	26-1 28-1 29-2 3 30-7	0·90 0·44 0·84 0·49 0·17	2 12 11 1 7 9 1 2 1 9 10 7 0 8 5	7 7 0 3 10 0 6 15 0 4 1 0 1 6 0						
				<del></del>	<del>-y</del>						
			2.84	6 9 9	23 7 0	1 +16 13					
			మా	మూలు శ్రీం	la.						
314	န္တဝဃာ၀ီ အင္ဂလာႏွ (ဆု <u>ဇ</u> စဝ က႑ဇာအ).	203-6 204-1	0·44 0·70	1 7 2 2 4 10	4 3 Q 6 10 Q	•					
	-		1-14	3 12 0	10 13 0	+7 1					
					<del></del>						
<b>415</b>	భంౠరిలచ్ <del>చి రాజు</del>	26-2 29-4 30-6	1.60 0.56 0.15	మాలు భల్లం 2 2 6 0 12 1 0 8 7	13 3 0 4 10 0 1 4 0						
		`	2-31	3 7 2	19 1 0	16 10 0					
			<del></del>	మందక.							: -
216	ముదునూరి చ <b>ుద</b> ్రాజు <mark>, ను</mark>			800g s		•					
	బృయ్య, నంఖూరి నారా	228-16	0.24	0 8 4	0 12 0	4					
	యణ రాజు.			<del></del>	<del></del>	- °					
			మా	యాలు శల్లం.							
417	నంబూరి పెద నుబ్బ రాజు				2	•					
	(రామ <b>లాజ</b> కుమారు తు).	<b>31–1</b>	1.26	7 2 9	10 6 0	+33					
			మా	యూఖ శల్లం							
718	నంబూరి నుబ్బ రాజు (బంగా ౖరాజు కుమారుడు).	203-5 <del>2</del> 05-2	1·22 0·70	8 13 11 2 3 5	6 10 0						
	,		1.92	6 1 4	18 3 0						
		235-23	0.62	ేపురక్. 113	1 14 0						
			2.54	7 2 7	20 1 0	+12 14 0					
				-	*****************************	+					

	2017111	SO DAN	D AUI (		. IS 15		ι	CDIEC	
	60 88 88 88		<b>8</b>	<del>స్తు</del> .	± 50.	4 <u>*</u>	. ೯೩೪ ಕಿಲ್ಗಾ	<b>కి బాదు</b> సంస	
<b>ప</b> ట్టా నెంబరు, పట్టాచారుని చేరు.	స్తే సెంతరు, సబ్డిపిజ్	క <u>ర్త</u> తం.	8 T & C & L	at de Combre de la la la la la la la la la la la la la	(4), (5) if entone 存在o.	Tracks House.	ত্তরেম গুলাসত.	zarza řengo.	FENKS SCIIGO.
(1)	(2)	(3)	(4)	(5)	(6)	(7)	(8)	( ⁹ )	(10)
, ,	•	ù.	రూ.ఆ.ై.	డూ.అ.≱.	రూ.	( )	( )	( )	( " ')
			ా మాలు కల్లం						
119 నంబూకి నారాయణ రాజు.	111-9 112-2 6 113-1 219-1	0·28 0·14 0·19 0·23 1·23	1 2 5 0 5 0 0 8 11 0 8 3 5 1 11	2 5 0 1 3 0 1 9 0 1 14 0 8 12 0					
	3	0.46	1 14 7	8 4 0					
		2.53	9 9 1	18 15 0	0 9 6+				
		మాహ	 కాలు శ ^హ ల్లం.						
¹²⁰ నంబూరి <b>వెంక</b> ్టూజు	114-3 A 11 A 118-6	0·19 0·25 0·33	0 9 8 0 I1 3 0 13 9	1 9 0 2 1 0 2 12 0					
	· ·	0.77	2 2 8	6 6 0	+4 8 0				
121 <b>నంబూ</b> కి నారాయణ రాజు,	228–7	0-11	3008. 0 4 6	0 5 0					
ముదుసూరి సుబ్బయ్య్, చండారాజు శరశింహ రాజు.			2 4	٠.					
			ాలు పల్లం.	- <b>:</b> -					
122 కచ్చమట్ల మాౖాజు	31–3	1.40	3 7 11	11 9 0	+810				
		మామ	రాలు శుల్లం.		•				
123 పామంత పూడి గామమ్మ (భ ర్త మారాజు).	115 <b>-1</b> 169-6	0-71 0-25	1 9 8 0 10 10	5 14 0 2 11 0					
_ ,		0-96	2 4 6	B 9 0	+6 4 0				
	•	మా <b>వ</b>	ూలు <b>ప</b> ల్లం.						
124 గొటుముక్కాల చిన్న బంగా ాహా.	35–5 52–11 A	0-44 0-17	I 10 6 0 8 6	3 10 0 1 6 0					
-		0.61	2 3 0	5 0 0	+2 13 0	-			
		 మాన	చాలు శల్లం.		<del></del>				
¹²⁵ చేకూరి 'సూర్ప రాజు'	52–5	0-34	170	2 13 0	+1 6 0				

	30 m2.		و ه	స్తు.	šĸo.	# <u>*</u>			మ <del>గా</del> ె గతిలా	హాచ్చు
శట్టా సెంబరు, శట్టాచారుని వేరు.	No. Bonds, Ant. and A.	<u>చ౭్త</u> తం.	837 8 95 262)	ह चेह धक्क वेहरू शर्प ट्याट होटी है जिले.	(4), (b) seeme Hao.	Box & Nollyo.	वें द्वार	tords youro.	BEXX SOUGO.	ಆಯಾಪಕ ನಂಕಂ.
(1)	(2)	(3)	(4)	<b>(5)</b>	(6)	(7)	(8)	(a)	(10)	(11)
	( )	۵.	రూ.ఆ. <u>ె</u> . మరక.	<b>రా.</b> ఆ. పై.	రూ.	``	• •		` ,	` ,
126 చేహరి నారాయణ రాజు.	228-20	0.23	0 8 0	0 11 0	+0 8 0					
127 పోగాజుకూరొయ్య	21–5	మ- 0-56	ామాలు <b>చల్ల</b> ం 1 11 2	4 10 0	+2 15 0			·		
128 ప్రామ్హారి మార్థాజు (మ ్రాజు కుమారుడు).	. 22–3	హ 1-02	ామూ <b>లు</b> చల్లం 3 9 3	870	+4 14 0					
	-			<del></del>						
129 ముదునూరి పెంకటపతి రాజు ( రామ రాజు కుమారు డు).	22-7 106-7 107-7	0·46 0·68 0·16	1 8 9 1 1 10 0 4 2	3 13 0 5 10 0 1 5 0						
Jr		1.30	2 14 9	10 12 0	+7 13		.*			•••
130 ముదునూరి సూర్ప రాజు, వెంకటపతి రాజు.	<b>228-6</b>	0.06	ಾಹಕ. 0 2 6	0 3 0	•					
		మా	<del>మూలు</del> శల్ల <b>ం</b> ,							
131 ముదునూరి సూర్ప రాజు (వెంక్టటాజు కుమారు డు).	51–7 77–4 A 79–5 A	0-46 0-09 0-05	1 12 0 0 5 10 0 2 7	3 13 0 0 15 0 0 9 0	<del></del>					
,		0.60	2 4 5	5 5 0	+3 1					
		. మా	మూట ప్లలం.		0					
132 ముదునూరి సెంక్షటాజు, నర్ద రాజు.	218-2	0.77	3 8 2	5 8 0	+5					
		మా	యాలు శల్లం.		_					
	·				<b>9</b>					
193 గాట్టుముక _{ర్} ల సుబ్బ రాజు, మారాజు.	52 <b>-</b> .9	0-35	1 1 6	2 14 0	+1 12					
11 Q-PART IV-94	•	-		•						

	308.50			ই <u>কু</u> ঁ		• <u>*</u>	್ಷಕ್ಟು ಆಡ್ಯು	-		_{య్స్}
పట్టా ెనెంబరు, పట్టాచారుని ేరు.	స్ట్ సైలబర్కు సబ్ - పెబిజిస్.	<u>పర్తి</u> తం.	8 m & es 2 m	FT E War Breek Pro Concessed of	(4), (5) FOKNO \$50.	The Kill Follo.	चैठहरू १०॥४०,	Karas Solido.	S-EXXX COUGO.	ಆಯಿತ ಭಂಟಿರಂ.
(1)	(2)	(8)	(4)	(5)	(6)	(7)	(8)	·(9)	(10)	(11)
134] గొట్టుముక్కల పెద బరగా భాజు.	52-11 B	ವಿ. ಮ್ 0-27	రూ.ఆ.పై. మూలు పల్లం. 0 13 6	రూ.ఆ.పై. 2 4 0	+1 6 0	:				
135 పాత్రారి సుఖ్యయ్య (భర	139–12	0-30	1 0 0	0 14 0	0		÷			
135 పాత్రూరి సుబ్బయ్య (భర్త వారాయణ రాజు).	, <del></del>				9					
		ass	చూలు ప్ల్లం.		•					
¹³⁶ పోతురాజు సత్యవతి (భ <u>ర</u> శృష్ణమ <u>ూర</u> ి).	7 <del>9-4</del>	0-12	0 6 2	1 4 0	+0 14					
		హ	ண்-ஸ எஜ்.	÷.	•			•		
137 ప్రాత్తూరి కృష్ణం రాజు	166-3	3-23	6 2 3	26 10 0	+ 20 8					
ţ		మా	- మాలు కల్లం.		— <del>_</del>					
138 సొత్తూరి శద్ధ రాజు	111-1 3 117-7 118-1 5 146-2 154-3 9 155-3 162-1 169-5 7 170-4 173-2 6 7	0-56 0-30 0-10 3-20 0-30 0-72 0-28 0-58 1-52 0-92 0-21 0-24 0-70 1-25 0-09	1 7 8 0 12 0 0 4 10 8 0 0 0 12 5 1 4 3 0 10 10 1 14 2 3 10 10 2 2 5 0 9 0 0 10 5 1 15 4 3 14 0 0 13 9 0 5 7	4 10 0 2 8 0 0 13 0 26 6 0 2 8 0 6 13 0 2 5 0 4 13 0 12 9 0 7 9 0 2 9 0 7 7 0 13 5 0 2 12 0		•				
		11.23	29 3 6	100 2 0						
		<b></b>	ಕುಂಶಕ.							
	229-15 232-16	0·70 0·47	0 3 7 1 2 7	2 2 0 1 7 0						
	-	1.17	1 6 2	3 9 0			-	_		
		12-40	30 9 8	103 11 0	+73 1	+ 45 8	+59 13	L \$1+	+80 1	+103 11

	SDEEK.		2	స్తు.	。 第	<b>3</b>		స్మతమ స్థానంగ	సుగా <b>హెచ్చ</b> తిలా
కట్టా నెంఖరు, కట్టాబారు? కేరు	గ్రే శెలబరు, గబ్-డివింగు.	<u>పర్షి</u> త <b>ం.</b>	88% 45 26W)	star Kandrez Stowossalz sty.	(4), (b) kokwo Brc.	क्रेक्ट्रस ५०॥४०.	SOEK NOINGO	Sortin Sollo.	ಸ್-ಲುXಜ ಭಂ‼ರಂ. ಆ ಎಬ ಜೆಪ ಭಂ‼ರಂ.
(1)	(2)	(3)	(4)	(5)	<b>(B)</b>	(7)	(8)	(9)	(10) (11)
		۵. ه	హ.ఆ.ై.	రూ.ఆ.పై.	రూ,				-
		మా	యాలు శుల్లర	) <b>.</b>					
139 తోటకూర వెంకయ్య	111-4 B 111-5	0·07 0·26	0 4 7	0 9 2 2	0 0				
	•	0.33	1 5 8	2 11	+1 6 0				
	ŗ				- <del></del>				
		మా	మూలు శల్ల	04					
140 కేసిరాజు 5 రాజు	<b>, 130–3</b>	0*39	1 4 0		0 0				
		<u> </u>			+				
		మా	యాలు పల్ల	D.					
141 ముందునురారి చెందాలు	111-6 112-3 113-4 5 114-1 6 117-5 135-1 137-4 219-2	0·29 0·14 0·28 0·09 0·80 0·21 0·23 0·61 0·31	1 3 0 0 5 0 0 10 1 0 3 3 1 5 1 0 9 1 0 11 2 1 3 10 0 8 7 2 3 11	1 3 2 5 0 12 6 10 1 12 1 14 4 6 2 3	0 0 0 0 0 0 0 0 0 0				,
		3-50	8 15 0	27. 5	0				
			ಾಹಿರ್ಕ.						
	219-4	1.14	4 11 11	3 7	_ —				
		4-64	13 10 11	30 12	+17 1 0				
		మా	మాలు కల్లం	<u> </u>	<del>-</del>				
				-	•				
142 ముమసూరి రమణయ్య	111–7	0.19	0 12 6	1 9	0 7 1 0 4				
	-	<del></del>	·	<del></del>					
149 for a service more service. Pro se	010.04		యాలు భ్లార		_				
143 ముమనూరి వెంకయ్య (భర్త చెంక్రటాజు).	219-6 A	0.01	0 0 8	0 1	0		-		
	*** - *		ವಾರಕ.						
	219–6 B	<del>0.50</del>	2 1 4	1 8	<del></del>				
		0.51	2 2 0	1 9	9 9				

							_		
	402 K		8 <u>1</u>	ś.	18 . 00	* 5	్ కి మ్మ ఆయ్యే	కోవువు సంగ	
పట్లా కెంబరు, పట్ <mark>టాబారుని పేరు.</mark>	స్తో నెలురు, సబ్-డివిజను.	<u>క్ష</u> తం.	8 - 2 - 2 - 2 - 2 - 2 - 2 - 2 - 2 - 2 -	STORE CONCESSED	(4), (5) sessos siste	Tana 68 75:1180.	Toka Konto.	TOTAL NOUNO.	SPANKK NOURO.
(1)	(2)	٦. (٤)	(4) రూ. <b>ఆ.</b> హై	(5) . డా.ఆ.పై.	( ⁶ ) ლ.	(7)	(8)	(9)	
		మ	ామాలు కల్ల	0.					
144 నుబ్బయ్య (భ <u>ర</u> నూరక్స రాజు)	111-8 112-1 113-2 134-1 2 218-4	0.09 0.28 0.24 0.51 0.44 0.51	0 5 9 0 10 1 0 8 8 0 8 7 0 7 5 2 2 0	0 12 0 2 5 0 2 0 0 3 10 0 3 2 0					
		2.07	4 10 6	15 7 0					
			ತಾರಕ.		•				
	219–5	1.21	5 0 7	3 10 0	0 9				
		3.28	9 11 1	19 1 0					
		మ	ామాలు కల్ల	o.					
			<del></del>		•				
145 ముదునూరి వెంక్టటాజు (గో క రాజు కుమారుడు).	111-10	0.46	0 15 6	3 12 0	+2 13				
			あがべ、						
					0				
146 ముదుసూరి వెంక్రటాజు వెం (క్రమాజు కుమారుడుం)	136–11	0.52	0 14 0	1 9 0	+0 11				
		మా	• <b>మూ•స</b> ిపల్లర	D.					
147 ముడుసూరి వెంక్టటాజు (కృశక రాజు కుమారు	113-13 114-7 117-2	0·23 0·33 0·88	0 8 3 0 14 11 1 11 0	1 14 0 2.12 0 7 4 0	٥				
డు).		1.44	3 2 2	11 14 0	+818				
			'ಮೆರಕ್ಕ						
148 <b>ము</b> దునూరి సుందరయ్య (భర్త వెంక్టలాజు).	-136-1 5	0·56 0·29	0 14 3 0 9 1	1 11 0 0 14 0	ر ا				
(.3 (.)		0.85	1 7 4	2 9 0	7				
		మా	మూలు శల్లం	) <b>.</b>					
149 థ్రలసి సత్తారాజు (వెంక్ టా జు కుమారుకు)•	114-2 3 B 11 B 151-5 7 9	0·25 0·10 0·06 0·12 0·19 0·47	0 12 9 0 5 1 0 2 9 0 4 10 0 11 0 1 9 3	2 1 0 0 13 0 0 8 0 1 2 0 1 13 0 4 7 0	•				
		1.19	3 13 8	10 12 0	76 34				

<del>-</del>										
	35 35 35		9 <u>7</u>	ర్డు.	्डी इंट.	٩	స్తు (క ఆర	మ్మక్రమం మ్యే స్ట్రా	×8eπ.g ∞×- ≟	ూచ్చు
శట్టా నెంబరు, శట్టాడారు <b>ని కోరు</b> .	స్త్ సెంబరు, సబు డివిజను.	ఫ <u>ి</u> తం.	88 & 98 98 8 8 8 8 8 8 8 8 8 8 8 8 8 8 8	R de Com Back	(4), (5) కలముల భేదం.	Books Kolldo.	चठद्रम् %ठश्ररु	Korak X NOIIX o.	FENKE KOUDO.	स्टे इंटाइट.
(1)	(2)	(3)	(4)	(5)	(6)	(7)	(8)	(9)	(10)	(11)
(+)	(-)	۵,		రూ.ఆ. <b>పై.</b>	(°) ალი.	(٠) ض-،	(్) రూ.	(°)	(۲۷ <i>)</i> خصة	•
			రూ.ఆ.పై. గామాశు శల్లు			٠,	ω.	(25°	ω•.	రూ.
150	168-6	1.14	1 9 9	12 2 0						
150 ాకరిశర్ల సుబ్బయ్య, యిండు కూరి సక్తెయ్య.	171–1	3.30	9 13 3	12 2 0 35 1 0	<u> </u>			. <u> </u>		<del>-</del> -
		4.44	11 7 0	47 3 0	+35 12	18 9	26 11 (	32 13	40 0	47 3
		హ	ామాలు శల్లం	•					-	<del></del>
151 ఖులసి వెంటాజు (వెంక్ట్లూ జు కుమారుడు).	132–7	1.15	2 13 0	8 3 0	. 6 6				-	
			ಹುರಕ.							
169 ముడుానూరి సుందరయ్య, ర్మదారాజు శరశింహారా	1367 13	0·27 0·57	0 8 5 0 15 5	0 13 0 1 1 0	·					
జు, బుచ్చి రాజు మైనర్లు నాడ్డియ౯ త <b>ల్ల</b> వెంక య్యా.		0.84	1 7 10	2 8 0	+1 0 0					
	30-5 B	1.00	ా <del>మా</del> లు <b>ప</b> ల్లం 0 4 9	_					•	
153 ముల్లుల పెద వెంకన్న.	114-5 119-2 120-11 13	0-20 0-67 0-34 0-23	0 8 8 2 6 10 0 15 2 0 10 2	8 4 0 1 10 0 5 8 0 2 13 0 1 14 0						
		2.44	4 13 7	20 1 0						
			ಮುರಕ.	•						
	229-13	0.22	0 1 1	0 11 0						
		2-66	4 14 8	20 12 0	+15 13 0					
			-							
		র্য্য	ామూలు శల్లం	۸,						
154 చేరిచర్ల అండ్రాజు, గోపా లగాజు, బంగ్రాజు, వెంక్టరాజు.	130-6	0-77	2 2 6	6 6 0						
_			ಾಂಕ್-							
	23 <b>4</b> 15	0-52	1 3 1	1 9 0						
		<del></del>	<del></del>							
		1-29	\$ 5 7	7 15 0	<b>.</b>					
					_‡	•				
155 Proprietor's private land.			<del></del>					•		

II Q-PART IV-S5

	60 80 80 80 80		۹ <u>۴</u>	<b>y</b> .	स्कूर.	\$ <u>1</u>		ု§ဆ <b>ဆ</b> & సဝx	ంగా హాయ్ష తిలా	7
శట్టా నె <b>ంబరు,</b> శట్టాచారుని పేరు.	స్వే సెంబరు, సబు డివిజిను.	<u>కక్</u> తి తం.	8 కౌర్డు ఆఫ్ బైట్స్స్ ్ క <b>ౌర</b> ం శిస్తు.	ब्र चित्रं रुध्यम् विश्ववर्धः १९८ ०००० ध्रम्भात्रेत्र	(4), (5) sesses tosos	Toward Konto.	Cora Kolko.	<b>स्ट</b> िट्ट ५०॥४०.	2 € 5 € 5 € 5 € 5 € 5 € 5 € 5 € 5 € 5 €	CONSTR NO.150.
(1)	(2)	(3)	(4)	(5)	<b>(</b> 6)	(7)	(8)	(9)	(10)(1	1)
		ఎ.	దా.ఆ.పై.	రూ.ఆ.పై.	రూ.	రూ.	రూ.	రూ.	రూ. రూ	•.
		మా	మూలు శుల్లం	•						
156 ఆల్లూరి నరశింహ రాజు.	151–18	0-16	0 5 6	1 8 0	+  -  -					
• *		<u> </u>		<del></del>						
¹⁵⁷ కేపూరి పెద వీరయ్య.	2-4	0.11	మూ <b>లు</b> పల్లం 0 4 7	0 15 0	)					
	8 15-3 6 16-5	0·37 0·07 1·08 0·49	0 15 4 0 2 10 2 11 8 1 5 8	3 1 0 0 9 0 8 15 0 4 1 0	) )					
					•					
		2·12	5 8 1	17 9 (	+13 1	· .				
		మా	మాలు శల్లం	•						
158 <del>రేవూరి సభ్యనారాయణ,</del> చిన వీరయ్య కుమారు	2-5 A 15-8 A 16-7	0.06 0.19 0.54	0 2 6 0 7 8 1 7 11	0 8 0 1 9 0 4 7 0	)	•				
డు.		0.79	2 2 1	6 8 (	) <b>9</b>			•		
	•			<del></del>						
		మా	మదాలు శల్లం	) <b>.</b>						
159 రే-పూరి త్రీ రామమార్తి మైన రు గార్డియను ఆమ్మన్న.	2-5 B 15-8 B 16-2	0.06 0.25 0.50	0 2 6 0 10 2 1 4 11	0 8 0 2 1 0 4 2 0	)					
		0-81	2 1 7	<b>6</b> 11 (	်ဝ ၁ နေ					
٠			2 1 ,	6 11 (	, <del>*</del>					
	, <del>-</del>		<u>ــــــــــ</u> تقال العالم المنفاذ الما		- <u></u>					
160 గే-మారి జావయ్యి.	2–6	مرد - 0:09	మూలు శల్లం 0 3 9	0 12 (	D					
160 శ్-ఫూరి జానయ్యి.	7 B 15–5 B 16–8	0·14· 0·07 0·56	0 5 10 0 2 10 1 8 10	136	9 D	- , •				
	2	0.86	2 5 3	7 2 (	+ 130					
	***	మా	చూలు పల్ల	D ₂ ·						
161 <del>-8 ఫ</del> ూ 8 ఫల్లయ్య్ (జాళయ్య	2–7 A	0-17	0 7 1		+0 16 0					
కుమారుడు).	.~		- <del> </del>	—÷-						

**8** - -77 *

		₹ 8 8 8 8		8	స్తు. ~	ু ক্লীপ্ৰত	-	ನ್ನು ₍ ಕ: ಆಡ	మ్(కమజ మ్య్ సం≀	SONT T	హెచ్చు
វេ <u>ស</u>	ానెంఖరు, శుట్టాబారుని పేరు.	స్తోన్త సెంబర్కు సబు డివిజిస్తు	ప <u>ర్షి</u> తం.	రికార్డు ఆస్ రైట్స్ను ్రకారం శిమ్తు.	ह चंड र् राज्य वेशक्त्र के राज्य क्ष्य के राज्य के राज्य के राज्य के राज्य के राज्य के राज्य के राज्य के राज्य के राज्य के राज्य के राज्य के राज्य के राज्य के राज्य के राज्य के राज्य के राज्य के राज्य के राज्य के राज्य के राज्य के राज्य के राज्य के राज्य के राज्य के राज्य के राज्य के राज्य के राज्य के राज्य के राज्य के राज्य के राज्य के राज्य के राज्य के राज्य के राज्य के राज्य के राज्य के राज्य के राज्य के राज्य के राज्य के राज्य के राज्य के राज्य के राज्य के राज्य के राज्य के राज्य के राज्य के राज्य के राज्य के राज्य के राज्य के राज्य के राज्य के राज्य के राज्य के राज्य के राज्य के राज्य के राज्य के राज्य के राज्य के राज्य के राज्य के राज्य के राज्य के राज्य के राज्य के राज्य के राज्य के राज्य के राज्य के राज्य के राज्य के राज्य के राज्य के राज्य के राज्य के राज्य के राज्य के राज्य के राज्य के राज्य के राज्य के राज्य के राज्य के राज्य के राज्य के राज्य के राज्य के राज्य के राज्य के राज्य के राज्य के राज्य के राज्य के राज्य के राज्य के राज्य के राज्य के राज्य के राज्य के राज्य के राज्य के राज्य के राज्य के राज्य के राज्य के राज्य के राज्य के राज्य के राज्य के राज्य के राज्य के राज्य के राज्य के राज्य के राज्य के राज्य के राज्य के राज्य के राज्य के राज्य के राज्य के राज्य के राज्य के राज्य के राज्य के राज्य के राज्य के राज्य के राज्य के राज्य के राज्य के राज्य के राज्य के राज्य के राज्य के राज्य के राज्य के राज्य के राज्य के राज्य के राज्य के राज्य के राज्य के राज्य के राज्य के राज्य के राज्य के राज्य के राज्य के राज्य के राज्य के राज्य के राज्य के राज्य के राज्य के राज्य के राज्य के राज्य के राज्य के राज्य के राज्य के राज्य के राज्य के राज्य के राज्य के राज्य के राज्य के राज्य के राज्य के राज्य के राज्य के राज्य के राज्य के राज्य के राज्य के राज्य के राज्य के राज्य के राज्य के राज्य के राज्य के राज्य के राज्य के राज्य के राज्य के राज्य के राज्य के राज्य के राज्य के राज्य के राज्य के राज्य के राज्य के राज्य के राज्य के राज्य के राज्य के राज्य के राज्य के राज्य के राज्य के राज्य के राज्य के राज्य के राज्य के राज्य के राज्य के राज्य के राज्य के राज्य के राज्य के राज्य के राज्य के राज्य के राज्य के राज्य के राज्य	(4), (5) seisse v vos.	Bodes Fullo.	উতপ্রস্থ গুলাস্তত,	क्ष्म्य ४०॥४०.	Renxa Kollko.	e mas hollo.
	(1)	(2)	(3)	(4)	(5)	(6)	(7)	(8)	<b>(</b> 9)	(10)	(11)
	•		۵.	రూ.ఆ. పై.	రూ.ఆ.పై.	రూ•	రూ.	రూ.	రూ.	ბნ∙,	యా.
				మూతు పల్లం.	<b>.</b>						
162	ే ఫూరి చిన పీరయ్య.	2-9 16-9	0·62 0·40	1 9 10 1 0 4	5 2 0 3 5 0						
						13 0					
			1.02	2 10 2	<b>\$ 7</b> 0	+6					
			<del></del>		<del> </del>						
	-		<b>మా</b>	మూలు శల్లం.		٥					
163	ేశారి పెద వీరయ్య, చిన	13–1	0.08	0 3 2	0 11 0	<b>a</b>					
	వీరయ్య.			<del></del>		+ —		• .		,	٠
	• •		మావ	హాలు శుల్లం.							
	•					15 0					
164	ర్కవారాజు, సత్యనారాయ ణ వాజు (సోమ రాజు కుమారుడు).	160-4	0.72	2 0 3	5 15 0	+					
	ous was je		మా	మాలు పల్లం,							
				m -		0					
165	రేవూరి నారాయణమార్తి.	120-4	0-93	2 13 11	7 11 0	+4 13				· ·	
				మాలు <b>శల్లం.</b>	<del></del>	***					
166	<del>రే ప</del> ూర వీరయ్యస్వామి.	2710 284	0·01 0·28	0 0 4 0 8 9	0 1 0 2 5 0						
			0-29	091	2 6 0	13 0					
			-		- 7	+1					
•	ere ere ere ere ere ere ere ere ere ere		are:	——— మాలు పల్లం.	·						
167	<b>ச் நூ8 வ9 க</b> ் கண்டு.	48–6 67–5 A	0-17 0-22	0 4 9 0 5 11	1 6 0 2 5 0						
		112-7 127-3	0-05 0-61	0 1 8	0 7 0 4 6 0						
	.•	128-3	1.08	1 13 7	7 11 0						
			2.13	3 10 7	16 3 0	+12 8 (					<b>.</b>
				Book L		_ <u>-</u>					
168	రాహిక స్వామి, శారాయ అస్వామి, హూరయ్య,	228-25	0.34	b 2 4	1 0 0.1	+020					. •
	ಕತ್ತಯ್ಯ, ಜಾರಿ ಸಾಂಕ್ಷ್ ಯ್ಯ.					<b></b> ,	•				

		ය ස හි		<b>ą</b> :	<u>≾</u> .,	<b>₩</b> %0.	శిస్తు	్ ^{కమ} ్ర ఆయ్య	మ ఈంπ సంగతి		<u>क्</u> र
<b>పట్కా</b>	ైనెంబరు, శల్హ <del>బా</del> రుగి <b>చేరు</b> .	స్తున్నే నెంబరు, సబు డివిజను.	ప <u>ర్తి</u> తం.	**************************************	# 10 % (San Oke of the of the oke of the oke of the oke of the oke of the oke of the oke of the oke of the oke of the oke of the oke of the oke of the oke of the oke of the oke of the oke of the oke of the oke of the oke of the oke of the oke of the oke of the oke of the oke of the oke of the oke of the oke of the oke of the oke of the oke of the oke of the oke of the oke of the oke of the oke of the oke of the oke of the oke of the oke of the oke of the oke of the oke of the oke of the oke of the oke of the oke of the oke of the oke of the oke of the oke of the oke of the oke of the oke of the oke of the oke of the oke of the oke of the oke of the oke of the oke of the oke of the oke of the oke of the oke of the oke of the oke of the oke of the oke of the oke of the oke of the oke of the oke of the oke of the oke of the oke of the oke of the oke of the oke of the oke of the oke of the oke of the oke of the oke of the oke of the oke of the oke of the oke of the oke of the oke of the oke of the oke of the oke of the oke of the oke of the oke of the oke of the oke of the oke of the oke of the oke of the oke of the oke of the oke of the oke of the oke of the oke of the oke of the oke of the oke of the oke of the oke of the oke of the oke of the oke of the oke of the oke of the oke of the oke of the oke of the oke of the oke of the oke of the oke of the oke of the oke of the oke of the oke of the oke of the oke of the oke of the oke of the oke of the oke of the oke of the oke of the oke of the oke of the oke of the oke of the oke of the oke of the oke of the oke of the oke of the oke of the oke of the oke of the oke of the oke of the oke of the oke of the oke of the oke of the oke of the oke of the oke of the oke of the oke of the oke of the oke of the oke of the oke of the oke of the oke of the oke of the oke of the oke of the oke of the oke of the oke of the oke of the oke of the oke of the oke of the oke of the oke of the oke of the oke of the oke of the oke of the oke of the oke of the oke of the oke of the oke	(4), (6) germe \$50.	2) Book & Solido.	# \$0≡0\$0.	(6) (ser ax 300100.	OSTANKA NOUNO.	Tecms & Folice.
	(1)	$\binom{2}{2}$	(3) 2.		(5)	(6) 2	డ్డి (7) రూ.	ස් (8) රූපි (8)	_		•
			ž	రూ.ఆ.పై. హమూలు శల్లం	<b>.</b> .	w- <b>,</b>	w-,	ω.,	రూ.	యా.	యా
169	<del>రోప</del> ూరి నారాయణస్వామి.	48-7 123-1 125-1 126-5 B 128-5 13	0·24 0·21 1·46 0·25 0·14 0·07	0 6 9 0 5 9 2 8 0 0 6 10 0 3 10 0 1 11	2 0 0 1 12 0 12 1 0 1 13 0 1 0 0 0 8 0						
			2.37	4 1 1	19 2 0	+16 1 0					
170	ోంపూరి రత్తయ్య.	49-8 67-5 B 125-3 A 126-1 B 127-2 4 128-4	0·26 0·14 0·10 0·31 0·11 0·57 1·32	නොවා නිළ o. 0 7 4 0 3 9 0 2 8 0 8 6 0 3 0 0 15 7 2 4 3	2 2 0 1 8 0 0 13 0 2 3 0 0 13 0 4 1 0 9 7 0						
		11	3.05	5 3 8	22 10 0	417 6 0					
			మా	———— మూలు శల్ల <b>ం.</b>							
171	ారేవూరి వెంక్ న్నై,నారాయణ స్వామి, వెంకటరత్న o (ాసూరయ్య కుమాగ్ల).	53-8 112-8 121-2 125-2 3 B 126-1 A 2 A 3 5 A 127-1 5 128-8 9 B 10	0.98 0.13 0.23 2.27 0.11 0.92 1.24 1.36 0.41 1.17 0.38 0.21 0.23 0.11	1 10 4 0 4 4 0 15 7 3 14 3 0 3 1 1 9 2 2 2 0 2 5 4 0 11 3 2 0 1 0 10 5 0 5 9 0 6 3 0 3 0 1 9 3	8 1 0 1 1 0 1 14 0 0 15 0 6 9 0 8 13 0 9 11 0 2 16 0 8 5 0 2 11 0 1 8 0 1 10 0 0 13 0 3 8 0						
			10-24	18 14 1	77 2 0	+58 4 0	808	0 8 87	63 13 0	66 7 0	77.0
172	ేహారి రతయ్య, ఫిల్ల య్య, సూర్యనారాయ ఇ ఘైనరు గార్డియస ఆన్మ రత్తయ్య.	121-3	చూ 0-40	- మూలు పల్లం. 1 1 0	3 5 0	0 \$ 8 +					-
	ലപ്പു రక్తయ్య.		మా	యాలు శల్లం.		_					
173	ార్-పూరి స్వామి, నారాయ ణమూర్తి, మేళం కూడ మ్మ, తూము మళంమ్మ.	12 <b>1</b> –11	1.95	6 2 0	16 1 0	+ 9 15 0					

II Q-PART IV-36

		సెంబరు, సబుడివిజను.		ą 	స్తు. 	(4), (b) serane dao.	శాస్త్రు క్రమ్మ కమ్మ స్వామ్స్లు ఆయ్యే సంగతిలా
		32	<u>ప</u> ర్తి	ลู้รู้รู้ใ	K K	<b>3</b>	
<u>ရာ</u>	ెనెంబరు, ప <del>ట్టాచా</del> రుని <b>పే</b> రు.	ર્જુ	ಕಂ.	يُ رُمْ	98 80 88 80	, xe	0   %
		ls. 30		రికార్డు ఆఫ్ లెట్స్స్ [శకారం శిస్తు	මේ රියා රෙන විය දේ ම් දියා රෙන් වියිදි අත්වා.	9	(4) (8) (8) (8) (8) (7) (8) (8) (8) (7) (8) (8) (9) (9) (9) (9) (9) (9) (9) (9) (9) (9
		AD.		ه . مرور	(9) (%) (%) (%)	4	South State of South State of South State of State of State of State of State of State of State of State of State of State of State of State of State of State of State of State of State of State of State of State of State of State of State of State of State of State of State of State of State of State of State of State of State of State of State of State of State of State of State of State of State of State of State of State of State of State of State of State of State of State of State of State of State of State of State of State of State of State of State of State of State of State of State of State of State of State of State of State of State of State of State of State of State of State of State of State of State of State of State of State of State of State of State of State of State of State of State of State of State of State of State of State of State of State of State of State of State of State of State of State of State of State of State of State of State of State of State of State of State of State of State of State of State of State of State of State of State of State of State of State of State of State of State of State of State of State of State of State of State of State of State of State of State of State of State of State of State of State of State of State of State of State of State of State of State of State of State of State of State of State of State of State of State of State of State of State of State of State of State of State of State of State of State of State of State of State of State of State of State of State of State of State of State of State of State of State of State of State of State of State of State of State of State of State of State of State of State of State of State of State of State of State of State of State of State of State of State of State of State of State of State of State of State of State of State of State of State of State of State of State of State of State of State of State of State of State of State of State of State of State of State of State of State of Sta
	(1)	(2)	(8)	(4)	(5)	(6)	(7) $(8)$ $(9)$ $(10)$ $(11)$
	<b>\</b>	( )	۵.	రూ.ఆ.పై.	రూ. ఆ. పై.		రూ. రూ. రూ. రూ. రూ.
				హామూలు శల్ల కూమూలు శల్ల	o		
174	ోతారి స్వామి.	126-1 C 2 B	0·34 0·19	0 9 4 0 5 2	2 7 0 1 6 0		
	-	128–9 A	0.11	0 3 0	0 13 0		
						0	
			0.64	1 1 6	4 10 0	<b>60</b>	
						+3	
			1	మామాలు శల్ల	o <b>.</b>		
						•	
175	လာဝင်္ကားမှ အဝန္ <b>မားနာ</b> မာ	<b>2</b> 03–7 A	0.38	1 3 11	3 10 0	8) 9	, ·
	జు ఖార్య భద్రయ్య.	-				7	
	•	•	•	మామూలు పల్ల	0.		
176	మల్లుల జురి స్వామి.	9–3 53–3	0·48 1·04	2 0 0 1 11 11	3 15 0 8 9 0		
	~	03-3	1.04			_	
			1.52	3 11 11	12 8 0	12 0	
					• •	+8	
		, ;	. —	-		<u>`</u>	
3 17 19		100.10		రామాలు కల్ల			
177	మల్లుల స్వామి.	120-12 128-6 12	0.56 0.22	1 8 10 0 6 0 0 2 2	4 10 0 1 9 0		
		12	80.0	0 2 2	0 9 0		
			0.86	2 1 0	6 12 0	11 0	
			• • • •	0		#	
						<del>_</del>	
			*	రు <b>మరాలు ప</b> ల్లు	o.	0	, ,
178	మాల్లుల కథక <b>ం జురిస్వామి.</b>	41-4	1.00	3 8 6	7 2 0	+39	
							·
179		195	0.40	కూమూలు కల్ల 1 5 11			
	మల్లుల గంగాలు.	20-3 9	1-03 0-26	2 15 8 0 12 10	3 5 0 8 8 0 2 2 0		
	•	15 20	0.02 0.04	0 0 11	0 3 0		
		95–7 112–4 <b>B</b>	0.81 0.31	4 8 1 0 11 2	7 11 0 2 9 0		
		113-9	0.32	0 11 6	2 10 0		
			3-19	11 4 1	27 5 0		
			<b>ለ.</b> ዕላ	ెమరక.			
		229—11	0.33	0 1 8	1 0 0	<del>-</del>	
			3-52	11 5 9	28 5 0		
		·.·	J. W.	0 8	20 V	+146 6	
		· ,				_ <del>-</del>	•

			D 1101 001			Commonmana
	ingoeke.		<del>۱</del> <u>ښ</u> .		व्यक्	ిస్తు క్రమ్మకి మముగా హెచ్చు ఆయ్యే సంగతిలో
భ <del>ట్టా</del> సెంబరు, భట్టాబారుని పేరు.	స్త <b>చిందరు,</b> స్ట్రా	కర్తి. కం.	8 - 5 6 6 5 6 6 6 6 6 6 6 6 6 6 6 6 6 6 6	Pococostos Liv.	(4), (b) remo Ho	TOCK NOUNCO.  TOCK NOUNCO.  TOCK NOUNCO.
	15.			,	€	
(1)	(2)	(3)	(4)	(5)	(6)	(7) (8) (9) (10) (11)
		۵. ه	ნ <b>⊷. ⊌</b> . <b>უ</b> . ბ		. თ-	రూ. రూ. రూ. రూ. రూ.
			ಕಾಂರಕ.			
180 మల్లుల గోగులుస్వామి, నర్స య్య, సామంత ఫ్రాడి	22 <b>9–1</b>	1.48	0 7 7	4 7 0		
వెంక టసుందర <del>రా</del> మ					0	
ాజు, సుబ్బారాజు, వాల *సూర్యనారాయణ రా జు ఘైనర్లు గార్డియ౯		1.48	0 7 7	4 7 0	+3 15	
బాల త్రిఫర నుండరమ్మ.		<del></del>				•
<b>-</b>		٠	మెరిక.		•	
181 <u>మల్లుల గం</u> గాలు గుబ్బల	229–16	0-40	0 2 1	1 3 0	-	
మారెమ్మ, మల్లుల రక్తమ్మ పైనరు గార్డియకొ గు బృల మారెమ్మ, మల్లుల న			·		+	
ర్నయ్య, స్వామి చిన్న వెంకన్న.		మా	మూలు కుల్లం.			
182 మల్లుల నర్స్ య్యా.	117-8	0.10	0 4 1	0 13 0		
	120-6 10	0·14 0·20 0·33	0 5 10 0 8 11 0 14 8	1 3 0 1 10 0 2 12 0		
					0	
		0.77	2 1 6	8 6 0	+	
			మెరక.			
183 ముదుసూరి వెంక్టటాజు, నర్స రాజు, రుద్రాజు, వెం	228-4	0.04	0 1 8	0 2 0		
કૄటాజు, రుద్రాజు,	•		<u></u>			•
వెంక్ట్రూజు మైనరు గార్జి						
య౯ శర్లి సూరయ్య.	· -		పెంరక.			
•			m03.		•	
184 మల్లుల చిక్టుయ్య, జిక్కెక్ల	229-20	0-05	0 0 3	0 2 0	69	
స్ట్రైయ్య్ వీరాస్వామి.					9	
_		<del></del>	<b>3</b> 00€.	<del></del>		•
				•	0	
185 మల్లుల చిక్టుయ్య.	<b>229</b> _18	0-27	0 1 4	<b>Q</b> 13 0		
					+	-
		మా	ணு ஆற்ற			
			<u>.</u>		•	
186 మల్లుల సూరయ్య ప్రానతు	1 <b>2</b> 8–7	0.62	1. 0 11	4 7 0	~	
గార్డియక్ తల్లి <b>కా</b> మా క		<del></del>			7	•
₫.	=		•	. = . =	*	

	Omnozimaci,						•	110
		<b>60</b> 8%.		8 <u>7</u>	స్తు.	ණි <b>න්</b> රං.	శిస్తు క్రమ్మక్రమ ఆయ్యే సం	ముగా హెచ్చు సగతిలా
		),s	ಕ <u>ು ಕ್</u> ಕಿ	<u>~~</u>	Y2	38		
కట్టా	ెనెంబరు, పట్టాచారుని చేరు.	30000, 16 6020.	తం.	तम् ४ स्ट विक्र	R DE CONORES A	(4), (b) texue \$\pi 0.	(8) (8) (9) (9) (9) (9) (8) (9) (9) (9) (9) (9) (9) (9) (9) (9) (9	ಕ್ಕಾಲಗಳ ಸಂ॥ರಂ. ಆಯಹ ಸ ಸಂ॥ರಂ.
		Ψ _C		رود وي	) Marie 1	4		is is
	(1)	(2)	(3)	(4)	<b>(</b> 5)	(6) (7	(8) (9)	(10) (11)
	• •	` ,	`ಎ.	హా. ఆ. పై.	യ∙. ఆ. ॠം		హ. రూ. రూ	
				ಮರಕ.				
						0		• •
187	మల్లుల సుబ్బఁయ్య మైక్రరు	229-9	1-16	0 0 10	0 8 0	-		
	πర్డియ్ స్వామి.			<del></del>		0+		
				పురక.				
						•		
188	మల్లుల వేములమ్మ, శెల్లులా	229-10	0.39	0 2 0	1 3 0	<b>H</b>		
	యిన, వెంకటస్వామి, తాతయ్య, జగ్గయ్య, పిల్లి			<del> </del>	•	<del>-</del>		
	ಶಿಲ್ಲಯ್ಯ <b>ತ</b> ಿಲ್ಲಾಗ್ ಯಾನ							,
	శర్పయ్య.							
				•ఈమాలు పల్లం				
189	మల్లుల రామస్వామి మైనరు	121–9 132–4 B	0·60 0·12	1 7 2 0 12 5	4 15 0 0 14 0			
	గార్డియ౯ <b>కల్లి</b> నర్స్ మృ.				<del></del>	-0		
			0.72	2 3 7	5 13 0	<b>6</b>		
			-	<del></del>		+3		
				ಹುರಕ.				
190	మల్లుల రామస్వామి మైనరు	229-14 17	0-23	0 1 2 0 0 6	0 11 0 0 5 0			
	గార్డియక్ తల్లి నర్సమ్మ,	17	0.10	0 0 6	0 5 0			
	<b>పెద్ద</b> ఫల్ల <b>య్య.</b>		0.33	0 1 8	1 0 0	14 0		
		·		0.0	<b></b>	<b>9</b>		
				<del></del>		<del></del>		
				పొరక.		•		
191	గౌల్ల భూదేవి.	228-11	0-21	0 7 4	0 10 0	<b>69</b>		
						<del>1</del>		
			Kor	ాయాలు చల్లం				
						•		
192	డంతుర్తి సౌక్షయ్య.	9-4	•	180	3 0 0	+1 8		•
						<del>-+</del>		
			భా	<del>యాలు</del> పల్లం	•			
103	రాంపల్లి రామయూర్తి.	9-8 A 11-4	0·14 0·11	0 12 8 0 7 1	1 3 0			
		7	0.25	1 0 2	0 15 0 2 1 0			
			0-50	2 3 11	4 3 0	18.		
			U-00	- 9 IY	± 3 U	7		

	<b>5</b> 28 28 28		* <u>*</u>	<u>v</u> .	क्ष <u>्र</u> ं है.	<b>8</b> 160		క్ మక్సు సంగక్	గా హెచ్చు తా	
పట్టా గెంబరు, పట్టాబాదని పేరు.	స్కేసాలుడు, సబ్దాబిజ్.	కు_ర్త శం.	OFF WEST BAY	a of Koan Oake a sea of Koan Oake a sea of Koan Oake a sea of Koan Oake a sea of Koan Oake a sea of Koan Oake a sea of Koan Oake a sea of Koan Oake a sea of Koan Oake a sea of Koan Oake a sea of Koan Oake a sea of Koan Oake a sea of Koan Oake a sea of Koan Oake a sea of Koan Oake a sea of Koan Oake a sea of Koan Oake a sea of Koan Oake a sea of Koan Oake a sea of Koan Oake a sea of Koan Oake a sea of Koan Oake a sea of Koan Oake a sea of Koan Oake a sea of Koan Oake a sea of Koan Oake a sea of Koan Oake a sea of Koan Oake a sea of Koan Oake a sea of Koan Oake a sea of Koan Oake a sea of Koan Oake a sea of Koan Oake a sea of Koan Oake a sea of Koan Oake a sea of Koan Oake a sea of Koan Oake a sea of Koan Oake a sea of Koan Oake a sea of Koan Oake a sea of Koan Oake a sea of Koan Oake a sea of Koan Oake a sea of Koan Oake a sea of Koan Oake a sea of Koan Oake a sea of Koan Oake a sea of Koan Oake a sea of Koan Oake a sea of Koan Oake a sea of Koan Oake a sea of Koan Oake a sea of Koan Oake a sea of Koan Oake a sea of Koan Oake a sea of Koan Oake a sea of Koan Oake a sea of Koan Oake a sea of Koan Oake a sea of Koan Oake a sea of Chan Oake a sea of Chan Oake a sea of Chan Oake a sea of Chan Oake a sea of Chan Oake a sea of Chan Oake a sea of Chan Oake a sea of Chan Oake a sea of Chan Oake a sea of Chan Oake a sea of Chan Oake a sea of Chan Oake a sea of Chan Oake a sea of Chan Oake a sea of Chan Oake a sea of Chan Oake a sea of Chan Oake a sea of Chan Oake a sea of Chan Oake a sea of Chan Oake a sea of Chan Oake a sea of Chan Oake a sea of Chan Oake a sea of Chan Oake a sea of Chan Oake a sea of Chan Oake a sea of Chan Oake a sea of Chan Oake a sea of Chan Oake a sea of Chan Oake a sea of Chan Oake a sea of Chan Oake a sea of Chan Oake a sea of Chan Oake a sea of Chan Oake a sea of Chan Oake a sea of Chan Oake a sea of Chan Oake a sea of Chan Oake a sea of Chan Oake a sea of Chan Oake a sea of Chan Oake a sea of Chan Oake a sea of Chan Oake a sea of Chan Oake a sea of Chan Oake a sea of Chan Oake a sea of Chan Oak	(4), (6) కలముల భీదం.	100 100 100 100 100 100 100 100 100 100	TOKE SOUGO.	Karks hollo.	おもと ない ない ない ない ない ない ない ない ない ない ない ない ない	
(1)	⁵ 2 (2)	(8)	(4)	(5)	(9)	(7)	(8)		[10] (11]	
• •	( )	۵.	రూ. ఆ. ై.	రూ. ఆ. పై		యా.	రూ.	٥٠.	. , . ,	,
		మా	•మూలు శల్లం	•						
¹⁹⁴ ారంపల్లి వెంకటాసుక్కారా యడు.	. 53-4 7	0·32 0·39	0 8 7 0 10 4	2 10 0 3 4 0						
		0.71	1 2 11	5 14 0	+4 11 (					
				<del></del>	<del>-</del>					
		మా	యాలు ప్లాం.	•						
					0					
195 రాయ్యపేలు సూర్యనారా	11–2	0-13	0 4 4	1 1 0	0 13					
యణమార్తి.		<del></del>			+					
			మూలు పల్లం.							
196 యామకాల మహలడ్డ్ మ్మ.	40-2 4 A 5 A 7 8 10 46-2 4	0-10 0-72 0-08 0-38 0-11 0-13 0-78 0-02	0 3 4 2 0 10 0 7 1 0 15 5 0 4 5 0 5 3 2 3 1 0 0 11	0 11 0 5 2 0 0 9 0 2 11 0 0 13 0 0 15 0 0 2 0						
					0					
		2.32	6 8 4	16 8 0	+10 0					
		<u></u>	——— యాలు పల్లం.	<del></del>						
					16					
197 పేరిచర్ల పెంక్కటాజు (సోమ రాజు కుమారుడు).	130-4	0-18	0 9 3	1 8 0	0+					
	•	మావ	చాలు కల్లం.							
300	49_2	0-30	i 1 10	2 2 0	0.0					
198 మంగళశర్లి సుందరమ్మ (భర్త ముఖక్షాణ్యం).	42-3	0.90	1 1 10		7					
(, ™ , C ⁴, 9,				<del></del>	<u> </u>					
199 మెలకరపు లట్టి నరశించ-0.	42-4	1·9I	హాలు శుల్ల <b>ు.</b> 7 1 8	13 10 0						
	9	0.29	7 1 8 1 3 3	13 10 0 2 1 0	·			•		
	•	6.6-			9					
		2-20	8 4 11	15 11 0	+					
~			· · · · · · · · · · · · · · · · · · ·		<del></del>		-		;	
	•	మాక	<del>డాలు</del> శుల్లం.		•					
200 భాగవతుల మార్యనారాయ	<b>51–3</b>	1.38	2 15 3	11 6 0	•					
ജ്ഞർ.					+					

	•	- - - - - -		శిస్తు.		্র ক		్కమముగా హెచ్చు మ్యే సంగతిలో
కట్ట	ా కొంబడు, భట్టాచారుని చేరు.	Total Bonds, Ast abuse (5)	<u>ಕೃ</u> ಕಂ.	TATO PEND.	By Conography	(4), (5) Kertwe gao.	Berger College	がっぱる からほう でもとがま がらほびの そのとなま がらほび
	(1)	∖2 (2)	(8)	(4) (	(5)	6)	(7) (8)	(9) (10) (11)
	(-)	(-)	۳.	రా.ఆ.పై.	ູ່ <del>ເພ</del> .ສ.		రూ. రూ.	రూ. రూ. <b>రూ</b> .
				కామాలు: భస్తంగా	•••			
				m		0		
201	మంగళంపల్లి చిన పీరారాఘ భులు.	54-2	0.13	0 7 5	1 1 0	01 0+		
			మా	యాలు శల్లం.		_		
202	సభామాహ్రాడి వెంకయ్య.	78-2	1-61	7 10 8	17 2 0 4 6 0			
	.,,,	79-12	0.41	2 6 0	4 6 0			
			2.02	10 0 8	21 8 0	+11 7 (		
				ఈ అు శల్లం.				•
203	విభాను <del>నగాడి తాశి విశ్వ</del> నా	78-3	0.52	978	5 8 0 1 11 0			
	<b>φο.</b>	<b>\$3-4</b>	0.16	0 15 3	1 11 0			
	•					12 0		
•			0.68	3 6 11	7 3 0	63		
						+		
	•		మా	యూలు శల్లం.				
						14 0		
204	సిఖాను పూడి 🐧 🗗 రామ	838 A	0.79	3 12 2	5 10 0			
	య్య.			<del></del>		<u></u> ‡		
				ಮೆಂಕ.				
						•		
205	్టీమాను ఆరవబ్లి ్టీనివాసా	139–117	0.11	Ø 5 10	0 δ 0,	1 0		
	ార్యులు ఆయ్యకార్లు.				<u> </u>	<u> </u>		
			మా	ഞ്ഞാ ഇറ്റം.				
206	ఆధిశారి వెంకటనుబ్బమ్మ	40-4 B 5 B	0·18 0·11	083	1 5 0 0 13 0			
	(భర్త బుల్లెయ్య్).	6	0.51 ————————————————————————————————————	2 4 8	3 10 0			
						0		
			0-80	3 6 7	5 12 0	10		
				·	<del></del>	+		
			మా	.ಮಾಲು ಕ್ಲ್ರಾಂ				
207	ಯಾದ್ಮಕ್ಷನಾದ ರಾಕ್ಷ.	160–6 A 161–5 A	0·22 0·50	0 9 11 1 6 5	1 13 0 4 2 0			
	~	162-7	0.19	0 14 1	1 9 0		_	
				<del></del>	<del></del>	0		
			0.91	2 14 5	7 8 0	10 +	  -  -	
	II Q-PART IV-S	77					-	

110	MOTATES DAND ACT COMMITTEE						[Uninchinada					
	చి కా కా కా కా కా కా కా కా కా కా కా కా కా		<del>ه</del> <u>م</u>		ही हि	4.		್ಯಾಕ್ಷಪ್ ಪ್ರಾಸ್ಥ — ∕	અπ•ૈક X <b>∂જ</b> નૈ	C. C.		
శట్టా 7ెంబరు, శట్టాచారుని చేరు.	స్త్రాలురు, శబ్దిజనం.	<u>కుర్తి</u> తం.	8 T. C. C. C. C. C. C. C. C. C. C. C. C. C.	eres Company and Second	(4), (5) feetore	Tour to Ho	चैठहरू १८०॥४०	Mor dis Nouto	TENKS NOIBO	South Folks		
(1)	( ₅ )	(8) 2.	(4) రూ.ఆ.పై.	⁽⁵ ) రూ.ఆ. <u>ె</u> ఓ.	هر. (و) 4	(7)	(8) 55	(9) &r.	(10) &.	(11) 65-		
²⁰⁸ യാമ്പ് ജാഴ് <i>യ്</i> ത്യം	160-6 B 6 C 161-5 B	0·11 0·11 0·74	యాలు కల్లం. 0 4 11 0 4 11 2 1 8	0 15 0 0 15 0 6 2 0								
		0-96	2 11 1	. 800	+5 5 0							
		మా	ామూలు పల్లం.		-							
209 మల్లులకనకం.	116	. 0-44	1 3 4	3 10 0	+ 22							
²¹⁰ తమ్మిసీడి ఫల్లయ్య, సూర్య నారాయణ.	9–8 B 52–7 67–4	0.52 0.68 1.14	మాలు కల్లం. 2 7 7 2 8 3 4 11 5	4 5 0 5 10 0 12 2 0								
		2.34	9 11 8	22 1 0	+12 6 0							
		మాబ	యాలు శుల్లం.									
211 నల్లమంట్టి నర్నమ్మ (భ ర పుల్ల య్య).	12-1	0.25	1 12 9	2 1 0	+0 4 0							
		మా	<del>మాలు</del> పల్లం.	<del>`</del>								
212 వంటిపల్లి శోవమ్మ.	12-2 21-3 27-2 54-4 A 7 9 54-11 63-13 69-5 71-3 4 72-7 153-2 8	0.26 0.54 0.22 0.24 0.37 0.25 0.20 0.30 0.72 1.00 0.30. 0.20 0.30.	1 13 11 1 9 1 0 12 3 0 12 8 0 15 6 0 11 4 0 8 5 0 14 0 2 6 10 3 5 11 1 0 2 0 10 10 2 6 8 1 0 0	2 2 0 4 7 0 1 13 0 2 0 0 3 1 0 2 1 0 1 10 0 7 2 0 3 3 0 1 7 0 6 2 0 2 12 0			•					
		5-67	18 15 7	18 9 0	+29 9 0	24 14 0	30 12 0	36 11 0	43 10 0	0 6 <del>8</del> 7		
213 జంటికల్లె సోమయ్య.	21-2 54-10 12 63-10 69-1 70-3 71-5 72-5 154-2	1.05 0.20 0.23 0.36 0.76 1.02 0.32 0.33 1.12	3 0 9 0 8 5 0 10 4 1 0 10 2 8 11 3 7 0 1 1 3 1 1 10 3 12 6	8 11 0 1 10 0 1 14 0 3 13 0 8 1 0 7 4 0 3 6 0 2 6 0 9 4 0		-						
		5-39	17 3 10	48 5 0	+29 1 0	23 1 0	28 14 0	94 11 0	40 8 0	46 5 0		

ક જે જે			8 <u>7</u> 6	<del>ং</del> স্থ্যু.			స్తు క్రమ్మకమముగా హెచ్చు ఆయ్యే సంగతితా				
ť	ట్టా వెంబరు, భట్టాడారుని చేరు.	ರ್ ಸೌರಾವರು, ಸಿಶ್ ದಿವಿಜನ್ಯ	ಕ <u>ೆ</u> ತ್ತಿ ಕಂ.	8 8 8 8 8 8 8 8 8 8 8 8 8 8 8 8 8 8 8	# 08 & m 8 m 8 m 8 m 8 m 8 m 8 m 8 m 8 m 8	(4), (ర్) కలముల భేదం.	Booked Kolloo	ত হৈছে প্ৰভাষ্টত	क्ष्याद्वस्य २०॥४०	s solito	021105 22 22 22 22 22 22 22 22 22 22 22 22 22
	(1)	12 (2)	(3)	. బ (4) రూ.ఆ.⊋.	(5)	(6) &.	。 (7) が。	ణ (8) రూ.	శ్ర (9) రూ.	k (10) రూ.	(11) &.
			మా	యాలు శల్ల <b>ం</b>							
214	వంటిపల్లి వెంక య్య.	54-1 4 B 55 55-3 63-1 7 68-3 69-6 70-2 71-2 72-6 129-5 132-1 153-3 162-3 163-1 6	1.60 0.48 0.92 0.48 0.34 0.76 1.06 0.26 0.64 0.84 0.53 0.23 1.10 0.27	5 2 3 1 9 4 2 10 3 1 2 4 0 15 11 0 6 7 0 9 2 2 8 11 3 9 2 0 14 0 1 0 2 2 1 1 2 12 11 1 7 11 0 11 7 3 7 3 0 15 5	13 3 0 3 15 0 7 9 0 3 7 0 3 10 0 2 3 0 8 1 0 7 9 0 2 12 0 2 2 0 4 6 0 1 14 0 9 1 0						
		e.	10.55	32 0 3	85 10 0	+53 10 0	. 0 11	0 9	6	14 0	<b>0</b> 01
		•				+	3	53	64	74	85 10
			మా	ഞ-കായ്ല്ലാ	•						
215	కంటికల్లి కొంకయ్య, శేవ య్య, సౌకుయ్య.	61-1 5 72-1 142-3 B	0·45 1·17 0·19 0·15 0·63	1 5 1 1 9 0 0 10 3 0 6 11 1 13 9	3 3 0 8 5 0 1 6 0 1 7 0 6 0 0					,	
		-,	2-59	5 13 0	20 5 0					<b></b>	
		13914	0.35	なる。 1 2 8	1 1 0						
		10012		1 2 6	1 1 0	•			• •		
		÷.	2.94	6 15 8	21 6 0	+14 6				-	
		•	<b>మా చ</b>	జాలు చల్లం	•						
316	జంటికట్లి వెంకయ్య, శేష	61-2 68-2	1·18 0·95	1 9 2 1 4 3	8 7 0 6 12 0						
	య్య్, సోమయ్య్, బొప్ప శ మంగమ్ష, లత్త్రయ్య్.			<del></del>		•	•		*. *	•	
	4 4		2·13	2 13 5	15 3 0	+12 6					
			— <u> </u>		. ———	<u> </u>					
211	నార్పిన నుబ్బయ్య.	13-7	0.55	మా <b>లు</b> శల్లం. 1 8 11	. 4 9 0						
		26-5 28-2 55-2 67-3 94-1 121-4 7 B 10 A 126-4 128-1 2	0·52 0·38 0·52 0·88 0·62 0·12 0·10 0·33 0·25 0·39 0·22	1 11 6 1 4 6 1 4 0 1 15 10 0 13 4 0 5 1 0 8 2 0 15 5 0 6 10 1 6 10 0 12 0	4 5 0 3 2 0 3 11 0 9 6 0 5 14 0 1 0 0 0 13 0 2 12 0 1 13 0 2 13 0 1 9 0						
	-	•.	<del></del>								

148	ESTATI	ES LAI	ND ACT 6	OMMITI	'KE		Chinch	rada ;
			<u>م</u> ســــــــــــــــــــــــــــــــــــ	<b></b>	<u>ह</u> ी द 0.		(కోమ్ కోముకుు ఆయ్యే సంగర్	
కట్టా సెంబరు, కట్టాచారుని చేరు.	హర్య కెంబరు, స్టూడిపిజిత	<u>క</u> 8. €0.	897% 65 76W)	a de Condeser de Condeser de Condeser de Condeser de Condeser de Condeser de Condeser de Condeser de Condeser de Condeser de Condeser de Condeser de Condeser de Condeser de Condeser de Condeser de Condeser de Condeser de Condeser de Condeser de Condeser de Condeser de Condeser de Condeser de Condeser de Condeser de Condeser de Condeser de Condeser de Condeser de Condeser de Condeser de Condeser de Condeser de Condeser de Condeser de Condeser de Condeser de Condeser de Condeser de Condeser de Condeser de Condeser de Condeser de Condeser de Condeser de Condeser de Condeser de Condeser de Condeser de Condeser de Condeser de Condeser de Condeser de Condeser de Condeser de Condeser de Condeser de Condeser de Condeser de Condeser de Condeser de Condeser de Condeser de Condeser de Condeser de Condeser de Condeser de Condeser de Condeser de Condeser de Condeser de Condeser de Condeser de Condeser de Condeser de Condeser de Condeser de Condeser de Condeser de Condeser de Condeser de Condeser de Condeser de Condeser de Condeser de Condeser de Condeser de Condeser de Condeser de Condeser de Condeser de Condeser de Condeser de Condeser de Condeser de Condeser de Condeser de Condeser de Condeser de Condeser de Condeser de Condeser de Condeser de Condeser de Condeser de Condeser de Condeser de Condeser de Condeser de Condeser de Condeser de Condeser de Condeser de Condeser de Condeser de Condeser de Condeser de Condeser de Condeser de Condeser de Condeser de Condeser de Condeser de Condeser de Condeser de Condeser de Condeser de Condeser de Condeser de Condeser de Condeser de Condeser de Condeser de Condeser de Condeser de Condeser de Condeser de Condeser de Condeser de Condeser de Condeser de Condeser de Condeser de Condeser de Condeser de Condeser de Condeser de Condeser de Condeser de Condeser de Condeser de Condeser de Condeser de Condeser de Condeser de Condeser de Condeser de Condeser de Condeser de Condeser de Condeser de Condeser de Condeser de Condeser de Condeser de Condeser de Condeser de Condeser de Condeser de C	(4), (5) Ferme \$50.	1000 South	चिक्रम २०॥६० विक्रम ४ १०॥६०	FEBRE FORDO
(1)	(2)	<b>(8)</b>	(4)	(5)	(6)			10) (11
` '	( )	<b>ا</b> .		రూ•ఆ.ై.	œ٠.			హ. రూ.
			ಮುರಕ.	_				
	93-4	0.50	** *	2 6 0				ţ
			<del></del> -			0	-	0
		<i>5</i> ·38	13 0 5	44 1 0+3	1. 1 0		25 6 31 9	37 13
				<del></del>	· · · · · · · · · · · · · · · · · · ·			
010	09 0		కూలు పల్లం.		a A	^		
218 యీద వెంకటస్వామి.	93–2	0.84	• •	8 0 0	<b>8</b> . 0	0		
		మా	మూలు శుల్లం.	,				
²¹⁹ బాక్సన వీరయ్య	14-5	1.65	4 0 2 0 2 8	18 10 0	)			
a), 2	6	0.07	0 2 8	0 9 0				
		1.72	4 2 10	14 3 0	+10 0 0			
					· —			
	000 01	0.94	<b>73</b> 58€.	1 1 0	. •			
220 జిళ్లల్ల సత్తెయ్య్, వీరాస్వా మి, యిందుకూరి వెంకట రామరాజు (జగ్గరాజు	229-21	0.36	0 111	1 1 0	+0 16			
కుమారుడు), ` వంటిపల్లి శేషయ్య.	•	— మ	ామూలు శల్లం					
221 బొన్న ల <b>మ్</b> యం. మాలుల	19–2	0.20	0 6 11	- 1 10 0				
²²¹ బొక్పన ల <u>మ్</u> ల్ల్య్య్, మల్లుల గంగాలు.					* "+			
909	20-2	م 0·29	ామూలు శల్లం 0 15 9		1			
²²² <del>భా</del> ప్పన ల <u>థ్</u> డ్ య్యా	20-2 6 21-1 22-2 23-4 27-3 8 52-2 54-8 61-4 7 63-2 4 8 112 69-8 71-6 72-2	0-85 0-51 0-90 0-30 2-09 0-80 0-18 0-18 0-40 0-09 0-08 0-16 1-12 0-52 1-53	2 0 6 1 9 5 2 12 6 1 0 11 7 5 4 2 12 6 0 5 8 0 9 6 1 2 1 0 4 2 0 1 3 0 6 5 0 1 8 1 3 8 0 3 5 3 1\$ 5 1 12 0	2 6 0 5 6 0 4 3 0 7 7 0 2 8 0 17 4 0 6 10 0 1 8 0 0 10 0 0 7 0 0 9 0 4 7 0 1 1 2 0 1 1 2 0 1 1 4 0				
		30	<b>.</b>	68.14	. 0	•	• •	• •
		10-58	88° 9° 7	89 10 0	+56 0	44 18	56 0 67 3	78 6 89 10
		<b>-</b>	<del> </del>	<del> </del>				<del></del>

·			* <u>*</u> *	· ·	শ্ৰীপ্ৰত,	<i>ৰ</i> সূত্ৰ		పుకుం సంగత	ಗೂ "ಮೇ ಕಿಲ್ಕಾ	
భట్టా సెంబరు, భట్టాచారు <b>ని పేరు.</b>	్ స్టర్గ్ సెంబరు, సబ్డోబిజిను.	<u>శర్తి</u> కం.	68 % 85 26W) [48 8 76 8 48.	P CONOGENTAL	(4) (5) కలముల భేదం.	BW & SOUTO	বতধ্বস্থ গৈতাাইত	BOTEN NOIDO	FEXX NOUTO	OSIIOS ROMAR (
(1)	(2)	(8)	(4)	(5)					10) (	11)
		ఎ.	రూ.ఆ.ై.	రూ.ఆ•ై.	రూ.	dir.	రూ.	రూ. ర	თ∙. ≀	హ.
600	- 90 F		మూలు భల్ల <b>ం.</b> 1 12 1	4 3 0						
²²³ ఖాక్షన మంగమ్మ (భ <u>్</u> రె	20-5 10 19 21 21-6 22-6 28-5 52-1 3 61-3 6 63-3 6 9 11 14 69-7 71-1 7	0.51 1.60 0.02 0.10 0.78 0.76 0.07 0.27 0.15 0.13 0.28 0.21 0.11 0.10 0.42 0.76 0.47 2.02	2 13 0 0 0 7 0 2 10 2 4 3 1 9 9 0 14 4 1 0 11 0 7 1 0 6 0 0 15 11 0 2 4 0 15 11 1 6 8 11 9 4 6 12 11 0 3 5 0 2 4	13 3 0 0 3 0 0 13 0 6 7 0 0 9 0 2 4 0 2 10 0 1 1 0 2 0 0 1 8 0 3 10 0 0 13 0 0 11 0 4 7 0 8 1 0 0 14 6 0 0 15 0 0 9 0						
		9.58	26 0 0	80 8 0						
			<u> ಮ</u> ರಕ.							
	139-9	0.07	0 3 9	0 3 0			<del></del>			
		9-65	26 3 9	80 11 0	64 7 0	37 2 0	48 0 0	68 14 0	69 12 0	80 11 08
		estre s	<del></del> మాలు పల్లం.							
224 కొడ్డా వెంకన్న	16-4	0.65	1 10 4	5 6 0	+3 12 0					
			<del></del>		_					—
225 ప్రీదర్లి నుబ్బడు .	228-18	0.13	कि <b>ट</b> हैं . 0 4 6	0 6 0	+010					
			<i>₹</i>							
²³⁶ పీదర్లి సుబ్బమ్మ .	228-19	0-19	0 6 7 .	0 9 0	+020	•				
			ఈాలు పల్లం.							
227 For watching .	. 19-6 . 20 LB	0.28	0 14 10	2 5 0 3 5 0						
	** 32–1 B	0-40	1 3 0	3 5 0						
	ŧ	0-68	2 1 10	5 10 0	# +					
n q-part iv-	-38									

100	MOIAI.	NO TAIL	WD ACT		LLD		Commenda
	80 80 80		<u>*</u> •	į.	<b>机</b> 高.		మ్మకమముగా హాయ్ప మ్యే సంగతిలా
కట్టా గె <b>ంబరు,</b> పట్టాచారునివేరు.	· see See we see see See (2)	చ <u>ర</u> ి. <b>క</b> ం.	8 T & C T & C T & C T & C T & C T & C T & C T & C T & C T & C T & C T & C T & C T & C T & C T & C T & C T & C T & C T & C T & C T & C T & C T & C T & C T & C T & C T & C T & C T & C T & C T & C T & C T & C T & C T & C T & C T & C T & C T & C T & C T & C T & C T & C T & C T & C T & C T & C T & C T & C T & C T & C T & C T & C T & C T & C T & C T & C T & C T & C T & C T & C T & C T & C T & C T & C T & C T & C T & C T & C T & C T & C T & C T & C T & C T & C T & C T & C T & C T & C T & C T & C T & C T & C T & C T & C T & C T & C T & C T & C T & C T & C T & C T & C T & C T & C T & C T & C T & C T & C T & C T & C T & C T & C T & C T & C T & C T & C T & C T & C T & C T & C T & C T & C T & C T & C T & C T & C T & C T & C T & C T & C T & C T & C T & C T & C T & C T & C T & C T & C T & C T & C T & C T & C T & C T & C T & C T & C T & C T & C T & C T & C T & C T & C T & C T & C T & C T & C T & C T & C T & C T & C T & C T & C T & C T & C T & C T & C T & C T & C T & C T & C T & C T & C T & C T & C T & C T & C T & C T & C T & C T & C T & C T & C T & C T & C T & C T & C T & C T & C T & C T & C T & C T & C T & C T & C T & C T & C T & C T & C T & C T & C T & C T & C T & C T & C T & C T & C T & C T & C T & C T & C T & C T & C T & C T & C T & C T & C T & C T & C T & C T & C T & C T & C T & C T & C T & C T & C T & C T & C T & C T & C T & C T & C T & C T & C T & C T & C T & C T & C T & C T & C T & C T & C T & C T & C T & C T & C T & C T & C T & C T & C T & C T & C T & C T & C T & C T & C T & C T & C T & C T & C T & C T & C T & C T & C T & C T & C T & C T & C T & C T & C T & C T & C T & C T & C T & C T & C T & C T & C T & C T & C T & C T & C T & C T & C T & C T & C T & C T & C T & C T & C T & C T & C T & C T & C T & C T & C T & C T & C T & C T & C T & C T & C T & C T & C T & C T & C T & C T & C T & C T & C T & C T & C T & C T & C T & C T & C T & C T & C T & C T & C T & C T & C T & C T & C T & C T & C T & C T & C T & C T & C T & C T & C T & C T & C T & C T & C T & C T & C T & C T & C T & C T & C T & C T & C T & C T & C T & C T & C T &	8 28 war daez Pa conosez z Par.	(4), (5) suscessor spictor	TONE TONE OF THE TONE OF THE TONE OF THE TONE OF THE TONE OF THE TONE OF THE TONE OF THE TONE OF THE TONE OF THE TONE OF THE TONE OF THE TONE OF THE TONE OF THE TONE OF THE TONE OF THE TONE OF THE TONE OF THE TONE OF THE TONE OF THE TONE OF THE TONE OF THE TONE OF THE TONE OF THE TONE OF THE TONE OF THE TONE OF THE TONE OF THE TONE OF THE TONE OF THE TONE OF THE TONE OF THE TONE OF THE TONE OF THE TONE OF THE TONE OF THE TONE OF THE TONE OF THE TONE OF THE TONE OF THE TONE OF THE TONE OF THE TONE OF THE TONE OF THE TONE OF THE TONE OF THE TONE OF THE TONE OF THE TONE OF THE TONE OF THE TONE OF THE TONE OF THE TONE OF THE TONE OF THE TONE OF THE TONE OF THE TONE OF THE TONE OF THE TONE OF THE TONE OF THE TONE OF THE TONE OF THE TONE OF THE TONE OF THE TONE OF THE TONE OF THE TONE OF THE TONE OF THE TONE OF THE TONE OF THE TONE OF THE TONE OF THE TONE OF THE TONE OF THE TONE OF THE TONE OF THE TONE OF THE TONE OF THE TONE OF THE TONE OF THE TONE OF THE TONE OF THE TONE OF THE TONE OF THE TONE OF THE TONE OF THE TONE OF THE TONE OF THE TONE OF THE TONE OF THE TONE OF THE TONE OF THE TONE OF THE TONE OF THE TONE OF THE TONE OF THE TONE OF THE TONE OF THE TONE OF THE TONE OF THE TONE OF THE TONE OF THE TONE OF THE TONE OF THE TONE OF THE TONE OF THE TONE OF THE TONE OF THE TONE OF THE TONE OF THE TONE OF THE TONE OF THE TONE OF THE TONE OF THE TONE OF THE TONE OF THE TONE OF THE TONE OF THE TONE OF THE TONE OF THE TONE OF THE TONE OF THE TONE OF THE TONE OF THE TONE OF THE TONE OF THE TONE OF THE TONE OF THE TONE OF THE TONE OF THE TONE OF THE TONE OF THE TONE OF THE TONE OF THE TONE OF THE TONE OF THE TONE OF THE TONE OF THE TONE OF THE TONE OF THE TONE OF THE TONE OF THE TONE OF THE TONE OF THE TONE OF THE TONE OF THE TONE OF THE TONE OF THE TONE OF THE TONE OF THE TONE OF THE TONE OF THE TONE OF THE TONE OF THE TONE OF THE TONE OF THE TONE OF THE TONE OF THE TONE OF THE TONE OF THE TONE OF THE TONE OF THE TONE OF THE TONE OF THE TONE OF THE TONE OF THE TONE OF THE TONE OF THE TONE OF THE TONE OF THE TONE OF THE T	MAN KOIIBO
(1)	(2)	(8) 2	(1) రూ.ఆ.పై.	(5) &.e.z.	(6)	(7) (8) 5 5 5 6 6	(9) (10) (11)
228 ఆద్దేపల్లి మాసరయ్య	23–5 77–2 C	0·34 0·24	మాలు ఖల్లం. 1 3 1 0 13 5	2 13 0 2 9 0			
		0.58	2 0 6	5 6 0	+3 5 0		
		<del></del>					
²²⁹ ఆ దేవల్లి చిట్టి మాసరయ్య.	23-6 27-7 9 28-7 A	0·23 0·36 0·17	మూ <b>లు</b> బ్ల <b>ు.</b> 1 8 9 0 7 3 0 11 3 0 9 2	3 10 0 1 14 0 3 0 0 1 6 0			
	77-2 A 83-5 6 111-11	0·19 0·15 0·12 0·50	0 10 1 0 14 3 0 5 2 1 11 11	2 0 0 1 10 0 1 4 0 4 2 0			
		2·16	6 13 10	18 14 0	+12 0		
230 ఆడ్డేపల్లి మహాలమ్ఞ్రీ	28-3	<b>ઇ√</b> 0-60	<del>డూలు పల్లం.</del> 2 0 5	4 15 0	16 0		
					+		
		మా	మూలు కల్లం.				
231 ఆర్టేపల్లి గంగయ్య	77–2 B	0-13	0 7 3	160	+0 15 0		
²³² ఆర్టేకల్లి మంగయ్యా, మాస రయ్యం	28-7 B	మావ 0-72	డాలు కల్లం. 26 6 10	5 15 0	0 80		
			ಹುರಕ.		+		
²³³ చెట్లజాలున నర్నయ్య, మ ల్లుల నర్నయ్య, స్వామి, శుబ్బల మారెమ్మ, శర్లీ	229–2	1 · 42	0 7 3	4 4 0	.3 13 0		
ఖల్లయ్య, మల్లుల రత్త మృ పైబనరు గార్డియ్జా	ಆಕ್ಕ ಸುಬ್ಬೀ	—— బ <b>హౌర</b> మ్హ			- +		
²³⁴ గృరపు ప్రాస్వామి, గంగ	_		యాలు శల్గు.		_		
യ്യ്യ, 308യ്യു.	28 6	0-42	1 9 3	3 7 0	14 0		
	_		<u> </u>	<del></del>	+		
235 204 4-244 4-4	228 12	0-10	್ಮಾರ್ಕ. 0 3 5	0 5 0	•		
²³⁵ దండు మారెయ్య, పీరాస్వా మి, తాతయ్య.		- 44	- <b>- v</b>		Ø1 ©		
	-				+		

	CHINCHINGUA ]	2/11/2/1102	W	<b>-</b>			
		ge ag		a: 	మ్ల.	ණු <b>න</b> 0.	శిస్తు క్రమ్మ కమముగా హెచ్చు ఆయ్యే సంగతిశా
కట్టా	గౌంబరు, చ <del>ట్టాబ</del> ారుని చేర	్ స్ ^{ర్} సెంబరు, సబుడిపాజను.	క <u>ర్తి</u> తం.	کہ طاقبی الام	ह चंड क्ष्य के हर है । १९ १९ १९ १९ १९ १९ १९ १९ १९ १९ १९ १९ १९	(4), (5) కలముల భేదం.	Solitos Solitos Solitos Solitos
·		is Ross Rise		6 T & US	2 2 2 2 2 2 2 2 2 2 2 2 2 2 2 2 2 2 2		TOTAL YOURO
	(1)	(2)	(3)	(4)	(5)	(6)	(7) (8) (9) (10) (11)
			۵.	యా.ఆ. <u>ె</u> .	హా,ఆ.ై.	యా.	రూ. రూ. రూ. రూ.
				_{మూ} లు శల్లం.			
236	గుబ్బల మారెమ్త, మల్ల రత్తమ్మ ఘైనరు గా యజ్ మారెమ్త.		1·67 0·74 0·04	5 10 0 1 6 3 0 1 7	13 12 0 6 2 0 0 5 0		
•			2.45	7 1 10	20 3 0	+ 13 1	
			·		<del></del>		
	_	115 4 A		మూాలు శుల్లం. 0 5 0		•	
23 7	ెక్జా ఖం⊼ారు .	112-4 A	0.14	0 0 0	1 3 0	14	
						0+	
	-		<del></del>	<del></del>	<del></del>		
				పొరక.		_	
238	ోకతానారాయణడు .	229–12	0.28	0 1 5	0 13 0	12 0	
						+ 0 1	
				<b>ကောင်း</b> ရောင်			
239	ేకతా పెంకోట్య .	·· 121-1 8	0·22 0·20	0 9 11 0 10 7	1 13 0		
						•	
		•	0-42	1 4 6	3 7 0	63	
					···-		
			<b>మా</b> :	మూలు పల్లం.			
240	మామిళ్లపల్లి రావుకృష్ణయ	s. ²⁸⁻⁹	0•40	1 0 1	3 5 0	0	
		·				63 73	
					<del></del>	+	
				<i>™</i> 08.			
241	ఖుడుల గొయ్యిది .	228-13	0-10	0 3 5	0 5 0	0	
	•					61	
				***************************************		_+	
			మా	యాలు పల్లం.			
242	శేయ భరళు రామభ్యాను .	•• 29–1 104–2	1-30 0-89	0 6 3 1 11 5	10 12 0 7 6 0		
	-	1066 A 6 C	0·57 0 <b>·51</b>	1 10 3 1 7 6	4 11 0 4 3 0		
				<del></del>	<del></del>	•	
		4	3-27	5 3 5	27 0 U	+ 21 13 0	

	_					and Note a straining Trans
	ಸ್ಕ್ ಸಾಂಬರ್ಯ, ಸಬು ಡಿರಿತನ್ನು		<b>₹</b> ½.		o O	ిస్తు క్రమ్మమ్మనా హెత ఆయ్య సంగతిలా
	<b>8</b>			<del>"</del>	(9(4), (6) serve vac.	
కట్టా సెంబరు, కట్టాబారుని చేరు.	સુ	<u> క క్</u> తి తం.	887% ಆಸ್ಟ್ ಪ್ರಾಪ್ಸ್ಟ್ ಪ್ರತ್ಯಾತ್ರ 84%. 88 ಪ್ರಕ್ಷೆ ಒಪ್ 88೮%	25 conostable 150 150 150 150 150 150 150 150 150 150	3 e 5x	55 B
	) (3 O E)		8 1 2 2 2 2 2 2 2 2 2 2 2 2 2 2 2 2 2 2	Š cr	9(4), (5) \$ ord	(8) (9) (10) (11 (10) (11 (10) (11 (10) (11 (10) (11 (10) (11 (10) (11 (10) (11 (10) (11 (10) (11 (10) (11 (10) (11 (10) (11 (10) (11 (10) (11 (10) (11 (10) (11 (10) (11 (10) (11 (10) (11 (10) (11 (10) (11 (10) (11 (10) (11 (10) (11 (10) (11 (10) (11 (10) (11 (10) (11 (10) (11 (10) (11 (10) (11 (10) (11 (10) (11 (10) (11 (10) (11 (10) (11 (10) (11 (10) (11 (10) (11 (10) (11 (10) (11 (10) (11 (10) (11 (10) (11 (10) (11 (10) (11 (10) (11 (10) (11 (10) (11 (10) (11 (10) (11 (10) (11 (10) (11 (10) (11 (10) (11 (10) (11 (10) (11 (10) (11 (10) (11 (10) (11 (10) (11 (10) (11 (10) (11 (10) (11 (10) (11 (10) (11 (10) (11 (10) (11 (10) (11 (10) (11 (10) (11 (10) (11 (10) (11 (10) (11 (10) (11 (10) (11 (10) (11 (10) (11 (10) (11) (11
	چې د		20 kg 20 kg	\$ . \$ .	t), (	A A A A A A A A
(1)	$\binom{2}{2}$	(8)	(4) kg	(5)	(6) (7	
• •	• /	٠ <b>১</b> .				
		<b>మా</b> స	ண் <b>ஸ</b> எஜ <b>்</b> .			
243 పొంతగాని నందిగాడు	32-1 A	0.30	0 14 4	2 8 0		
					+1 10	
			<del></del>		+	
244	32–3		•మహాలు పల్లం. 1 1 ర	0.15 0	_	
244 పొంతగాని నాగమ్మ (భర్త నందిగాడు).	32-3	0.48	1 1 5	3 15 0		
,					+8 14	
			మెరక.			
²⁴⁵ పొంతగాని ల <u>త్</u> త్తయ్య	229-5	0.09	0 0 5	0 4 0	•	
٠ .					•	
				·	+	
			మొదక.			
246 పొంతగాని వెంక్రయ్య	229-6	0-12	0 0 7	0 6 0		
					÷ 0+	
					<del></del>	
247 జాని మన్మణకి	228-15	0.15	ేమరికి. 0 5 3	0 7 0	,	
²⁴⁷ నల్లి మహల <u>మ్త్రి</u>	2ap-10	0.10			a	
					<del>0</del>	
			Thouse.			
²⁴⁸ నల్లి రామానుజయ్య	236-12	0.23	0 7 10	0 11 0	•	
					es •	
	•				+	
			ామూలు పల్లం.			
249 ಹಿಂಗ ಸಂಕಯ್ಯ	40-3 9	0·11 0·44	0 3 8 1 1 10	0 13 0 3 2 0 1 1 0		
•	11	0.15	0 6 1	1 1 0	<u> </u>	
		0.70	1 11 7	5 0 0		
					+	
			ామూలు పల్లం.			
250 చిలుశారి పుల్లయ్య	40-1	0.09	0 4 1	0 10 (	<b>)</b>	
, ; <b>, , , , , , , , , , , , , , , , , ,</b>	40-1 42-2 5 C	0·39 1·05	1 2 11 3 5 8	2 13 C 7 8 C	j' - <del></del>	
	•				<b>\$</b>	
		1.53	4 12 8	10 15 0	•	
					<u>+</u>	

11 Q-PART IV-99

	<b>5</b> 5 æ35.	`	۹ <u>خ</u>	y.	ċ	87		మ్మక్యముగా హెచ్చే మ్య సంగతి•••
<b>కట్_{లు} సెంబరు, పటా</b> చారుని వేరు.	స్తో సెంబరు, సబుడివిజను.	<u> ప</u> ర్తిల్లం.	8 T & C & Dewy   ST T & T & T & T & T & T & T & T & T &	F DE CAN DE BE DE SE DE SE DE SE DE SE DE SE DE SE DE SE DE SE DE SE DE SE DE SE DE SE DE SE DE SE DE SE DE SE DE SE DE SE DE SE DE SE DE SE DE SE DE SE DE SE DE SE DE SE DE SE DE SE DE SE DE SE DE SE DE SE DE SE DE SE DE SE DE SE DE SE DE SE DE SE DE SE DE SE DE SE DE SE DE SE DE SE DE SE DE SE DE SE DE SE DE SE DE SE DE SE DE SE DE SE DE SE DE SE DE SE DE SE DE SE DE SE DE SE DE SE DE SE DE SE DE SE DE SE DE SE DE SE DE SE DE SE DE SE DE SE DE SE DE SE DE SE DE SE DE SE DE SE DE SE DE SE DE SE DE SE DE SE DE SE DE SE DE SE DE SE DE SE DE SE DE SE DE SE DE SE DE SE DE SE DE SE DE SE DE SE DE SE DE SE DE SE DE SE DE SE DE SE DE SE DE SE DE SE DE SE DE SE DE SE DE SE DE SE DE SE DE SE DE SE DE SE DE SE DE SE DE SE DE SE DE SE DE SE DE SE DE SE DE SE DE SE DE SE DE SE DE SE DE SE DE SE DE SE DE SE DE SE DE SE DE SE DE SE DE SE DE SE DE SE DE SE DE SE DE SE DE SE DE SE DE SE DE SE DE SE DE SE DE SE DE SE DE SE DE SE DE SE DE SE DE SE DE SE DE SE DE SE DE SE DE SE DE SE DE SE DE SE DE SE DE SE DE SE DE SE DE SE DE SE DE SE DE SE DE SE DE SE DE SE DE SE DE SE DE SE DE SE DE SE DE SE DE SE DE SE DE SE DE SE DE SE DE SE DE SE DE SE DE SE DE SE DE SE DE SE DE SE DE SE DE SE DE SE DE SE DE SE DE SE DE SE DE SE DE SE DE SE DE SE DE SE DE SE DE SE DE SE DE SE DE SE DE SE DE SE DE SE DE SE DE SE DE SE DE SE DE SE DE SE DE SE DE SE DE SE DE SE DE SE DE SE DE SE DE SE DE SE DE SE DE SE DE SE DE SE DE SE DE SE DE SE DE SE DE SE DE SE DE SE DE SE DE SE DE SE DE SE DE SE DE SE DE SE DE SE DE SE DE SE DE SE DE SE DE SE DE SE DE SE DE SE DE SE DE SE DE SE DE SE DE SE DE SE DE SE DE SE DE SE DE SE DE SE DE SE DE SE DE SE DE SE DE SE DE SE DE SE DE SE DE SE DE SE DE SE DE SE DE SE DE SE DE SE DE SE DE SE DE SE DE SE DE SE DE SE DE SE DE SE DE SE DE SE DE SE DE SE DE SE DE SE DE SE DE SE DE SE DE SE DE SE DE SE DE SE DE SE DE SE DE SE DE SE DE SE DE SE DE SE DE SE DE SE DE SE DE SE DE SE DE SE DE SE DE SE DE SE DE SE DE SE DE SE DE SE DE SE DE SE DE SE DE SE DE SE DE SE DE SE DE SE DE SE DE SE DE SE DE SE DE SE DE SE DE SE DE SE DE	4, D. Korwo Aao.	ముదటి సంజరం.	වරයින න්රා!ර ර	<b>松では</b> な どの!!なら. おものなな だの!!なら.
(1)	(2)	(3)	(4)	(5)	<b>(6)</b> )	(7)	(8)	(9) $(10)$ $(11)$
		۵.	దా.ఆ.పై.	.భూ.ఆ. పై.	<b>ரு.</b>	యా.	రూ.	రూ. రూ. ఈ.
		మా	-ಹೂ-ಲು ಕಲ್ಲರ	).				
శాౖటు నర్నయ్య కుమారు డు చిన వెంకయ్య.	156-2 B 2 F 4 162-4 163-2	0·76 0·44 0·24 0·25 0·42	2 3 1 1 4 4 0 11 0 0 12 2 1 5 2	6 4 0. 3 10 0 2 0 0 2 1 0 3 7 0		••		
		2.11	6 3 9	17 6 0	+41 12 0			
		హా	ామాలు కల్ల	0.				
శాయు పెద వెంకయ్య	156–2 D 157–1 160–2	0·03 0·24 0·20	0 1 5 0 15 9 0 9 11	0 4 0 2 0 0 1 10 0				
·		0.47	1 11 1	3 14 0	0 8 8 +	•		
			ಾಂರಕ್ಕ	<del></del>				
	09 19	0-0#	<b>₩</b>	0 5 0	•			
258 మూసీ నారాయుడు	93–18	0.07	· · · · · · · · · · · · · · · · · · ·	0 3 0	<b>19</b> 0 +			
		16-						
254 క్నాటు ఆదెమ్మ	156–2 A 2 C	0·16 0·02	ి 7 5 0 0 11	1 5 0 0 3 0				
	e e .				•			
		0.18	0 8 4	1 8 0	+1 0			
•		ಮ	•మూలు పల్లం	).				
255 తిరుమాని ఆప్పన్న	40-13 41-7	0-20 0-39	0 7 1 0 13 9	1 7 0 2 13 0	•			
		0-59	1 4 10	4 4 0	+ 2 15			
	Section 1		ాయాలు పల్ల			•		
منت مدرا في داند معامدرونيسي فاف	40 P							
356 కొడవటి వెంకమ్హ (భర్త నర్స య్యా).	42-6 7 8 45-1	0·16 0·24 0·19 0·18	0 8 2 0 12 3 0 9 8 0 9 2	1 2 0 1 11 0 1 6 0 1 5 0	<del></del>			
	ŧ	0.77	2 7 3	5 8 0	+8 1 0	_		

(11 (2)

						•
	ź		<del>• بن</del> .			శాస్త్రు క్రమ్మకమమనా హా
	<b># 5</b> 5 <b>30000, 4000000</b>				÷	అయ్యే సంగతిలా⁴
سائد براند الاستان الاستان الاستان الاستان الاستان الاستان الاستان الاستان الاستان الاستان الاستان الاستان ال	7,5 3		6° 3. "	)r	4, 5 Fotovo \$40.	
శట్టా కెంబరు, శట్టా తారుని చేరు.	ર્ક	<u> ప ని</u> తం.	STORY OF THE STORY OF THE STORY OF THE STORY OF THE STORY OF THE STORY OF THE STORY OF THE STORY OF THE STORY OF THE STORY OF THE STORY OF THE STORY OF THE STORY OF THE STORY OF THE STORY OF THE STORY OF THE STORY OF THE STORY OF THE STORY OF THE STORY OF THE STORY OF THE STORY OF THE STORY OF THE STORY OF THE STORY OF THE STORY OF THE STORY OF THE STORY OF THE STORY OF THE STORY OF THE STORY OF THE STORY OF THE STORY OF THE STORY OF THE STORY OF THE STORY OF THE STORY OF THE STORY OF THE STORY OF THE STORY OF THE STORY OF THE STORY OF THE STORY OF THE STORY OF THE STORY OF THE STORY OF THE STORY OF THE STORY OF THE STORY OF THE STORY OF THE STORY OF THE STORY OF THE STORY OF THE STORY OF THE STORY OF THE STORY OF THE STORY OF THE STORY OF THE STORY OF THE STORY OF THE STORY OF THE STORY OF THE STORY OF THE STORY OF THE STORY OF THE STORY OF THE STORY OF THE STORY OF THE STORY OF THE STORY OF THE STORY OF THE STORY OF THE STORY OF THE STORY OF THE STORY OF THE STORY OF THE STORY OF THE STORY OF THE STORY OF THE STORY OF THE STORY OF THE STORY OF THE STORY OF THE STORY OF THE STORY OF THE STORY OF THE STORY OF THE STORY OF THE STORY OF THE STORY OF THE STORY OF THE STORY OF THE STORY OF THE STORY OF THE STORY OF THE STORY OF THE STORY OF THE STORY OF THE STORY OF THE STORY OF THE STORY OF THE STORY OF THE STORY OF THE STORY OF THE STORY OF THE STORY OF THE STORY OF THE STORY OF THE STORY OF THE STORY OF THE STORY OF THE STORY OF THE STORY OF THE STORY OF THE STORY OF THE STORY OF THE STORY OF THE STORY OF THE STORY OF THE STORY OF THE STORY OF THE STORY OF THE STORY OF THE STORY OF THE STORY OF THE STORY OF THE STORY OF THE STORY OF THE STORY OF THE STORY OF THE STORY OF THE STORY OF THE STORY OF THE STORY OF THE STORY OF THE STORY OF THE STORY OF THE STORY OF THE STORY OF THE STORY OF THE STORY OF THE STORY OF THE STORY OF THE STORY OF THE STORY OF THE STORY OF THE STORY OF THE STORY OF THE STORY OF THE STORY OF THE STORY OF THE STORY OF THE STORY OF THE STORY OF THE STORY OF THE STORY OF THE STORY OF THE STORY	PS ON OSEB PS	2	TOTAL FORES.  TOTAL FORES.  TOTAL FORES.
	ğ	- <del>-</del>		8	9	TORK KOIKO.  TOKK KOIKO.
	اري مع		33.4	3 55 15	9	28 M 28 M 28
/45	<b>1</b> 0		(c) yes	! }		
(1)	(2)	(3)	(4)	(5)		(7) (8) (9) (10)
•		ఎ.	దూ.ఆ.ై.	రూ.ఆ.ై.	<del>ننن</del>	రూ. <b>రూ. రూ. రూ.</b>
0.5 ·			<del>ామాలు</del> శల్లం.			
²⁵⁷ కడియం కెంకయ్య	45-2	1.39	2 15 9	9 15 0	9	
					6 15	
					+	
		మ	ాయాలు కల్లం.			
²⁵⁸ ఇక్క <b>ెక్టి బుల్స్పామ్</b>	46-3	0.66	2 1 0	4 11 0	•	
					9	
					+	
					<u> </u>	
		మా	•మూలు సల్ల <b>ం.</b>			
²⁵⁹ <b>కైం</b> గాపుల ప్రాస్త్వాం	51-4	0-18	0 7 10	1 8 0	0	
-					•	
					+	
			•జూలు శల్లం.			
260 జాళ్ళారి మార్యనారాయ	53-1 2	0·28 0·24	0 7 6 0 6 5	2 5 0 2 0 0		
നടക്ക <u>ു</u> .					•	
		0.52	0 13 11	4 5 0	-	
					+	
		<del></del>	<u>-</u>		_	
		మా	ணு வற்று.			
261 తాళ్లు కి వెంకటనారాయ	52-4	0.34	1 7 0	2 13 0	•	
ε.					<b>9</b>	
					+	
			చూలు శల్లం.			
262 කු කු සී එන කරනුණා	154-6	0.09	0 5 0	0 12 0	•	
²⁶² ಾವ್ಸ್ಟ್ ವಿನ ವಾಕಯ್ಯ	•				<b>*</b> -	
•					+	
		<del></del>				
		మా	యాలు శల్లం.			
²⁶³ కెచ్చెట్టి మహ-లడ్డీ	154-5	0.09	0 5 0	0 12 0	•	
ଲଖ୍ୟ ^{. କଷ}					~	
					+	•
	•		demande de		_	
			ணு <b>ல</b> ஏஜ்.	0 0 0	•	
264 3 3 8 agrow, 8 4 cmg	10 <del>41</del>	0.07	0 4 0	0 9 0	9	
మైనరు గార్డియ౯ <b>రల్లి</b> ముక్తమ					•	
ము <u>ల</u> ్త ప్ర			<del></del>		<del>+</del>	

	6 8 9		* <u>*</u> *		శిస్త్రు క్రమ్మకమముగా హాచ్చు ఆయ్యే సంగతిలో
శట్టా సెంబరు, శట్బాచారుని పేరు.	సోర్వ కెంబరు, సబుడివిజక్	<b>ప</b> ్రితం.	विष्या स्ट स्ट विकार्	a comosanda agomosanda agomosanda agomosanda agomosanda agomosanda agomosanda agomosanda agomosanda agomosanda agomosanda agomosanda agomosanda agomosanda agomosanda agomosanda agomosanda agomosanda agomosanda agomosanda agomosanda agomosanda agomosanda agomosanda agomosanda agomosanda agomosanda agomosanda agomosanda agomosanda agomosanda agomosanda agomosanda agomosanda agomosanda agomosanda agomosanda agomosanda agomosanda agomosanda agomosanda agomosanda agomosanda agomosanda agomosanda agomosanda agomosanda agomosanda agomosanda agomosanda agomosanda agomosanda agomosanda agomosanda agomosanda agomosanda agomosanda agomosanda agomosanda agomosanda agomosanda agomosanda agomosanda agomosanda agomosanda agomosanda agomosanda agomosanda agomosanda agomosanda agomosanda agomosanda agomosanda agomosanda agomosanda agomosanda agomosanda agomosanda agomosanda agomosanda agomosanda agomosanda agomosanda agomosanda agomosanda agomosanda agomosanda agomosanda agomosanda agomosanda agomosanda agomosanda agomosanda agomosanda agomosanda agomosanda agomosanda agomosanda agomosanda agomosanda agomosanda agomosanda agomosanda agomosanda agomosanda agomosanda agomosanda agomosanda agomosanda agomosanda agomosanda agomosanda agomosanda agomosanda agomosanda agomosanda agomosanda agomosanda agomosanda agomosanda agomosanda agomosanda agomosanda agomosanda agomosanda agomosanda agomosanda agomosanda agomosanda agomosanda agomosanda agomosanda agomosanda agomosanda agomosanda agomosanda agomosanda agomosanda agomosanda agomosanda agomosanda agomosanda agomosanda agomosanda agomosanda agomosanda agomosanda agomosanda agomosanda agomosanda agomosanda agomosanda agomosanda agomosanda agomosanda agomosanda agomosanda agomosanda agomosanda agomosanda agomosanda agomosanda agomosanda agomosanda agomosanda agomosanda agomosanda agomosanda agomosanda agomosanda agomosanda agomosanda agomosanda agomosanda agomosanda agomosanda agomosanda agomosanda agomosanda agomosanda agomosanda agomosanda agomosanda agomosanda agomosanda agomosanda	TOTAL KONTO.  TOTAL KONTO.  THENKE KONTO.
(1)	(2)	(3)	(4)	(5) (6)	(7) $(8)$ $(9)$ $(10)$ $(11)$
		ఎ.	రూ.ఆ.పై.	రూ.ఆ.పై. రూ	
			₹ ಕಾರಕ.		
²⁶⁵ ోకతా మారెయ్య, వెంకయ్య, తాతయ్య, గవరయ్య.	229–8	0-15	0 0 9	0 7 0 9 9 +	
		 **	 గామాలు పల్లం	•	<b></b>
²⁶⁶ <b>ಪರಿಕ</b> ಟ್ಟಿ ಸುಬ್ಬಯ್ಯ, ಆಡ	67-1	0.52	1 3 9	5 8 0	
ಲ ಬಿ. ಮೄ.	72-4	0.29	0 15 8		_
		0.81	2 3 5	790.	
		0.91	2 3 5	10	
				+	_
267 TATAS MIRK	69-4	0·57	ామూలు పట్లం. 1 14 8	610 °	
267 ಸರಿಕಟ್ಟ್ ಅದ್ದಪ್ತ್ನ	7 -	<u>-</u>		61	
				+	•
		——— మ	ామాలు కల్లం		<u></u>
268 ವರಿಸಿಟ್ಟ್ ಕುಬ್ಬಯ್ಯ	69-3 129-1	0.58	1 15 3	630	
<b>©</b> 8 9	129-1	1·72 0·19	5 4 10 9 6 6	12 4 0 1 6 0	
	•	<del></del>		•	-
		2.49	7 10 . 7	19 13 0 %	
	4			+12	_
			చుందక.		
269 3 3 8 4 mm on, 8 7 6 cms				.0	
మైనరు గార్డియను త <b>్లి</b> మ <u>ుత్</u> తమ్మ, బురి నెంక	2307	0.31	0 10 6	0 15 0	
య్యా, మహలట్షి.				+	_
<b>U</b>		మ	ామూలు భల్లం.		
. ســــــــــــــــــــــــــــــــــــ	119 +	0-16	0 5 8	1 5 9 🛱	
²⁷⁰ శ్రయ్యూరు నుబ్బయ్య	113-3	0-10	0 0 6	1 5 0 2 +	
					-
			పొరక.	•	
⁹⁷¹ బూసీ కామానుజయ్య	228-14	0.08	0 2 9	0 4 0	
<b>U</b>				<b>⊕</b> +	
			-మూలు శల్లం.		•
²⁷³ ພາກ ວັນ ກາບາດໝໍຄ່າ	95-6	0.16	0 14 2	1 8 0	
			Book.		
	236-13	0-12	0 4 1	0 6 0	
	7*			•	
		0-28	1 2 3	1 14 0	
				+	_

	•	* ************************************	•	4	٠ <u>٠</u> ٠.	ô	శాస్త్రు క్రమ్మక్రమముగా హెడ్పు ఆయ్యే సంగరిశాశ
<b>క</b> ట్టా	నెంబరు, కట్టా <del>చారు</del> ని వేరు.	స్త్రిలలకు, సబుదివజ్. -	కర్తి కం.	K es Jews. Kerto filis	ර වර රාක-පිනිතුර කිරි රාක-පිනිතුර කිරි රාක-ජනවර කිරි ඇති.	5 secone \$50.	TOTES YOURO.  TOTES YOURO.  TOTES YOURO.
•				<del> </del>	)00 	4,	
	<b>(1)</b> ,, .	<b>(2)</b>	(8)	(4)	(5)	<b>(6)</b>	(7) (8) (9) (10) (11)
,	•		٠.	రూ.ఆ. పై		రూ.	<b>రూ.</b> దూ. రూ. రూ. రూ.
273	9 ==	1:80 5	- 0·23	ామరాలు భ			
213	బూసీ పెద ఆస్పలు, చిన ఆప్పలు, మహంకాళీ భ	1 <del>6</del> 2–5 163–3	0.42	0 11 1	7 114 0 2 3 7 0		
	ర్త వేన్నడు.		<b>0-65</b>	2 0 !	9 5 5 0	+ 8 +	
		•		"సురక.			··
274	ేవిరిచ్ద మారాజు, రుడ్డ					0	
	ాజు చిన నరిశింహ	228-3	0.16	0 6 2	7 0 8 0	-	
	ਰ•#•					+	
			మ	ామూలు ప	90.		•
			7		w	•	
275	ಬ್ ಸಿ ತಿಂಕಯ್ಯ	955	0-16	0 14	2 1 8 0	0 10	
	v					+	
			మా	యాలు భ			1
276	ముండేపులంక మారిగాడు,	ı			ا	0	
	ರ್ಷದ ರಾಜ್ ಶ್ವಾವಿಜಯ	202–2	0.18	••	1 11 0	11	
	వెంకటనరిశింహ రాజు.				_	+	
		٤		ామూలు ప్ర	9 O.		•
					···	•	
277	బూసి పుల్లయ్య	156-3	0.26	0 12	0 2 2 0	**	
	- " • • • • • • • • • • • • • • • • • •	•	· · · · · ·		:	+	
		•		ಹುರಕ.			•
278	ఖూసి నర్సిగామ	139-22	0.10	0 5	4 0 5 0		
_ • ·-	22 10 po 3 x 20		<del></del>	ಮರ್ತ.	<del></del>		
279	andready and dis-	139-21	0.06	0 3	2 0 3 0		,
	పార్సి నర్సి			ామాలు ప్ర			
280			. •	- w - w . w	,	•	
200	ಸಂಖಾರಿ ಸುಬ್ಬಯ್ಯ, ಅಲ್ಲಾರಿ	106-6 B	0.24	0 11	1 200	10	
	တားေ ခ်၀န္ မယ္နာ့		٠		,	+	
	నారాయణ రాజు.	_					•
		- "		ands.			
						•	13 C
281	శరాల నర్సు, కేతా మంగ	<b>2</b> 29–7	0.18	0 0 1	1 0 9 0	<b></b>	
	మ్ఞ, శేతా గుబ్బలమ్మ.			+ . - <del></del>		+	•

п **Q---Р**АВТ IV---40

•							
1 8 8 61 42		<b>ৰ</b> ক্ষ্য,		ಭೆಪಂ.		olgansmu. pilokga. pilokga. pilokga. pilokga. pilokga. pilokga. pilokga. pilokga. pilokga. pilokga. pilokga. pilokga. pilokga.	
కేట్లా సౌంజరు, పట్టాబారుని చేరు. 2 2 2 2 2 2 2 2 2	<u>క</u> ్షి <del>కం</del> .	STOR OF BURN	PK Owo struk s	(4), (b) Ferme \$50.	100 100 100 100 100 100 100 100 100 100	SOURCE SOURCE	e was sold
(1) (2)	(8)	****(4) ****(	5)	( <del>6</del> )	<b>(7)</b> (8)	(9) (10	(11)
(,	۵.		હુ. <b>છ.</b> ા		రూ. రూ.	రూ, రూ	. రూ.
	<b>4</b> 5	ామూలు చల్లం.					
283 రాజ్కాల నర్నయ్య్ 113-6	0-08 0-12	0 2 11 0 4 3	0 11 0 1 0				
	Ó-20	072	1 11 0	. 4			
	<b>4 2</b> 5			7			
		ామాలు పల్లం.			-		
	•			0			
283 కొళ్ళాల వెంకయ్య, సుబ్బ ₁₁₃ –8 య్య, గెద్దాడ మరియ	0.35	0 12 7	2 14 0				
మ్మ, యీరి వనుమలమ్మ.				+	<del>-</del>		
•		<b>ಾ</b> ರಕ.			-		
				0			
284 <b>ರ್ಶ್ಲಾಶ್ಮಶಕ್</b> ರ 236-8	0.34	0 11 8	100	+			
•	<del>-</del>	<del></del>	<del> </del>	. —	_		
	<b>a</b>	ాాయాలు పల్లం.		_			
285 - ಎಂಕ ನಲ್ಲಿ ಆ ಪಯ್ಯ 144-8	0.35	0 15 2	2 14 (	2 (			
				7			
		ా <del>డిం</del> లు ప <b>్ర</b> రి:			_		
286 చింతశల్లి మహ <b>ాడ్లు</b> 114— <b>ప్ర</b> 10	0·32 0·11	0 13 10 0 4 10	2 10 0 0 15 0	3	<b></b>		
	0'43	128	3 0 (	+22			
				. <del>.</del>			
		<b>2005</b>		0			
187 చింకప్లు మారయ్య, చెంక 230-2	0.28	0 1 5	0 13				
യും, ಕౌಕಯ್ಯ.		<del></del>	·	1	<del></del>		
	4	ాయాలు ఖర్హరి.					
		<b>.</b>		, œ			
288 కమ్మిసిడి ఫక్యం రీ2-రీ	0.63	<b>½</b> 10 T	5 3	- v +			
		పురిక.		- <del></del>			
²⁸⁹ నోగూరి స్రైమ్త్ర, మురాల ^{229–} 21	<b>0</b> ⋅18	<b>6 0 11</b>	0 9	or 0			
థీమయ్య, ఆర్థయ్య, స <b>హ</b>				우			
ోదభుడు మైనర్లు గార్డి యాసు తండి మంచాల వెంకడు.					· <del>-</del>		

			శిన	ن _و .		<u>ه</u> و.	<del>৽</del> ঌ	. (కచ అయ	్క <b>మ</b> ర స్ట్రాస్ట్రం	ώπ <u>ਜ</u> ⟨θσ⊶	ca)
భట్టా సెంబరు, భట్టాబారుని చేరు.	ಸರ್ವೆ ಸರಾಯ, ಸರ್ವ-ದಿಐಷಕ	చగ్రైతం.	రికార్డు ఆస్త్ <u>గ్రామ్</u> బ్రాకారం శిస్తు.	# 75 than 8 ke x		(4), (5) కలామల బేదం.	Took Kollo	তিয়ে ১ ১০ এই ০	STATES NOW NO	SPENX NONSO	Compa youdo
(1)	( ² )	(3)	<b>(4)</b>	(5)		(6)	(7)	(8)	(a)	(10)	(11)
( )			ઇન <b>.હ.</b> .ું	దా.ఆ.	3.	( )	రూ.	రూ.	రూ.	ر- ا خص	(⁻-, రూ
•			ాయాలు భ్య		<del></del>						
			,	•		0					
290 ్ శీ మరిడి మహాలత్త్రమ్త	68–1	1-27	••	9	1	0 -					
						. <del>-</del>	_				•
			<b>₹</b> 00€.								
						0					
291 ေကြာညည္ခ်ခ ကားသူသည့္ $\dots$	229-4	0-18	0 0	11 0	9	0 \$					
						- <del>°</del>	-				
			നമ്മാല മു			_					:
²⁹² ముదుసూరి చ <b>్</b> ద <del>హ</del> జు,	88 <b>–8</b>	0.12	0 4	1 0	14	0 0					Š.
ర్మద <b>ారాజు, చిన నర</b> శింహ రాజు.						+0 10					
			ామూలు భ				•				
²⁹³ సిఖామావూడి గౌరీశల	83–3 8 B	0-25 1-55	1 7 1	0 2	11	0					
	8 B	1.55	7 6	1 11	1 (	<u> </u>	-				
		1.00	0 10 1		10	, <del>4</del> 1					
		1.80	8 13 1	1 13	12	4 1					
				<u> </u>		- +	-				
294 పాలమూరి చెంకటస్వామి	153-6 161-1	0·16	നക്കയായ് 60	0 1	5						
<b>2</b> -22 - 22 - 2	161–1 202 <del>–4</del>	0·45 0·07	1 10	4 3 0	11 11	0 0					
				<del></del>		<del></del>	-				
		0-68	2 0	4 5	11						
						- <del>*</del> -	_				
		మ	ామాలు భ	ಶ್ವಂ.			_				
						O 0					
3 ⁹⁵ - ಪೆಲ್ಲ್ರಜ್ ಯಿನ ಪಾಂತಿತ್ತು	116-4 B	0.36	0 10 1	0 8	0	. 94					
•		<del></del> ,	-	<del></del>		_ +_	-				
998 =	116-4 A		ాయాలు భర్గ 0 7 1	•	2	0					
²⁹⁶ వెల్లు <b>లో</b> యిన వెంకటస్వా మి, తాతయ్య.	5	0.57	••	4	11	<u> </u>					
,y						•					
		0.83	0 7 1	0 6	13	•					
		,	<del></del>	<del></del>		- <del>+</del>	-				
907			మొర్క .			0					
297 యాండ్ర వీరాస్వామి, మా కర్యు, చిన సుబ్బారా	236-22	0-50	1 1	1. F	8						
యుడు, పెద సుక్కారా						- - +					
యుడు, ఆసెకెట్టి కెంక		<del></del>	<del></del>				-				
మ్మ.					٠						

	886		శిన్ను.		명 왕 0	<del>ৰ</del> ক্	_	్కమం స్థానం: ^	ಸು ಸ್_ಾ ≾ರಿಲ್ಡ್	ాచ్చ
కట్టా నెంబరు, కట్టా చారుని పేరు.	సర్వేంబరు, సబ్దివిజ్	ಪ <u>ರ</u> ್ಕಿಕ <b>ಂ.</b>	STE STONE	PSONOSEE SN.	(4), (5) ಕಲಮುಲ ಪೆದಂ.	Box & Follo	केट्ट्रब २०॥४०	Karks Follso	क्रक्टार्स्ट स्वार्ठ	HOWER KOIIKO
(1)	(2)	(8)	(4)	(5)	(6)	(7)	(8)	(9)	(10)	(11)
•	` '	`ລ.	<b>గా.ఆ.</b> ై.	రూ.ఆ.ై			యా	రూ.	రూ.	কৈ.
		మా	•ఈ అంటే			•				
298 యాండ్ర ప్రాస్వామ్	117-1	0-48	1 1 4	3 15	+2 14 0					
		మా	చూలు పల్లం.							
²⁹⁹ యాండ్ పెద <b>్సుక్బా</b> రా యుడు.	117–3 11	0·44 0·22	I 0 3 0 8 1	3 10 1 13	0	_				
Camboos		0-66	1 8 4	5 7	+3 15 0					
			 ಮರಕ.			-				
300 జంటికర్లి నెంకయ్య, శేష య్య, సోమయ్య, విక <b>్రి</b> దుర్గడు, రుడ్రాజు, గోపాల రాజు.	139–10	0.48	1 9 6	1 7	0 %	-				
		.e_								
³⁰¹ యాండ్ర చిన నుక్కారా యాడు.	120-2 9 203-4	0·13 0·21 0·32	-మూాలు కల్లం. 0 6 5 0 10 1 1 7 11	1 1 1 12	0 0	_				
		0.66	2 8 5	5 14	0 9 + 0 0 0 0					
•		<del></del>	-మూలు శల్లం.		<del>-</del>	-				
303 యాండ్ర మార్య్య	120-8 129-6 203-3	0·31 0·79 0·30	0 14 11 2 8 9 1 6 6	2 9 5 10 2 14	0 0 0					
		1.40	4 14 2	11 1	<u> </u>	-				
•	2031	0.06	ెమ్రక. 0 2 0	0 5	0					
		1.46	5 0 2	11 6	0 9 9+	_				
		<del></del>	ಮೆರಕ್ಕ			_				
303 బీరాల రావయ్య, నరశిం ఈయి.	197–12	<b>0-20</b>	0 10 10	0 10	0 1 0+					

	hoef.		<b>₹</b> ≦.		శిస్తు క్రమ్మకమముగా హెడ్ప ఆడ్యే సంగతిలో
శ్రీలా సౌంఖరు, శర్హా చారుని పేరు.	Tong, halaber.	<u>క్షక</u> ిం.	ST'S SET DEMY	St Conosinda Fig. S seeme pao.	(7) (8) (9) (10) (11) (8) (9) (10) (11) (11)
(1)	\\\\\\\\\\\\\\\\\\\\\\\\\\\\\\\\\\\\\\	(8)	(4)	(5) (6)	(7) (8) (9) (10) (11)
	(~)	۵.	రా. <b>ఆ.</b> <u>పై</u> .	రా∘ఆ.పై. రూ	
			ామూలు కథ్లం.		
304 కథారి నారాయణప్పామి.	119 <u>-4</u> 132 <u>-</u> 3	0·59 0·24	4 1 1 1 1 9 0	4 14 0 1 11 0	
		0.83	5 10 1	6 9 0 +0	15 0
		&:	ామాలు కల్లం.		<del></del>
3 ⁰⁵ ಕಠಾರಿ ಸಂಸಮ್ತ್ರ (ಭ <b>್ರಿ ಆ</b> ಪ	121-7 A	0·08 0·28	066	0 11 0 2 5 0	
cts).	121-7 A 10 B 203-12 204-3	0·32 0·20	0 13 1 0 14 10 0 8 11	3 1 0 1 14 0	
					<del></del>
		0.88	2 11 4	7 15 0 +5	4 0
³⁰⁶ წლმ <b>ჯი</b> ჯ <b>ლ</b> ა	119–5	0.44	•మహాలు మల్లం. 3:0 5	3 10 0	
ar a yourna	203–11 204–2 C 6 C	0·06 0·17 0·33	0 2 9 0 7 10 0 14 9	0 9 0 1 10 0	
	8 F 205—1 B	0·14 0·26	6 6 3 6 13 2	3 2 0 1 5 0 2 8 0	
		_			<del></del>
	•	1.40	5 13 2	12 12 0 +6	16 0
		 మా	ామూలు కల్లం.		<del></del>
307 కలారి నాగభూషణం	120-1 203-8	0·25 0·36	1 13 5 1 10 11	2 1 10 3 7 9	
	204-2 A 6 B 6 D	0·19 0·18 0·15	9 8 P	2 1 0 3 7 0 1 13 0 1 11 0 1 7 0	
	205-4 A	0.36	0 6 8 1 2 3	3 7 0	<del> •</del>
		1-49	8 2 1	13 14 0 +7	12 0
			ామాలు పల్లరు		
⁸⁰⁸ ఘంగళంపల్లి గున్నమ్మ	120–3	0-10	0 3 9	<b>0</b> 13 <b>0</b> +0	9 0
			హామాలు శలం.		<del></del>
109 ಕರಿಗಿ <del>ತಿ ಕ</del> ್ಕಾಕನ್ನು	121–5	0.28	1 0 3	2 5 0 +1	5 O
2 0010 0000			<del>- '</del>		

- 1986 - 1986		శిస్త్వ. ^	ह्य हे छे		మ్మక్రమముగా హెట్పే మ్యే సంగతిలో.
కట్టా సెంబరు, శుట్టాచారుని చేరు. మీ మీ మీ మీ మీ మీ మీ మీ మీ మీ మీ మీ మీ	ಪ <u>ಶ್</u> ತ <b>ಕಂ</b> .	FT & CF TON TAN.  # 75 K WAT BANK	ి. (ర్) కలముల జేదం.	केट के स्टाइट. अन्य स्टाइट.	松下 花 が 1180. マービング だっぱん だっぱん だっぱん だっぱん だっぱん
(1) (2)	(8) ఎ.	(4) (5)	5) (6) .ఆ.పై.	ر7) (8) کت. کت.	(9) (10) (11) or. or. or.
810 కమ్మిసీడి ఆడెమ్మ 142-2 7	0·66 0·52	2 10 9 6 1 14 5 4	4 0 15 0.	<del></del>	. •
311 మల్లుల చిన కొంశ్ర్మ ¹²⁹ -3	1·18 	4 9 2 11 మూలు కల్లం. 2 9 2 5	3 · 0 +6 10	· 0	
	0-90	2 9 2 6	7 0 +3 14	-0	
	 మా	<del>యాలు</del> పల్లం.	<del></del>	<del></del>	·
312 మల్లుల పెద ఫుల్లయ్య 132-4 A	0-10	0.10 5 0	11 0 +0/1	Q	
	—_	<del>యాలు</del> కల్లం.	<del></del>	<del></del>	
313 ಇಲ್ಲಣ್ಯಾಯನ ಕನಕಷ್ಟು 118-2	0.36	0 13 0 3	0 0 +2 3	0	
· · · · · · · · · · · · · · · · · · ·		—————————————————————————————————————			
314 చెల్లుజులో మున నుబ్బమ్మ, చిం ఈ కల్లి ఆడెయ్య, కేతా 230-3 వెంకయ్య.		0 3 9 2	4 0 +2 0	0	
,	 మా	మాలు కల్లం.	;		
$315$ వీరవల్లి నారాయుడు పైనరు $^{132-2}$ 72	<b>0·3</b> 8	0 13 0 2 1			
<b>4</b>				<del></del>	
316 వ్రవల్లి నారాయుడు మైన <b>రు</b> గార్జియ్డ్ స <u>త్తెమ</u> ు, యి <b>ం</b> 236–6 చుకూరి జగ్గ రాజు, మల్లు ల కామాడ్స్, పెశ్చెట్టి			6 0 +0 6	0	
<b>సూ</b> రమ్మ.					
•	ಶ್ಯು.	మూలు శల్లం.	• .		
317 భర్లాగ్ల మహండ్రీ 132-6	0.54	1 7 9 3 1	4 0 +2 6	<b>(</b> i	
		<u></u> మెరక.	<del></del>	_	
318 జిగ్గౌర్ల నర్నమ్త, బరాసీ భూ 236-19 దేవి.	0-17	0 8 4 0	8 0		
II Q-PART IV-41		•			

162	ESTA	TES LA	ND ACT C	OMMIT	TEE		[Ohinel
			శిన్ <u>తు</u> .		記 호 0		ర్మకాముగా కె ప్రాక్టర్లు
<u> పట్టా సెంబరు, పట్టాచారుని చేరు.</u>	The Canada Lange (3)	<u>కర్తి</u> కం.	8 8 8 8 8 8 8 8 8 8 8 8 8 8 8 8 8 8 8	Pgcwosenda #ixis.	(4), (5) కలాముల బేదం.	Toka Kolico.	ESTANT SOUTO.
(1)	(2)	(8) 2.	(4) రూ.ఆ. <u>ె</u> .	( ⁵ ) రూ. ఆ. <u>ఇ</u> .	<b>(6)</b>	(7) (8) 55. 55.	رة (9) (10) ض. ض.
		<b>3</b> 5	ామాలు పల్ల0	'•			
319 మాసాల వెంకటస్వామి	135-2 204-2 B 6 A 6 E	0.53 0.16 0.20 0.36	0 7 5 0 8 11 1 0 2	3 12 0 1 8 0 1 14 0 8 7 0			
	·	1-25	2 0 6	10 9 0	+ 8 8	0	
	· .	<del></del>	మరక.		<u></u>	<del></del>	
³²⁰ మాసాల వెంకయ్య, గ <b>ణిం</b> ద్రుడు, ఐత్తుల శర్సమృ _త .	230-6	0.43	0 2 3	1 5 0	+18	o 	
			ామూలు శల్లం.				
321 కొండేటి చెంకడు	137–2 6	0.38 0.03	0 0 10	2 11 0 0 8 0		_	
		0-41	0 0 10	2 14 0	+ 2 13	0	
			హరక•				
322 మార్గన కృష్ణస్వామి	139–5	0.11	0 5 10	0 5 0	+01	0	
			<u>ಹಾರಕ.</u>				
323 విజ్రీ బంగారయ్య	. 139-0	0.12	0 6 4 2008.			<del></del>	
^{\$24} రుదారాజు గురాజు, మా సాలగజేందుడు, చౌల్లు	230-4	0.10	0 0 6	0 5 0	+0 4	o 	
జాయ్ని సుబ్బడు.			ಾದಕ್ಕ				
గూటం స్వామ	235-9	0.05	0 1 8	0 2 0			
			పొరక.				
326 - చాహక రామస్వామి	236–10	0.11	0 3 9	0 5 0-	+0 1	0	
			<b>₹</b>			<del></del>	
327 జూనీ గరుడాచల బాసు, జూనీ భాస్కర రాత్ర మైనరు గార్డియ౯్ గరు	236-11 14		0 5 5 0 2 0	0 8 0		_	
హైదల భామ.		0.22	0 7 5	0 11 0 -	-0 4	0	

•Chinchinada }	LANDHOL	DERS'	STATEM	ENTS—I	PART.	IV				163
			<b>8</b> غي	۵ <b>۰</b>	<b>潮</b> 怒o.	कर _्				
<b>కట్టా సెంబరు, కట్టాబారుని</b> కేం	్ సోర్ట్ సెంబరు, సబ్-డిఐజిక్	<u>పర్</u> శితం.	కిక్డార్లు ఆఫ్ సైట్స్స్. (జికౌరం శిస్త్యం.	第 回等	(4), (5) Komu \$50.	Burkes Holido.	ত্তি ক্ষুত্র সূত্র সূত্র	ক্ষাধ্র ২০॥৪০.	శాలుగవ సం॥రం.	Comas Follo
(1)	(2)	(3)	(4)	(5)	<b>(</b> 6)	(7)	(8)	(9)	(10)	(11)
		۵.	రూ.ఆ.ై.	రూ.ఆ.పై.		రూ.	రూ.	రూ.	రూ.	రూ•
			ಾಶಿ≎ಕ.							
⁻³³⁸ నల్ల పేరాస్వామి, భీమర గంటా భూరెమ్డ, మే నర్నయ్య, బూసి నా	යික් ^{236—15}	0.29	0 9 10	0 14 (	+04	. 0				
యాండు గంటా :	రుహ-			<del>, · </del>						
లక్ష్మీ, గంటా వెంకర	∞ <b>ુ.</b>		ాఘురక.							
.839 G.D.M సూ _{ర్రా} లు 7 జరు.	‰ ನೆ 236–17	0.03	0 1 2	0 1	0					
			ಮರಕ.						. •	
. 330 బొబ్బల రాహమ్హ	236–18	0.08	0 3 2	0 4 (	)+0 1	. 0				
			———— హ <del>మా</del> లు శల్ల							
331 <b>శా</b> టు చిన వెంకయ్య, వెంకయ్య, ఆవెమ్మ.	つよ 156-2	0.12	0 5 6		0 + 0 10	) ()				
•										
			ಾಂಕಕ.							
^{:332} యాండ్ర వీరాస్వామి, రెయ్య్, చిన మూ యుడు, పెద సుఖా యుడు.	ე ^{უი} 229 <u>–</u> 3	0.27	0 1 4	0 13	0 + 0 12	2 0				
		•	ఆర్మి ప్రాక్టు.							
రైతి మొరక		86-15		275 2						
ైతి మామూలు ఇ	కల్లం,	051-37	1,419 10 (	4,857 14	- -					
<u> ကြားသာ သား ခ</u> ြ	_ი.	647-52	1,598 9 7	5,133 0	0 + 0 12	8 0				

The average rental that is payable until the coming into force of the recent settlement of rents is Rs. 2-8-0 per acre. Out of a total extent of jirayati land in the village nearly 570 acres is mamul wet. Rent is being paid in cash. There is no evidence on record showing when exactly rents were first settled or fixed in Chinchinada. Rents must have been fixed originally immediately after the estate was granted to the original proprietors in or about the year 1837. Ever since that date the existing rates have been in force. The estate has been subject to litigation of one kind or other since 1897 when the Government tried to fix up the extent of land which the proprietors were entitled to be declared as mamul wet. That litigation was firstly between the Government and the proprietors for fixing the exact extent of mamul wet land and next among the proprietors of the estate for partition. As between the proprietors and the tenants there was litigation for some time in or about 1887-88 regarding the nature of tenure whether the tenure was only consolidated rents or no irrespective of the exact area of each holding. At that time the proprietors were then referred to the civil courts for a final decision on that issue. The proprietors, however, did not at that time seek relief in civil courts. Subsequently since 1929 litigation between the proprietors and the tenants has been going on the same issue with the result that in certain suits it was held that system of tenure was not of consolidated rents while in certain others it was held to be one of consolidated rents.

The estate was recently surveyed and the rents also were settled at the instance of the proprietors. The final publication of the record of the settlement of rents took place on 22nd November 1937. A true copy of the record or register of the settlement of rents as published on 22nd November 1937 is herewith submitted for perusal and return.

- 2. No customary levies or cesses except cesses under the Local Boards Act, Madras, are being collected by the proprietors.
- 3. There are no tanks in the village which are being now utilized as water sources in Chinchinada. No portion of the tanks has been assigned for cultivation.
- 4. In 1908 about acres 12.50 of lanka land was leased out to one Mallipudi Thattayya for making the land cultivable. But it has never been brought under cultivation nor is it cultivable. This is now the subject-matter of litigation between the proprietors and the tenant and his heirs and alienees from him.
  - 5. A copy of the amarakam register is submitted herewith for perusal and return.
- 6. The total demand can be seen from the amarakam register and almost all the amount due is being collected.
- 7. Information regarding the sub-tenants is not available. If permission is given it will be collected from the Sub-Registrar's office, Narsapur. On the average it may be said that the tenants in Chinchinada realize Rs. 40 to Rs. 50 per acre net from the sub-lessees.
- 8. There are eleven villages included in the Yelamanchali Estate granted to the original proprietors in 1837. In no other village are the rentals so low as in Chinchinada even after the final settlement of rents as finally published on 22nd November 1937.
  - 9. There is no forest or reserve area in Chinchinada.
- 10. The extent of the private land is about acres 183.88 consisting of acres 8.89 inam land and the rest lanks land which is being formed gradually by the silting of the bed of the Godavari river.
- 11. Survey has been made twice—once in or about 1895 for water rate purposes by Government and for the second time between 1929 and 1934 at the instance of the proprietors.

No copy of the sanad is available with the proprietors now. The present porprietors purchased the estate from the original proprietors in the year 1885 by private sale.

Englosure. పడమన గోదావరి జిల్లా, నర్సాపురం తాలూశాం సౌ 49 రు చించినాడ గామ తాలూకు 1346 వ వసరీ ఆమరగ్రం లెఖగ్రం.

င် နေ	ప <del>ట్టాచారు</del> చేరు.	ఆమర్కాల	`&j _{4¢5 	<del>కా</del> రం.	· 	బ్లాకు సర్వే (తశారం	87	á,		- To	< as		-	. Xa		*క్ట్రా	<del>పళా</del> రం.		율
ier Zonos	6	పరిమితం.	4	<u> </u>		చరిమితం.	•	<u>~</u> .		ţv.	భ్సలు	·•	18.16.	್ರಕ್ತc.		కల్లం.	ಾ. ४ ಕ .	చూ.	inc.
<b>q</b> (1)	(2)	(3)	ļ	$(\overline{4})$		(5)	(	6)			(7)			(8)		(9)	(10)	(11)	Chinchinada]
Ī,	•	` ခ်.	రూ.		<b>Z</b> .	` ລ໌.			3.	రూ.		3	কে	. é.	3	<b>3.</b>	۱- آد اند	()	5
1	ထြံများအား အာဏတိသေး ကားအား.	50.99	176	4	8	52.91	182	14	4	10	0	0	192	14	4	43.69	7.86		لسا
7 1/1	ಅಜ್ಞಾರಿ ಆರ್ಕೈರಾಜ್	0.52	2	2	0	0.52	2	2	0	0	1	10	2	3	10	•••	•••		_
1/2	ోదర్జర్ల కుబ్బ రాజు	0.80	1	4	0	0.80	1	4	0	0	1	1	1	5	1	***	•••		LA
2	ర్ముదాజు నర్భించ-రాజు.	33.25	118	2	8	44-88	118	2	8	6	8	2	124	10	5	• • •	***		IN
8	ర్మదాజు నుబ్బ రాజు.	4.01	15	12	5	4.54	15	12	5	0	13	10	16	10	3		•••		Ħ
8/1	ఈ డుమారి మార్ప్ రాజు.	0.12	0	8	0	0.12	0	8	0	0	0	5	0	8	5	•••	187		70
4	ఆల్లూరిచిన ఖాప్రాజు.	0.25	0	12	7	0.21	0	12	7	0	0	8	0	18	8	•••			Į
5	ముదునూర సుబ్బయ్య వైగారా.	5.11	6	11	6	3.55	4	10	8	0	8	9	4	14	5	<b>,</b>	•••		LANDHOLDERS'
5/1	ముదునూరి వెంక్రటాజు నర్మింహ రాజు	0.37	0	9	10	0.37	0	9	10	0	0	6	0	10	4	•••	•••		STATEMENTS-PART
5/2	<del>రే పూ</del> రి గంగయ్య	0.37	0	9	10	0.37	0	9	10	0	0	6	0	10	4	111			E
<b>6</b>	యిందుకూరి బంగారయ్య.	0.10	0	8	0	0.10	0	8	0	0	0	5	0	8	5				M.
7	ీరుద్రాజు కృష్ణం రాజు.	3.05	12	2	0	4.52	12	2	0	0	10	7	12	12	7	•••	•••		Ž
7/1	ఆల్లూరు వెంకటనర్నయ్య.	2.64	10	8	0	2.48	10	8	0	0	9	2	11		2	111	•••		S
7/2	యిందుకూ కి నర్స్ రాజు.	2.34		11	0	2.24	8	11	0	O	7	7	9	2	7	•••	•••		+0
<b>'</b> 8	న <b>ు</b> మారిలచ్చి <del>రా</del> జు	2.28	1	0	0	2.61	1	0	0	0	0	10	1	0	10		•••		À
9	ఆల్లూరి స్టూరాజు	7.82	25	4	5	12.94	25	4	5	1	6	1	26	10	6				
9/1	ຄົ້ສູ່ ສ ອາໝາວໜັງ	0.52	1	13	10	0.42	1	18	10	0	1	7	1	15	5				IV
9'/2	ಕಠಾಶಿ ಸಾಕಯ್ಯ 🏻	0.22	0	14	10	0.22	0	14		0	0	10	0	15	8		•••		-
10	ಅಲ್ಲಾರಿ ಖಂಸಾಕಯ್ಯ	0.99	5	4	9	6.18	5	4	9	0	4	7	5	9	4	• • •	• • •		
11	రు <b>దాలు కెంక</b> ట్లాజు.	7.84	2:0	15	9	7.84	20	15	9	1	2	4	22	2	1				
11/1	ಕಂಟಿಕಲ್ಲಿ ತಾಂಕಯ್ಯ	1-18	8	6	8	1.18	3	6	8	0	8	0	8	9	8	•••	•••		
11/2	భులసి సీ <b>తా</b> రామారాజు.	0.29	_	18	3	0.28	0	13	8	0	0	9	0	14	0		•		
11/8	యాక సూరిగాడు	1.03	3	0	0	1.08	8	0	0	0	2	7	8	2	7		••		
11/4	ొపెచ్చెట్టి సుబ్బడు	0.27	_	14	Ŏ	0 27	0	14	0	0	0	9	0	14	9	•••	• • •		165
11/5	ಆರ್ಡ್ಲ್ ಕಾಮಯ್ಯ	1-49		14	0	1.49		14	Õ	Ō	4	3	5	2	3	•••	•••	•	€R

^{*} ఈ కట్టా శిస్తుడగురించి చావా జరుగుచున్నడి.

• d		<b>⊌</b> ‰ <del>ு</del> டு உ	रक्षे नुकड	₹°6.	బ్లాకుప <b>్పే</b> చాడం	1	s-4.		."	<b>-</b>	<b>A</b> 13	-			app (	ú <del>v</del> to.	×	
జీటా సెంబరు	<b>క</b> ట్టాడారు చేరు.	శరిమితం.		శిస్తు.	్ర <b>పారం</b> భ8మి <b>శం</b> ₊		• స్తు	•		సన్సు	ω.	•	<u>ක</u> ම්	<b>)</b> •	కల్లం.	ಶಾರಕ.	±	
(1)	(2)	(3)		$\vec{(4)}$	(5)		(6)	)		(7)			(8)	)	$\binom{9}{9}$	(10)	(11)	166
(-)	(-)	ລ.′	రూ.	. ૅક.		రూ.			రు		· <u>3</u> .		. <b>မ</b>	3.	• • •	• •	•	
12	పాత్తూరి శద్ధ రాజు	8.81	24	8 4	9.80	24	8	4	1	5	5	25	13	9		•••		
12/1	రుడారాజు గోప <b>ారా</b> జు.	1.90	5	6 11	1.77	б	6	11	0	4	9	5	11	8		• • •		
18	ప్రైత్స్ స్ట్రాలు తా!! చేకూ? ల <u>ట</u> ్టికతి రాజు.	3.91	11	7 10	5.68	11	7	10	0	10	2	12	2	0	•••			
1.4	danski medkatio	2.28	14	9 0	4.89	14	9	0	0	12	. 9	15	5	9	•••	• • •		
t 4 15	నంబూరు జానకయ్య హీతాలు ఇంట్ కీరయం	5.83		14 1	6.34	16		1		14			12		•••			-
10	ోరావూరి పెద్ద వీరయ్య	0.00																ESTATES
16	వైగాం. ఋాసి సూరిగాడు	1.56	4	10 7	1.38	4	10	7	0	4	1	4	14	8				[A]
17	రు దాజు గోదరాజు, న	6.20	18	5 4	7.15	18	5	4	1	: 0	2	19	5	6		•••		Œ
•	ర్మించ <del>ారాజు, పెంక</del> టాజు																	S LAND
18	రుద్రాజు రామ రాజు.	35.17	101	12 9	44.39	101	12	9	5	9	1	107	5	10	•••			Ð
18/1	రుడ్రాజు నుబ్బ రాజు	0-89	3	0 0	0.89	3	0	0	0	2	7	8	2	7	•••			
19	<b>ళు</b> సిస్త్రాజు.	2.05	5	2 7	1.28	5	2	7	. 0			5	7	1	•••			ACT
20	ငယ္လ္ကေလးနာ8 ည ^{ှာ} ဆံတာဆ	21.28	43	15 8	18.43	48	15	3	2	6	6	46	5	9	•••	• • •		
	<b>১</b> ৢ⊼ <del>০</del> •.										_							COMMITTEE
20/1.	ക്സാങ്ങ് ഉറുന്നുമുന്നും	3.16	14	5 R	8.16	14	5	6	0	12		15	2	Œ	• • •	•••		Š
21	యిందుకూరి రామ రాజు.	2.22	6	3 7	8.73	6	3	7	0	5		6	8	0	•••			7
21/1	యిందుకూరి సోమ రాజు.	1-48	4	11 2	1.48		11	2	0	4	1	4	15	8	• • •	• • •		R
22	దంతుబారి బంగారయ్య.	2.15	10	5 5	2.68	10	5	5	0	9	0	10		5	•••	• • •		स्य
28	మైగాభుల నగ్నిములు	1.41	7	2 11	1-97	7		11	0	6		7	9	2	• • •	• • •		
24	మైగాభుల వెంకన్న	1 41	7	2 11	2.85	7		11	0	6	8	7	9	2	• •	• • •		
25	మైగాభల రాయుడు	1.41	7	2 11	206	7		11	0	6	3	7	9	2	•••	• • •		
26	కథారి చౌచరి	2.22	15	11 5	2.31	15		5	0	18	10	16	9	3		•••		[0]
27	మిరియాల దండు	1-15	5	1i 4	1-15		11		0	•	0	6	0	4	***	•••		Ĕ
28	ముడసూరిగుబాజు	0.69	2	1 6	0.6 <b>6</b>	2	1	6	0	_	10	2	8	4	• • •	• • •		hinchinada
29	ಕಠಾರಿ ಕೊಯ್ಯ, ಸಂಸಮ್ಮ.	2.60		10 6	8-46	12		6	0	11	1	13	5	7	• • •			Ę
80	రుబ్రాజు కన్నింహాలు.	2.18	8	15 9	2.19		15	9	0	8	7	9	8	4		• • •		Ē.
81	భలనీ లచ్చి రాజు వైగైరా.	2.30	6	6 8	2.85	6	6	3	0	5	7		11			• • •		
82	భులసి వెంక్కటాజు	4.09	11	0 5	4-70	11	0	5	,, <b>, , 0</b>	. 8	. 8	11	10	<b></b>	•			

83	ఇందుకూరి పెద జోగ్ రాజు	ô.72	ż	13 1	0.63	Ź	18	1 Ò	Ó	Ż	ġ	ŝ	Ò	i			
• •	১⊼ক.													_			à
34	వంబూరి <b>పొంక్∣టాజు</b>	0.63	2	10		2	10		0	2	2				• • •	•••	E E
35	ర్ముడరాజు పొట్టి సాబ్బ రాజు.	1.84	5	1 (	1-68	5	1	8	0	4	6	5	6		• • •	***	Ghinchinada]
36	గ _్ డారాజూ సుబ్బ రాజాం.	0.79	1	3 1		1	3		0	1	1	1	4		• • •	•••.	₽:
86/	గల్లమట్టి పుర్లి <del>గా</del> డు	1.53	3	8 (	1.53	3	8	0	0	3	0	8	11	0	•••	• • •	_
1 37	dana Takki	3.05	8	2 8	3.04	8	2	8	. 0	7	2	8	9	10		• • •	_
88	మల్లుల వెంకడు	8.31	29	7		29	7	3	1	9	10	31	1	1			LA
89	వంటిపల్లి బావనమ్మ రేపూరి సుబ్బయ్య	11.85	49	8 1		49	8	1	2	11	3	52	3	4		•••	IN
40		5.88		11		1	12	0	0	1	6	1	18	6			H(
41		2.97		12		7	12	8	0	6	10	8	3	6			L'ANDHOLDERS'
42	కే భూరి లక్షుడు	0.56		12		2	12	0	0	2	2	2	14	2	•••		ĮŲ,
42/		0.18	0		_		14	2	0	0	9	0	14	11	•••	•••	Z.R.
1	ಕರಾಶಿ ಕಷಯ್ಯ		Ū									•					
42/	<b>ಮುಂತ್ ಸ</b> ರ್ಶಿಂಘಂ	0.20	0	15 8	0.20	0	15	8	0	0	10	1	0	6	, . , •		STATEMENTS—PART
2		42.40	0.0		. 10.40	38	1	7	2	1	A	40	2	11	, ,	•••	T E
48	బిలుపూరి రామ రా	12.19	88	1 7	12.40	90	1	•	L	1	4	44	•		• •	•••	N. S.
	ু⊼ত••	4 4		4		2	1 2	3	0	5	3	6	4	6			N. S.
44	శారిన సుబ్బయ్య	1.76		15		17	15	1			11	18			•••		TS
45	<b>కాటృవెంకడు</b>	4.12	17	1 1			1	0	0	3	8	4	_				$\mathbf{J}$
46	ಸಾಗಿಸ ಸತ್ತಿಯ್ಯ	2.30	4	8 (		4	8		0		11	4			• • •	,	P/A
47	ేవరిజర్ల వెంక్టూజు వై రా.	1.04	4	8 !	1.04	4	. 8	8	U	0							
48	ನಂಬುಾರಿ ವಾಂಕ್ಷ <b>ರ್ಟಾಜ್</b>	1.39	4	1 10	1.39	4	1	10	0	3	7	4			• • •		41
49	నంబూరి కన్నం రాజు	2.28	9	7 10	2.12	9	7	10	0	8	1	9		11	• • •	•••	
49/	လာေရွမ်ာ္ကို ဆမ္းစန္တြံု	1.20	6	0 (	1.20	5	J	0	0	5	8	6	5	8		•••	
1	ഖ ⊸ ≃ൂ																
50	రుదాజు సోమ రాజు.	1.10	4	2 1	1.35	4	2	1.0	. 0	8	8	4			• • •	•••	
51	ేదిచర్ల <b>మార్య</b>	2.13	7	15 16	2.29	7	15	10	0	7	0	8			•••		
52	రుడారాజునుబ్బ రాణా.	6.70	22	13 4	10-17	22	13	4	. 1	3	10	24					1-4
58	ముదుసూరి చంద్రాజు.	1 80	4	3 8	1.60	4	3	8	0	8	9	4	7		• •		167
54	రుడ్డాబుజు నర్శింహ రాజు	1.94	5	0 8	2.00	5	0	8	0	4	4	5	4	7	.***	•••	

sier. Orogo.	పట్టా దారు ⁻ పేరు.	<b>ಆಮ</b> -ರ್ಗ್ರಾಲ	లెఖ— ౖజ్ఞారం.	బ్లాకు సర్వ ₋ పాతారం.	శిస్తు.	350 m	కట్టా (కారాం. ముత్తం. ——————— మరాం ద్రాం
λ <u>α</u> ο σ		< ≼రిమి <b>క</b> ం.	శిస్త్రు.	ಪರಿ <b>ಮಿಕಂ</b> .		ఫెన్సులు.	కల్లం. మెరక.
(1)	(2)	(8)	$(\overline{4})$	(5)	(6)	<b>(7)</b>	(8) $(9)$ $(10)$ $(11)$
` '	` '	`ລ.໌	రూ. `ఆ. ై.	<b>.</b> `	യം.` ലം. <u>ъ</u> .	<b>రూ</b> `ఆ, పై.	రా. ఆ. <u>ఇ</u> .
56	నంబూరి నారాయణరాజు.	0.84	1 0 3	0.64	1 0 3	$0 \ 0 \ \overline{10}$	1 1 1
57	ేమ్. ఆబ్దుల్ ఖాదరు సా హాబు.	U-74	1 0 6	0.74	1 0 6	0 0 10	1 1 4
58	ఆల్లూరి చిన రావు రాజు.	10.32	3 t 4 8	17.80	31 4 8	1 11 4	<b>32 15 7</b>
59	నంబూరి వెంక్ట్రాజు	2.21	8 9 8	3.24	12 9 10	0 10 9	13 4 7
60	ఆల్లూరి నర్మింహ రాజు	4.18	14 4 1	3.81	14 4 1	0 12 5	15 0 6
60/ 1	യ് <mark>ര് കക്</mark> ജാളിലാങ്കും	0-14	0 8 0	0.14	0 8 0	0 0 5	15 0 6 STATE
61	ಆದ್ದೆಪಲ್ಲಿ ಕೆಪಯ್ಯ	7.07	88 5 4	10.31	33 5 4	1 18 2	85 8 6 🔀
62	ఆల్లూరి నుబ్బ రాజు	5.78	19 8 5	5.80	19 8 5	1 2 3	20 10 8
68	ಕಾಂಡೆಟಿ ಸತ್ತಿಯ್ಯ	5.60	24 13 11	4.07	24 13 11	i 5 9	20 10 8 LAND
64	కంబూరి వెంక్ట్రాజు	0.88	3 1 3	0.92	3 1 3	0 2 9	
64/ 1	నంబూరి నుబ్బ రాజు	0.83	1 8 0	0.33	1 8 0	0 1 4	1 9 4
65	నంబూరి సూర్య రాజు.	1.86	4 11 2	1.52	4 11 2	0 4 2	4 15 4
66	మాతిసీడి మారెయ్య	0.90	6 14 6	1.28	6 14 6	0 6 0	7 4 6
67	ಕಮ್ಮಿಸಿಡಿ ಆ ದನ್ನು	2.88	10 1 9	2.50	10 1 9	0 8 11	10 10 8
68	est a Kokati	2.90	13 2 3	8-40	15 6 6	0 18 6	16 4 0
69	నంటిసట్ల నుబ్బ రాయుడు.	8-63	83 9 9	9.44	88 9 9	1 18 4	85 7 1 ta
70	చెక్కన సౌకర్య్య	16.62	63 7 7	18.88	63 7 7	3 7 6	66 15 1
71	ಪರಿಕಟ್ಟೆ ಸುಬ್ಬಯ್ಯ	3.00	10 0 0	8.00	10 0 0	0 8 9	10 8 9
78	ையை முக்டு இது ஆர்	8.58	12 0 11	4.10	12 0 11	0 10 6	12 11 5
73	<b>పెన్నేక్స్ నర్మింహం రాజు.</b>	2.83	8 5 6	2.32	8 <b>5 6</b>	0 7 8	8 12 9
78/ 1	త్రుల్లు కామా కాలు. కాలు	1.10	3 8 5	1.10	3 8 5	0 8 0	8 11 5 Q
78/ 2	మల్లుల గంగులు	0.16	0 7 6	0 16	0 7 6	0 0 5	8 11 5 Chinchinada
74	<u>బ</u> ్రాజు వంచమంత రా భా,	2.83	7 0 9	8.55	7 0 9	0 6 2	· · · · · · · · · · · · · · · · ·

Ohinchinada]. LANDHOLDEKS: STATEMENTS-PART IV
1

•••
•••
•••
•••
•••
***
y • •
• •
• • •
•••
7

ន្តំខង្គ		⊌మౡౖల	_9¢}~	िश्	ిరం:	్లాకు సర్వే. 1 పళారం		44.	*					:		బట్టా (	ಸ <b>೯</b> ೮೦. ⊼	·	
\$67 300 &	శట్ <del>టారు</del> కేరు.	భరిమితం.		శాస్త్రు.	,	శరిమితం.	,	***************************************	•	<b>.</b>	יניה	<b>5).</b>		హింత	<b>.</b>	ಕ್ಲೂಂ.	ಹುರಕ.	· మహా.	
(1)	(2)	(8)		(4)	1.	(5)		(6)	<b>)</b>		(7)	<u>:</u>		:(8)	): :	(9)	(10)	(11)	
	• • • • • • • • • • • • • • • • • • • •	۵.	రూ	. è.		. Š. Š	దూ.	. ૄ⊌.	3.	<del>ან</del>				₩.	<b>3</b> .	3.3		• •	
91/	ముదునూరి 'సూర్ప రాజు.	3.00	2	10	_ ₆	1.67	2.	10	6	0	2	3	2	12	<b>-9</b>	•••			
2	వైగాం.											•				e •			
93	టాక్పన వెంకయ్య	5.05	9	6	3	7.61	9	6	3	0	8	2	9	14	5	• • •	• • •		
94	ಉಂಹಾರು ಶಿಂಗಯ್ಯ	4.80	15	9	2	4.43	15	9	2	0	13	7	16	6	9		• • •		
94/1	<b>ಪಂಟಿಪಲ್ಲಿ ಕೆಪಯ್ಯ</b>	0.22	0	11	6	0.22	0	11	6	0	0	7	0	12	1				
95	ర్మదాజు నుబ్బహజు	1.32	2	7	· 8	1.42	2	7	8	0	2	2	2	9	·· <b>5</b>	• • •			1
96	ర్మదాజు నుబ్బారాజు	0.89	0	11	6	0.87	0	11	6	O	0	7	0	12	1	100	• • •		
97	నడిపి చేరిగాడు దర్మిలా యానాములు.	0.08	0	2	3	0.08	0	2	8	0	0	2	0	2	5	• • •	·••		
98	కోదూరి రామయ్య	0.53	2	0	0	0.53	2	0	0	0	1	9	2	1	9				
99	డంతుర్తి కౌంకటనర్నయ్య.	0.36	1	8	0	0 36	1	8	0.	0	1	4	1	9	4	• • •	• • •		
100	నేదునూరి సోమ రింగం.	1.24	8	0	0	1.24	0	1	6	0	0	1	0	1	7	***			
101	ేష్ ఆబ్దర్ ఖాడు సాహాబు.	0.97	2	0	0	0-97	0	1	0	0	0	1	0	1	1	•••	•••		1
102	బూసీ రామిగాడు	1.25	7	0	0	1.25	7	0	0	0	6	2	7	6	2	•••			(
108	కాడకొల్లు ఆక్సారావు.	13.88	8	10	0	13.88	3	10	0	0	8	1	8	13	1	•••	•••		ì
104	ారాంకలు ప్రస్థాయ్య్	6.74	0	8	0	0.74	0	8	0	0	0	5	0	8	5	•••			
105	ಯಿತಟ್ಕಾರಿ ಆಯ್ಯಕ್ಸ್ನ 🐔	1.71	0	10	0	1.71	0	10	0	0	0	6	0	10	6	***	***		
106	చితానూరి	0.96	1	0	0	0.96	1	0	0	0	0	10	1	0	10	•••			1
107	రాయ్ _ల పోలు వెంకట రత్నం.	0.64	2	0	0	0.64	2	0	0	0	1	9	2	1	9	***	•••		
108	ఆల్లూరి శీతాభాములుగా డు.	175.00		•••		•••		•••			•••			•••		•••			7
- 111	గోజ్టి రామయ్య తా॥ పోతు ఆఖ్పడు.	0.70	7	4	0	0.70		4	0	0	6	4	7	10	4	•••	•••		
*	<b>.</b>					638.59	1,60	1 .	4 9	87	4	1	1,68	8	8 10				

Choutapapayapalle .Agraharam ]

### Memorandum by Sri Mudikonda Venkatarama Sastri, senior proprietor, Choutapapayapalle Agraharam, dated 3rd January 1938.

మ్మామ్ స్టాప్పైటరీ యాస్ట్రేటు విశారక పాస్ల మంటరీ కమిటీ శ్రీకీటరీగారి దివ్యసముమునకు గుంటూరు కల్గా, స్టాప్పై తాబాకా, చెటపాపాయపారెం ఆ $\chi X$ హారం సినియర్ జాయంటు స్టాప్పైటరు మండిగొండ వెంకటాలు శ్వాప్పై బాసుకొను విజ్ఞపై.

మహాశ్యా తాము తాగా రివిస్యూ  $\mathbf{E} = \mathbf{I}_{1} \leq \mathbf{E}$  రూరిబ్బారా పంపిన 12 స్టర్నల పేపరు నాకు చాల లేటుగా ఆందినందున 1937 వసంగ డిసంబరు 20 వ లేదిన తత్ప్పేశ్మ సమాధాన ప్రతములను తమ యాజ్ఞాను పారముగా 10 కాపీలు (ఇంస్టీమ ప్రేమలు కాపీలు) రిజిస్టరు కవరులో తమకు బంపుకొనియున్నాను.

్ ప్రస్తుతము 1938 వ సం18 జనవరి 7 వ. లేదిలోగా ్రత్యు శ్రముల బంకమని 1937 వ సం18 డిసంబరు 18 వ లేది కృష్ణు ప18 కా ్రకటితములైనట్టి 10 ్రత్నంకు సమాధానముల నిందులో బంపుకొనుచున్నాడు.

ఈ మార్ప్ తైరములను భరిశేలించుటకు ముందుగా తమ సంఘమువా రీ క్రింది విషయములను ముఖ్యముగా గమ సొండ బార్డితులు.

I. 1937 వ సం $\mathbb R$  డిస్టరబరు 20 వ లేదిన నేను బంఫుకొనిన బ్రత్రలోని ఆరంభ భూమికను ముఖ్య ముగా ముందు గమనించ బ్రార్థితులు.

II. ఏ కాస్తుత్తుడ్డాన నౌకనికి ఏక్రయముకల్లకో, దానమాలముగనో సంపూర్ణ స్వారం త్యము గరిగి యున్న ఫు డాకాస్తుత్తను నిర్మిప్పడుగ నొరులు కావలెననికోరుట చౌర్య కృష్టిగదా? ఆట్లు స్వయముగ గోరుట మాడ లేని పరిస్థితిలో నన్యాయముగ నట్లు కోరువారినిగ కొందర రెచ్చలెట్టి స్వార్థపరిక్వముతో మెలంగి నిరహరాధి సాధుకాధ నౌకర్బుట ఘోరమన చౌర్య (పేరణయావమై, స్వపరహానికర్ము మున్నందు ఈ మార్లమన సర్వ్యవహి ఏక్లవము, నిరహారా శాంతియు, పేరకులకు (పేరితులకలననే తుదకు మాని గలుగుట మున్న గు (కుమాదకర విషయ ములకు పాతుత్ర లగునను సందర్భమున మారదృష్టితో నాలాచింద బార్డితులు.

IV. ఎట్రి న్యాయమారమగు దృష్టిలో, స్వార్థపరత్వములో, స్టాప్ట్రెటీటీ య్యేటు ల్యాండార్టు స్టాపు చేయిందటిడి దో, ఆట్రి సీవరృష్ట్రి దేశాభ్యదయ కాములగు మీ సంఘమువారుగాడ పాల్పడక పర్యవస్థానములో గ్రాంతుకు కుడివరం కాక్కు సంక్షకుంటు కెట్టి ప్రతిఫలమును భాస్వామి కేప్పింప నిశ్చయించిరో ఆ ప్రతిఫలమునకు సమానమగు విలువగల కొంత భాభాగమును ప్రత్యేకముగ పార్టీ షనుచేసి రైతుకు సంపూర్ణ స్వాతం త్యములలో నిప్పిం మటయా, శోపించిన భాభాగమును భాస్వామికి సంపూర్ణ స్వాతం త్య ముండులాగున నిర్ణయించటుయా, జరిపించి నచ్చో నరంతరముగ రైతులకు, భాస్వాములకు తెటస్టించుచున్న కలవా పరంపర తొలగి సర్వులు ప్రశాంతితో, సౌవార్థ ముంతో మెలగుకు కవకాళములు గలుగున నే విషయమును ముఖ్యముగ మీ సంఘమువారు గమనించ భార్థతులు.

f V. తుదిపలుకు— దేవచాస్త్రమన కేర్పాటు చేయబడిన భాభాగములలో దేవతా ైf Sంకర్య సంబంధ మునే తొలగించి దేవచానీ ఈనాం లిల్లునుపెట్టి వేశ్యాంగనల నశ్మగహించినంతటి మాత్రపు సరిf Vదృష్టి f Zర్గు, మన పితృ పితామతాడులకు వేవశా స్ట్రీ తపోమహిమముల ఉజ్జీ వించ చేయుటకు మన దేశయు ప్రభుత్వచే నొసంగబడిన య్యగ మారములయందు ప్రసరించజేసీ ఏదో పద్ధతిలో f (f Vరీగా మార్చిగాగి, f Z f IV పేరాలోని పద్ధతిలోగాని) భూస్వాములకు, రైతులకు ఆనవసరములగు నిరంతర ఘోరకలవాముల తొలగించ చబచబె సార్టీతులు.

 $\nabla I$ . మరియు నీ య్రగహార సమస్య బాల గొప్పది. దీనభంగ రూపమైనదిగాభన మీరు డ్రతి ఆర్గహారం బారును డ్రాప్యేకముగా ఖాబుబ్వారా ఖారివారి ఖావములను కనుగొని పనిచేయుట న్యాయముగాని రూలు డ్ర ఖారము ఖార్లా ష్టికలలో డ్రమరణజేసీ బాని కొవరును సమాధానకుల బంపనంమన వృత్తికముగ నిర్ణయించుట న్యాయము ఖారను పిడయమునుగూడ ముఖ్యముగ గమనింప బ్రాక్డి తులు.

f VII. మరియు నేయాంగ్ల విడ్యా భవేశము లేనందున తాక్యజ్ఞానములేని మాటోంట్ల య్రామారముల కి దురవస్థ భష్టాకో ఆ కారణమున నే తెలుగు బ్రాపిక్ నవలసీ వచ్చినవి. గాభున దయలో మా భావముల గ్రహించ $\chi$  మార్థికులు.

1937 వ సం॥ డిసంఖరు 18 వ లేదిన కృష్ణా కృతికలా తాము చకకటించిన చ్రత్నల క్రికింది యుత్తరముల బ్రాసికొనుచున్నాడు.

⁽¹⁾ మా తాలూకు చెటపాపాయపాలెం ఆగ్గహారములో నగదు రూపమైన శిస్తు భూములియొక్క ఉక్తమామధ్యమాధమ భావములబట్టి యొకరం 1 కి రూ 3 లు మొదలు రూ 12 లు వరకు రేట్లున్న పి.

Choutapapayapalle

ತರುಕ್ರಸ್ನು ಯಾಸ್ತ್ರತಿ. ఆమలుతా లేత్ర. రజ్యాముడు ఈనాడులలో 1, 2 బాత్రలున్నూ, నా గ్వంత భామితా ఒక తెనిపోయి షిఖ్మేక సిటికానతి ఆశాగా సన్వేటియాగి జలాధారకటులను 'మెరుత్రులు,' కోటుతాత్రలు మా ఆ[గహింగ్రకులా]

(வசி) திரண்கூர் மாடுவத்தை வாழ்விரை இருவத்தை இருவத்தை இருவத்தை இருவத்தை அருவத்தை அருவத்தை இருவத்தை அருவத்தை அரு తన్నారిట్లతో పై విభమాగా సిన్ను (చక్కా) లుక్తుక్కుకి. egs wanded 中部大多数才 好见是\$6 ಎಂಬಿದ್ದನ್ನು ಆತ್ರಾಣ್ ತೆರೆಭಾಮುಂದರನ್ನು, (2)

AL ANTEROPET TOOK TOO - THE TIES HON, ED, DOWN BY THE EXTON OF CADOR

(2) ఈ ఆ/గహారికుండా ఫాన్యకు క్లూ కచార్థరూకున్నా శిస్తు యిట్ఫై దేశాన్నిక్లు లేఖ.

పెప్పిన (పతిళమను నూతేన రైతుక్ల యిప్పించి చరియొక రైతు కీచ**్ర**ాడట సహజనుగా నుండుటుకలనను, 📜 కథ తులతో నింతకాలను పాలుకు చేయవలేననే సిక్టియము లేనందుననున్నాను. ఈ భూములు స్వంతాడకూ అరకలతా సర్వవిధ ఫలసాయమునున్ను, చోప్పు నడ్డి కొన్నాలు సహీక చెరిసగున్నా తీసుకొనులు. ఈ వద్దముతో కాక్స్ భాములు కలడ్రం. ఈ భాములలో వచ్చడి అయికడాలో క్లే జరమ భాస్వామి తీసుకొనుటడుగాని డేదిక రాజిక మార్పులలోగాని ఆనగా చెనుకటి డైతుకు, చేవిరిలోగానీ యార్పులోగానీ [పరిఖలకు రాజనియాన్నచో మధ్యకర్తులు 松子子公司 〇四十八年十八年 西大 西京李田山大学年 西北 明明 西日 లేనందుననున్నూ, నండని సంవత్సరము ఒక్కై పై సాగూడ లైదు ఈ స్వామి కివ్వవలసిన జరూరు లేనందుననున్నూ, చేయించుకొను భాములనంటిచే గాని కొలు భాములు కొనేరరు. ఇవి పాతి భాము లవిపించుకొనును తాళనప్రములకు జైతు రాధ్యుత్తే సిక్టయిండుకొనిన కొంత చరిమితినల ఛాన్యమను బైతు భా స్వామి కిట్నే యోర్పాటు హాబతుల యెట్నలు చెరిస⊀కు భరించుకొనుటు, రైతు తన తాలూకు యొద్దులలో బ్యవసాయకుబుడుదేసి. ఆండులాకుచే రాని, కొన్ని ఆ/గహారీకుల స్వంత పాఠిభాములు కలథు. పటిలో భాసారమునుబట్టి దిబ్బ మొద్వను భాస్వామి స్వంతమనానె యిచ్చుటు. గొట్టుంటు సైతు, భాస్వామి చెరి సగం ఖర్చులతో తోతించుడు లేక ఆస్పై ಆಕ್ರಾಣ ಪ್ರತಿಪ್ರತ್ಯಾತ್ರಕ್ಕಾಗಿ

ఖాగములున్నూ, కొన్ని ఆయా ట్రోక్యేక ఫు నెంబర్లలో చాక వి.కీయాది చ్యారా కాక్కు చాడ్ల వాటాలున్నూ కేలథ్రం ై శిస్త్రు సమార్ట్లు 10, 15 సంకత్సరములనుండి ఆమతులానున్నవి. ఈ య్రహహారకులో సాహాధ్యమా మూడు పెద్ద భాగములు గలప్ర. wowend gray CONTROOP C

కాప్ని భాగుతులను కంటాళ్లు మక్కాంకున్ను, మరికొస్పి, భాధాగుతుల మీతుగానుంచి తూర్పు దేశుతుండంది జజ్బెడి మంద వశువుల మేపుకొనుకుకు తిల్లరికొస్పి యిచ్చి కానుాలు చేసుకొనుచుండు వద్దతి యుండొందింది. తేత్పార్వము 20 సంవత్సరముల గిందట (తస్పుత్త) మా గామ గైతులందరున్నూ, దశ్రీ, ఇద్ది, మర్షి, ఇద్ద వరం గామములనుండి మా ఆగవళరమునకు వలస కాప్రరమువచ్చేది. తత్పూర్వము ఆజారాజు గామములకారికి

<u>ජ</u> හ හම්. మరి కొన్నిభాములు శాడున్ను, నేడున్నూ ఆ/గహరీకుల స్వంక ತ್ಯವನ್ಯೆಯುಕ್ಕಾರ್ ಸುಸ್ತ್ರವಿ. ಆದಿ

- ర్రమంలోని పాలి జిడ్డతిలో భాస్వాములకు షుమారు 30, 40 యకరణు చేద్వవు చేయించికొనుడున్నారు. కొంత ప్రీమగానుంచి వశుత్రల పుల్లరి వానూలుచేయుడున్నాను. తొబ్ప క్రించిధాగమంతయు వశుత్రల పుల్లరి చేసుగా సౌ తెనిపోయిన చెర్పు కలనని (1) మ్రోక్స్ రములో బాసీయుంటిని. బానీ లోకలిఖాగుము 🖪 (2) ఈ స్ట్రోక్స్ ఈ చెరువు తెగినదాది ఆమరక చరచుకొడచున్నారము. (3) ఈ య్రహారములో జమీందార్ల సంబంధ మేమియాలేదు. ఈ య్రహారములో జూలాలమ్మకొండ
- చేర్కొనబడినదియా, (9) న (28) త్రములా ఫారెన్సులా చెప్పబడబాత్రనదిప్పి ఆయిత్రన్నది. (4) 1908 జ హంజర్బరమునకు తరువాత నూతనముగా వ్యవసాయమునకు వచ్చిన లంజరు భామి. أوا
- (ర్) ఈనాం ప్రజిస్టరు ; ఇటర్ పుంటు ఆడంగలు కాగ్రా దద్దతులతో రివిన్యూ చరిపాలనవు కలకు.

- (7) ఈ భ్రేశ్లో కట్టాబార్లు ఆగే కదముకు, I ఆగ్రహారం బార్లనియా, లేక II కొలుబార్లనియా కృక్షకార్లుయాము. సందిగ్గముగ నున్నది. I కడ్డములో లోగా (1) వ్యక్ష సమాధానములో జెప్పిన రేట్లుకకారము నుమారు 40, 50 నుంది గైతులపల్ల శేస్తు పుచ్చుకొనుతున్నాము. II కడ్డములో రైత్యకింద కొలు గ్రామల ఆగ్రహారములో లేదు. కాని ఆగ్రహారంబారు పర్షిషనులో ఓక కొలుబారు  $\mathbb{Z}$  (2) వ్యక్ష్ములకు తాగే త్రములో నుదవంచించిన పాలు కడ్డతితో మరియొక రైతుకు అమరిక కరడుకొని ఆ పాలిలోని లాభనక్షములకు తాగే కాధ్యుడై తన కొలు మరతు క్రకారము భూస్వామికి కొలుబారు నీర్మీతమగు మక్తాను యిచ్చుచున్నాడు. ఇట్టి రైతుల సంఖ్య ఘజారం 10, 12 ఉండును.
- (8) మా ఆగ్రహారములోని శిస్తు ఆగా ఆయా భూములకు గచర్న మెంటుకారు నిర్ణయించిన తీరం కారీ శిస్తు యకరం 1 కి ఆ 5 లు మొదలు హ 2-2-0 లు వరకు కలదు. ైతు భూస్వామికి చెల్లించే శిస్తు (1) ఇ స్టర్స్ శ్రీరములో స్టర్ట్ ప్రారమండును.
- (9) మా ఆ గహారములో మమారు 150 యకరముల ఫారెస్టు కలడు. ఇండులో గవర్న పొంటు ఫారెస్టులో హలు బ్రహారముగానె పతుత్రలకు పుల్లా, కెట్టె, కంప వైగాలకు రుగుము. పబ్లికు పర్షిట్ల బుక్కు వైగా పద్ధతులతో కొంతడబ్బును స్వగామము జారివల్లను, ఆన్మ గామములజారివల్లను ఆ గహారంచార్లను వాసూ బ చేసికొనుడున్నారము. ఈ ఫారెస్టులో కొంత భూమిని ఆ గహారంచార్లు కౌలుకు పాలరి చేయించుకొని ఆజాబాజు తరం శన్మ రేటుమీద శాన్పులను సార్కారుకు చెబ్బించుచున్నాము.
- (10) ఈ య్రాజారము ఇచ్చారున్నారు జమీందారుగారిచే మా పూర్వలకు సంహార్ణ హక్కులలో వంశ కరంకరా సంపూర్ణాధి కారములలో ననుభవించులానిన 1760 వ హూణశ్ $\xi$ ములో దానముగా నిక్వబడినది. ఈ గామ బౌండరీలో జమీందారీ శేరీలని వేరే భూములు లేవు.
- 15 సంవర్సరముల కిండట మా ఆగహారమును ఆగహారండార్లము ప్రైవేటుగా క్రమమైన చద్దతితో సంపూర్ణముగ సర్వే చేయించుకొని మూడు బాటాలుగా పంచుకొని ఫ్ల్మీ బక్కులు, ఆడంగలు వగైరాలతో సహార రయారు చేయించుకొని ఆ చకారము స్థన్ముత వ్యవహారములు నమలు జరుపుకొనుచున్నాము.

### ముఖ్యముగ గమనించవలసిన తుది పలుకు

ఉదా — మా ఆ గ్రహారము పుట్టిక పూర్పమే మా పూర్పలసన్నూ, మరికొందరు బ్రహ్లాణ్ బ్రాహ్లణేతరుల కున్నూ డువ్వబిన మైనరు, భటవర్రి, దేవాబాయ, ఈనానులు ఆ గ్రహారం పట్టాకు సంబంధించకుండా యున్నవి. ఖాటిని మిన పోయించిన ఖాఖాగమునకు మాత్రమే మా పూర్పులకు పట్టా యివ్వబినది. గనుక్ బ్రమ్మ తప్ప ఎబ్టేటు ల్యాండాక్టు ఆయా గ్రామములలో నౌక ఖాగములోనున్న భావర్షి యూనాములకు పర్షించిన పై ఈ యుగ్రహారమునాడ్ గాను బెండరీలో నౌక ఖాగమే గనుక్ దీనికినాడ పర్షించిగాడదనియు, ఆ గ్రహారమను పేరున్నంత మాత్రమున గ్రామ బెండరీ మొత్తము సర్వా గవారముగా నివ్వబిన యుగ్రహారముల దృష్టిలో దీనిని చూడదగదనిన్న ముదటి I, II, III, IV, V, VI, VII పాలలనున్నూ, ఈ మాలనున్నూ ముఖ్యముగా గమనించవల ముస్స్ మమ సంఘమువాగిని మిక్కి బ్ స్టాఫ్సిపుడన్నాడు.

ವಿಕ್ಷಿಗಿಂದವ ಶನ್ಯ,

ముదిగొండ వెంకటరావు శాన్ర్త్రీ,

ವೌಟಕಾಕಾಯಕಾತಂ ಆ ಸಹೀಶ್ಯ ಕಿನಿಯರ್ ಜಾಯಿಂಟು ಮಾತ್ರಿಬರು.

-3" ಶಿವಾರಾಯರ್ಕಾರಂ ಅ್ಮಸರ್ಪಕ್ಕ, 3-1-38.

11 Q-PART IV-44

# Memorandum by the Zamindar of the Sirasavilli Savaram Estate, Amalapuram taluk, East Godavari district.

The Sirasavilli Savaram Estate comprising of about 30 putties of land in Sirasavilli Savaram and 5 putties of land in Vilasa formed part of the major estate comprising of lands in Jalamudi, Vilasa, Janipalli and Sirasavilli.

- 2. Late Sri Jillella Mrutyunjaya Bhanojee sued as a pauper his elder brother, Sri J. Ramojee Bhanojee, for a share in the entire estate in 1843. Pending the pauper petition, Sri J. Ramojee Bhanojee died. And his son Sri Bhanojee Ramarsu compromised the matter with his paternal uncle, by which the impartible nature of the estate was affirmed and the latter was granted 30 putties of land in Sirasavilli Savaram and 5 putties of land in Vilasa by a sanad, dated 30th August 1843, with hereditary and permanent rights of enjoyment in lieu of maintenance.
- 3. This very small estate is now being enjoyed in two equal shares by Sri J. Bhanojee Ramarsu, the great grandson of the holder of the sanad, dated 30th August 1843 and his paternal uncle, Sri J. Nrusimha Bhanojee's widow, Sri J. Thimmayamma. The extents of the land in both villages, the peishkash payable thereon and other particulars are shown in a tabular form below.
- 4. The land in this estate is black cotton soil. The land in Sirasavilli Savaram is wet, very fertile and productive, and usually yields two crops a year. It is a rich delta land irrigated by canal water derived from the Godavari. Yet the jirayati rent payable to the landholder by the tenants is only Rs. 7-3-0 per acre. Though the landholder is entitled under the provisions of the Estates Land Act to sue the tenants for enhancement of rent, no such enhancement has ever been claimed nor were any suits filed for the same. The registered ryots in this estate have thus been enjoying great privileges and good income. Such of them as are non-cultivating or absentee tenants have been leasing out their lands at the rate of ten bags of paddy per acre.
- 5. The total income from this little estate now being enjoyed in two shares is Rs. 1,263-14-9 out of which the zamindar has to pay Rs. 428-7-1 towards peshkash including cesses. The net income is only about Rs. 835-7-8 to be enjoyed two in shares.
- 6. It is submitted that in petty estates like this which are primarily constituted for the maintenance of the junior members of the landholder's family and similar purposes and in which the ryots are already in an advantageous position, any reform affecting the landholder will surely result in great handicap and hardship to him whose income is barely sufficient for his maintenance.

శిర్చవర్హి సావరం య్యాేటు తాలూకున్లేటుకుుంటు, ఆమలాపురం తాలూకా, తూర్పు గోదావరి జిల్లా, 1938 జనవరి 16,17,18 తేదీలు. 175.85 నల్ల రేవడి ನಾವ ಜಿರ್**ಯಾಕಿ**, 171.14 ŏo. పల్లం മുന്നയാലു, 175.85 175.85 11.21 పారంజాకులు. ಯಾ ಯಿನಾಕುುಲಿನಲ್ಲಿ ನುಂವಿ ಹಾಸ್ಟ್ ಮಿಸು ಹೆ ವಿಧ್ಯಪ್ಪನ ಆಧಾಯಂ ಕರ್ಜ್ಗ ಕೆಟ್ಟ್ ನು ಯಸಾಂ. 21.41 ్థియం యనాం. వచ్చాడండుట లేదు. 78.74 265.80 వెరశి జిరాయితి ప్రారం భాక్సు വാത്യക്കേ **ಹಿ**ಬಹ್ ಎ.

ిర్సవక్ల సావరం యాస్టేటు తాలూకు స్టేబుమెంటు, ఆమలాపురం తాలూ కా, తూర్పు గోచానరి ... ఇల్లా, 1938 a జనవరి 16, 17, 18 లేదీలు--- శేమకుు.

ಸವರ್ಕ್ನ ಹಾಂಖುಹಾರಿಕೆ ಯ್ಟ್ ಟು ಯುವ್ವಇಲನಿನ ಮುಕ್ತಂ. — గవర్న పెంటుకు ಶಾಟ್ 1 ಕೆ ಸ್ వాలాదాస్ల ಯಾವುಗ್ ಮಿಸಿರಿನ 1 క్రామ్స్ సౌక ವರ≉. ా దాయము. ₽ERE. ళెన్పులు. (12) (13)(14)(15)(11)(10)(9) ై. రూ. ఆ. పై. ಆ. ್ಡಾ. ლ. ⊌. ე. 128 8 2 హ∙. ఆ. 428 14 2 336 1 10 2 వాటాదార్లు 418 0 11 స్వంతశేరి భూమినల్ల လာထွလ.

శేళకృతుసం॥ ఖాడ్)కడ ఈ॥ 光 ဃధకారం [శీజిల్లెళ్ల మృత్యుంజయా రావుభానా గారికి జిల్లెళ్ల ఖానోజీ రామర్ప ಜಮಿಂದಾರು ಮಂಟ ಕಾಲಮಾಡಿತಗಯಾರಾಲ ಮಹಾಂದಾರು ಸರ್ಕ್ಲಾರು ರಾಜಮ್ ಕಾಂಡಿಸ್ ರು ಪ್ರಾಯಂಟಿ ಯಾವ್ಪಿನ 🗕 రారునామా సనద్

ಮಾಕು ಕಂಡಿಸಾರುನ್ನು ಮಿಕು ಆನ್ವಸಾಗಾನ್ನು ಅಯಿನ ರಾಹಾಜಿಫಾನ್ಜಿಸಾರಿಮಿಡನು ವಶ್ರಕ್ಷಿಕರುಚಕನುಯಿನ ಆಸ್ತ್ರಿ ಲ್ ಘಸಂಕಾ ಹಲಗಿನಲ್ಲು ಮಿಡು ಹಾಸುಕುನ್ನ ಕಾಕುರು ಕಯಿಪಿಯಲ್ ಆಕ್ತರ ಖಂಜ ಘಾರ್ವಿಷಿಯಲ್ ಕ್ಷ್ಮೇಸ್ಟ್ 1843 ಸಂಗ 169 ನೆಂಬರಿ ಗಲ ಕಿಟಿಷನ್ ಕೇವ್ ಮರು ಪ್ರಾಖಲಾಕೆಯುಂದಿನ ಮರ್ಕ್ಟ್ ದಿನಹುಲಕು (ಆನಗ) ಯಾಸಂಗ ಜೆಪ್ಟ್ಯ ಕು 3 ಲ రోజున మా తండ్రిగారు గ్వర్లస్థులైనారు. గనుక మన్గాయింటి ఆనువారము జ్యేష్ట్రసంతతివారియం దే యావదధి **కారము ఖండడమున్నూ క**్క్ నవారు మరోవృత్తి పుచ్చుకుంటూ ఖండడమున్నూ ఉరుగుతూన్న పద్ధతి చాప్పన మీ జ్యేశ్ఞ భా) శ భుత్రుక్కి ఆయిన మాయం దే పూర్పులనాటినుంచి జరుగూతూన్న జమీంచారీ, ముజ్ మేచారీ వగయి ాలను గురించి యావదధికారము జరుగులందులకున్నూ మీరు సదరహీ కోర్టులో చాఖలుచేసిన పాబర్ఖయు పిగుత్ చకారం భాగంతో మీకు సిమిత్రం లేకుండా యా క్రిడి బాసిన్మపూరం మనోవృత్తి క్రిండ భాములు జగయిలాలు మేము మీకు యిజ్పగలండులకున్నూ సిర్ణయించుకొని మేము సమాఖాన పూర్వకముగా బ్రాయించి. దేమం ఓ మనో వృత్తి కిండ పుత్రప్పత పారంభర్యంతోమే ఆవిధ్యన్నంగా జంగగలందులకు మా $^{-}$  జమీంచారీ. భాగము ఖ 30 భట్ల భామిగల కరసనిల్ల సౌకరమున్న ము॥ విలసలో తృన్న ట్రువంటిన్ని ఆమ్మనారిశంపు ఆ నే చేరుగల ఖ % သူမ္က နေမ္လာၿဖိဳ ဆာန္ကေရာ ႀညီ္ရဲ႕ ညီစာ တာ္မှ အစ န x လ ၂ ဒီဝင္ကေလ လ ၀၀၀, လာင်္ဂဆဝလ် ညီဒီဆွဲ အၿခဳိန္ သင္းချွန္ ಕ್ರಾರ್ ್ಟ್ ಂಡಸು ಮ ರ೦೦ ಉ ಘಮಲ್ ರು ೧೨೦೦ ಉ ಸಗಮನ್ನು ಮಿಕು ಮೆನು ಯುವೃಗಲಂಡುಲಕು ಮನ೩ ಭಾರಿಸ್ ဥဂ္ဂလာဝယ်ကော အထပ် စုပ်ကိုစစ္တို့ဘဲသုံးသည်သည်။ မေဘာသစ်ဝ လာသည်ကိုလိုဝပါ ထားပြီးသစ်စေး သို့သည် မေလ်လို బడిచేసి బాయించుకొనియున్న కడపాలున్నూ ము॥ విలసలా ఆమ్మ గారివంపు ఆనే చేరుగల ఖ % పుట్ల కట్టుబడి మాన్య భూమిస్నీ రయితుల పేర మేము బాయించిన ఫీమతులతో కూడా మీ ఆధీనము చేసి సదరు శిరసుల్లి సావరం ೬ ಕ್ಷ್ಮಾರ್ ಮಿಕು ಹನ್ ವೃತ್ತಿಕೆಂದ ಜರುಗಗಲಂದು ಅತುನ್ನು ಮಿ ಪೆರಟ ಪ್ಲೇ ಶಕ್ಷ್ಮಲಲ್ ಡ್ರ್ಯಾಯಿ ಮಿ ಪೆರಜ್ ರಿ ಕೆಯುಂವಿ ఆందుమీద విర్వడియున్న సర్కారుభేరీజు పాలు 1కి 303॥0 స్త్రా ೧೨٪3 ఫస్టరీవద్ద నుంచి మీదల్లనే చెల్లించుకొన మీ కేరట రశీదులు మx ထား  $\sigma$  ေ အာလာပါ လာသိျှသား တွဲဖြေ ေလေးစေလ်လည့္  $\sigma$  အသင္း ေဆာင္း ေတြ  $\sigma$  ေတြ  $\sigma$ ಯಾ ರ್ಜಿಸನೆ ಮಹು ಸಮಾಧಾನ ಫಾರ್ಡ್ಸಕಂಗಾ ಅರ್ಡ್ಜಿ ವಾಯಿಂಬ್ ಮನಡಿ. ಕನುಕ ಆ ಬೆಕಾರಂ ಜಾಗೆಲಾಗುಕನ್ನು, ఆ శరస్థనిల్లి సావరంలో ఉన్న చేబోలు కామేశ్వరిలోమయాజులు వైగాల తాలూకు యోనాం భామి రాముక్క కట్టుబడి జ్డారా మీరే జనూలుచేసుకునేలాగునన్నూ, మరిస్ప్లి విలసలోనున్న ఆమ్హనారిపంపు ఆనే వేగా గల ఖ  $\chi$  పుట్టకట్టుబడి మాన్యం భూమికి సాలు  $18 \chi_0$  మా॥ ఏర్పడియున్న కట్టుబడిస్తే, ఆ  $\chi$  మంతా జరుగుతూ త్రన్న మామూలు కారం స్ట్రానికి ఫసరీ సాలనుంచి కథిసాలునా మీరు మాతు చెల్లించి రశీసు పుచ్చుకోగలందుల కున్నూ యీ మాన్యంలో ట్రస్న పాతుతాళ్లను ఆ గామంలో యికర మాన్యంలో టైన్న పోతుతాళ్ల విషయమై ప చొ॥ జరుగుడున్న దో ఆ చొ॥ మాకు ఆమలు జరుభగలందులకున్నూ, ఆ ఖ గ పుట్లభూమిలో ఖండే తతిమ్రా నారి కేళాలు కగయిరా ఫలకృడేములున్నూ ఏ ఆటంకము లేకుండా మీకు జరుగగలందులకున్నూ మీకు యివ్వగలందులకు ನಿಶ್ಚಯಿಂದು ೯ನ್ನ ನಡರು ೧೨೦೦ ಕು ಯಾ ರ್ಜಿನ ಮಿಕು ಮೆಮು ನಗಡುಯಿಲ್ಬಿನದಿ ರು ೬೦೦ ಸಾಕ ಕಡಿಪ್ತ್ ರು ೬೦೦ ్కోధి సంవత్సర్ కావణ శు ೧೦ రు 300 లు, విశ్వావశు శాగ గం రు 300 లు జుమలా ౬00 యా శ్రశారం మీకు వానూళిచ్చి ఆట్లా వానూళిచ్చినండుకు ఆయా లారీఖులను య్యాఖారారునామాపీటీని చెల్లు నాయించి అందుకు గ్రహావేలుగా మీజడ్డ మేకుం రకడులు త్రచ్చకునేలాగునన్నూ వబ్బకున్నా ము గనుక సదరు మీ మరతుల ప్రకారం ఎ. తమాత్ రేకుండా జరిగింభ గంజారము. ఇది సమ్మరిని బ్రాయించి ముచ్చిన ఖరారునామా సనద్

ರ್ತ30 ಆಸಕ್ಷು ೧೮४3 ಭಂ॥ డి။ ఖానోజిగామర్పు జమీన్ చారు జాలమూడింైగే రామ ۽ మజైబర్, సర్కార్ రాజమండి అనిఖన్నది. మొహ-ర్ ఉన్నది.

వట్టిం కృష్ణశాస్త్రుల్లు పాడ్ష్యి వాలు. వెంకటి రామన్న సాష్ట్రికాలు. ఆమ్లారి శివయ్య సాడ్ష్మవాలు. కొండేగుల కన్నయ్య సాక్ష్మివాలు.

ఇందుకు సాములు.

హేజీము నెంక్ బాయుడు, అమైజీ సాడ్టీ కాలు ఆగి తృన్న వి. పీరంటారుకను చెన్నూరి. మల్లన్న జాస్టూరీ ఆస్టింగ్నది.

(ఆస్థలునుంచి నఖలు)

Letter from H. A. Ayyar, Esq., I.C.S., Estate Collector, Bezwada, to the Secretary to the Madras Estates Land Act Committee, Madras, dated 3rd January 1938, R.C. No. 2/Est./38.

The Court of Wards has called for from me information required by your committee and it was submitted to it from this office yesterday. I submit to you herewith a copy of my report to the Court of Wards on the subject.

#### EXCLOSURE

Letter from H. A. AYTAR, Esq., I.C.S., Estate Collector, Bezwada, to the Secretary to the Court of Wards, Madras, dated 2nd January 1938, D. Dis. No. 425 Est. 37.

[Court of Wards—South Valluru Part I Estate—Wards' Estates—Information required by the Madras Estates Land Act Committee—Report. Reference.—Court's reference No. 4927/37-1, dated 16th December 1937.]

There are 25 villages in the estate, 2 of which were agraharams. The two agraharams are being treated as estate villages since the Estates Land Amendment Act of 1936. Tadigadapa, a village in Bezwada taluk was a recent acquisition to the estate by purchase from the Zamindar of Sanivarappeta during the management of the estate by the Court of Wards during the minority of the present minor zamindar's father. All rents are in cash and there are no rents in kind. A separate statement showing the rents prevalent in the various villages is enclosed. The rents settled during the settlement were introduced in 1918 and have been in force since then in all the villages except Tadigadapa where survey and settlement operations were made in 1932 and the rents settled in the settlement came into force from that time. The two agraharams referred to above were surveyed along with the other villages but no record of rights was prepared for them. The presettlement rates also are given in the statement and information is not available from what time the rates were in force and about their prior history. Rents have not been enhanced ever since in any of the villages under the provisions of the Estates Land Act.

- 2. Cesses at 10½ pies in the rupee are being collected in all villages. This is half the rate of cesses payable by the Estate to Government.
- 3. There are tanks only in Koppaka tana villages. Ellore taluk and the estate gets separate water-rate for irrigation of lands classed in accounts as dry. For mamul wet lands a consolidated wet assessment is charged as in Government villages. A statement showing the amounts spent on each of these tanks is separately furnished. They are maintained in proper condition. In Boddapadu, Tadigadapa and Vallur villages of Vallur tana the estate maintains irrigation channels connected with the Kistna delta system. The amount spent on them for repairs is noted in the statement. They are in proper condition. An extent of 17.57 acres of tank-bed land has been assigned, details of which are given in a separate statement annexed.
- 4. An extent of 2,096.77 acres has been assigned on pattas, details of which are given in a separate statement annexed.
- 5. Village accounts in the forms prescribed by Government are being maintained in all the villages.
- 6. A separate statement showing the demand and collection in each village for fasli 1346 is enclosed.
- 7. A separate statement showing the total number of pattas in each village, the number of cases in which pattadars sublet the lands and the amounts for which the lands are sublet is enclosed.
- 8. There are no mokhasas (other than the two villages mentioned above) agraharams or shrotriyams in the estate. There are inams in some of the villages paying kattubadi ranging from 9 annas to Rs. 4 an acre. A cess called gattutumulu cess of Re. 0-9-41 an acre is levied on wet inams in Koppaka village to cover the costs of the estate for repairing irrigation tanks and channels.
- 9. There are no reserved forests. There is an unreserved forest of 581.99 acres in Koppaka, the produce and the grazing right of which are leased out every year. In Navepothavaram there is an unreserved forest and it has been included in the lease of the village. No forest fees are separately collected. The forests consist of scrub jungle and small trees and bamboos.

10.--

								ACB.
Home farm land		•••	•••	•••	•••		•-•	67-65
Inam garden			•••		•••	•••	***	49.67
Tamarind tope	•••		***	• • •	***	•••		1.83
Polo ground	***	•••	•••	•••	***	•••		9-60

All these are old cases. There is an extent of 253.40 acres in different villages purchased by the estate in sales for arrears of rent in the absence of independent bidders.

11. The survey was made by Government in 1912 in all villages except in Tadigadapa which was made in 1929. Record of rights was also prepared. No sanads or other historical documents are available. They may be available with the North Vallur Zamindar who belongs to the elder branch. The estate was under the management of Court of Wards for 15 years during the minority of the present ward's father and has been now so for 13 years. The village acounts the irrigation tanks and the unreserved forests have been maintained in the best possible condition under the court's management. During the survey and settlement operations conducted by Government due notice and every opportunity was given to the ryots to have their say and represent their rights and grievances and they were fully considered and first orders were passed by the settlement officer to the entire satisfaction of the tenants.

### Statement showing the rates of rents.

	Serial number and name of vills	ige.	Existing rates of rents.	Previous rates of rents.				
	(1)		(2)	(8)				
			Vallur tana.					
1	Vallur		Dry Rs. 3	Dry Rs. 2-11-0.				
•			Zareeb rate Rs. 4 in addition to dry rate.	Zareeb rate Rs. 4 in addition to dry rate.				
2	Dovarapalli	••	Dry Rs. 2-11-0 to 3 Zaroeb rate Rs. 12-5-0 in addition to	Dry Rs. 2-11-0. Rs. 12-5-0 in addition to dry rate				
			dry rate.					
3	Boddapadu		Dry Rs. 2-10-0 to 7-7-0	Rs. 2-10-0 to 7.				
_			Zareeb Rs. 6-12-0	Rs. 6,				
			Mamul wet Rs. 11-5-0	Rs. 11.				
4	Tadigadapa		Dry Rs. 3-8-0 to 4	Rs. 2-14-0 to 3-4-0.				
	,9		Wet rate Rs. 6 to 6-4-0	Rs. 6-4-0.				
5	Navepothavaram	• •	Dry Re. 1 to Rs. 2-8-0	Dry not available. No.				
	_		Koppaka tana villages.					
1	Koppaka		Dry Re. 0-6-0 to Rs. 4-4-0	10 annas to Rs. 3-5-0,				
			Wet Rs. 3 to 16					
2	Bhogapuram	• •	Dry Re. 0-10-0 to Rs. 3-10-0	8 annas to Rs. 1-13-0.				
			Wet Rs. 3-4-0 to 8	Rs. 5-8-0 to 9-12-3.				
3	Singavaram	• •	Dry rate Re. 1 to Rs. 3	Dry Re. 1-10-9 to Rs. 4-4-6.				
			Wet rate Rs. 5 to 7-6-0	Wet Rs. 4-13-9 to 10.				
4	Kottapalli	• •	Dry rate Re. 0-8-0 to 1-8-0	Re. 1 to 1–2–0.				
	- (C) 14 (11 )		Wet Rs. 3-2-0 to 4-2-0	Rs. 3-2-0 to 4-2-0. Rs. 5-8-0 to 10.				
5	Rajupeta (Delta village)	••	Dry rate Re. 1-2-0 to Rs. 6-12-0	Re. 1-4-0 to 1-6-0.				
	S. tarastala (		Mamul wet Rs. 5 to 7-12-0	Rs. 5 to 8-8-0.				
0	Satyavole ( ,, )	• •	Dry rate Re. 1 to Rs. 2-14-0	Re. 1 to Rs. 2-4-0.				
7	Satrampadu		Dry Rs. 1-8-0	4 annas.				
•	pattampace	• • •	Wet Rs. 5	Rs. 2-8-0.				
9	Gavaravaram		~ - D 0 3					
•			Mamul wet Rs. 10	Not available.				
			Wetrate on dry lands Rs. 8					
9	Kavagunta		Dry rate Re. 0-8-0 to 1-2-0	6 annas to Re. 1-8-0.				
			Wet rate Rs. 3-2-0 to 4-2-0	Not available.				
			<del></del>	Rs. 23-12-0.				
			ment.					
		Va	llamannadu tana villages—Delta villages.					
1	Vadlamannadu		6 annas to Rs. 3 per acre	Re. 0-12-6 to Rs. 2-12-0.				
	Mucherla		8 annas to Rs. 2-8-0 per acre	Re. 1 to Rs. 4.				
	Muchiligunta		Re. 1 to Rs. 3 per acre	Re. 1 to Rs. 3.				
	Kavipuram		Re. 1-2-0 to Rs. 4 per acre	8 annas to Re. 1-4-0.				
	Gandram	٠.	Sannas to Rs. 3 per acre	10 annas to Rs. 2-10-0.				
	Nagavaram		Re. 1-2-0 to Rs. 2-12-0	Re. 1 to Rs. 2-14-0.				
-			Rs. 4-8-0, 6-12-0 and 7-12-0 per acre for some cases.	Rs. 4-8-0, 6-12-0 and 7-12-0.				
7	Mukkollu		6 annas to Rs. 2-14-0 per acre	7 annas to Re. 1–1–0,				
	Kudur	• • • • • • • • • • • • • • • • • • • •	10 annas to Rs. 3-4-0 per acre	14 annas to Rs. 3.				
	Konkepudy	••	6 annas to Rs. 4-2-0 per acre	15 annas to Rs. 3-12-0.				
	Kottapudy-dry village		8 annas to Rs. 2-0-9 per acre	8 annas to Re. 1.				
	Bahussainpalem		Re. 1 to Rs. 3 per acre	Re. 1 to Rs. 2-10-3,				
	· ····· · · · · · · · · · · · · · · ·		<del>-</del> ·					

# Statement showing tanks and other irrigation sources.

	Amannt a											
	Name	of villa	ge.			Name of irrig	Amount s from faslis to 13	133	Ĺ			
			,							rs.	A,	P.
Koppaka						Devudu koneru (fr	esh wa	ter ta	nk).	1,160	0	0
ezo bharra	•	••	••		•••	China tank				1,905	5	4
						Pedda tank			• •	2,411		11
						Nallagunta		• •	••	360	10	6
						Hasankhan tank		• •	• •	1,404		11
						Venkatraju tank			• •	258		
						Tummala cheruvu		• •	••	339	_	0
						Ravula tank			• •	1,390		6
					•	Kollakunta		• •	• •	257	0	-
						Veeramma tank	• •	• •	• •	442	_1	8
				•		Pulicunta		• •	• •	685	7	0

# Statement showing tanks and other irrigation Sources—cont.

### Koppaka tana villages-cont.

Name o	f villag	je.		Fame of irrigat		Amount spent from faels 180 to 1846,					
								34.	<b>A</b> .	P.	
Koppa	ka-0	ons		Komatikunta Ellubhotla tank	••	**	••	1,371 905	18	9	
						hannal -	••	•	å	0	
				Tammileru, irrigat Ramagundla tanl	IOT C	nemier i	168L	1,649	ש	υ	
				Tammileru supply	ahani	vej ARTATAŤII	-	7.i09	:5	5	
Dhogonymen				Zangamkunta			••	1,424		ő	
Bhogapuram	• •	••	•••	Pandulapati tank	••	••	••	767		8	
Q:					••	• •	••	500	8		
Singavaram	• •	• •	• •	Vissayakunta	• •	- •	• •		_	11	
77 1				Booramma tank	••	• •	• •	130	0	0	
Kavagunta	• •	. • •	• •	Pedda tank	••	••	• •	666	6	6	
				Javvajivarigunta	• •	• •	• •				
Gavaravaram	• •	• •	• •	Pedda tank	• •	• •	• •	201		7	
Kottapalli			••	Karra tank	• •			600	0	0	
				Gangadevikunta	• •	• •	• •	515	0	0	
				Gaddamkunta				408	7	4	
				Jagadala tank	• •			216	3	6	
				Chuttukunta				188	4	8	
				Chintalacheruvu							
				Kammaragunta							
				Viswajikunta		• •					
				Perugukunta	••	••	• •		12	0	
						Total	••	27,328	7	5	
				V allur tana village	7.						
1 Vallur		••		Irrigation channel		••	••	314	10	0	
2 Boddapadu				Do.				1,712	7	0	
3 Tadigadapa	••	• •	• •	Do.				1,652	1	2	
4 Do.	••	••	••	Charitable tank	••	• •	• •	54	10	3	
						Total	••	<b>3,</b> 733	12	5	

# Statement of waste lands and tank bed lands assigned.

	Number a	nd name	of the v	lliage.			Extent of waste land assigned.	Extent of tank bed lands assigned.
							AOS.	ACS.
			V	adlamo	ınnadu to	ma v	rillage <b>s</b> .	
1	Vadlamannadu						17.93	••
2	Kavipuram						••	
	Muchiligunta						13-26	••
4	Mucherla						9-22	• •
Б	Gandram						1.71	
6	Mukkollu				- •		12.48	
7	Kudur	••					17.07	
8	Konkepudy						145-27	
9							1.74	
10	Kottapudy		• •				115.27	
11	Bahussainpalem	••			••	• •	4-32	••
					Total		338-26	1.75
				Vallur	tana vill	ages.		
1	Vallur						0.10	
2	Devarapalli				••	•••		• •
3	Boddapadu						17.78	
4							-	••
5	Navapothavarar	n.,	••					• •
					Total	••	17:88	••
			E	Coppak	a tana vi	llage	s.	
1	Koppaka						124-67	15-82
2	Bhogapuram	•••			••		742.10	
3		• •					6.68	
-	Kottapalli	• •	• •	••	••	•	69-50	••
Ē	•		••				14.32	••
e			••				783-35	
7			•	•••	••		••	
8				••	• •	•	••	
	Gavaravaram	••	••	••	••		••	••
		• •			Total	••	1,740-62	15-82
				Gra	nd total		2,096-77	17.57

# Statement showing the demand and collection of fasli 1346.

		Deman	Collection,									
							RS,	4	. P.	RS.	<b>A.</b> :	P.
South Vallur							14,705	4	5	14,561	4	5
Devarapalli			• •				17,639	9	2	16.942	3	ŏ
Beddapadu							6,926	14	. 5	6,899	7	•
Tadigadapa							5,533	2	0	4,510	2	
Navepothavara	m		• •		••		900	0	0		-	
				•	Total		45,704	14	0	42,913	2	2
Koppaka				• •			22,340	2	11	20,942	6	6
Singavaram	••						2,596	0	4	2,428	7	ıĭ
Bhogapuram							3,338	9	3	3,078	11	-8
Kottapalli							1,727	9	7	1,360	ī	3
Satyavole							10,525	11	10	10,117	5	ì
Rajupeta							2,705	7	4	2,665	2	11
Kavagunta							3,697	14	6	1,090	4	8
Gavaravaram							886	3	11	746	0	8
Satrampadu	• •	••	••	••	••	••	605	8	0	311	10	1
					Total		48,423	3	8	42,740	2	9
Vadlamannadu							4,382	11	7	4,373	11	3
Gandram		••			••		935	15	5		15	5
Mukkollu				• •			3,928	8	8	3,370	5	9
Nagavaram		• •	• •		••	• •	27	5	0	27	5	0
Kavipuram	• •	• •		• •		••		12	3	545	10	10
Konkepudy	••	• •	••	• •	••	• •	2,924		10		15	8
Kottapudy	• •	• •	• •	• •	* *	• •	1,163		10	1,065	9	3
Kudur	• •	••		• •	• •	••	1,150		8		10	4
Muchiligunta	• •	• •	• •	• •	• •		541	_ 4	3	515	0	11
Mucherla	••	• •	• •	••	• •	••		15	6	528	2	3
Bhussainpalem	••	••	••	••	••	••	262	0	6	262	0	6
					Total	••	16,458	12	6	15,503	7	2
				Grai	nd total	••	1,10,586	14	2	1,01,156	12	1

Statement showing the number of pattas in each village and the number based out with the amount of the lease.

	Serial number and	d паш	of vill	Age.		Total number of pattas.	Number of pattes leased out.	The amount of the lease.
						Vadiama	nnadu tana.	
2 3 4 5 6 7	Gandram Nagavaram Mukkollu Kudur	••	•••		••	670 81 111 83 190 18 446 210	200 30 31 15 40 2 100 60 225	Six to nine bags per acre. Five to seven bags per acre. Six to eight bags per acre. Five to seven bags per acre. Six to eight bags per acre. Six to eight bags per acre. Six to nine bags per acre. Six to nine bags per acre. Four to eight bags per acre. Four to eight bags per acre.
	77 (1	m	••	••	••	88 59	20	Five to eight bags per acre.
						Valle	r lana.	
2	Devarapalli . Vallur . Boddapadu . Tadigadapa .	•	••	••	••	226 185 282 216	10  53	Rs. 15 an acre For dry lands a rate of Rs. 8 to Rs. 15 per acre.
						Корра	k <b>a t</b> ana.	
							PER CENT.	
2 3 4 5 6 7 8	Bhogapuram Kottapalli Kavagunta Gavaravaram Satrampadu Satyavola Rajupeta	•			•••	823 197 80 97 42 2 312 220 138	25	Twenty-five per cent of the pattadars lease out their lands and they get five to six bags per acre of paddy in the case of wet fields, 8 annas to 12 annas per acre in the case of dry lands and Rs. 10 per acre in the case of zarib lands.

# Memorandum by the Zamindar of Punganur, dated 6th January 1938.

Rates of rents prevailing in the Punganur estate villages.

	Dry lands.		Wet lands.		Derranden and den	Ī	
	Dig inites.		Web lands.		Dry garden and dry bavadi lands.		Wet garden and wet bayadi landa.
	RS. A. P.		RG. A. P.		RS. A. P.		BS. A. P.
1	4 7 2	1	13 5 4	1	12 3 7	1	17 12 6
2	4 5 4	2	12 3 7	2	11 13 8	2	16 4 9
3	4 3 7 4 1 9	3	11 1 10	3	10 5 11	3	14 13 0
4 5	4 1 9 4 0 0	4 5	$\begin{array}{cccc} 10 & 0 & 0 \\ 9 & 7 & 2 \end{array}$	4 5	8 14 3	4	13 6 4
6	3 14 3	6	8 14 3	6	7 12 6 7 3 <b>6</b>	5 <b>6</b>	12 3 6
7	3 12 6	7	8 5 4	7	6 10 8	7	11 13 8 11 1 9
8	3 10 8	8	7 12 6	8	6 1 9	8	10 5 11
9	3 8 11	9	7 3 7	9	5 14 10	9	10 0 0
10	3 7 1	10	6 14 3	10	5 8 11	10	8 14 3
11 12	3 5 5 3 3 7	11 12	6 10 9	11	5 5 4	11	8 2 4
13	3 3 7 3 1 9	13	$egin{array}{cccccccccccccccccccccccccccccccccccc$	12 13	$\begin{smallmatrix}5&0&0\\4&7&2\end{smallmatrix}$	12	7 12 6
14	3 0 0	14	5 8 11	14	$\begin{array}{cccccccccccccccccccccccccccccccccccc$	13 14	7 6 6 6 10 8
15	2 14 3	15	5 5 4	15	3 14 3	15	6 10 8 5 14 10
16	2 12 6	16	500	16	3 11 3	16	5 8 11
17	2 10 9	17	4 14 3	17	3 5 4	17	5 0 0
18	2 8 11	18	4 10 9	18	3 0 0	18	5 3 0
19 20	$\begin{array}{cccc}2&7&2\\2&5&4\end{array}$	19 20	$\begin{array}{cccccccccccccccccccccccccccccccccccc$	19	2 15 5	19	4 7 2
20 21	2 3 7	20 21	4 0 0 3 14 3	$\frac{20}{21}$	2 14 3 2 12 6	$\frac{20}{21}$	3 14 3
22	2 1 9	22	3 5 4	22	2 7 2	22	3 12 6 3 11 3
23	2 0 0	23	3 1 9	23	2 6 0	23	3 10 8
24	1 14 3	<b>24</b>	2 12 6	24	2 5 4	24	3 5 4
25	1 13 4	25	2 10 9	25	2 3 7	25	2 15 5
26	1 12 6	26	2 15 5	26	2 1 9	26	2 12 6
27 28	1 10 8 1 8 11	27 28	2 5 11 2 3 6	27 28	$\begin{smallmatrix}2&1&3\\1&13&4\end{smallmatrix}$	27	2 5 11
29	1 7 2	29	1 7 8	29	1 13 4 1 12 6	28	2 3 6
30	1 5 5	30	0 11 10	30	1 10 9		
31	1 3 7		<b>V</b> - <b>U</b> - <b>V</b>	31	1 7 9		
32	1 2 9			32	1 1 10		
33	1 1 10			33	0 11 10		
3 <del>4</del>							
35 36	0 14 3 0 12 6						
30 37	0 11 7						
38	0 10 9		ن .				
39	0 8 11						
40	096		•				
41	0 7 1						
42 43	$\begin{array}{cccc}0&4&9\\0&3&7\end{array}$						
43 44	0 2 4		,				
45	0 1 2						

Dry crops.—Ragi, sajja, chama, horsegram, kandulu, beans (Anapa), groundnuts and jonna.

Wet crops.—Paddy, gidda-ragi, sugarcane, wheat, jonna and betel.

Dry crops depend only rain. Wet crops are irrigated by water from rainfed tanks and wells.

In this estate the rent is not paid in kind. This estate was surveyed and settled between 1802 to 1805. The rates settled in 1805 were reduced in 1824 and these reduced rates are being adopted from 1824 till now.

- 2. No customary levies or cesses are being collected in this estate.
- 3. There are nearly 1,337 tanks in this estate of which 1,143 are dasabandham tanks. The major sircar tanks are very few and they are being repaired whenever found necessary. The remaining are minor ones whose capacities range from 15 days to two months, whose repairs also are attended to whenever necessary. The tank beds in general have not been assigned. Such assignments are very rare and few and not extensive.
- 4. The term "waste land" has not been defined in the Revised Estates Land Act. There have been assignments of banjar lands, khanigi lands and bought-in lands, etc. Request clear instructions for the information required.
  - 5. Accounts maintained by village officers for Revenue Administrations-
    - (1) Chengavarise or cultivation account.
    - Chengavarise or cultivation account.
       Adangal.—It contains all paimash numbers, dry, wet, dry bagayat and wet bagayat in seriatum. The total extent of each paimash number, its rate and assessment and the extent and assessment of land under each ryot's occupation, tirvajasti and fasal-jasti extent and assessment, banjar extent and assessment, etc., details are contained in this book in respect of each paimash number.
       Kulavari.—The particulars of each holding are contained in this account.
       Ferist.—It contains eist particulars which each pattadar has to pay.
       Banjarpatti.—This is a list showing banjar extent and assessment in each holding and reasons for keeping the land banjar and why remissions are recommended and the proprietor's orders thereon according to its merits.

    - according to its merits.

      (6) Khanigi adangal.—Same as No. 2 but in respect of khanigi lands.

      (7) Khanigi kulavari.—Same as No. 3 but in respect of khanigi lands.

      (8) Khanigi peirist.—Same as No. 4 but in respect of khanigi lands.

      (9) Statement of tanks water-supply for each village.
  - (10) Statement of temples and as regards services therein for each village.

  - (11) Fouthi-patti.
    (12) Basti-becharak.—Statements showing the inhabited and uninhabited majaras.

  - (13) Statement showing the several village offices and the names of office holders.
    (14) Vasul bakies individualwar demand, collection and balance statements.
    (15) Sistupatti.—It shows the particulars of rents the zamindar has to pay or forego for home-farm or khanigi lands.

(16) Mujarapatti.—It shows the amounts of rents, etc., remitted as compensation for estate services, etc. (17) Beriz statement.—It shows the consolidated beriz figures of each village. (18) Jamabandi beriz goshwara.—Contains the beriz arrived at under each head in jamabandi. (19) Khanigi ayacut statement.

- (20) Baki-patti.—It shows the individualwar balances of cist to be collected.
  (21) Receipt book.—It contains duplicate receipt forms supplied to village headmen for use in making rent-

(22) Tandal.—Day-book maintained by village headman.
(23) Irasalnama.—(Remittance list).

- 6. As per fasli 1344 demand, collection and balance of the estate-

					Demand.			Collect covered t mont n	y a	ttach	Balance.		
					RS.	A.	P.	RS.	A,	P.	RS.	Δ.	P.
Ayan				٠.	97,461	6	7	96,601	14	6	859	8	1
Khapigi					39,706	13	11	18,122	8	4	21,584	5	7
Jodi					11,649	8	3	5,021	13	7	6,627	10	8
Quit-rent					9,414	5	9	5,134	0	8	4,280	5	1
Road-cosa	• •	• •		• •	3,964	8	6	1,527	15	11	2,436	8	7
			Total		1.69.198	11	n	1.28.408	Б	0	25.788	R	Ω

It will be a big register to furnish villagewar details.

- No account is maintained in the estate regarding the sub-letting of patta lands by pattadars.
- 8. The same rates as shown above prevail in shrotriyam villages, etc.
- 9. The Forest Act is not in force in this estate. The estate forest contains timber, fuel and scrub jungle. There are valuable timber trees and bamboos.

#### Grazing fees scale.

Estate local-

At 4 annas per gost.

At 1 anna 6 pies per sheep. Cows, bulls, buffaloes and calves—local cattle—are not being charged.

Foreign (out-side the estate)—

At 5 annas per goat.

At 2 annas per sheep.

For foreign cattle—
At 4 annas per cow, bullook or bull.
At 8 annas per buffalce.
Calves are not charged.

- 10. This estate was surveyed and settled in the years from 1802 to 1805. It was again surveyed as private survey through Government Agency in 1914 and no settlement was made.
- 11. The extent of zamindar's private land in this estate will be about 500 acres. It is not of recent origin but it is very old.
  - 12. Authentic copy of sanad has been filed in High Court.

#### Memorandum by the Proprietor, Voletivaripalem, Kandukur taluk, dated 6th January 1938.

నెల్లారు జిల్లా కండుకూరు తాలూ కా వలేటిజారిపాలం, విశ్వనాధ పురం గ్రామముల ప్రాథలుటరు (వాసుకున్న జవాబు. తాము పంపించిన 74/37 కాన్పిడెన్రియర్ నోటీనుకు జవాబు.

- (1) A వలేటివారిపాలెం గానుం చుండి యన్ట్రేటులోనుండి 1900 సంవత్సరములో మా పూర్వీకులవలన కా నుగోలు వాయబడి నా స్వాదీన ఆనుభవములో పున్నది. ఈ గామము గాని భూములు కొంత తెల్ల భూమిన్ని, కొంత ారగడ భూమిన్ని, కొంతపాటి భూమిన్ని కొలిగితున్నది. మెట్టీ భూములలో జోన్న, భల్వ, ఆరుక, [సల్తె, ఆముదాలు, ెంసలు, కండులు, ఇనుములు చండుతవి. యా భాములకు య. 1 కి రూ 0-10-8 మొదలు 1-10-8 లువరకు తరం కరిగి భున్నది. తోట భూములలో సజ్ఞ, రాగి, మిర్యం, పాగ, భల్లి, గౌనుసు తయిర్లు ఫరింపు ఆవుతవి. యిరుగారు భాఖ్య ఆధారం యా భూములకు య. 1 కి యిరుగారుకు రూ 2-10-8 మొదలు 5-8-0 లు వరకు శాస్త్రులు శరిగిభున్నవి. బాగు ఆథారమున మాగాణి భూములు కొన్ని త్రన్నవి. వీటిలో సన్నవరి ములకారిక్, కేసరి. రెండు కార్లుకుండు భాములు ఆయిఖన్నవి. పీటికియ. 1 కి రూ 6-10-8 లు మొదలు రూ 8 గావరకు 8 + 2లు ಕರಿಸಿವುನ್ನವಿ. ಯಾ ಸ್ರಾಮಮುಲ್ ವರುವು ಅಥಾರಮುನ 20 ಯಾಕಗಮುಲು ಮಾಗಾಣಿ ಭಾಮಿವುನ್ನದಿ. ದಿನಿತೆ ಯ. 1 ತಿ రూ 5-5-4 లు  $1 au_2$  కల్పిత్రన్నది. చెరుత్ర మంచి స్థితిలో తృన్నది.
- $m{(1)}$   $m{B}$  విశ్వనాథవుం కాళహన్షి యస్ట్రేటుగానుండి  $m{1915}$  సంవత్సరం కోర్టు యాలములో కొనుగోలు చేయఒడి 1924 సంజక్సరము లగాయతు నా స్వాధీగముళా ఖండిఖన్నది. యా గ్రామముగా కొన్ని య్యర భూ ములున్నూ, కొన్ని  $^{\circ}$ గడ భూములున్నూ భన్నవి. యా భూములలో జొన్న, భల్వ, ఆరుక, ఆముదాలు,  $^{\circ}$ వసర, కరిగె, నీరి, పాగె, మిర్యం యా మైర్లు ఫరిస్తుం. యా ్గాములో మెట్ట్ర తరం య. 1 కి గూ 0-10-8 బాముడ లు రూ 2-10-8 లు కరకు తరములు ఖన్నవి. యాగ్రామములో రెండు చెరుఖలున్నవి. కొద్ది రోజుల కొందట రూ 4,000 లకు పైగా రివేరీ చేయబడి మంచి స్థితిలో భన్నది. చెరువుల్టిండ మాగాణి భూములు సన్నవరి మూల కారికీ, కేసరి పైర్లు ఫర్సురి. ఈ మాగాణి భూములకు శిస్తు యూ. 1 కి రూ. 1-10-8 లు మొదలు రూ. 13-15-4 లు వరకు తరను శరిగుత్రన్నది.

యా రెండు (గామములలో భండు శిస్తుల యిప్పటికి సుమారు 5, 6 వండల సంవత్సరములకు పూర్వము యేర్పరచబడిన $2\pi$  భున్న  $2\pi$ . యా (గామాడులలో ఛాన్యము మక్తాలు లేభు.

- (2) శిస్తున్నూ ల్యాండు  $\overline{v}$ న్ను భలేరాయ సించారి రూనుంత ప్ప చేరే యితర సెన్సులు ఉమ్మన్ని లేఖ.
- (3) వలేటివారిపాలెంలో ఒక చెరుభన్నూ, 40 భాభలున్నూ వాగునీరు పూటవల కాలువలబ్వారా నేరుగా పారుదలలున్నూ భన్నవి.

విశ్వనాథపరం గామములో రెండు చెరుత్రలు పీటికి ప్రావమిటరువారు రూ 4,000 లు ఖర్చపెట్టి మంచి స్ట్రీతికి లేబడి భన్నవి. చెరుత్ర లోట్లు సాగుబడికి యిచ్చిత్రండలేదు.

- (4) ಸಲೆಟಿವಾರಿವಾರಂ, ವಿಕ್ಸನಾಧಪುರಂ ಸಾಮಾದುಲಪ್ 100 ಯ ಕರಮುಲು ಸಾಗುಬಡಿಕೆ ಯುವ್ಯಬಡಿನವಿ.
- (5) రివిస్యూ విశారణకారకు బోర్డు స్టాండింగు ఆర్డరుల  $\lfloor \pm \pi$ ారం భంచవలసిన యావత్తు  $\sqrt{3}$  లభలు భంచబడి తున్నవి.

			డిహాండు.	హాసూలు.
			రూ.	రూ.
	ವ ಶೆ <b>ಟಿವಾರಿನಾ ರಂ</b>	401	3,900	1,000
` /	విశ్వనాధఫురం	•••	1,000	500

- (7) మా ్రామములో మెట్ట్ య. 1 కి రూ 4 లున్నూ లోటలు య. 1 కి రూ 20 లు మాగాని య.1 కి రూ 40 లు మాల్లాలు యిచ్చవారు కొద్దిగా భన్నారు.
- (8) మా య్యాట్లులో ఆదిమార్తిపురం కూర్పు జంగాలపల్లె ఆను రెండు లోత్రయములు ఖండిఖన్నవి. సదరు . త్రోత్రియములమీద మారు జూడి మాత్రం బాసూలు ఆగుచున్నది. కమక రేట్ల విషయము మా ఆఫీసులో లేదు.
- (9) ఆడవి పొలం జా స్త్రీగా పున్నది. రిజర్వు చేయుటలేదు. చాస్తిలోనుండి పశువు 1 కి ఆ 8 లు పుల్ల8 మానులు ఆగుచున్నది.
  - (10) స్వంత కమతం భూములు లేవు.
- (11) యా ్గామము స్ప1341,1342,1343,1344 ఫస్టరీలలో ైతులయొక్క గోరిక మైన మా $_4$ పయివేటు స్టేఫునల్ల సోర్వచేయబడినది.

నోటు.—సన్నదులు యేమిస్త్రి లేళు. నేలు సర్టిఫీకేట్లు మాత్రం ఖన్నది. వీటి కాపీలు కండుకూరు, కనిగిరి సబ్ రిజిస్ట్ఫ్ )రువారి ఆఫీసులలోనుండి తెప్పించుకొని చూచుకొనవచ్చును.

# Memorandum by the Zamindarini, Chevendra estate, Bandar taluk, Kistna district, dated 6th January 1938.

తమరు కృష్ణా డిస్ట్రిక్టు బండరు తాలూ కా చేవొండ్ యాస్ట్రేటు జమీంచారుణీగారగు [శారాణీ గురభి వెంకటరత్నమాంట బహద్దరు జమీదారుణీగారికి 1938 వ గం॥ డిగంబరు 8వ చేదిగల > 74/37 కి రు, పంపించిన ప్రహ్నా ప> 88 జవాబుగా పంపుకున్నమనవి:—

# 1. ಕೆಪಂಡ---

- 1. ఈ గామ లోగడ జమిందారుగారికిస్ని రహితులకున్నూ ఆస్తలా విషయమయి కగాచాలు జరిగి బ్రివి కొన్ని లువరకు ఇళ్లబడి బ్రివి కొన్నిలువారివల్ల ఆఫ్లా తీసి వేయి శుస్త్రా పీసుండి విషయములో విచారించి తీర్వ యివ్వవలసి శదిగా దిగువ కోర్టుకు రిమైండుచేయబడగా ఆండుమీడ వీసబడి రేటు విచారణచేయుంచబడి తీర్పు లేకుండా గవర్మ మొంటువారివల్ల 'తీర్పులేకుండా శాంక్ష్ కొచేయించబడిన మామూలు పల్లం భూమికి య. 1 కి రూ 6 లు చెప్పనున్నూ, పుంజ భూములకు య. 1 కి రూ 2 లు చెప్పనున్నూ, సిర్ధార్ణ చేయించబడినది. యివి గాక మిగతా భూములలో కమకం భూములకు య. 1 కి రూ 2 లు చెప్పనున్నూ, సిర్ధార్ణ చేయించబడినది. యివి గాక మిగతా భూములలో కమకం భూములకు య. 1 కి రూ 10 లున్నూ యికర భూములకు య. 1కి రూ 2, 2-8-0, 2-12-0, 5, 7 లు చెప్పనున్నూ, రేట్లతో శేరీ పట్టాలు యివ్వబడినవి. మామూలు పల్లం జాస్త్రీకింద గవర్మ మెంటువారివల్ల విడకా ట్టించబడిన భూమికి రహితులు గవర్మ మెంటువారికి తీర్వ చెల్లించుకొని యస్టేటువారికి భూమి శిస్తు క్రింద రూ. 1 శూర్భన య. 1 కి చెల్లించుచున్నారు.
  - 2. of at .
- 3. యా గామంలో 1 ఫూర చెర్వు, 2 కామేశ్వరి చెర్వు, 3 రాఖుత్తు చెర్వు, 4 జగ్గాయి చెర్వు, 5 గొల్ల సినిగంట, 6 మాలగుంట, 7 ఫూరు చెర్వు, 8 కొత్త చెర్వు, 9 ఆక్బాయి చెర్వు, 10 ఫూర చెరునులు ఖన్న పి. సదరు చెర్వులలో 1, 7, 8 చెర్వులు లోక ఏ బోర్డువారి క్రింద ఖండిఖన్న పి. పీద చెర్వు చేసెండ్ గామ కాఫురగ్లుడు చేసెండ్ పెల్లయ్య ఆనువారికి సౌతు దల్లారు రాజాగారిదల్ల 1383వ ఫసరీ ఆ పాంతమండు కేరీ దట్టా యిద్వబడినదిగాని చెర్వు

్రించానే ఖన్నది. 1 వై సెంబరు చెర్వు 1937 వ సంవత్సరంలో మావల్ల సుమారు రూ 1,000 లు ఖర్చు పెట్టబడిన్ని డిస్ట్ర్మిక్స్ పోర్డువారివల్ల సుమారు రూ 800లు ఖర్చు పెట్టబడిన్ని మరమ్మతుచేయించబడినది. యీ చెర్వులలో చెర్వు గర్భ ములు సాగుకు శేరీ పట్టాలు యివ్వబడి సాగు ఆఖమన్న వి. యేమియు లేఖ.

- 4. లేళ్ల.
- 5. యీ (గామంకు ఆఖసరమయిక  $\overline{r}$  2, 3, 7, 9, 10  $\overline{I}$ ,  $\overline{II}$ , 13, 14 ర్లు రశీడుబొక్కు యుర్పాలు . శామా రెఖలు (వరి సంవర్సరము భండబడుడున్నవి.

			రూ.	⊌,	_ે.	
6.	ರಂಟು	***	7,868	8	5	
	రోడ్డు శాస్స్స	•••	430	4	5	
			8,293	12	10	డిమొండు మొత్తం.

- 7. ಕಟ್ಟ್ ಹಾರ್ಲ್ಲಕ್ಕು ಯಕ್ಸಕು ಸುಮಾರು ಯ 50.00 ಲು ಭಾಮಿ ಯ. 1 ಕಿ 10, 8, 7, 6, 5 ಕುಸ್ತಾಲ ಕೆಟ್ಲ ಕ್ಯಾಕ್ಸಕು ಯುವುಬಹುವುದು.
  - 8. சீத்.
  - 9. లేవు.
  - 10. ಲೆಭ್ರ.
  - 11. గజర్న మంటువారినల్ల సుమారు 10 సంవత్సరముల కొండట యా గ్రామం స్టోగ్స్ చేయించబడినది.

# 2. కొక్పెర్ల—

- 1. యీ గామం యీ య్యేటువారినల్ల 1933 సంవర్సరములో ఖరీడుచేయబడినది. యీ గామం గవ ర్మ మెంటువారినల్ల 1912 సంవర్సరములో సోర్వచేయిందబడి శోటిల్ మెంటువేయిందబడినది. సదరు శొటిల్ మెంటువారి వల్ల రూ 0-8-0, 0-10-0, 0-12-0, 0-14-0, 1-0-0, 1-2-0, 1-4-0, 1-6-0, 1-8-0, 1-10-0, 1-12-0, 1-14-0, 2-0-0, 2-2-0, 2-4-0, 2-8-0 లు చేప్పున యు. 1 కి మెరక పల్లము లకు రోట్లు యేర్పర్సబడినవి.
- 2. లేశు. మేరలు రూ. 1 క ై 3 లు చెప్పన రూ 8-5-4లు వాసూలుచేయబడుచున్నది. యీ ముత్ర ము లోగడ జమించారుగారివల్ల వాసూలుచేయబడుచుండుటువల్ల దర్షిలానుకూడా వాసూలుచేయబడుచున్నది.
- 3. యా గామంలో 1 సంభం చెర్వు, 2 ఫూర చెర్వు, 3 పోలిచెర్ల చెర్వులున్నవి. యా గామంలో ఆమ రకంకు శేరీ పట్టా యివ్వబడిన చెర్వు గర్భములు యేమిన్ని లేఖ.
  - 4. లేవు

				యా.	<b>હ</b> .	⊋.	
6.	ဿ <u>ာ ကြာဆံ</u> ဆာမ်ာ—	రెంటు	•••	535	11	4	
	_	రోడ్డు శాస్పు	•••	29	3	1	
		మేరలు	•••	8	5	4	
				573	3	9	డిపొండు ఆయిఖన్నది.

- 7. శట్టాబార్లు యిశర్లకు సుమారు య 20.00 లు భూమి య. 1 కి రూ 8-6-5 లు బస్తాలు చాబ్బనారేట్లతో కథుర్లకు యొద్దబడుచున్నవి.
  - 8. சீது.
  - 9. சீத்.
  - 10. சீது.

### 3. నేలొండపల్లి—

- 1. ఈ గామం యీ య్యాటువారినల్ల 1933 సంవత్సరములో ఖరీడుచేయబడినది. యీ గామంలో గర్ 1912 సంవత్సములో సోర్వేస్తే కొటిప్ మెంటున్నూ 1932 సంవత్సములో సప్లే మెంటుసర్వియున్నూ గవర్న మెంటు వారినల్ల చేయించబడినది. సవరు సౌటిప్ మెంటువారినల్ల యు. 1 కి రూ 0-6-0, 0-8-0, 0-12-0, 0-14-0, 1-0-0, 1-2-0, 1-4-0, 1-6-0, 1-8-0, 1-10-0, 1-12-0, 2-0-0, 2-2-0, 2-6-0, 2-8-0, 2-14-0, 3-0-0, 3-4-0, 3-6-0 లు మొరక, శల్లములకు రేట్లు యేర్పర్బబడినది. శల్లఫు భూములకు గవర్న మెంటువారికి చెల్లే తీర్పు నైతులే చెల్లించుకోవలసి ఖన్న ది.
- 2. లేవు. మేరలు రూ. 1 కి  ${\bf Z}$  3 లు చొప్పన రూ 4-1-6 లు వాసూలు బేయబడుచున్న  ${\bf Z}$ 0. యూ ముంత్రం లో గడనంచి వాసూ లు బేయబడుచున్న ందున వాసూలు బేయబడుచున్న ందున వాసూలు బేయబడుచున్న  ${\bf Z}$ 0.
- 3. యా సామంలో 1 నాయుడు చెర్వు ఆనే పళ్యంకుంట, 2 గోళ్లమ్మ చెర్వు ఆనే పూర చెర్వు, 3 పూర చెర్వుకుండి పున్నవి. యీ చెర్వులో యే చెర్పు గర్భమన్నూ సాగు నిమిత్తం శేరీ పట్టా యిచ్చికుండలేదు.
  - 4. ಶೆಘ್ರ.
- 5. యీ గ్రామంకు ఆభిసరమయిన 2, 3, 7, 9,10 I, II, 13, 14 ర4డుపోక్కు యీర్పాలు నామాలు పతి సంవత్సరము ప్రంచబడుచున్న 2.

			రూ.	હ.	₫.	
6. యా ౖనామంకు	goen		260	10	6	
_	<del>శాన్సు</del>		14	6	6	
	-మేరలు	•••	4	1,	6	
			· · · · · · · · · · · · · · · · · · ·		<del></del>	
			279	2	6	డిపెుండు ఆయిఖన్న ది.

- 7. ಪಟ್ಟ ಬಾರ್ಟ್ಲ ಯಶರ್ಜ್ಲ ಮಹುರು ಯ. 100 ಉ ಭಾಮಿ ಯ. 1 & 6, 7 ಬಸ್ತು ರಟ್ಲಲ್ ಕಿಲ್ಲ್ ಬ್ಲ್ ಬುಪ್ಪುಬಡುವುದ್ದು ದಿ.
  - 8. లేవు.
  - 9. లేవు.
  - 10. வீது.
- 11. గవర్న మెంటువారివల్ల 1912 సంవత్సరములో స్ట్వే శెటిల్ మెంటుయున్నూ, 1932 సంవత్సరములో సక్కి మెంటు సర్వియున్నూ, చేయించబడినది.

కాబట్టి విశదం నిమిత్తం మనవి బాసుకున్నాను.

Letter from S. Venkateswaran, Esq., M.A., I.C.S., Collector, West Godavari district, Ellore, to the Secretary, Madras Estates Land Act Committee, dated 13th January 1938, R.O.C. No. 5034/37-B-3.

[Reference.—Government Memorandum No. 6055/37 B-1, dated 25th December 1937.]

I enclose a statement in the prescribed form giving the information called for by the Government in their memorandum quoted above.

EXCLOSURE.

Statement giving the information relating to the estate villages of Ellore taluk under the management of the Court of Wards.

구		Rates of	rent	prevai	ling i	n the este	ate villages.	Rate	s of a ₈₅ 0	eament prevaill Tyotwari vi	ng ti Dege	the 8.	Deal	rest		What are	the crops generall raised on.	y		What is	he num	ber of
Names of villages.		Pai	d In	monej	rate	a.	Where rent is paid in	Names of v	villages.	Description of land.	)	inin rate			imur ate,	n Dry lands.	Wet lands.	Manavari landa.	Irrigat nels of	on chan-		Dks.
ì		Description of land.	n	178	num te.	Maximu rate. to.	ım kind,	7												Out of repair.	In repair,	Out of repair.
				1	(a)		1 (6)			1 (0)						2 (6)	2 (44)	2 (66)	1	B (f)	8	(H)
				BS. 4	. P.	RS. A. 2	₽.				32.	B. A.	P.	<b>25.</b> /	A. P.							
								Kop		Balato—Bilors to	lul.							•	,			
1. Koppaka (upland)		Dry Wet Manavari	::	8 0	0	16 0	0 · ··	Vatlur (upl	snd).	Dry Wet Manavari	0		0	1 6	4 0	Groundnut, cholas ragi, redgram	Wet paddy m,	::	₈	::	••	::
2. Bhogapuram (upland)	••	Dry Wet Manavari	•••	0 10 8 4	0		0 :: 	Vatlur	•	Dry Wet Manayari		12 6	0	5	6 0 4 0	and tobacco.  Do.	Do.	••	1	••	••	••
8. Srjugavaram (upland)	••	Dry Wet Manavari	•••	1 0	_	8 0 7 6	8 :: 	Do		Wet Manavari	Š		0	6	6 0 4 0		Do.	••	••	1	2	••
4. Satyavole (delta)	••	D <del>ry</del> Wet Manavari	::	0 12 5 0	0	2 14 7 12	0 0	Pedapadu	(delta).	Dry Wet Madavari	1	2	0	9	8 0 8 0	} No.	Do.		••	2	••	••
5. Rajupeta (delta)	••	Dry Wet Manavari	::	7 (	-	6 12 12 0	8	Pedapadu	••	Dry Wet Manavari	1	2	0		8 0 8 0		Do.	••	••	2		••
								Kotta	palli—N	arayanapur <b>a</b> m 1	etat	ø.										
Kottapalli (up land)	••	Dry Wet Manavari	::	1 0 8 2	0 0	1 4 2	0	Dendulur	••	Dry Wet Mausvari	2		0	4	0 0 7 0		) <u>.</u>	• ••	••	••	8	1
								X	<u>Cavaguni</u>	a—Whole inam	vi∏a	ge.										
Kavagunta	•	. Dry Jareeb tobacco Manavari	· ::	28 1:		25 0 	0	Ramssing	avaram.	Dry Wet Manavari		D 5 2 6	0	8 1	2 0	Groundnut, chod horsegram, cho lam and gingel	)- grown o	Ē.	••	••	2	••

# Statement giving the information relating to the estate villages of Ellore talula under the management of the Court of Wards-cont.

	What ext	ent bed Total rent-	Peshkash or quit-rents	Rates of 1	tates of rent or waram paid by auti- tenants to the ryots in			Particulars of forest area,					Is the Estate surveyed and if so, is the survey a Govern-
Names of villages.	lmade imade amigned i	en roll of the entate				Manawari	Natur	e of forest,	Inthe	.prespara	rally.	What are the	ment or a private survey.
	oullivati		c <b>ili</b> w <b>il</b> e	Dry land.	Wet land,	land.	Reservedi	Unreserved.	Timbers forest.	Fuel forest.	Scrubs jungle.	rates of grazing fees.	
	(4)	(5)	(6)	7 (i)	7 (ii)	7 (iii)	8 (1) (a)	8 (1) (8)	8 (2) (a)	8 (2) (b)	8 (2)( 0)	8 (8)	(9)
	AO.	8. BB. A. P.	din al- P.	38. A. P.				AGS.			ACS.		
					R	oppelles l'É	attitor-Bilai	re-taluli,					
1. Koppalia (uplanti)	15-8	8 22,340 0 0		5' 0 0' to 10 0 0 ger acre.	5 bags to 10 bags per scre.	**	••	57 <b>7</b> -80.	• ••		677·80	Being sold in auction for graving pur- poses every year average income Rs. 400	in about 1912 and Resord of Rights also prepared. Hajupeta and Satyavoie which are delta villages were supplementally
2. Bhogapuram (upland).		8;889r Or O	••	Do.	Deg.	and a	•	••	16	##f		••	••••
<ol><li>Singavaram (upland)</li></ol>	••	<b>2</b> ,596 0 0	• •	Do.	Dice.	441	•••		••	••	••	••	
4. Satyavole (delta)	400-0	00 10,018 0 0	••	Ďo.	8 bags to 8 bags per acre.	••	**	••	••	••	••	**	••••
5. Rajupeta (delta)	8.	04 2,678 0 of	••	Љо.	5 bags to 10 bags per acre.	**	••	••	••	**	••	••	
		40,891/ 0: 0:	5,787 0 10°	•									
					Kottapali	li — Niroyu	нарагат В	an,					
Kottapalii (upland)	••	1,758 0 0	87 6 1	4 0 0 per acre.	4 bags per acre,	***	•••	••			• •	••	Surveyed at the cost of the estate in 1912 and Record of Rights also prepared.
					Minutes	an <del>n Phi</del>	b Inom All	ap.					<u> </u>
Kavegunta		:,698 0 0	8 0 0	••	••	••		••	••			••	Surveyed in 1912 but no Record of Rights prepared on the ground that it is a whole man village.

Memorandum by the Proprietor, Karvetnagar estate, dated 5th January 1938. చిత్తారు జిల్లా, పుశ్వారు డివిజ౯్, కార్వేటి నగరం జమీ౯్లో చేరిన ్రస్టానయిటరు కొండూరు ఔంకట కవ రాజు బాసుకొన్న స్టేటు మీంటు.

రేమి! ఆయ్యా మీరు కుపిన 74/37 కి. ఖ్రత్తు బ్రహిరం యిందు వెంబడి సంపియాండు ప్రేటువేంం ట్లాన్ ఆయ్యా గామాదుల కర్నములువద్ద తయారుచేసి కంపుకొన్నాను. ఆయికే, బ్రక్సికం మా స్వాధీనములో యుండు 71 రు రాజే కుమార వెంకట్ పెరుమ్మా కొజు లకాదర్ కారి కేట మ్మాత్ ముర్ము యున్నది. 72 రు కేతు మాల్ మహారాజుఖరం గామం, చిత్వారు సబ్-కోట్ట్ల ఓ. య్. 71/27 రు, ఇ.పి. 72/34 రుల్లో యాలం అయి ఖత్వారు డివిజ్ ్టీ బోమ్మ రాజఖరంలో నుండు గామాజు వెంకటాజు యేలంలో డెం 9 స్వాధీనములో యున్నది. అయినను ఆ గామం లెక్కడు యిరిసు పేలుడి కంపుకొన్నారు. 78 క రు కేశవకుక్పం గ్రామకుండు మీము 1936 వ సంవత్సరం చిస్తూరులోనుండు 1936 వ సంవత్సరం చిస్తూరులోనుండు 1936 వ సంవత్సరం చేశవేశనాము. ఆయినను కేశవకుక్పం గామం లెక్క్ యును ఇందు వెంబడి కంపుకొన్నాను. ఖమ్మా రు డివిజ్ 724 రు కొమార కొమ్మ రాజుఖరం గామం 1936 వ సంవత్సరం నేమ విక్రయానికి తీసి 1937 సంమ్య నవరుకు 789లో మదాగు బందరు వీధిలోనుండు 28 చెంకట్టూజు చేరను విక్రయించి వేశి నాము. ఆయినను గామం లెక్కలు మావద్ద యుదియున్ను లేదు. గామం యుహారాబార్ కార్వేటినగరంలో యుండు వడివేలు శెట్టి స్వాఫీనములో యున్నది గాన శామందులువారకి కుయి సంగతులు తెలియకర్సుకొన్నాను.

# చిత్తూరు ఇల్లా.

#### భత్తాను తాలూ కా.

ానె 1 రు రాజే కుమార వెలకట ఇరుమ్మాళాజు బహద్దర్ వారి కేట గామం--

1.	ု <del>ခဲ္ပြန္မွဴလာ</del> မတ 🕭	ಕನ್ನ ರಾಜ್	ఫుల్లమ రాజుగారి	<b>కా</b> ్ట్రీస్ ట్రాప్టు,	కొండూ రు	వెంకటశివ రాజుగారు.
----	--------------------------------	-----------	-----------------	-----------------------------	----------	--------------------

	రూ.	⊌.	3.
2. సదరు <del>గామములో వీసికు</del> యిను 100 కి తీర్వ	21	14	Ó
కంబు, రాగి, జాన్న, ఆర్క్లు, భ్ర్వ, మామిడి, కొర్ర, మాగు వైగారా	•		
కయిద్దుకు నుంటలు 100 కి తీర్వ	47	•	<b>:0</b>
పుంజా ఖారిడి పాడుల్ వరిళయురుకు గుంట 1 కె తీర్వ	0	4	41
చెర్పు కాల్ప పాచుత్ జరి ఖయిరుకు డిటా	0	8	9
రాలిడి పాడుల్ శెనిగె, నంగ, మిక్స్, కంద, కావలి, భానుభ్రవైగా			
చయిద్దుకు గుంటు 1 శి తీర్వ	40	7	0
మానవారి శ౧ోగ, వంగ, చింత, కొంతాయ వైగా చయిద్దుకు గుంట			
1 8 005	0	4	0
<b>≭08.—</b>			
కంబు, ాాగీ, జాన్న, మాగు జైగా తయిర్లకు నుంట 1 కి తీర్వ.	ď	4	41
జర్ కాగా సౌరు కుయిట్లకు గుంట కే కే తీర్వ	0	8	9

^{8.} నగది నాడుల్ బారు బేరీజు రూ 100 కి వాక తూచాయయున్న కస్తుక్రయం గుంటులు 10 కి రూ. 0.1-9 వంతుననున్న రోడుబండు రూ. 1 కి యినాం కేసులలో, రూ. 0.1-9 యున్నూ ఆయిక్ శేసులలో రూ 18 లు, 108 వంతుననున్ను ముజీకోషక్ శేస్సు ఆయిక్ కేసులలో 0.0-1 ఓక పయిసు వంతున చేర్పబడుచున్న డి.

4. దురామ్లు గజారాజు తుమ్మప్ చెర్వు దురామ్లు దేవరకొండ పూటకాల్వ	$\left\{ 1\atop 1 \right\}$	దురస్తు.
	1 }	ŧх <del>-</del> ஹ́.

5. _[గామ రయితాధినం పుంజ నుంటలు 14,002-4-0, నంజ నుంటలు 669-7-4, రోటరాంటు సుంటలు రూ. 5-4-12, ఆంత్ర భురజ, నంజ లోట క్కాలు సుంటలు 14,677-0-0.

6.	గామములో	75	1 రు సాగుబడి లెఖ	• • •	1
			2 రు ఆడంగలు చెఖ		2
		ক	10 రు వాడంబడి 7 లెఖ	. •	_
		ह	14 రు డి.ఇ.ఓ. లెఖ		4
		F	15 రు వానూలు లొఖ		5
		ਨ	16 රා භාදිතාව වන		6

రూ. 7. ్రగామము బేరీజూ ముత్రము ... 2,200 8. వాసూళ్ ఆయ్యే ముత్తము ... ... 1,600 ...

9. కట్టాచార్లు నె 300 రు.....

10.	పారాస్టు పొరంజాకు నుంటలు		38,424	12	0	
	ఆనాది బంజరు పాగంజాకు గుంటలు		2,235	9	0	
	తాయఖు ఖంజరు	•••	670	7	8	
	ఆంకు పారంజాకు	•••	86,330	12	8	

- 11. యే సర్వేయున్ను ఆనగా గవర్నముంటు సర్వే కాలేదు. ఇమీకాదారి ఆచారమం క్రకారమం စဴလာသာရီ မလာရွန္ရွင္ပါ.
- 12. ఫారాస్టు వంజ రూ 50 లు.

# 🔁 2 రు కేతుమాళ్ మహారాజపుఠం గాచుం---

1. ప్రాపయిటరు గాది రాజు వెంకటారాజు కొడుకు వెంకట స్పుబమణ్య రాజు మైనర్ గార్డియక్ కర్లి... తంగమ్మ గారు.

•	യ്	υ.	ລ.	
2. సడరు గామములా చెని చయిరు గుంట 1 కి తీర్వ	0	14	0	
పుంజ, కంజు, రాగు, జాన్న, కొర్ర, సూగు, త్రల్వ, వద్దకంది				
వైరా నుంటలు 100 కి తీర్వ	17	8	0	
బాలెడి, మిర్ప, వంగెళెస్గె, కండ కావల్ గుంట 1 కి తీర్వ	0	7	0	
మాణవారి శనిగె గుంట 1 కి తీర్వ	0	4	0	
బాలెడి పాడుల్ పాగగుంట 1 కి తీర్వ	0	10	6	
బాలిడి పాతర్ నీరు పయితు గుంట 1 కి తీర్వ	0	4	4₺	
భంజ, కంబ్లు, రాగి, జొన్న, మాగు వైగారా గుంట 1 కి తీర్వ		4	_	
వరి కుయిరు గుంట 1 కి. లీర _్		8		

3. పాంగలు రెడ్డ చెర్వు 1.
 ఫిన్న క_{ర్} మ్హ చెర్వు 1.
 రెడ్డి చెర్వులా తట్టుకళం 1.
 కట్ట్రకింద భండు శరిశు 1.

4. రయితాధీనం ఫుంజ గుంటలు	8,500	0	0
ර <b>ාස Nobes</b>	• 2,500	0	0
ర్. (నామము బేరీజు	2,200	0	0
6. పట్టాచార్లు	250	0	0
7. పార్వు పారంజాకు	2,932	0	0
ఆనాధి	1,780	0	0
రి. పారాస్టు వరుంబడి	50	0	0
9. బేరీజులా కానూల్ మొత్తం	1,700	0	0
10. గామమం గోర్వే శాలేదు.			

# 78 6 రు కేశవకుప్పం ₍గామం.----

- 1. ప్రాకముటరు, కొండూరు వెంకట శివాలజాగారు.
- 2. సరకు గామములో క $\infty$ , రాగ, జాన్న, ఆర్కు, శ్రంగ్ర్మ, వరి వ $\overline{\Lambda}$ రా పయిద్దకు ఉండి గుంటలు 100 కి తీర్వ రూ 17-8-9 లు.

శాఖాన్ భయితుతు గుంటు 1 కి తీర్వ రూం 0.5-3 లు. మిర్ప, శండా, శాజరి, నెనుాను, దంగ ద్వారాం భయిత్రకు తీర్వ గుంట 1 కి ఆ 7 లు.

- 8. శగది నాడుప్ జారు రూ 100 కి ఒక మామాయు వంత్రువ నున్ను కసభు క్రయం గుంటలు 10-0-0 కి రూ 0-1-9 లు వంతున నున్న రోలు బందు రూ 1 కి  $0-0-10\frac{1}{2}$  వంతునున్ను, యోజుకోవకొ రూ 1 కి 0-0-1 ఒక 2ాను వంతుననున్ను, చేర్చబడుచున్నది.
  - 4. 30 3 30, 1 4x 5.
  - 5. రయితాధీనం వుంజ సుంటలు... 6,000 0 0
  - సాగుబడి లెఖ 1, ఆడంగుర్ 2, వడంబడి 8, ఆవర్గా 4 లు లెఖంతా.
  - 7. గాముము బేరీజా ముత్తము ... 400 0 0
  - 8. కానూలు కాగలది ... 250 0 0
  - 9. కట్టాబార్లు 80 రయితులు.
  - 10. పార్మ్లు వైగా పారంజాతు ... 8,000 0 0
  - 11. యే సర్వయున్న లేదు.
  - 12. కారాన్లు జరులబడి ... 20 0 0

11 Q-PART IV-48

#### Memorandum by the Minor Proprietor (guardian mother Mumrotharamma Garu) of Surendranagaram estate.

చిత్తూరు జిల్లా, పుత్తూరు తివిజకా, నె 4 రు సురేంద్రగరం ఎస్టేటు ప్రాథయిటరుకారైన మైనరు గకాపూడి నెంకటా చలకతి నాయడుగారికి గార్డియ్ కల్లి మునిరక్షమ్మగారు మద్దాను దొస్టేటు ల్యాండ్స్ ఆర్ట్లు కమిటివారి 74/37 కి రు రెటరులాని అంశములకు జవాబుగా పంపుకున్న వివరం.

మెళకట్టు, నగరి పోమ్ట్ల, చిత్తూరు జిల్లా.

్రక్త నాలు.

జవాబులు.

1 గ్రామములో ఏర్పడియుండు పైరువారి తీర్వలు. నేల యొక్క సారము. వ్యవసాయమునకు భండు వస్థగులు.

థాన్యముగా పన్ను చెల్లించినంతట యింత భాగము ప్రాభయిటరు తీసుకుంటాడు. చానిని ఏ విభ ముగా పంచుకుంటాడు.

యీ కేద్యలు ఏ తేదినుంచి ఏర్పడియున్నది. బాని యొక్క చర్మితము.

2 జమీక్ చారువల్లగాని ప్రాత్రియటరువల్లగాని ఆశా రముగా వాసూలు కాబడు మొత్తములు (రుాసు ములు).

3 జలాధారములు చెరుభులు వైగారా యితర జలాధార ములు.

వాటి ఖ్యద్ధారణకు ఖర్చు పెట్టియుండు మొత్తము. చెరుఖ మునకడలో దరఖాస్తుకు యిచ్చిన విస్త్రీ ర్లము.

4 1908 వ సంవత్సరం మొదలు దరఖాస్తుకు యిచ్చి న పౌరంజాకు భూములు.

5 రెబిన్యూ పరిపాలనకుగాను యేర్పరచియుండు లెక్క లు.

රි කාර ුරු න්රික ක්රාාමා

7 ఇశర్లు గుత్తకు విడువగల పట్టాచార్లుయొందరు. ఆల్లా గుత్తవచార్లు రాబట్టుకొను. రేటు లేక మొత్తము.

8 మొఖాసాలు, యినాములు, ఆ(గహారములు, త్రో త్రయములు వీట్లలో ఏర్పడియుండు తీర్వ.

9 ఆడవియొక్క స్వభావము. రిజర్వు యెంత, రిజర్వు లేనిది యంత.

ఆమలులా ఖండు ఫారాస్టు ఫీజాయొక్క రేట్లు.

10 ్రము వేటు భూముల వి $rac{\hbar}{2}$ ర్లుం.

11 ఎస్టేటు సర్వే ఆయిత్రన్నవా లేవా సర్వే ఆయి తుండినయొడల గవర్న మెంటు సర్వేనా లేక బ్రామం వేటు సర్వేనా.

12 షరాలు.

ఎస్టేటు మొక్కం ఫుంజ. ఒకే తరం భూడులు. యొర్రాడ్, మేలైన భూములు లోటలు ్రేక్టముగా పెరుగునుం పైరువారి లీర్వ వార్జి ఆఖతున్నది. ఆది పైరును ఆను సరించి గుంట 1 కి రూ. 0-10-6 మొదలు ఆ 8 లు వరకు భంటున్నది.

థాన్యం తీర్వలు లేదు.

పై తీర్వలు నుమారు 100 సూదక్సరములుగా గామం పుట్టి నది మొదలు కార్జి చేయబడుచున్నది.

ఆయ్ తీర్వై కాసూలు ఖర్చులుకుగాను సాదరువారు రూపాయ 1 కి 2 పైలు సీరు పైరు చేసినడుడి కాస్వు క్రయం ఆని గుంటలు 10 కి రూ. 0-1-9 వంతుక నుమ్మ చేర్చబడుతూ ఖన్నది. రోడ్డు నెస్పున్ను, జా ర్డు నెన్పున్ను గవర్న పుంటువారి ఆవ్యటక్కటి ఖత్తర్వ పై రూపాయ 1 కి ఆ. 1 చేర్చబడుతూ ఖన్నవి.

భాట **కా**ల్వలు, గుంటలు, భాభలు వైగారాలు.

స్థిఖరు లెక్క.. చెప్పటకు వీలులేదు. లేదు.

లేదు.

ఆడంగలు 1, వడంఖడికొ 1, మట్టాదర్లు 1, ఆముమం కాశీ జాపా. 1, మెల్లు కాశీ 1, శండలు 1, రశీమ 1, ఆమ హై 1, యురసాఖు 1.

పైరుయొక్క విస్టీర్ణమును ఆమసరించి రూ 1,500 లవరకు బేరీజు అభ్రమాత్రంది. పూర్తిగా వాసూలు ఆభ్రమా భ్రస్త్వది.

లేదు.

లేదు.

కొండలు, ఆడళ్లలు మంచి స్థితిలోళ్ళన్న దిగాని రిజార్పు లేదు.

ఎస్టేటులాని రైతులుకు వ్యవసాయ పనికుట్లు, సత్తుకకునాను ఆకు, వంట చెరుకులు క్రేగా ఆనాదిగా యివ్వబడుకూ భన్నది. ఇతర గామస్థులుకు సైవాటినిస్త్రీ యింకా ఆరణ్యంలోని మహాసూళ్లను క్రయమునకు యిచ్చేది కర్లు.

లేదు.

లేదు.

గవర్న పొంటువారు సర్వే చేయించే విషయంలో ఆ ఖర్చులు డెబ్బేటు భరించుకొనుటకు శిద్ధముగాఖన్నవి.

ౌకి. వెంకయ్య, విజెంటు.

ామంల పట్టు, 6-1-1938.

#### Memorandum by the Zamindarni, Cherukuru estate, Kandukur taluk.

మ్మచాను డ్యాన్టేటు ల్యాండు ఆక్టు కమిటి స్మెకేటరిగారికి.

ఆయ్యా,

మీరు పంపించిన 1937 వ సం॥ డిసంఖరు 8 వ లేది గల నె 74/37 జి రు రహస్యము నెంఖరు గల మిమారాండం లోపి 11 హంశములకు సంజాయిషి యీరా దిగువ నెమాదుచేయడ్డానినది :----

- 1. (ఎ) ారేట్లు యిండులో ఇక పరచినాము. యీ ారేట్లు ఆనాదినుంచి భిన్నది. వాటినే ఆమలలో పెట్టియాన్నాము. ఈ ఈ మికి ఈ రేటు శెల్లేది ఈ ఈ మికి తే ఇలాధారమువల్ల నీరుపెట్టుకొనేది పూర్వము స్థిరపడియున్నది. ఆ మామాలు జరువుచున్నాము.
  - (బి) వీస బడి రోల్లు ఆమలులోయున్నవి గాని సాలు ఆంకారం బద్ధతి ఆమలులోలేదు.
  - (సి) శిస్తు రేట్లు ఆనాదినుంచి ఆమలులోయున్నవని పైన త్రదహరించినాడు.
  - 2. జమీక్ చారుగారి స్ప్రతయోజనముకు వాసూలుచేనే శాస్పులు యేమియూ లేవు.
  - 3. (ఎ) మా గామములో మాడు చెర్వులు ఓక పూట కాల్వయాన్నది.
    - (బి) చెర్పులు పూటు కాల్ప మంచి స్థితిలా నే యున్న వి.
- (సీ) స్ట్ 1841 వ ఫసీలో రూ 843-1-10 లున్నూ, స్ట్ 1842 వ ఫసీలో రూ 630-2-6 లున్నూ, స్ట్ 1848 వ ఫసీలో రూ 557-11-3 లున్నూ, స్ట్ 1344 వ ఫసీలో రూ 377-5-0 లున్నూ, స్ట్ 1345 వ ఫసీలో రూ 251-14-9 లున్నూ, స్ట్ 1346 వ ఫసీలో రూ 654-8-6 లున్నూ జుమలా రూ 3,314-1-10 లు ఖర్చ పెట్టబడినది. రహితులుకు సౌకర్యముకొరకు ఖర్చపెట్టి మరమ్మతులు చేయుఖడినది. పెద్ద చౌర్వు య 279.21 లు, పూర చౌర్వు య 44.13 లు, య 10.42 లు. వెంగుహలెం చౌర్వు గల్ఫు. యా చౌర్యలు సాగుకు యోగ్యముకాళ్ళ. పూర చౌర్య లోగి సీటివడక భూమితప్ప మిగతాది ఆంతయు యూ గామము మా స్వాధీనమునకువచ్చి సుమారు 30 సంవత్సరములు ఆయి నది. మా స్వాధీనమునకు వచ్చినది మొదలు చౌర్వు కడక భూమిలో రహితులు జీరాయిలీకి ఫట్రా యిచ్చియుండలేదు.
- 4. యీ మెస్టేటులో బంజరు భూములు లేవు. పుల్లరి బీర్లు సుమారు య 2,140.13 లు గలడు. 1908 వ సంవర్సరంనుంచి యింతవరకు ఆమర్కలో చేరినది సుమారు 200 లు. రహీతులకు జీరాయితీ మక్కులేకుండా పుల్లరి బీర్లు పట్టాలో చేర్చి గారు 1 కి రూ. 0-2-8 లు హమ్మన యొవ్వబడుచున్నవి. ఆ భూములకు శాశ్వితపు మమ్మ. సిమిత్తం దరఖాస్తు పెబ్బేయడల ఆశరావ్ హెచ్చు చేటు (పకారం ఆసామీలకుగాని లేక యితరులకుగాని పట్టామీద యొవ్వబడు చున్నవి.
- 6. మా యెస్ట్లేటు గామముమీద గ్రై 1344 వ ఫస్టర్ కిమాండు, రూ 9,328-10-10 లు; వగూలు, రూ 8,741-9-9 లున్నూ; కాకీ, రూ 8,599-14-2 లున్నూ; గ్రై 1345 వ ఫస్టర్ రూ 9,328-10-10 లున్నూ; వగూలు, రూ 10,622 15-2 లున్నూ; కాకీ, మొత్తం రూ 7,698-0-1 లున్నూ; గ్రై 1346 వ ఫస్టర్ డిమాండు, రూ 9,129-3-0 లున్నూ; వగూలు, రూ 8,393-5-1 లున్నూ; కాకీ, రూ 8,901-3-10 లున్ను గలకు. మైనరు యూనాములు గవర్న మెంటు యిచ్చినవి గనుక డిమాండులో మినమాయించినాము.
- 7. ಸಟ್ಟ್ ವಾರು ಬಂಚರು ಕ್ರೂ ಬರ್ಟ್ ಮುಖ್ಬರ್ನ ಸಾರ್ಥ ಸುಮಾರು 20 ಮಂಡಿ ಸಲರು. ಸಟ್ಟ್ ವಾರು ಕ್ರೂ ಬಹ್ ರು ಪ್ರವಾರು ಸ್ಥಾರ್ ಸೆಡಿ ಕೌರಿಯನು.
- 8. మా గ్రామములో మైనరు యానాములు మమారు య 2,152.00 లు ఖన్నవి. ముఖాసాలు శ్[8 cm sm sm] మారు ముఖాసాలు శ్[8 cm sm] మారు ముఖాసాలు శ్[8 cm] ముఖాసాలు శ్[8 cm] ముఖాసాలు శ్[8 cm] ముఖాసాలు శ్[8 cm] ముఖాసాలు శ్[8 cm] ముఖాసాలు శ్[8 cm] ముఖాసాలు శ్[8 cm] ముఖాసాలు శ్[8 cm] ముఖాసాలు శ్[8 cm] ముఖాసాలు శ్[8 cm] ముఖాసాలు శ్[8 cm] ముఖాసాలు శ్[8 cm] ముఖాసాలు శ్[8 cm] ముఖాసాలు శ్[8 cm] ముఖాసాలు శ్[8 cm] ముఖాసాలు శ్[8 cm] ముఖాసాలు శ్[8 cm] ముఖాసాలు శ్[8 cm] ముఖాసాలు శ్[8 cm] ముఖాసాలు శ్[8 cm] ముఖాసాలు శ్[8 cm] ముఖాసాలు శ్[8 cm] ముఖాసాలు శ్[8 cm] ముఖాసాలు శ్[8 cm] ముఖాసాలు శ్[8 cm] ముఖాసాలు శ్[8 cm] ముఖాసాలు శ్[8 cm]
- 9. ఆడులలో నుమారు 500 లు కానులలు పేయుటకు భ్రయాగించును. కండ ఆనే ముళ్ల బీడు ఆడివి నుమారు య 500 లు భున్నది. కానులలు పేయుటకు జీవాల రోట్లు గేజె 1 కి ఆ 8 లు, దూడ ఆ 4 లు, ఆభ ఆ 4 లు, దూడ ఆ 2 లు మేక, గొ రె 1 కి ఆ. 1 చొప్పన కానూలు చేయబడుచున్నవి. ఫారాన్ట్సు ఆసిపించుకొను ఆడవి మా చెంస్టేటులో లేదు.
- 10. స్వంక శంశం భూములు య 20 లు, మాగాని మొట్ట సుమారు య 5 లు. యీ భూములు మేను యెస్టేటు గొగక పూర్వమునుంచి యున్న ది.
- 11. యీ దున్టేటు గవర్న మెంటు సర్వే పద్ధరిమీద దున్టేటువారివల్ల స్రై 1340 ద ఫసలీలో సర్వేచేయనడి ప్లానులు రికార్డులు రయారుచేయించబడినది.

యా డెంస్టేటు ఫూర్వము చుండి డెంస్టేటులో చేరియుండినది. 1903 క సంవత్సరములో ఆ దెంస్టేటుకారివల్ల ఆమ్మ $\pi$  కొనబడినది చు:డి డెంస్టేటుకు సంబంధించినటువంటి సనదులు యీ గామమునకు కూడా కర్తించును. సదరు సనదు కాపి కూకడ్డ లేనందున కంకలేదు.

ವಿ ಕ್ಷೆ ಗಿಂದ ವರನ್ನ.

ాజా వాశరెడ్డి త్రిపురసుందరిమ్మ బహదర్ మన్నే సుల్తాని.

#### Eschosurs.

ెనెల్లూరు జిల్లా, కండుహరు తాలూకా, చెరుకూరు ఉంప్లేటులోని పుట్ట, ములుం, మాగాణి వాద్దులలోని తరములను శెలియచేయు సైటుమెంటు.

ම් <b>වරා ජ්</b> ය	య స్టేటు పొందటు.
మొట్ట భూములలోని తరములుయకరం 1 కి ేటు.	కేబలాధారం యురుగారు ములుం భూములకు తరములు
Rs. A. P.	cx65° 1 8 ි ලිකා.
cx5,800 1.8 0 5 0	Rs. A. P.
0 6 6	8 3 0
0 8 0	8 13 6
0 10 6	යා. දිර 1 දී දී 4 0 0 5 2 0 8 0 0 කරීකා.
0 11 0	5 2 0
30 to 45 as 45 as 45 as 45 as 45 as 45 as 45 as 45 as 45 as 45 as 45 as 45 as 45 as 45 as 45 as 45 as 45 as 45 as 45 as 45 as 45 as 45 as 45 as 45 as 45 as 45 as 45 as 45 as 45 as 45 as 45 as 45 as 45 as 45 as 45 as 45 as 45 as 45 as 45 as 45 as 45 as 45 as 45 as 45 as 45 as 45 as 45 as 45 as 45 as 45 as 45 as 45 as 45 as 45 as 45 as 45 as 45 as 45 as 45 as 45 as 45 as 45 as 45 as 45 as 45 as 45 as 45 as 45 as 45 as 45 as 45 as 45 as 45 as 45 as 45 as 45 as 45 as 45 as 45 as 45 as 45 as 45 as 45 as 45 as 45 as 45 as 45 as 45 as 45 as 45 as 45 as 45 as 45 as 45 as 45 as 45 as 45 as 45 as 45 as 45 as 45 as 45 as 45 as 45 as 45 as 45 as 45 as 45 as 45 as 45 as 45 as 45 as 45 as 45 as 45 as 45 as 45 as 45 as 45 as 45 as 45 as 45 as 45 as 45 as 45 as 45 as 45 as 45 as 45 as 45 as 45 as 45 as 45 as 45 as 45 as 45 as 45 as 45 as 45 as 45 as 45 as 45 as 45 as 45 as 45 as 45 as 45 as 45 as 45 as 45 as 45 as 45 as 45 as 45 as 45 as 45 as 45 as 45 as 45 as 45 as 45 as 45 as 45 as 45 as 45 as 45 as 45 as 45 as 45 as 45 as 45 as 45 as 45 as 45 as 45 as 45 as 45 as 45 as 45 as 45 as 45 as 45 as 45 as 45 as 45 as 45 as 45 as 45 as 45 as 45 as 45 as 45 as 45 as 45 as 45 as 45 as 45 as 45 as 45 as 45 as 45 as 45 as 45 as 45 as 45 as 45 as 45 as 45 as 45 as 45 as 45 as 45 as 45 as 45 as 45 as 45 as 45 as 45 as 45 as 45 as 45 as 45 as 45 as 45 as 45 as 45 as 45 as 45 as 45 as 45 as 45 as 45 as 45 as 45 as 45 as 45 as 45 as 45 as 45 as 45 as 45 as 45 as 45 as 45 as 45 as 45 as 45 as 45 as 45 as 45 as 45 as 45 as 45 as 45 as 45 as 45 as 45 as 45 as 45 as 45 as 45 as 45 as 45 as 45 as 45 as 45 as 45 as 45 as 45 as 45 as 45 as 45 as 45 as 45 as 45 as 45 as 45 as 45 as 45 as 45 as 45 as 45 as 45 as 45 as 45 as 45 as 45 as 45 as 45 as 45 as 45 as 45 as 45 as 45 as 45 as 45 as 45 as 45 as 45 as 45 as 45 as 45 as 45 as 45 as 45 as 45 as 45 as 45 as 45 as 45 as 45 as 45 as 45 as 45 as 45 as 45 as 45 as 45 as 45 as 45 as 45 as 45 as 45 as 45 as 45 as 45 as 45 as 45 as 45 as 45 as 45 as 45 as 45 as 45 as 45 as 45 as 45 as 45 as 45 as 45 as	<del>-</del>
ముల తరకులు తృన్న పి• 0 12 0 0 13 0	మాగాణి భూములలోని తరములు—యకరం 1 కి రేటు.
0 13 6	ರ್ಯಕರಂ 1 ಕೆ 1 15 0
0 14 0	8 8 0
0 15 6	8 18 6
	4 0 0 4 9 0
యితరములు ఆస్త్రియాణ పె $f 1$ $f 0$ $f E_2$ భూములులోని. $f 1$ $f 1$ $f 0$	4 9 0 5 <b>2</b> 0
1 2 0	5 4 0
1 2 6	స్ 4 0 5 5 0 యూ తరములు ఆస్త్రియా 5 7 0 మాగాణిలోని తరములు. 5 8 0 5 9 0
1 3 0	యా తరశమలు ఆస్పయము 5 7 0
1 4 6	మాగాణిలోని తరములు. 5 8 0
1 5 0	. 5 9 0
1 6 0	5 10 0
1 7 0	5 12 0
1 10 0	5 18 0
1 15 0 2 4 0	5 14 0
2 9 0	5 15 0
	6 1 0
ములుం భూములలోని తరములు చెర్పు ఆధారం భరగారు	6 2 <b>0</b> 6 <b>8</b> 0
భూములకుయకరం 1 కే రేటు.	6 4 0
	6 5 0
1 15 0	6 6 6
ಯ ಕ ಶಂ 1 ಕ \ 2 9 0 3 3 0 3 13 6	6,70
3 3 U	6 8 0
( 5 15 6	6 9 0
చెర్వు ఆఛారము యుడుగారు ఖాంములకు	6 10 0
<b>యకరο 1 కి రేటు</b> .	6 11 0
	6 12 0
(3 3 0	6 13 0
- 3 13 6 4 3 0 5 2 0 5 7 0 6 6 6 8 0 0 m6m.	6 14 0 6 15 0
4 8 0	7 0 0
$ α$ s s to $1$ $\$$ $\dots$ $\begin{cases} 5 & 2 & 0 \\ 5 & 7 & 0 \end{cases}$	7 1 0
	7 2 0
8 0 0 môzo.	7 8 0
(8 0 0 moss.	7 4 0
కలిలాభారం వరగారు ములుం భూములు తరములు	7 2 0 7 8 0 7 4 0 7 5 0 7 6 0
య కరం 1 శి రేజుం.	7 6 0
	7 9 0
<b>1 15 0</b>	7 11 0
2 9 0 2 14 0 3 3 0 8 13 6	7 12 0
σώτο 1 ξ < 2 14 0	7 13 0
8 8 0	7 14 0 7 15 0
( o 12 o	, 19 A

ానెల్లూరు జిల్లా, కండుకూరు తాలూ కా, చెరుకూరు యెబ్ట్ టులోని పొట్టు, ములుం, మాగాణి హద్దులలాని తెరములను తెలియ చేయు బ్లోటు పొంటు—. శేషము

మాగాణి భూములలోని	తరములు	ಯ	కరం <b>!</b> కీ	మాగాణి భక	ాములలా ని	తరము	ಉ—	-ಯಕ್ಕ	o 1 €
7కలు	<b>F</b> ax	•		Ì	<u>-</u> రేటు_	— <b>4</b> ४:	Św		
	Rs.	A. P.				RS.	A.	P.	
ಯಕರಂ 1 ಕೆ	8 (	0 (		యకరం 1 కి		9	1	0	
	8 2	2 0		[		9	2	0	
యా శరములు ఆస్నియు	8 (	8 0		యా శరములు	ಆನ್ನಿ ಯು	9	3	0	
	8 8	8 0		మా⊼ాణిలోని			6	0	
	8 9	9 0		1		9	10	0	
	8 10	0				10	0	0	
	8 18	3 0		మూ ౖనామ	ಾಕ್ಟ್ಲ ದ	സമ്മാ	ಕ್ರ	ణులు	వేసినాము.
	9 (	0 (		ಾ 2 ರು ಅಡಂಗ	ี 25 € 2	ూఖలా,	•		

### Memorandum by Sri K. B. Simon, M.A., Diwan, Parlakimedi Samasthanam, Orissa, Ganjam district, dated 6th January 1938, L. Dis. No. 884/47.

The Madras Estates Land Act—Parlakimedi Estate—Rates of rent, etc.—Information furnished. Reference.—Your confidential No. 74/37-G, dated 8th December 1937].

I submit herewith the information relating to Patapatnam taluk of Parlakimedi Estate as desired by you in your above letter.

1. The following are the prevailing rates of assessment per acre in the estate :-

	¥	Fet,		Rainfed or	Mei	navari.	I	)ry.	
	RS.	A.	P.	RS.	A.	P.	RS.	A.	P.
(1)	7	0	0	4	S	0	3	0	0
(2)	5	12	0	3	0	0	2	4	0
(3)	4	8	0	2	4	0	1	8	0
(4)	3	0	0	1	8	0	Ĩ	0	0
(5)	2	0	0	1	0	0	0	8	Ò

The crops generally grown are—

On dry land.—Ragi, groundnut, blackgram, horsegram, redgram, chillies, tobacco, sugarcane, etc.

On manavari or rainfed.—Paddy and greengram.

On wet land.—Paddy, gingelly, sugarcane, elephantyam, summer-ragi, etc.

Irrigation facilities are-

Sagarams, channels and tanks.—Originally the rent was collected in kind by the zaminder. His portion generally represented a certain share in all the crops, according to pertain proportions which were generally as follows:—

Eighteen putties per garce for lands under major irrigation sources (paddy crop).

Fifteen putties or other wet lands (paddy crop).

Fifteen putties for chodi, blackgram, gingelly, etc.

Two-fifth rajabhagam share for greengram, castor.

One-fourth rajabhagam for sugarcane.

11 Q-PART IV-49

In order to realize their share in the crops Izara was given to persons who paid lump sums to the zamindar and made their own arrangements for collecting the produce from the tenants.

In 1830, the estate went into the management of the Court of Wards. The Court of Wards adopted this system for some time but obviously finding the system not working satisfactorily, had the estate surveyed (the block survey) from 1861 to 1867.

After the survey the cash rent system was introduced based on the rents payable in kind. The wet rates were fixed with reference to the annual yield of paddy on one acre of land valuing the paddy at the then market rate of Rs. 20 per garce and the dry rates were fixed with reference to the price of ragi the main dry crop at Rs. 30 per garce and the rents thus worked out are as shown above.

The Maharaja Saheb applied in 1925 for the preparation of record of rights and settlement of all the jirayiti villages. This was sanctioned in G.O. Mr. No. 3653, Law (General), deted 18th November 1927. The settlement of village is in progress, only a few villages having settled till now. During the present settlement the Special Revenue Officer, taking into consideration the yield of the lands, etc., enhanced the existing rents by 100 per cent in Garabanda group and held that this enhancement would apply to all the other villages of the taluk. On revision a single member of the Revenue Board reduced the enhancement to two annas in a rupee but finally the Collective Board, decided to allow an enhancement of six annas in a rupee over the existing rates (Board Resolution Ms. No. 3523, dated 9th October 1936).

The ryots moved the High Court of Judicature, Madras, against the orders of the Full Board, but the High Court upheld the orders of the Collective Board.

Hence the estate is entitled to an enhancement of six annas in a rupee over the existing rates noted above in respect of all lands, wet, reinfed and dry.

- 2. Nil.
- 3. (1) The number of tanks and other irrigation sources are 1,604.
  - (2) The irrigation sources are in good condition.
  - (3) The amount spent from 1909 to 1936, both inclusive—Rs. 10,93,125.
  - (4) The extent of tank-beds assigned on pattas since 1912 is 214-19 acres.
- 4, 328.37 acres.
- 5. The following are the revenue accounts maintained:
  - (1) Village plan.
  - (2) Field measurement book.
  - (3) Survey land register.
  - (4) Village chitta.
  - (5) Village avarja.
  - (6) Village irasalnama.
  - (7) Collection statement.
  - (8) Assamwari patta statement showing individual demand.
  - (9) Assamwari bakipatti.
  - (10) Demand samjayishi.
  - (11) Miscellaneous land revenue register.
  - (12) Ledger.
- (13) Printed receipt books in duplicate.
- (14) Process register.
- 6. The total demand including cesses for fasli 1346—Rs. 3,06,299.

Total collections including cesses during fasli 1346—Rs. 2,20,958.

- 7. Information is not available.
- 8. No rates are fixed. Only kattubadi is being collected as fixed by the Inam Commissioner at the time of enfranchisement during sixties of last century.
  - 9. There are both reserves and unreserves in the estate.

Extent of the reserve forest area is 37,529.00 acres.

Extent of unreserved area is not known as the blocks were not surveyed.

Rates of seigniorage per headload and cartload are as given below :--

TT 51 4							RS.	. А.	P.
Headload—							_	_	_
(1) Greenwood	••	• •	••	••	• •	• •	0	1	0
(2) Deadwood	• •	• •	• •	• •	• •	• •	0	0	9
(3) Bamboos	• •	• •	••	• •	• •	• •	0	1	3
(4) Deadwood spe	cial	• •	••	• •	• •	• •	0	0	3
(5) Bable grass	• •		• •	••	• •	• •	0	1	0
(6) Usufruct	• •	• •	• •	• •	• •		0	2	0
(7) Tamarind	• •		• •	• •	••	• •	0	3	3
(8) Chonograss	• •	• •	• •				0	0	3
(9) Leaves	• •	• •	A- 0			••	0	1	0
(10) Leaves special		• •		• •	• ;		0	0	3
Cartload-									
(1) Greenwood .		• •					1	4	0
(2) Deadwood				• •		••	1	0	0
/9\ TTC		••	• •				4	0	0
(4) Rough stones .				••	• •	• •		•	-
(E) Motol		••	••	••	••	• •	0	1	0
7.	•	* *	• •	••	• •	• •	0	0	6
	•	• •	••	••	••	• •	0	0	6
(7) Lime-stone .	•	• •	• •	••	••	• •	0	0	6.
(8) Sand	•	••	• •	• •	• •	• •	0	0	6
Grazing fees-									
Cow	Thre One	ee anns and a	as each half ar	to ryo mas ea	ts. ch for s	avara	rā.		
Buffalo			each fo s each						
Sheep and goats	Fou	c annas	each f	or ryot:	and tv	vo anr	18S 6	ach	for savaras.
				-					
	, and an an an an an an an an an an an an an								

11. The estate is a surveyed one and it was surveyed by the Government Survey party.

### Memorandum by Mr. Inuganti Venkata Gopalapattabhi Ramarao Bahadur Zamindar Garu, Zamindar of Chanubanda estate, dated 22nd April 1938.

With reference to your letter dated 8th December 1937 I herewith enclosed some statements for your kind perusal. I have purchased the Chanubanda Estate from Sree Rajah Vijaya Apparao Savai Aswarao Bahadur, Zamindar of Bhadrachalam, etc. Estates, in the end of fasli 1345. The Chanubanda village is a surveyed village. It was surveyed by the second survey party of Madras and the survey records were approved by the Assistant Director of Survey, Madras in the year 1919. There are thirteen irrigation tanks in this village Chanubanda. Between faslis 1322 and 1325 all the thirteen irrigation tanks were completely repaired and placed in good condition. In fasli 1344 one of the tanks, viz., Veerasanikonta was again repaired. The rates of rent prevailing in this village for both wet and dry lands have been in force since fasli 1320. All the accounts No. 1 to 18 are kept, as per the zamindari manual system for Revenue administration.

I have purchased Chandrugudem and Sabjapadu villages in the end of fasli 1346. These two villages were surveyed by private survey party. In these villages also all the revenue accounts are kept for Revenue administration. The irrigation tanks two, in Chandugudem village are completely repaired from fasli 1337 to 1346 and they are in good condition. The other needful information can be had from the statements enclosed.

Statement showing the areas held with different rates (as graded) in Chanubanda village Chanubanda estate, Tiruvur taluk.

			Rate	s and	ex	tent	<b>s.</b>		verage			Rate	98 AD	i ez	tent	6.	Ave		
<i>-</i>	A	.bot	70.		to		Extent in acres.		te per or acre	A	bo	Ve		t	D	Extent in acres.	rate ac	per	•
	0	8	0	1	0	0	1.955-15				••		4	0	0	149-34			
	1	0	0	1	8	0	877-76			4		0	4	8	Ó	12-11			
	1	8	0	2	0	0	696-50			4	8	0	5	0	0	168-05			
	2	0	0	2	8	0	13-68			5	0	0	5	8	0	123-81			
	2	8	0	3	0	0	166.01			5	8	0	6	0	0	0.16			
	3	0	0	3	8	0	2.66			6	0	0	6	8	0	64·4 <del>4</del>			
	3	8	0	4	8	0	1.27			6	8	0	7	0	0	6.01			
										7	0	0	7	8	0	0.86			
										7	8	0	8	0	0	99-17			
				•			3,713-03	1	5 10							623-95	5	7	8

The above rates of rent are existing since fasli 1320.

#### Statement showing the demand and collection.

Name of the village.	•	Fagli,	Demand,	Collection without recourse to any process.	Amount Resummary I taken under so of Madras Lan Number of attachments.	emedies ection 112		Amount of rent involved in the suits.
Chanubanda	••	1,844	12,208 9 9	11,436 18 11	••	••	••	-
		1,845	12,089 1 9	11,321 18 8	••			••
		1,346	12,458 8 6	11,206 15 4		••		••

Statement showing the rates charged for grazing cattle and for taking fuel in the forests.

	•	Forest	area in res.	Inc	ome : forest	realise in 5	ed for years	the	106	es che r heac cattle	loi	To.	
Name of the village.		Reserved.	Unreletved.	Fasii 1842.	Feell 1848.	Faali 1844.	Pasii 1845.	Fasii 1346.	Buffaloe.	Bullocks and cows.	Goats and sheep.	Rate charged fuel.	1
Chanubanda		470-36	ACS. 363-06				••	••	••	••	••	••	Ιņ

Remarks showing the concessions allowed to tenants in respect of ploughing, cattle, agricultural implements and fuel,

In the reserved forest only thorn bushes are being grown. All the cattle of all the ten ints are freely allowed to graze in this reserved forest. The unreserved forest is completely left to the tenants. Statement showing the amounts spent for irrigation works in the Estate of Chanubanda for the last twenty years i.e., from fashis 1327 to 1346.

Name of								Fasi	les Az	rd #mc		spen	for r	epalr	ā.						
the village.	1827.	1828.	1829.	1830.	1831.	1832.	1988.	1884.	1885.	1936.	1887.	1838.	1889.	1840.	1341.	1842,	1848.	1844.	1346.	1846.	Total
Chanu-																		<b>128</b> ,			Rs.
banda.	••	••	• •	• •																	1,000 •
Fasli 1844 onecessary.	e are	18 irr f the	igatio tank	n tan u (vi	osini ), V	this v Iraaa	rillage nikun	ta W	i the	tanks sin r	were paire	kg (0	mplet Ordina	ely i	opaire spaire	are	tween being	Faslia made e	1322 V <b>CTY</b>	and Year	1325. In whenever

Statement showing the levies customary or otherwise other than rent and land cess in Chanubanda Estate.

Name of the village.	<b>T</b>	Customary, 499 13 8	Otherwise.	Rate par rupes.	How the levies are utilised.
Changosida	Bhroff (ජාතාව	166 14 10		0 0 8	This amount is being collected for the sake of Sri Kodandaramaswami Varu of Chanubanda. In this amount Rs. 32-8-0 is being paid to the Hindu Religious Eudowment Board and Temple committee every year towards contributions. A sum of Rs. 80 is to be given to the Archaka of the Temple annually. Nearly Rs. 50 are spent towards Bhogums on festival days every year and some amount will be spent towards the Kalyanam of Sri Kodandaramaswami Varu in the month of Chaitram every year. A chitta is being maintained in our Tana office relating to this Deval fund. In fasil 1344 a big koneru was dug in Chauubanda village at the request of the several ryots in the village from this fund and several other improvements are being made to the Temple now and then. This cess is collected with the unanimous consent of all the ryots and the funds are being utilised for communal and religious purposes also.  This amount is being paid to the shroff every year.

Statement showing the extent (in acres) covered by various rates at a graded scale in Chanubanda Estate.

		III OM	HILLOWILL	اطلام وملك	hana.					
	- 				Dry le	ands.				
Name of the village.	Up to Amas 8.	Above Annas 8 to Re. 1,		Above Re. 1 to Rs. 2,	Above Bs. 2 to	E. 9.	Above Rs. 8 to Bs. 4.	Above Rs. 4 to Rs. 5.	Above Rs. 5 to Rs. 7.	Total.
(1)	(2)	(8)		(4)	(6		(6)	(7)	(8)	(9)
Chanubanda	••	A08. 1,955·1	5 1,	AC8, 574-26	ACS. 179·6		≜C8. 2-6 <b>6</b>	A08. 1-27	••	ACS. 8,713-3
	_			Y	amual w	t lands				
	<del></del>	3	\$	\$	3	8	3	٠.	K	
Name of the village.	3 3 5 (10) Aos.	PCT Above Ba.	(12) Above Ba. 6.	**************************************	* CPI) Above Re. Be. 8.	(97) Above Ba. 9.	C Above Ba.	1) Above Bs. 10.	ਰ ਹ (18) ▲08.	*OF Grand total,
Chanubanda	149-34	180-16	173-97	70-45	100-3	0-8	••	••	623.95	4,336.98
II Q-PART	<b>IV</b> —50									

	i			<u> </u>	<del></del>				_
	శట్రాచారు లేక				<b>ఎక</b> రజము, ≼ కు కుంటు కూ §.	ડ છેક જ જ- ત્રંજ.		<del>-</del>	r. 148.
<u>కట్టా</u> ట	ఇతరుల పేరు మార్చిన	<b>ಸುತ್ತ</b> ≶ು ఎ.ಡ್ತಿನ <del>ಪ−ರಿ</del>	సేక	పి స్ట్రీర్ణం.	S Many	3 43 45		् <mark>यार</mark> स्टब्स	
నెంబరు.	జారి పేరు.	ేపేరు.	ౌనెంబరు.		2 .	5 6 8 8 8 8 8 8 8 8 8 8 8 8 8 8 8 8 8 8	380	<b>ម</b> ស្ត	
	<b>a</b> -0 <b>aa.</b>				5 5 5 5 5 5 5 5 5 5 5 5 5 5 5 5 5 5 5	వట్టూడారు ఇతరులచేరు త్వినవాని చేర	ಕ್ಟಾ	ಶಕಾ	) <b>(26</b>
(1)	(2)	(3)	(4)	(5)	(6)	(7)	 	(8)	
				<u></u>	ಬನ್ತಾಣು.	ນລາອນ.	<u>ا</u> اکت۰.		-
1	മൗഗ് കോര്യാ	ಹೆ.ಕು ಸಾಶಿಬ ಘಾ	95_2	2.08	12	8	6	4	=
	ય	ານ.		1		1			
		డిటో.	3	1.01	12	8	5	8	ţ
	ļ	డిట <b>్.</b>	4	1.01	12	8	5	0	1
	చారా సత్యనారాయ	యనమడల సుఖ్బారా	177-2	1.24	12	8	6	4	(
	ణ వైగాం.	యుడు.			1				
	_	గార్ల పాటి జానకి రాము	179_1	2.04	12	8	5	8	1
		డు.							
		శాగుల ఆశ్పడు	180-8	1.41	11	7	5	0	Ļ
2	కామినేని వెంక్టూమ	x8క పాటి నరశిలహ్వం.	181-2	1.10	11	7	5	8	0
	ctsy.					ļ	İ		
	దారాముత్యం వైగె	ಮಿಕ್ಟ್ ತನ್ನತ್ತು	183-2	0.88		<u>}</u>			
	יסי.	డిట్లూ	a	0.25	11	7	5	8	0
		డిటో.	6 5	0.25	] ]		1		1
	ļ	ဦးဝေးက ခေါ်ထုံအားချီ	3	1.62	12	8	6	4	ø
	చిట్లూరి నాగభూమణం.		160-1	0.86	12	8	7	<b>4</b> 8	0
	इं क्टाइंग्डर इं इंटेडर्ज	చయ్యద్ లాలు సా	170	1.59	11	7	6	4	0
	ాయ్యలు.	ີ້ ສາໝ.					ľ	*	Ÿ
3	စားက ဆမ်္ခေ၀ သူ⊼ြ		162-1	0.83	10	6	4	0	0
	ა — — — — — — — — — — — — — — — — — — —	ື ອ					_	•	•
		విస్సంకల్లి ఆహ్హాయ.	2	0.91	7.0	6	5	0	0
	1	ముద్దు ఆర్థాయ	699-1	0.60	10	6	4	0	0
		డిటో.	4	1 18	10	6	5	0	0
		‡రంగి (శీ <del>రా</del> ములు, ఫి	5	4.18	10	6	5	8	0
		రంగి జెంకటస్వా							
		మి.	45000				_		
	పరాంకుశం నరశింహ్వ	జాగువీరపౌకు	158-8,9	1.00	11	7	6	0	0
	<b>వా</b> ర్యులు.	డిటో.	193-1	0.80	11	7	۰	Λ	
9	బెల్లంకొండ ల <u>త్</u> తమ్మ.		182-1	2.04	12	8	8 5	0 8	0
IJ	బల్లింకి రణి లెడ్హమ్మె. మారాంకుశం నరశింహ్వ	ಸಾಹ ಪಿಪ್ಪಯ್ಯ ಪಲಗ ಪೆರಪ್ಪ	185_3	1.08	11	7	5	8	0
	· Tank yeu.	2011 20 23	105-0	1.00		1			v
	1	కటకం రామస్వామి	186-1	2.76	11	7	6	4	0
10	్శీ రాముల వెంకటా		655-2	1.54	12	7	6	4	0
	హార్యులు.		,		1				
		å≥∽.	657-2	0.12	12	7	6	4	0
	పాంకుశం నరశింహ్వ	స్థవరం లక్ష్మయ్య	674-8	0.96	12	8	8	0	0
	చార్యులు.		,	<b>[</b> .		<b>.</b>			
75	కొత్త అక్షి కాంతం	విస్సంపల్లి వీరాయ.	161-1	0.33	10	6	5	0	0
123	కొళ్ళుల ఆచ్చమ్త	ವೆಗಿ ನರಸಮ್ವ	588-6	0.90	11	7	4	0	0
204	కొలూరు ఆనంతమ్మ.	ಶಾಟಿದರ್ಜ್ಲ ಭೌಮರಿಂಗಂ.	1084-2	1.50	13	8	6	4	0
210	గాళ్ల కాంతయ్య		997	3.24	11	7	5	8	0
•		డిట <b>ే.</b> డిట <b>ే.</b>	999_1 1124_6	0.54	11 11	7	5 4	8 0	0
211	grexioned ham 72		989-2	0.56	11	7	5	8	0
212	గోగులమూడి వీరా రెడ్డి. డిటో.	దేఖికెడ్డి గామి రెడ్డి. డిలా.	1128-3	1.00	12	8	5	0	0
268	కుమ్మరగుంట్ల పాశ	ľ . ·	1559-2	1.30	11	7	5	8	ō
,	ಯ್ಯ.			] . " .					-
· · · ·	1 9		·	<u></u>	1 10 ~	1	<u>,                                     </u>		_

భట్టా సెంబరు.	పట్టాబారు లేక ఇతరుల పేరు మాగ్చిక జారి పేరు.	గుత్తకు ఎలైనవారి చేర	సేక్వే ఇెంబ <b>రు.</b>	వి స్ట్రీర్ణం.	ఒక ఎకరమునకు ఎంత జఁట మ ధింపు.	శుట్టాడారు లేక ఇతరుల పేరు మార్చినతానివేరు.	జ <b>మీం</b> ఎం: చెల్లిం	ಕ ಕುನ	έg
(1)	(2)	(3)	(4)	(5)	(6)	(7)		(8)	
806	ే లేశక్ల ల <u>ష్</u> త్రీనారాయ ణ.	ರಿಕಿಕಟಿ ಆಸ್ಪಯ್ಯ	1541_3	ے. 1.09	9	5	రూ. 4	မ. 0	3.
325	నడిపల్లి సురవయ్య	నాగా వెంకాయ	1187_1	1.12	10	6	4	0	0
828	ಕನಿಕೆ ಇದ್ದ ಪಂಕೆ ಕುಳಿತಿ ರಾಮಮ್ಮ್ಯ	కోటాహాయ 🙃	1544-8	1.09	10	6	4	0	0
825	ನಡಿಪಲ್ಲಿ ಸುರವಯ್ಯು	ನಾಗಾ ಪರಿಸಾಯ	1187-1	1.12	10	6	4	0	0
423	వల్లూరి మహాలక్ష్మమ్మ.	పిరంగి జింకటాస్వామి.	1165-2	2.19	18	8	8	0	0
256	<b>க</b> வல் _ட சுவಯ்டு.	దేబన ఆకృడు	698_2	2.05	15	9	8	0	0
144	డిటా•.	డిట*	3	1.41	15	9	8	0	0

ెక్. వి. రామా రాళ్ళ

20-4-38.

తానేదారు.

### Statement showing the areas held with diffetent retes as graded) in Chandragudem Tana, Bezwada taluk.

	flates and extent.					nt	4	vera	•••				Rates	an	d exte	ent.			
Ab	ove			To	•	Extent in acres.	ra	te p	er		bo	7 <b>0</b> .		-	ro	Extent in nores.	ra.	erag te pe acra	e.
			Ch	uno	Irague	iem.													
						DRY.				١.	^	^		_	^	WET.			
٨	٥	٨	•	^	0	19.95				1 ₀ 12	0	0	12	0	0	11.62			
0 1	8	0	•	8	ŏ	980-10				12	0	0	14	0	0	33-37			
÷			1		ŏ	775·25													_
ĭ	8	0	2 2	0 8	ŏ	24.23										67.38	11	12	0
2		Õ	z										_		_				
z	8	0	3	0	Q	39.23							So	3 <i>0</i> ) 0	padi		1		
						1.000.50	,	10	٥	_	_	_	_	_	_	DRY,			
						1,838-76	Ţ	10	0	Ī	0	0	. 1	8	0	50.04			
										1 2	8	0	2 2 <b>8</b>	0	0	194-37			
				_	_	ZARIB.				2	0	0	2	8	0	78-95			
• •	_		4	0	0	4 04				2	8	0	8	0	0	6.13			
4 5	0	Õ	5 6	0	0	6.95													
5	0	0	6	0	0	2.75										329-49	1	13	8
8	0	0	7	0	0	68.74													
							_		_							ZARIB.			
						82.48	- 6	11	1				4	0	0	ã· <b>4</b> 5			
										4	U		4 5 6	U		• •			
						WET.				5	0	0	6	0	0	31-30			
•			8	0	0	7·2 I													
8	0	0	10	()	0	15-18										39.75	6	8	3

(8)

#### Statement skowing the demand and collection.

Name of the			Collection without	summary ren under section Madras Estat	nedics taken n 112 of the	Suite filed	and decreed.
village.	Faali.	Demand.	recourse to any process.	Number of attachment.	Amount involved.	Number of suits filed,	Amount of rent involved in the suits.
				28. A P.	Rs. A. P.		err erfe Betiffe'
Chandrugudem	1341 1342	5,691 12 5 6,369 7 3	4,461 14 8 4,684 12 11	• •	••	••	• •
	1343	6,615 8 9	4,966 11 1	• •	• •	• •	• •
	1344	6,571 7 9	4,729 2 10	• •	• • • • • • • • • • • • • • • • • • • •	••	••
	1345	6,483 15 2	4.661 2 7	• • • • • • • • • • • • • • • • • • • •		••	• •
	1346	6,466 15 2	3,792 1 2	••	••	•••	
		890 13 5	0.00			• • •	••
Sabjapadu	1341	890 13 5 890 13 5	259 9 4	• •	• •	• •	
	13 <b>42</b> 13 <b>43</b>	890 13 5	150 3 11 272 6 0	• •	• •	••	
	1344	890 13 5	272 6 0 717 10 11	• •	• •	••	• •
	134 <b>5</b>	890 13 5	761 2 1	• •	••	••	• •
	1346	890 18 5	887 8 3	••	• • •	••	••
	1940	000 10 0	001 Q 0	••	• •	••	• •

### Statement showing the rates charged for grasing cattle and for taking fuel in the forests. Chandragudem Tana.

	Forest a		_			In	com	e reali	ised for	the	forest	in five	year	s			_
Name of the village.	Beserved.	Unreserved.		Fasii 1842.			Farii 1848.			Fael! 1844.			1940 1940.			Paull 1846.	•
(1)	(2)	(8)		<b>(4)</b>			(5)			(6)		Ö	7)			(8	<b>)</b> ,
	Ace.		RS.	A,	P.	BS.	A.	P.	BS.	A,	P.	B8.	▲.	P.	RS.	<b>A.</b>	P.
1 Chandrugudem. 2 Sabjapadu	412·2 <b>2</b> 	••	349	15	9	459	. 5 	6	451		0	427		0	410	. o	0

	Rates c	harged perhe d	of cattle.		
Name of the village.	Buffalo.	Bullocks and	Gos sad	Bate charged for fuel.	Remarks showing the concessions allowed to the tenants in respect of ploughing cattle, agricultural implements and fuel.
(9)	. 四 (10)	Д (11)	(12)	(18)	(14)
	RS. A. P.	PS. A. P.	B8. A. P.		
1 Chandrugudem.	0 4 0	0 4 0	010	••	Ploughing cattle are allowed to graze in the forest freely. Three carts of fuel is given to each of the tenants without taking any fees per year. No fees is charged in respect of agricultural imple ments.
2 Sabjapadu	• •	••	• •		••••

## Statement showing the rate of customary levies in the village of Chandragudem Tana.

	Number	and no	ma of th	a villa a			Customary of l	
	Mampes	BUG HE	III 9 02 141	es verme			Description.	Rate per rupes.
1 Chandrugudem	••	••	••	•••	••	••	} Nil.	
2 Sabjapadu	**	••	••	••	••	••	,	

11 7 7 7 12 14

		Dry lands,									Zarib la	nds,						Ma	nual v	vet lands.	<del></del> -		•	
Kutaber and name of the village.		Up to 48. 8.  Above 24, 3 to Es. 1.  Above Es. 2 to 8.  Above Es. 4 to 5.  Above Es. 4 to 5.  Above Es. 5 to 7.				Total.	18a €.	Ba. 6.	Ka. 6.	Rs. 7.	Total.	Up to Bs. 4.	Above Bs. 4 to 5.	Above 12s. 5 to 6.	Above Ba. 6 to 7.	Above Bs. 7 to 8.	Above 25. 8 to 9.	Above Rs. 9 to 10.	Above Bs. 10.	Total.	Grand total.			
-			.AOs.	ACS.	ACS.				ACS.	<b>à</b> 08.	ACS.	ACS.	PCS.	ACS.								•		
1 Chandragudem 2 Sabjapadu	••	••	19—95	1755—85 244—41	63—46 85— 8	••	••	•••	1838—76 329—49			2—75 31—80	68—74	8 <b>2</b> 48 3 <b>9</b> -75	••	••			721 • •		15—18	44—99 ··	67—38 	1988—62 369—24

Statement showing the amounts spent for irrigation works in the villages of Chandragudem Tana, Beswada taluk for the last 20 years, i.e., from faslis 1327 to 1346.

															Paulia e	nd an	noun	te sper	t for	ераіта.									
Name of the viliage.	1827.	1828.	1320.	1980.	1\$81,	1382	1838.	1881.	1335.	1336.	1887.		1888.			1339.		1340.			1941.		1842.		1343.	1844.	1345.	1346.	Total.
											28 A.	P.	B8.	A. P.	Rs	. А.	P.	Ré.	Å, P.	<b>m</b> 8.	<b>▲.</b> P	. Rs	. A. I	R.	, A. P	. Rs. A. P	. RS. A. P	. RS. A. P.	RS. A. P.
gudem.			٠.	**	••	••	74	••	••	••	<b>3</b> 00 (	0	260	0	0 150	0	0	165	0 0	469	5	7 80	5	5 73	6 7	142 11 1	9 187 8 1	339 15 10	2,188 6 1
2 Sabiapariu.		• •	• •	• >			• •		• •	• •											••						••		

#### Memorandum by the Monegar, Kalahasti Samasthanam.

In the Kalahasti area several villages were held by the ryots on the Koru tenure, i.e., sharing system by which the landholder was receiving one-half of the gross produce. As a result of the request of the ryots and petitions and mahazirs sent by them the koru tenure was converted into cash rates. The rates fixed were after a due consultation with the ryots and the rates have been agreed upon because they have been beneficial to them. As such the rates are fair and equitable and no case can be made out for disturbing those rates.

With reference to lands paying cash rent from a long time, i.e., even prior to the Madras Estates Land Act, the rents have never been enhanced. Even when the prices have been risen, i.e., the period of boom (1914-30), no steps were taken to increase the rents on the ground of the rise of the price of food stuffs.

Schedule of rates.—Wet-rates range from Rs. 2-4-0 to Rs. 13-5-0 plus the billmakta rates range from Rs. 14 to Rs. 16.

Dry-rates range from Rs. 1-4-0 to Rs. 3.

Totakál lands from Rs. 7 to Rs. 11.

The higher rates prevalent are due to the native fertility of the soil and they are the consolidated rent for two crops. They also include water-rates.

Usually the rate for the second crop is one-half of the first crop.

Collection of rent.—According to the custom in the estate, usually the tenants in these villages do not demand pattas as there is no uncertainty with reference to the conditions of tenancy. Pattas have been exchanged in several cases and once there is an exchange of patta and a muchilika annual exchanges of the same, are unnecessary unless the conditions of tenancy are altered. Usually there will be mutation of names on joint applications by the transferor and transferee. The moment the estate authorities are intimated about the transfers the mutation will be complete. Receipts are granted for payment of rent by the monegar in the usual course of business. Distraint and proceedings for sale are very rarely resorted to. Landlords generally wait till the expiry of the period of limitation. There have been few cases of illegal attachments. In cases where it is difficult to get at the joint pattadars who have not paid their share of rent as a rule of convenience sometimes even persons who have paid their share will be proceeded against. In the absence of the subdivisions there is nothing illegal in the landholder pursuing the most convenient method of recovering his rent.

Remissions are usually granted as a matter of course in deserving cases. Whenever the tenant applies in time for remission on the ground of failure of crops the landholder grants remission after due enquiry and report as a matter of grace.

Irrigation works.—Irrigation works are properly maintained in this estate. There are no home-farm lands in the estates and the water of the tank is useful solely for the ryots. Usually the ryots are not co-operative in the matter of kudi-maramat.

Communal lands.—Communal lands are never encroached by Zamindars. Tank beds are not leased out in general save in cases where it has never been possible for water to reach the level of those lands. It must be borne in mind that in almost all these cases if encroachments the persons who actually encroached upon these lands of the ryots of the village and it is only after they begin cultivation that the landholder charges assessment. The instances specified are however very negligible.

Forests.—Mafi permits are usually granted to the ryots for normal use of fuel and other implements of husbandry. Strict watches are however maintained to prevent abuse of this privilege and any possible damage to the forest produce.

It is submitted that the various questions of intricacy touching the problem of Zamindar and the ryots do not exist in any acute form in this area neither is there any oppression of the tenantry.

The fact that no complaints are raised against the estate is proof positive of the smooth working of the system and the general tone of sympathy that pervades the same. Under these circumstances it is urged that the status quo of the parties should be preserved.

### SEIGNIOBAGE LIST OF THE JEFFORE SAMASTHANAM, FOREST DEPARTMENT, WITH AMENDMENTS AND ADDITIONS UP TO 20TH JUNE 1936. Seigniorage List of the Jeypore Forest Department.

జయపురం ఫారెస్టు డిపార్టు మెంటు యొక్క స్ట్రీనియ రేజు రేట్ల కాబితా.

List of reserved trees.—Rs. 6 per cart-load rough; Rs. 9 per cart-load squared; As. 8 per head-load rough; and As. 12 per head-load square. రిజన్స్ చౌట్ల లోను — బంపి 1 కి చౌక్టనని రూ 6 లు; చౌక్కినని రూ 9 లు; తలబరుఖ చౌక్కినని ఆ 8 లు; చౌక్కినని ఆ 12 లు.

For items 1, 3, 6 and 14 special rates are entered in the column "Remarks." నె 1, 3, 6, 14 ర్లక్ష్మ్ క్రేక్స్ రోట్లు రిమార్క్ష్మ్మ్ తాలములో బ్రాయబడినవి.

1	No.	Date of notifi-	Botanical name.	English name,	Telugu name.	Oriya name.	Remarks.
2	ಸಂ.	్మామరికు తోది.	బాం≵ా≵కలు <b>ో</b> వరు.	ఇంగ్లీషు చేరు.	శెలుగు పోరు.	ఓడపు చేరు.	రిహార్కు లు.
	1	2nd July 1900.	. Tectona grandia	Teak	Teku—	Teko—	Item No. 1 prohibited under Rule 5 (1) Notification on 2nd July 1900.
					ెబేకు.	<b>ਦੀ</b> 1.	5 వరూలు 1 వ క్లోజు _క డు స్థిపించబడినది.
	2	Do	. Terminalia chebula (Terminalia).	Myrabolam Gallnut, Indian.	Karakkei—	Horida	Item No. 1 will be charged at the rate of Rs. 20 per
		•	•		<b>೯ ರ</b> ಕ್ೄಾಯ∙	ಸಾಶಾರತಾ.	cart-load rough-vide
	3	Do	. Dalbergia Latifolia	Blackwood, Resewood.	Irugudu cheva— ఇరుగుడుచేక.	Sisuva— శిశువా.	notification, dated 1st June 1922, Agency Dis-
	4	Dυ	. Hardwikia Binata	Anjam	Yepi— Sa.	••	irici Gazette. నె1 రుకలకు బండ 1 కి చూక్క
	5	Do	. Tamarindus Indica	Tamarind, common	Chinta— ออฮ์.	Tentuli— కెంకు•ి.	నిది రూ 20 లు చెక్పన వాసూలు చేయబడును.
	6	Do	. Shorea Rbusta	Sal Indian Dammer	Guggilam— wageo.	Sorigi— p*8%.	1922 వ సం11 జూ౯్ 1 వ తోదిని ఏజస్స్ గౌజియలో (భయ రింభబడినది.
	7	Do	. Bassia Latifolia	Mohwa	Ippa— ఇప్ప.	Mohuls— Two Trans	Item Nos. 3, 6 and 14 will be charged at the rate
	8	Do	. Mangifera Indica	Mango, East Indian	Mamidi— భూమిడి.	Ambo— ఆంచా.	of Rs. 12 per cart-load rough and Rs. 18 per
		Do	. Chloroxylon Swictenia	Satonwood	Billa— og.	Bheru— బేరు.	cart-load squared in case of export and at usual
	10	Do, ,	. Xylia Dolabriformis	Burma Iron wood	Kondathangedu ൗരങ്കാറ്റ്റ്	Tangini— soha.	rate for local consump- tion—vide Notification, dated 29th May 1920.

EST
ATES
LAND
ACT C
OMMITTEE
~3
Kalahast

204

No.	Date of notifi- cation.	Botanical námé.	English name.	Telugu name.	Oriya name.	Remarks.
<b>3</b> 0.	్రమాచురము శాఖడిన లేది.	బోశూ నికలు సేరు.	ఇంస్డ్రీషు ేవేరు,	తె <b>లుగ</b> ు పేరు.	ఓ ₍ డపు పేరు	రిమారు _{డ్ర} ు.
11	1st July 1900	Sapindus Emarganitus	. Scapnut	Kunkudu— కుంకుడు.	Muktamunji ము <b>క</b> ్టముంజి.	ాన 3, 6, 14 ర్లు కలప రెజుగు మతిచేయునవృడు బంపి 1 కి
12	Do	Pongamia Glabra	. Indian Beech	Kanuga—- శానుగ.	Koronjo—	చెక్కన కలశకు రూ 12 <b>జున్న</b> , చెక్కిన కలశకు రూ 18 లు
13	<b>Do.</b>	Artocarpus Integrifolia	. Jack	Panasa— ఠనస.	Ponoso— పానసా•.	న్న <b>్ చొ</b> ప్పన వాసూలుచే <b>య</b>
14	Do	Pterocarpus Massupium .	Kins	Yegisa— <b>ൽ</b> გუ.	Bija— වස.	బడును. స్వంత భ్రవణాగాగ ములకు మామూలు రేట్లు చె బ్బన వాసూలు చేయబడుడు. 1920 వ సం॥ మే 29 వ లేదిని బ్రమురింభబడినది.
15	1st December 1900.	Diospyrus Ebenum	. Ceylon Ebony	Tummica— శుమ్మిక.	Kendu— కెందు.	Item No. 15 prohibited— vide notification, dated let February 1904. 1904 \$\times \times 001 \times_{\text{1}} \times 8 1 \times
						చోది×ల 73 15 రు ఏా‱ేధం చాబడినటి.
16	1st February 1905.	Sehbichera Trijuga	Ceylon oak	Kosangi—	$\mathbf{K}_{\mathbf{u}\mathbf{s}\mathbf{u}\mathbf{m}}$ —	Item No. 15 prohibited— vide notification, dated
				్ సంగి.	కు సుము.	2nd September 1907.
17	1st July 1904	Adinacordifolia	. Yellow teak	Bandaru— బంజరు.	Holondo— కూట <b>ం</b> జో.	Item Nos. 17 to 21 and 23 will be charged at reser-
18	Do	Anogissus Latifolia .	. Button tree	Sirimanu— సిరిమాను.	Dhow డబ్రడా.	ved rates in case of export and at first-class rates for
19	До	Lagera træmia Parvifiora.	Crape Myrtle	Chenugu— శేనుగు.	Sidha— సిద్ద.	local consumption—vide notification, dated 3rd
20	Do	Soymida Febrifuga .	. Coromandal Red wood.	Sonnida	Sonhan	January 1910. ానె 17.—21, 23 ద్వర కలప
21	Ъо	Terminalia Arjuna .	. White winged Myra- bolam Arjoon.	Tellamaddi—	Arjuno—	కు ఎగుమరి చేయాబడినవుడు రిజర్వడు శేట్లున్ను స్వంత
				తేల మది.	్ట <b>అర్జన</b> ్.	නු ජ <b>නිතා ර</b> වඩා <u>ම ක</u>

<b>2</b> 2	2nd July 1904	Torminalia Termentosa	••	Black winged Myra- bolam.	Nallamaddi	Sajo—
					శల్లమద్ది.	ನೇಜ್.
23	Do	Stephegyre Parviflora	• •	Water Kadamba	Battaganapa— బట్టగణకు.	Mundi కమంది.
24	Do	Cedrela Toona	••	Toon	Penu Vepa— సెన్మవేక.	Mahalimbo- మహాలించో

Item No.22 will be charged Rs. 9 per 20 cubic feet rough when exported outside the Samasthanam limits through Vameadara river in Gunupur and Gudari Ranges and Sebari river in Malkanagiri and Motu Ranges—vide notification, dated 4th April 1923.

నట్పడు I a తరగతి రోట్లుడు. 1910 వ సంగ జనవరి 8 వ

తోది గల వోటిఫికేషను **్షకా** రం వాసూలు చేయబడును.

సె 22 రు కలప 20 ము॥ చెక్ట్ సిద్ర సంస్థానం సరిమాడ్డులుడాటి గుణుపురం, గుడారి రేంజిలలో వంశచారానదిగుండాను మూ టి, మల్క్లనిరి రేంజిలలో శభరి నదిగుండా రవాణా అయిన మృడు రూ 9 లు కోటు చూ మృన 1923 జ సం॥ షిప్రిం 4 వ లేది గల జిల్లా నెజెట్టు లో వానూలుచేయామని బ్రమం రించబ*ినది*.

25	lst August 1922	2.	Strychnus Nuxvomica	••	Nuxvomica	••	Mushidi— ముష్టిడి.	Kora
26	Do	•	Mallotus Phillippinenses	••	• • • •		Vasanthagusedu Chettu—	Sinduro Gocho-
							వసంతగూడచెట్టు.	సిందూరో గోచ్చే.

Item Nos. 25 and 26 prohibited—vide notification dated 23rd June 1922. ఇ 25, 26 ర్లు 1922 జ సంగతాలు 23 జోలు కోరి స్థానించబడిని.

ESTATES
LAND
ACT
COMMITTEE

No.	Late of notifi-	Botanical name.	English name.	Telugu name.	Oriya name.	Remarks.	206
<b>7</b> 0,	్రమురము శాబడిన తేది.	జాటానికలు చేరు.	ఇంగ్లీష చేరు.	శెలుగు పోరు.	ఓడ్రు వేరు.	రిమా <b>ర్క</b> ్లు.	ភ
27	11th July 1928.	Santalun Album	Sandal wood	. Chendanam— చందనం.	Chondono— జంజోకో.	Item No. 27 prohibited— vide notification, dated 11th July 1928, even to privilege-holders. నె 27 రు హాక్క్ బార్లకుకూడా 1928 జ సం॥ జూలై 11 జ తేది నల భచురకు భకా	ES'
28	28th January 1928.	Brake poles		Bidi Karralu— Das (ve.	Bidi Katta— Dases•••	రము స్థామేధించబడినది. Item No. 28 will be charged pies 3 per poli per trip.	TATES I
1		ass tress —Rs. 5 per cart-load జ తరగతి చెట్ల కొన్టుబండి 1 Ongenia Dalberscides .			as ైనది ఆ 4 లు, చెక్కినది Bandhono—		ESTATES LAND ACT COMMITTEE
2	Do.	Anthocephalus Adamba	. Common Cadamba Parvatyis tree.	Kadamba—	Kadambo	•	ITTEE
3	Do.	Gmilina Arborea	. White teak	కడం <b>టా.</b> Gummudu— సుమ్రుడు	ఖకంజాి. Gombari— గొంజాిరి.		(2
4	<b>D</b> ₀ .	Schrebera Swietenioides .	. Weavers beam	Mokka మ <del>ూర్</del> క్రాలు	Gonta, Jantia Dantia Midibero— గొంటియ, జంలియ, కంటి యా, మిఖచెర*.	•	ם
5	11th July 1928.	Albizzia Odoratissina	. Tlagrant Sirisa	Chindugu— చిందుకు.	Bonosirisi— తానాలు		[Kalahasti
6	Do,	Albizzia Lebbek	. Common Siria Sultan's tree.	Derisina—	Sirisi—		
5	11th July 1928.	Albizzia Odoratissina	. Tlagrant Sirisa	Mokka మూర్కా లేక పాయ Chindugu— చిందుకు.	Midibero— గొంటియ, జంజియ, కంటి య, మిఖశెరో. Bonosirisi— తోనోసారిసి.		

List of second-class trees—Rs. 2-8-0 per cart-load rough, Rs. 3-12-0 per cart-load squared; 2 annas per head-load rough, 3 annas per head-load squared. 2 వ తరగత జెట్ల లోన్ను—బండిబర్వు చెక్కనిని రూ 2-8-0 లు, చెక్కినిని రూ 3-12-0 లు; తలబర్వు చెక్కినిని ఆ 2 ణు, చెక్కినని ఆ 3 ను.

1	2nd July 1900	Acacia Arabica	••	Black babool Indian gun arabic.	Nallattumma— ఇల్లకుమ్మ	Babulo—	Item No. 8 will be charged at the rate of Rs. 2-8-0 per cart-load rough only
2	<b>Do.</b>	Acacia Lucophloea	• •	White Babool Arrack Acacia.	Tellattumma—	Gauria—	in Gunupur, Gučari, Rayaghada and Alaman-
<b>3</b> _	Do	Acacia Sundra ::	* *	Black Calechu, Kath, Acacia Sundara.	కెల్ల తుమ్మ Sandra—	Khoiro—	da Ranges. In other ranges only Re. 1-4-0 per cart-load rough. ලි 8 හා මිනු මිනිදු බඩ කෙයි. 1
4	Do	·Anogeissus Aenminate	p=0	Acute leaved button tree.	సం ₍ డ Pasi—	ൺഡർ്. Pasi—	1 తూ 2-8≖0 లు చాప్పన గుణుపరం, గుడారి, రాయమ
5	Do	Eugenia gambolana	••	Common black plum.	పాసి Neradu— నేరడు	ా పాసి. Jambu— జంబు.	డ, ఆలమండ రేంజేలలో మా $_1$ తం ఆమ్ఞబడును. జతర రేంజేల లో రూ $1 = 4 = 0$ లు మా $_1$ తం
6	Do	Azadirachta Indica	••	Neem Margosa	Vepa పేక	Limbo— Dog•.	ఖండి 1 కి ఇ సూలు దేయబడు ను.
7	1st February 1904.	Melia Azadarach	••	Large Neem	Turaka Vepa—	Potanlim bo-	,
	1 4 Toma 1000	Chistanthers Collimes		Rafter wood	షరకౌవేష Odisa —	పోటాక్ రింభ్. Korada—	
8	1st June 1922	02.00.002020	•••		تَرَ عُيْهَ	కోరడ.	

List of third-class trees—Re. 1-4-0 per cart-load rough, Rs. 1-14-0 per cart-load squared; anna 1 per head-load rough; As. 1-6 per head-load squared. 8 వ తరగర మెట్ల లోను.—బండి 1 కి మెక్టనన హ 1-4-0 లు, మెక్టనన రూ 1-14-0 లు; తలబర్వ మెక్టనన రూ. 0-1-6.

 Third class timber comprises all timber not notified as class I, II or reserved.

1, 2 లేక రిజర్వడు తరగలగా భమరము కాబజం
కాత యాంజర్లు 8 వరగల కిండ చేరుడు.

Rates of royalty on head-loads of small timbers.

1st February 1913 Reserved As. 4, First class As. 3, second class As. 2. 8జర్వుడు, ఆ 4 లు ; 1 వ కరగం, ఆ 8 లు ; 2 వ కరగం, ఆ 2 లు.

Third class, I anna. 8 వ కరగరి, ఆ. 1. 207

# Grazing fees. కస్తుమేయుటకు కుష్నులు.

											RS.	A.	P.				
1	2nd July 1900 an October 1909.	d 1st	(1) Full grown or ass.	d buffa	lo, cow, j	ony	Per hea	d per a	nnum .	•	0	. 2	0	unr	serve	in the reserved land and also in d lands in cases where such	
			హాగా పెరిగిన యొం నాడిద.	సము, € 	9 გე, ზაცხანა	. ಶೆಕ	జంతువు <b>ము</b> క		సంకత్స్ట	\$	,			For	est Ru		
			(2) Calves mo			old.		Do.			0	1	0			జయుపురం ఫారెమ్ట్ల్ల్ రూల్స్న్న్ బ్రహారము యదగిన ఆ౯ె-రిజర్వులలోగాని.	
			ఆరు మాసములు ్	ಪ್ರಿಬಡಿನ	<b>దూడలకు</b> ే		នាត្តខ្មា	సంకత్సర	ముకు.							_	ES
2	1st November 1919	9	Full-grown go		••	•••		Do. డిట <b>ే.</b>			0	1	6	Div	ision,	served lands of Parvatipur	ESTATES
			Full-grown sh מאר אל אלין		••	•••		Do. డిట <b>ే.</b>			0	1	0	<del>పా</del> ర్వతీ:	აცი ₫	విజక్ ఆక్ 8జర్వులలో మేయుటకు	
3	28th June 1920	••	Do. א אלאב יאים	<del>ర</del> ెకు -	•••	• •		Do. డిట <b>ి.</b>			0	1	0			ved lands of Koraput Division. క్ రిజర్వలలో మేయుటకు.	LAND /
								•	laneous.								ACT COMMITTEE
No.	Date of notifi- cation.	Engli	sh name.		Telı	igu na	ıme.		Cart-	load.		avid		Head-	load.	Remarks.	'I W P
,o%	్రభమరము కాబడిన తేది.	<b>G</b> OĄ	్లఘ పేరు,	u.		కెలుగు	ౌపరు.		ಬಂಡಿ	1 8.	ع. ع.ه			<b>త</b> ంఖర్వు	1 8.	రిమార్కు_లు.	le.
1	2nd July 1920 I	Firewoo	d (dead)	• •	Yendu V యెండు వం			_	RS. 4			<b>A</b> . 0		BS. A		Item No. 1 will be charged at the rate of As. 12 per cart-	69)
2	lst May 1914 F	irewoo	d (green)	••	Patchi Va కచ్చి కంట			-	0 12	0	0	1	0	0 0	6	load—only poor reserved lands—Vide notification, dated lat June 1922.  7 1 రు బండి 1 కి ఆ 12 లు చాక్సన 1422 గారు! జాక్ 1 జ తేదిని భక్తించబడిన భక్తారం రిజర్వల నుండి చెచ్చినడాడల వాసూ లుటేయ ఖకును.	[Kalahasti

ానె 4 రు చంటకి ఎగుమతి ఆయేటబ్బుడు బండి 1 కి రూ 2-8-0 లున్ను, కల ఖర్యు 1 కి ఆ 2 లు చెక్కనయా న్నూ, 1928 వ సంగ ఫ్రిబివరి 11 జ లేదిని (భడురము | పశారం జానూ లు చేయబడును.

Item No. 3 will be charged Rs. 2

per cart-load of 100 bamboos

when exported outside the samsthanam limits through Vamsadara river in Gudari and Gunupur Ranges and Re. 1

Item No. 6 bamboo brush for export will be charged at As. 12 per cert-load and Pies 6-Vide notification. dated 11th February 1928.

ానె 6 రు వొడురు కరాఖ ఖండి 1 కిరహా ਜਾਲ ਦ 12 లు, ਚੰਦਬਨ, 1 ਫੈ 6

Veduru or Itharajalli Kampa.

ವದುಕು ಶೆಕ ಯುಕರ ಕಾರಿ ಕಂತ.

Veduliu-

Bandi Bongulu-

Medari Vedullu-

బండి బొంగులు.

మోదరి వెదుర్లు,

వెదుల్లు.

0 1 0

0 0 6

మానికంప.

వెడురుకంపవాడుక నిమి తం.

0 0 6

0 2 0

0 0 3

1 0 0

8 0

0

**5** 0 0 6 0

3

Do.

4 1st July 1920 ...

• 5 11th February

1928.

6 2nd November

1908.

Bamboos ...

Big bamboos

Brush wood

Medari Bamboo

^{*} For export outside the samasthanam an usual rate of Re. 1 per cart-load and Pies 6 per head-load for use within the estate.

No.	Date of notifi- cation.	English name.	Telugu name.	Cart-load	. Kavidi load.	Head-load	. Remarks.	210
රිගෙන්.	. ౖబ్బురము కాబడిన తోది.	ఇంగ్లీషు పేరు. •	<b>శ్</b> లు <b>గు</b> - వేరు.	బండి 1 కి.	కావిడి 1 కి.	తలబరువు.	రిమాడ్కులు.	
			•	RS, A, P,	BS, A. P.	BS. A. P.		
	en en						పైసలు చూచ్పున 1928 వ సంగ ఇబవరి 11 వ రోదిస్పుడుక్కు చకా రం చేసులుకాబడును.	
7	2nd November 1908 and 11th February 1928.	Split bamboo	Bamboo split whether unworked, wrought up. ఇదురు బద్దలు బీల్చినవి, బీల్చనివి, చేసినవి.	1 4 0	0 2 0	0 1 0	Item No. 7 will be charged at Rs. 5 per cart-load for export—Vide notification, dated 11th February 1928.  7 5 5 5 5 5 5 5 5 5 5 5 5 5 5 5 5 5 5	ESTATES LA
		•	·				11 వరేద్భమనర్మకారం కానూ లు కాబడును.	LAND
8	11th February 1928.	Veduru	Kavidí Baddalu	10 .0 0	For export only			ACT
9	Do.	Piccota bamboos	వెదురు కావిడి బద్దలు. Yetham Veduru ఏశం వెదుర్లు.	3 12 0	రజాణాకుమ్మాతం For export only రవాణాకుమ్మ తర	.030		ACT COMMITTEE
10	lst June 1903	Charcoal	Beggulu— బొగ్గులు.	1 8 0	0 1 0	0 0 6	•	(ITT,
11	11th February 1928.	Palmyra tree each	Thatichettu	2 0 0	••	••		E
12	Do.	Palmyra beams per 1,000	తాటి చెట్లు 1 కి. Thatakulu తాటాకులు 1,000 1 కి.	1 0 0		••		
13	Do.	Date tree each	Eetha Chettu— corré Tato 1 8.	0 8 0	••	••		
14	Do.	Tapping fee for date and palmyra tree.	65	0 4 0	each.	• •		<b>Eslabast</b>
	*.		తాటి యీత వెట్లకు కల్లు సీయం	-				e get

#### List of Minor Forest produce and their rates in Jeypore Forest Department.

చిల్లర ఆడవి ఫలసాయకులు, వాటి రోట్లును **శెలియ**జేయు రిశ్బు.

						,	<b>6</b> 3					7
	No.	Date of notification.	Botanical name.	English name.		Telugu name.		R	ate	•	Remarks,	Kalahasti]
Ħ	సెంబరు.	్రపడురము కాబడిన లేది.	బొటానికళ్ పేరు.	ఇంగ్లీషు పేరు.		<b>కెలుగు పేడు.</b>	<b>ప</b> రిమా ణము.	<b>ं</b> 7	కేటు.	•	రిమార్కులు,	三
-PART						•		R8.	۸.	P.		
-41	1	1st November 1917		Dammer Sal Mesin	••	Guggilam— Kan eo.	Maund of 25 lb 25 க்ரு கைல்.	0	6	0	Item Nos. 1 to 3, 7, 12, 13, 16, 17, 19 and 22 to 25	LAI
54	.2	Do.	••	Ralla Bark	••	Rellacheka—	Cart-load of 1,120 lb.	10	0	0	are prohibited under Rule 8 and permits will be	NDHC
	3	Do.	•	Lac	••	రెళ్ల చెక్కా• Lakka— లక్కా-	1,120 മാല മാർ. Maund of 25 lb. 25 മാല കത്ത്യം.	0	12	0	issued by C.F.O.—Vide notification, dated 11th March 1921 and 11th July	LANDHOLDERS'
	4	24th March 1921 and 11th Febru- ary 1928.	••	Tamarind	••	Chintapandu—	Do. (local) Use for export with seed. Use for export without seed.	0	0 1 2	6	1928. నెం.1 to 8, 7, 12, 13, 16, 17, 19, 22—25 ర్లు ఫల సాయాములు 1921 జి సం॥ మార్పి 11 జి చేది, 1928 జి	S' STATEMENTS
						చింత కండు, రవానాకు పిక్క తో, పిక్క్ తీసినది.	aus.				సం॥ జూలై 11 వరేదిన భ్య రం భశారము సాక్షేందుబడి	MENT
	5	2nd July 1900	••	Soapnuts	••	Kunkullu— కుంకుట్ల.	Maund of 25 lb 25 ສາແ ໝານເວເ	0	1	0	నరి. Item No. 3 will be charged	
	6	2nd July 1900 and 11th February 1928.	••	Reed	••	Thunga or Thunga chapalu.	Each Cart-load	0	0 5	3	at Rs. 6 for export—Vide notification, dated 11th February 1928.	PART .
						తుంగ లేక తుంగ చాకులు.	pož 1 8.				ক <b>8</b> రు 1928 వ సం॥ ఫ్రిఖవరి	IV
	7	2nd July 1900	••	Honey	••	Theney— <b>ট</b> হূ.	Maund of 25 lb 25 ສາແ ໝາກ່ອ.	0	4	0	11 వేది (పడురం (ప <b>కా</b> రం రవాణాకు రూ 6 లు చెక్కవ	
	8	Ъо		Arrow-root	••	Palagunda— పాలనుండ.	Do. åes.	0	4	0	వ సూలు చేయబడును.	
	9	Do	••	Mohwa Flower	••	Ippa Puvvu— ఇప్ప పుట్వ.	Do డిట <b>ే.</b>	0	1	0		
	10	Do	••	Сосоод	••	Kasangi Kayalu— కోసంగ్రాయలు,	Per 1,000	0	2	0	•	211

No.	Date of notifica- tion.	Botanical name.	English name.		Telugu name.		R	ate	•	Remarks.	ĸ
ైసెంబరు.	్రభచురము శాఖడిన లేది.	బొటాధికలు చేరు.	ఇంగ్లీషు కోరు.		<b>ొలుగు ో</b> య.	పరిభాణము.	Tổ đ	ໝ.		రిమారు _{గ్ర} ాలు <b>.</b>	212
		4					RS,	, <b>A</b> .	P.		
11	2nd July 1900	••	Pippalamodi	••	Pippslamodi — పిక్సలమాది.	Maund of 25 lb 25 ສາແ ໝາກອ.	0	4	0		
12	Do	••	Pongam seed	••	Kanugapappu— శానుగత్తు.	Do. Ĝés⁴.	0	1	0		
13	12th June 1922	••	Mohwa seed	••	Ippapappu— ಇಪ್ಪಪಪ್ಪು	Do. డిట్	0	1	6		ES
14	1st September 1902	••	Mohwa oil	••	Ippanune— ఇప్పనూ-7.	Per kunchem	0	4	0		TATI
15	1st September 1909	••	Cleaningnut	••	Indugukayalu— ఇండుగు శాయలు.	Maund of 25 lb. 25 ខាន សា	0	0	6		38 L
16	30th January 1928.	••	Wax	••	Mainamu— పెునము.	Do. åer•.	1 1	2	0		' מאו
17	Do.	••	Sambur horns	••	Kanusukommulu— కను సుకామ్తులు.	Do.	0 1	2	0		ACT
18	1st September 1909	**	Sambur skins	••	Kanusuchermamulu— ຮັດສ່ານສຽງໝາຍ.	Per skin	0	4	0		ESTATES LAND ACT COMMITTEE
19	<b>Do.</b>	••	Vasantagunda	••	Vasantagunda— పాంశనుండ.	Maund of 25 lb.	0	4	0		LLIN
20	Do.	••	Musk	••	Buthupilligeddalu బూతుపిఖ్హి గౌడ్డలు.	Do. &⊌*•.	0	2	0		EE
21	1st November 1909	••	Deer skins	••	Duppi charmamulu— మప్పిచర్తములు.	Each	0	1	0		
22	30th January 1928.	••	Deer horns	••	Duppi kommulu— దుప్పేకొమ్తులు	Maund of 25 lb. 25 சா வ	2	В	0		
23	Do.	••	Gallants	••	Karakkayalu— కరా _{ర్ల} యలు.	Do. డిట <b>ి.</b>	0	1	0		F
24	lst June 1922	••	Shekai	••	Shekai— 4 = -cw.	Do. డిట <b>ే.</b>	0	1	0		Kalahasti
25	lst July 1911	••	Nuxvomica seeds	• •	Mushidiginjalu— ముషిడిగింజలు,	Do.	0	0	6		<b>53.</b> 55.

26	Do.	• •	Markingnuts	••	Nallajeedi ginjalu— rg sances.	Do. مناب	0	Ò	6	Item No. 28 will be levied per batti as annual	
27	11th February 1928	••	Gooseberry	• •	Usirikayalu త్రికి కాయలు.	Per head-load sency. Per kayadi load		1 2		royalty for the removal from all the reserves and unreserves of the Jeypore	<b>Kalaha</b>
						కావిడిఖర్వు. Cart-load	1			Samasthanam— <i>Vide</i> notification, dated 11th March 1921.	产
28	3rd January 1917.	••	lron ore	••	Inaparai— ఇవకరాయి.	బండిబక్వ. Maund of 25 lb. 25 పాణమణ	0	2	0	ాం 28 రుకు 1921 వ సం॥ మార్చి 11 వ లేది వోటిఫికోన ను   భశారం యినభాలాయి	LA
29	8th April 1921	••	Sal bark	••	Guggilapu chekka— స్మంప్రవేక్క్.	Do. డిట <b>ే</b> .	0	2	0	జయపురం సంస్థానం రిజర్వు ఆగ్ -రిజర్వలనుంచి తీయాటరు,	ĦŨŊ
30	Do.	••	Saj bark	••	Nallamaddi chekka— శల్లమద్ది శేక్క.	Do. డిట <b>ి</b> .	0	2	0	్ర బట్టి 1 కి సంవత్సరం 1 కి రూ 2 లు చౌత్యన వాస్తూలు	(0LD
31	1st June 1922	••	Bison horns	••	Gorapothu kommulu—	Do. &&••.	1	0	0	ి చేయబడును.	Landholders'
32	Do.	• •	Wild buffalo horns	••	Karupotu kommulu— కారుపోతు కొమ్మలు.	Do. åer⁴.	0	8	0		
33	Do.	• •	Tender bamboo sho	oots.	Veduru kanji— వెదురుకండి.	Per head-load కలబర్వు 1 కి.		0			STATEMENTS—PART
			•		l	Per kavadi load.	0	0	6	•	ENZ
34	Do.	••	Rattans	••	Bethulu— විඡානා	Per head-load తలబర్వు 1 కి.	0	2	0		78 <u> </u>
35	Do.	••	Gooseberry pulp	••	Usirika pappu— ఈసి8క చబ్బ.	Maund of 25 lb. 25 <del>ஜ</del> ான்	0	1	0		PART
36	Do.	••	Kosangi seed	••	Kosangi ginjalu— కోసంగి గింజలు.	Do. డిట <b>్</b> .	0	0	6	Item No. 36, prohibited under Rule 8—Vide noti-	, IV
37	<b>Do.</b>	••	Kosangi oil	••	Kosangi Nune లోసంగ్రమా సె, కునుమమా సె.	Per kuncham కుంచం 1 కి.	0	2	0	fication dated, 11th July 1928.	
38	Do.	••	Capparis grandis	••	Nallupi— శల్లుప్పి.	Maund of 25 lb. 25 ற்ய வய	0	.1	0	సె 36 రు 1927 వ సం॥ జా 📑	
39	Do.	ere .	Ippa leaves	• •	Ippakulu— ఇశ్చఆకులు.	Per head-load	0	. 0	3	ారం సామ్థించబడేనది. -	
<b>4</b> 0	Do.	••	Modugu leaves	• •	Modugakulu— హాదుగుఆశులు.	ేDo డిటా•.	0	0	.3		<u>9</u> 13

No.	Date of notifica- tion.	Botanical name.	English name.	Telugu name.	·	Rate.	Remarks.	ಣ
స్థంబరు.	్రభచురము జాబడిన లేది.	<b>బొ</b> టానిక <b>్</b> పేరు.	ఇంస్లేషు పేరు.	శెలుగు పేరు.	<b>ప</b> రిమాణము.	ිර් <b>සා.</b> ·	8చూర్కులు.	214
						RS. A. P.		
41 7 42 J		•	Fibres and creepers, i.e., mushidi pasi and chetaattu tiva.	••	Per headload.	0 0 6	For Public Works Department one cart-load = 13½ c.ft.—Vide page	
	•			ముష్డిక, పాసి, చేటకట్టు తివ్వ మొదలగు తివ్వలను నారలకు.	<b>కలబర్వ</b> 1 కి.		10 of the Forest Supplement of the Vizagapatam district Gazette for February 1921.	ES7
43	1st June 1922	••	Date leaves	lthagaddi— యాతగస్థి.	Do. డిట్	0 0 3	డి.పి.డబ్లియు.వారికి బండి 1 కి 131 ఘనఆడుగులు బాబ్బన విశాఖ	ESTATES
44	Do.	••	Tamarind seed	Chintaginjalu — -ට්ටර් බ්ටක්කා	Maurd of 25 lb. 25 ฮาแ ซะแ	0 0 3	భట్నం ఫారెస్టు సప్లి మెంటు లా క్షిబవరి 1921 సంవత్స	S LAND
45	Do.	• •	Medicinal herbs	Pippalagaddi and vasa పిప్పలగడ్డియా, వసయా.	Do. డిట <b>్</b> .	0 0 1	రంల ( ක්සාවංක්කම් දිසි.	ND A
46	Do.	::	Bamboo sticks	Munakala chetiveduru karralu. – మున శాల చేరిచెదురు క్రరలు.		0 2 0		ACT COMMITTEE
47	Do.	••	Bison skin	Gorapothu chermamu గొరపోశు భర్మము.	Per skin	0 4 0		LIMN
48	Do.	••	Wild buffalo skin	Karupoth chermamu కారుపోతు చర్చము.	Do.	0 4 0	•	TEE
49	Do.	••	Bear skin	Yelugubanti Cher- mamu. කාමාන්හරේන ජ ජුනාමා.	Do. &es⁴.	0 4 0		
50	Do.	••	Wild goat skin	Adavimeka Cher- mamu.	Do.	0 1 0		
51	Do.	•••	Red earth	ఆడవి మేక చర్చము. Yerramannu య్యారమన్ను.	der. Per cart-load nod 1 s.	1 4 0		[Kalahasti
52	9th October 1920	•••	Rough stone	Chekkani Rai	Do. āer ⁴ ,	0 1 0		SH

	<i>5</i> 3	Do.	••	Chisseled stone	• •	Chekkina raj ಪಕ್ಷ್ಮಿನರ್ಯು	Do. డి.హో.	0	2	0		<b>F</b>
	<b>54</b>	Do.	••	Metal	••	Metalangi— పాట్లంగి.	Do. డిట <b>్</b> .	0	0	6		Kalahasti ]
	55	Do.	••	Gravel	• •	Kankara—	Do. 815-6.	0	0	6		<u> </u>
۲ 1	56	Do.	·••	Lime stone	••	Sunnapurai— సున్న పురాయి.	Do. <b>డి</b> టా <b>ే.</b>	0	1	0		
-PART	57	11th March 1921	••	Gold collection	• •	Bangaram Theeyadam బంగారము తీయడము.	Per family a year.	6	0	0	For washing gold in Rollab river and its tributaries	LA
7	58	1st June 1903	••	Leaves for plates	• •	Addakulu— ভদ্ৰাজ্ঞ	Per head-load	0	0	3	lying within the Jeypore Estate.	NDH
-55	59	Do.	••	Paper grass	••	Kopirigadda efilozofi.	Do. &e5⁴•	0	0	3	జయపురం సరికచ్దులలో భవ్వ రొ ల్లాబు నరియున్నూ చాని భువ	0LD
	60	1st December 1906.	• •	Adda Twina	••	Addanara — ലൂട്ടുത്ത്.	Do. ಪಿಟ್•••	0	0	6	నడుకులోనున్నూ బంగారము కడిగే బ్రతి కుటుంభము 1 కి	LANDHOLDERS'
	61	Do.	••	Wild Brooms	• •	Konda Cheepuru కాంజపీఖరు.	Do. డిటాం.	0	0	3	సంవత్సరమునకు రూ. 6 లు చౌక్సున నియమించబడినది.	
	62	2nd November 1908.	••	Thatch grass	••	Nethagadda— ਕੋਰ ਕਫ਼.	Per cart-load	0	5	0	w - Ja poolatou augum.	STATEMENTS-PART
			4				<b>బ</b> ండిఖర్వు 1 కే					ZNZ
				•		•	නියි නජාදු 1 <b>දි</b>	0	0			rs-
	63	1st November 1909.		Sal leaves		Osiggalarus aless f	తలబర్వు 1 కి. Per K. L.	0		3		, <del>d</del>
	ŲJ	180 Hovember 1809.	••	Salleaves	••	Guggelapu aku — స్క్రిలఫు ఆకులు.	ชามลิ 1 ธิ.	·		6		1RT
						•	Per head-load కలబర్వు 1 కి.	0	0	3		IV
	64	11th February 1928.	Bombax Mala bori- cum Floss.	Silk cotton	• •	Burugududi—	Maund of 25 lb.	0	1	0	Royalty should be collected duly when the produce	
		_				ఖూరుగుమాది.	25 హे॥ మణుగులు.				60 and 61 is exported out-	
	65	Do.	Melia Indica seed.	Margosa seed	••	Vepaginjalu— - వేకనింజలు.	Do. డిట <b>ే.</b>	0	0	6	side the Jeypore Estate. 7 60, 61 ర్లు మొగుమరి చేయ	
	66	Do.	Terminalia Bell- rica fruits.	Tadi Fruits	••	Tadipandulu—	Per head-load	0		6 0	బడినళుడు నూ ₍ త మే రాయిల్టీ వాసూలు చేయబడును.	215
						తాడికుండ్లు.	తలబర్వు 1 కి, కావిడి 1 కి.					Ů.

ESTATES LAND ACT COMMITTEE	

No.	Date of notification.	Botanical name.	English n			Telugu name.		R	ate	) <b>.</b>	Remarks.	
నెంబరు.	్రభమరకుు కౌబడిన లేది.	బెటానికలు పేరు.	<b>ఇం</b> గ్లీ ఘ	పేరు.		<b>శెలుగు</b> ేవరు.	భరి <b>మాణము.</b>	-	రీటు	<b>.</b>	రిమార్కు_లు.	
								Rs.	. ·A	· P·		
67 1	lth February 1928.	Aigle Mermelos	Fruits	••	••	Maradipandulu—	Per head-load	0		0 0		
						<b>మా</b> రడికండ్లు.	తలబడ్స్ 1 కి, శావిడి 1 కి.	-		•		
68	Do.	••	Khus-Khus	••	••	Vattiveru— కట్టెవేరు.	Maund of 25 lb. කතාර 1 දී.	0	8	0		
69	Do.	Hemidsmus Indi- cus roots	Sarasaparilla		••	Sugandhi Veru—	Do.	0	4	0		
						<del>సుగంది వే</del> రు <b>.</b>	డిట <b>ి.</b>					/
70	Do.	••	Cheerata	••		Nela Vemu— నేల వేము.	Do. گفت•.	0	4	0		
71	Do.	Asparagus Race mosus roots.	••			Satavari—	Do.	0	1	0		
						ళతావరి.	ā65°.					
72	Do.	Cassia Auriculate.	Bark	••	• •	Thangedu chekka— తంగోడు చెక్కా.	Do. &e∽•.	0	2	0		; (
73	Do.	Morindacetin Folia bark.	••			Thogaruchekka	Do.	0	4	0		
	•					€ గరు చెక్చ.	å₩•.					
					Ex	planation.						

- ... Rates for timber squared in the Forest are fifty (Rs. 50) per cwt. higher than rough.
- 2 2nd November A head-load should be taken as equivalent to 1 c.ft. or 56 lb. Two head-loads will be taken as a kayadi load and 10 kayidi loads or 1908. 20 c.ft. or half a ton equal to one cart-load.
- Seigniorage for a yoke-load (in the case of bullocks) half the rates for a cart-load and for a yoke-load (in the case of buffaloes) three-3 11th March 1921. fourths of the rates for a cart-load.
- 4 2nd November Green firewood includes only the classified species fit for fuel and not for building or other purpose. 1908.

ఓక తల బర్వు లేక మనపుటడుగు లేక 56 పాసులకు సమానము. రెండు తలబర్వులు ఓక కావిడి బరువగును. 10 కావళ్లు లేక 20 ఘనపుటడుగులు లేక ఆరిటన్ను ఓక బండి బర్వు సమానము.

ఎద్దలాగిన పూజుబరుత్ర ఆరబంకి బరుత్రకు సమానము, పోతులాగిన పూజు బరుత్ర శే బంకి బరుత్రకు సమానము.

పచ్చి వంట చెరుకు ఆనగా ్రగత్యేకమంగా వంటచెరుకు ైక ప్రప్రామానించవలసిక తరగతులు. ఇండ్లు కట్టుటకుగాని లేక యితర పనులకు వుపయోగమైన కలప పచ్చి వంట చెరుకు విమిత్తముకాడు.

K. MARUTAPALLU GOWNDRB,

Chief Forest Officer.

CHIEF FOREST OFFICE, JEYPORE, Dated 3rd November 1922.

(True copy

## Memorandum by Mrs. Akella Subba Lakshmamma, mother and guardian of Akella Suryanarayana Rao, and Akella Venkata Papayya Sastri, Minor Proprietors of West Shermahammadpuram Estate.

1. The late father of the minor proprietors purchased the above estate for a heavy sum of over five lakhs of rupees in the year 1930, the remaining portion having been purchased by Perlas of Vizianagram. The price paid worked out 25 times the net annual rental value of the said estate. After purchase, we improved the irrigation sources of the said estate principally the big tank in Budumuru village the chief irrigation source at a cost of over Rs. 14,000. The rate of rent under the said tank is not very high being about Rs. 14 to Rs. 16 per acre on an average. The annual peshkash and other public charges payable on the said estate are Rs. and the net annual income is about Rs. at present.

The estate is near Chicacole situated within eight miles of the town Chicacole a good market centre where the present rate of paddy is about Rs. 60 to Rs. 70 per garce. The ryots are fairly well to do and belong to the Kalinga caste, a well educated, intelligent, crafty caste. It, is difficulty to realize the rents, and large arrears are remaining uncollected owing to the recalcitrancy of the ryots. The good management the contentment and the prosperity of the ryots are evidenced by the fact that, while there have been complaints from the ryots in other estates in the district, no complaints have been preferred from the ryots of this estate, when the committee was holding its sessions at Vizagapatam. The absence of any such complaints made me believe that it was unnecessary to lead any evidence before the committee or submit a memorandum.

- 2. From the peshkash payable on the estate, you may be pleased to see that it is one of the estates heavily assessed to Government land revenue having been originally carved out of the Haveli lands of the Government, in what was then known as the Chicacole Circar. The Government fixed the peshkash at a heavy proportion of about two-third and the proprietors believed that they obtained rights of property in Government lands thus parcelled out, and the Estates Land Act. Sections 27 and 28 fixed the rents remaining in 1908, when the Act was passed as fair aid equitable, and on the strength of the said enactment and the assurance that these rents were fixed as final, the minor's father invested a large sum of money above named as a fair price at 25 times capitalized value of purchase money, calculated on the rentals then existing. I apprehend that the committee is adopting a policy of disturbing the equilibrium of the rents now realized and lawfully payable under the provisions of the Estates Land Act.
- 3. The computation of rates of rent, finally sanctioned in the neighbouring estates of Urlam, Siripuram were fixed by the High Court at Rs. 70 and Rs. 67 per garce, soon after the passing of the Estates Land Act. If money rents now payable in our estates are converted into grain, there will be considerable margin of profit to the ryots owing to the rise of prices, the money rents paid work out considerably less than the grain rent or the waram rents. Land values in the estates and the neighbourhood increased enormously after the Estates Land Act was passed and both melvaram and kudivaram fetched high prices as can be seen from various sales, mortgage sub-leases or other transactions entered into by the ryots as well as the purchases of the melvaram.
- 4. The small proprietors who have invested all their savings in the purchase of such estates deserve special treatment and consideration as the income from such estates is the main source of the livelihood and the support of their families and dignity, and the means of discharging their liability to Government. Whatever may be the case with regard to ancient, zamindaries or big landed estates, these minor proprietors like minor inamdars in whole village estates, deserve special consideration at the hands of the Government. Until the Estates Land Act was passed, they were considering themselves proprietors of both warams, as under settlement, with them the Government took a large proportion of revenue as peshkash and left the balance as consideration for support of their dignity, status and the maintenance of their families.

When the Estates Land Act was passed declaring or confirming or newly conferring occupancy ryots in the holdings in the said estates, these proprietors had at least the satisfaction and fell that they could be sure of the rents they were realizing at the fime from the ryots, with periodical enhancement by two annas in the rupes under section 30 of the Estates Land Act.

It is believed that there must be other estates in the presidency which have changed hands subsequent to the Estates Land Act. But being a lady I have no means of obtaining information regarding them. The Agriculturists' Debt Relief Act has affected the middle class landholders to a large extent and any disturbance of the existing equilibrium is likely to result in more deleterious consequences to such small holders, while the general

economic condition of the poorer class of ryots may be improved to some extent by the ameliorative measures like the Debt Relief Act. Their credit in the money market has considerably been shaken and many of them are finding it difficult to raise money for necessary expenditure even for the cultivation of their lands, for the maintenance of their families in bad seasons while lenient landlords have been hit hard for their generosity in the past in dealing with the ryots and while the richer class of ryots, able to discharge their debts in full are gloating over the unmerited benefit conferred on them by the legislature. Many hard-earned incomes honestly invested on agricultural land have evaporated leaving some middle class families almost destitute; a further and uniform reduction of the rents irrespective of the middle class, is likely to over benefit a section of people not deserving of such consideration and adversely affecting the legitimate proprietary interests of the classes, particularly affected, if any policy of a flat and uniform reduction of rents or revision of rents in all estates is followed, without due regard to the special circumstances of individual proprietors and landholders. They cannot accept with equanimity any legislation calculated to deprive them of the benefits now enjoyed without adequate compensation as in any way other than expropriatory in character. They were having strong apprehensions entertained that additional taxation may also be restored to, to augment the general revenues and in such case the small proprietors will be wiped out of existence altogether; in the nature of things it is impossible for respectable middle class people enjoying a decent income and accustomed to a particular standard of living comfort, to take to occupations of labour or profit. The difficulties in the case of minors is too obvious to need mention, unless the Government who are and should be regarded as the lawful guardians of all minors, will take special measures to protect the interests of minors at least during their minority; their interests suffer a great deal inasmuch as their education, further well being and position in life will be altered for the worst by the sudden change in existing state of things; if the Government wishes to nationalize land it is much better that the Government should buy off the estates at least of those proprietors who have purchased them subsequent to Estates Land Act, rather than seek to obliterate them by imposing heavy burdens on their slender resources and thus pauperise them by reduction of rent or by imposing of agricultural income-tax, death duties or such other measures calculated to affect them still more considerably.

I therefore humbly and respectfully pray that our estate and estates similarly situated may be exempted from any proposed legislation regarding the amendment of the Estates Land Act and to protect the interests of infant proprietors in any case and to buy up their estates at the cost price if the Government do not think fit to exempt them altogether repaying at least the cost price paid for the purchase of their estates.

			Dry.			W	et.
I	iato		Extent of occupied land.	1	Late	•	Extent of occupied land.
<b>25</b> .		. P.	ACS.	BS.	A.	P.	AGS.
1	0	0	212.05	1	0	0	12.08
1	8	0	354.35		8	Ō	94.48
2	0	0	808-60	2	Õ	Ŏ	118-24
2	8	0	38.72	1 2 2	8	Ŏ	23.52
2 2 3 3	0	0	1,047·84	3	0	Ŏ	260.03
3	8	0	56·68	3	8	0	112-18
4	0	0	610-03	4	0	Ò	253.20
4 5	8	0	127-93	4	8	0	0.99
	0	0	694'02	5	0	0	204.05
5 6 7 8	8	0	83·12	5	8	0	124.13
6	0	0	224.01	6	0	0	499.56
7	0	0	53.63	7	0	0	123.53
8	0	0	57.04	7	8	Ó	154.01
9	0	0	331.89	8	0	0	171-19
10	0	0	8.09	9	0	0	333.77
				10	0	0	18-88
				11	0	0	0.63
				12	0	0	102.08
				13	0	0	3.57
				14	0	0	14.37
				16	0	0	4.30
				17	0	0	14.81
				18	0	0	14.49
			4,709.00				2,736.0

(Total of wet and dry-7,445.00 sores.)

#### Answers.

(1) (a)	Rates of rent—		•	
Classification o	Nature of soil.	Irrigation facilities.	Crops grown	Bates.
(1)	(2)	(8)	(4)	(5)
Dry	Patigudde or old village- aite.	Wells (unfailing supply).	Tobacco, chillies and ragi.	xe. 5 to 10
	Red soil	Do.	Tobacco, chillies and ragi and also ground- nut and horsegram.	3 to 6
	Red gravel	Nil	. Groundnut, horsegram and redgram.	2 to 4
	Black saline or nalla or krishna revadi.	Nil	. Cumbu, regi and jonna.	2 to 4
	Sandy	Na	. Groundnut, ragi and horsegram.	1 to 4
Wet	Red loam or yerra revadi.	Tanks (rainfed)	. Paddy, ragi, greengram and gingelly.	5 to 10 and 12 to 18 only under one tank.
	Sandy learn or chavuka or isaka.	Do	. Paddy	1 to 10
	Chaviti kare or Alcholine soil.	Do	, Paddy	1 to 8

(Note —The above rates were fixed at the time of Settlement in 1905 with reference to the yielding capacity of the several classes of land.)

- (b) Rents are paid in cash but not in kind.
- (c) The estate was surveyed and settled during 1902-1905 and the above rates have been in force since then with no further revision. Although revision was due since 1925, the rates were not revised as the then proprietrix was a minor and as the estate was indebted. In 1930 the present proprietors came into possession but owing to the economic slump and out of regard for the economic conditions of the ryots, no revision has been undertaken up-to-date. The prior history of the rates is not immediately traceable.
  - (2) No customary levies or cesses are collected.
  - (3) (a) i. Total number of tanks—46.
    - ii. Irrigation channels from gedda—1.

All the tanks except three in the village of Budathavalasa and one in Thamvada are entirely dependant on rains and there is not sufficient supply of water owing to the frequent failure of the monsoon. The excepted tanks are fed by channels from geddas or hill streams.

- (b) Generally in good condition; but, like the bunds of any other tanks, the bunds of some tanks require the usual and periodical strengthening, say once in five years. Steps are being taken in this direction.
- (c) Amount spent for repairs and improvements during the last seven years, i.e., since the present proprietors came into possession—Rs. 22,000 in round figure.
  - (d) Extent of tank-beds assigned for cultivation—Nil.
  - (4) Extent of waste lands assigned for cultivation since 1908-1,186 acres roughly.
- (5) Accounts of Revenue Administration.—Village demand, collection and balance books giving pattawar particulars and daily chittas or remittance lists are maintained by the village officers. Duplicate copies of Demand, Collection and Balance books, the daybook, the ledgers and other subsidiary accounts are maintained in the Manager's Office. There is a regular audit of these accounts by certified Auditors.

(8) Demand and collection from the several villages in the estate.—

	Wame :	of will	Lgo.			Total dem fasii 18		for	1	verage of disction ast three oth arre	yer yer	ring	Current col of faeli 1		
		(1)				(2)				(8)	)		(4)		
						RS.	٨,	P.		1.5.	٨.	P.	RS.	4.	P.
1	Budumuru		••	••	••	9,321	1	5		9,223	10	6	8,168		
2	Murapaka			• •		7,852	13	4		7,992	12	11	7,143	6	4
	Guntukupeta			• •	• •	1,199	12	0		1,248	4	9	1,136	11	9
4	Chinniahpeta		••	••		846	3	2		847	1	9	841	3	9.
5	Thamvada					2,711	12	4		2,738	4	0	2,608	0	2
6	Suryanarayanapu	razza		••	••	205	8	7		205	14	5	205	10	10
	Rayaningaripeta			••	• •	960	12	11		947	6	6	942	12	8
	Budathavalasa			••		2,601	1	4		2,599	3	2	2,564	11	9
9	Mettavalasa		••	••	• •	710	13	3		700	3	10	695	12	0
10	Pedaraopalli					3,734	5	1		3,866	11	8	2,932	4	11
	Koyyam	••		••	••	6,167	5	11		5,037	5	2	3,444	10	8
				Total		36,311	9	4	•	35,406	14	8	30,683	1:	3 3

- (7) (a) Total number of pattas in the estate-945.
  - (b) Number of pattadars who sublet their patta lands (entire pattas)—16.
- (c) Rates or amounts of rent realized by such pattadars—2 to 3 times the cist payable to the estate.
- (8) Prevailing rates of rent in whole inam villages within the Estate.—Dry—Rs. 6 to 10 per acre. Wet—Rs. 6 to 12 per acre.
  - (9) Forests.-Nil.
- (10) Private land.—Acres 31.04. Recently purchased either in Court auction or by private negotiations.
  - (11) Survey.—The estate was surveyed by private agency during 1902-1904.
  - (12) Origin of the estate.—No Sanads or historical documents are available.

The entire Shermahammadpuram Estate which had originally belonged to some Nawab, appears to have been auctioned by the British Government for arrears of peshkash and purchased by the Godey family of Vizagapatam. Subsequently, it devolved on Ankitam Bangaramma Garu who was a daughter of the Godey family. Mr. Ankitam Venkata Bhanoji Rao, the last holder, sold the estate in two portions in the year 1930 to his creditors, Messrs. the Perlas of Vizianagaram and Akellas of Vizagapatam, East and West respectively.

The present owners of this West Shermahammadpuram Estate are (1) M.R.Ry. Akella Suryanarayanarao Pantulu Garu and (2) M.R.Ry. Akella Venkata Papayya Sastri Garu of Vizagapatam. They are minors and the estate is managed by their mother and guardian Sri Akella Subbalaksmamma Garu.

The amounts of peshkash and cesses payable on the estate are noted below:-

		rs.	A,	P.
(1) Peshkash		8,112	0	9
(2) Cesses for fasli 1346	••	3,200	10	0
Total	••	11,312	10	9

Challan.

Rs. A. P. Remittance into the Huzur Treasury at Vizagapatam . . . 1,000 0 0 (Rupees one thousand only).

Der.	Ř	Village,	Pattadar's name.	Demand	(brought forw fasli 1845).	ard from	Subsequent costs	Total of columns		Collections.			Balance.		Remarks.
number	Suft namber.			Principal (Land Revenue),	Interests and costs.	Total.		(7) and (8).	Principal.	Interests and costs.	Total.	Principal,	Interests and costs.	Total.	
l)	(2)	(3)	(4)	(5)	(6)	(7)	(8)	(9)	(10)	(11)	(12)	(13)	(14)	(15)	(16)
				RS. A. P.	RS. A. P.	RS. A. P.	RS. A. P.	RB. A. P.	RS. A. P.	RS. A. P.	RS. A. P.	RS. A. P.	RS. A. P.	RS. A. P.	•
L	88/32	Pedaraopalli,	12-B, 22. Arangi karu- vadu,	167 10 4	128 2 9	295 18 1	••	<b>29</b> 5 18 1	••	••	••	167 10 4	128 2 9	295 18 1	written off. The High Court decided the appeal
2	134/88	Murapaka	2-B, 2-D. Malipeddi Papinaidu.		16 15 5	16 15 8	•••	16 15 5		••	••	••	16 15 6	16 15 B	Interest may be written off.
3	185/88	Do	2.H, 80. Malipeddi Dapinaldu.	••	4 4 1	4 4 1		4 4 1	••	••		••	4 4 1	4 4 1	Do.
4	186/93	Budumuru	20. Jallu Latchumudu,	74 14 2	41 7 8	118 5 10	•••	116 5 10	••	••.	••	74 14 2	41 7 8	116 5 10	Lands purchased in sale and delivered to the Estate.
5	138/88	Do	<ol> <li>Pedanayuni Kith- ayyagari Janaki-</li> </ol>	98 7 (	3 22 3 3	115 10 9	48 12 9	159 7 6	98 7 0	66 0 0	159 7 6	••	••	••	••••
8	143/98	Do	ramayya. 12. Gonapu Bucham- mah,	113 6 4	40 14 3	154 4 7	••	154 4 7	••	••	••	113 6 4	40 14 8	154 4 7	Lands purchased in sale and delivered to the Estate.
7	145/38	Murapaka			0 9 7	0 9 7	617	6 11 2	••	••			6 11 2	6 11 2	Interest may be written off.
	148/88	Do	Nayudu 40. Musala Appala		1 4	14	4	1 4 4		••	••		1 4 4	1 4 4	Do.
	149/88	Thamvada			1 15 (	1 15	3	1 15 0				••	1 15 6	1 15 6	Do.
	152/88	Murapaka	appadu. 27. Mecsala Chinnap-	32 9 1	0 18 19 2	61 7 (	)	51 7 0	82 9 10	18 18 2	51 7 0		••		****
L	166/88	Do	payya. 2-G, 2-K. Landa Lat-		201	20	5	2 0 5		••	••	••	205	2 0 5	Interest may be written off
	167/88	Ъо,	chigadu, 2-L. Malipeddi Papi		1 6	1 1 6	i	1 6 1	ı <b>.</b> .	••		••	161	161	Do.
	168/83	Do	Mallipeddi Papi	**	4 4 10	4 4 10		4 4 10	••	••	••		4 4 10	4 4 10	; Do.
Ļ	169/38	Do	Nayudu. 131. Mallipeddi Papi Nayudu.	••	0 15	0 15	2	0 16 2	·	••		•• (	0 15 2	0 18 5	Do.
5 6	170/88 171/88	Коууат Do	33. Thara Ankamma.	87 7 72 2	5 21 15 1: 6 81 8 4			60 0 0 103 6 0		22 8 7 	60 0	72 2 8	81 8 4	108 6 0	Lands purchased in sale and delivered to the Estate.
7	178/38	<b>D</b> 0		84 12	6 21 15 (	56 12 (	2 14 4	69 10 4	84 12 6	24 18 10	59 10	•••	••	:	hatare,
3	174/88	Do	mayya. 100. Dharapu Yerak- ayya.	68 12	6 49 8 6	118 0 (		118 0 0	••	••	••	68 12 6	49 8 6	118 0 0	Lands purchased in sale and delivered to the Estate.
ļ	175/88	До	108. Kurimnia Appajna ramayya.	- 45 9	0 86 15 (	82 8 (		82 8 0	• • • • • • • • • • • • • • • • • • • •	••	••	45 9 0	86 <b>1</b> 5 0	82 8 0	Do.
1	182/33	Thamvada		11 12	8 15 0 10	26 13 (	3 6 11	80 4 5	11 12 8	18 7 9	30 4 8	• • • •	••	••	
	189/33	Коууат	1, 74. Massi Surannah.	420 B 6	177 0 2	597 8 8	77 3 0	674 11 8	••	••	• •	420 8 6	254 3 2	674 11 8	
	88/84	Budumur <b>a</b>	51, 88. Balivada Dher-	••	4 0 0	4 0 0	••	4 0 0	••	••	••	••	4 0 0	4 0 0	Interest may be written of be
	89/84	Коуузт	ma Rac. 81, Mazzi Appanna	26 0 3	17 11 4	48 11 7	15 14 10	59 10 5	••	, ••	••	26 0 8	33 10 2	59 10 <b>5</b>	Amount of Rs. 59-10-5 deposited in the Court by third party. Cheque petition filed.

223

		Budumuru	105. Malla Soorayya.	10 11 10	25 14 4	86 10 2	821	44 12 8	10 11 10	84.0 6	44 12 3	**	4.1	••	****
2	5 91/8	Коууви	71, Allamsetti Bhas-	54 2 1	24 10 9	78 12 10	••	78 12 10	54 2 1	15 18 11	70 0 0		8 12 10		Interest may be written
	6 98/3	Budumuru , .	kara Bao. 45, 86, Goinau Simha- dri.	22 0 0	15 11 4	87 11 6	••	87 11 4	••	••	••	22 0 0	15 11 4	37 11 4	and delivered to the
<b>#</b> 5	7 94/8	Do	146. Balivada Dhar-	4.	4 0 0	4 0 0	••	4 0 0		**	••		4 0 0	4 0 0	Estate, Interest may be written
	28 96/8	Koyyam	ma Rao. 21-A. Dhoni Kerlayyah.	74 8 0	28 12 10	102 15 10	12 19 1	115 12 11	••	••	••	74 8 0	41 9 11	115 12 11	and pending in the
PART	9 97/8	1 Do	8, 51-A. Mazzi Sur-	1 10 6	24 8 6	26 8 0	8 8 5	84 6 5	••	••	••	1 10 6	<b>92</b> 11 11	34 6 B	Court. Do.
Ä,	98/8	Do		27 9 11	21 2 5	48 12 4	7 13 2	56 9 6	11 0 0		11 0 0	16 9 11	28 15 7	45 9 6	Do.
<b>ਬ</b> *	31 99/2	Pedaraopalli,	ma. 11. Lolla Pentayya	72 13 4	29 6 1	102 8 5	14 2 9	116 6 2	72 13 4	15 10 O	88 7 4		27 14 10	27 14 10	Execution Petition will be
۽ کي ع	140/8	Коууат	14, 18-A. Mazzi Sur- anna.	56 6 10	31 9 2	88 0 0	••	88 0 0	••	••	••	56 6 10	81 9 2	88 0 0	filed.  Land purchased in sale by the Estate and not
7 .	8 141/8	i Budamuru	9. Pande Soorayya	86 1 2	85 4 6	121 5 8	••	121 5 8		••	••	86 1 2	85 4 6	121 5 8	yet delivered.  Lands purchased in sale by the Estate and deli-
1	84 49/2	5 Pedaraopalli.	6. Arangi Chinnayya,	181 4 11	88 15 10	170 4 9	18 15 7	184 4 4	44 0 0	••	44 0 0	87 4 11	52 15 5	140 4	vered. 4 Execution Petition filed and pending in the Court.
	65 61/8	Do.	<ol> <li>Arangi Narasam- ma.</li> </ol>	88 7 5	88 5 7	116 13 0	14 7 5	181 4 5	1 14 0		1 14 0	81 9 5	47 18 0	129 6 5	Do.
2 2 1	36 52/2 37 63/3 38 54/3	Do.	9. Konkena Appanna. 5–7. Arangi Sanyasi 44. Arangi Kurmannak.	5 12 2 0 2 0	89 5 8 75 1 5 87 2 1	45 1 5 75 3 5 87 2 1	4 9 5	49 10 10 76 8 6 87 2 1	5 12 2 0 2 0 	41 4 4 54 14 0 28 0 0	47 · 0 · 8 · 65 · 0 · 0 · 28 · 0 · 0	••	2 10 4 20 8 6 9 2 1	2 40 4 20 3 5 9 2 1	Interest may be written off. Do. Do.
8	9 85/8	Do.	43, 39. Arangi Buch-	••	28 15 3	28 15 8		28 15 8	••	20 0 0	20 0 0	••	8 15 8	3 15 3	Do.
4	10 56/2	Do.	anna. 42. Arangi Lingayya-	15 4 0	44 8 1	59 12 1	••	59 12 1	15 4 0	29 12 0	45 0 0	••	14 12 1	14 12 1	Do.
4	11 57/8	Do.	gari Sanyasi. 21, 28, 85, 41-A. Konni Appanna.	158 6 2	45 4 1	208 10 8	22 2 0	225 12 8	120 0 0	••	120 0 0	88 6 2	67 6 1	105 12 8	Execution Petition filed and pending in the Court.
4	2 58/8	Do.	23. Rambothu Tham-	8 <b>2</b> 18 4	28 8 7	61 5 11	2 10 1	64 O O	82 18 4	81 2 8	64 0 0	••		••	00020.
4	8 169/8	Budumuru	таууа. 48. ВоЩ Арраууа	2 12 4	10 8 6	12 16 10	••	12 15 10	••		••	2 12 4	10 8 6	12 15 10	
4	4 286/8	Do.	19-B. Peddanayani Narayana,	8 4 9	8 7 0	16 11 9	10 8 5	27 4 2	•:•	••	••	8 4 9	18 15 5	27 4 2	filed if necessary.  Land purchased in sale by the Estate and not yet delivered.
4	5 244/3	Do.	42. Kinthali Mahalaksh-	81 18 0	15 6 9	47 8 9	11 12 11	59 <b>9</b> 8				81 18 0	27 8 8	69 0 8	Do.
	6 287/8	Do.	mappadu. 188. Konni Appanna.	26 2 4	17 2 2	48 4 6	••	48 4 6	26 2 4	17 2 2	48 4 6		1 is 1	, ·io .	*
	17 238/3 18 <b>24</b> 1/3		40, 71. Malia Surayya. 23, 24. Patnana Suri-	69 9 10	1 18 1 24 14 6	1 13 1 94 8 4	10 1 9	1 13 1 104 10 1	69 9 10	22 6 2	92 0 0	••	1 18 1 12 10 1	I 13 1 12 10 I	Interest may be written off. Do.
4	19 240/	5 Коууат	gadu. 8, 88-A. Mazzi Krish- namma.	181 18 8	67 8 11	249 1 7	27 6 0	276 7 7	••	••	••	181 13 8	94 9 11	276 7 7	7 Execution Petition filed and pending in the Court.
	0 239/8 1 242/3		<ol> <li>Jeeru Parasayya,</li> <li>Munakala Chen- nayya,</li> </ol>	126 7 5	87 9 10 14 15 11	164 1 8 14 15 11	20 2 8	184 8 11 14 15 11	::	::	•••	126 7 5	57 12 6 14 15 11	184 8 11 14 15 11	Do. Execution Petition will be filed if necessary.
5	248/8	Do	40.00	154 1 6	45 8 7	199 10 1	20 14 6	220 8 7	••	••	••	154 1 6	66 7 1	220 8 7	Execution Petition filed and pending in the Court.
5	<b>8</b> 1/8	Budumuru	68. Pedanayuni Nara- samma Nayarain.	118 6 10	22 15 8	141 6 1	16 9 11	160 0 0	118, 6 10	41 9 2	160 0 0	• •	• •	••	****
5	4 2/8	<b>D</b> o	65 Pedanayuni Appa- parasu Nayudu.	• •	5 14 8	5 14 8	••	5 14 8	••	••	• •	••	5 14 8	5 14 8	Interest may be written off.
51	290/3	Mettavalasa.	2. Kaslisetti Sanyasi	87 15 7	10 11 10	64 11 B	4 8 1	58 14 6	••	••	••	87 15 7	20 24 11	58 14 6	Land purchased in sale on 7th October 1987 by third party.

West Shermahammadpuram estate—Demand, collection and balance statement of rent and civil suits for fasli ending 30th June 1937 (1346)—cont.

ŧ	 			Demand	d (brought fo fasli 1345	rward from	Subsequent	Total of	Collec	tions.	Balance.		
	uft number.	Village,	Pattadars' name.	Principal	Interesta		interests and	columns (7) and (8).	Tuter	rent	Interesta		Remarks.
Seerial number.	<b>0</b> 0			(Land Revenue).	and costs.	Total.	costs.		Principal, and	d Total.	Principal and costs.	Total.	
(1)	(2)	(8)	(4)	(6)	(6)	(7)	(8)	(9)	(10) (1	11) (12)	(13) (14)	(15)	(16)
				RS. A. P.	BS. A. P.	. BS. A. 1	P. BS. A. P.	RS. A. P.	RS. A. P. RS.	A. P. RS. A. P.	RS. A. P. BS. A. P.	. Rs. A. P.	
56		Budumuru	Suryanaraya <u>na</u>	84 11 7	13 5	8 48 0 3	10 9 4 4	67 5 2	5888	6 0 8 14 8	29 8 4 19 8 7	48 6 11	Land purchased in sale by the estate and not yet delivered.
87		Murapaka	79. Meessla Surappala Navudu.	88 8 0	18 11	6 51 14	6 1 12 0	58 10 6	23 2 8 9	11 8 82 18 6	10 0 9 10 12 8	20 18 0	Execution petition will be filed.
58	497/86	Коууат		82 2 4	25 0 1	2 107 2	6 14 0 2	121 2 8	20 8 6 .	20 3 6	61 14 10 89 0 4	100 15 2	
59	499/86	Budumuru	19, 5, 64. Pedanayani Sanyasi.	29 15 10	14 8 8	8 44 8	6 8 15 4	48 2 10			29 15 10 18 8 0	48 2 10	Execution petition filed and pending in the court.
60	500/86	Коууат		01 11 8	27 5 8	8 119 0 1	11 6 12 1	125 18 0	50 0 0 .	50 0 0	41 11 8 84 1 6	75 18 0	Execution petition will be
61 62	501/36 502/36	Do. Pedaraopalli.	95 Vunnada Ramaiah	24 10 10 21 8 0	12 6 11 12	6 87 1 9 88 4	9 0 11 8	87 1 4 8 84 0 0		18 0 84 7 10 8 0 84 0 0		8 2 9 6	filed. Interest may be written off.
68	508/86	Коууат	23, 82-A. Mylapalli	90 5 11	28 8	5 118 14	4 12 0 1	l 180 14 5	••	••	90 5 11 40 8	6 180 14 5	Execution petition filed and pending in the court.
64	503/86	До	Appalaswami. 68, 79, 114. Jeeru Ellayya.	185 8 7	87 16	7 178 8	2 15 8 8	3 188 6 5	80 14 5	80 14 5	104 5 2 58 2 10	157 8 0	Land purchased in sale by the estate on 9th August
65	505/86	Budumuru	7. Kinthali Ammanna,	68 6 2	20 15	8 84 5	5 5 15 10	90 5 8	15 10 6 6	0 0 21 10 6	47 11 8 20 15 1	i <b>68 10 9</b>	1937. Land purchased in sale by the estate on 23rd Octo- ber 1937 by third party.
66	506/86	<b>Do.</b>	46, 87. Varra Adinara- yana.	85 8 11	14 15	7 50 8	6 10 8 5	61 0 11			35 8 11 25 8 0	61 0 11	Land purchased in sale by the estate on 10th August 1937 by the estate.
67 68	507/36 498/36	Murapaka Do		76 12 4 39 1 2		0 99 9 7 56 8	4 1 0 0 9	100 9 4 56 8 9	8 5 8 2 20 2 4 2	8 2 10 18 10 4 5 22 6 9			Execution will be filed.
69 70	509/36 510/36	Koyyam Budumuru	107 Rora Tagglah	29 8 4 128 12 11	18 12 88 4	4 42 15 2 162 1	8 8 14 11 1 2 0 0			12 8 80 0 0 4 2 164 1 1	16 14 7	7 16 14 7	Do.
71	511/36	Do	Ramannah. 78. Jailu Venkiah	209 9 2	59 6	8 268 15	10 11 8 6	3 280 8 4	,		209 9 2 70 10 2	2 280 8 4	the third party on 23rd
72 78	512/36 516/86	Do Do		18 11 10 149 9 0		0 80 10 1 9 187 10	10 3 13 2 9 9 7 0			8 11 81 4 9	149 9 0 47 8 9	3 8 8 197 1 9	
			Total	4,088 8 9	1,978 2	7 6,061 11	4 494 1 8	6,555 18 0	1,189 11 6 597	2 9 1,786 14 8	2,893 18 8 1,875 1 6	4,768 14 9	
										<del></del>	<del></del>	<u> </u>	
<b>.</b>	000100	<b></b> -						iled in fasti 184	16.				H (
74	289/37	Budumuru		58 6 0	16 1 8	8 71 7			••	• ••	56 6 0 22 1 1		Execution petition filed and pending in the court.
75	200/37	Do,	samma Nayuralu.	118 9 2		7 141 11			••	-	9 2 82 4 6	150 18 8	Recution petition filed and pending in the court. Do.  Execution petition will be
76	291/37		. 115, Malla Jagganna.	24 7 11	11 5	7 85 18	6	85 18 6	24	. 11	11 5 7		filed periaton will be
. 77	292/87	Ъо, ,,	. 69. Pedanayini Kannamma.	82 10 6	14 2	8 46 13	2 5 5 8	59 2 10	**		6 19 8 4	<b>52 2 10</b>	Execution petition filed and pending in the court.

8.0. No. 1 464/38 Rarayana puram puram Agraharam. 4 455/36 Pedarsopali. 72. Lolla Petaya . 7 9 8 8 11 7 16 5 3 4 2 2 20 7 5		298/87 294/37 831/37 82/87	Murapaka Do,	Appadu. 24. Meesala Sooramma. 21-A. Mazzi Venkiah. Total	644	2 ( 0 4 8 6	0 89 14 23	1	8 8 -1	96 225 64 1 125 1 808 3,870	7 1	8 7 2 	10 8  81 11 525 12		64 125	8 0	2	25 9 56 14 50 0 76 18 38 18 28 9	4 4 11 - 9	8 2 14 12 22 14 620 (	1 0	56 : 58	2 4 9 11	4 1 L	129 25 1	9 1	17	2 14	11 8 8	6 84 588	14 11 0	7 1 3 I 8 1	Recution petition value.  Execution petition and pending in the Interest may be writt Execution petition and pending in the	filed court en off filed	madpuram]
1 494/83   Marsyans puram   Agraharum   Sala   Sala   Sala   Sala   Sala   Sala   Sala   Sala   Sala   Sala   Sala   Sala   Sala   Sala   Sala   Sala   Sala   Sala   Sala   Sala   Sala   Sala   Sala   Sala   Sala   Sala   Sala   Sala   Sala   Sala   Sala   Sala   Sala   Sala   Sala   Sala   Sala   Sala   Sala   Sala   Sala   Sala   Sala   Sala   Sala   Sala   Sala   Sala   Sala   Sala   Sala   Sala   Sala   Sala   Sala   Sala   Sala   Sala   Sala   Sala   Sala   Sala   Sala   Sala   Sala   Sala   Sala   Sala   Sala   Sala   Sala   Sala   Sala   Sala   Sala   Sala   Sala   Sala   Sala   Sala   Sala   Sala   Sala   Sala   Sala   Sala   Sala   Sala   Sala   Sala   Sala   Sala   Sala   Sala   Sala   Sala   Sala   Sala   Sala   Sala   Sala   Sala   Sala   Sala   Sala   Sala   Sala   Sala   Sala   Sala   Sala   Sala   Sala   Sala   Sala   Sala   Sala   Sala   Sala   Sala   Sala   Sala   Sala   Sala   Sala   Sala   Sala   Sala   Sala   Sala   Sala   Sala   Sala   Sala   Sala   Sala   Sala   Sala   Sala   Sala   Sala   Sala   Sala   Sala   Sala   Sala   Sala   Sala   Sala   Sala   Sala   Sala   Sala   Sala   Sala   Sala   Sala   Sala   Sala   Sala   Sala   Sala   Sala   Sala   Sala   Sala   Sala   Sala   Sala   Sala   Sala   Sala   Sala   Sala   Sala   Sala   Sala   Sala   Sala   Sala   Sala   Sala   Sala   Sala   Sala   Sala   Sala   Sala   Sala   Sala   Sala   Sala   Sala   Sala   Sala   Sala   Sala   Sala   Sala   Sala   Sala   Sala   Sala   Sala   Sala   Sala   Sala   Sala   Sala   Sala   Sala   Sala   Sala   Sala   Sala   Sala   Sala   Sala   Sala   Sala   Sala   Sala   Sala   Sala   Sala   Sala   Sala   Sala   Sala   Sala   Sala   Sala   Sala   Sala   Sala   Sala   Sala   Sala   Sala   Sala   Sala   Sala   Sala   Sala   Sala   Sala   Sala   Sala   Sala   Sala   Sala   Sala   Sala   Sala   Sala   Sala   Sala   Sala   Sala   Sala   Sala   Sala   Sala   Sala   Sala   Sala   Sala   Sala   Sala   Sala   Sala   Sala   Sala   Sala   Sala   Sala   Sala   Sala   Sala   Sala   Sala   Sala   Sala   Sala   Sala   Sala   Sa		en to													Cio	l Svil	le.	•	•																
2 287/35 Pedaraopalii, 66 Arangi Chimishi	1	494/88	Marayana- puram	1. Andhavarapu Appiah	• •	•	8	10 ;	10	8	10 1	10	••		8	10 10	)	••		••		•	•		•			B 10	10	8	10 1	10	Interest may be write	en off	
4 655/36 Pedaropalii, 72. Lolla Pentaya 7 9 8 8 11 7 16 5 8 4 2 2 20 7 5 7 9 8 12 13 9 20 7 5 Since collected Rs. 18-8.5 656/36 Do. 67. Pragada Sanyasi 6 5 2 8 5 1 14 10 3 14 10 3 6 5 2 8 2 10 14 8 0 0 2 3 0 2 3 Interest may be written off. 6 457/36 Do. 69. Peddi Venkish 13 8 1 11 1 0 24 9 1 24 9 1 18 8 1 11 1 0 24 9 1 Since collected Rs. 24-7 458/36 Do. 71. Arangi Yerranna 17 8 8 11 0 9 23 9 5 28 9 5 18 8 11 0 9 28 9 6 Since collected Rs. 32-0-2 8 459/36 Do. 75. Arangi Sotta 79 14 9 25 6 7 106 5 4 106 5 4 79 14 9 16 13 0 96 11 9 9 9 7 9 9 7 Interest may be written off. ramanna.  Total, civil suits 146 10 4 88 1 9 229 12 1 6 15 10 236 11 11 86 3 11 26 5 1 112 9 0 60 6 5 68 12 6 124 •2 11  Grand total 4,874 9 11 2,225 5 5 7,099 15 4 532 12 7 7,682 11 11 1,509 13 2 646 5 10 2,156 3 0 3,364 12 9 2,111 12 2 5,476 8 11	2 8	267/35 248/36	Pedaraopalli, Narayana- puram	1. Andhavarapu	21 7	2 0	12	5 8	8	8 <b>1</b>	5 4	<b>8</b> 8	2 is	8	8 ¹ / ₇	5 B 2 4	3				5 8			8	21	ia c	1	5 ``a	4	87	2	4	Execution petition and pending in the	filed court.	
Grand total 4,874 9 11 2,225 5 5 7,099 15 4 582 12 7 7,682 11 11 1,509 13 2 646 5 10 2,156 3 0 3,364 12 9 2,111 12 2 5,476 8 11	5 0 7	456/86 457/86 458/86	Pedaraopalii, Do. Do. Do.	69. Peddi Venkiah 71. Arangi Yerranna . 75. Arangi Sotta-	6 18 17	5 2 8 1 8 8	Ā	-5	7 1 0 9 7	14 1	10 2 9 1 9 1	8 1 5	••	2	20 14 24 28 106	7 5 10 8 9 1 9 5 5 4		••	_	• •		:	•	-	18 17	8 1 8 8	1	) 2 1 1 1 0	8 0 9	0 24 28	2 9	8 1 5	Interest may be write Since collected Rs. 2 Since collected Rs. 3	ten off, 34. 32 <b>-9-2</b> .	
	)			Total, civil suita	146 1	0 4	88	1	9	229	12	1	6 15	10	286	11 11		86 3	11	26	5 1	112	9	0 _	60	6 (	68	12	6	124	•2	11			
				Grand total	4,874	9 11	2,225	5	5 7	,099	16 4	4 -	582 12	7	7,682	11 11	1,5	09 13	2	646	5 10	2,156	8	0 8,	364	12 8	2,11	1 12	2	5,476	8 :	11			
			. *									-		-			· <del>-</del>							-			_			:					

#### Lands purchased by the estate in court auction and delivered to it.

Serial number.	Suit number.	Village.	Pattadars' name.	Principal,	Interest and costs.	Total.
(1)	(2)	(3)	(4)	(5)	(6)	(7)
		W	est Shermahammadpura <b>m est</b> a	te, 25. a. p.	28. A. P.	<b>26. A.</b> P.
1 2 3 4 5 6 7	S.S. 186/33 S.S. 143/38 S.S. 171/38 S.S. 174/88 S.S. 175/33 S.S. 93/34 S.S. 141/84	Budumuru Do, Koyyam Do Do Budumuru	100. Darapu Yerakayya 108. Kurimira Ramayya and others, 45, 36. Golusu Simmadu and others,	74 14 2 113 6 4 72 2 8 68 12 6 45 9 0 22 0 0 86 1 2 482 18 10	41 7 8 40 14 8 31 8 4 49 3 6 36 15 0 15 11 4 35 4 6	116 5 10 154 4 7 103 6 0 118 0 0 82 8 0 37 11 4 121 5 8

Note.—Steps are being taken to reassign these lands.

### Lands purchased by the estate in court auction to be delivered.

1 2 8 4	S.S. 140/34 S.S. 236/35 S.S. 244/36 S.S. 291/36		Koyyam Budumuru Do. Do.	::	14, 13-A. Maggi Sooranua 19-B. Konni Naraynamma 42. Kintali Mahalakshmiappadu 30, 32. Appurubhukta Sooryanara- yana.	56 8 81 29	13	10 9 0 4	31 18 27 19	9 15 8 8	2 5 8 7	27 59	0 0 6 2 0 8 6 11	) !
5	8.8, 497/86	• •	Koyyam	••	48, 79, 112. Zuru Duragayya and others.	61	14	10	89	0	4	100 16	5 2	ŧ
6 7 8	S.S. 504/36 S.S. 506/36 S.S. 516/36	•••	Do. Budumuru Do.	::	68, 79, 114. Zuru Yellayya and others. 46, 87. Vajja Adinarayana and others. 9. Pende Soorayya and others.	104 85 149	8	2 11 0		2 8 8	10 0 9	157 8 61 ( 197 1	8 0 0 11 1 9	
					Total	477	1	10	262	8	9	789 6	5 7	į

Note.—Steps are being taken to obtain sale certificates from the Court.

### Statement showing the items to be written off for fasli 1346.

2   S.S. 134/33   Murapaka   2-B 2-D. Malipeddi Papinaidu   16 15 5     3   S.S. 135/33   Do.   2-H, 80   Do.   4 4 1     4   S.S. 145/33   Do.   70   Do.   6 11 2     5   S.S. 148/33   Do.   40   Do.   1 4 4     6   S.S. 148/33   Do.   40   Do.   1 4 4     7   S.S. 166/33   Murapaka   2-G, 2-K. Landa Latchigadu   1 15 6     8   S.S. 167/33   Do.   2-L. Malipeddi Papinaidu   2 0 5     8   S.S. 168/33   Do.   2-L. Malipeddi Papinaidu   1 6 1     9   S.S. 168/33   Do.   6-C, 7-C, 7-E, 8-O, G. Malipeddi   4 4 10     10   S.S. 169/33   Do.   131, Malipeddi Papinaidu   0 15 2     11   S.S. 88/34   Budumuru   51, 88, Balivada Dharmarao   4 0 0     12   S.S. 94/34   Budumuru   146, Balivada Dharmarao   4 0 0     13   S.S. 94/34   Budumuru   146, Balivada Dharmarao   4 0 0     14   S.S. 52/35   Pedaraopalli   9 Konkena Appannah   2 10 4	16 15 5 4 4 1 6 11 2 1 4 4 1 15 8 2 0 5 1 6 1 4 4 10
S. S.   185/38   Do.   2-H, 80.   Do.   6 1 2 4 5 5 145/38   Do.   79.   Do.   6 1 1 2 5 5 5 145/38   Do.   79.   Do.   1 4 4 6 5 5 149/33   Thamooda   55 Routhu Thulasiappadu   1 15 6 6 7 8 8 166/33   Murapaka   2-G, 2-K. Landa Latchigadu   2 0 5 8 8 8 107/38   Do.   2-L. Malipeddi Papinaidu   1 6 1 9 8 8 168/33   Do.   6-C, 7-C, 7-E, 8-O, G. Malipeddi   4 4 10 7 2 5 5 5 5 5 5 5 5 5 5 5 5 5 5 5 5 5 5	4 4 1 0 11 2 1 4 4 1 15 8 2 0 5 1 6 1 4 10
1	1 4 4 1 15 8 2 0 5 1 6 1 4 4 10
5       S.S. 148/38       Do.       40.       Do.       1 4 4         6       S.S. 149/33       Thamooda       58. Routhu Thulaslappadu       1 16 6         7       S.S. 166/33       Murapaka       2-G, 2-K. Landa Latchigadu       2 0 5         8       S.S. 167/33       Do.       2-L. Malipeddi Papinaidu       1 6 1         9       S.S. 168/33       Do.       6-C, 7-C, 7-B, 8-O, G. Malipeddi       4 10         Papinaidu       Papinaidu       0 15 2         11       S.S. 88/34       Budumuru       51, 88. Balivada Dharmarao       4 0 0         12       S.S. 94/34       Budumuru       146. Balivada Dharmarao       3 12 10         13       S.S. 94/34       Budumuru       146. Balivada Dharmarao       4 0 0         14       S.S. 52/35       Pedaraopalli       9. Konkena Appanuah       2 10 4	1 4 4 1 15 8 2 0 5 1 6 1 4 4 10
6 S.S. 149/33 Thamooda 56. Routhu Thulastappadu 116 6 7 S.S. 166/33 Murapaka 2-G, 2-K. Landa Latchigadu 20 5 8 S.S. 167/33 Do. 2-L. Malipeddi Papinaidu 16 1 9 S.S. 168/33 Do. 6-C, 7-C, 7-E, 8-O, G. Malipeddi 4 4 10 Papinaidu 015 2 10 S.S. 169/38 Do. 131. Malipeddi Papinaidu 015 2 11 S.S. 88/34 Budumuru 51, 88. Balivada Dharmarao 4 0 0 12 S.S. 91/34 Koyyam 71. Allamsetri Bhaskararao 8 12 10 13 S.S. 94/34 Budumuru 146. Balivada Dharmarao 4 0 0 14 S.S. 52/35 Pedaraopalli 9 Konkena Appannah 210 4	1 6 1
7 S.S. 168/33 Murapaka 2-G, 2-K. Landa Laichigadu	1 6 1
S. S. 167/38   Do.   2-L Malipeddi Papinaidu   1 6 1	1 6 1
9 S.S. 168/33 . Do 6-C, 7-E, 8-C, G. Malipeddi . 4 10 Papinaidu	<del></del>
Papinajdu.	<del></del>
10       8.S. 169/38       Do.	0 16 2
11       S.S. 88/34       Budumuru       51, 88. Balivada Dharmarao       4 0 0         12       S.S. 91/34       Koyyam       71. Allamsetri Bhaskararao       8 12 10         13       S.S. 94/34       Budumuru       146. Balivada Dharmarao       4 0 0         14       S.S. 52/35       Pedaraopalli       9. Konkena Appannah       2 10 4	0 16 2
12       S.S. 91/34       Koyyam       71. Allamsetti Bhaskarata       8 12 10         13       S.S. 94/34       Budumuru       148. Balivada Dharmarata       4 0 0         14       S.S. 52/35       Pedaraopalli       9. Konkena Appanuah       2 10 4	
13 S.S. 94/34 Budumuru 146, Balivada Dharmarao	4 0 0
14 S.S. 52/35 Pedaraopalli 9. Konkena Appannah	8 12 10
	4 0 ň
	2 10 4
15 S.S. 53/35 Do 57. Arangi Sanyasi 20 3 5	20 3 6
16 S.S. 54/35 Do 44. Arangi Kurmannah 9 2 1	9 2 7
17 S.S. 55/35 Do 43, 39. Arangi Buchannah	8 15 8
18 S.S. 56/35 Do 42. Arangi Sanyasi	14 12 1
19 8.8, 238/35 Budumuru 40, 71, Malia Sooriah	1 18 1
20 S.S. 241/35 Do 23, 24. Patnana Surigadu 12 10 1	12 10 1
21 8.S. 2/36 Do 65. P. Appalanarasunaidu	5 14 8
22 S.S. 501/36 Koyyam 95. Vuppada Ramiah	2 9 6
23 S.S. 512/36 Budumuru 107. Malla Appannah	8 8 8
24 S.S. 331/37 Murapaka 24. Meesala Soorannah 6 11 3	
of the total Newsymanium 1 Andheweren Annish	
26 S.U. 494/33 Rainyalayon 1. Anunavalayon Applea	8 10 1 <del>0</del>
	028
27 S.C. 459/36 Do 75. Arangi Sottaramannah	9 9 7
Total 167 10 4 281 11 10	449 6 2

Item 1.—The amount may be written off as the appeal in the High Court has been decided in the ryots' favour,

Items 2 to 2%.—Interest waived as the parties paid the whole amount of principal and costs and as it is usual to do so in the case of deserving ryots.

Note.—Statement already submitted on 30th October 1936 in respect of items 2-5, 7-11, 13, 19-21 and 25.

#### Lands purchased by third party in court auction.

1 2 3 4	8.8. 89/84 8.8. 290/86 8.8. 505/86 8.8. 511/86	::	Koyyam Mettavalasa Budumuru Do.	::	81. Maggi Appanna 2. Kalisetty Sanyasi and others 7. Kintali Ammanna and others 78. Jallu Venkayya and others	••	26 0 8 87 15 7 47 11 8 209 9 2	2	8 10 2 0 14 11 0 16 1 0 10 2	58 14 6 68 10 9
					Total		821 4 8	146	2 4	467 7 6

Note.—Cheque petitions have been filed in court in respect of items 1 and 2 and steps will be taken to file similar petitions in respect of the remaining two items.

# West Shermaham- LANDHOLDERS' STATEMENTS—PART IV madpuram]

#### Execution petitions filed and pending in Court.

Serial number.	Suit number.	Village.	Pattadar's name.	Principal.	Interest and costs.	Total
(1)	(2)	(8)	(4)	(5)	(6)	(7)
				BS. A. P.	RS. A. P.	RS. A. P.
			RENT SUITS.			
2 3 4 5 6 7 6 7 8 10 11 11 11 11 11 11 11 11 11 11 11 11	8.8, 183/38 8.8, 96/34 8.8, 97/34 8.8, 97/34 8.8, 98/34 8.8, 51/35 8.8, 51/35 8.8, 57/35 8.8, 240/35 8.8, 240/35 8.8, 243/35 8.8, 499/36 8.8, 269/37 8.8, 290/37 8.8, 290/37 8.8, 292/87 8.8, 202/87 8.8, 204/37 8.8, 382/37	Koyyam Do. Do. Do. Do. Do. Do. Do. Do. Budumuru  Koyyam  Budumuru  Koyyam  Do. Budumuru  Koyyam  Budumuru  Do. Do. Do.  Do.	1, 74. Maggi Sooranna and others 21-A. Done Korliayya 3, 51-A. Maggi Sooranna 73. Kotta Thatamma 6. Arangi Chinnayya and others 10. Arangi Narasamma and others 21, 28, 35, 41-A. Konni Gaddeyyagari Appanna and others 8, 38-A. Maggi Krishnadaau Nayudu and others 105. Kurimina Ramayya and others 105. 64. Pedanaiyuni Venkayyagari Sanyasi and others 22, 82-A. Mylapilli Appalaswami 38. Kintali Sanyasi and others 63, 99, 120. Pedanaiyuni Narasamma- naiyuralu. 69. Pedanaiyuni Kannamma and others. 16, 79. Kintali Appadu and others. 21-A. Maggi Venkatappadu and others.	420 8 6 74 3 0 1 10 6 16 9 11 87 4 19 81 9 5 38 6 2 181 13 8 126 7 5 154 1 6 29 15 10 90 5 11 566 6 0 118 9 2 82 10 6 129 8 8 25 10 7	254 3 2 41 9 11 32 11 128 15 7 62 15 5 47 13 0 67 6 1 94 9 11 57 12 6 66 7 1 18 3 0 40 8 6 22 8 1 32 4 6 19 8 4 49 10 11 8 5 8	674 11 8 115 12 11 34 6 7 45 9 6 140 4 4 129 6 5 105 12 3 276 7 7 184 3 11 220 8 7 48 2 10 130 14 5 78 7 1 150 13 8 52 2 10 178 14 7 34 0 3
			CIVIL SUITS.			
· 1 6	B.C. 248/86	Narayanapuram Agraharam	Andhavarapu Venkatesam and others.	21 12 0	15 6 4	37 2 4
	8.C. 455/86 8.C. 457/86	Pedaraopalli	72. Lolla Pentayya and others	7 9 8	12 18 9	20 7 5
	8.0. 458/36	Do	71. Arangi Yerrayya and others	18 8 1 17 8 8	11 1 0 11 0 9	24 9 1 28 9 5
			Total	60 6 5	50 5 10	110 12 3
	•		Grand total	1,725 15 1	985 8 5	2,711 7 6

#### Executions to be filed in Court.

1 2 8 4	8.8. 99/94 8.8. 169/35 8.8. 242/35 8.8. 496/36	::	Pedaraopali Budumuru Koyyam Murapaka	••	11. Lolis Pentayya and others 43. Bolli Appayya 96. Munokala Chinnayya 79. Musala Surappala Nayudu and others.	2 12 4 10 0 9	27 14 10 10 3 6 14 15 11 10 12 3	27 14 19 12 15 10 14 15 11 20 13 0
5 6 7 8 9	8.8. 500/36 8.9. 507/36 8.9. 498/36 8.9. 509/36 8.8. 291/37 8.8. 293/37		Do.		40 EO 110 Chulle Demann	41 11 8 68 6 8 18 14 10	34 1 9 21 4 10 14 14 2 16 14 7 11 6 7 22 14 10	75 13 0 89 11 6 33 13 0 16 14 7 11 5 7 71 0 0
					Total	189 15 0	185 6 3	875 5 3

Wats,...Some relate to balances of decretal amount to be recovered. Steps will be taken to file execution petitions in all these cases.

### Abstract.

Purport.		Balance on 30th June 1937.							
a various,	•	Principal,	Interest and costs.	Total,					
<b>(1)</b>		(2)	(3)	(4)					
		RS. A. P.	BS. A. P.	BS. A. P.					
Balance as per suits statement of fasii 1846	• •	3,364 12 9	2,111 12 2	5,476 8 11					
Deduct as under—  (1) Lands purchased in sale by the estate and delivered  (2) Lands purchased in sale by the estate to be delivered  (3) Amount as per write-off statement	•••	482 13 10 477 1 10 167 10 4	250 11 7 262 3 9 281 11 10	733 9 5 739 5 7 449 6 2					
Total, deductions	٠.	1,127 10 0	794 11 2	1,922 5 2					
Net balance collectable as under-	••	2,237 2 9	1,817 1 0	8,554 8 9					
(1) Lands purchased in sale by third party (2) Execution petitions filed and pending in the court (3) Execution petitions to be filed	•••	321 4 8 1,725 15 1 189 15 0	146 2 4 985 8 5 185 6 3	2,711 7 6 375 5 3					
Total	• •	2,237 2 9	1,317 1 0	3,554 3 9					

### 1937 వ సంగ డిస్టురు నెలకు జమా ఖర్భు జారీతా.

పశ్చిమ ేగురు మవచ్చుదుపురము వైగైరా యొబ్దేట్లు బుడుమూరు డివిజక్.

ಆಕರ್ಞ	శ్వీమ గారు మహామృదువు		సంకత్పరము మొదలు	
'పేజ్	జమ వివరములు.	ానల మ <u>ొ</u> త్తము.	<b>సెలాఖరువర</b> కు	ఖడ్డాకు దాఖలా.
Towo.	4.22	450	ము త్రము.	
(1)	(2)	(8)	(4)	(5)
		రూ, ఆ. హై,	రూ. 😝, 🔁.	
	నగోడు స్ట్రా	251 0 5	101	•••
	<ol> <li>క్యాండు రివిస్యూ (ఆమ రకం)——</li> </ol>			
182	1 ဧတလာစီ 🛬	6,746 \$ 7	8,455 6 5	. • •
4 5	2 অধুপ্র			• •
187	8 လာနာ၏၏ <del>ရည္ခ်ာ</del> , , ,	8 10 8	8 10 8	
	4 of en em	***	***	
	5 కట్టుబట్ల వైగాలు.	***	**	
	6 နိမိ ဗီဇ္ဘာ့လာ	• • •	• • •	
	గ్ శాన్పులు	•••	•••	
	8 ಯಕರ ಶಾಘಕುಲು	<b>54.4</b>	***	•••
	1. ms	6,755 0 8	8,464 1 1	* * *
	o historial and			<u> </u>
	వి. మస్ట్రామ్మ్ రివిన్యూ.			
100	1 \$&		36 4 11	* * *
189	2 చానా ఖర్చులు	,,,	00 4 11	4 + +
	8 <u>රාා</u> දී ජැඩින		•••	• • •
	4 మార్కెట్లు 5 — కియాకు	•••	***	
	5 క్వారీయులగు	•••	• • •	• • •
	6 ముజారాల నిమి <u>త</u> ోం వాసూర్లు.	•••	•••	
	7 దేవాలయముల నిమి త్రం ఖాసూర్లు.	***	656	•••
	රී තින්න ක්ර <u>්</u> වීණු	***	••	_
192	9 చెట్లు, గడ్డి ఆమ్హకం.	<b>0 8</b> 0	0 8 0	1
- 4.5	10 ఈశ్చేట్లు మొద?	•••	•••	144
	val.			
194	11 ສະຫາສາ	290 0 0	1,380 0 2	• • •
	12 ఇశర రాఖక్ష	•••	•••	
	3. ava	290 3 0	1,416 8 1	•••
	3. రుణముల కాసూర్ల—			<del></del>
	1 ఆస్ట్రాలు	•••	***	•••
	2 వడ్డి ,	•••		
	<b>3.</b> অধঃ	•••	•••	• • •
	A management of the second			
	4. ఛాన్యామల ఆమ్మకరివల్ల ాబతులు.	•••	***	***
	စ်. လာမိုင် ုနိုင်တိုေသာၿ မာ စည္ကို	•••	***	•••
	ေတာ့ နောင္ဆိုင္က မွာ မွာ မွာ မွာ မွာ မွာ မွာ မွာ မွာ မွာ			
	1 దేఖాంయములు	•••		•••
	2 స్థేతేజులు	***	•••	•••
	3 న్లూ క్లు	***	147	••
	= :			

 West Shermaham LANDHOLDERS' STATEMENTS—PART IV

 madpuram]
 1987 జ సంగ డిసంబడు నెలకు ఖద్భ జాబితా—- శేషము

 ఆవర్హాం
 సంవత్సరకు ముంది

 చేడి
 జమ వివరణులు.
 నెల ముంత్రము.
 నెలాఖరు వరక

 చేయికి
 సమ వివరణులు.
 నెలాఖరు వరక

	1987 E FOII G	14		
<b>⇔</b> ₽ૐ•		_	సంవత్సరకు మొదలు	•
~ર્દ•	జము వివరోయులు.	ానెల <u>పె_ట్లు క</u> ము.	ేనెలాఖరు వరకు	బడ్డటు <b>బాఖతా.</b>
ేనెం <b>బరు.</b>			<u> </u>	
(1)	(2)	(8)	$(\overline{4})$	(5)
(-)	<b>\</b>	•		(-)
	e		•	
		కర చిల్ల <b>ర</b> ాబక్లు	\$ <i>2</i> '200	
	4 చిల్లర వాడ్పేవుల క్రయాస	•	* • •	•••
	<b>మ</b> ాలు.		_	
196	<b>5 కోర్టు</b> సాడ్షి సమనుల	2 4 (	11 4 0	• • •
	భశ్యకుటులు.			
	6 క౯ౖటిబ్యూషను		***	4.,
	7 జెరిమానాలు	• • •	,	•
	8 జామీను బాపతులు			
	9 ≰xຜ ອາ ຄູ້	•••	•••	•••
<b>+ 0</b> 0		• • •	• •	4.9,9
199	10 ಯಶಕ್ಷ ಕಾಕಕುಲು—	, ••• 0e o o	 	* * *
	కానూ బాకాబడ్డ	<b>35</b> 0 (	105.00	• • •
	ఆడ్వాన్సులు.			• • •
204	11 డిపాజిట్లు	2,053 11 2	2 4,841 11 2	
	12 రీఫండ్లు	• • •	•••	•••
	(4)			
	<b>6. უ</b> ხა	2,090 15 2	4,457 15 2	
	ಹುಕ್ಕ 16 ವರೇ	9,136 2 5	14,838 8 4	<del></del>
	m e0 1 0 204	3,100 D 0	12,000 0 4	• • •
	79 4 - 1		<u> </u>	
	Total including opening	9,387 2 10	•••	• • • •
	balance.	<del></del>		
ఆవారా		•	స్థాన్నరము మొదలు	
್ಕಾರ್ಣಿ	ఖర్చు వివరముకు.	ాన <b>ల మ</b> ూత్తము.	ొనిలాఖరు వరకు	బడ్డటు చాఖలా.
Bosto.	<b>ω</b>	` _		2 - 4
ౌనెంజరు. (1)	_		ము శ్రమ్మ	-
ెనెంజరు. (1)	(2)	(8)	మ <u>ొ త</u> ్తము, (4)	(5)
	(2)		మ <u>ొ త</u> ్తము, (4)	-
	(2) 1. (a) దూస్టాన్లిమామెంటు	(8)	మ <u>ొ త</u> ్తము, (4)	-
(1)	(2) 1. (a) జాస్టాన్లిమామెంటు పె <u>ర</u> ్కెసెంటు	(8) మా. అ. <u>పె</u> .	మొ <u>త</u> ్తము. (4) . ఈ. ఆ. మై.	-
	(2) 1. (a) దూస్టాన్లిమామెంటు	(8)	మొ <u>త</u> ్తము. (4) . ఈ. ఆ. మై.	-
(1)	(2) 1. (a) జాస్టాన్లిమ మెంకు	(8) మా. ఆ. <u>పె</u> .	ముత్తము. (4) . ఈ. ఆ. పై. 660 0 0	-
(l) 211	(2)  1. (a) జాస్టాన్లిమామెంటు పర్శానంటు 1 మేనేజరు 3 గురుస్తాలు	(3) 35 e. <u>-</u> 2. 220 0 0 248 6 9	ముత్తము. (4) . ఈ. ఆ. పై. 660 0 0 719 10 4	-
(1) 211 218 215	(2)  1. (a) జాస్ట్రాప్లిమ కాంటు	(3) 85 9. 3. 220 0 0 248 6 9 94 9 5	ముత్తము. (4) ఈ. ఆ. ై. 660 0 0 719 10 4 304 9 5	-
(l) 211 218	(2)  1. (a) జాస్ట్రాన్లిమా మెంటు	(3) 35 e. <u>-</u> 2. 220 0 0 248 6 9	ముత్తము. (4) . ఈ. ఆ. ై. 660 0 0 719 10 4 304 9 5	-
(1) 211 218 216 217	(2)  1. (a) జాస్టాన్లిమామెంటు	(3) 35. 9. 2. 220 0 0 248 6 9 94 9 5 156 9 1	ముత్తము. (4) మా. ఆ. మై. 660 0 0 719 10 4 304 9 5 445 3 9	-
(1) 211 218 215 217	(2)  1. (a) రాంస్ట్రాన్లిమా మెంటు	(3) 55. 9. 2. 220 0 0 248 6 9 94 9 5 156 9 1	高加資的。 (4) あ・、 ・ ・ こ。 660 0 0 719 10 4 304 9 5 445 3 9	-
(1) 211 218 216 217 219 220	(2)  1. (a) జాస్ట్రాన్లిమా మెంటు	(3) 55 9. 3. 220 0 0 248 6 9 94 9 5 156 9 1 7 0 0 0 12 0	660 0 0 719 10 4 304 9 5 445 3 9	-
(1) 211 218 216 217 219 220 221	(2)  1. (a) డాస్ట్రాన్లిమ మెంటు	(3) 35 49. 25. 220 0 0 248 6 9 94 9 5 156 9 1 7 0 0 0 12 0 8 13 0	660 0 0 719 10 4 304 9 5 445 3 9	-
(1) 211 218 216 217 219 220	(2)  1. (a) రాంస్ట్రాన్లిమా మెంటు	(3) 55 9. 3. 220 0 0 248 6 9 94 9 5 156 9 1 7 0 0 0 12 0	660 0 0 719 10 4 304 9 5 445 3 9	-
(1) 211 218 216 217 219 220 221	(2)  1. (a) రెబ్బ్లాబ్లిమ మెంటు	(3) 35 49. 25. 220 0 0 248 6 9 94 9 5 156 9 1 7 0 0 0 12 0 8 13 0	660 0 0 719 10 4 304 9 5 445 3 9	-
(1) 211 218 216 217 219 220 221	(2)  1. (a) జాస్ట్రాన్లిమా మెంటు	(3) 35 49. 25. 220 0 0 248 6 9 94 9 5 156 9 1 7 0 0 0 12 0 8 13 0	660 0 0 719 10 4 304 9 5 445 3 9	-
(1) 211 218 216 217 219 220 221 222	(2)  1. (a) జాస్టాన్లిమా మెంటు	(3) 35 9. 2.  220 0 0 248 6 9 94 9 5 156 9 1 7 0 0 0 12 0 8 13 0 3 14 0	660 0 0 719 10 4 304 9 5 445 3 9 12 0 0 0 12 0 45 18 0 7 8 6	-
(1) 211 218 215 217 219 220 221 222	(2)  1. (a) రాంస్ట్రాన్లిమా మెంటు	(3) 35 49. 25. 220 0 0 248 6 9 94 9 5 156 9 1 7 0 0 0 12 0 8 13 0 3 14 0 8 8 0	660 0 0 719 10 4 304 9 5 445 3 9 12 0 0 0 12 0 45 18 0 7 8 6	   
(1) 211 218 216 217 219 220 221 222 224 225	(2)  1. (a) 西京 京 京 如 玉 玉 玉 玉 玉 玉 玉 玉 玉 玉 玉 玉 玉 玉 玉 玉	(3) 35 9. 2. 220 0 0 24\$ 6 9 94 9 5 156 9 1 7 0 0 0 12 0 8 13 0 3 14 0 8 8 0 101 0 6	12 0 0 0 12 0 45 18 0 7 8 6 101 0 6	(5)
(1) 211 218 215 217 219 220 221 222	(2)  1. (a) 西京 京 京 本 五 5 5 5 5 5 5 5 5 5 5 5 5 5 5 5 5 5 5	(3) 35 49. 25. 220 0 0 248 6 9 94 9 5 156 9 1 7 0 0 0 12 0 8 13 0 3 14 0 8 8 0	660 0 0 719 10 4 304 9 5 445 3 9 12 0 0 0 12 0 45 18 0 7 8 6	   
(1) 211 218 216 217 219 220 221 222 224 225	(2)  1. (a) రాంస్ట్రాన్లిమా మెంటు	(3) 55 9. 2.  220 0 0 248 6 9 94 9 5 156 9 1 7 0 0 0 12 0 8 13 0 3 14 0 8 8 0 101 0 6	12 0 0 12 0 45 18 0 7 8 6 8 0 101 0 6	(5)
(1) 211 218 816 217 219 220 221 222 224 225 226 227	(2)  1. (a) 西京 京 與 本 五 5 5 5 5 5 5 5 5 5 5 5 5 5 5 5 5 5 5	(3) 35 9. 2. 220 0 0 24\$ 6 9 94 9 5 156 9 1 7 0 0 0 12 0 8 13 0 3 14 0 8 8 0 101 0 6	12 0 0 0 12 0 45 18 0 7 8 6 101 0 6	(5)
(1) 211 218 216 217 219 220 221 222 224 225	(2)  1. (a) 西京 京 京 本 取 2 取 2 取 2 取 2 取 2 取 2 取 2 取 2 取 2 取	(3) 35 9. 2.  220 0 0 248 6 9 94 9 5 156 9 1 7 0 0 0 12 0 8 13 0 8 14 0 8 8 0 101 0 6 49 12 3 7 0 0	12 0 0 0 12 0 45 18 0 7 8 6 101 0 6 17 0 0	(5)
(1) 211 218 816 217 219 220 221 222 224 225 226 227	(2)  1. (a) 西京 京京 京本 取 200 1 1 1 1 1 1 1 1 1 1 1 1 1 1 1 1 1 1	(3) 55 9. 2.  220 0 0 248 6 9 94 9 5 156 9 1 7 0 0 0 12 0 8 13 0 3 14 0 8 8 0 101 0 6 49 12 3 7 0 0 19 12 0	12 0 0 0 12 0 45 18 0 7 8 6 101 0 6 17 0 0 49 4 6	(5)
(1) 211 218 816 217 219 220 221 222 224 225 226 227	(2)  1. (a) 西京 京 京 本 取 2 取 2 取 2 取 2 取 2 取 2 取 2 取 2 取 2 取	(3) 35 9. 2.  220 0 0 248 6 9 94 9 5 156 9 1 7 0 0 0 12 0 8 13 0 8 14 0 8 8 0 101 0 6 49 12 3 7 0 0	12 0 0 0 12 0 45 18 0 7 8 6 101 0 6 17 0 0	(5)
(1) 211 218 816 217 219 220 221 222 224 225 226 227	(2)  1. (a) 西京 京京 京本 取 200 1 1 1 1 1 1 1 1 1 1 1 1 1 1 1 1 1 1	(3) 55 9. 2.  220 0 0 248 6 9 94 9 5 156 9 1 7 0 0 0 12 0 8 13 0 3 14 0 8 8 0 101 0 6 49 12 3 7 0 0 19 12 0	8 8 0 101 0 6  71 6 6  17 0 0  49 4 6 63 4 9	(5)
(1) 211 218 816 217 219 220 221 222 224 225 226 227	(2)  1. (a) 西京 京京 京本 取 200 1 1 1 1 1 1 1 1 1 1 1 1 1 1 1 1 1 1	(3) 55 9. 2.  220 0 0 248 6 9 94 9 5 156 9 1 7 0 0 0 12 0 8 13 0 3 14 0 8 8 0 101 0 6 49 12 3 7 0 0 19 12 0	12 0 0 0 12 0 45 18 0 7 8 6 101 0 6 17 0 0 49 4 6	(5)

	=			madpuram
ఆవార్థా			సంవత్సరము ముదలు	
ಆವರ್ಞ ಪೆಜಿ	ఖర్బు వివరము.	ానేల <b>ము</b> త్తము.	ేశాఖరు వరకు	బడ్డటు బాఖతా.
సెంఐరు.		<del></del>	మొత్తమ.	•
(1)	(2)	(3)	(4)	(5)
(1)		రూ. ఆ. పై.	రా. ఆ. పై.	( )
	2. మారామత్తు	<u>.</u> .	٠. ٥. ي.	
	(a) Comの元本が一			
	1 కొక్త ఇనులు			•••
233	2 మరమ్మత్తులు	126 11 11	126 11 11	***
	(b) బిబ్జింగులు—			
235	1 కొత్తపనులు	70 12 0	70 12 0	•••
	(తోటకోరడి).			
	2 మరమ్మత్తులు	•••	•••	•••
	(0) యుశర బాభతులు.	•••	***	•••
	• •		<del></del>	
	2. ವರಾ	197 7 11	197 7 11	•••
		<del></del>		
	<ol> <li>గవర్న పుంటువారికి ఇశ</li> </ol>			
	రులకు చెల్లకలనిన బా	·		
	భతులు—			
	(a) గవర్నమెంలుకు		_	
241	1 கீகழுக்	1,521 8 10	2,585 14 8	•••
	2 నీటికన్ను వైగె		•••	•••
	ਲ•.			
242	వే క్వేటీ రెంటు	80 14 3		•••
243	3 క్విటిరెంటు 4 శాన్స్తులు 5 నడి	512 0 0	1,586 0 0	•••
	V W		•••	•••
	(b) လာခံလူမွှာ—			
	1 ఇకాకంట్యాక్పు.	•••	***	***
	ح الأسام العسام 9			
	2 మూన్సిపార్టీ వైగె	•••	•••	•••
	ా పన్నులు. 8 కట్టుకు ఇము		•••	•••
	<b>8</b> కట్టుబ <b>ర్లు, శె</b> న్సు లు.	•••	•••	•••
	4 వడ్డి.	•••	•••	7 <b>0 €</b>
	2 6			
	ვ. უბო	2,114 7 1	4,152 12 11	***
	•			···
	•	<b>'</b> :		
	4. కెట్టుబర్ల—			
	(a) గవర్న మెంటు పతా)	•••	•••	•••
	es			
246	(b) స్థి <del>రా</del> స్ట్రీయాలు.	•••	525 0 0	***
	(b) స్థిరాస్త్రీకియాలు. (c) స్థిరాస్ట్రిపిక యిచ్చిన	•••	***	• • •
	రుణములు.			
	$ig( \mathbf{d} ig)$ యితర రుణములు.	••,	•••	•••
	·	· · · · · · · · · · · · · · · · · · ·		
	4. 384		525 0 0	• • •
	•	<del></del>		<del> </del>
	5			
247	5. దేవస్థానం— (a) శీవనాలు	24 0 0	72 0 0	
#ZI	(a) జేతములు (b) ఉత్పవములు	~ <del>~ ~ ~ ~</del>	12 0 0	• • •
250	(b) ఉత్పవములు (c) ఇతర ఖర్చులు	•••	1 8 0	• • •
~ <del>~</del> ~	(2) die 22 22	• • »	<u></u>	• # 8
	5. హెరశి	24 0 0	78 8 0	•••
		-		

ఆవారా బేజి శెంబరు.	ఖర్చు విశరము.	ెనెల ‱ త్తేము.	సంవత్సరము మొదలు నెలాఖరు వరకు ఖడ్డలు మొత్తము.	തൻ മ
(1)	(2)	(3) రూ. ఆ. <u>ప</u> ై.		(5)
	6. యికర ఖర్చులు—	_	_	
	(a) బావాలు—	•		
	1 చానా ఖర్చులు.	•••	•••	••
	2 ప్లీడరు ఫీజు	•••		••
253	8 యిశర ఖర్చు లు.	21 8 0	89 3 0 .	••
254	(b) <u>ఇర</u> ్త ఖర్చులు	•••	<b>25 0 0</b> .	-•
	(0) ౖనామ హెఖర్ల ముజ ారాలు.	***	•••	••
	(d) <b>చ</b> ంచాలు	•••	••••	••
	(e) రేఘండు			••
	$ig( \mathbf{f} ig)$ యిశర వాశశులు.	•••		••
262	(g) డిపాజిలు రీఫండ్లు.	3,224 14 3	3,944 14 3 .	•• ,
265	(h) గుమస్తాలు నాఖర్లకు అడ్వాన్సులు.	245 0 0	<b>-1,385</b> 0 0 .	••
	6. ≅రశ	3,491 1 3	5,394 1 3 .	.,
	7. <del>కాంజ</del> ూరుకు యిర్సాలు.		215 2 11 .	••
	8. నగమ సిల్ప	2,603 15 4		•
	ఆస్త్రి కాపతుల మొక్తం 1 — 6.	6,788 3 6	13,063 13 8	•
	Total including closing balance.	9,387 2 10	***	

			1937	<b>ဆ ည်းဝ။ မီ</b> ည်ဝည်း	బరు శౌలకు జమా ఖర్చు జాబితా	· ප <i>හත්</i> ුදුරු			7
రి జై జమ వివరములు గా	నెల మ <u>ూ</u> త్తము.	సంవత్సరం మొదలు యీ నేలాఖరుకు మొత్తం.	ఖడ్జ్ టు బాఖలా.	రిమార్కు	చ జే ఖర్చుల వివరములు. జై	నెల మ <u>ొ</u> త్తము.	సంవత్సరం మొదలు యీ గైలాఖరుకు మొత్తం.	ఖడ్డటు జ రిమార్కు చాళలా.	<b>j- •</b>
(1) (2)	(8)	(4)	(5)	(6)	(7) (8)	(9)	(10)	(11) $(12)$	)
	రూ. ఆ. పై.	రా. ఆ. ై.				రూ <b>. ఆ.</b> .పై.	రూ. ఆ. ై.		
శగడు నిలవ	251 0 5			÷	1 యెస్టాచిఘానుంటు.	956 3 3	2,505 12 8		
1 ల్యాండు రివిన్యూ (ఆమరకం).	6,755 0 3	8,464 1 1	***	* • •	2 <del>வ ச</del> ாவது	197 7 11	197 7 11		
2 మిస్ట్రేయస్ 8వ న్యూ.	290 8 0	1,416 8 1	•••		8 గవర్న మెంటువారికి యితరులకు చెల్ల వలసిన బావతు లు.	2,114 7 1	4,152 12 11		
8 రుణముల వాసూర్లు.	• •	4 * *	•••	,	4 3 gray		525 0 0		
4 ఛాన్యాదుల ఆమ్మకం కల్ల రాఖడులు.	***	***		/	5 దేవస్థానం	24 0 0	73 8 0	•••	
5 လာဗ် <b>ဝ ုန်</b> တာ်လာစ တာစည်း	***	•••	***	•••	6 యికర ఖర్చులు	8,491 1 3	5,394 1 3	•••	
6 ಯಿಕರ ವಿಜ್ಞರ <del>ರಾ</del> ಬಟ್ಟ್,	2,090 15 2	4,457 15 2	•••	••	7 కాంతారుకు యిర్సాలు.	•••	215 2 11	***	
Total receipts.	9,186 2 5	14,338 8 4	•••	•••	Total charges.	6,783 3 6	13,063 13 8	•••	
rand total includ- ing opening balance.	9,387 2 10	***			8 నగదు ఏల్ప	2,608 15 4		, , , , , , , , , , , , , , , , , , , ,	mad -
. Pa					Grand total includ- ing closing balance.	9,387 2 10			madpuram
రు కాం, బుడుము రు.									-

కు కాం, బడుమారు. కోది. 1-1988.

# West Shermahammadpuram Estate—List of paid vouchers for the month of December 1937.

Serial num- ber.	Date.	Voucher num- ber.	Particulars.	Amount paid in cash.	Amount paid by adjustment.	Total.
(1)	(2)	(9)	(4)	(5)	(6)	(7)
,	• •			BB. A. P.	Rs. A. P.	RS, 4, P
1	8th December 1987 .	. 1	Contingencies, Manager's office	89 15 6	••	89 15 6
2	Do	. 8	Advance to estate vakil, Visianagram, to- wards law charges	10 0 0	4.	10 0 o
8	Do	. \$	Further advance to Messrs. G. Narasimham and Company, Auditors, towards fees, etc.	115 0 0	••	115 0 0
4	15th December 1987.	. 4	Adjustment of deposits made by village officers of Pedasaipalii	••	566 14 8	566 14 8
5	Do.	. Б	Adjustment of deposits made by village officers of Murapaka	••	460 0 0	460 0 0
6	Đo	. 6	Adjustment of deposits made by village officers of Tamyada	••	778 0 0	778 0 0
7	Do.	. 7	Adjustment of deposits made by village officers of Budatavalasa	••	260 0 0	
8	Do.	. 8	Amount spent for repairs to irrigation	45 11 11		
9	<b>D</b> 0.	. 0	Amount of peshkash and cesses for Decem-	2,033 8 10	••	45 11 11
10	<b>D</b> 0.	. 10	Amount of quit-rent and cesses on minor			2,033 8 10
••	16th December 1987	11	inams held by the estate	80 14 3 110 0 0	• •	80 14 8
11	_		Pay bill of establishment for October 1937	171 18 5	••	110 0 0
12		40	Pay bill of temporary for October 1987	72 15 6	••	171 18 5
18	Do	4.4	Pay bill of temple establishment for October	12 10 0	••	72 15 G
14	Do		1987	12 0 0	••	12 0 0
15	Do		Pay bill of Manager for November 1937	110 0 0	••	110 0 0
16	Do		Pay bill of office establishment	166 2 9	••	166 2 9
17	Do		Pay bill of temporary establishment	83 9 7	••	83 9 7
18	Do		Pay bill of temple establishment	12 0 0	••	12 0 0
19	Do		Further advance to Manager towards repairs to callingula of big tank of Budumuru village	20 0 0	••	<b>\$</b> 0 0° n
20	Ъо	20	Adjustment of deposits made by revenue pettandar of Budumuru	••	585 O O	585 O O
21	21st December 1987.	21	Contingencies, Manager's office	71 18 0	••	71 13 0
22	Do.	22	Amount spent for raising koradi,	70 18 O	••	70 12 0
28	Do.	23	Amount spent for repairing the irrigation channel leading from the slujes of the big tank of Budumuru village	6 0 0	••	600
24	Do.	24	Cost of survey instruments purchased	101 0 6	••	101 0 6
25	31st December 1937.	25	Adjustment of deposits made by village officer's of Murapaka		150 0 0	
26	Do.	26	Amount paid to Arangi Karuvada, etc., for repairs to Vura tank of Bayrannapeta	245 O O	35 O O	
27	Do.	<b>\$</b> 7	Amount paid to Peddy Venkayya and others for closing breaches of Suravaripoonu	15 0 0		50 0 0
28	Do.	28	Advance to the manager for repairs to callin- gula of Budumuru big tank	100 0 0	••	15 0 0
20	Do.	29	Adjustment of deposits made by karnam of Tamveda		 176 0 0	100 0 0
80	Do.	80	Adjustment of deposits made by village officer's of Budatavalage	••	255 0 0	175 0 0 255 0 0
			· · · · · · · · · · · · · · · ·			
			Total	8,523 5 3	8,250 14 8	6,788 8 6

B. A. NAHASIMHAM,

Manager.

# Memorandum by Mr. K. Viraraghavachariar, Pleader, Chittoor, and Representative of the Polegarni of Kallurpalayam, Chittoor district, dated 26th April 1938.

Kallurpalayam is situated in the district of Chittoor. The present Polegarini succeeded to the estate in the year 1907 after the death of her husband. She is managing the estate through her agent. The state consists of 94 villages divided into six groups. It has a beriz of about Rs. 12,500. The peshkash is Rs. 4,042-3-10. The quit-rent is Rs. 622-14-2. The land cess amounts to Rs. 1,489-5-7. The total comes to Rupees 6,154-7-7 Forest collections amount to about Rs. 250. The establishment charges come up to Rs. 924 annually.

Cash rent system prevails in the estate. The rates of rent as fixed in the original paimash still continue and have not been altered. But a deduction of two annas in the rupee is made in every patta. This deduction is called "Riyathi".

The average rate per acre for wet land is Rs. 7-0-0 and for dry is Rs. 1-8-0. These rates are collected irrespective of crops grown. Paddy, Ragi, Sajja, Zonna, sugar-cane and gram are generally grown.

- 2. There are no customary levies or cesses collected in the estate.
- 3. There are 19 sircar tanks and 57 desabandam tanks. All the sircar tanks are in good condition, except 5 or 6 desabandam tanks which are not repaired during the last ten years by the desabandamdars. A sum of Rs. 905 has been spent during the last ten years for the repair of the sircar tanks, of which Rs. 685 was spent in 1933 for the repair of Chittareddi cheruvu (tank). An extent of about 5 acres of tank-bed has been assigned on patta.
  - 4. An extent of about 47 acres of waste lands have been assigned on patta.
- 5. A statement showing the nature of the accounts kept in the estate is herewith appended.
- 6. The total demand and collections of the various groups of villages and remissions is given in the statement annexed. It will be seen that a large amount of arrears has been outstanding but there have been very few suits between the Polegarini and the ryots.
- 7. All the pattadars cultivate their own lands except Vaisyas and Brahmans who let out on waram tenure.
  - 8. There are six inam villages in the estate.
- 9. There are about 20,000 acres of forest area of which more than 60 per cent is unreserved. In the latter the ryots have got free access for cattle, fire-wood, agricultural implements. But for manure leaves they have to pay Re. 1 per bandy load. However, as the ryots have got plenty of trees on their own lands, they rarely resort to forest. As regards reserve forest, the same facilities are afforded to the ryots except they have to go in with permits and they cannot take goats inside. For three months in the year, the reserve forest is closed.
- 10. There are no private lands in the pollum as such. But the Polegarini and her family have got about 1,000 acres of land on patta which have been acquired by private purchase and rent sales.
  - 11. The estate has not been surveyed.
- 12. The Polegarini wishes to associate herself with all the representations made hitherto by the Madras Landholders Association, as regards the present inquiry.

### ENCLOSURES.

## 1, 7 జ ్రక్ష.

ానె 4 రు కల్లూరు గ్రహావు—కల్లూరుపాళియం.

Ħ		తీర్వ ారేట్లు.			<b>M</b>			2	413	<b>%</b> Γ.≅
09—al leve—d Force.	్రామం ోవీరు.	ఎకరా 1 8 లేక భాణి 1 కి రేటు.	వారం రేముగా భంకే యొంత.	్లో భూమియు తే క్క గుణము, జైల్లే తరగతి.	ఇలా ధారశుులు.	సాభారణము గా సాగుచేయు కైర్లు.	కత్వాచార్లు మొందరు. ఆ	పటాచార్ల కొంది సాగు చేయువా రెందరు.	వర్తుాడ్నా కొండ సాగుచే యు విస్తేర్థం.	ණ තිනසින හු නම්පත්ත හි කුනුගේන නිපාත්ත ත්දින. අ
·	(1)	(2) రా. ఆ. హై.	(4)	(5) (6) -ఈడు. జోగం.	(7)	(8)	( ⁹ )	(10)	(11)	(12) (18) or. e.
1	కల్లూరు— నంజె.	11 5 0 2 4 1 17 0 0 11 0 0 0 4 1		ైమాష్ 2 1 Teo 3 2 e 2 1	కొక్కు _{డాని} కుంట. కొమ్మవానికుంట.	కరి, రాగి, జా స్ప్లు సజ్జి.	6 - 1		•	
,	<b>\$</b> 08.	8 0 0 24 8 2 3 0 2 0 0 1 12 0	8	8 0 5 0 6 0 7 0	<b>~</b>	సజ్ఞ, రాగి, జా శృ. శాను గ, ఆరుక,				
1	<b>బొంతుగు</b> ట్టప <del>ర్లె</del> నంజ.	7 18 0 1 8 17 1 0 15 1 0	8	7 0 2 2 8 2 4 2	దేవబడ్తెని గో విందు కుంటు.	ళుల్వ. దరి, రాగి, మీ రచ, చెరు కు.				
	ఫుంజ.	8 12 0 36 11 2 8 0 1 4 0		3 0 5 0 7 0	•••	స్జ్లు, జూన్ను, ఇనుగ <del>, రా</del> గి.				
15	పాళోవేటనంజ.	16 0 0 84 2 18 10 0 8 18 0 10 0 0	0	1 1 2 2 3 1 7 1	నా రాయణ రాజు - చెర్వు.	వరి, రాగి, చె ర్కు, మీ రకు, సజ్జ, హాన, ఆ				
	<b>ವು</b> ೦ಹ.	1 12 0 6 0 0 83 6 8 8 0	8	35 1 1 0 2 0	***	కులు. ***********************************				
		3 0 C 1 12 0 1 5 0		8 0 6 0		గ్న∍ ల్వా, ఆరు <b>గ</b> ,				

1, 7 's [ [ ] - \$ a. ...

				<b>73</b> 4	రు కల్లారు, ౖన	ాపు——క ల్ల	గారుపాళియం శేవ <i>ః</i>	Soo				_		į.
		తీర్వ	్ రేట్లు.	ž	5 2					Ŕ ħ	\$ \$ £	36 <u>6</u>		650
Ponds.	ౖ౫ామం ెపేరు.	ਡੇਬੰਡਾ 1 ਫੈ ਚੌਂਬੰ ਚਾੜੇ 1 ਫ਼ੈ ਚੰਘਾਂ.	వి <u>స్ట</u> ిర్ణం.	వారం రేటుగా గ్ర భంకే యొంత. క	000 6000 6000 6000 6000 6000 6000 6000	మీయొ సణము, x <b>3</b> .	జలా భారములు.	సాధారణము గా సాగుచేయు మైద్దు.	వటాదారు యొందరు. టి	కటాబాద్ద కింది - చేయునారెందరు.	కుట్టాబార్ల కొంద <i>ా</i> యు బస్ట్రణం.	4-8-8-8-8-8-8-8-8-8-8-8-8-8-8-8-8-8-8-8	j.	
~	(1)	(2) හිං. ම. ුම.	(3)			6) 8°4 ко.	(7)	(8)	( ₃ )	(10)	(11)	້ (12) ຜ _{້າ} . ຍ.	(13)	TO I
18	కోటశక్లె	10 8 0			2	1	య్ర శౌమ్వ	వరి, రాగి, చే						47.0
	<b>#0#</b>	10 5 0			3	2		రుౄౣౣౣ						Č
1	య్రశాహ్మ——	10 0 0			5	2		ర్బ, సజ్జ,		•				E
		28 0 0			1	z		బాన్త్ర, ఆ						2
_		7 5 0			4	1		લક, હતુ,						9
2	ಯಾಕ ಸಾನ್ಸ್ಲು ಕುಂ	19 0 0			2	2	యారశానిమురు	త్వా, ఆక <u>ు</u>	•					C
	₺	18 8 0			8	, i	కుంట	లు,						
		16 2 0 8 4 0			4	ž								ζ
9	~ a V a la	10 8 0	0 11 8		2	1	కంబాలవానికుంట.							77
Ð 4	కంబాలనానికుంట.	10 0 0			2	1	తే నెఖండవానికుం					•		
*	తే నెబండవానిగుం ట.	10 0 0	0 11 0		•	•	ట.							P ₂
5		18 0 0	1 1 1 2		1	1	ాలి శేర్వు.							E
U	—29286చ	12 0 0			3	2	0.0 4							
	పుంజ.	1 12 8			1	0		సజ్జ్, కొన్న,						
	4,525	1 13			.8	0		ு இ∞ <b>ா</b> (தி.) இ∞ <b>ா</b> த்த						_
		2 5 (	) ·		ħ	0		్వా, ఆరుక.						•
		1 11 6	3		6	0		<b>n</b> *						Ę
		1 0 0	)		7	0								P. D.
19	ಯದ್ದು <b>ಕಾರಿಕಲ್ಲಿ</b> —	10 7 (	2 13 0	i	3	1	<b>క</b> దిరప్పనాయుని	స్ట్రై, కర్కి రా						
	a m ≱c∎.	15 5 (			2	1	- ఇర్వు -	λ.						, i

237

22 12 0 1 5 12  \$\psi_{0}\$ 8 8 0 12 4 0 2 8 0 1 12 0  \$1 \$\psi_{0}\$ \\ \$1 \$\psi_{0}\$ \\ \$2 \$ 10 0 0 7 0 \$\psi_{0}\$ 23 10 0 0 11 8 \$\psi_{0}\$ \\ \$2 \$ 10 0 0 7 0 \$\psi_{0}\$ 210 0 0 7 0 \$\psi_{0}\$ \\ \$1 11 0 0 \$\psi_{0}\$ \\ \$\psi_{0}\$ \\ \$\psi_{0}\$ \\ \$\psi_{0}\$ \\ \$\psi_{0}\$ \\ \$\psi_{0}\$ \\ \$\psi_{0}\$ \\ \$\psi_{0}\$ \\ \$\psi_{0}\$ \\ \$\psi_{0}\$ \\ \$\psi_{0}\$ \\ \$\psi_{0}\$ \\ \$\psi_{0}\$ \\ \$\psi_{0}\$ \\ \$\psi_{0}\$ \\ \$\psi_{0}\$ \\ \$\psi_{0}\$ \\ \$\psi_{0}\$ \\ \$\psi_{0}\$ \\ \$\psi_{0}\$ \\ \$\psi_{0}\$ \\ \$\psi_{0}\$ \\ \$\psi_{0}\$ \\ \$\psi_{0}\$ \\ \$\psi_{0}\$ \\ \$\psi_{0}\$ \\ \$\psi_{0}\$ \\ \$\psi_{0}\$ \\ \$\psi_{0}\$ \\ \$\psi_{0}\$ \\ \$\psi_{0}\$ \\ \$\psi_{0}\$ \\ \$\psi_{0}\$ \\ \$\psi_{0}\$ \\ \$\psi_{0}\$ \\ \$\psi_{0}\$ \\ \$\psi_{0}\$ \\ \$\psi_{0}\$ \\ \$\psi_{0}\$ \\ \$\psi_{0}\$ \\ \$\psi_{0}\$ \\ \$\psi_{0}\$ \\ \$\psi_{0}\$ \\ \$\psi_{0}\$ \\ \$\psi_{0}\$ \\ \$\psi_{0}\$ \\ \$\psi_{0}\$ \\ \$\psi_{0}\$ \\ \$\psi_{0}\$ \\ \$\psi_{0}\$ \\ \$\psi_{0}\$ \\ \$\psi_{0}\$ \\ \$\psi_{0}\$ \\ \$\psi_{0}\$ \\ \$\psi_{0}\$ \\ \$\psi_{0}\$ \\ \$\psi_{0}\$ \\ \$\psi_{0}\$ \\ \$\psi_{0}\$ \\ \$\psi_{0}\$ \\ \$\psi_{0}\$ \\ \$\psi_{0}\$ \\ \$\psi_{0}\$ \\ \$\psi_{0}\$ \\ \$\psi_{0}\$ \\ \$\psi_{0}\$ \\ \$\psi_{0}\$ \\ \$\psi_{0}\$ \\ \$\psi_{0}\$ \\ \$\psi_{0}\$ \\ \$\psi_{0}\$ \\ \$\psi_{0}\$ \\ \$\psi_{0}\$ \\ \$\psi_{0}\$ \\ \$\psi_{0}\$ \\ \$\psi_{0}\$ \\ \$\psi_{0}\$ \\ \$\psi_{0}\$ \\ \$\psi_{0}\$ \\ \$\psi_{0}\$ \\ \$\psi_{0}\$ \\ \$\psi_{0}\$ \\ \$\psi_{0}\$ \\ \$\psi_{0}\$ \\ \$\psi_{0}\$ \\ \$\psi_{0}\$ \\ \$\psi_{0}\$ \\ \$\psi_{0}\$ \\ \$\psi_{0}\$ \\ \$\psi_{0}\$ \\ \$\psi_{0}\$ \\ \$\psi_{0}\$ \\ \$\psi_{0}\$ \\ \$\psi_{0}\$ \\ \$\psi_{0}\$ \\ \$\psi_{0}\$ \\ \$\psi_{0}\$ \\ \$\psi_{0}\$ \\ \$\psi_{0}\$ \\ \$\psi_{0}\$ \\ \$\psi_{0}\$ \\ \$\psi_{0}\$ \\ \$\psi_{0}\$ \\ \$\psi_{0}\$ \\ \$\psi_{0}\$ \\ \$\psi_{0}\$ \\ \$\psi_{0}\$ \\ \$\psi_{0}\$ \\ \$\psi_{0}\$ \\ \$\psi_{0}\$ \\ \$\psi_{0}\$ \\ \$\psi_{0}\$ \\ \$\psi_{0}\$ \\ \$\psi_{0}\$ \\ \$\psi_{0}\$ \\ \$\psi_{0}\$ \\ \$\psi_{0}\$ \\ \$\psi_{0}\$ \\ \$\psi_{0}\$ \\ \$\psi_{0}\$ \\ \$\psi_{0}\$ \\ \$\psi_{0}\$ \\ \$\psi_{0}\$ \\ \$\psi_{0}\$ \\ \$\psi_{0}\$ \\ \$\psi_{0}\$ \\ \$\psi_{0}\$ \\ \$\psi_{0}\$ \\ \$\psi_{0}\$ \\ \$\psi_{0}\$ \\ \$\psi_{0}			15	8	0	0	12	ġ.	
2 8 0 1 12 0 81 ১০০৪ জন হৈছি— 10 5 0 0 7 0 23 10 0 0 11 8 18 5 0 20 2 10 0 0 7 0 1 11 0 83 ১৬৮৪০ ১৯৯ — 11 6 0 3 7 12 ১০৯ 17 0 0 22 8 0 11 6 0 0 4 0  250 8 0 0 1 5 0 85 ১০০৪ ৯৪ ৯ ০ 1 2 0 0 3 9 8 7 0 0 18 0 0 11 0 0 12 0 0 18 0 0 11 0 0 12 0 0 16 0 0 0 8 8 12 0 0 16 8 0 0 6 12 11 0 0 8 1 0 0 8 1 0			22	12	0	1		12	
2 8 0 1 12 0 81 ১০০৪ জন হৈছি— 10 5 0 0 7 0 23 10 0 0 11 8 18 5 0 20 2 10 0 0 7 0 1 11 0 83 ১৬৮৪০ ১৯৯ — 11 6 0 3 7 12 ১০৯ 17 0 0 22 8 0 11 6 0 0 4 0  250 8 0 0 1 5 0 85 ১০০৪ ৯৪ ৯ ০ 1 2 0 0 3 9 8 7 0 0 18 0 0 11 0 0 12 0 0 18 0 0 11 0 0 12 0 0 16 0 0 0 8 8 12 0 0 16 8 0 0 6 12 11 0 0 8 1 0 0 8 1 0									
1 12 0  81 ১০০৪ জন্ম হৈছ — 10 5 0 0 7 0  50 0 23 10 0 0 11 8  13 5 0  30 0 2 10 0 0 7 0  1 11 0  83 ১৯৬৪ ১০১৪ — 11 6 0 3 7 12  ১০৯. 17 0 0  22 8 0  11 6 0 0 4 0  35 ১০০৪ জন্ম হৈছ — 16 0 0 1 6 12  ১০৯ ৪ 0 0  12 0 0 3 9 8  7 0 0  18 0 0  11 0 0  12 0 0  18 0 0  11 0 0  12 0 0  16 0 0 0 8 8  12 0 0  16 8 0 0 6 12  11 0 0  8 1 0  10 0 0  8 1 0		భంజ.				12	4	0	
81 කාලදුක අවසු 10 5 0 0 7 0 23 10 0 0 11 8 18 5 0 20 8. 2 10 0 0 7 0 1 11 0 8 8									
න්න. 23 10 0 0 11 8 18 5 0 20 2 10 0 0 7 0 1 11 0 88 න්ඩු දිරෙන්නු 11 6 0 3 7 12 22 8 0 11 6 0 0 4 0  35 වෙන්න වන්වූ 16 0 0 1 6 12 20 0 3 9 8 7 0 0 18 0 0 19 0 0 16 0 0 8 8 12 0 0 16 0 0 0 8 8 12 0 0 16 8 0 0 6 12 1 12 0 1 8 0 2 8 0 31 0 0 8 1 0									
18 5 0  pos. 2 10 0 0 7 0  1 11 0  88 พยุธิธภรรฐ 11 6 0 3 7 12  ร่อะ. 17 0 0  22 8 0  11 6 0 0 4 0   35 คาดพชราชรฐ 16 0 0 1 6 12  ร่อะ 8 0 0  12 0 0 3 9 8  7 0 0  18 0 0  11 0 0  12 0 0  18 0 0  11 0 0  12 0 0  16 0 0 0 8 8  12 0 0  16 0 0 0 8 8  12 0 0  16 8 0 0 6 12  1 12 0 1 8 0  \$50. 2 8 0 31 0 0  8 1 0	81	ముండ్లవాగికల్లె					-	_	
308. 2 10 0 0 7 0 1 11 0 38 かららきのはる (17 0 0) 22 8 0 11 6 0 0 4 0  508. 1 4 0 5 14 4 1 8 0 1 5 0 85 FOXUN 8 4 反 (16 0 0 1 6 12) 508 8 0 0 12 0 0 3 9 8 7 0 0 18 0 0 11 0 0 12 0 0 18 0 0 11 0 0 12 0 0 16 0 0 0 8 8 12 0 0 16 8 0 0 6 12 112 0 1 8 0 308. 2 8 0 31 0 0 8 1 0		నం≋.				0	11	8	
88 නිසු දිගෙන්වූ 111 6 0 3 7 12 නිගස. 177 0 0 22 8 0 111 6 0 0 4 0 11 6 0 0 4 0 11 6 0 0 4 0 15 14 4 18 0 15 0 15 0 15 0 15 0 15 0 15 0 15 0									
88 නිසු දිගෙන්වූ 111 6 0 3 7 12 නිගස. 177 0 0 22 8 0 111 6 0 0 4 0 11 6 0 0 4 0 11 6 0 0 4 0 15 14 4 18 0 15 0 15 0 15 0 15 0 15 0 15 0 15 0		_	2	10		0	7	0	
11 6 0 0 4 0  ******************************									
11 6 0 0 4 0  ******************************	88	గుట్ట్మ కిందపల్లె	`11			3	7	12	
11 6 0 0 4 0  ******************************		నంజ.	17						
がのお、 1 4 0 5 14 4 1 8 0 1 5 0 35 FOXが取るが夏 16 0 0 1 6 12 *** *** *** *** *** *** *** *** *** **			22			•			
1 8 0 1 5 0 1 5 0 85 ೯೦೭೮ ស ខេត្ត ស ខេត្ត 8 0 0 12 0 0 3 9 8 7 0 0 18 0 0 11 0 0 12 0 0 12 0 0 16 0 0 0 8 8 12 0 0 16 8 0 0 6 12 1 12 0 1 8 0 50%. 2 8 0 31 0 0			11	6	0	0	4	0	
1 8 0 1 5 0 1 5 0 85 ೯೦೭೮ ស ខេត្ត ស ខេត្ត 8 0 0 12 0 0 3 9 8 7 0 0 18 0 0 11 0 0 12 0 0 12 0 0 16 0 0 0 8 8 12 0 0 16 8 0 0 6 12 1 12 0 1 8 0 50%. 2 8 0 31 0 0									
1 5 0 12 5 0 1 6 12 5 0 8 0 0 1 6 12 5 0 0 1 0 1 0 1 0 1 0 1 0 1 0 1 0 1 0 1		ప్రంజ.			0	5	14	4	
85 ชางXชฐาชฐา 16 0 0 1 6 12 ร่อง 8 0 0 12 0 0 3 9 8 7 0 0 18 0 0 11 0 0 12 0 0 16 0 0 0 8 8 12 0 0 16 8 0 0 6 12 1 12 0 1 8 0 \$ 0 8 1 0					0				
12 0 0 3 9 8 7 0 0 18 0 0 11 0 0 12 0 0 16 0 0 8 8 12 0 0 16 8 0 0 6 12 1 12 0 1 8 0 \$\text{span}\$. 2 8 0 31 0 0 8 1 0									
12 0 0 3 9 8 7 0 0 18 0 0 11 0 0 12 0 0 16 0 0 0 8 8 12 0 0 16 8 0 0 6 12 1 12 0 1 8 0 \$ 502. 2 8 0 31 0 0 8 1 0	85	కొంగరవారికల్లె		0	0	1	6	12	
7 0 0 18 0 0 11 0 0 12 0 0 16 0 0 0 8 8 12 0 0 16 8 0 0 6 12 1 12 0 1 8 0 \$ ce. 2 8 0 31 0 0 8 1 0		<b>న</b> ంజ	8	0	0				
18 0 0 11 0 0 12 0 0 16 0 0 0 8 8 12 0 0 16 8 0 0 6 12 1 12 0 1 8 0 \$ 0 0 8 1 0 0 8 1 0			12	0	0	3	9	8	
11 0 0 12 0 0 16 0 0 0 8 8 12 0 0 16 8 0 0 6 12 1 12 0 1 8 0 302. 2 8 0 31 0 0 8 1 0			7	0	0				
12 0 0 16 0 0 0 8 8 12 0 0 16 8 0 0 6 12 1 12 0 1 8 0 30 2 8 0 31 0 0 8 1 0			18	0	0				
16 0 0 0 8 8 12 0 0 16 8 0 0 6 12 1 12 0 1 8 0 30 2 8 0 31 0 0 8 1 0			11	0	0				
12 0 0 16 8 0 0 6 12 1 12 0 1 8 0 2 8 0 31 0 0 8 1 0			12	0	0				
16 8 0 0 6 12 1 12 0 1 8 0 2 8 0 31 0 0 8 1 0			16	0	0	0	8	8	
1 12 0 1 8 0 Was. 2 8 0 31 0 0 8 1 0			12	0	0				
ಭ್ರಂಜ. 2 8 0 31 0 0 8 1 0			16	8	0	′0	6	12	
8 1 0			1	12	0	1	8	0	
		భంజ.	2	8	0	31	0	0	
		-	8	1	0				
2 4 0			2	4	0				
8 0 0									
			3	0	0				
2 0 0			3 2	0	0				
2 0 0									

2	1	యద్దల వారికుంట.	జర్, మర్ప్ల					
2	1	పూకాబాలయ్య -		İ				
		కుంట.						
2	0	•••	సజ్జి, రాగ్, ఆ					
4	0		్బుడ, ₹ను					
6	0		x.					
2	1	ఆరటితో భ్రకుంట.	<b>≾8, ರ</b> ಾ೩	2				
1	2	కుుండ్ల వానిశావి.	సజ్జ	1				
2	1			_				
3	0	***	aw•	1				
5	G			_				
2	1	రంగళ్ళనాయుని	వరి, రాగి, మ	5				
3	2	'చెర్వు.	ర్ప, చెర్కు.					
11	1							
1	i	గుట్ట్రకింద వానిచావి ిపోచేలు.	సజ్జ	1				
1	0	•••	సజ్జి, శౌనుగ,	8				
2	0		₩.					
6	U							
2	2	<b>⊎</b> ૄ૪ <b>≴</b> •૪૦૬∶ <b>.</b>	వరి, <b>రాగ్,</b> మీ	5	2	1.00	5	0
3	t		ర్ప.					_
3	1	ఆవ్వ <b>ెక</b> ర్వు	~ā65*f.	9	8	8.00	10	0
5	1							
8	2		-					
5	2							
2	1		_	•				
2	2	తుమ్మలకుంట	మామిడి	2				
2	1	- •		4				
8	2	గౌల్ల వాసికుంట	•••	1		1 0 9	4 6	
85	1	గో విండుకుంట	<b>వ</b> ర్కి బుర్ప	1	3	1.93	15	0
2	0	444	సజ్ఞ, రాగ్, తా	14	в	7.80	25	0
3	0		న్న, ₹ను					
6	0		x.	•			٠	
4	0							
. 5	0							
7	0							

1, 7 క ట్రక్న — శేషము సె 4 కు, కల్లారు గూపు—కల్లారుపాళియం— శేషము.

			<u>ಶ</u> ಿರ 	S &	<u></u>	·									₽. \$4	₽ % %	न उड़े 3.		Q.
न <b>्ड</b>	ౖ∕గామం పోరు.	ఎక <del>రా</del> <b>కాసి</b> - రోట	1 8		<u> </u>	ర్లం.		కారం రేటు <del>గా</del> భ్రం టే ఎంత.	యీ శేటు ఎక్బుడు శిర్ణ యించినది.	e;	హమియొక్క గుణము. తరగతి.	జలా ధార ములు.	సాభారణము గా సాగుచేయు పైర్లు.	పట్టాడాన్ల యెందరు ట	వర్తుాబాద్ద (కొంద పే యాతా రెందరు.	الم الم الم الم الم الم الم الم الم الم	ನಿ•ಸಬದಿದ್ದಾಜ್ಞ ಶಟ್ಟ್ ಇಷ್ಟಐಡು ಸರ್ಕಾಚಿ ಶೆ	<del>చరా</del> .	
	(1)	(2)			(3	<i>i</i> )		(4)	(5)		(6)	(7)	(8)	(9)	(10)	(11)	(12)	(18)	F 0
	• •	రూ.	₩.	₻.		సంటలు	۵.	• •	` '	<b>ĕ</b> ₁.	ట~8.	` '	( )	` /	\ /	గుంటలు.		()	l'A
36	కలారివాండ్ల పల్లె.	8	8	Õ	8	12	4			3	0	,	స్జ్ఞ, శౌనుగ,	8		110000			E
	పుంజ.	1	5	0						7	0		ఖల్వ.						<i>Q.</i>
40	పాపిరెడ్డిగారిపల్లె,	18	8	0	86	8	8			1	2	నాగగముబంచేర్వు.	వరి, చెరు _{డ్ర} ్త	1					LA.
	నాగ సమ్ము దం	12	0	0						2	2	_ a	້ອາາ, ໝໍ						2
	₹ <b>%</b>	10	0	0						8	1		ర్ప ఆశులు.						4
	్ నంజ.	6	6	0						4	1								C:7
		18	0	0		10	8			2	2	ಯ್ಯಕ್ಷಾಹ್ನ	&w*.	1					C
		18	8	0	0	10	4			2	2	ాల్ జెర్లు	å₺°•.	1					S
		9	0	0						8	1	•3							200
		18	0	0	8	14	8			2	2	యల్లక్పకుంట	å65°4.	1					7.7
		19	0	0						1	1	., .					,	·	7.5
		9	0	0						8	1								2
		18	Ò	Ō	2	8	Ą			2	2	ಬ್ಕ್ ಎಸ್ಟ್ ಸ್ಟ್ರಾಪ್ಟ್ ನಿ	•••	1					
												A.D.							

3 వ (ప^శ్హ. 73 4 రు, కబ్లారు ₍మాత).

									•	7 m 4 m 4.				
II Q—PART	į	్రామం ే.రు		_		<b>ு</b> மு	క యి రములు ^	). 	- · ¬	శలాథారములు, స్థితులు.	10 సంవత్సరముల లోగా మరామత్తు చేసిన	భట్టాకుయిచ్చిన నీరు మునక విస్టేక్లం.	<b>ል</b> ም.	Kallar
ART IV-	(1)	<b>(2)</b>		ఆ	(8) (8)	ຸກ. ຍ		శిస్తు. (4) . ఆ.	₹.	(5)	మొత్తము. (6) రూ. ఆ. పై.	ுர் (7) ಎ.	(8)	Kallarpalayam]
卢	1	కల్లాకు గామం కొక్కు జారికుంట		2	0	0	23	2	<b>ີ</b> 3	మంచిస్థితిలోనున్నది.	• • •		డశేఖంధం రయితులకుంట.	ت
•	•	కొచ్చు జానికుంట		0	4	12	4	3	5	థ కూ. చ	***		& 5√.	
	18	బొంతుగుట్ట్రపల్లె, జేవబత్తిబగోవిందుక		1	8	8.	23	1	9	âفت*.	•		జమంచారికుంట.	L,
	15	పాత పేట, a · రాయణ రాజుచేర్య		28	14	12	419	Ō	4	า	,			AN
		ರಂಗಪ್ಪನ್ ಯಾಧಿ ಪರ <b>್ಷ</b>		0	11	4	6	3	5	}	+ <b>4</b> *	• • •	å₩ ⁴ .	ĮŢ
	18	కోటపల్లె, య్రకౌవెర్వు		9	7	4	101	0	8	<u>گ</u> ون.			డేటో.	LANDHOLDERS'
	• • •	యీరపానిఖాండ్లకుంట		4	2	4	48	1	5	åer⁴.	•••		& <b>5.</b>	ĽĖ
		కంబాలనాంక్రకుంట		ō	11	8	7	4	4	డిటా.	•••		దశబంధం రయితులకుంట.	<u> </u>
		తే నెబండజానికుంట	•••	0	11	0	7	9	7	డిటో.		•••	ઢેહી વ.	Š
		ాతి చేర్పు	•••	1	1	12	17	15	Ô	āట~⁴.	••	•••	జమీం <del>చా</del> రి శేర్యం	
	19			2	13	0	26	8	7	డిటో.	• •	•••	డిటో.	STATEMENTS—PART
	10	ಯದ್ದಲರ್ಪ್ ಕ್ಲ್ರಫ್ಟ್ಯ ಕಧಿಕಕ್ಷುನಾಯುಕ್ತಿ ಪ ಯದಲವಾಗಿ ೪೦ಓ		0		8	8	7	11	డిటా.		***	డశేఖంధం రయితులకుంట.	77
		۵	• • •	1	h	12	15	8	6	డిట <b>ే</b> .		•••	డిటో.	N.S.
	81	హారాలయ్యకుంట 	•••	Ô	7	0	6	6	4	1	•••		සුඛ්ා කැරිණිරේ.	Ε'n
	Ðι	మునిక్ష్మవారిశల్లె, ఆరటితో పుకుంట	•••	n	14	8	15	2	4	డిటా.	* * *	• • •	దశబంధం రయితులబావి.	4
	4.0	ముండ్ల వాని <del>చెప్పారు</del>		8	7	12	80	12	9	å.		•••	జమీంచారిచెర్యం.	S
	33	గుట్ట్రింద్రుల్లో, రంగ్రమ్మనాయున్నెరుం మాక్కారం — ఇం		ñ	4	0	2	13	9	డిట <b>ే.</b>	•••	•••	డిట <b>్</b>	74
		గుట్ట్ కిండ వాధిబావి	• • •	1	6	12	20	6	4	డిటా.	• • •	0 8 0	జశాబంధం రయితులకుంట.	20
	RD	కొంగరి కారిపల్లె, ఆగ్రహారం కుంట	•••	5 1	9	8	33	-	5	డిట <b>ే.</b>	100 0 0		జమీంచారిచెర్పు కట్టమీద మన్ను వేయించడం	7
		ఆజ్వచెర్వ	•••	O	J	0	00		v	was 4	100 0	•••	తూముకట్టించడం యీ వగయి రావన	Ψ
													e Sú.	
		తుమ్మలకుంట	•••	0	8	8	2	15	2	ಕ್ರೌಸಿರ್ಯಯನದಿ	•••	• • •	దశలంభం రయితులకుంట.	
		ಸ್ತ್ರಪ್ತ <b>್ರಾರ್</b>		0	6	12	6	0	8	మంచిస్థితిలోనున్నది.	•••	•••	& <b>65⁴.</b>	
		<del>గాండ్ల వాని</del> కుంట		1	8	0	2	10	0	äer.			జమీంచారికుంట.	
	40	ాపిరెడ్డి గారిశల్లె, యినామలి నాగా చెర్వు.	်ဆာြင်ဝ	36	8	8	599	7	8	<b>)</b> i				Ņ <del>Ş.</del>
		യ:[മ <b>ച്ചസ്</b>		4	10	8	85	9	4	i				259
		ాలిశెర్వు		0	10	4	9	14	5	àur.	•••		ఇనాంచార్ల ఇర్వులు, కుంటలు, బాఖలు,	
		•	•••	8	14	8	115	9	7	{ 	-			
		యల్లక్పకుంట ఖాక రావేటవాధికావీ	111	2	8	0	45	15	2	1				
		Mar A. marker (s = 11.		•	•					,				

4 వ (బశ $_{\lambda}$ .న4 రు, కల్లూరు (గూపు-కల్లూరుపా $^{\circ}$ యం.

1908 ಶ	సంగత్తు	నుండి	ಕಟ್ಟಾಕುಯಿಲ್ಲಿಕ	හරකරා	apreson en
<b>1000</b>	PO	1000	-2 2000 -16		A

<b>3</b>	్రామం కోరు.	సంవత్స రము.	<u>_</u>	నంజ. ఫుంజ.												384.			
(1)	(2)	(3)	of the last	ేకుు (4) ఆ.	)	\$	<u>a g</u> o.	<u> </u>				2	1850. (7)		×	ಕೆಟು. (8) ಆ.		1	
18	కోటశర్జ	1908 నుండి 1937 సంజ వరకు	3	7		0	6	0	2	4	0	0	14	0	5		2	1	
<b>3</b> 5	కొంగరవారిపల్లె,	&e5€.	0	14	0	0 -	8	0 —		•••			* * *		0	14	0	0	

6 వ (పశ్చ.

⊼ 4 రు, కల్లూరు (గూపు—కల్లూకుపాళీయం.

												ಪಯಾಣವ	
Rond.	ానామం చేరు.	ళస్తు.	8మా	ండు.		<b>వ</b> ాన	ுல.		ముజ	ਾ,		ಯಬಡಿಸ	1
lis	_											నూట్లు.	
(1)	(2)	(8)	(4	•)		(	5)		(6)	)		(7)	(
( )	( )	• •	రూ. `	ં <del>હ</del> .	⊉.	రూ. `	ં છ.	_ે.	యా.	₩,	3.	• • •	యా.
4	కల్లూరు ౖనూవ్.	1837	2,811	6	4	1,513	3	8	235	11	10	• •	1,062
		1338	2,797	6	11	1,460	9	5	238	13	5		1,098
		1339	2,822	4	6	1,603	1	1	231	6	10		987
		1340	2,825	14	9	1,887	0	4	205	10	ı		733
		1341	2,792	14	9	1,970	3	4	208	15	7		613
		1342	2,712	11	2	1,586	1	5	235	12	5		890
		1343	2,724	13	7	1,901	10	5	246	12	0		578
		1344	2,802	7	.8	1,985	11	ů	235	5	4		581
		1345	2,982	13	4	2,028	4	3	174	14	5		779
		1346	2,781	12	8	2,034	11	2	245	13	9		501

8 ವ (ಪಕ್ಕ್ನ.

ā 4 రు, కల్లూరు (గూపు—కల్లూరు పాళియం. ేజు.

					·,·	·	18
	్రామం చేరు.	భ <b>ం</b>	æ.	<b>৩</b>	cz.	తోటశాట్ర్.	of the second
ೌಂಬರು.		ఐ స్టేర్లం.	ేటు.	వి స్టీర్ణం.	Thew.	వి స్ట్రీక్లం. రేకుు.	artzut ken primu.
1 ^p (1)	(2)	(3)	(4) రూ. ఆ. ైపె.	(5)	(6) రూ. ఆ. పై.	(7) (8)	(9) (1)
40	పాపి రెడ్డిగారి పల్లె రాజబందు యినామతి గామము.	52 14 12	రూ. ఆ. పై. 856 8 2	68 3 8	261 8 11	•	Omeround prodomá v dínstición de less

9 వ (పశ్వ. ాని 4 రు, కల్లూరు (గూపు—కల్లూరుపాళియం.

i	ామం ేదు.	• da••	ంస్త్రీక్లం. 	<b>ఫా</b> రెస్టు	ఫీజ <u>ు యొక్క</u> 	యెర్వు ఆకు బడి 1 కి.	स्बंद अर्थित खुक्थः	కిడిపి తీర్వలు జనులు చేయుకుదతి
		రిజర్వు,	ఆ౯-రిజర్వు	ేషీతకు.	ು ಕಂಟ ವರು ₎		0X: 48 K	45 45 B 8 8
ij	(2)	(8)	(4)	(5)	(6)	(7)	(8)	(9)
4	కల్లాకు గ్రాహ మొక్తం యేరియా ఎ 18,306.15 ఆ యుందుల్లో ఆడులు ఏ స్ట్రీస్టం ఎ 10, 108.20 లు.	ఎ. 6,738.80	3,869.40		•••	రూ. ఆ. ైకె. 1 0 <b>0</b>		బండి 1 కే.

10 వ (వశ్నే. నె 4 రు, కల్లూరు (శూపు—కల్లూరు పారి మం.

			•	ĵ	ने॰ <b>८</b> र्च	భూవ 	లు. బలు.		<b>సూత</b> నహా	డాత్లు సంపా	
	ౖనామం పేరు.	ſ	≱ಂಜ	•		ఫుంజ	<b>3</b> .	తోట క్కాలు,	ప <del>ు రా</del> తనమాం	దించినారు.	<del>ప.రా</del> .
)	(2)		(3)			(4)	)	(5)	(6)	(7)	(8)
1 5 3 9 8 5 0	కొల్లూరు పాతపేట కోటపల్లె యడ్డలబాగిపల్లె సుట్ట్ కిందపల్లె కొంగరవాగిపల్లె పాపి రెడ్డిగారిపల్లె.	1 20 12 0 5	_	2 8 6 12 0 4	22 5 23 31	10 8 15 10 18	4 6		్కమ ౖకమ ముπ∙.	వి _. కయముల రీత్యానున్ను ని 4 రు యాలముల రీత్యానున్ను సంపాదించ బడిన ది.	కమతం భూములు ఈ జమీందారిలో లేవు. యిందు తా కినియండే భూములు రయితులు జమీందారికి చెల్లించవల సిన రెంటు బాబత్తుకుగాను నె 4 రు యాలములలో ఎవరు కోరనందున జమీందారికి చేరినది.

### కల్లూరుపాళియం జసుంచారిలోవుండు గామ లెఖల నమానాలు.

l	మాస్ట్రార్ సాగుబడి లెఖ	]	
į.	🛦 సాగుబడి గోప్పారా		
	್ಡ ಆ ಹಂಸರ್ ಪಿಠ್	[	•
3	A ಕರ್ಮ್ಯಾಪ್ ಕ್ರಾಪ್ ಕರ್ಮಾಶ್ರಿಕ್ಕ್		
5	ముజరా లెఖ		
ì	करूपकार्ष्ट्रेपेस वृद्ध उक		
ľ	యినాం కుళ్ఖారీ	··· }	యా కారం గామం లెఖలు మామూలుగా యున్నవి. (పతి సంవత్సరం జూకా
}	సైళవారిచిలా		ఆఖరులోగా జమాబంది పూర్తి ఆథచున్నది.
	పట్టా ముచ్చివిశా	[	
	ರಯಕುಪಾರಿ ಪೆರೆಜ್ ಗ್ ಮೈರ್	•••	
}	రోజుబారీ వాసూలు తండలా		
ţ	ಕ್ರಾಲ್ಲ ಕಾಣಿಆ ಮಕ್ಷ್ ವಿಠಾ		
j	యిరపాఠ్ నాటా	j	•


1, 7 ప (పశ్నాలు. నె కే ఈ, దేవళం పేట.

	తీర్వ <b>కేట్లు.</b>						¶i3 «2	٠. الله الله	18. 3°	242
ైనామం చేరు.	ఎక రా లేక కాని ! కి విస్టేర్లం. ారేటు.	మారం ాకటుగా పుంకే ఎంత. ఎప్పడు క యించినక	ర్ణ గుణము,	జి <b>లా ధార</b> ము <b>లు</b> ,	సాథారణకుు గా సానుచే యు హైద్లు.	కట్టూడార్లు యెందరు. <b>క</b>	పట్టాబాద్ల క్రింత పాగుచే యాణాకెండరు.	వట్టూడార్లు కొండ సా) య ప్రేస్తారం.	సాగుబడిచార్లు కట్టాచార్లుకు ఇక్వబడు సాధాసం చేట్లు. "	<b>≤</b>
(1)	(2) (3)	(4) (5)	(6)	(7)	(8)	(9)	(10)	(11)		13)
( )	రూ, ఆ. పై, ఎ.	రూ.	-ఈము. జా ⁶ గం.		( )	( )	( )	`	ັ້	ST.
8 మిట్టమీదపల్లె నంజ	9 3 0 0 4 0 25 5 12	ప యు మా పీ లములా	ਲਾ 8 1	<b></b>	చెక్కు, రాగ్, ) జర్, మర్ప.			<del>-</del>		ESTATES
 • • • • • • • • • • • • • • • • • •	1 8 0 2 3 0	•••	1 0 2 0	•••	సర్జ, శెనుగ, భల్వ, జా	. 11		•••	* * *	LAND
	2 10 8		3 0 4 0		న్న, ఆరుక					
		•	5 ()		! } !				•	CT
			6 0 7 0							сом
4 జగకొయలపాటి జాక గొత్తులై. భుంజ	2 8 0 0 11 8	భ <b>ు</b> మాష్ట్రీ లము <del>లో</del>	5 0	•••	మామి <b>ి, స</b> ద్ద, ఆశులు.	1	•••	•••	•••	ACT COMMITTEE
<b>ర్ తొక్క వారికల్ల</b> ≍ంజ.	$ \begin{bmatrix} 11 & 5 & 0 \\ 18 & 10 & 0 \end{bmatrix} $ 0 5 12	<b>ઢે</b> કર્જ.	$\left[egin{array}{ccc} 2 & 1 \ 2 & 2 \end{array} ight]$	వంశాయలపా టివారి కొ తైవెక్సు.	కరి, రాగి, చె త _{ట్} , మి రృ	2	•••	•••	•••	ts.
<b>⊅</b> 0≋	1 4 0 1 1 0		7 0	~	సర్థ, కొన్న.	1			• • •	ستنه
<b>7 కున్మ</b> ల్లె, ఫుంజ.	3 8 0 4 4 8	Ges-1.	2 0		గథ్త, జాన్న, శామగ.	1	•••		4 * 1	Kalluı
9 కమతంపల్లె, భం జ.	î 12 0 15 1 4	డిటో.	$\left. egin{array}{ccc} 6 & 0 \\ 4 & 0 \end{array} \right\}$		åere.	1	•••	••• •	•••	[Kallurpalayan
10 రావబర్లెయ్మరం	12 0 0	· <u>.</u> -	1 1	ముత్తి రెడ్డి ర	వరి, చెర్కు,	4.	2/6 5 5 	· • • <u></u>	- 	6

пф	ఫ్రంజ	1 2 2 8	2 3 10 8	0 0 0	12	7	8		åey⁴.	1 2 4 8 7	0 0 0	<b></b>	సర్ల, ≇ొన్న, ₹డగ.	5		. ***		Kallarpalayam]
1	వడైళలై, త్రం≉.	1 8	0	0	6	2	8	•••	<b>≜</b> 65°€.	2 6	0	• • •	డిటా.	2	•••	•••	•••	Ħ.
7 16	పెనుకాలవారిడ్లే రిగ్యపల్లె.	1 1 1	12 0 8	0 0 0	8	9	8		&e√.	7 2 7	0 0 0	,	<b>&amp;⊌⁴.</b>	2	•••	•••	•••	LAND
17	మ్మరిగుంటవారిక లై, నంజ.	20 16 12	0 0 8	0 0 0	8	0	12	•••	డిటో.	1 2 3	2 1 2	<b>ా</b> డ్డ <b>చెర్వు</b> .	భరి, రాగి, మె రు _{డ్ల} , మి రృ.	14	2	1.40	16 0	LANDHOLDERS'
	<b>ģo≋</b>	18 6 8	1 4 8 0	0 0	18	18	8	•••	âis.	4 9 2 8	1 1 0 0		సద్ద, రాగ్, జా న్మ, శాను గ.	5	4	5.25	15 0	
		i 2	4 4	0						4 5 7	0		<b>3</b> ,					STATEMENTS-
21	పెన లాలవాండ్ల దొంగ్వత రై.	1 8 3	<b>5</b> 8 0	0	23	15	8	•••	åe√.	1 2 8	0 0 0	•••	సద్ద, చాగి, జె? శృ _మ , ∓నం గ, ఖల్వ.	12	•••		,••	S_PART
		1 2 2	5 8 0	0 0 0						7 4 6	0 0 0							
25	<b>ోదే శర</b> ్వేశీ: , పులజ.	2 3 2	8 0 0	0 0 0	9	14	0		å£⁴.	2 3 4	0 0 0	•••	సద్ద, హౌశ్ను, కౌనుగ, రా గి, ఖల్వ.	6	•••	•••	•••	
26	దిగ్వమా రివారి పల్లె, పుంజ.	1 8 2	0 8 10	0 0	7	12	4	•••	డిటో.	7 2 4	0 0 0	•••	డిటో.	2	5	4-00	10 0	243
	<b>, , , , , , , , , , , , , , , , , , </b>		12 5	0						6 7	0				•			* <del>.</del>

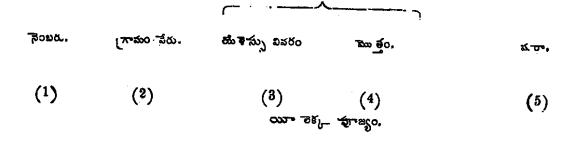
1, 7 వ ట్రాళ్ళ — శేవము. 78 8 రు దేవళం పేట్రగూపు—కల్లూరుపాళియం.

				PR.	రేట్లు.				•			a con contraction					va.		
	⊼ెంబరు, [⊼ామం పోరు.	ਰਾ	ా ే సి 1 కేటు.	<b></b> ♪ ਹੈਂక		D 10 10 10 10 10 10 10 10 10 10 10 10 10	o, ———	వారం రేటుగా భంకేు ఎంత.	యీ రేటు ఎక్పుడు నిర్ణ యించినది.	Жe	యొక్క ము, గతి.	జలాధార ములు.	సాథారణము గా సాగుచే యు పైర్లు.	కట్టా చారు <b>తొం</b> ందరు.	కట్టాడార్ల జీంద సాంగుచే యువా రెందరు.	కట్టాడార్లు కొంద సాగుచే యాల విస్తేరం.	ాగులడిచ్చార్లు కట్టాడార్లుకు ఇవ్వబడు సాధానరి రేటు	<del>వ.రా</del> ం	244
	(1)	1	(2)			(3)		(4)	(5)	(	3)	(7)	(8)	( ₈ )	(10)		12)	(18)	
		రూ.	₩.	<b>Z</b> .	3	Kicki		రూ.	( )		e⊶xo.	( )	(9)	(4)	(**)	(11)		(10)	
27	దాసరిగంగి శెట్టి కుల్లె నంజ.	20	4	0	0	8	0	•••	కయిమాష్ కౌలంలో.	2	2	గంశికుంట	•••	1	•••	<b>ا.</b>	<b>ბ</b> ო. ⊌. 		EST.
	<b>ॐ≎#</b>	8	1 2	0	7	15	0	•••	å£5°.	3 4	() ()		స్ట్ర, శెనుx,	2	1	2.00	<b>3</b> 0		ESTATES
29	<b>ೱ೦೯</b> ೦೦೦ಲವಾಟೆ	10	0	0	1	6	4	144	å65°.	2	1	<b>లా</b> టిమాకుల	కోన్న. వర్, రాగి, మా	5					1
	బారిపల్లె. భంజ	1 0 6	8 7	0						3 4	1 1	ఒడ్డు.	మిడి, మిర్ప, సద్ద, జాన్స	J	•	•••	•••		LAND '
		18 11	4 0	0	6	6	12	•••	å&**.	1 2	1	గోదాన ఓడ్డు.	ెబెర్కు. డిటో.	14	•••	•••	•••		ACT COMMITTEE
		7 17	10	8						12	2								M M
		8	10	8						8	2						•		(IT
		6	8	8						5 4	I 1								TE
		9	0	0						9	1								B
	<b>≨</b> i0≋	1	5	0	18	4	12	•••	هوس ^ح .	2	Ô	•••	స్టర్ల, జాన్న,	9					•
-		2	8	0						8	0		్త్రా శానుగ, భుల్వ.		•••	***			
		20	10	0 6						4	0		, 52						Ħ
		0	14	0						7	0								
80	<b>కా ప్</b> రెడ్డి <del>గా</del> రి	12	8	0	2	12	4		డిటా.	1	1			_					Ą
	<b>క</b> జై కంజ.	11	6	0	-		·	***	<b>∞</b> €0 *•	2	1	గురు <del>మూర్తి</del> కుం	వరి, రాగి, మె ఈరు బంగ	6	• •		ŧ		توهل
		16	0	0						3	2	ట, య్మారం రెడ్డి కుంటు.	రుకు, మిర్బ.			-			[Kallurpalayam]
		13	4	Ω					4	-	<b>~</b> ''	@ ************************************	Note with the second of the second of the second of the second of the second of the second of the second of the second of the second of the second of the second of the second of the second of the second of the second of the second of the second of the second of the second of the second of the second of the second of the second of the second of the second of the second of the second of the second of the second of the second of the second of the second of the second of the second of the second of the second of the second of the second of the second of the second of the second of the second of the second of the second of the second of the second of the second of the second of the second of the second of the second of the second of the second of the second of the second of the second of the second of the second of the second of the second of the second of the second of the second of the second of the second of the second of the second of the second of the second of the second of the second of the second of the second of the second of the second of the second of the second of the second of the second of the second of the second of the second of the second of the second of the second of the second of the second of the second of the second of the second of the second of the second of the second of the second of the second of the second of the second of the second of the second of the second of the second of the second of the second of the second of the second of the second of the second of the second of the second of the second of the second of the second of the second of the second of the second of the second of the second of the second of the second of the second of the second of the second of the second of the second of the second of the second of the second of the second of the second of the second of the second of the second of the second of the second of the second of the second of the second of the second of the second of the second of the second of the second of the second of the second of the second of the se		<b>V</b>				



2 వ (ప $\mathfrak{F}_{\mathbf{\lambda}}$ .

మామాలు తీర్వణ చట్టపు శాస్సులు గాక వాసూలు చేయబడు యితర శాస్సులు.



కి వ (పశ్∕ు.. ఇ కి రు ాదేవళంచేటు.

ജ <b>ാമ</b> ൽ.	్రామం చేరు.	•				క యిక రములు `	·		జిలా ఛారము <b>లు,</b> స్థితులు.	10 సంవత్సరముల లోగా క్రవయము చేసిన	పట్టా యిచ్చి <b>త్రం డే</b> సీటిమునక వి స్ట్రీర్ణం.	<b>1</b> 5. To .
			ಆವ	_	<b>S</b> .		<u> </u>		•	<u>ెము స</u> ్తేము.		(0)
(1)	(2)			(8)			(4)	)	(5)	<b>(6)</b>	(7)	(8)
		,				రూ	. <b>.</b>	3.		రూ. ఆ. ై.	గుంటలు,	
5	కొక్కువారపల్లె కరి. కొక్త చెర్వు	• • •	0	5	<b>i 2</b>	4	6	10	మంచిస్థితిల <b>ో నున్న</b> ది	• • •		దశలుధం రయితుల చౌ $x_{S}$ .
10	ాచపల్లె య్రరంరెడ్డి గారిపల్లె ఈుత్తిరెడ్డి చిరా కాడ్డి కుంట.	<b>చెర్పు</b>	1 :	14	4	17	9	5	åe•••.	•••	••	డేటో.
17	మ్మరిగుంటనారిశల్లె—కెద్ద చెర్వు		8	0	12	129	7	6	倕1.		0 4 0	జమీంచారు చెర్వు.
27	with Kon Tell to me to the control	• • •	0	3	0	8	13	0	ತಿಸಿಶ್ರ್ಯಯನ್	***	•••	•••
29	ವಂಕ <b>ಾಯಲವಾಟಿವಾರಿ</b> ಪಕ್ಷ —											
	(1) తాటమాకుల ఓడ్డు	•••	1	6	4	11	9	8	మంచిస్థితిల <b>ో ను</b> న్నది.	•••	0 11 0	దశకుండం రయితుల చెర్వులు.
	(2) గోదాన ఓడ్డు		6	6	12	86	6	0	des.	•••	2 12 4	āu•.
80	బాల్ రెడ్డి <del>గా</del> రిచల్లె—											
	గుకు <del>మూ</del> ర్తి కుంట	***	1	11	12	22	11	2	డికూ*.	•••	•••	దశేఖంధం రయితులకుంట్ల.
	య్రారం రెడ్డికుంట	•••	1	0	S	16	13	10	å85°.	•••		డిట <b>ే.</b>
82	<u>ొమ్మిరెడ్డి గారిశల్లె—</u>											
	వెంక <b>ట</b> మ్మ <b>చెర్వు</b>	• • •	7	11	12	117	5	9	åus.	•••	•••	జమీంచార్ల శెర్వులు.
	చేట్నే కాండ్లకుంట		2	2	8	28	10	7	₫±5°€.	•••	•••	倕•.
8	ಮಿಟ್ಟರಿ ಜಕ್ಷಾಮಿಟ್ಟರಿ ಹ ಯ್ಯಕ್ಷನಿ ಕಾರಿ	• • •	0	4	0	2	4	9	<b>₽₩</b> 4,		•••	రాయుతుల వర్యండం <del>మాది</del> .

### 4 వ బ్రహ్మే.

ాన 8 రు దేవళంపేట_{్ట్} గూపు. 1908 జ సంవత్సరంనుండి పట్టాకు యిచ్చిన బంజరు భూములు.

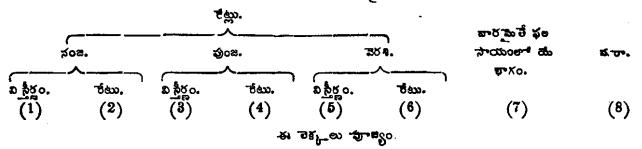
			_						_人_			<u> </u>				_		
సంకత్సరం.			, お	æ.					<b>ತು</b>	oæ.					3	54.		
		రేటు	 )•	^	ు స్టర్లు		•	Éw.		^	<b>ు స్ట్ర్ట</b> ం		<u> </u>	ర్జ్లు	•	^	స్ట్రీక్ల్ల	<u>.</u>
(1)		(2)	ı		(3)			<b>(</b> ±)			(5)			(6)			(7)	
` '	రూ.	. પ્ર . પ્ર			` '		రూ.	•	₻.		` '		రూ.	. ે છે.				•
			<u></u>			2				<b>.</b> .					هــ			
						0.	<b>మి</b> ట్ట <b>పీ</b>											
1908 నుంచి		•••					11	8	4	6	8	8	11	8	4	6	8	8
1987 వరకు.																		
						5. 6	<b>ాక</b> ్క్	వారిప	ا ۾	ామం.								
1908 నుంచి					•••		-		-		1	0	1	5	11	1	1	0
1987 256.																		
					. 1	7. :	<b>క్కిరిగు</b> ం	ರು <del>ಪ್ರ</del> ಾ	த்த இத்	ానామం	٠.							
1908 నుంచి	11	18	11	0		8	-	8		1		0	14	o	11	1	15	8
1987 256.																		
						25	, <b>ಕ</b> ಕ	ro <b>z</b> e	יידון נ	మం.								
1908 నుండ									-	2	2	0	6	8	1	2	2	0
1987 వరకు.																		
					29	. మర్	ಕ್ಯಾಯ	ాటి	వారిప	או פֿ	మం.							
1908 నుంచి	8	15	4	0		12				m (			3	15	4	0	9	12
1987 att.		·																
ಾರಕಿ	15	13	3	1	9	4	21	9	4	10	11	6	87	6	7	12	4	12

6 వ (పళ్ళ. సౌ 8 రు దోవళాం నేట (గూప).

భస్తాలి.	డిమేం	ుడు.		భాసు	ıø.		ముజ	ັ້	).	ఫయిలు చేయ ఖడిన సూట్లు.	4	rs.		
(1)	(2)	)		(8	)		(	4)		(5)	(	6)		
	రూ.	⊌.	<b>Z</b> .	యా.	ಆ.	₹.	రూ.	<b>.</b>	₻.		దా.	e.	₹.	
					8.	ជិ៍ដ{	രൂട്ട് വു	·\$.						
1387	8,045	11	2	1,310	11	6	161	14	8	•••	578	1	0	
1338	1,980	8	94	1,383	15	1	186	14	4	•••	459	11	4	
1389	2,014	9	8	1,552	11	11	135	6	10°		336	6	rı	
1340	2,123	7	8	1,488	7	9	110	7	10	• • •	524	8	1	
1841	2,049	18	8	1,444	13	8	144	6	10	• • •	460	9	2	
1842	2,011	1	1	1,293	3	9	129	8	9	• • •	588	9	7	
1843	2,055	2	10	1,470	4	1	148	15	€	•••	440	15	8	
1344	1,974	10	6	1,405	2	7	145	11	4	• • •	423	12	7	
1845	2,152	2	7	1,502	4	10	119	7	4	***	530	6	5	
1846	2,018	9	8	1,472	8	11	150	14	10	•••	886	6	•	

11 Q-PART IV-63

8 వ (పశ్వ. నె 8 రు దేవళంపేట గూపు.



9 వ (ప్రశ్న. ఇ 8 రు దేవళంపేట_్ గూళు.

ಅಜ್ಐ ಐ 	<del>్త</del> ్రీర్ణం.	<b>ఫా ট</b> ্কা ఫీజా	మొక్క రేట్లు.			ఆడవి తీర్వలు :
రిజర్సు.	ఆ౯ా 8జర్వు.	మీతకు.	కంట చౌరుకు.	యెర్వు ఆశు బండి 1 కి.	యితర ఎస్తుభులు.	<b>න වි</b> රැක ජ
(1)	(2)	(3)	(4)	<b>(5)</b>	(6)	(7)
۵.	۵.		రూ. ఆ. పై.	రూ. ఆ. ై.	<b>రూ. ఆ. ై</b> .	
3. ිසි	వ <b>్రాక్ట్ర</b> (సూక	ම <b>කා<u>ම</u>ුනා</b> මෝදී	တာ <u>ရကို</u> ဋ္ဌဝ ခ	8,185.65 లు.		
1,301.22	5,118.62		•••	1 0 0	•••	బండి 1 కి.

10 వ $_{1}$ పళ్ $_{2}$ .  $_{7}$   $_{8}$  రు దేవళంపేట గ్రూపు—కల్లూరుపా $_{7}$ యం.

			<u></u>	స <b>ా</b> ంత	భూవ 	అలు.		సూతనమా లేగ	ఎట్లు సంపా
ెనేంబరు, ౖ గామం ేపేరు.		ಸಂಜ.			රාය.		తోటెక్కార్.	పురాతన్లమా.	దించినారు.
(1)		(2)			(3)		(4)	(5)	(6)
8 మిట్టమీదపల్లె		•••		9	1	12		}	నె 4 రు <b>ఏల</b> ను
5 కొక్కు వారిపల్లె	0	5	0		•••		•••	[	రీత్యాసున్ను
7 కురక్సల్ల		• • •		4	4	8	***		(နို ထားဆာစ
17 మ్మరిసుంటవారిసల్లె.	2	15	4	31	0	12	• • •	•	త్యానున్న
21 ತನು ಬ್ ಲವ್ ಂಡ್ಲ್ ಮುಗ್ಗ	3	• • •		1	3	0		1	మేణ సంక
<b>ு</b> வூ.	-							į	ದಿಂಕ್ಕಾಡಿಕದಿ.
25 దేవళంపేట	•			2		12	•••		
26 ax வாறு காலத் வர	<u>,</u>	• • •		10	0	0	•••		
27 ಹಾಸರಿಸಂಗಿ ಕಟ್ಟಿ ಪಕ್ಷ.	0	_	0	5			• • •	> (g grants)	
29 వంకాయలపాటివార	0	12	8	C	13	8	• • •		
ಪಶ್ಲ.								ļ	
32 కొమ్మెరెడ్డిగారిపల్లె	. 7	2	8	1	4	4	***	ļ	
10	<u>}</u> ]							ļ	
~ిప <b>్లె</b>	`} 0	12	5	9	7	11			
30 బాల్ రెడ్డిగారిచల్లో	. ا							Į	
14 ជគូជេខ្លាំ ··	٠٦		_	_	_			1	
10 } \ \ \ \ \ \ \ \ \ \ \ \ \ \ \ \ \ \	} 4	. 0	5.	.8	2	14	***	Į	
<b>8</b> 0 } (***********************************	٠ ၂							<b>.</b> .	

1,7 వ (పశే ... ెని 1 రు రామిరెడ్డి_{గారి}పల్లె.

	లీర్వ ^{్ర} రీట్లు,		₹ 1	రు రామిరెడ్డి గారిప	₫.			4 4	24 % Sec.	8E
<b>సౌ</b> లవరు, ₍ ాగామం చేరు.	ఎకా లేక కాడి 1 కి తీర్వ. ఏస్టీర్ల	వారం ోరటుగా భంోటి ఎంత. ం.	యీ రేటు ఎక్బుడు శిర్ణ యించినది.	భూమి యొక్క గుణము, శరము.	జలాభార ములు.	సాథారణము గా సాగుచే యు పైర్లు.	బట్టా డార్లు మొందరు. బ	ಸಟ್ಟಾಡ್ ಕೃತ್ಯೆಜ್ ಸ್ಟ್ ಯು ತ್ತಾರಂಪರು	వట్టాబారు ₍ క్రిండ సౌగు యు రైతులు బిస్టర్ధం	4. Kenta 18 sepa and 18 sepa and 18 sepa and 18 sepa and 18 sepa and 18 sepa and 18 sepa and 18 sepa and 18 sepa and 18 sepa and 18 sepa and 18 sepa and 18 sepa and 18 sepa and 18 sepa and 18 sepa and 18 sepa and 18 sepa and 18 sepa and 18 sepa and 18 sepa and 18 sepa and 18 sepa and 18 sepa and 18 sepa and 18 sepa and 18 sepa and 18 sepa and 18 sepa and 18 sepa and 18 sepa and 18 sepa and 18 sepa and 18 sepa and 18 sepa and 18 sepa and 18 sepa and 18 sepa and 18 sepa and 18 sepa and 18 sepa and 18 sepa and 18 sepa and 18 sepa and 18 sepa and 18 sepa and 18 sepa and 18 sepa and 18 sepa and 18 sepa and 18 sepa and 18 sepa and 18 sepa and 18 sepa and 18 sepa and 18 sepa and 18 sepa and 18 sepa and 18 sepa and 18 sepa and 18 sepa and 18 sepa and 18 sepa and 18 sepa and 18 sepa and 18 sepa and 18 sepa and 18 sepa and 18 sepa and 18 sepa and 18 sepa and 18 sepa and 18 sepa and 18 sepa and 18 sepa and 18 sepa and 18 sepa and 18 sepa and 18 sepa and 18 sepa and 18 sepa and 18 sepa and 18 sepa and 18 sepa and 18 sepa and 18 sepa and 18 sepa and 18 sepa and 18 sepa and 18 sepa and 18 sepa and 18 sepa and 18 sepa and 18 sepa and 18 sepa and 18 sepa and 18 sepa and 18 sepa and 18 sepa and 18 sepa and 18 sepa and 18 sepa and 18 sepa and 18 sepa and 18 sepa and 18 sepa and 18 sepa and 18 sepa and 18 sepa and 18 sepa and 18 sepa and 18 sepa and 18 sepa and 18 sepa and 18 sepa and 18 sepa and 18 sepa and 18 sepa and 18 sepa and 18 sepa and 18 sepa and 18 sepa and 18 sepa and 18 sepa and 18 sepa and 18 sepa and 18 sepa and 18 sepa and 18 sepa and 18 sepa and 18 sepa and 18 sepa and 18 sepa and 18 sepa and 18 sepa and 18 sepa and 18 sepa and 18 sepa and 18 sepa and 18 sepa and 18 sepa and 18 sepa and 18 sepa and 18 sepa and 18 sepa and 18 sepa and 18 sepa and 18 sepa and 18 sepa and 18 sepa and 18 sepa and 18 sepa and 18 sepa and 18 sepa and 18 sepa and 18 sepa and 18 sepa and 18 sepa and 18 sepa and 18 sepa and 18 sepa and 18 sepa and 18 sepa and 18 sepa and 18 sepa and 18 sepa and 18 sepa and 18 sepa and 18 sepa and 18 sepa a
(1)	(2) (8)	(4)	(5)	(6)	(7)	(8)	( ⁹ )	(10)	(11)	(12) (13)
•	రూ. ఆ. పై. Жంటల	w, రూ <b>. ఆ. పై.</b>		ఈ. జా.					۵.	రూ.
69 \$ 5 5 5 5 7 8 5 7 .	4 5 4 29 13 4 2 8 1 12 0 1 5 0	8		1 0 2 0 6 0 7 0	మ్మా. డిటో. డిటో.	సజ్జ్, జూన్న. త్రల్వ, శనగ.			•	
నంజ	19 0 0 2 6 6 8 0 6 8 0 11 0 0	12		2 2 4 1 4 2 3 1	ముక్కు రంగ య్య.	వరి, శనగ. డిటా. డిటా.	4	•••	•••	•••
70 బండితారికుర్లె.	4 6 8 9 3 2 10 0 0 4 0 12 0 0	8	•••	7 0 5 0 8 0	మానజారి.	~ æ.	6			•••
<b>భంజ</b>	12 0 0 17 0 0 12 8 8 0 0 9 0 0	0	•••	2 1 2 1 4 1 3 1	డం ఈ పాపయ్య కుంట ఇెc గర్ ఛాయ ఇెర్వు.	స్త్ర జ <u>ా</u> గాం.				
71 దిగ్వపోక్లవారి తల్లె.	8 0 0 12 10 2 10 0 1 4 0 0 10 6	4	·	4 0 5 0 6 0	మార్న.	స్ట్రా, చా ^{ని} హా న్ను ఖల్వం	25		•••	
న <b>ం</b> జ		12	•••	8 0 1 2 2 1	-సాక్ష్మ వారి చేర్పు.	దరి, రాగి, మి రృ, జాన్న.				

1,7 వ [పశ్మ. నె 1 రు రామిరెడ్డిగారివల్లె—శోవము.

			ీర్వ ాకేట్లు, 								-				₩ ₩	か。	38 B	<u>3</u> 50
ైనెంబరు	ు, ౖ గామం చేరు.	<b>B</b> -0	ం - 8 1 లీర్వ	8	ລ	సీర్ణం.		వారం ోరేముగా భుంేటే ఎంత.	యీ రేటు ఎప్పడు నిర్ణ యించినది.	భూమిరె గుణ <b>త</b> రగ	సు	జలాభార ములు.	సాధారణకు గా సాగుచే యు పైర్లు.	ర్మాహకార్లు యొందరు.	షటాచార్లు క్రీమ సా! యుకా కొండరు.	్ కటాలాన్ల కొంద సా ( యు రైతులు బ్రిప్	స్తానుబడ్డికాయ్ బట్టా బాట్ల జిశ్వబడ్డు సాధానితి రోట్లు. ఇ	
	(1)	11	: <b>8</b> :0	0	7	బంణ _{తి}	o <b>.</b>	ં(4) જ. <b>હ</b> . <u>ક</u> .	(5)	(6 -51, -8 -4	) 2 2	(7)	(8)	( ⁹ )	(10)	(11) a.	ি (12) (13) জ	ESTATES
		6 6	<b>9</b> <b>9</b>	0	0	2	4	•••		4	1	ఆంకయ్యాగారి కుంట. ముద్దు వెంకట	^{వరి,} రాగి, మిర్ప, జూ న్న.	•••	•••	• • •	.•	ES LAND
78 ට	0గరమాకులపల్లె	8 4 0 8	8 0 10	0 0 0 0	77	11	4	•••		4 2 1. 7	1 0 0 0	క్స్ నారి.	సజై, జూన్న, ఆ మిజా, ఖల్వ.	40		•••	•••	ACT
	<b>ಕಂ</b> ಚ	1 1 1 7	5 4 10 0	0 0 0 0	0	2	8	•••		5 7 6	0 0 0 1	500 <b> 1</b> 156 -					,	COMMITTEE
<b>*</b> 4 v		6	4	0						4	1	మల్లుగాళికుం ట. కుర్పక∄గాణి కుంట,	ాగ్, వరి, <b>జా</b> న్న.		**1	•••	•••	
	లారువాండ్ల పల్లె.	1	4	0 9	5	9	0	* * *	•••	7 6	0	<b>రూ</b> నవారి.	సజ్ఞ, శనగ, భ	4	•••	•••	•••	Kell
<b>7</b> 7 d	రులకు రామన్న	10	0	0	3	1	4	• •	***	8	2	ఆయ్యవాండ్ల	్వా. వరి, రాగి.	2			•••	adzm
	చల్లె.	9 <b>6</b>	3 12	0 6						3 4	1	శెర్వ.	•			,-		Kallurpalayan

O	. 0	రాబు రెడ్డానార కుర్లే.	3 1	5 0 12	0 0	ZZ	12	8	•••	•••	2 8 6	0 0 0	మానావారి.	సజ్జ, జూన్న, రాగి, ఆర్కి.	10				
			2	8	0						5	0							Kaliarpaiayam]
7			11	0	0	4	7	0			2	2							
Ā			12	0	0						2	1	వెంకటస్టు						pat
PART			16	0	0						8	1	్డరావేర్యు.						ДУЯ
4			6	9	.0	1	8	8		•••	4	1	పెరుమార్లు వంక.	ాగి, మర్ప,	6			- 7	Ē
			17	0	0						2	2	,	₹కరుౣ					
\$	_		20	0	0						1	2		·					No.
8	4	మంఁారఖారిశలై.	1	4	0	12	7	12		•••	7	0	మానాభారి.	సజ్జ్, కొన్న,ఫ	10	•••			<i>LANDHOLDERS</i> '
				14	0						8	0		<b>s</b> .					N Z
_				11	8			-			8	0		4,					)H(
8	5	ತಿದ್ದ ರಿಸ್ತುಯ್ಯ		10	0	52	13	12	• • •		4	0	మానాబారి.	26°.	4				JC
		⊼ారిశల్లె.	3	8	0						2	0							DH
			4	6	0						1	0							P
			0	12	0						6	0							
			1	6	0			_			7	0		•					STATEMENTS-PART
8	6	ಯಸ್ಪಶಿಕಿಕ್ಸ್ ಹಾಕಿ	8	8	0	36	11	0	• • •	••	2	0	<b>₩</b> .	సజ్జ, జాన్న,	4	• • •	••		A 7
		<b>ళ</b> రై.	2	4	0						5	0	<b></b>	గజ్జా, జాన్న, లల్వ, శనగ.					E E
				12	0						6	0		<b>.</b>					A E
			2	8	0						8	0							LN.
			1	0	0						7	0							8
8	7	ఆర్వవాండ్ల పల్లె.		12	0	28	0	6	•••		2	0	మానావారి.	åట್•.	12				ļ.
			2	10	0						4	0							An
			2	0	0						5	0							ET
			.0	14	0						7	0	•						IV
			. 1	8	0						6	0							~
		ಕ್ಷಂಚ	18	0	0	0	6	8			2	2	కరారుణాండ్ల	వరి, <del>రా</del> గి, మ	• •				
			12	4	0						8	1	కుంట.	రృ, చెర్కు.					
			5	0	0						2	1		<b>₽</b> ^ U					
			17	0	0		15		•••	•••	2	1	వీరపాపన్న భా వి.	·		•••	•••	•••	
		మీక్ల్ల <b>వారిపల్లె</b>	2	8	0	8	11	8	•••	•••	2	0	మానాబారి.	సజ్జా, జూన _{త్త} , కుల్వ.	•••			••	251
9	0 1	యాగచింత స్థిపల్లె.	8	8	0	6				• • •	1	0	<b>హనాబారి</b> ,	సజ్ఞ, త్ర్వా, వరి.	6		***	***	
			4	0	0	1	0	12	***	***	2	1	భాక్క్లసం జాని భావి.	z - J'					

1,7 వ (పశ్మ. నె 1 రు రామిరెడ్డిగారివల్లె—శేవము.

	తీ <b>ర</b> ్త ా	రేట్లు,						12 12 12	4 X 型	\$6 56 F	250
<b>ె</b> నం <b>బరు,</b> ౖπామం చేరు.	ಎಕರ್ ಶೆಕ ಕಾಡಿ 1 ಕಿ ಶಿಶ್ವ	హరం రేముగా ఖంటే ఎంత. వి.స్టీర్ణం.	ఎక్పుడు నిర్ణ యించినది.	రూమి యొక్క గుణము తరగ <b>ి</b> .	జిలాధార ములు.	సాథారణళు <del>గా సా</del> గుచే యు <u>పె</u> ర్లు.	ఈమాచార్లు తెలందరు.	్రాజ్యూడ్నార్లు కోండ సా యుశారెందరు.	్) కటాచార్లు కొండా సాగున్ ( యు రతులు బ్యేధం.	సాగుబక్తివార్లు నట్టాడార్లు ఇవ్వబరు సాధానికి చేట్లు. ఇ	
(1)	(2)	(3) (4) గుంటలు. గూ. ఆ. పై.	(5)	(6)	(7)	(8)	$\binom{9}{9}$	(10)	(11)	(12) (13)	<b>L</b> .
	రూ. ఆ. పై. 11 8 0 10 0 0	గుంటలు. రా. ఆ. పై.		ఈ. జి. 8 2 4 2					۵,	రూ.	ESTATE8
	6 8 0			4 1	ఆంకయ్యా <del>గారి</del> కుంట.	వరి, రాగి, మరు, జా	•••		•••		E8
	.6 & 0 .6 & 0	0 2 4	•••	4 1 4 1	ముద్దు వెంకట క్పు భావి.	మిర్ప, జా ^న ్లు					LAND
78 చిగరమాకులపల్లె	8 8 0	77 11 4		2 0 1 0	ຝ .	సజ్ఞ, జాన్న,ఆ మిడ, ఖల్వ.	40	•••	•••	•••	ACT
	0 10 0			7 0		-					COMI
	1 5 0 1 4 0 1 10 0			7 0 6 0						•	ACT COMMITTEE
ಕಂಜ	7 0 0	0 2 8	•••	4 1	మల్లు⁄గాళికుం ట.	ాగి, కరి, <b>కా</b> న్న		•••	•••	•••	E.
	6 4 0			4 1	కుర్పకగి <del>నాణి</del> కుంట.	<i>'</i> a.'					_
74 కలారువాండ్ల పల్లె.	1 0 0 1 4 9	5 9 0	•••	7 0 6 0	<b>రూ</b> నవారి.	స్జ్ఞ, శేకగ, ఖ	4	•••	•••	•••	Kelli
77 యలమరామన్న	10 0 0	<b>3 1 4</b>	***	8 2	ఆయ్యవాండ్ల	్వ. జరి, రాగి.	2		•••	•••	[Kallurpalayam
చల్లె.	6 12 6			3 1 4 1	<b>చెర్పు</b> .						iyam
	6 0 0	1 R 12		4 1	·	ma a .mm	1				-

	83	రామిరెడ్డినారి తర్లె.	4 8 1	8 0 12	0	22	12	8		•••	2 8	0	మానాజార.	సజ్జ, జూన్న, రాగి, ఆశ్చి.	10			***	
Ħ			2	8	Λ						5	ñ							Ħ
Ą			11	0	0	4	7	0			2	2							Kaliarpalayam]
			12	0	0	-	•	•			2	1	వొంకటస్ట్రము						rp.
PART			16	Ŏ	Õ						8	1	్డరాజేర్వు.						lay
H			6	9	0	1	8	8			4	1	తెరుమార్లు <b>వ</b> ంశ.	ాగి, మిర్బ,	6				AIR S
4			17	0	0	_	_	-	•••	• • •	2	2		₹ <b>5</b> 00.	•	•••	***	- 1	L
\$			20	0	0						1	2							
	84	ముంగరవారిపల్లె.	1	4	0	12	7	12			7	0	మానాభారి.	సజ్జ్లి, కొన్న,శు	10	•••			LANDHOLDERS'
			0	14	0						8	0	•	e	-		***	•••	Z.
			1	11	8			•			8	0		•)					HC
	85	ಾದ್ದ ರಿಮ್ನಯ್ಯ	2	10	0	52	18	12			4	0	మానావారి.	డిట్ .	4	•••		• • •	70
		~ <del>~</del> 8ಕੋਡ੍ਰੋ.	3	8	0						2	0							<i>ו</i> מ,
		-	4	в	0						1	0							A A
			0	12	0						6	0							
			1	6	0						7	0		,					STATEMENTS—PART
	86	ಯಸ್ಪಶೆಕ್ಟ್ ಹಾಕಿ	8	8	0	36	11	0		• •	2	0	w.	ఇజ్ఞ, జాన్న,	4		••	•••	'47
		చల్లె.	2	4	0						5	0	<b></b>	इंट्र, इंट्रर.					E!
			1	12	0						6	0		ີ ຄ້					<b>E</b>
			2	8	0						3	0							NS.
			1	0	0						7	0							rs-
	87	ఆర్వవాండ్ల పల్లె.	5	12	0	28	0	6		• • •	2	0	హానావారి.	డిట*.	12				ļ
		•	2	10	0						4	0							AF
			2	0	0						5	0							î.T
			-0	14	0						7	0							IV
			. 1	8	0						6	0							`
		<b>ಸಂ</b> ಜ	18	0	0	0	6	8			2	2	కరారుకాండ్ల	వరి, <del>ారా</del> గి, మ్	* *				
			12	4	0						3	1	కుంట.	ర్ప, చెర్కు.					
			5	0	0						2	1		<b>&amp; V</b>					
			17	0	0	0	15	4	•••	***	2	1	వీరపా <b>ళన్న</b> భా వి.	·			•••	4 5 4	
		మేక్ల జారికల్లె	2	8	0	8	11	8	•••	•••	2	0	మానాబారి.	సజ్జి, జూన్న, తల్వ.	•••			••	251
	90	<b>మాగచింత సి</b> ళ్లా.	8	8	0	6		8	• • •		1	0	<b>హనావారి.</b>	స్మ్మా, ఖ్ర్వా, వరి.	6		***	•••	
			4	0	0	1	0	12	•••	** *	2	1	బాక్క్లసం జాని భావి.	. s 9.					

	_			p _Q Z	<b>ా</b> 	· ——-		1	ఇ1 రు	1, 7 వ _. రామిరెడ్డిగ	-945  44₹.	- ∛ చచ్చు.			₽ *	4 × 4	15 35 36 35 36 36		
ామ సౌంఖరు, చేరు.		<b>6</b> -2	್ ಶ ು 1 ಟು.			బస్త్రీ.	ర్ణం.	కారం ేకేటుగా భం పే ఎంశ.	యా 'రేటు ఎక్బుడు గిర్ణ యించినది.	Kie	ಯುಕ್ಕ_ ಋ, x0.	జలా ఛార ములు	సాధారణము గా సాగుచే యు పైర్లు	serand model.	మట్టాడార్ల కొండ యాతారెందరు.	ණු සියන් . රජන දිසිර රජන දිසිර	The Care Server	కరా.	
(1)	గూ	. (	²) ⊌.	3.		8) Xod	) లా.	(4)	(5)	(6) ક્ય.	) જ⁴.	(7)	(8)	(9)	(10)	(11)	(12)	(18)	
92 axomy 100			6	0	1 5	1 1		• •	•••	1	0	మానావారి							
ಕ್ಲಾ.	8		8	0				•		8	0								
<b>న</b> ంజ	18		0	0	9	1 1	5 4			1	0 2	<b>జెల్లప్ప</b> చెర్వు.	వరి, రాగి, మ	50		•••	• • •		
, ಹರಿದ	1.2		0	0		, 14	, 1	•••	• • •	1	ĩ	" " " " " " " " " " " " " " " " " " "	ర్ప, చెర్కు.	00	•••	•••	•••		
•	7		0	0						3	2		<b>a</b> ,						
	6		0	0						4	1								
	8		0	0	4					4	1	षण्डु के छ्राज्य .							
	14		0	0	(	12	3 0 1 0			<b>3</b> 3	26 22	చి.గా.ఖావి. య.గుం. ఖావి.	ాగ్, వ8, మి ర్ప, శ _శ x, ఆ	•••	•••	• • •	•••		
	14		0	0	_	1(	_			3	2	న.గం. ఖావి.	€°-, &e?.						
	7		0	0	(		3 12	1		4	1.	ഞ്ഞ് ഈ. ഈ	0-, - <b>2</b>						
							_			_	_	۵.							
	18 16		0	0	0		_			2 2	2 2	యం,వా.ఖావి.	9						
9 <b>3 ರಾಮಿ</b> ಕಟ್ಟೆಪಾರಿ			4	0	7	10			***	4	0	య.జా. ఖావి. మాబాబాగి.	డిటా. సజ్జ్, ఖల్వ, ఆ	•••	•	•••	••• ,		
క <b>ై</b> .	3		0	0	•	• •		•••	•••	2	0	- 10 W	gh						
ra Ca	4	ŀ	0	0						1	0		Ū					•	
ಸ೦೫	8		0	0	(	) ;	3 0	•••	••-	3	1		DOX 3	• • •	• • •		• •		
	18	5	0	0	(		12		• • •	3	2		రావి. మరిశేటి బ						
	12 6	5	0	0	C	11	4	•••	•••	2	1 1		ಪ್ರಾಧಿ ಫ್ರಾಪಿ.						
	C	•	4	U						4	•		మాళెట్టి గంగ న్మ ఖావి. మండ్ల చెన్న య్యభావి.						
	18	3	0	0	0	) {	3 8	• • •	1	2	1		మండ్ల చెన్న						
	17		0	0						2	2		య్య్ ఫావి.						
	6		4	0						4	1		-						
•	4 6	•	Λ	Ω	1	\$	1 12												

									J L C.	Cho Cho			
									78 1 రు రామిరెడ్డిగారి	పర్లె శేవము.			Ħ
780 <b>లరు.</b>	(గామం చేరు.			ಯಕ್		తర ∎ల ర్లు, ^	7 का र के र्रा		జలాధారముల శిస్తుతో.	10 సంవత్సర ములలోగా 8 జేనికుగాను (క యము చేశిన ముత్తం.	శట్టాకు యిచ్చే భండే సీటి మున్క పి <u>స్టీర్</u> లం.	<b>ፈ</b> ም.	Kallarpalayam]
(1)	(2)			(8)	)		(4	)	(5)	(6)	(7)	(8)	L
69	<b>పీ</b> రన్న <del>గా</del> రిపల్లె		2			83				***	***	దశఖంధం రయితుల చెర్వులు, కుంటలు, శాభలు.	LANDHOLDERS'
• •	கூ <b>ல்டு 8</b> 000 கூடு								మంచిస్థితిలా నున్నది.	***		&65°•.	ĦΩ
70	υ− ల బండివారిశుల్లె		0	5	8	4	2	0	φ		• • •		2
	<b>రంకు పాప</b> య్యకుంట	•••							డిటా*.		• • •	డిటా.	D.
	చెంx <b>ర్</b> రాయున్ చేర్వు	•••	0	7	0	4	5	9	డిట <b>ే.</b>		•••	å65°-	ER
71	ದಿಸ್ಥವೇಕ ಲವಾರಿಕ್ಟರ									***	•••		οŝ
	పోకలవారి చెర్వు		7	0	12	81	11	0	ā is ···			<b>å</b> €5⁴.	ST
	ఆంకయ్య గారి కుంట	***	0	2		1	2		డిటా.			åsr⁴.	STATEMENTS-
	ముద్దు <b>పొం</b> కటక్ప <b>బావి</b>		0	1	4	0	8	4	డిట~ి.	• • •	•••	åtr⁴.	E
78	చిగరభూకులపల్లె			_						•••	• • •	• •	K E
	మల్లు గానికుంట	• •	0		12		11	4	å&•⁴.			&6°4.	ĽV.
	కుర్వకరాని కుంట	• • •	0	0	12	0	5	9	డిటో.	•••		å6 <b>√</b> .	8
88	చామిరెడ్డినారి పల్లె	***	_	_	^							• · · · •	4-
	వెంకటసము్దం చెర్వు	• • •	1	2		14			<b>å</b> €5⁴.	• • •	• • •	<b>&amp;64</b> **.	-PART
	తెరుమాళ్ల్ల <i>వ</i> ొడ్డు	• • •	1	8		18			డిటా•ి.	• • •	• • •	aus.	T
	ಕಂದಿ ಸಂಸರ್ಕ್ಲ ಹಾರಿ	•••	0	8	4	1	6	9	<b>ఉ</b> ట <b>ే</b> .	• • •	• • •	å₺ <b>⁴.</b>	IV
87	ఆర్వ <del>వా</del> ండ్ల పల్లె	•••					_	_					. 💜
	క లాడవాండ్ల కుంట	• • •	0	4		8			åer.	•••	• • •	ās ·	
	జోరుగుంటవాని కుంట	• • •	0	6		8			åe••.		• • •	åir.	
	వీరపాశ _న ్న <b>చావి</b>	•••	0	15	4	16	8	3	åe⁵•.	• • •		ā <u>e</u>	
90	కురాగచింతన పల్లె	• • •			٨	^		4.0	<b>A</b>	• • •	•••	9144	
	മെ പോട്ടി പുള	• • •		11	0		15		å±5°€.	• • •		äes-	
	ಚಿತ್ರವಾಧಿ ಕಾವಿ	• • •	0	5	12	3	9	9	డిటా-			<b>డిట</b> ే.	263
92	చిరగయ్యాగారి పల్లె	•••		_			_	_	<b>A</b> . 7	• • •	•••	g and	**
	చెల్లక్ళ చెర్వు	• • •	7	8	_	69			డిట <b>్</b> .	• • •	•••	<b>∂</b> 45°€. 8.44€	
	ವಿಕಗಯ್ಯಾಸಾರಿ ಶಾಶಿ	•••	U	12	O	10	9	5	å±9⁴.	***	•••	åtr.	

3 ಪ ಮತ್ತ್ವ. నే 1 రు రామిరెడ్డిగారి పల్లె-- శేశున్ను

								م	I m non no man a se man	4 <i>27 40</i> 0.		
ొనె <b>ం</b> బరు.	్రామ <b>ం పేరు.</b>		<u> </u>	্ ^{ন্}	် လူ့ ဦး ည ည	<u>v</u>	• థార్ • భార్తు.		జలాధారముల శ <u>ిస్తు</u> తో.	10 సంవత్సర ములలోగా రివేరికుగాను ్రయముచేసిన ము <u>1</u> 0.	హాహ్ల్లు యిచ్చి భురేశే నీటి మున్క వి <u>స్త్ర</u> ిస్ట్ల ం.	క్ష. ారాం.
(1)	(2)			(8)			(4)	)	(5)	(6)	(7)	(8)
	య్రగుంట్లవాని కావి		0	1	0	0	7	11	మంచిస్థితిలా నున్నది.		•••	దశ్యంధు రయితుల చెర్వులు, కుంటలు, భాఖలు.
	ಸಲ್ಲ ಪ ರಾಡ್ಡಿ KoK ನ್ನ ಕಾವಿ		0	10	0	8	9	5	డిటా.			డిటో.
	య రంవాని కావి		0	1	. 8	1	11	1	డిట <b>ి.</b>	•••	•••	å65°€.
	మూగిరెడ్డినా <b>న బావి</b>		0	8	12	1	7	8	<b>ఉ</b> టో.	•••	• • •	&& <b>™</b> .
93	రామిశెట్టి కారిపల్లె—											
	పోకల వొంగన్న బాబ		0	10	8	4	11	4	& <b>&amp;</b> *.		•••	డిటో.
	హాల్ <b>శ్రీవా</b> న్ <b>చావి</b>	•••	0	4	12	3	15	10	å65°€.			<b>డిట</b> ో.
	ామాళెట్టి గంగన్న <b>బావి</b>		0	11	4	8	8	5	డిటా•ి.	• • •	• • •	ઢ <b>ట</b> •.
	ಮೆಂಡ್ರ ಪನ್ನಯ್ಯ <b>ಕಾನಿ</b>		0	3	8	3	6	1	å±5°4.	• • •	* * *	åer.
	കുറിന്നു മാ	•••	1	8		10	_		and.	•••	•••	āw ^e .

4 కు మ్రక్నే. నె 1 రు రామిరెడ్డిగారికర్లె—శేషము.

1908 వ సంవత్సరములునుండి కట్టా యిచ్చిన భూములు.

			<del></del>			<u> </u>				$\Box$
ేసెంబరు.	్రామం చేరు.	సంవత్సరములు.	*	′o <b>≅.</b>	ŧ	)oæ.	<b>తో</b> టా		# <del>∪</del> •.	Kall
(1)	(2)	(8)	**************************************	<b>5</b> jyo. (5)	ేటు. (6)	<u>ຄຸ ຄ້ຽ</u> ວ. (7)	· few. (8)	<b>a</b> <u>a</u> go. (9)	(10)	urpalayar
1	రామిరెడ్డిగారివల్లె (మాపు	•••	•••	,	777	•••	• • •	F <b>●</b>	***	P

					•	C.3.				
Ħ	- <b>१</b> ०००थ	్రామం చేరు.	ళ్ళాంతీ.	డి మండు.	వాసూలు.	്ഡജനം,	సయిలు చేయ బడిన సూట్లు.	చాకీలు.	%. <del>0°</del> .	Kallarpalayam]
Q-PART	(1)	(2)	(3).	(4) రూ. ఆ. 3.	( ⁵ ) రూ. ఆ. ెప.	(6)	(7)	(8)	(9)	alsya
	1	రామిరెడ్డి గారిపల్లె ర్జూప్	1837	2,101 7 6	1,186 11 8	రూ. ఆ. పై. 150 5 9	రూ. <b>ఆ. ై.</b> 	రూ. ఆ. 3. 814 6 1	•••	Í
14			1338 1339	2,168 9 1	1,238 13 8	153 6 4	•••	771 5 1	. * *	
ဦး			1340	2,194 3 5	1,397 5 8	150 5 9	•••	646 8 0	•••	LA
			1841	2,472 1 2 1,946 12 5	1,506 9 10 1,601 11 1	137 0 5	40 4 4	828 6 11	• • •	Z.
			1842	1,988 11 11		158 4 6	49 4 4	137 8 6	100	H
			1348	*	1,486 5 8	162 4 1	69 10 8	265 7 11	•••	70
			1344	2,071 6 9 2,036 10 7	1,429 14 8 1,438 5 4	160 0 6 163 5 5	65 2 11	416 5 1	•••	D
			1345	2,242 9 4	_		140	484 15 10	144	R
			1346	1,988 11 11	1,443 11 9 1,491 2 8	150 10 11 159 8 1	***	648 2 8	•••	å
			1040	1,000 11 11	1,401 2 0	159 8 1	•••	888 1 2	***	ST
										AT
										E
					•					LANDHOLDERS' STATEMENTS—PART
										N.
										مع
						ີ ສູ _້ ຜ່າ _ວ ຸ				÷.
				-d		( a( ·				25
					ý		తాటశాగ్రావ్.	ಶಾಕನ್ನಯ ಶೆ		
	<b>3</b>	్గామం చేరు,		గ నంజ.	ఫుంజ.		o w • 6- • •	ఫలసాయంల <del>ో</del>	<b>ప</b> ా.	717
	ම <b>ාහ</b> රා.	C						ಮೇ ಘಾಗಮು.	<b>~~</b>	
			ລ ຄື	ర్లు. రేటు.	ఖ స్ట్రీర్ణం.	ేకటు <u>.</u>	బెస్టీర్ణం. రేట	3		
	(1)	(2)		3) (4)	(5)	/ <b>B</b> \			/10\	
	( )	(*)	۵			(6)	- •	8) (9)	(10)	
	94	కందంబారిపల్లె గామం		•		రూ. ఆ. <u>పె</u> . 82 7 కె	ఎ. రూ.	ఆ.పై.	యిందుకు <del>జూది</del> 88-1-8	
	V <b>T</b>	soaoaroap (************************************	***	• • •	26 .0 4	82 7 8	***	•••		29
							•		ಯಾಸಾಂಹಾರ್ಜ್ಲ ಸ್ಪಾಥಿಕಂ	S.
									சு மூர் பி.	

256

				•	త్రిష్ణ	<b>బ</b> ్టేర్లం	۰.			9 <b>వ ద్రశ</b> ్తు. ఫారెస్టు కీ:	<b>ar</b> <u>Co</u> w	¥.}−	ేట్లు.		wa Av	
Joan R	(గామం పోరు.			sac.S.	<del></del>	<u>ب</u>	F*8æ	.5 ₀	ామేశకు యట్ల కోటు.	శంట వెర్కు లకు యట్ల రేటు.	మడి	ఆకు! 'రేత	కు యుట్ల w.	యిత్ర జాస్తుత్రలకు రేటు.	ఆడవి తీర్వ వాసూలు చేయు వివరము.	<b>শ্ৰ</b> তি
(1)	(2)		•	<b>(8)</b>			(4	)	(5)	<b>(6)</b>		(7	7)	(8)	(9)	(10)
1	ామి రెడ్డి గారికల్లె ౖగూ	ā		ა. 640	సిం. .00			⊼o. .64	•••		č	ნ•. 1	မ. ည. 0 0		co3 1 8	•••
		~ ,,,		<b>U</b> 10	-00				•••	***		•	•	•••	200 2 0	•••
3767-49																
									1	0 జ (కక.						
<b>ച</b> ാമ <b>രം</b> .	్గామం పేరు.					స్వం	ઇ ¥5 ᄉ	-ములు	».	<b>గూ</b> తనమా లే పురాతనమా.	£		యట్లు గ	్రపాదించినది.	<u> ಬ</u> -ರ್.	
			•	ನಂಜ.			a)oz	•	తోట కా్ర్ట్							
$\binom{1}{6}$	(2)		•	(8)		4 2	$\binom{4}{10}$	4	(5)	(6)			+	(7)	(8)	
69 70	పీరన్న గారిపల్లె బండివారిపల్లె	•••	6 0	11	15	15 21	12 2	4 8	•••	)	_	ì				
71	దిగ్వసాకలవారిపల్లె	•••	•	10	2	4	6	8	•••	į						
73	చిగర <b>మాకు</b> లపల్లె	•••	Ō	4	0				•••		!					
74	కఠారు <b>హ</b> ుడ్ల వల్లె	•••					12		•••		i	ļ				
83	ామిరెడ్డి <del>గా</del> రిపల్లె	•••	4	13	3		14	10	•••							•
84	ముంగరవారిపల్లె				_	8		4	•••	<del>ఫూర్వమసుండి</del>	c wo	<b>s</b> sè	్టాలు వల్ల	నాన్ను కెబిస్పూ		
85	ಾದ್ದ ರಿಮ್ನ ಯ್ಯ ಸಾಕಿಕ ಕ್ಷ	•••		•••		29	6	4	•••	త వరకు.		<b>〉</b> •	ာသ ထ ကြောက် ထ	reorgant		
86	యాగ్వహికలవారిశుల్లో	• • •				2	10	8	•••	<u> </u>		}	_0	m a.		
87	ు ఆర్వవాండ్ల పల్లె		4	8	4	10	4	8	•••	ļ						
88	మీ క్లవారిపల్లె "మీ క్లవారిపల్లె		0	7	0				•••			[				
90	ಕ್ಷನ್ ಸಿ ವಿಂಕ್ಗೆ ಕಟ್ಟ್	•••	0	2	0				•••	<u> </u>		ļ				
88	చిరగయ్య గా8 క లై		3	. 9	8	9	11	0	•••							
93	ామి <b>ళెట్టి</b> వారికల్లె	• • •	0	6	4	18	2	12		J		j				
		254	26	12	8	205	15	8								

1, 7 వ (పశ్వ. ఇ 2 రు ఆయ్యా కాండ్ల వర్గెట్లు క

								₹ <b>3</b> 2 60	ಆಯ್ಕ್ ಕಾಂಡ್ಲ ಸಶ್ಲ	(Kros)							H
			bos	gen•									એમ%ઇજિજ્	4-16 Hate	4 4 5 5 5 5 5 5 5 5 5 5 5 5 5 5 5 5 5 5		allerp
ాయ సౌంబరు, ాయం వేరు.	T	ా - ం .1 ^{లీర} ్వ.		80	స్త్రీ ర్హం,	,	జారం ోంటుగా భుం ేబ ఎంత.	యా రేటు ఎక్బుడు విర్ణ యించినది.	భూమియొ క _{్రా} <b>గుణము,</b> తీర్వలు.	జలాభార నులు,	ేసాభారణ యుగా పాగు చేయు సైరు.	కటాడార్లు యెందరు. బ	వట్టూడార్ట్ కిండ సాగ జార్లు యెందరు. కార్లు యెందరు.	కట్టూ జూర్ల కొండ సాన కయువుల బిస్టీర్లం.	4 X 2 2 2 2 2 2 2 2 2 2 2 2 2 2 2 2 2 2	£∵o••	Kalistpalayam] LAN
(1)		(2)			(3)		(4)	(5)	(6)	(7)	(8)	(9)	(10)	(11)	(12)	(18)	ĬŒ
( )	రూ.		₻.	,	సంటల	<b>v.</b>	۵۰.	<b>、</b> /	ఈడు <del>బ</del> ోగం.	` ,	` '	` '	•	`a. ´	ò5≈.	` '	9
2 కాళ్రెడ్డి గ్రెడ్డి శర్లె.	7	8	0		14			•••	1 2 2 1	బుణ్ణాయ్మర _{న్న} కుంట.	చరి	5	•••	••••	•••	•••	LANDHOLDEBS
<b>67</b>	11 18	6 12	0	2	11	12	•••	•••	$\begin{array}{cccccccccccccccccccccccccccccccccccc$	<b>ము</b> ద్ద ప్పకుంట	•••	1	•••	•••	•••	මි <b>ව</b> ණ <b>ට</b> ාන්ඨා	
<b>ခွံ</b> ဝဆ	8	1 5	10	8	14	0		•••	4 0 2 0	చ్చా	<b>ల</b> ్వ	2	***		•••	• • •	ra Te
6 యిన≲ోలజారిప ≅్లో,	20 11 6	5 6 14	4 0 8	7	6	8	•••	403	2 2 2 1 11 1	పావేళ్ చెర్వు.	ాగ్తి వర్కి మి ర్ప	8	***	**	•••	•••	STATEMENTS-
8 ఆయ్యాకాండ్ల పళ్లె.	8 8 2	8 8 2 5	0 6	95	10	8	•••	***	2 0 3 0 5 0	హ్మ	సజ్జ్, తాగ్కి కొ నగ్, త్ర్వా ఆర్కి.						PART IV
	1	6	8						1 0		į						77
	20	0	0	8	11	0		• • •	2 2	ಆ.ಯ ಸ್ಪ ಕಾ	ል ⁸ , ଫክ, ሜ	, 12					
	12	0	4						2 1	ర్వు.	ర్కు కొన్న						
		٨	•	_	•••		* * *		2 1	<b>ာ</b> ဝန် ကြောင်္ကာမှ	<b>వరి,</b> మీర్ప, రా						
	20 11	0 5	0	1 1	0 3	4	• • •	• • •	2 2 2 1	<b>చెర్వు.</b>	A)						
	18	8	4 0	7	Ð	4			$\begin{array}{ccc} 2 & 1 \\ 1 & 2 \end{array}$	ెడ్ల చెత్తు.	ాగి, కరి, అకు						257
12 బెస్ట్ల పెద్దుగాణి తక్లె.	1	4	8	4	5	4		•••	6 0	<b>మ్నా</b>	్ _{స్ట} , శ _న x.	3	***		4.4	• • •	73

·	#V.V. 3-114	• త్వ •	రేటు.	<b>వార<b>్</b>రేటు<del>గా</del></b>	<b>యా ే</b> టు	భూచిు రెము		సాధారణ	<b>в</b> оळ <b>‰</b> .	4-X-4666	ने १८ चैक्क ५०.	కట్టా చార్ల <b>కు</b> ఛాసరి చేట్లు.		258
	కరుస్ సెంబరు, _[ గామం చేరు.	ಯಕರ್ ಶೆಕ ಕಾನಿ 1 ಕೆ ಶಿಶ್ವ.	ఖ స్టేర్ట్ ం.	తారం రెలుగా భుం ేట ఎంశ.	ఎప్పడు సిర్ణ యించిన <b>థి</b> .	క్క_ గుణము, తీర్వలు,	జలాభార ములు,	ముగా సాగు తేయు పైరు,	కటాచార్ల యొందరు.	హూచార్లుకోండ కార్లు దొందరు.	పట్టాబార్ల కొంద సాన రహిచం బెస్టరం.	STANDERS OF STANDERS OF STANDERS OF STANDERS OF STANDERS OF STANDERS OF STANDERS OF STANDERS OF STANDERS OF STANDERS OF STANDERS OF STANDERS OF STANDERS OF STANDERS OF STANDERS OF STANDERS OF STANDERS OF STANDERS OF STANDERS OF STANDERS OF STANDERS OF STANDERS OF STANDERS OF STANDERS OF STANDERS OF STANDERS OF STANDERS OF STANDERS OF STANDERS OF STANDERS OF STANDERS OF STANDERS OF STANDERS OF STANDERS OF STANDERS OF STANDERS OF STANDERS OF STANDERS OF STANDERS OF STANDERS OF STANDERS OF STANDERS OF STANDERS OF STANDERS OF STANDERS OF STANDERS OF STANDERS OF STANDERS OF STANDERS OF STANDERS OF STANDERS OF STANDERS OF STANDERS OF STANDERS OF STANDERS OF STANDERS OF STANDERS OF STANDERS OF STANDERS OF STANDERS OF STANDERS OF STANDERS OF STANDERS OF STANDERS OF STANDERS OF STANDERS OF STANDERS OF STANDERS OF STANDERS OF STANDERS OF STANDERS OF STANDERS OF STANDERS OF STANDERS OF STANDERS OF STANDERS OF STANDERS OF STANDERS OF STANDERS OF STANDERS OF STANDERS OF STANDERS OF STANDERS OF STANDERS OF STANDERS OF STANDERS OF STANDERS OF STANDERS OF STANDERS OF STANDERS OF STANDERS OF STANDERS OF STANDERS OF STANDERS OF STANDERS OF STANDERS OF STANDERS OF STANDERS OF STANDERS OF STANDERS OF STANDERS OF STANDERS OF STANDERS OF STANDERS OF STANDERS OF STANDERS OF STANDERS OF STANDERS OF STANDERS OF STANDERS OF STANDERS OF STANDERS OF STANDERS OF STANDERS OF STANDERS OF STANDERS OF STANDERS OF STANDERS OF STANDERS OF STANDERS OF STANDERS OF STANDERS OF STANDERS OF STANDERS OF STANDERS OF STANDERS OF STANDERS OF STANDERS OF STANDERS OF STANDERS OF STANDERS OF STANDERS OF STANDERS OF STANDERS OF STANDERS OF STANDERS OF STANDERS OF STANDERS OF STANDERS OF STANDERS OF STANDERS OF STANDERS OF STANDERS OF STANDERS OF STANDERS OF STANDERS OF STANDERS OF STANDERS OF STANDERS OF STANDERS OF STANDERS OF STANDERS OF STANDERS OF STANDERS OF STANDERS OF STANDERS OF STANDERS OF STANDERS OF STANDERS OF STANDERS OF STANDERS OF STANDERS OF STANDERS OF STANDERS OF STANDERS OF STANDERS OF STANDERS OF STANDERS OF STANDERS OF STANDERS OF STANDE	భ.రా.	
	(1)	(2)	(8)	(4)	(5)	(8)	(7)	(8)	(9)	(10)	(11)	(12)	(18)	
		ന്. ല. ൂ.	నుంటలు.	రూ.		<b>ఈడు లా</b> గం.		, ,	• •	` ,	ે ఎ.	`ക്	` '	
28	దేభలపల్లె రామి రెడ్డిగారిపల్లె.	8 8 0 1 12 0 2 10 0	10 6 0	•••• ·	•••	2 0 8 0 4 0	మ్మా	సజ్ఞ, శనగ, భ ల్వ, ఆర్క్లి, జోన్మ.	12	•••	***	***		ESTATES
		2 10 0 1 12 0	1 4 12			5 <b>0 6 0</b>			4.0					ES LA
		16 0 0 8 0 0		•••	•••	2 1 8 2 1 2	రాగ్ శెట్టి <b>చె</b> ద్వ	డిటో.	10	•••	***	•••		ND AC
84	<u> </u>	2 0 0 8 2 2 8 8 0	9 11 4	***	•••	5 0 3 • 0 2 0	హ్నా	సజ్జ్ల్, జూన్న, శ నగ, భుల్వ.	6	***	•••	***		T COM
	,	16 0 0 18 8 0 9 1 1 13 1 4	4 5 4		***	8 2 1 1 8 1	తిమ్మ సమ్ము <i>ద</i> ం శేరుభ్ర.	రాగి, మిర్ప, కరి, జొన్నం	10	•••	•••			LAND ACT COMMITTEE
		7 0 0				4 2							•	_
67	నారిపల్లె. -	1 12 0 1 4 0	1 8 4	•••	•••	4 1 6 0 7 0	హ్మ	స్ట్రజ్ఞ క్లాగా.	•••	***	* * *	. • •	·	<b>-</b>
68	⁸ ేమీడసానివారి వల్లె.	8 8 0 1·12 0 2 1 8	7 14 0	•••	• • •	2 0 6 0 5 0	åట⁴	స్జ్ఞ్, రాగ్, ఈ . నగ, ఖల్వ.						[Kallurpalayam
		1 5 6 2 2 0 2 0 0				7 0		ļ	6	•••	•••	•••		uis yaun
		20 4 0	0 12 14	•••	•••	2 2	చిచ్చి నల్లక	వరి]	 					
		6 6 0		•		4 1	ాడ్డి కుంట	uza Minis u		•				

259

72	<b>ಮ</b> ಂಗಲಭಕ್ಷ	11   8   11	6 6 5	8 0 4	. 4	18	8	•••		3 1 2	1 2 1	గొల్ల తీమ్మసి కుంట.	జరి, రాగి, మె రు _{రా} , మి				
Ħ		6	18	4						Æ Æ	1		ရွိ ထား	10			
		17	4	Ō	2	13	8			2	2	ಕ್ಷಾಂಚರ್ಡ್ನ	వైగా. డిటా.	10	•••		1.
Q—PART		6	12		~.			•••	•••	4	1	- (1) (4)	ae. , ]				
<b>A</b>		9	5	4						2	1	ర్వు.	•				
<b>\$ 75</b>	ಯ್ಯಕಂಪಾಂಕ್ಷಕ	4	8	11	34	11	4	• • •		1	Ô	:/	Ym 24 4 202	2			
	€.	1	6	C			•	***		7	0	మానాబారి , , ,	సజ్ఞ, శనగ, జా	Z	* • •	•••	***
욙	en .	1	8	6						3	0		۶.				
76	వెబ్లిగుండ్ల పల్లె ₍ గామం.	5	1	8	6	11	8	• • •	• • •	6	1	కా_శ్రవర్వ	ফা <b>ন, হ্ৰ</b> ৪, স্থ	12	<b></b> .	•••	•••
78	ರ್ ಕುಕ್ಬು ಸ್ ಯನಿ	3	8	0	28	13	10			2	0	నా	రు _{డ్} .	10	-		•
	ಕತ್ತ.	4	8	0			-		•••	1	Õ	మ్మా	సజ్ఞ, శనగ, జూ	**	***	• ***	***
		1	5	0.						7	Ŏ		న్న, ళల్వ.				
		8	0	0						3	0						
		1	14	0						6	0						
78	య్రహకిరెడ్డి <u></u> నా	2	0	0	27	1	0			2	Ō	å65*	డిటా*.				
	86 2.	2	8	0						5	ō			•••	•••	•••	***
		2	0	0						6	0				•		
		1	4	0						7	0						
		2	10	8						4	0						
		10	0	0	17	2	0	***	•••	2	1	్రక్షమ్త చెర్వు.	<b>)</b>				
		16	8	0						2	2	C9 -4 7.					
		15	0	0	•					4	1						
		12	11	0						2	2						
		10	0	0						3	1	(	> <b>হ</b> ৪, ত•৪, কী				
		20	Ð	0						1	2	Í	ర్క్లు జా				
		9	5	4						4	2		న్న, మిర్ప,	20			446
		20	0	Ò.		ş	4	***	•••	1	2	ామక్ప నాయ నికుంట.	యా ఖ <u>ిగ్</u> యా ఖి <u>గ్</u>		,		•••

## 1, 7 x (48) - 7x 500

ాన 2 రు. ఆయ్యాబాండ్ల వర్ల్స్టాన్— శేవము

			bర _వ	ారేటు. ^				(·	<b>9</b>				₩ Jake	<b>19</b>	3. 3. 3. 3.		3
గా <b>మ</b> ె కెంబరు, చేరు.	ष्ठ	రా లే ఇ 1 తీర్వ.			బస్త్రీర్ణ	٥.	వారం రోటుగా భండు ఎంత.	యీ రేటు ఎక్బుడు ఇర్ల యించినది.	భూమి యొక్క గుణము, తీర్వలు.	జలాభార ములు.	సాఖారణ ముగా సాగు చేయు మైరు.	కట్టాడార్లు తెలం <b>వరు.</b>	శక్తూడార్ల కొంద స్థాన్స్ కార్లు యోదర్	పట్టాచార్న్ కేంద <i>ానా</i> గు చేయం రయితుల విస్తేర్ణం.	సౌగుబడిచార్లు, కట్టా బాట్లకు యిక్వబిడు సారాసరి రోట్లు.	a v-	3.
(1)		(2)	<b>3</b> .		жо <i>ф</i> ( <b>ў</b> )	)	(4) 857.	(5)	(6) -স্কাৰ্জ্ঞ প্ৰ <b>*</b> Ko.	(7)	(8)	(9)	(10)	(11) 3.	(12) 35	(18)	ESTATES
	ረም. 14	¥.	<u>.</u>		12				8 2	ಕ್ ಇಯೀಜಕಲ	ু <b>৯</b> ৪, ত-৯, স্ক্রচ্চ্					:	A.T.
	8	Ŏ	0	·	~~	Ū	•••	•••	8 1	ర్పు.	\$ 27, \$	ా బ్	•••			,	25
	11	9	Q						<b>4</b> 1	ພ	20 cm a	5 <u>7</u>		•			
	ė	Q	Q						4 8		ాలు.		•				
80 కాడకుడ్డివారి	1	•	Q	8	0	0	4 = 4		7 0	మాృ	్ సజ్ఞ, శనగ	1	•••				LAND ACT
చల్లె.												_					3
నం≋	19	2	B	1	14	8	•••	•••	3 1	^{చిన్న} తల్లన్న కుంట.	రాగ్తి, జర్కి మీ	2	•••	• •	•••		
0.4	6	B	4	_		•			4 1	ತುಂದಿ.	£7.						ğ
81 Kby Fama	2	0 5	0	5	4	8	•••	•••	5 0 7 0	و	స్ట్రాత్ర్య, రా	6	•••	• • •			COMMITTEE
4页. 82 파서 4 5 파티	1 3	0	0	01	10	10			8 0	å65°	A.	12			- 4 4		7
82 పెద్దమాతుల్ రెడ్డి గారిశల్లె.	ن 1	о Б	0	9.1	1 %	10	. • •		7· 0	(3.62 _{.4}	స్ట్రా <del>లా</del> గి, హా న్న, ఆ ⁸ ్రా,	12		• • •	• •••,		T E
	8	8	0						2 0		, so so so so so so so so so so so so so						Œ
	2	8	0						6 0		8-70						,
	2	8	0						<b>5</b> 0								
	4	2	0						1 0								
89 నల్లకరెడ్డిగారిక	8	8	0	4	1	12		• • •	2 0	å&••	å is 4.		•••		• • •		E
夏.	4	8	Ð						1 0								3
	14	0	0	11	7	13	• • •		3 2	బొచ్చు ప్ రెడ్డి 🕏	<b>ጃ</b> მ, ౡኧ, ቼ	20	•••	***	• • •		F
	12	8	0						2 2	ర్వు పాచ	తృ_, జూ						ğ
	9	8	4						3 1	లు.	శ్మ, మిర్ప.						A
	10	0	0						4 2								
	4	Л	^					·	. <b>E</b> ., <b>1</b>								

ని వడ్రక్కే. నె 2 రు అయ్యా వాండ్లపల్లె గ్రూపు.

ų, Sa		<b>చె</b> ర్వు	ಶೆಕ ೦	න <b>ජ</b> ජ ≊ 	లాభార <u>భ</u>	න <u>.</u>	పేర్లు.			10 సంవత్సరముల	శట్టాకు యిచ్చి	•
1 2 2 2 2 2 2 2 2 2 2 2 2 2 2 2 2 2 2 2	ాామం వేరు.	( ec	XXX CXX	3.	8	స్తు.	'	జలాథారము స్థితి.		లోగా రివేర్కి _[ కయ <b>ముచేసి</b> న <b>మొ<u>త్</u>రం.</b>	యుందే సీటి మునక విస్తీర్ణం.	\$5. <del>1910</del> .
(1)	(2)		(3)		(4	<b>(</b> )		(5)		(6)	(7,)	(8)
•	• • • • • • • • • • • • • • • • • • • •		• ,			₩.	3.	`,		యా. ఆ· <u>పె</u> .	۵.	
2	రార్ కొడ్డి కోడ్డి కేస్తే కేస్తే కేస్తే కేస్తే కేస్తే కేస్తే కేస్తే కేస్తే కేస్తే కేస్తే కేస్తే కేస్తే కేస్తే	e	14	12	6	14	7	కుంచి స్ట్రీతిలో భ్రశ్నది			• • •	
	ఖుడ్మయ్మరన్న కుంట ముద్దక్ప కుంట	}	11	12	86	1	6	ಕೊಶ್ಯೆಯಾಸ್ತರ	• • •	•••		
6	జ్ఞన: <b>కోలభా</b> రిశల్లె ఫా మెళ్ ఇ ర్వు.	7	7 6	8	110	7	11	మంచి స్టితిలో శున్న వి		120 0 0	* * * * **	తేగిపోయినందున గొండి శ్రీట్లి ఇడం శూము శ్రీట్రించడం యీ వగయిగా
8	ౌన్ కెంక్ టాయుని చెర్వు	1	1 0	4	15	12	10	డిటో			•••	మ 🕶 చుత్తు పనులకు. 🔌 .
	ಾಡ್ಡ ಕಾರ್ಯ್ನ	1	1 3	4	14	8	0	డిట <del>ో</del>			•••	·
28	రాగుకొళ్టి చెర్వు	1	i 4	12	18	1	7	డిటా*	•	•••	•••	
84	తిమ్మ సహద్దం చెర్వు	. 4	4 5		44	8	7	డిట <b>ి</b>		,	***	·
68	చిచ్చిలి కల్ల పరెడ్డికుంట	(	0 12		15		5	డిట <del>ో</del>	• •	• • •		
72	గొల్ల లెమ్మడికుంట		1 3		9	11	7	డిటా		•••		
72	వెల్లిగుండ్ల చెర్వు	£	5 11		60	5	5	డిటా*				
76	కాత్చెద్ద్		2 15		17	18	7	264	• • •	•••	***	
79	್ಷಕ್ಷಪ್ಪು ಪರ್ವ	1 8	8	4	161	11	2	డిటా*		***	•••	
	ామప్పనాయునిక్కుట	€	9	4	11	5	2	డిటా*	•••	•••	* * *	
	ఆశాయాసివెర్వ	5	12	8	65	14	9	డిటా			• • •	
80	శాన కుర్తివారికుంట		•••			• • •		ခြီ႔ဘဲ္လာန္ မီ		• • •	•••	
	ಕ್ಕಿ ಕುಲ್ಲಕ್ಕ ಕುಂಟ	1	l 14		11	1	3	మంచి <u>స్తి</u> తిల <b>ే</b> భున్నది			***	
89	బొమ్మత్రెడ్డ్ చెర్వు	ā	5 2	12	52	6	1	డిట <b>్</b>		,,,,,,,,,,,,,,,,,,,,,,,,,,,,,,,,,,,,,,,		

# 4 వ బ్రశ్న.


7 2 రు అయ్యా వాండ్లవల్లె (సూపు. 1908 వ సంవత్సరములలో పట్టాకు యిచ్చిన ఖంజరు భూములు.

	, <del></del>			,		
సంవశ్సరములు	*°°¢	·	\$0 <b>8.</b>		<b>6</b> %	<b>₹</b> .5.
	ోరేటు.	వి స్టీర్ణం.	<b>ా</b> కటు.	వి స్ట్రీర్ణం.	ోరేటు.	<u>ညီ ဦ</u> ဇ္ဇဝ.
(1)	(2) రూ <b>. ఆ. పై.</b>	(§) గుంటలు.	(4) రూ. ఆ. <u>ప</u> ై.	( ⁵ ) గుంటలు.	(6)	(7)
		6. cw	సుహోలకారిపల్లె ౖనావ	O.		
1935	9 9 3	1 0 12	•••	•••	***	•••
		81.	કંડિટ્રે કે ઉજાતી કહે છું જ	మం.		
1936	•••	***	1 5 4	1 0 0	•••	•••

6 వ (వశ్మ. ెన 2 రు అయ్యావాండ్లప**్లె**.

<b>ఫ</b> స్మ.	డి మేం	ండు.		<b>వ</b> ాసు	•లు.		<b>వ</b> ు <b>క</b>	ەس و	ນ•	పైలు చేయబడిన స్ట్రహుట్లు.	•	<b>5-1</b> 00	·•
(1)	(	2)		(3)	)		(4	)		(5)		(6)	
	రూ•	y.	<u>3</u> .	. రూ.	<b>e</b>	. 3.	<b>ಹ∙</b> ∙	હ.	⊉.	<b>ፚኯ. ⊌. ፮.</b>	రూ.	¥.	3.
			•	2.	ಆಯ	್ಯಾಪಾರ	డ్ల కర్మానా!	ב לצי	ామం.				
1337	2,573	6	4	1,424	3	1	297	0	6		852	2	9
1338	2,535	15	3	1,241	15	5	267	4	6	•••	1,026	11	4
1339	2,495	10	11	1,541	9	5	189	6	4	•••	954	1	6
1340	2,777	2	1	1,779	14	9	132	1	0	•••	965	2	4
1341	2,581	6	10	1,809	13	9	154	15	11	62 14 2	553	11	0.
1342	2,424	7	6	1,690	14	6	178	14	7	60 15 4	493	10	1
1343	2,553	10	10	1,767	11	7	189	4	5	65 6 3	531	4	7
1344	2,349	9	5	1,637	2	11	196	0	11	***	516	5	7
1345	2,733	2	8	1,923	15	0	152	0	2	•••	657	8	6-
1346	2,538	11	5	2,111	5	8	184	1	8		243	4	L

## 8 వ (పశ్మ. సె 2 అయ్యావాండ్లపల్లె.



9 వ (వశ్న.

ন 2 రు ఆయ్యావాండ్లపల్లె.

అడవు	ల పి. స్ట్రేస్ట్లం. ^	ఫారెస్టు ఫీజాన	యాక్క రేట్లు. ^		,	
					ez	ప తీర్వలు వాసూలు
<del>రి</del> జరు _ς .	ee ·	<b>ే</b> పతకు	<b>వంట వెరుకులకు</b>	మడిఆకుకు	့လာခံၓ ဆည်းစွာစစ်ာ	ు చేయు వివరము.
oaws.	రిజమ్మ.	డాంట్లు గేటు.	యెట్లు <del>'రేటు</del> ,	<b>ಡಾಜ್ಲು</b> ಕೆಲು.	యాట్లు <del>-</del> రేటు•	
(1)	$(2\tilde{)}$	(3)	(4)	(5)	(6)	(7)
۵.	۵.					
	2 ಆ	ಯ್ಯಾ ವಾಂತ್ಸ್ರ ಕಲ್ಲಿ	్రహాప్ (విస్త్రీక్లం 🗷	<b>5 2,186.84</b> ,	യ കോള് ത്രയം).	,
• • •	740.50	***	_		•••	•••

10 వ (పశ్చ. 3 2 రు అయ్యావాండ్లపల్లె.

					مرق	922-	దులు.	•		
7	ంబరు, ౖనామం పేరు.	_							నూతనమా లేక	ఎట్లు సం <del>పా</del>
		· 7	śo≋.			ವು೦ಜ		తోటశా, 5. ి		
	(1)	(	(2)			(8)		(4)	(5)	( <del>6</del> )
	` '		<u>ွှာ်၏</u>	le		` '		( )	( )	(•)
2	ఆయ్యావాండ్లపల్లెగూఫ్.								(కొమ(కొమ <b>కుం</b> ౫ా.	A. KOKTON ARTO
2	కారెండ్డ్లి క్స్మాపెడ్డివల్లె.	2	11	12	1	5	0	•••	7	മുള്ഞ് 34
6	ಯಿಸುತ್ ಲಕಾಕಿಕ್ಕರ್	13		0	34		12			మన్ను, సౌ <b>4</b>
	దేఖలకర్లై రామిరెడ్డిగా	3	5		1	1	4	•••		రు యాలముఖ
	ి కార్య రాజ్మాలు				_	_	_	•••	l i	వల్లనున్ను.
84	బెస్టకల్లో	2	7	4	9	11	4			
	పెద్ద వెంక్ మెడ్డి శారికల్లె.	0		4			_	•••		
68	ేసిడనాని కారిపల్లె				12		12		Same.	ã55°.
	రాకుప్పనాయువిపల్లె.				19		14	•••	(33.	as .
79	య్ _{ర్} సాప్ రెడ్డిగారిపల్లె.	7	8	8	1		12		1	
80	తామ≲ <u>ు</u> రైవారికల్లె	1		4	22				İ	
	ెన్డ్ల మాముల్ రెడ్డిగారి	-		_		14		• • •		
= -	బ్లా . పల్లె.		• • •		•		J	. • • •		
89	<b>కల్ల ప</b> రెడ్డి <del>గా</del> ిపల్లె	7	12	0	5	14	0		J	
	F						<del></del>	•••	-	
fier	5 ‱ು <u>ತ್ತ</u> ಂಪರೀ	28	13	18	116	12	14	***		
								•••		

1, 7 (జశ్మ.
నె ర్ మెంకటచాసరివల్లె (గూపు

				N CO N	ပန္ ဇာ ဇာ မင္မဆန္တြ	(ഗം.മ.						
ౌగెంబరు, జాామం చేరు.	ರಿಕರ್ ಶೆಕ ಕಾನ 1 ಕೆ ಶಿಕ್ತ.	కిట్లు వి స్టోర్టం.	చారం ేదీటుగా భంేబ ఎం∉.	యా ేరేటు ఎక్పుడు ఖిక్డ యించి _న ోది.	భూమి యొక్క గుణము, <b>క</b> రగతి,	జలాధార <b>ము</b> లు.	సాఞారణము గా సాగుచే యు కైర్లు,	కట్టాడార్లు <b>యిం</b> దరు.	వట్టూడార్ల (కిండ పాగుచే యుజారెందరు.	వటాచాడు క్రింజ సాగుచే యు విస్టేస్తం.	సాగుబడిచార్లు నట్టూచారుకు ఇవ్వబడు సాహానకి రేట్లు. ఇ	U*•
(1)	(2) రూ. ఆ. పై.	( ³ ) గుంటలు.	(4)	(5)	(6) ₩. °.	(7)	(8)	(9)	(10)	(11) గుంటలు.	(12) (1	8)
51 పెంకటబాసరిమ లై. నంజు, కా ణి 1 కి రేటు.	20 6 0 17 1 0 13 0 0 14 0 0 6 6 8 9 10 8	17 12 12	•••	•••	1 2 2 2 3 1 3 9 4 1 4 2	డుక్తి శెర్వు.	వరి, రాగి, మీ ర్ప, జా శ _{స్త్ర} , ఇెరు కు.	14	80	17 12 12	ఆర్థం.	
क्षा कारी है है किंका.	4 5 0 8 7 0 8 9 8 1 12 0	11 1 8	•••	•••	1 2 3	మాన జారి.	సక్ష, శెనిగ, శ్ర ల్వ, ఆర్కౌ.	***	•••	11 1 8		
52 చెరుకువారిశలై. భంజ రాణి 1 కి రేము.	16 0 0 11 0 0 17 0 0 9 0 0	8 6 12	•••	•••	1 <b>2</b> 2 1 2 2 3 1	పెద్ద శెరుకు <del>వా</del> రిసంట-	కరి, రాగి, మి ర్ప, చెరు కు, జాస్త్రం	23	25	8 6 12	<b>⊎</b> go.	
<b>ఫ్రజ కా</b> ణి 1	11 5 0 4 11 0 10 0 0 4 5 4	48 14 8			3 2 4 1 4 2	మాన జారి.	ia Box. m		•••			
<b>€</b> 5€w.	8 8 0	40 14 O	•••	•••	2 8	Sec. 18.	స్ట్రా, <b>శా</b> గ్రా, శ్ర	•••				

[mederalisms
LANDHOLDERS' STATEMENTS-PART IV

8 க்குல்கூக்கு.	19	2	8	0	18	8	•••		1.	2	* <u>v</u> 50%	<b>50.</b>	11	12	0	18	8	<b>a</b> yo.
ಸಂಘಾಡಿ1	8	. 5	4						8	1	కుంట.							
f tw.	5	10	8		_				4	1								
ழுமை சுகி 1	3	8	ù	15	Ć	4		•••	2			సజ్జ్, శెనిగ్, త్ర	•••	• • •		•••		• • •
§ 76w.	0	14	0			• •			4	_		<b>ંજુ</b> , લગ્ _ન .						
14 ಔಸ್ತ್ರಪಡ್ಡ, ನಂ	20	5	6	17	1	14		•••	1	2	పాయల్ చెర్వు.	జగ, రాగ్, మ	29	70	17	1	14	ఆర్థం.
2 Tra 1 A	12	0	0						2	1		ర్ప, కౌరు						
ිර් දියට.	17	1	4						2	2		కు, కొన్న.						
	6	9	4						8	1								
	9	0	0						3	2								
	4	ģ	0	-					4	1								
	10	12	0						4	2								
	1	12	0						35	1								
spon ved l	4	8	0	16	2	0	***		1		• • •	•••		• • •		• • ••		• •
కి రేటు.	8	_	0						2									
	2	_	0						8,									
	1	12	0						4									
56 పొట్టి శివ్దారెడ్డి	26	4	0	6	14	12	•••		1	2	ಕ್ ಶೈತ್ರೌತಂದ	倰•.	15	60	6	14	12	ఆర్థం
<b>क्रेट्र,</b> ह <b>े</b> ह	12	8	0						2	1	ర్వ:							•
d 1 8 600.	17	1,	4						2	2	-							
	8	5	4						8.	1								
	4	5	4						4	1								
ಶೂಜ ಕ್ಚ 1	4	5	0	22	1	4	<b></b>	***	1			సజ్ఞ, కెనిగ, మా	• • •	•••				
8 Ten.	4	6	0					·	8			ಪ್ರತಿ, ಅರೄ,						
	0	14	0						4			శుల్వ, రాగి.						
57 పాశంరెడ్డిపల్లె	9	4	0	8	2	0	***		8	1	పంది పాపి ⁷ డ్డి	వరి, హాసీ, మీ	18	70	8	2	0	₩ģ¢
รอย ซึ่ง ไ	8	4	0						4	t	బాబ, సా	ర్ప, చెరు						•
₹ ారేటు.	20	0	0						1	2	న <b>ాడ్డి కు</b> ం	కు, జాన్న						
	11	в	0						2	1	ಟ,ಆದಿನ ನ	, q.						
	5	5	4						2	2	ల్లన్న కూపి, ముంగర గం							
											గి రాడ్డికుం							
											ట,యల్ల కృ							
											ສາ <b>ຕາ</b>							

(1)—(7) వ ్రక్న — శేషను. ఇ 5 రు వెంకటదాసరికల్లె సూఫు — శేషనుు.

		B	e.		हें हैं कि दि	టదాసరిశర్ల గూరు	— 7 <b>మనుు</b> .			892	40		v2 ±		Š
		Dog 7								4-25	<b>ም</b>		కట్టాబాదుకు చి రాస్ట్రి రేట్లాం		
80 <b>%</b>	బరు, ₍ *ాామ ేవరు.	ఎకారాం <b>లే</b> క కాని 1 కి తీర్వం	వి స్ట్రీస్త్రం.	వారం రేటుగా భంకేప ఎంత.	యీ రేటు ఎక్పడు నిర్ణ యించికది.	భూమి గౌమక్క గుణము, తరగతి.	జలాధార ములు.	సాధారణము గా సాగుచే యు పైర్లు.	వటాడారు యెందరు. బ	కుట్టాడార్ల క్రింద యువాహివరు.	'కటాచార్లు కొంద	0 0 0 0 0 0 0 0 0 0 0 0 0 0 0 0 0 0 0	A Kadary Ka	u p.	itas
	(1)	(2) రూ. ఆ. పై.	(3) నుంటలు.	·(4)	(5)	(6) *. \$^4.	(7)	(8)	( ⁹ )	(10)	(1 1600k	1)	(12)	(18)	STAT
	పుంజు, కాణి 1 \$ౌరీటు.	4 8 0 3 8 0 2 4 0 0 14 0	49 0 0	•••• ·	•••	1 2 3 4	మాన వారీ.	సజ్జ, శెసిగ, ఆ రెడ్డా, రాగి, ఖల్వ, ఆమి ఈ, · కొర్ర సామ.		•••	49	0 0	ఆర్థం.		es land act
58	కంది పాపిలెడ్డి కల్లె కంజు కా .టి 1 కి కేటు.	20 6 0 11 6 0 17 0 0 9 4 0 9 11 0 4 8 0	4 1 0			1 2 2 1 2 2 3 1 3 2 4 1	కంది పాపిరెడ్డి కొ_క్డ కుంట, బుచ్చిరెడ్డి కూ వి, సుమ్మరవా ని కుంట, కం భయ్యకుం ట, శంకర య్య కుంట.	వరి, మీర్ప, రాగి, చేరు కు.	8	20	•	1 0	<b>⊌</b> ద్దం.	,	estates land act committee
<b>6</b> 9	పుంజ, కాడి 1 కి రేటు. రామన్మ గారిపల్లె.	4 8 0 8 8 0 1 18 4 1 9 4 3 8 0	16 2 12			1 2 8 4 1	<b>y</b> ·	స్ట్రా, శెధిగ, రాగి. స్ట్రా, శెధిగ, రా	8 6	20	_	2 12	ఆర్థం.		[Kallurpalayam
	త్రంజు, కాణి 1 శ్రీము.	11 0 0 1 4 0				2 8 4		గి, జూన్న.					-		yann

```
LANDHOLDERS' STATEMENTS-PART IV
```

61	పుంజు, తాణి 1 కి కోటు. మజారంజారికర్లే నంజు, శాణి 1 కి కోటు.	2 1 20 17 10	11 5 4 1 5 4	0 0 0 4 0	15	<b>9</b> ., ~	12
	ť						-
	<b>∌</b> oæ.	<b>4</b> 8	6 8	0	24	0	Ò
					Ì		
62	tanna ma				7	14	0
••		9			-		_
	<b>6</b>	4	9	0			
	ప్రంజ.	4 8 1	4 8 12 0	0 0 0	16	8	4
	61	<ul> <li>お できか。</li> <li>61</li></ul>	までもか。 1 61 私かでもかでお買 20 大の男子番18 17 でもか。 10 10 62 を各のがで ある 17 も買 よのぬ。 9 4	まできか。 1 5 61 私かでのからお買 20 4 大の本, する 1 8 17 1 10 5 10 4 10 5 10 4 10 4 10 5 10 4 10 10 14 10 14 10 14 10 14 10 14 10 14 10 14 10 14 10 14 10 14 10 14 10 14 10 14 10 14 10 14 10 14 10 14 10 14 10 14 10 14 10 14 10 14 10 14 10 14 10 14 10 14 10 14 10 14 10 14 10 14 10 14 10 14 10 14 10 14 10 14 10 14 10 14 10 14 10 14 10 14 10 14 10 14 10 14 10 14 10 14 10 14 10 14 10 14 10 14 10 14 10 14 10 14 10 14 10 14 10 14 10 14 10 14 10 14 10 14 10 14 10 14 10 14 10 14 10 14 10 14 10 14 10 14 10 14 10 14 10 14 10 14 10 14 10 14 10 14 10 14 10 14 10 14 10 14 10 14 10 14 10 14 10 14 10 14 10 14 10 14 10 14 10 14 10 14 10 14 10 14 10 14 10 14 10 14 10 14 10 14 10 14 10 14 10 14 10 14 10 14 10 14 10 14 10 14 10 14 10 14 10 14 10 14 10 14 10 14 10 14 10 14 10 14 10 14 10 14 10 14 10 14 10 14 10 14 10 14 10 14 10 14 10 14 10 14 10 14 10 14 10 14 10 14 10 14 10 14 10 14 10 14 10 14 10 14 10 14 10 14 10 14 10 14 10 14 10 14 10 14 10 14 10 14 10 14 10 14 10 14 10 14 10 14 10 14 10 14 10 14 10 14 10 14 10 14 10 14 10 14 10 14 10 14 10 14 10 14 10 14 10 14 10 14 10 14 10 14 10 14 10 14 10 14 10 14 10 14 10 14 10 14 10 14 10 14 10 14 10 14 10 14 10 14 10 14 10 14 10 14 10 14 10 14 10 14 10 14 10 14 10 14 10 14 10 14 10 14 10 14 10 14 10 14 10 14 10 14 10 14 10 14 10 14 10 14 10 14 10 14 10 14 10 14 10 14 10 14 10 14 10 14 10 14 10 14 10 14 10 14 10 14 10 14 10 14 10 14 10 14 10 14 10 14 10 14 10 14 10 14 10 14 10 14 10 14 10 14 10 14 10 14 10 14 10 14 10 14 10 14 10 14 10 14 10 14 10 14 10 14 10 14 10 14 10 14 10 14 10 14 10 14 10 14 10 14 10 14 10 14 10 14 10 14 10 14 10 14 10 14 10 14 10 14 10 14 10 14 10 14 10 14 10 14 10 14 10 14 10 14 10 14 10 14 10 14 10 14 10 14 10 14 10 14 10 14 10 14 10 14 10 14 10 14 10 14 10 14 10 14 10 14 10 14 10 14 10 14 10 14 10 14 10 14 10 14 10 14 10 14 10 14 10 14 10 14 10 14 10 14 10 14 10 14 10 14 10 14 10 14 10 14 10 14 10 14 10 14 10 14 10 14 10 14 10 14 10 14 10 14 10 14 10 14 10 14 10 14 10 14 10 14 10 14 10 14 10 14 10 14 10 14 10 14 10 14 10 14 10 14 10 14 10 14 10 14 10 14 10 14 10 14 10 14	まできた。 1 5 0 1 5 0 5 4 0 かのま、までは1 8 17 1 0 5 4 10 4 0 10 4 0 10 4 0 10 14 0 14	までい。 1 5 0 15 かの 61 があってのまでもできます。 20 4 0 15 かの 5 4 10 5 4 10 4 0 10 4 0 10 4 0 10 10 10 10 10 10 10 10 10 10 10 10 1	までは、 1 5 0 15 9 かの 15 9 かの 10 5 4 10 4 0 16 8 8 8 0 1 12 0 16 8 8 8 0 1 12 0 16 8 8 8 0 1 12 0 16 8 8 8 0 1 12 0 16 8 8 8 0 1 12 0 16 8 8 8 0 1 12 0 16 8 8 8 0 1 12 0 16 8 8 8 8 0 1 12 0 16 8 8 8 8 0 1 12 0 16 8 8 8 8 0 1 12 0 16 8 8 8 8 0 1 12 0 16 8 8 8 8 0 1 12 0 16 8 8 8 8 0 1 12 0 16 8 8 8 8 0 1 12 0 16 8 8 8 8 0 1 12 0 16 8 8 8 8 0 1 12 0 16 8 8 8 8 0 1 12 0 16 8 8 8 8 0 1 12 0 16 8 8 8 8 0 1 12 0 16 8 8 8 8 0 1 12 0 16 8 8 8 8 0 1 12 0 16 8 8 8 8 0 1 12 0 16 8 8 8 8 0 1 12 0 16 8 8 8 8 0 1 12 0 16 8 8 8 8 0 1 12 0 16 8 8 8 8 0 1 12 0 16 8 8 8 8 0 1 12 0 16 8 8 8 8 0 1 12 0 16 8 8 8 8 0 1 12 0 16 8 8 8 8 0 1 12 0 16 8 8 8 8 0 1 12 0 16 8 8 8 8 0 1 12 0 16 8 8 8 8 0 1 12 0 16 8 8 8 8 0 1 12 0 16 8 8 8 8 0 1 12 0 16 8 8 8 8 0 1 12 0 16 8 8 8 8 0 1 12 0 16 8 8 8 8 0 1 12 0 16 8 8 8 8 0 1 12 0 16 8 8 8 8 0 1 12 0 16 8 8 8 8 0 1 12 0 16 8 8 8 8 0 1 12 0 16 8 8 8 8 0 1 12 0 16 8 8 8 8 0 1 12 0 16 8 8 8 8 0 1 12 0 16 8 8 8 8 0 1 12 0 16 8 8 8 8 0 1 12 0 16 8 8 8 8 0 1 12 0 16 8 8 8 8 0 1 12 0 16 8 8 8 8 0 1 12 0 16 8 8 8 8 0 1 12 0 16 8 8 8 8 0 1 12 0 16 8 8 8 8 0 1 12 0 16 8 8 8 8 0 1 12 0 16 8 8 8 8 0 1 12 0 16 8 8 8 8 0 1 12 0 16 8 8 8 8 0 1 12 0 16 8 8 8 8 0 1 12 0 16 8 8 8 8 0 1 12 0 16 8 8 8 8 0 1 12 0 16 8 8 8 8 0 1 12 0 16 8 8 8 8 0 1 12 0 16 8 8 8 8 0 1 12 0 16 8 8 8 8 0 1 12 0 16 8 8 8 8 0 1 12 0 16 8 8 8 8 0 1 12 0 16 8 8 8 8 0 1 12 0 16 8 8 8 8 0 1 12 0 16 8 8 8 8 0 1 12 0 16 8 8 8 8 0 1 12 0 16 8 8 8 8 0 1 12 0 16 8 8 8 8 0 1 12 0 16 8 8 8 8 0 1 12 0 16 8 8 8 8 0 1 12 0 16 8 8 8 8 0 1 12 0 16 8 8 8 8 0 1 12 0 16 8 8 8 8 0 1 12 0 16 8 8 8 8 0 1 12 0 16 8 8 8 8 0 1 12 0 16 8 8 8 8 0 1 12 0 16 8 8 8 8 0 1 12 0 16 8 8 8 8 0 1 12 0 16 8 8 8 8 0 1 12 0 16 8 8 8 8 0 1 12 0 16 8 8 8 8 0 1 12 0 16 8 8 8 8 0 1 12 0 16 8 8 8 8 0 1 12 0 16 8 8 8 8 0 1 12 0 16 8 8 8 8 0 1 12 0 16 8 8 8 8 0 1 12 0 16 8 8 8 8 0 1 12 0 16 8 8 8 8 0 1 12 0 16 8 8 8 8 0 1 12 0 16 8 8 8 8 0 1 12 0 16 8 8 8 8 0 1 12 0 16 8 8 8 8 0 1 12 0 16 8 8 8 8 0 1 12 0 16 8 8 8 8 0 1 12 0 16 8 8 8 8 0 1 12 0 16 8 8 8 8 0 1 12 0 16 8 8 8 8 0 1 12

60 ముంగర జారితల్లే.

	<b>!</b> 2			సజ్ఞ, శెనిగ, రాగి జూన్న.	3	6	29	4	8
;	3			· 34					
	4		₹ ,		4.2				
	1	2	మేకల క్రిష్ణమ్త	స్ట్రి, వర్కిరాగ్తి,	20	10	5	0	0
:	<b>2</b> ·	2	₹°05, \$500.	మీర్ప, శౌరుకు,			•		
	3	2	గంగ్ రెడ్డి	జరుక.					
-	4	2	కుంట, బేరివా					•	٠.,
			ని కుంట,తు						
			మ్మలకుంట,	•					
			န်ဖို့ထားစ						
			జారి చావి	•					
			కుంట, చిన	•					
			<b>చె</b> రుకు <b>వారి</b>					_	
			కుంట, శల్ల					•	
		· ·		5 U					
	1	0		సజ్ఞ, జూన్మ,	20	30	20	0	0
	2	0		ౌ₹నుx, ౡా					
		D	•	n, weg.					
	4	0		-					
		2	తేన్నాలవారి	వరి, <del>రా</del> గ్, జూ	14	20	6	4	0
	3	1.	కుంట, నుద్ది	న్న , చెరుకు,				. 1	
	4	1	కుంట, రాసంశ	మిర్ప, సజ్ఞ.					
			ట్టికుంట, దిడ్డు						
	_	_	బానికుంట.						
	1	0		సజ్ఞ, జూన్న,	14	15	10	12	0
	2	0		⊽నుగ, శృ					
,	3	0		్వ, ఆరుక్త,					
	4	0		ໜ້ຽງ.					

3 వ (పశ్చ.

నె 5 రు వెంకటదాసరిఖమై గ్రూపు.

			చెర్వు	र्गेह	<u>ယာ</u> ခ်ီ	<b>జ</b> లాధా	రముల	బ.			10 సంవత్సరములు			
Songe.	ౖ నామం పేరు.	ſ	 ecc	కట్టు	<i>-</i> ^	\$ <u>`</u>	స్తు.		జలాభారముల స్థ <mark>ితు</mark> ల	<b>».</b>	లోగా క్రయము చేసిన మొత్తం.	భట్టా యిచ్చి <b>ఖ</b> ం టే సీటి మునక వి <u>సీ</u> క్ణం.	మా <del>రా</del> ం	
(1)	(2)		(	ક) ১.			(4) e.	3.	(5)		(6)	(7)	(8)	
51	వెంకటాహారభల్ల దుర్గి చెర్వు	}	17	12	12				మంచ <u>ి స్థి</u> తిలా ^{శ్} నున్నది	•••	***	•••	జమీ౯ బార్ల వారి చెర్పు.	POLAL.
52	శిర్కు వారిపల్లె పెద్ద శెర్కు వారి <b>కు</b> ంట	}	3	6	12	81	2	ģ	డిటా.		•••	•••	డశఖంధం రయితుల చెర్వు.	MET OF
53	తుక్వాకులవారిశల్లె కరమల వీరమ్మకుంట	}	0	13	8	8	2	5	శిక స్త్రు దశలా నున్న ది	•••	•••		దశేఖండం రయితుల కుంట.	D ACI
54	బెస్తకల్లె ప్యాయలచెక్వ	}	17	1	14	145	14	0	<b>మంచి స్థి</b> తిలా [†] నున్న ది	•••	· • • •		జమిక్ బారీ చౌర్వం.	
56	పొట్టిశిద్దా రెడ్డికల్లె వెంకట రెడ్డి శెర్వు	}	6	3	12	83	2	2	ిడిటో.		•••	***	దశబంధం రయితుల చెర్వు.	7700
57	సానం రెడ్డిపల్లె— చందిమాపిరెడ్డి బావి	***	0	14	0	4	0	5	కేటాం.	·	•••	•••	దశఖంధం రయితం కాళ్లలు కుంట.	
2	ಆದಿನಲ್ಲನ್ನು ಕಾಶಿ	•••	1	5	8	12	5	8	పాడుబడిన బావి	•••		••		7
8	ಕು ೧೫೮೧೦೩ ಕಡ್ಡಿಕುಂಟ	•••	0	12	8	10		7		•••	• • •	• • •		
4	ಯಲ್ಲ ಕ್ಷು ಕುಂಕು	•••	0	14	8	4	2	3	శిక్షాను:లా నున్నది	•••	•••	•••		Trpa
58	చంది పాపిరెడ్డిచల్లె								. <del>1</del>				·	la ya:
1	్ పందికాపిరెడ్డి కొత్తకుంట		.0	8	12	6	8	6	డేటా*.	•••	•••		దశేఖంధం రయితుల బాఖ్లలు కుంట.	5
2	හා යි. තර හැන : : : : : : : : : : : : : : : : : : :		1	2	R	ΔŢ	1 9	11	£94.8		et e		· - <del></del>	

58	్ తంది పాప్రాడ్డికర్లె—— 🔻 :	ú.1600.											
8	కున్నురశాని కుంట		0	11	12	12	7	1	1				
4	ಕಂಬಯ್ಯ%ಂಟ	•••	0	13	0	ຶ 3	11	6	మంచిస్త్రీలో నున వి	•••			
	ಕಂಕರಯ್ಯ ಕುಂಟ	• • •	0	18	0		14						
6 <b>ļ</b>	సువారంవాగి పర్లె												·
1	మేశల్కోష్టమ్మ కాల్వ		6	6	12	41	14	9	మద్య రకంగాల్రన్నది	•••			జమీక్ చాస్లోల్లు
	SOUND TO BOX OX OX OX OX OX OX OX OX OX OX OX OX O		0	7	0	4	0	3		• • •	•••	• • •	
3	బే∂వా౫కు౦ట	•••	į	3	0	8	2	0			• • •	•••	•
	•					-			· G+				జశకుంధం రయితులు కుంటలు.
4	<b>ఈ</b> మ్మలకుంట		1	9	8	8	12	7	డిట <b>ే</b> .				
	చిన చెర్కు జారికుంట		3	0	0	26	12	3	åer⁴.				
	శల్ల <b>స్త్రీక్ల</b> కుంట		0	11	0	7	0	11	డిటా.				<b>జ</b> మికాచార్ల కుంట
	కడియాల <b>బాండ్ల</b> కుంట		0	9	12	2	12	11	శిక స్తుల ⁴ నున్నది				దశోఖంధం రయతుల బాబి, నుంట.
8	కడియాలవారి ఖావి	• • •	0	11	4	5	8	0	Ĝer.				
62	కడియాలవారిపల్లె												
1	<b>తె</b> నా <b>లివా</b> రికుంట		2	0	8	24	6	10	ಕಾಗುನ್ನಡ	• • •		•••	దశోఖంభం రయితుల కుంట.
2	<del>సుద్దికుంట</del>		2	14	8	<b>20</b>			್ಷಕೌಸಿಕ್ ಯುನದಿ		•••		construction of the construction of the construction of the construction of the construction of the construction of the construction of the construction of the construction of the construction of the construction of the construction of the construction of the construction of the construction of the construction of the construction of the construction of the construction of the construction of the construction of the construction of the construction of the construction of the construction of the construction of the construction of the construction of the construction of the construction of the construction of the construction of the construction of the construction of the construction of the construction of the construction of the construction of the construction of the construction of the construction of the construction of the construction of the construction of the construction of the construction of the construction of the construction of the construction of the construction of the construction of the construction of the construction of the construction of the construction of the construction of the construction of the construction of the construction of the construction of the construction of the construction of the construction of the construction of the construction of the construction of the construction of the construction of the construction of the construction of the construction of the construction of the construction of the construction of the construction of the construction of the construction of the construction of the construction of the construction of the construction of the construction of the construction of the construction of the construction of the construction of the construction of the construction of the construction of the construction of the construction of the construction of the construction of the construction of the construction of the construction of the construction of the construction of the construction of the construction of the construction of the construction of the constr
3	చాసం∓ట్టికుంట		0	8	4	4		5	డిటా.		•••		సరాగ్రారు జమిక్ చార్ల రియితుల కుంటి.
	దిడ్డు <b>వా</b> డ్ కుంట	•••	2	6	12	14	2	.7	&e5°€.				దశేబంధం రయితుల <b>కుంట</b> .
								•					

4 వ ద్రశేష.

## నె 5 రు వెంకటదాసరపల్లో (కూపు.

1908 వ సంవశ్సరమనుండి ఇట్టాకు యిచ్చిక బంజం భాములు.

	ċ					,					<u></u>				
ైనామ నెంబరు, చేరు.	ร่อมสังชา.	r		<b>4</b>	)oz.					7	ío <b>s.</b>	_		<b>లో</b> టా	a. ^{p_} 2.
	ડ્રેટ		ćw.			<u>వి స్ట్రీక్ష</u>	٥,	ب ر	ර්කා.	,	•	<u>စ်</u> စ္တဝ	•	ారేటు.	စ စုံဗွဲ့ဝ.
(1)	(2)		(3)			(4)			(5)			(6)		(7)	(8)
		రూ.	⊌.	፮.	X	රුදා	<b>).</b>	ატ∙.	⊌.	₹.	*	ဝင်းစာ	•		
51 వెంకటబాసరి భల్లె.	• • •		•••			•••	•	1	14	6	0	6	0		
52 చెర్కువారిక 72.	•••	5	1	2	5	14	8	*	•••			•••			
53 <b>శుభా</b> కులదారి భల్లె.	•••	11	15	0	13	10	4		•••			•••			
54 బ <u>ెస</u> ్టరల్ల.	•••	0	10	6	0	6	0	7	8	6	2	6	0		
56 పొట్టి శిజ్జా ాడ్డిపల్లె.	• • •	4	6	0	1	0	0		•••						

6 వ (వశ్మ. నె 5 రు వొంకట చాసరివ్లై (గూపు.

ెనెంబరు, ₍ గామ ోవరు.	ఫసరీ.	డిమాండ <u>ం</u> .		వాసూలు.	-	ముజ <i>ా</i>	•	25 Hange		<del>v-</del> 1.	
(1)	(2)	(3)		(4)		(5)		(6)	(	7)	
		రూ <b>ఆ.</b>	3.	రూ, ఆ.	3.	്നം ఆ.	<u> 3</u>		రూ.	⊌.	<u>.</u>
5 వెంకటాహ	1337	2,016 3	3	1,371 13	2	180 9	3		463	12	10
రిపల్లె స్టా	1338	2,102 13	10	1,388 11	4	180 9	3	•••	533	9	8
<b>ॐ.</b>	1339	2,097 8	7	1,448 0	2	192 8	2		462	: 0	8
	1340	2,260 8	9	1,542 9	6	149 11	0	•••	568	4	8
	1341	2,040 0	1	1,377 10	5	190 5	11	***	471	15	9
	1342	2,022 10	5	1,538 2	1	192 6	9	•••	292	1	7
	1343	2,095 14	4	1,546 4	5	181 1	1	•••	368	8	10
	1344	2,062 1	10	1,477 5	2	195 10	2	•••	889	2	6
	1345	2,226 2	6	1,627 14	9	169 14	1		428	5	8
	1346	2,107 2	8	1,531 0	3	200 6	4	* * *	875	12	1

8 వ పశ్న.

నె 5 రు వెంకటదాసరికల్లె బ్రూపు.

ė						7	ీట్లు. 					사 점 주 <b>분</b>
N See See	ఇనాం ₍ నామంయొక్క చేరు.	*	)oz.				ನಂ <b>ಜ.</b>			తోటా	~ _b _5.	- π . ž
<b>8</b> 85 75		వి స్టేర్లల.	ර්භා.		ر ع د	ర్ణం.		<b>S</b> e.	».	စာ ခိုဗ္တဝ-	đư.	TO THE STATE OF THE STATE OF THE STATE OF THE STATE OF THE STATE OF THE STATE OF THE STATE OF THE STATE OF THE STATE OF THE STATE OF THE STATE OF THE STATE OF THE STATE OF THE STATE OF THE STATE OF THE STATE OF THE STATE OF THE STATE OF THE STATE OF THE STATE OF THE STATE OF THE STATE OF THE STATE OF THE STATE OF THE STATE OF THE STATE OF THE STATE OF THE STATE OF THE STATE OF THE STATE OF THE STATE OF THE STATE OF THE STATE OF THE STATE OF THE STATE OF THE STATE OF THE STATE OF THE STATE OF THE STATE OF THE STATE OF THE STATE OF THE STATE OF THE STATE OF THE STATE OF THE STATE OF THE STATE OF THE STATE OF THE STATE OF THE STATE OF THE STATE OF THE STATE OF THE STATE OF THE STATE OF THE STATE OF THE STATE OF THE STATE OF THE STATE OF THE STATE OF THE STATE OF THE STATE OF THE STATE OF THE STATE OF THE STATE OF THE STATE OF THE STATE OF THE STATE OF THE STATE OF THE STATE OF THE STATE OF THE STATE OF THE STATE OF THE STATE OF THE STATE OF THE STATE OF THE STATE OF THE STATE OF THE STATE OF THE STATE OF THE STATE OF THE STATE OF THE STATE OF THE STATE OF THE STATE OF THE STATE OF THE STATE OF THE STATE OF THE STATE OF THE STATE OF THE STATE OF THE STATE OF THE STATE OF THE STATE OF THE STATE OF THE STATE OF THE STATE OF THE STATE OF THE STATE OF THE STATE OF THE STATE OF THE STATE OF THE STATE OF THE STATE OF THE STATE OF THE STATE OF THE STATE OF THE STATE OF THE STATE OF THE STATE OF THE STATE OF THE STATE OF THE STATE OF THE STATE OF THE STATE OF THE STATE OF THE STATE OF THE STATE OF THE STATE OF THE STATE OF THE STATE OF THE STATE OF THE STATE OF THE STATE OF THE STATE OF THE STATE OF THE STATE OF THE STATE OF THE STATE OF THE STATE OF THE STATE OF THE STATE OF THE STATE OF THE STATE OF THE STATE OF THE STATE OF THE STATE OF THE STATE OF THE STATE OF THE STATE OF THE STATE OF THE STATE OF THE STATE OF THE STATE OF THE STATE OF THE STATE OF THE STATE OF THE STATE OF THE STATE OF THE STATE OF THE STATE OF THE STATE OF THE STATE OF THE STATE OF THE STATE OF THE STATE OF THE STATE OF THE STATE OF THE STATE OF TH
(1)	(2)	(8)	(4)•			5)		(6	)	(7)	(8)	(9)
					Xoob	න.	రూ.	¥.	à.			
54	<u> ឱ្យស្ន</u> • • • • • • • • • • • • • • • • • • •	•••		2	15	8	49	8	3		•••	•••
56	పాట్టి శిద్దా రెడ్డిపల్లె	***	•••	1	7	12	18	3	Z	•••	81 61 Mil.	4 6-4

ಷ.ರ್...... ಶಿಶ್ವಮ್ನ ಸಾರಿಕಲ್ಲಿ ಯನ್ ಮರಿಕೆ ಕ್ಷ್ಮಾಪಿ ವೆರಿಯಾನ್ಸ್ನದಿ. ಕಾಪಿ ಕಟ್ಟಿ ಸಾರಿಕಲ್ಲಿ ಯಾದ್ ಮರಿಕೆ ಪ್ರತಿಯನ್ನುದಿ.

9 \$ ( `4 32.

**73 5 రు వె**ంక్ట్ టడాసరిపల్లె _ఓనూపు.

-ve Book Ti	مڤ⊌ 	<u>a ng</u> o.	ఫారెస్ట యొక్క	మ ఫీజు _ "రేట్లు.	<b>.</b>	धर्म इस्ति	ఆడివి తీర్వలు వాసూ
ౖాయం సెంబరు, పేరు.	రిజర్వు.	ఆ౯ ీ రిజర్ము.	మేతకు	పెంట చెరుకు.	% %		లు చేయ <b>ం భ</b> ష్థ <b>ి.</b>
(1)	(2)	(3)	(4)	(5)	(6) రూ ఆ.	<b>2.</b> ( ⁷ )	(8)
5 నెంకటుబాసరిపల్లె గూపు. ముత్తం యేరియా—	_2,768	195-38 69.	•••	• • •	i 0	0	nož 1 š.

10 వ (పశ్మ.

7 5 రు వెంకటబాసిరిశల్లె గూళు.

				<del>ह्रे</del> -०इ	φS	r- <b>K</b> oo	ఌ.		<u> </u>	
్రామ నెంఖరు, చేరు.	_	ఫుంక	·		<b>_</b>	^ ಕಂಜ	•	<b>ఒ</b> ్ల.	నూతనమా లేక పురాతనమా.	యొట్లు సంపాదించి నారు
(1)		(2)	)			(5)		(4)	(5)	(6)
51 సెంకటణాసరిపర్లె.	23		12	. 17		` '	13		ఫు రాల్ నమునుండి	ව දුරුණාවර්ෂාදු
52 చెర్కు కారిపల్లె.				0	) 1	l 5	8	• • • •	యిదివరకు.	యేలకు అరీత్యా.
58 తుకాక్షువారికల్లె.	0	2	0	-		• • •				•
54 ฮิฐสฐ				2	;	3	4	• • •		
56 නිස් දෙකු වල් රමු.	46	0	0	4		1	ð	•••		•
57 సానంరెస్టిపల్లె.	12	9	0	4	1	5	0	•••		
58 పందిపాపిరెడ్డిపల్లె.				1	. 1	I	4			
59 రామన్న గారిపల్లె.	85	4	12					•••		
60 ముంగరవాగికల్లే.	10	8	0					•••		
61 సుహాగంవారిపల్లె.	28	6	0	2	1	10	4	• •		
62 కడియాంజారిక	14	14	,12			• • •		•••		
줯.				* • **						
II Q-PAR	r 1 <b>v</b> -	<b>–69</b>		•				•		

1, 7 (হার্যু. ক 6 ত শে ত্রিট্রনণগ্রু.

	తీర్వ రేట్లు.	·	o a o (aun où go			7. Kilote 180. 180. 180. 180. 180. 180.
ౖπామం ⊼ె.బరు, చేరు.	ఎక రా లేక శాణి 1 కి బిస్టీర్ణం. తీర్వ.	తారం రేకుంగా భంకే ఎంత. యుంచినది.	భూమియు జలాధార కృ గుణము . ములు. తీర్వలు~	సాధారణ జే ముగా సాగు 8 చేయు <u>పె</u> ర్లు. బ్ల కే	Sox and sox of the series of the series of the series of the series of the series of the series of the series of the series of the series of the series of the series of the series of the series of the series of the series of the series of the series of the series of the series of the series of the series of the series of the series of the series of the series of the series of the series of the series of the series of the series of the series of the series of the series of the series of the series of the series of the series of the series of the series of the series of the series of the series of the series of the series of the series of the series of the series of the series of the series of the series of the series of the series of the series of the series of the series of the series of the series of the series of the series of the series of the series of the series of the series of the series of the series of the series of the series of the series of the series of the series of the series of the series of the series of the series of the series of the series of the series of the series of the series of the series of the series of the series of the series of the series of the series of the series of the series of the series of the series of the series of the series of the series of the series of the series of the series of the series of the series of the series of the series of the series of the series of the series of the series of the series of the series of the series of the series of the series of the series of the series of the series of the series of the series of the series of the series of the series of the series of the series of the series of the series of the series of the series of the series of the series of the series of the series of the series of the series of the series of the series of the series of the series of the series of the series of the series of the series of the series of the series of the series of the series of the series of the series of the series of the series of the series of t	స్ట్రాబార్లకోంద సాగుచేయు రయితుల బెస్టరం. సాగుబడిబార్లు జీట్రాబార్లు ఇద్వబడిన సారాగరి రేట్లు. ఇ
(1)	(2) (3) రూ. ఆ. <u>ప</u> ై. ఎ.	(4) (5)	(6) (7) ఈడు. కోగం.	(8) (9)	(10)	(11) (12) (18) 2. &.
42 కొప్పరైవారిపల్లె, ఫుంజ.	4 3 0 33 11 4 3 8 0 2 0 0 1 8 0		1 0 ਖ਼ਾਲਾਗਾਰ 2 0 3: 0 4 0	సజ్జ, రాగి, జూ 11 న్ను లల్వ, ఆర్క్ల.	l	
నంజ.	17 0 0 1 8 12 9 0 0 4 8 0	•••	1 2 కొక్కర్తి కారి 8 1 కుంట. 4 1	వరి, రా <b>గి</b> .		
44 ఆఖలపెద్ది రెడ్డి పల్లె—అంజ.	4 0 0 8 6 12 8 8 0 0 14 0	***	1 0 మానాజారి 3 0 4 0	స్ట్ర్, శ _న గ, శ్ర కి ్వా.		•••
<b>≴○88.</b>	20 5 8 7 14 4 8 14 0 4 8 0 6 0 0 8 0 0		1 2 కడియాల పెల 2 1 గన్న చెర్వు. 4 1 4 2 8 1	<b>ద</b> రి, ా <b>ాగి, చె</b> రుకు, మి ర్ప.		
45 గాక్కువారి కర్లె— ఫ్రజ.	5 U 0 23 15 4 3 8 0 2 8 0 2 0 0	•••	1 0 మానాజారి 2 0 8 0 4 0	సజ్ఞ, శనగ, వు. ? ల్వ, ఆశిక.	•••	***
roa.	16 0 0 1 4 12		1 2 วันสหากุราช	నరి, రాగ్త్రి జా	Marine Control	

larpalayam]
LANDHOLDERS' STATEMENTS-PART IN

	16	ò	Ò						<b>*8</b>	2		•	• • •				
	4	0	0						. 4	1						,	
46 భల్లాజారిశర్లె	4	6	0	14	6	0			1	0	చూర్న	<b>25</b> '	3	• • •	• • •	• •	
ప్రంజ.	8	8	0						, 2	0		్ర్మ, ఆరిక.					
	2	8	0						3	0							
47 కొన్నమ్మ గారికర్లె—	. 4	0	0	27	8	8		* * *	1	0	డిల <b>ా</b>	సజ్ఞ, రాగ్తి, వర్కి		•••	•••	•••	
పుంజ,	4	0	0						2	0.	•	్జాన్న, మ					
•	1	12	0						8	0		రృ•					
	1	4	0					•	4	0		<b></b>					
, భంజ•	20	0	0	4	5	8		•••	1	2	శెన్న మ్ర <mark>ా</mark> నారి	వరి, ాాగి, చె	11		•••		
F V	12	0	0						2	1	švos.	రు <b>కు, ఆకు.</b>					
	10	0	0						3	1							
	4	8	0						4	1							
48 e4x_0./3	3	8	0	2	7	4.	•••	•••	1	0	మానావరి	ಸಕ್ಷ, ಕನಗ	1		•		
48 రోళ్ల _{మారిక} ల్లె,— బ్రంజం	1	5	0	-	•	•.	•••	•••	2	0	· .	` <b>8</b> ′ `					
Ø0#•	1	12	0						4	0							
40 KK — *** ***	Ā	0	Ŏ	17	9	4		• • •	1	0	మానా 👵	డ్డ్ల్ కాగి, త్ర	4				
49 కట్వారాజు <del>గొ</del> న	8	8	0		•	•	•••	•••	2	0		్ల్స్ ఆర్క్స్					
ళల్లె—_ పుంజ.	1	12	0						8	0		จัญ่X.					
<b>4</b> 000.	1	4	Ō						4	0							
ಕ್ಷಂಜ.	8	8	0	0	10	8		* * *	4	1	కుర్వాచౌ స	אים, אים.					
₽ ¢w.	•	Ŭ		J	•	_	•••	• • • • • • • • • • • • • • • • • • • •			న కుంట.	·					
# 0		•	٨	10	4 6	۵			1	Ó	మానాబారి.	స్జ్ఞ, శేన×, త	14	#. + 4 *	***		
50 తోటవారిపర్లె—	7	0	0	7.0	15	0	•••	***	2	0	<b>20-6-20 01</b>		-		•••		,
పుంజ.	8	8 8	0						8	0		<b>.</b> 2.					
	2		-						4	0.							
4	12	14	0	6	7	8			1	1	ಯಾ ಶಾಲವಂ ಕ.	58. £48. 3					
నంజ.	17	0	0	U	′	0			2	2	om - 6 cm - 3.	ర్కు రాగి.					
	1,	0	0						2	ĩ	i						
EE abov. nove	0 4			6	8	0			1	0	చూనాబారి.	ಸ್ಣ್ಯ ಆರ್ಡ್ರಿ, ₹	4				
65 ముకలవారికుల్లె——	8	6 8	0	0	9	V	•••	• • •	2	0	<b>W</b> 40 <b>B</b> 00	r _e , σ-μ-, τ ≰Χ.					
ఫుంజ∙.			0						*	Ô		£					•
	2 1	10 12	0					,	. 4	.0							
	*	1.4	V					·		<b>V</b> .				•			

• •	1, 7 ట్ర్మ్ — శేవము. ఇ. 6 గు. జరిడ్ డేగారిక రె శేవము.
:	78 6 రు <b>లో డె_{ట్}డా</b> నారివ ర్లై—. శేషము.

·	: .·		ಶಿಶ್ವ			1				∨ <b></b>	om many			4-Notes	<b>1</b> 9	7.68 3.		_
్రామ సెంబర్సు వేరు,	Ţ	.ge⊅ .b 1 ₹.a.	Ē		စ စိုင္ကို	o, ´	వారం ైేక్టుగా భ్రాలు యెంత,	ఈ ేటు యొప్పడు నిర్ణ యించినది.	ر ساھ	మిత్తుు గుణము ర్వాణ.	జిలాభార ముకు:	పాశాధణ మునా జాగు చేయు పైర్లు.	కటాడార్లు యొందరు.	కట్టూడార్లు(కీంద సాగ్ కారెందరు.	వర్ణూ బాద్య క్రింక ాహిగు చేయు రయితుల బిస్టీణం.	స్తానులు మంద్రాలు ఇవ్వబడిన స్టాన్లు క	j. Na	
(1)		(2)	١	•	(8)	<b>)</b>	(4)	(5)	1	(6)	(7)	(8)	( <del>9</del> )	(10)	(11)	(12)	(18)	estates
<b>\</b>	ర్థూ		/ • <b>3</b> •		<b>3.</b>		t‱,		-ఈడు.			• •	` `	•. •	`a.´	യ∙.		(Ŧ)
55 మేకలవారిపల్లె	•		0	•	1 4	<b>.</b> 0		•••	2	2	వెంక టేశ్వరుణి	చరి, రాగి, మీ	4		***		•••	
. కోషము <b>క</b> ంజ.		0	0						8.	1	<b>చెర్వు</b> .	ర్మశారుడ్డా.						LAND
•	4	9	6						4	1		•						N D
රීම් ස්ථූරවූ හුංස.	. 1	12	. 0	17	T 4	• •	<b>;;</b> ,	***	3	0	భూనాబారి	रुक्षे' व्दर' क्	i					
<b>(a)</b>		14	0						4	0		(ق رس ^ج	i					act committee
₹.		_									**************************************	S.	i					Ö
ో. సంజ		0	_	(	0 12	<i>i</i> 8			4	1	<b>బ</b> ిత్త సావిక్రుంటు	# <b>Q</b> 144	i					N.C
	11				~				4	2	664. Maria 3							X.
	16		•	;	9 10	0	•••	474	2 3	2	తోళ్ల పెంట చె	వరి, తాగి, మీ రృశ్తింది	i					TT
	9	_	_						6 4	1	æ <b>5</b> .	రృ, కెలం కాయం	ı					E E
	9	0	U			•			*			కాన్న.	i			,		<b>म्य</b>
	20	. 0	0	11	0 10	0 0	<u></u>		1	2	చిన్న కొద్ది రెడ్డి	24.	i					•
	& V	Y	v	4.1	, 10	v	,	•••	•	~	్డు చెద్ద చెర్లు							
	18	. 0	0						2	2	చెర్వు. *ట*•.	āes.	ı					E
	8					•			3	1		ŀ						E
	6	-	. =						4	1		İ						. <u>11</u>
	7			•	1 2	8 8		***	1	1	క రమలవాఖకుం	ā15°0.						Ē
					•		• • •				<b>t</b> o.	Ĭ						*
	20	10	8						1	2		. 1						₩.
	. 8	8							4	₹1		<b>y</b>	28		***	100	• • •	

		20	Ð	0	4	3	7			2	1	చెలకుంట చేర్చు.	Ger.	ı			
		16	0	0						2	2	, a		ĺ			
		10	0	0						8	3			l			
ద		4	0	0						4	1						
<b>H</b>		-		_	0 ^	Λ	4.0			Ā	•	51		İ			
1		4	10	4	80		12		•••	4		చిట్టా రెడ్డి శేర్పు.	<b>వ</b> ి, మిర్ప	i			
∳ 65	<b>ల్</b> రెడ్డిగా3పల్లె.	4	0	0	38	5	0	***	***	1	0	మానాబారీ.	స్ట్రజ్జ్, ఖ్య్య				
HI	ఫుంజ	3	8	0						2	0	<u>ٿي</u> .	<b>డీటా⁶</b>	!			
7		1	0	0						8	0	డిటో.	å 65°6				
Ī		1	4	0						4	0	డిటా*.	åe5*	27		- /88	1.
70	<b>ಸ</b> ಂ#	20	0	0	7	10	8		•••	1	2	ಆಯ್ಸ್ಟ್	కరి, రాగి, జో				
	•	18		0						2	2	ల జెర్వు.	న్న, స _{జి} .	į			
										2	1	٠. ٣	.g., .s.	ĺ			
		8	U	0							1			ĺ			
		7	0	0						4	1			i			
		12	0	0		1				4	2		,		,	•	
66	<b>3 గువ్వ</b> లవారికల్లె.	4	0	0.	11	18	8	• • •	•••	1	0	మాథావారి.	だ <b>準</b> , 考まな	1	• • •	• • •	
	သ ဆိုဝခ	1	5	0						4	0						

రీ వ ర్లక్ష్ గా రీ రు బారెడ్డిగారిపల్లె.

k east	(4)	<b>(5</b> )	్రక యముచేసిన మొత్తం.	వి స్ట్రీక్ట్లం.		
	(4)	(5)				
(2) (8)		` /	(6)	(7)	(8)	
	రా. ఆ. ై.		రూ. ఆ. ై.	<b>.</b> .		
42 కొప్పరైవారిపల్లె 1 8 కొప్పరైవారికుంట	12 7 1 6	మంచిస్థితిల <b>ి యు</b> న్నది.	•••	•••	 దశబంధం రైతుంకుంట.	ES
44 ఆఖల పెద్ది రెడ్డి పల్లె 7 14 కడియాల వెంగన్న శెర్వు	4 78 15 5	Ĝér*.	•••	***	<b>ಷಕ್</b> ಖಂథం ဥာಕುలచౌర్యు.	ESTATES
45 కొక్కువారిపల్లె 1 4 మేడసానివారికుంట	12 15 10 4	āట⁴.	•••	•••	దశ్ఖంధం రైతులకుంట.	
⁴⁷ చెన్నమ్మ గారికల్లె 4 5 చెన్నమ్మ గారికుంట	8 53 7 2	å₩⁴.		•••	å&∽.	LAND /
49 కర్పరాజాగానికర్లె 0 10 కుర్పరాజాగానికుంట	8 2 12 9	డిట•ి.	• • •	•••	āer•.	ACT (
	12 40 14 2	å⊌⁴.	. • •	•••	స <del>ార్కా</del> రు జమీ <del>ంచా</del> ర్లది.	COMMITTEE
55 మేకలవారితల్ల 1 4 వెంక టేశ్వరుఖశాద్వ	0 9 15 8	å&**.	•••	•••	**. దశఖంధం రైతుల చౌర్యు.	ITTI
68 వడ్డే కల్లె 0 12 భావసానికుంట	8 7 3 1	డిటో.	•••	***	దశేఖంధం రైతులకుంట.	<b>E</b>
తోళ్ల పెంట చెర్వు 9 10	0 115 5 10	డిటా.		•••	దశేఖంధం గైతుల శర్వ	
ವಿಸ್ತ್ರ ಕಾದ್ದಿ ಕಕ್ಷಿಕೆ ಕಟ್ಟ್	0 119 8 6	డిటా.		***	&e5**.	
కరమలవానికుంట 0 14	4 12 10 3	డిట <b>ే</b> .	• • •		డశ్ఖంధం రైతులకుంట.	Ħ
నేలగుంట చక్కు 3 5	7 28 5 3	డిటా.	• • •	• • •	భశబంధం రైతులచెర్వు.	
చిట్టారెడ్డి వెర్పు 30 క	12 140 11 10	åes•.	685 0 0	•••	సార్కారు జమీంచార్లుకారి చెర్వు యీ చెర్వు తెగిపోయినందున శట్టించుటకు తయికనికి గాను.	Kallurpalayaı

4 వ_్పశ్న ఇ 6 రు జా⁶్డెడ్డిగారిశలై.

å			1	నె 6 రు జి స్థామం జి 808.	ో (డెడ్డెగారికలై. రాము మొదలు కట్ట	ှာလယည္မန စား	జరు భూములు.		
-goage	<b>14</b> 8	) Server	ಕಂಜ	•	<b>3</b> 00	~ e.	తోట	<del>შ</del> ე_ა.	1
(1)	(5) (3) (5) (4) (5)	Sister Street	75sm. (4) or. e. 3.	వి. స్ట్రీక్లం. (5) ఎ.	ేటు. (6) రూ. ఆ. ైకె.	వి స్ట్రీక్తం. (?) రూ. ఆ. పై.	ేటు. (8) హ. ఆ. పై.	విస్టేర్లం. (9) రూ. <b>ఆ. 3</b>	(10)
68	ងឱ្យង់ខ្លុ	1935	•••	• • •	5 4 0	6 <b>0</b> 0		రూ. <b>ఆ. ై</b> 	•
-65	ౚౣౕౢౙౢౢౢౢౢౢౢౢౢౢౢౢౢౢౢౢౢౢౢౢౢౢౢౢౢ	1938 1935		•••	3 14 11 2 11 0	3 0 0 1 0 0	•••	•••	•••
	రిపల్లే.		• • •		2 11 0	1 0 0	•••	•••	•••
				6 :	ನ (ಪಕ್ಷ).				
(X)	్గా ^{మం} కేరు.	భస్త్రీ.	డి ⁻ మేండు.	వాసూలు.	<b>%</b> 080	~ <del>~</del>	చేయబడిన రాట్లు.	<b>ఔ</b> .కీలు.	(e) \$4 (e)
<b>(1)</b>	(2)	(8)	(4)	(5)	(6)		(7)	(8)	( ⁸ )
6		1337	రూ. ఆ. <u>పె</u> . 2,277 1 9	ా. ఆ. 1,430 9	ైపె. రూ. ఆ. 0 240 1	<u></u>	• • •	రూ. ఆ. <u>పె</u> 605 13 (	
•		1838	2,253 12 1	1,434 10		3 4	***	601 14	
		1339	2,231 7 9	1,407 11	11 240 1		***	582 14 4	
		1340	2,510 15 5	1,796 11	5 186	8 7	***	527 11 8	5
		1841	2,292 8 9	1,662 6		8 9	***	412 9 6	}
	<b>~</b> .	1342	2,269 7 11	1,689 9		0 8	* * *	327 13 9	•
	33 19/F	1343	2,331 12 2	1,522 12	4 229 1		• • •	579 0 4	
	k k	1344	2,226 6 5	1,667 8		6 7	• • •	319 7 7	
	జా ⁶ లెడ్డి ^స ారిశుల్లె	1345 1346	2,403 15 8 2,299 5 8	1,743 6 1,728 11	10 214 4 229 1	5 7 2 2		456 3 8	
	<b>E</b>	1940	2,299 0 0	1,720 11	4 229 1	2 2		340 14 2	3
٠				8 : Tem.	ర ్భక్తే.			<b></b>	
Bond.	و فع ر	న0:	æ.	ఖంజ *		తోట క	~65.	ఖారమైతే ఫల సాయములా	
(1)		<u>స</u> ేస్టర్లం. (శి)	ేరటు. (4) రూ. ఆ. ైపె.	విస్టీర్ణం. (5) రూ. ఆ. పె.	75tw. (6) tor. es. 3.	విస్త్రీర్ణం. (7) . రూ. ఆ. :	ేకటు. (8) పె. రూ. ఆ.	యే భాగము. (9)	(10)
64	ioe 6	12 12	రూ. ఆ. <u>ప</u> ె. 105 0 11	రూ. ఆ. పై. 61 8 4	_	6	<u>.</u> . w. g.	3.	
	మత్తు <b>కా</b> రిజ్వు. దై		• ఇందుకు జాండి 90-	.13-4 పాఠేగారు		<b>ు క</b> ామాలు ఆశు	చున. ది.		
		`	. 0,00000	, mark		<b>.</b>	,2		
			<b>8</b>	9 ສ	ر الروع. الروعية	== <b>- - - - - - .</b> .			
	<b>ক্ষ</b> ন্ম	<del>ક</del>	శ్రీల వి స్ట్రీర్ణం.		ఫారెస్టు ఫోజు	యొక్క రేట్లు. —		B 84	
	స్త్రావ స్క్రావేరు.	<u> </u>		ేపేత కు	వంటశారుకు	మడిఆకు	হুৰ্ধত ক্ৰম্	ecd began a formal account	
	,	రిజర్వు <b>్</b>	ఆ౯ి8జర్వు.	ಶಾಲ್ಲು	<b>ರಾ</b> ಟ್ಲ್ಲು	ಡ್ರಾಖ್ಲ	ംട്യ അയ്ക്ക	in By Aran	
		ŋ	<b>.</b>	ేటు.	రేట్లు.	ేకట్లు.	ල් <b>හා</b> . ෆ	)	B
	(1)	(2)	(3)	(4)	(5)	(6)	(7)	<b>(</b> 8)	β ( ⁹ )
_		• •	۵. 	దూ. ఆ. పై.	రూ. ఆ. ై.	దా. ఆ. పై.	రూ. ఆ, ై	ž.	• •
6	ఴౣౢ౷ౢౢ౻	•••	1,707.75	•••	•••	1 0 0	•••	బండి 1 🐍	
	్డాఫ్.	ಯ 8,50	)2.43 <b>અ</b> .						

10 వ్రక్ష. ఆ^{ర్మ}్డ్డిగారిపల్లె.

(1) (2) (8) (4) (5) (6) (7)  42	<b>ં</b>		-3.e					స్వంత క	XT° a≾xx ^	లు.		4-54	- 3×	\\\\\\\\\\\\\\\\\\\\\\\\\\\\\\\\\\\\\\	· · ·
42	30 E	رممي	<b>ວ</b> ລວນ.	•	<u> </u>	ಕಂಜ.		ఫుం	ž.	-	తోటక్కార్.	m.eve	ਹ- ਦੇ <b>ਰ ਦੇ ਹਾਜ਼ਨ ਘਾ.</b>	బయ్య గరవాజరాబాదు.	చరా.
	(1)	(	2)			(8)		(4	)		(5)		(6)	(7)	(8)
66 xxxxxxxxxxx11 13 8	42 48 44 45 46 47 48 49 50	ాండ్లయ్యరక్పనీశుల్లె ఆఖలపెద్దిలెడ్డి శల్లె కొక్కు వారిశుల్లె శుల్లావారిశుల్లె చన్నమ్మ నారిశుల్లె రోళ్ల వారిశుల్లె తోటువారిశుల్లె మీకలవారిశుల్లె శుర్వారాజు గౌనిశుల్లె మీకలవారిశుల్లె శుర్వారాజు గౌనిశుల్లె మీకలవారిశుల్లె			0 2 2 2 30	 15  4  7 10 8 3	8 4 4 4 12	2 29 2 21 12 1 27 2	12  15 6  9 8 10 10	0 0 4 4 8 12 4 0		ູຮ <b>້າ</b> ໝໍຕ	~	విన్యూ శాస్త్రు బాకీల యా	,
	66	గుభ్యలకారికల్లో	•••	•••		•••		-11	13	8	• • •				
004 ID I U IIU IO I	•			7384	48	4	0	146	18	4	111				

#### Memorandum by the Agent for the Zamindar of Chintalapati Vontu Estate, Kistna district, dated 28th April 1938.

In Chintalapati Vontu Estate, the rents on ryoti lands were originally fixed on asara system which has been judicially recognized and confirmed by courts in a large number of suits between the zamindar and the ryots. Subsequently the zamindar and the ryots entered into compromises and consented to commute and fix the rents into cash. According to this compromise, the zamindar recognized certain rights including permanent rights of occupancy, in favour of the ryots in respect of their holdings. Based on all these considerations the rents on ryoti lands were fixed in money terms and in 1906 registered pattas and muchilikas were exchanged between the landholder and the ryots embodying these terms. Since then the same rates of rents have been prevailing in all the villages of the estate without alteration and at present there is no rent in kind anywhere in the estate. The market value of the crops prevailing at the time when the rents were thus settled and fixed in cash is much lower than the market value of the same at present. Statement A hereto appended shows the rates of rents on dry ryoti lands prevailing in the villages of the estate, while Statement A-1 hereto appended shows the rates of rents on wet ryoti lands prevailing in the estate.

- 2. Except the land cess and the education cess, etc., authorized by law there are no other customary levies or cesses collected by the zamindar.
- 3. There are in all seven tanks in five villages of the estate of which six tanks alone are owned absolutely by the estate. The seventh tank which lies in the village of Jayanthi was constructed at the expense of the estate on a ryoti holding of a pattadar in the years 1927 and 1928 at considerable cost. In addition to these tanks the zamindar, under an agreement with the Board of Revenue, Madras, constructed an irrigation channel taking off water from Muneru river at the village of Sanagapadu intended to irrigate lands in the villages of Sanagapadu, Nandigama, etc. This channel irrigates lands lying on either side of the same whether they be either zamindari or Government land. From 1924 to 1937 an amount of about Rs. 50,000 has been spent for the maintenance and repair of this channel alone while an amount of about Rs. 25,000 has been spent on repairs and maintenance of the aforesaid tanks in the previous decade by the zamindari. The said tanks and irrigation channel are in good condition. An extent of 529.85 acres of land from the beds of the aforesaid six tanks has been, from ancient times, used by the zamindar either for his own cultivation or is being assigned by the zamindar in favour of private persons for seasonal or temporary cultivation without prejudice to the user of the said tanks as irrigation sources. In either case, the zamindar has all along been paying land cess to the Government on the amounts thus realized by him on the said extent of land either by cultivation or assignment.
  - 4. In this estate, no waste land has been assigned for cultivation since 1908.
- 5. The accounts of the estate kept for revenue administration and the system of accounting are substantially the same as those prescribed in the village manuals.
- 6. The total demand and collection for fasli 1342 of each village in the estate are shown in the Statement B appended hereto, and the statement shows that the ryots have been paying the same without any demur.
- 7. The estate is not in possession of full particulars as to how many of the pattadars sublet their pattalands and the rates of rent or amount realized by them by such subletting. So far as it has been possible to collect the said information, the particulars of such subletting of pattalands together with particulars of rent realized by such subletting, etc., are given in this Statement C hereto appended.
- 8. The estate has no information about the rates of rent prevailing in mokhasas and agraharams, etc., in the estate.
- 9. There is a block of forest only in the village of Muktyala and 3,19746 acres of the same was leased out on ijara by the zamindar to Sree Raja Vasireddi Kanakavalli-kamba Bahadur Garu by a registered lease deed, dated 16th September 1931, for a period of ten years, i.e., fasli 1311 to the end of fasli 1350. The zamindar has been paying land cess to the Government on the amount realized by him by the said leasing of the said area. The said lessee charges the rates of fees as shown in the Statement D hereto appended.
- 10. Private land of the zamindar in the estate is of an extent of about 275.25 acres and it is old in its origin.
  - 11. The whole of the estate has been surveyed by the estate which is a private one.
- 12. A true copy of the sanad of the estate is herewith enclosed for reference as Exhibit A. The sanad was originally granted for the whole of Nandigama Paragana of which

the Chintalapati Vontu Estate is a portion. The peshkash due on the Chintalapati Vontu Estate was apportioned and fixed in or about the year 1862, by an inayatnama, dated 16th October 1862, issued by the Collector, Kistna district, under orders from the Board of Revenue, Madras. A true copy of the said inayatnama is also enclosed for reference as Exhibit B.

Statement A showing the rates of rents of dry zarib ryoti lands prevailing in the village of Chintalapati Vontu Estate, Nandigama taluk, Kistna district.

Rate per acre.			Extent.	Rate per acra.	Extent.
RS. A. P.			ACS.	Bs. A. P.	Acs.
1 0 0	••	••	12,822-97	9 0 0 to	
to 2 0 0 2 0 0	••	• •	13,497-04	10 0 0 10 0 0	1.34
to 3 0 0 3 0 0			12,593-43	to 11 0 0 12 0 0 to	1-01
to 4 0 0 4 0 0	••	••	2,205491	13 0 0 13 0 0	0-05
to 5 0 0 5 0 0	••	••	510-71	14 0 0 14 0 0	8.63
to 6 0 0 6 0 0	4 .	• •	88-53	15 0 0 15 0 0	0-24
to 7 0 0 7 0 0	••	••	38-15	16 0 0 16 0 0	0.17
to 8 0 0 8 0 0	••	••	32-52	17 0 0	0-08
9 0 0	••	••	1-36		

Statement A-1 showing the rates of rents on wet ryoti lands prevailing in the village of Chintalapati Vontu Estate, Nandigama taluk, Kistna district.

Rate per acre.			Extent.	Rate per s	MITO.			Extent.
ES. A. P. 18 12 0			ACB. 1·15	28. A. 1 6 4	P. 0			<b>≜</b> 08. 2·79
15 12 0 15 10 0		• •	32.98	<b>5</b> 0	ŏ		••	2.10
12 8 0 9 6 0	• •	• •	<del>44</del> ·04 18·91	to 6 0	0	••		0-55
7 13 0	••		15.43		•	••	-	7 55

# Statement B showing the demand collection and balance of the village in the Chintalapati Vontu Estate for fasli 1342.

N	ame of village,			Demand,	Collection.	Balance.
				RS. A. P.	BS. A. P.	B9. A. P.
1 Chinnalapadu	•	• •		10,417 10 8	10,417 10 8	
2 Kunikinapadu	••	• •		1,789 15 4	1,789 15 4	••
3 Chevitikallu	••	• •	••	8,436 15 11	3,434 0 2	2 15 9
4 Vemulapalli			••	283 0 3	283 0 3	<u> </u>
5 Pendyala	**	••	••	3,640 15 9	3,623 2 11	17 12 10
6 Sydapuram		• •	••	986 0 1	986 0 1	<b>:</b> •
7 Keesara	••	• •	••	3,076 1 1	3,073 12 4	2 4 9
8 Nandlur	• • • • • • • • • • • • • • • • • • • •	• •	••	1,603 4 2 1.017 7 6	1,591 4 3 1.017 7 6	11 15 11
9 Bodavada	••	••	••	-,	1,017 7 6 6,520 5 11	
10 Vellanki	••	• •	••	-, :	1,312 8 3	4 6 8
11 Dachavaram	**	••	••	1,340 2 7 8,589 15 7	8,580 0 3	27 10 <b>4</b> 9 15 <b>4</b>
12 Jayanti	••	• •	••	3,082 15 5	3,082 15 5	
13 Konatamathamkur	••	• •	••	1,581 11 2	1,851 11 2	• •
14 Jonnalagadda	••	•-	••	8,162 3 6	8,135 7 2	26 12 4
15 Nandigama Vontu	••	• •	••	3,776 7 7	3,763 11 1	12 12 6
16 Kanchela	**	• •	••	7,305 3 11	7,305 3 11	
17 Muppella	• • • • • • • • • • • • • • • • • • • •	••		5,372 6 4	5,354 10 5	i7 11 11
18 Babbelapadu	•, ••	••		7,319 7 9	7,319 7 9	••
19 Peddavaram 20 Vedadri	• • • • •	::		729 13 11	729 13 11	
20 Vedadri	••	•••		695 15 5	695 15 5	4.
XI THUR WICH MOTIVALITY	••	••				
	٠.	•	Total	81,002 10 6	80,868 4 2	134 6 4

### Statement C showing the particulars of lands, etc., sublet.

		VI	liage.				Patta number.	Extent.	a b	nt pa le to ulnda	,	Amour lised the pa by subl	l by	ar
								<b>∆</b> CS-	RS.	٨.	P.	RS.	A,	P.
1	Jayamsi			• •	••	• •	151	8-85	16	11	0	221	0	Q
2	Do.			• •		• •	145 and 158.	9-45	22	9.	0	274	0	0
3	Do.				• •	••	246	2.31	3	14	5	60	0	0
4	Do.		••	• •			47	4.52	7	13	7	60	0	0
5	Do.				• •	٠.,	, 8	3.00	10	0	6	55	0	0
- 6	Konathamat	maku	ır		••	• •	88	7-00	21	2	0	150	0	0
7	Do.			• •			3	2.65	9	9	9	120	0	0
8	Chevitikallu						33	10-75	28	3	8	125	0	0
9	Do.						20	2.00	3	12	0	20	0	0
10	Chintalapadu	ı					305	0-43	1	12	10	10	0	0
	•						224	2.25	12	0	4	38	0	0
							30	6-45	18	1	9	100	0	0
							80	4.00	10	10	0	88	0	ō
							278	2.00	7	6	0	40	0	0
41	Kanchela					• •	36	3.40	7	3	7	55	0	ò
12							26	1.95	6	0	0	36	0	ō
							14	16.92	28	7	0	550	0	o
13	Peddavaram			• •			91	16-40	29	9	0	105	0	Õ
14	Pendyala	••		••			194	9-95	21	2	8	220	0	0
	•											_	-	_

# Statement D showing the rate of forest fees collected in Chintalapati Vontu Estate. Grazing fees.

							RS.	Δ,	P.
Gost and sheep		• •		• •		• •	0	5	4
Cow and she-buff	faloe, c	x-horse,	etc.	• •	• •	• •	1	9	6
Young ones	••		• •		••	• •	0	12	9
Cartload of fuel		• •	• •	• •	••		2	0	0
Headload	••	••	• •	• •	• •	••	0	1	0

### Copy of Sanad—Exhibit A.

### IN THE COURT OF THE DISTRICT MUNSIF OF BEZWADA.

Original Suit No. 705 of 1933.

#### Between

and

Certified that Non-Judicial stamp worth As. 12 is furnished to Exhibit Y in copy application No. 368 of 1938 in O.S. No. 705 of 1933 on the file of the District Munsif's Court, Bezwada.

(By order)

R. V. CHALAPATI, Examiner. Sunnud I Milkeut Istimrar or deed of permanent property granted by the Right Honourable Edward Lord Clive, Baron Clive of Walcot in the County of Salcp † and Baron, Plassy of the Kingdom of Ireland, Governor in Council of Fort St George, on the part of the Honourable the United Company of Merchants of England trading to the East Indies, to Vassareddi Venkatadri Nayudu Zamindari Nundegamah in the Sircar of Masulipatam.

It is known to the zamindars, talukdars, meraffydars, ryots, and all cultivators of land in the territories subject to the Government of Fort St. George, that from the earliest until the present period of time, the public assessment of the land revenue has never been fixed; but that according to the established practice of Asiatic Government, the assessment of the land revenue has fluctuated without any fixed principles for the determination of the amount; and without any security to the zamindars or other persons for the continuance of a moderate land tax. On the contrary, frequent enquiries have been instituted by the ruling power, whether Hindu or Muhammadan, for the purpose of augmenting the assessment of the land revenue and it has been customary to regulate such augmentations by the enquiries and opinions of the local officers appointed by the ruling power for the time being. In the attainment of an increased revenue on such foundations, it has been usual for the Government, to deprive the zamindars, and to appoint persons on its own account to the management, of the zamindaris; thereby reserving to the ruling power the implied right, and the actual exercise, of the proprietary possession-torn, of all lands whatever, it is obvious that such a mode of administration must be injurious to the permanent prosperity of the country, by obstructing the progress of agriculture, population, and wealth; and destructive to the comfort of individual persons by diminishing the security of personal freedom, and of private property.

- 2. The British Government, impressed with a deep sense of the injuries arising to the state and to its subjects from the operation of such principles, has resolved to remove from its administration so fruitful a source of uncertainty and disquietude to grant to zamindars, and other landholders, their heirs, and successors, a permanent property in their land in all time to come; to fix for ever a moderate assessment of public revenue on such lands, which shall never be liable to change under any circumstances; to institute Courts of Judicature for the protection of these valuable rights; and to secure to every description of its native subjects under the operation of fixed and defined laws, the free exercise of the religious institutions, and domestic usages of their ancestors.
- 3. In conformity to these principles the assessment of your zamindari has been fixed from the commencement of fasli 1262 at the annual sum of Star pagodas (30,000) thirty thousand which said sum of Star pagodas (30,000) thirty thousand shall be fixed, and is hereby accordingly declared by this sunnud to be the permanent annual jamma of your zamindari payable in the current coin of the province, in fixed monthly instalments agreeably to the separate kistbandi signed by—torn.
- 4. This permanent assessment of the land tax on your zamindari is exclusive of the revenue derived from the manufacture and sale of salt, and salt-petre; exclusive of the Sayer or duties of every description, whether by Sea or Land, the—torn, administration of which the Government reserves to itself; exclusive of the Abkari or tax on the sale of spirituous, liquors, and intexicating drugs; exclusive—torn? excise which is or may be levied on commodities or articles of consumption; exclusive of all taxes personal and professional as well as those from (torn) fairs and bazaars; exclusive of Lakiraj lands (lands exempt from the payment of public revenue) and of all other alienated lands paying a small torn?—torn? unchangeable by you, is included in the assets of your zamindari) and inclusive? of all lands and Russooms heretofore appropriated to the—torn? Police establishments. The Government reserves to itself the entire exercise of its discretion in cortinuing or abclishing temperarily or permanently, the articles of revenue included according to the custom and practice of the country, under the several heads above stated.
- 5. You shall regularly pay in all seasons the amount of the permanent assessment above fixed; the remissions which have occasionally been granted according to the custom of the country on account of drought, inundation, or other calamity of the season, shall now cease and never be revived; and if (which God forbid) you should fail to discharge your engagements, your zamindari and your personal property shall be answerable for the consequence of such failure.
- 6. In this event your personal property will be liable to attachment in the first instance; and your lands will ultimately be liable to be sold and transferred from you, for ever, for the payment of the public revenue; but under the moderate terms of the assessment on your zamindari, this event can never happen except in consequence of your own default; for the Court of Judicature will protect you against such an injury, unless warranted by your failure.

- 7. You shall be at free liberty to transfer, without the previous consent of Government, or of any other authority to whom ever you may think proper either by sale, gift, or otherwise, your proprietary right in the whole or in any part of your Zamindary such transfers of your land shall be valid, and recognized, by the Courts and Officers of Government, provided they shall not be repugnant to the Muhammadan or the Hindu laws, or to the Regulations of the British Government, but unless such sale, gift, or transfer shall have been regularly registered at the office of the Collector, and unless the public assessment shall have been previously determined, and fixed on such separated portions of your estate by the Collector such sale, gift, or transfer shall be of no legal force or effect; nor shall such transaction exonerate—you from the payment of any part of the public land tax assessed on your entire Zamindary previously to such transfer; but your whole Zamindary shall continue to be answerable for the total land tax, in the same manner as if no such transaction had occurred.
- 8. In the event of the sale of any part of your Zamindary for the liquidation of arrears of the assessment; or in satisfaction of the degree of a Court of Judicature; or in the event of the transfer of any part of your Zamindary by gitt, sale or otherwise, you shall furnish the Collector with true and correct accounts of your entire Zamindary and of the portion of your Zamindary to be so separated for a period not less than the three years preceding such sale or transfer, in order that the due proportion of the public revenue may be fixed thereon. The assessment to be settled on the separated parts of your lands, shall always bear the same proportion to the actual produce of the separated portion, as the total permanent Jummah on your Zamindary bears to the actual produce of the whole Zamindary; so that if the accounts to be furnished by you should be correct, no partial assessment can happen; nor any increase of the fixed Jummah be ever made, under whatever changes or improvements, your interests or your pleasure may lead you to introduce into the Zamindary.
- 9. Although you shall have free right and liberty to transfer by sale, gift, or otherwise any part of your Zamindary not repugnant to the Regulations of Government, yet it shall not be competent for you, nor for any Zamindar to form any part of your lands into a separate estate paying its Jummah directly to Government, unless the public assessment on such separate estate shall amount to the annual sum of five hundred Star Pagodas (500) and upwards.
- 10. In order that you may at all times be enabled to comply with the conditions of the 8th Article of this Sunnud, by which you are bound to furnish true and correct accourts of your Zamindary when required by the Collector, you shall support the regular and established number of Curnams in the several villages of your Zamindary. The Curnams shall be appointed from time to time by you; and shall obey all regular orders issued by your authority; but they shall not be liable to be received from their office, except by the sentence of a Court of Judicature. In the event of your having, or of your under-farmers, tenants, or ryots, having cause of complaint against the Curnam of any village for a breach of duty, you shall be at liberty to institute at your own peril suit in the Adaulut of the Zillah, for the purpose of bringing such Curnam to trial and punishment but in the event of your dispossessing a Curnam of his office without such previous regular process, you shall be liable to make such satisfaction for the injury as the Adaulut of the Zillah may decree. Where a Curnum may be dismissed from his office by the sentence of a Court of Judicature you shall in the first instance-torn a successor from the family of the last incumbent, provided any member of that family shall be capable of the duty of Curnam, but it no member of it shall be capable of discharging that duty, you shall exercise your discretion in the appointment of a proper person. The name of the person appointed to succeed shall be reported to the Collector.
- 11. The Government having charged itself with the maintenance of the Police of the country will defray the entire expense of that Establishment; you shall nevertheless aid and assist its efficers in apprehending and securing, offenders of all description and you shall enquire and give notice to the Magistrates of all robbers or disturbers of the public peace, who may be found, or who may seek refuse in your Zamindary.
- 12. You shall enter into engagements with your ryots either for a rent in money or in kind; and shall within a reasonable time grant to each ryot a pottah or cowle clearly defining the amount to be paid by him and explaining every condition of the engagement; and you shall grant, or cause to be granted regular receipts to the ryots for all discharges in money or in kind made by them to you or for your account. If after the expiration of a reasonable period of time from the execution of your Cabocleat you shall neglect, or shall refuse to comply with the demand of your under-farmers, or ryots, for the pottahs and receipts abovementioned, you shall be liable to be sued in the Adaulut of the Zillah; and you shall also be liable to such damages as may be decreed by the Adaulut to the Complainant.

- 13. The foregoing conditions contain an abstract of the obligations and duties which you shall incur and of the rights which you have acquired under the new constitution erected for the security, protection, and prosperity of the subjects of the British Government. But for the enlargement of that constitution, and for the improvement of the condition of the people, the Governor in Council will continue from time to time to enact such regulations as experience may suggest, or the progress of human affairs render necessary. Such regulations will be administered by independent Judges in constituted Courts of Judicature, governing their decisions by the laws only. The decrees of those Courts will be founded on the regulations of Government, printed, published and translated for the information, and security of its subjects; and on the institutes of the Hindu or Muhammadan laws, which are also open to the enquiry of all persons; the proceedings of the Abaulut will be held in open Courts accessible to persons of every description; all parties will be at liberty to attend to their own interest by their presence in the Courts during such proceedings; or to employ their vakils with such instructions regarding the mode of prosecution or defence, as may appear to be most eligible to themselves; the sentences of the Courts will be pronounced in the same public manner; and executed by civil authority without the interposition of military force; the Collectors and other public servants of the Government will be compelled to appeal to the Courts of Judicature for the adjudication of all cases, in which by virtue of their offices they may be parties; and finally, the greatest practicable degree of security has been extended to the native subjects of the British Government by the establishment of a gradation of appeals from the Zillah Court to the Provincial Court; and from the Provincial Court to the Court of Sudder Adaulut at the Presidency; and in the last resort from the Court of Sudder Adaulut to the Governor-General in Council of Bengal.
- 14. Being therefore sensible of the benefits conferred on you by these institutions, and confident of enjoying the fruits of your Industry, you shall be punctual in your engagements with Government, you shall conduct yourself with good faith, towards your ryots, whose prosperity is inseparably connected with your own; you shall treat them with tenderness, encourage them to improve and extend the cultivation of the land, and lay the foundations of your own happiness in the permanent prosperity of your Zamindary.
- 15. Continuing to perform the above stipulations, and to perform the duties of allegiance to the British Government, its Laws, and Regulations, you are hereby authorized and empowered to hold in perpetuity to your heirs, successors, and assigns at the permanent assessment herein named, the Zamindary of Nundegamah.

Given in Fort St. George this eighth day of December 1802 by and in the name of the Right Honourable the Governor in Council.

(Signed) ---- ? Hodgson.

Entered in the Secretary's office.

By order of the Right Honourable the Governor in Council.

(Signed) CI	ive. (Signed)	T. Stuart.	(Signed)	<del></del> .	(Signed) -	<del></del> .
	f's Court of Nuzv					
10th August 1922						
Venkata Lakshmi						
and filed as Exhibi	it J-1. (Signed)	———, Di	strict Munsif.	14th las	st sheet.	Typed
by G. Daniel. (Sig	ned) P. Devaraju	lu, 18th Feb	ruary 1936.	Superinte	ndent of co	pyists.
(Signed) Shaik Sh	eriff, 28th Februa	ry 1936. (Sig	gned) $M.A$	. Rajak.	Exhibit .	J-1 the
Sanad, dated 8th De	ecemb <mark>er</mark> 1803, give	on by the Gove	rnment to Sri	i Rajah Ve	nkatadri N	layudu
Garu, S.A. No. 10	)22 of 1925. (Sea	led) District	Munsif's Cou	${f rt}$ of ${f Bez}$	$\mathbf{w}$ ada — Re	ceived
29th February 193	36. (Initialed) Al	N.S.R. Head	clerk. (Seale	ed) High	Court Ap	pellate
Side, Madras. C.J	D. No. 1512. Ap	oplication ma	$ ext{de}:=26 ext{th}  ext{ }  ext{F}$	ebruary 1	1936, Appl	ication
returned:	,ıAp	plication repre	$\operatorname{sented}:$	<del></del>	, Sta	mps-
called for :26th	February 1936, S	Stamps deposi	ted := -26th ]	February	1936, Add	litional
stamps called for-	, Ac	iditional star	nps deposited	dA	dditional s	sta <b>mps</b>
delivered, 28th Fel	ruary 1936. (Ini	itialed) P.D.	, Superintend	e <b>nt.</b>		_

(Sealed) District Munsif's Court of Bezwada. Original Suit No. 255 of 1934, produced from the record in Original Suit No. 79 of 1934, admitted by:————, on 28th September 1936, and filed as Exhibit A-I. (Initialed) C.B., District Munsif.

(Sealed) District Munsif's Court of Bezwada. Original Suit No. 79 of 1934, produced from the record in Original Suit No. 705 of 1933, proved by—P.W. 1, on 27th June 1933, and filed as Exhibit A-1. (Initialed) C.B., Additional District Munsif.

(Sealed) District Munsif's Court of Bezwada. Original Suit No. 705 of 1933, produced on the—26th February 1936, by:—Plaintiff, proved or admitted by consent, on 3rd March 1936, and filed as Exhibit Y. (Initialed) K.S.R., District Munsif.

(Torn) (Torn) శేశ్వర్మ హహద రాఖ (not clear and torn). జమీందార్లున్నూ (not clear and torn) అయిన చింతలపాటి (not clear and torn) నందిగామ, పెద్ద వొంటు వేలములో చేర్చి స్వాదీనకర్నుకో వడం న్యాయము కానందున మాకు తిరిగి దాఖలుకరచవలశినదోనే మొదలయిన సంగతుంలో మీరు హార్డు ఆఫ్ రబిస్సూ వారికి విశచకరుచుకున్న ందుకు బారు కావలసిన సముజూయషీని కొలెక్టరువారి వద్దనుంచి తెప్పిండుకొని గవర్న మంటువారు (not clear torn) గవర్న మంటువారు సదరు చింతలపాటి వొంటును మీకు తిరిగి జమీందారీగా దాఖలుకరచగలయలకు శాలఖ యిచ్చి 1862 వస్తుంటె సెహైంబరు 27 వ తారీఖున నే 2106 రువ స్థా శడింగున్న జరిగించినారు.

మ్ చింతలపాటి వొంటు పెద్ద వొంటు జమీంచారుకు లాపాయకారిగా శిస్తు చెల్లింళబడుతూ ఖన్న దేగాని, ్రభ్యత్తముగా సార్కారుకు పేష్కాపు చెబ్లించబడుతూత్రన్న దిశానందున యా వొంటుకూడా చేరివున్న నందిగామ జమీంచారి (not clear and torn). సరాగ్రారు, బాఖలు కావలసిన (torn) పేలము పేశినప్పడు మీరు పెద్ద కొంటు జమీంచారుకు చెల్లిస్తూజచ్చిన శిసును పుచ్చుకోవడరునకు మాత్రము గవర్నమెంటువారికి హత్కు కరిగినదేగాని మిమ్హన కప్పించి, గవర్న మెంటువారు కొద్దమంటుతో పాటు మీ వొంటున కూడా స్వాదీన పరచు (not clear and torn). పూర $\varsigma$  నందిగామ జమీంచారుకు మీరు (torn). రూ 19,868 లు చెబ్లిస్టూ ఖన్న వృటికి ఆ အီးရာ_သု လာာ (torn) တားရွဲ့ စစ္ပိုင္တလာလ ဆမ္လီကာခဲ အစီမိနားလွန္းမ္လီကာခဲ့ခဲ့ (torn) ေဆာ္ေဆာက္ခဲ့ ကာရွာ $x_{j}$ ဝ దున నంది $\pi$ మ పరగ $\pi$ లో మా (torn) తుగాభున్న యీ చింతలపాటి జొంటుమీద 1802 సంవత్సరం రూ 25 లు (not dear). abla 9 ನೂ (ಕರ್abla ಕರ್ಮಯ ರಾಮ್ಯಾಯಿಕಾಯಿಕಾಯಿ ಈ 19,500 ಲು ಪೆರ್ಬ್ರಮನು ವಿಶ್ವಕವಡಿದ್ದಿ ಯಾ వొంటు మీద నిర్విపున్న బకాయికాకీ ఆసేది ఆనందిగామ యెస్టేటు జమీంచారుకు యివ్వవరిశినదిగాని సర్కార్క్ యిక్వకలశిన 3 కానందుననున్న మీరు ఆ యెస్టేటుకు యిక్వకలశిన పాకీకం ఓ హాచ్చుగా కోర్టు డి $\xi$ ్ర పఠారం ఆ నందిగామ జమీంచారుడు రూ. 2,00,000 లు సైగా మీకే బాకీఖన్నట్టు కనుపడుతూ ఖన్నందున నున్ను, మీవాంటు మీద బకాయిబాకీ స్మాక్క బాబాను గదర్నముంటుబారు వాడులుకోవడమైనడనిన్ని యూ చింశలపాటి వెంటు వేలం పడ్డది ముదలుగొని వొచ్చిన ఆక్షు ఆముల్ కొలెక్ష్డ్ లో ఖర్చులున్నూ, మీకు యిప్పిస్తూనొచ్చిన బూతాడు పైక సున్నూ యిక్పడు యేర్పరచిన పేష్క షాసాలు కి రూ 17,500 లు చొప్పన నున్ను ముజారా పుడ్చుకోవలశినడేనే మొడలయిన సంగతులను గవర్నముంటువారు  $ar{ar{a}}$ వాయించివున్నారు. యా చింతలపాటి 300 లుగు తగిన చేచ్చు. ఈ యేర్పరచి యిప్పడు మీకు తిరిగి యిప్పించడమైనది. గనుక మిమ్రున విశేషమైన యూక్ స్టీలిలో గవర్న మెంటుకారు భంచినండుకు యికమీడ తిరిగి ఖాకీయేర్పడేలాగున మీరు వ్యవహరించిన చడుమండు గకర్న కొంటువారు దొంతమ్మాతము విశ్వసించరని మీకు కెలియ చయనులశిశట్లు జార్డు ఆఫ్ రివిన్యూవాడు యా నెల 1 వ తారీఖు భ్రత్తరువులా భ్రవహరించినారు గనుక ్రవాయించేదే మంటే:----

గవర్న మెంటువారి పుత్తరువు ప్రవారము. సదరు చింతలపాటి వొంటు తాలూకు యూ కిండ ప్రవారించిన 23 గామములు మీకు జమీంచారీగా (torn) భదవడమైకది.

యిందుమీద సరీసుగా యేర్పడ్డ రూ 17,500 చేష్క్రాషులో యింతటినుంచి యిందు ్రింద ్రవాయిం చిన కిస్తి బంది ్రవారము బేవాకుగా ్రవానాలున చెల్లించి రశీడులు వుచ్చుకుంటూ భండవలశినది :—

			8 <u>\$</u>	හටයි.	
			రూ.	<del>હ</del> .	<b>Z</b> .
• • •			1,093	12	0
			1,098	12	0
	• • •		1,098	12	0
•••			2,187	8	Ð
	• • •		2,187	8	0
•••			3,281	4	0
•••			3,281	4	0
	***	• • •	2,187	8	0
	***		1,098	12	0
	am <mark>ခ</mark> ွာဝ		17,500	U	0
	•••		***	1,093 1,093 1,098 2,187 2,187 3,281 3,281 2,187 1,098	1,093 12 1,093 12 2,187 8 2,187 8 3,281 4 3,281 4 2,187 8 1,093 12

మీ దెంబ్లేటు గామముల రయితులకు యుంశమాత్రము రొష్టు నడ్జములు కలుగకుండా యుక్తముగా వ్యవహరించుతూ తాలూ కా ఆరావస్త్రిలా ఖండేలాగున మీరు జరిగించువరని కోరుతున్నాము. యా చింతలపాటి వంటు యొక్క గామముల వివరం—22 శేరి గామములు—1 చింతలకాడు, 2 కంశల, 3 ముఖ్మార్ల, 4 ఖ $\overline{a}$ బ్బర్ల పాడు, 5 పెద్దవరం, 6 భమిటుకల్లు, 7 తునికినపాడు, 8 హాతూరు, 9 (pasted), 10 జయంలిభరము, 11 ముక్తేన్రం, 12 జయంత (not clear), 13 జాన్మలగడ్డ, 14 గాన్మతనపాడు, 15 మెళ్లంకి, 16 బాచవరం, 17 పెండేల, 16 కేసర, 19 నందిగామ కొంటు, 20 సయిదాపురము, 21 నందలారు, 22 కోడ వాడ——ఆ[గహార్థిము— వేములపల్లి—— వెరశి 23—1860 వ స్ట్రేం ఆరో బరు 16 వ. రేది.

Ag. Collector.

దినవహి పురుణేత్తమ శరస్వాచార్ ఆనిఖన్నది. ఆవటశర్లి వెంకటరత్నం చాలు ఆసిఖన్నద రివిన్స్టూ హెడ్ క్లర్క్. డాస్టూరీ బ్యాతియంబక రావు, క్లార్క్ ఆనివున్నడి.

(Sealed) District Munsif's Court of Bezwada. Received 2nd December 1935. Head 

(Sealed) District Munsif's Court of Bezwada. Original Suit No. 79 of 1934. Produced from the records in O.S. No. 705 of 1933. Proved by P.W. 1, on 27th July 1933 and filed as Exhibit B-1. (Initialed) Not clear, District Munsif. (Sealed) District Munsif's Court of Bezwada. Original Suit No. 255 of 1934. Produced from the records in Original Suit No. 79 of 1934 on 28th September 1936 and filed as Exhibit B-1. (Initialed) C.B., District Munsif. (Sealed) District Munsif's Court of Bezwada. Original Suit No. 705 of 1933. Produced on the 2nd December 1935 send for from Original Suit No. 689 of 1933. Proved or admitted by P.W. 1 on 24th January 1936 and filed as Exhibit B-1.

> (Initialed) K.S.R., District Munsif.

Seshadri Iyer, 6th and last sheet.

(True copy)

G.T.W. 915

K. Ranga Rao, Examiner.

#### Memorandum by the ryots of Chintalapati Vontu estate, Nandigam taluk, Kistna district.

This estate was surveyed by the Government in 1860 and was handed over to the ancestors of the present Zamindar in 1866. The headquarters of the Estate is Muktyala. The Government prepared record of ryots and other necessary field sketches, plans, etc., and they are available with the Government.

The estate consists of 21 villages excluding two hamlets. Almost all villages are surrounded on all sides by Government villages. The rent on seri lands in the said surrounding Government villages varies from Re. 0-12-0 to Rs. 2-12-0 per acre while it varies from Re. 0-12-0 to Rs. 6-0-0 per acre in this estate. The land which is taxed Re. 0-12-0 in this estate is very little and it is useless even for paying much less for cultivation. The rent on the remaining land in this estate varies from Rs. 4 to Rs. 6 per acre. Thus it is thrice the amount when compared with the rate of rent in the adjacent Government villages.

2. Annual rental income.—The annual rental income of the estate in 1936 is rupees 78,882-10-8, besides Rs. 30,000-0-0 on the lands held nominally in the name of the wife of the present Zamindar. The Zamindar has been screwing the ryots every year to pay him large amounts by way of "Nazarana" either for giving permission to construct houses in seri lands or for mutation of names in his accounts. The interest on arrears of rent is being collected by him at the rate of 12 per cent violating the provisions of the Madras Estates Land Act. Thus the present Zamindar has been consistently increasing the rents in season and out of season either by hook or by crook. An example will clear matters

Nom	e of villa	CA.			Phasali.	Income.				
148111	O OT AITIG	50.			T TTORSOLIT	*0.	ощо	••		
						RS.	A.	P.		
Chintalapadu	••	• •	••	••	1297	4,979	0	0		
Muppala				• •	1311	5,551	15	2		
Peddavaram		,	• •	• •	1316	5,100	3	8		
Chintalapadu	• •			• • •	1345	9,392	2	4		
Muppala			• 4		1322	6,703	13	3		
Peddavaram	• •	••	• •		1332	6.564	0	2		

The above figures show how the Zamindar has increased his revenue. In one village only the Zamindar has managed to increase his revenue by Rs. 5,000 (Chintala-padu), and the same process has been adopted by him in the remaining villages.

The Government survey of 1860 of the records of the Zamindar in fasli 1297 clearly show the area of—

(1) Villag	c paths,	(11)	Waste lands, Uppu Dibbalu,
(3) Tank	porambokes,		Ralla Yonulu,
(4) Vagu	porambokes,	<b>(13)</b>	Chakalarevu,
(5) Cheru			Site of goddess,
(6) Muni	yeru porambokes,	(15)	Charitable topes,
(7) Madu			Communal lands, and
(8) Buria	l grounds,	(17)	Thrashing floors, etc.
(9) Wells		<u> </u>	•

while to-day all these communal lands are shown as the private property of the Zamindar, thereby depriving us, poor ryots of our valuable rights in the above said items.

Secondly in fasli 1297 there was a "Lanka" of 100 acres in Chintalapadu village, exclusively used by the villagers for grazing their cattle. The present area of the said "Lanka" is about 360 acres on which the zamindarini is extracting an amount of about Rs. 4,000 and odd annually.

- 3. General management of the estate.—The present landholder has been ruling the estate with an iron hand. The following are the instances:—
  - (1) The terms of the thirty years patta given by him are all to his advantage and convenience, and the period was expired by fasli 1345.
  - (2) The zamindar never gives legal receipts for the payments made to him. If at all any receipt is given, it does not contain the details required by the provisions of the Estates Land Act.
  - (3) Transfer of names in the zamindari accounts has almost become an impossibility.

Consequently illegal and most unjust distraints of movable properties have almost become matters of daily occurrence. The zamindar without even tendering patta has begun distraint proceedings in the village of "Pendyala." The present zamindar has granted in fasli 1316 a thirty-year lease to every ryot in his estate and the said lease has expired at the end of fasli 1345. From fasli 1346 the zamindar has not entered into new engagements.

- 4. Construction of houses in seri lands.—Almost all the villages in this estate are immediately surrounded by seri lands with the result that the ever increasing population of the villages has either to content itself with the already existing space or pay heavy amounts as nazarana to the zamindar at the rate of As. 4 to As. 8 per square yard, bosides paying the usual dry rate which is already exorbitant. There is no possibility for expansion of villages, unless some provision is made that the zamindar should compulsorily set apart some land for enlargement of the village without receiving any nazarana.
- 5. Charitable thopes, samudayams, etc.—The charitable thopes, samudayams, burial grounds, etc., which were set apart for public use by the Government in the survey of 1860 have been confiscated by the present zamindar. In the village of "Peddavaram" the Government survey of 1860 shows that a "gattu" of about 3,000 acres has been set apart for communal usage. But that "plot" stands to-day in the name of the zamindarini, the wife of the zamindar, who is collecting heavy tolls on it. The villagers are to pay for the grazing of the cattle, have to pay for fuel, for getting kampa, etc.
- 6. Irrigation (tanks).—There are five tanks in the estate. The zamindar never spends a single pie for the repairs. He never allows water to go to the lands of the ryots before his sontakamtam lands are transplanted. This results in a very heavy loss of crop to the ryot. Nextly, after the wet crop season, the water is pumped out from the tank-bed and the zamindar is raising dry crop on it without even caring whether the ryot wants water or not. To add to this, the zamindar levies a rent of Rs. 6 per acre as water-rate for supplying water as stated above.

Canal.—There is a canal from "Muniyeru" starting from "Ponnavaram" village which is five miles from Nandigama. The Government should take over its management from the zamindar.

(Please vide Board's Proceedings No. 7888, dated 31st October 1866. Kistna Collector's report, dated 3rd October 1929. Kistna Collector's letter R.O.C. A-2-2984/29, dated 4th December 1929, to the Zamindar of Chintalapati vontu. Bezwada Sub-Collector's D. Dis. 2486/29, dated 17th September 1929, to the Collector, Kistna. D. Dis. No. 1394/29, dated 31st August 1929, from the Tahsildar, Nandigama, to the Sub-Collector, Bezwada. Kistna Collector's R.O.C. No. A-2 2984/29, dated 28th May 1929.)

6th January 1938.

CH. SESHAGIRI RAO.

## Memorandum by Mr. K. Veeraraghava Charyar, representative of the Polegar of Pulicherlapalayam, Chittoor district, dated 26th April 1938.

Pulicherlapalayam is situated in the district of Chittoor. It consists of 32 villages at present, a portion of the palayam having been sold away for debts when the present poligar was a minor and the estate was managed by the Revenue Department.

The beriz therefor comes to about Rs. 13,000. The peshkash amounts to Rs. 4,500. The establishment charges amount to Rs. 440 annually. Jamabandi is done every year.

The system of collecting rent is by way of cash. The rates of rent as fixed in the original paimash still continues, and have never been altered. But a deduction of 2 annas in the rupee is made in every patta. This deduction is called "Riyathi." The average rate per acre of wet land is Rs. 18 and for dry is Rs. 3-8-0.

The above rates are collected irrespective of the crops grown. Paddy, ragi, sugarcane, sajja, groundnut and zonna and gram are generally grown.

- 2. There are no customary levies or cesses collected by the poligar.
- 3. All the tanks are in good condition. A sum of Rs. 400 has been spent for the repair of Ramasamudram tank. An extent of about 40 acres of tank-bed has been assigned on patta.
- 4. An extent of about 360 acres of waste lands have been assigned for cultivation from 1914.
- 5. The nature of the various accounts kept in the office of the poligar is set out in the statement appended herewith.
- 6. The total demand and collection of the various groups of villages is given in the statements filed herewith. There has been no appreciable balance during the past ten years. There were absolutely no suits between the poligar and the ryots except five suits filed last year which have however been compromised.
- 7. All the pattadars cultivate their own lands. The system of subletting does not prevail.
  - 8. There are only three inam villages in the estate.
- 9. There are about 33,000 acres of forest of which nearly 60 per cent is unreserve. In this, the ryots have got right of free entry for all agricultural purposes. They can graze their cattle freely and can cut grass freely. The ryots are permitted to cut freely leaves (for Visthrakulu) and also forest produce like Velakkayalu so that they might sell them and earn their livelihood. The ryots are granted freely firewood and thatch for roofing and bamboos for marriages, etc. They can also take without payment stones, fence, etc. In fact, the ryots are permitted to use the unreserved forest freely. As regards reserved forest, the ryots have to pay 6 annas per bandy load of manure leaves.
- 10. There are no private lands as such in the palayam but the poligar and his family have got about 40 acres of land on patta which have been acquired by private purchase.
  - 11. The estate has not been surveyed.
- 12. The poligar associates himself with all the representations made till now by the Madras Landholders Association, as regards this inquiry. The poligar further wishes to emphasise that he experiences great difficulty in controlling the village officers.

989

1 \$ (87) 7. ాన 43 రు రాయకారిశర్లె గ్రామ.

				L.		w F.,							- 1
	982 4	ėw.		-ė.			alle our Was	38 8	పట్టాడార్ల కీండ సాగుచేయు కా రెండరు.	الا الا الا الا الا الا الا الا الا الا	4. Nasterio a 1. Terio Ses a 2. Terio Ses a 2. Terio Ses a 2. Terio Ses a 2. Terio Ses a 2. Terio Ses a 2. Terio Ses a 2. Terio Ses a 2. Terio Ses a 2. Terio Ses a 2. Terio Ses a 2. Terio Ses a 2. Terio Ses a 2. Terio Ses a 2. Terio Ses a 2. Terio Ses a 2. Terio Ses a 2. Terio Ses a 2. Terio Ses a 2. Terio Ses a 2. Terio Ses a 2. Terio Ses a 2. Terio Ses a 2. Terio Ses a 2. Terio Ses a 2. Terio Ses a 2. Terio Ses a 2. Terio Ses a 2. Terio Ses a 2. Terio Ses a 2. Terio Ses a 2. Terio Ses a 2. Terio Ses a 2. Terio Ses a 2. Terio Ses a 2. Terio Ses a 2. Terio Ses a 2. Terio Ses a 2. Terio Ses a 2. Terio Ses a 2. Terio Ses a 2. Terio Ses a 2. Terio Ses a 2. Terio Ses a 2. Terio Ses a 2. Terio Ses a 2. Terio Ses a 2. Terio Ses a 2. Terio Ses a 2. Terio Ses a 2. Terio Ses a 2. Terio Ses a 2. Terio Ses a 2. Terio Ses a 2. Terio Ses a 3. Terio Ses a 3. Terio Ses a 3. Terio Ses a 3. Terio Ses a 3. Terio Ses a 3. Terio Ses a 3. Terio Ses a 3. Terio Ses a 3. Terio Ses a 3. Terio Ses a 3. Terio Ses a 3. Terio Ses a 3. Terio Ses a 3. Terio Ses a 3. Terio Ses a 3. Terio Ses a 3. Terio Ses a 3. Terio Ses a 3. Terio Ses a 3. Terio Ses a 3. Terio Ses a 3. Terio Ses a 3. Terio Ses a 3. Terio Ses a 3. Terio Ses a 3. Terio Ses a 3. Terio Ses a 3. Terio Ses a 3. Terio Ses a 3. Terio Ses a 3. Terio Ses a 3. Terio Ses a 3. Terio Ses a 3. Terio Ses a 3. Terio Ses a 3. Terio Ses a 3. Terio Ses a 3. Terio Ses a 3. Terio Ses a 3. Terio Ses a 3. Terio Ses a 3. Terio Ses a 3. Terio Ses a 3. Terio Ses a 3. Terio Ses a 3. Terio Ses a 3. Terio Ses a 3. Terio Ses a 3. Terio Ses a 3. Terio Ses a 3. Terio Ses a 3. Terio Ses a 3. Terio Ses a 3. Terio Ses a 3. Terio Ses a 3. Terio Ses a 3. Terio Ses a 3. Terio Ses a 3. Terio Ses a 3. Terio Ses a 3. Terio Ses a 3. Terio Ses a 3. Terio Ses a 3. Terio Ses a 3. Terio Ses a 3. Terio Ses a 3. Terio Ses a 3. Terio Ses a 3. Terio Ses a 3. Terio Ses a 3. Terio Ses a 3. Terio Ses a	<b>-</b>	
<b>ే</b> సెంఐరు,	ఎక రాలేక		ক্ষত ট	com tem	an com	జలాథార	ने•क∙ठक « — → «	ß si	2 X X	15 × 3		X Tre	
్రామం కేరు.	<b>9</b> 741 €	బ <u>స్త్</u> గ్హం.	టుగా భ్రం	ఎప్పుడు గిర్ణ	క్రాగుణము	ములు.	ముగా సాగు చేయా సెగు	200 200 300 300	ညှို့ဒန်း မို	seriary of North	¥ 73 23 15		
	<b>b</b> ∞ς. (2)		ేట్ ఎం <b>శ</b> .	<b>ഡ</b> ಂඩි≾යි. (5)	ಕರಸ <b>ರಿ.</b> /6\	(7)	్ లేయం పైర్లు. (8)	( ₈ )	(10)			(18)	
(1)	(2 <u>)</u> ఈ. ఆ. ైపె	(3)	(4)	<b>(5)</b>	(6) ఈ మందిగం		(8)	(")	(,,)	(11)	(12)	(**)	
ాయవారిపల్లే నంజ.	36 0 0				1 1	దిన్నై పాటి చె		-		•			
	34 0 0					ర్వు.							
	24 8 0				1 2	ఆఫర్ల్ శౌర్వు.	వర్, రాగ్, చో	382			•••		
40 ಮಿಜ್ಞಾಕಾರಿಕಲ್ಲಿ	29 8 0				2 1	<b>దొంగువ కొడ్డు.</b>	ర్కు, మ						
ω	28 0 0				2 2	దిగవ వొడ్డు.	ర్ప, జూ						
41 తాసికొండవారి	18 10 0				3 1	ರಾಯವಾರಿ ಕ್	న్న,						
చర్లె.	16 14 0	_				<b>S</b> .							
	,	203 15 2			3 2	ಷನ್ನಯ್ಯ ತ							
48 రాయవారిపల్లె.	14 12 0			•		ws.							
	11 6 0			•	4 1	మద్దిమాని <b>రా</b> బ							
	12 8 0					.Z.							
44 కడ్డొపల్లెమాలపల్లె.	13 8 0					ాహస్వామి —							
	10 14 0					కాల్పి.							
48 8 1	7 9 0					చవిట కౌల్వ.							
45 పొట్టపాటివారిపల్లె	5 4 0												
పుంజ. 4.6 ఎ.గ. ఎ.గా	$\begin{array}{cccc} 6 & 4 & 0 \\ 6 & 2 & 0 \end{array}$												
46 పాశంతారిపల్లె.	6 2 0   5 12 0												
40	5 8 0					•							
19 ນວນາຊຽຊ້າກາ8	5 4 0					పోచారారి హె	సజ్జ, శౌనుగ,		515	٠,			
చర్లె.		245 3 14				_	<i>α</i>	•••	• • • • • • • • • • • • • • • • • • • •		•		
	4 10 0	210 0 11	• • •	,	•	డ్డ్కు.	జూన్న, శ్ర						
	3 0 0						<b>.</b> 2.						
	2 0 0									•			
3 ·	1 8 0			•									
ŧ -	1 0 0					*				.'			

## 2 వ ర్గశ ఫై.

నె 43 రు, రాయజారికర్లె బ్రూపు.

3 వ (పశ్∡.

నె 48 రు, రాయవారిపల్లె గ్రూపు.

సెంబరు _{ల (} గామం <b>చేరు.</b>		<b>.</b> ಶಿಕ	ಯಕ	ίర జలా <del>థ</del> ∕	రముల	x).	జిలా ధారముల	10 సంవత్సర ములలోగా 1వ	కుట్టాకు యు యుంటే 🕻	
, , , , , , , , , , , , , , , , , , , ,	් පර	కట్టు	) <b>.</b>	4	ాస్తు.	1	<b>5</b> _0.	యముచేసిన మొత్తం.	మున క మున క వి_స్టీర్ణం.	
(1)	(2	2)		(	(3)		(4)	(5)	(6)	
				రూ.	હ.	3.		` , ,		
ాయవారిపల్లై గామం— చిన్న పాటి చెర్వు, చెన్న య్య చెర్వు, కాయ వారి కౌల్వ.	108	6	1	421	6	7	మంచి స్త్రీతిల <b>ో</b> భ _న ్డది.	•••	\$	
ఆమళ్ల శేర్వు వొడ్డు	27	14	8	1,662	11	2	ã€″.	•••	4 + +	
ామస్వామి కాల్ప్రమద్ది మాని కౌల్వ.	26	2	12	831	14	9	డిటో.	•••	* * *	
<b>త్రవ</b> ్తు చెర్వు	2	2	0	14	14	ß	å&⁴.		• • •	
దిగవ బొడ్డు, పెంక్షటా యుధి చెహ్య.	89	5	13	490	3	1	డిటా*.	•••	•••	

4 వ (పశ్చ.

ెనె 43 రు, రాయవారిపల్లి బ్రాపు.

1908 వ సంవర్సరంనుండి పట్టాకు యిచ్చిన బంజరు భూములు.

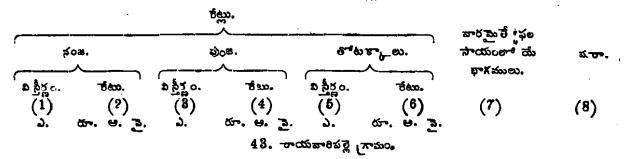
		_								<b>^</b>							
ఏ సంవత్సరం మొదలు.	•		ر مخ	æ.		•	ఫుంజ.						ౙ	ਡ <b>5</b> 4.			
and so.	, T	5 <b>cm</b> .		Ð	స్టీక్టం	•	<del></del>	්නා		ລ	స్త్రీక్ష	۱,	ోలు.	20	వి స్ట్రీర్ణం.		
(1)		(2)	)	(3)			(4)			(5)		<b>(</b> 6)		(7)			
•	య∙.	⊌.	3.			4 Q		. <b>e</b> e. 	_								
						40.	<b>കാ</b>	อาดูก	\8 ( <u>\</u>	~ <b>33</b> 0.							
1922	10	0	0	1	1	8	3	8	Ú	19	6	10	•••	2θ	8	2	
మొదలు	9	3	0				2	0	0								
1987	5	:0	0				1	8	0								
వరకు.	4	9	Ó				1	0	0								

## 6 వ (పళ్_{స్తి}. నె 43 రు, రాయవారిప**ై** (గూపు.

ఫసరీ.	డి మేండు.	క ను	⊏യ.	కం	ostr.	ఫములు చేయ బ <b>డి_{న 'ను}ాట్లు.</b>	<b>ਛਾ</b> ਂ.
(1)	(2)	(	8)		(4).	(5)	(6)
• •	ထာ. မ.		ં હ.	ై. రూ	. ່⊌∙ _3.	•	ത്. എ. ആ.
			43. 🔻	က္တားစီရစ္က ₍	ానుం.		_
1837	2,442 1	4 2,338	0	2 104	1 2	•••	•••
1838	2,480 7	10 2,455	13	4 24	10 9	•••	0 0 9
1889	2,630 2	5 2,598	5 1	11 36	12 6		
1840	2,810 10	4 2,854	5	4 56	5 0	***	
1841	2,750 18	11 2,712	4 1	0 38	9 1	***	
1842	2,588 11	11 2,531	2	۶ 57	9 3		• • •
1343	2,542 11	6 2,490	12	1 51	9 0	•••	0 6 5
1844	2,847 2	0 2,261	10	7 83	2 2	•••	52 5 8
1345	2,716 1	8 2,433	14	4 23	13 2		258 6 2
1846	2,725 1	6 105	8 1	.1	•••	•••	2,619 13 7

8 వ (పశ్చ.

నె 43 రు, రాయవారిప౭ై (గూఫు.



9 వ (పశ్చ.

నె 43 రు, రాయవారిపల్లె గ్రూఫు.

မှန်စ စဦ	స్టం.	ఫారాన్లు ఫి్జుర	మొక్క రోట్లు.						
రిజర్వు.	<del>ల</del> ్ రిజర్యు.	మేకకు.	వంట చేరుకు.	සාරානු ಆಟ	<b>5.</b>	యిశర వాస్తుత్రలు.	ఆడవి తీర్వలు వాసూలు చేయం పద్ధతి.		
(1)	(5) ₂	(8) దా. ఆ. పై.	(4) రూ. ఆ. పై.	( ⁵ ) రూ. ఆ.	<b>.</b> 3.	(6) మా. అ. పై	(7)		
		_	43. <del>రా</del> యవారి	పల్లె ( గామం.		_	, i		
				හරයි 1	Ē		•		
2114 2 4	•••	***		06	0	•••	***		
(unreserved)	١.								

10 వ (పశ్వ.

నె 48 రం, రాయవారిపల్లె (గూరు.

		స్థాంత భూము			
ౌధింబరు, ౖనామం చేరు.			<del></del>	సూతనమా లేక పూరాతనమా.	నాయ్ల సంవా
_	నం∎.	పుంజ.	<del>తోటకా</del> డ్త్.	and pare.	దించినాను.
(1)	(2) 3.	(8) 2.	(4) 2.	<b>(</b> 5)	(6)

45. சாண்கா8வ்ஜ் குண்ட.

11 Q-PART IV-74

					1, [ ැට 24 රා, ි	క్షశ్న్ల 7. కావేటిగారిపల్లె							292
			సరాసరి.		<b>3</b>	4σχ9.		£ fr	ο <b>κ</b> ω.	4 4 K	1 1 1 1 1 1 1 1 1 1 1 1 1 1 1 1 1 1 1	S des des	
å	ౖనామం పేరు.	ಎಕರ್ ಲೆಕ್ ಕ್ಷಾ 1 ಕೆ	పి స్ట్రీక్షం.	వారం ోజుగా తండే. యెంత.	ా రేటు <b>డు</b> ంష్ గిర్మయించినది	San Age	జలాధారమలు.	idate Its.	కట్టా దార్లు యొంవరు. చ	కట్టాలార్ల్మింద పాగు చేయువా రెందరు.	కట్టాబాద్దు కీంద పాగ బడిచేయు బస్టేదం.	4 8 3 4 5 6 4 5 6 6 6 6 6 6 6 6 6 6 6 6 6 6 6	
න <b>ෙ</b> ග.	ŭ ◆	<b>ა</b> გე.		8 29 29	8				20 CB		<b>2</b> 3	fe vi	
′1)	(2)	(3): రా. ఆ. <u>పె</u> .	(4)	(5)	(6)	( ⁷ ) కాను.	(8)	(9)	(10)	(11)	(12)	(13) (14) &	EST.
2	హెమేటిగాి పల్లైగానుం. బేగ్ట్లు, నఁజ	34 2 0 29 0 0 26 4 0 21 7 0 18 8 0		•••• •		1 2	రామసముద్దం చె ర్వ. కౌంకటసముదం చెర్వు. కోనేటి చెర్వు.	వర్తి రాగ్త్రి కాన్స్త	450	80	25 0	ਨ <b>਼ਲ ਬਾਲੇ</b> 1 ਫ਼ੈ 15_0_0.	ESTATES LAND ACT COMMITTEE
2	చెన్ను పాటివారిపల్లె.	15 12 0 14 0 0	. 294 2 2	•	†	•	్ కాంక చేశ్వర స్వామి చెర్వు.	జాన్న, చెరుకు.					ACT
8	ವಿನ ಭ್ಯಾಮಿಕಡ್ಡಿಕಲ್ಲಾ.	18 9 0 11 6 0		1		8 4	తిక్షూఫురం చెర్వు. తిక్షూఫిరం చెర్వు.						COM
4	និម៌ មគ្គិ ភាពិជខ្លឺ	10 0: 0						,					LLIM
5	<b>ะ</b> อังอั	9 0 0										•	in H
6 7 8	పెదస్తామి రెడ్డిపల్లె పౌలకకంకులపల్లె కొమ్మ రెడ్డిగారిపల్లె ఫుంజ.	4 9 0 6 2 0 5 4 0				1 } 2							
,	గొట్టగుంటవారిశల్లె .	8 8 0 0 0 0 0 0 0 0 0 0 0 0 0 0 0 0 0 0	. 476 4 1			2 3 4 <i>1</i>	> మాన్న ం.	ig, Ta K, III S	•••	•••	•••	త్రంజు, కాణి 1 కి 8-9-0.	[Pulicherlapala

LANDHOLDERS' STA	ATEMENTS—PART	IV
------------------	---------------	----

Pulicheriapalayam]

**29**3

2 వ్రక్ష.

మామూలు తీర్వలు భట్ట్రపకారం శాస్స్తులుగాక వాసూలుచేయబడు ముతర శాస్స్తు. ₍గామం చే**డు**. పాలు. యే సెన్సు విజరం. <u>ము త</u>్రం. (1) (3) (4)(5) (2) <del>కావీటి⊼</del>ంకల్లె.

8 వ ్షశ్మ.

							_							
ామం <b>చేరు.</b> ఆయకట్టు.					ລັນ. 	భారవ 		<b>జలాఛా</b> రముల స్థి <b>తి.</b>	ము 8 వే (క	సంవత్స లలోగా సీకీగాను రయము మొత్తం	<b>a.</b>	ట్టాకు ర భం టే మున వి <u>సీర్</u> ణం	K-D.	
(1)	(2)	(	(3)			(4)		(5)		(6)		(7)		(8)
	, , ,	·				· ·	3.	( )		<b>ч.</b> 7	<u>s</u> .	( )		(-)
2	కావేటిగారికల్లె—													
	ామస్థము్ద్ర చె	54	6	12	964	1	3	నుమారు 400	400	0	0 1	2 13	8	•••
	ర్వు.							హాయ						, .
								లు <b>మరస్ప</b>						
								နှံ့ မယာ						
								±â.						
	వెంకళుసమ్ముడం	15	2	12	124	5	8	దుస్థితిలా లున్న		•••		•••		
	చెర్వు.							ది.						
	ోనేటి చౌర్యు	77	4	12	1,87	1 5	11	డిటా•.		144	10	3	12	••.
	್ಕೆ ವರ್ಡಕ್ಕೆ ಕ್ವರ													
	స్వామి తెరువు.	50	. 6	10	398	14	11	å65°€.		•••		•••		

డిటా•.

åls*.

89 13

33 18

తిమ్మాపురం వెరుఖ.

తిమ్హారెడ్డి శెరువు.

4 న (పశ్చ

2. కావేటి గారిపల్లె గామం.

సంవత్సరం—1914 వ సంవత్సరం మొదలు 1937 వ సంవత్సరం వరకు.

1908 മ റ്റമ്പ്റ്റ് സ്ഥാരം വിവുന്നു വരു വിവരം വിവരം വിവരം വിവരം വിവരം വിവരം വിവരം വിവരം വിവരം വിവരം വിവരം വിവരം വിവരം വിവരം വിവരം വിവരം വിവരം വിവരം വിവരം വിവരം വിവരം വിവരം വിവരം വിവരം വിവരം വിവരം വിവരം വിവരം വിവരം വിവരം വിവരം വിവരം വിവരം വിവരം വിവരം വിവരം വിവരം വിവരം വിവരം വിവരം വിവരം വിവരം വിവരം വിവരം വിവരം വിവരം വിവരം വിവരം വിവരം വിവരം വിവരം വിവരം വിവരം വിവരം വിവരം വിവരം വിവരം വിവരം വിവരം വിവരം വിവരം വിവരം വിവരം വിവരം വിവരം വിവരം വിവരം വിവരം വിവരം വിവരം വിവരം വിവരം വിവരം വിവരം വിവരം വിവരം വിവരം വിവരം വിവരം വിവരം വിവരം വിവരം വിവരം വിവരം വിവരം വിവരം വിവരം വിവരം വിവരം വിവരം വിവരം വിവരം വിവരം വിവരം വിവരം വിവരം വിവരം വിവരം വിവരം വിവരം വിവരം വിവരം വിവരം വിവരം വിവരം വിവരം വിവരം വിവരം വിവരം വിവരം വിവരം വിവരം വിവരം വിവരം വിവരം വിവരം വിവരം വിവരം വിവരം വിവരം വിവരം വിവരം വിവരം വിവരം വിവരം വിവരം വിവരം വിവരം വിവരം വിവരം വിവരം വിവരം വിവരം വിവരം വിവരം വിവരം വിവരം വിവരം വിവരം വിവരം വിവരം വിവരം വിവരം വിവരം വിവരം വിവരം വിവരം വിവരം വിവരം വിവരം വിവരം വിവരം വിവരം വിവരം വിവരം വിവരം വിവരം വിവരം വിവരം വിവരം വിവരം വിവരം വിവരം വിവരം വിവരം വിവരം വിവരം വിവരം വിവരം വിവരം വിവരം വിവരം വിവരം വിവരം വിവരം വിവരം വിവരം വിവരം വിവരം വിവരം വിവരം വിവരം വിവരം വിവരം വിവരം വിവരം വിവരം വിവരം വിവരം വിവരം വിവരം വിവരം വിവരം വിവരം വിവരം വിവരം വിവരം വിവരം വിവരം വിവരം വിവരം വിവരം വിവരം വിവരം വിവരം വിവരം വിവരം വിവരം വിവരം വിവരം വിവരം വിവരം വിവരം വിവരം വിവരം വിവരം വിവരം വിവരം വിവരം വിവരം വിവരം വിവരം വിവരം വിവരം വിവരം വിവരം വിവരം വിവരം വിവരം വിവരം വിവരം വിവരം വിവരം വിവരം വിവരം വിവരം വിവരം വിവരം വിവരം വിവരം വിവരം വിവരം വിവരം വിവരം വിവരം വിവരം വിവരം വിവരം വിവരം വിവരം വിവരം വിവരം വിവരം വിവരം വിവരം വിവരം വിവരം വിവരം വിവരം വിവരം വിവരം വിവരം വിവരം വിവരം വിവരം വിവരം വിവരം വിവരം വിവരം വിവരം വിവരം വിവരം വിവരം വിവരം വിവരം വിവരം വിവരം വിവരം വിവരം വിവരം വിവരം വിവരം വിവരം വിവരം വിവരം വിവരം വിവരം വിവരം വിവരം വിവരം വിവരം വിവരം വിവരം വിവരം വിവരം വിവരം വിവരം വിവരം വിവരം വിവരം വിവരം വിവരം വിവരം വിവരം വിവരം വിവരം വിവരം വിവരം വിവരം വിവരം വിവരം വിവരം വിവരം വിവരം വിവരം വിവരം വിവരം വിവരം വിവരം വിവരം വിവരം വിവരം വിവരം വിവരം വിവരം വിവരം വിവരം വിവരം വിവരം വിവരം വിവരം വിവരം വിവരം വിവരം

· ·		సoణ	e <b>.</b>					*	്വാരം.		<b>35</b> 5%.					
ිර්සා.	రేటు. వి.స్టీర్ల్లం. (1) (2)						 	స్టీక్లం.	්ර්දාං.		<b>ప</b> ్తిస్థం.					
(	(1)						(3)			4)	<b>(5)</b>		(6)			
రూ.	⊌.	፮.				రూ.	ಅ.	್ಷ.								
10	0	0	9	11	0	3	8	0	172	1 10		181	12 10			
9	3	0				3	0	0								
5	0	0				2	0	0								
4	9	0				1	8	ð								
						1	0	0								

6 వ (పళ్ళ.

			. e .					· · · .				\r •@ a3				
न <b>्छ</b> े.	్గామం చేరు,	భస్తులే.	డిమాండు.		వానూలు.			<b>మ</b> ుజ రా•		1375 HOMESA Aress.		r <b>š.</b> ģ		λξ β		
(1)	(2)	(3)	(4)		(5)			(6)		(7)	(	8)		(9)		
			రూ.	ಅ	. B.	రూ.	e.	್ತಾ.	రూ.	. e.	್ತಾ.		గూ	. હ.	<u>ਡ</u> .	
24	Э€		3,397	ይ	5	3,369	0	3	28	3	2	•••				
	<u>بر</u>	1338	3,480	4	9	3,423	1	4	37	3	5	•••		• • •		
	ड <b>ेडी भे</b> डि भेडि थे	1339	3,591	14	11	3,553	6	5	28	8	6	• • •		· <b></b>		
	þo	1340	3,742	14	5	3,309	2	5	33	12	0	•••				
		1341	3,725	3	9	3,673	2	11	<b>5</b> 2	0	10	•••				
		1342	3,691	8	3	3,662	0	11	29	7	4	•••	•			
		1343	3,604	4	3	3,497	0	11	25	8	4		81	11	0	
		1344	3,609	0	8	3,442	15	8	25	14	6		140	2	6	
		1345	3,803	5	1	3,345	0	4	20	8	4	***	4 37	12	5	-
		1346	3,745	15	10	1,447	13	-3				. •••	2,298	2	7	

Pulicherlapalayam]

ప్ప.

295

ఫారౌన్ము ఫీజు యెట్లు రేటు. **ဿ**ခ်ၓ వంట వేరు కులు. **ఆకు**. (1) (2) (10)(5) (8) **(4)** (6) (8) బండి 1 కి. 156 8ಕುತ್ತ.

10 వ (పశ్చ.

Roman.	_! గామం ెప్ <b>రు.</b>	<del>ග්</del> 	ాంత భూము <b>ల</b> ——	».	సూతేనము గానా లేక పురాతనము	ಯಲ್ಲಾ ಸಂಕಾ	చరా.
	(,,,	ನಂಜ.	పుంజ.	తోట	স্কু-	దించిన ది.	
•		•		కా}ార్•			
(1)	(2)	(3)	(4)	(5)	(6)	(7)	(9)
\$	ూ వేటి⊼ారిపల్లె.	•••	•••	• • c	•••	•••	• • •
	II Q—PART	r IV—75					

			1, 7 వ (వశ్ర సె 48 రు, ఎల్లంకీ జారికి?		
		లేర్వ <del>-రే</del> ట్లు.			
ė	ౖామం పేరు.	ఎకరా 1 కి లేక కాడి 1 కి ఏ స్ట్రీర్లం.	arcc dewn هوه التاريخ التاريخ التاريخ التاريخ التاريخ التاريخ التاريخ التاريخ التاريخ التاريخ التاريخ التاريخ التاريخ التاريخ التاريخ التاريخ التاريخ التاريخ التاريخ التاريخ التاريخ التاريخ التاريخ التاريخ التاريخ التاريخ التاريخ التاريخ التاريخ التاريخ التاريخ التاريخ التاريخ التاريخ التاريخ التاريخ التاريخ التاريخ التاريخ التاريخ التاريخ التاريخ التاريخ التاريخ التاريخ التاريخ التاريخ التاريخ التاريخ التاريخ التاريخ التاريخ التاريخ التاريخ التاريخ التاريخ التاريخ التاريخ التاريخ التاريخ التاريخ التاريخ التاريخ التاريخ التاريخ التاريخ التاريخ التاريخ التاريخ التاريخ التاريخ التاريخ التاريخ التاريخ التاريخ التاريخ التاريخ التاريخ التاريخ التاريخ التاريخ التاريخ التاريخ التاريخ التاريخ التاريخ التاريخ التاريخ التاريخ التاريخ التاريخ التاريخ التاريخ التاريخ التاريخ التاريخ التاريخ التاريخ التاريخ التاريخ التاريخ التاريخ التاريخ التاريخ التاريخ التاريخ التاريخ التاريخ التاريخ التاريخ التاريخ التاريخ التاريخ التاريخ التاريخ التاريخ التاريخ التاريخ التاريخ التاريخ التاريخ التاريخ التاريخ التاريخ التاريخ التاريخ التاريخ التاريخ التاريخ التاريخ التاريخ التاريخ التاريخ التاريخ التاريخ التاريخ التاريخ التاريخ التاريخ التاريخ التاريخ التاريخ التاريخ التاريخ التاريخ التاريخ التاريخ التاريخ التاريخ التاريخ التاريخ التاريخ التاريخ التاريخ التاريخ التاريخ التاريخ التاريخ التاريخ التاريخ التاريخ التاريخ التاريخ التاريخ التاريخ التاريخ التاريخ التاريخ التاريخ التاريخ التاريخ التاريخ التاريخ التاريخ التاريخ التاريخ التاريخ التاريخ التاريخ التاريخ التاريخ التاريخ التاريخ التاريخ التاريخ التاريخ التاريخ التاريخ التاريخ التاريخ التاريخ التاريخ التاريخ التاريخ التاريخ التاريخ التاريخ التاريخ التاريخ التاريخ التاريخ التاريخ التاريخ التاريخ التاريخ التاريخ التاريخ التاريخ التاريخ التاريخ التاريخ التاريخ التاريخ التاريخ التاريخ التاريخ التاريخ التاريخ التاريخ التاريخ التاريخ التاريخ التاريخ التاريخ التاريخ التاريخ التاريخ التاريخ التاريخ التاريخ التاريخ التاريخ التاريخ التاريخ التاريخ التاريخ التاريخ التاريخ التاريخ التاريخ التاريخ التاريخ التاريخ التاريخ التاريخ التاريخ التاريخ التاريخ التاريخ التاريخ التاريخ التاريخ التاريخ التاريخ	సాధారణము శ్రీ సాధారణము శ్రీ జలాధారములు. గాసాగుచేయం శ్రీ పైర్లు. ధైక్	1508 35 35 50 50 50 50 50 50 50 50 50 50 50 50 50
30808	*	ðσς.		В 59	Serveral Serveral Serveral Serveral Serveral Serveral Serveral Serveral Serveral Serveral Serveral Serveral Serveral Serveral Serveral Serveral Serveral Serveral Serveral Serveral Serveral Serveral Serveral Serveral Serveral Serveral Serveral Serveral Serveral Serveral Serveral Serveral Serveral Serveral Serveral Serveral Serveral Serveral Serveral Serveral Serveral Serveral Serveral Serveral Serveral Serveral Serveral Serveral Serveral Serveral Serveral Serveral Serveral Serveral Serveral Serveral Serveral Serveral Serveral Serveral Serveral Serveral Serveral Serveral Serveral Serveral Serveral Serveral Serveral Serveral Serveral Serveral Serveral Serveral Serveral Serveral Serveral Serveral Serveral Serveral Serveral Serveral Serveral Serveral Serveral Serveral Serveral Serveral Serveral Serveral Serveral Serveral Serveral Serveral Serveral Serveral Serveral Serveral Serveral Serveral Serveral Serveral Serveral Serveral Serveral Serveral Serveral Serveral Serveral Serveral Serveral Serveral Serveral Serveral Serveral Serveral Serveral Serveral Serveral Serveral Serveral Serveral Serveral Serveral Serveral Serveral Serveral Serveral Serveral Serveral Serveral Serveral Serveral Serveral Serveral Serveral Serveral Serveral Serveral Serveral Serveral Serveral Serveral Serveral Serveral Serveral Serveral Serveral Serveral Serveral Serveral Serveral Serveral Serveral Serveral Serveral Serveral Serveral Serveral Serveral Serveral Serveral Serveral Serveral Serveral Serveral Serveral Serveral Serveral Serveral Serveral Serveral Serveral Serveral Serveral Serveral Serveral Serveral Serveral Serveral Serveral Serveral Serveral Serveral Serveral Serveral Serveral Serveral Serveral Serveral Serveral Serveral Serveral Serveral Serveral Serveral Serveral Serveral Serveral Serveral Serveral Serveral Serveral Serveral Serveral Serveral Serveral Serveral Serveral Serveral Serveral Serveral Serveral Serveral Serveral Serveral Serveral Serveral Serveral Serveral Serveral Serveral Serveral Serveral Serveral Serveral Serveral Ser
ින් (1)	(2)	(8) (4) రూ. ఆ. పై. కాణి.	(5) (6) (7) ఈడు. జాగం	ైర్లు. నెక్ క్రీ క్రీ (శ్ర) (9) (10)	(11) (12) (13) (14)
-89 Ag	్లంకివారిమల్లె నం ఈ.:		- · 1 1	ెనంక _్ టాయుని చె చెరుకు, రాగ, )	_
		15 10 0 21 6 0	3 1 2 2 2 2 2 3 2 3	నెంక్ట్రూయని చె చెరుకు, రాగి, ర్వు. వరి, మఖ్య 64 లు.	5 4 0 4 0 0
	٠	17 2 0 15 12 0 81 13 0	<b>3 %</b> )	: ·	
		16 0 0 11 6 0 9 8 0	· -		,
	ఫృంజు.	14 0 0 4 10 0 2 8 0 126 11 0	1 07	స _{జ్ఞ} , శనగ,	•
		2	2 8 8 0 4 0	هو <b>ح، هم )</b>	•••
42 7	్ క్లాపాత్ర నంజ.	6 2 0 84 2 0 19 11 5	· · · · · · · · · · · · · · · · · · ·		
		15 12 0 5 0 0	3 1 1 2 2 9	వేశ్సహరికుంట చెరుకు, రాగి, } 86	

<b>\$</b> 0≅.	5 3 2 2 15	12 8 0 8	0 0 U 0	81	5 15	4		•••	1 4 8 2 2	0 0 0 0 1 2 } 4s	•••	సజ్జ్ల, శనగ, శ్ర ల్వ, జాన్మ.		•••	•••		Pulicheris- palsyam]
47 ఖంగాబహరిశలైనండి. భుంశం	9 80	0 0	0	19	19	0	•••	•••	1 1 4 2	2   48 1   0 0	మృకుంట.	వెరుకు, రాగి, } వరి, ఖ్రల్వ. }	17			•.•	n]
48 యల్లంకివారిశల్లె ఫుం	2 2 8	0 8 8	0	21	2	4	•••	•••	2		•••	హా <b>జ్ఞ, ఆరెక్,</b> } తార్వం సజ్ఞ, ఆరెక్, }		•••	•••	•••	LAN.
ಜಿ. 50 ದಿಗುವ ಬ್ಯ್ಯಾನಶಾರಿ	2 2 19	8 8	0 0	24	_	0		•••	<b>4</b> 2	0 }	•••	శ్రల్వ, వరి.	28	***	•••	***	рносрі
ម៍ថ្លី ≾0≊.	14 18 19 11	0 9 8 6	0 0 0						3 4 5 1		కమ్మ చెర్వు, వెం కటసమ్ముడం చె ర్వు, కఖిం <del>పూ</del> అకుంట.	వెరుకు, రాగి, వరి, త్రల్వ, శామఖ.	86	•••	•	•••	LANDHOLDERS' STATEMENTS-PART . IV
	9 8 9 4	10 12 8 9	0 0 0 0						Ţ	2 ]							EMENTS-
<b>ģ</b> 02.	12 1 1 2	4 0 8 0	0 0 0	71	14	0		••• 94	1	0		సజ, శనగ, } <b>అం</b> ద్ద, శర. }	* * *5	***	. • •	•••	−PART . I
51 గో పన్న గారిప⊋ నం ≋.	2 11 9 8	3 6 8 12	0 0 0	20	2	14	•••	•••	3 4	1 1 2 46	్ట్రికుంట.	<b>జెరుకు, రాగ</b> , )	*^				Ā
ఫుంజ.	12 3 2	8 8 12	0	96	9	12	•••	• • • •	4 : 2 : 1 : 3 : 4	$ \begin{array}{c} 2 \\ 1 \\ 0 \\ 0 \end{array} $		భర్తి, గౌణు గు, త్రల్వం గొజ్జు, శనగ, ]	79	***	• 4,4	•.•	<b>29</b> 1
	2	3	0						2 1	0	•••	త్రల్ప, వరి.	•••	***	••	ì	31

```
1, 7 వ (పశ్భ..... శేవను
                                                                                                                                                                                                                                                     సాగుబడిదార్లు కట్టాదార్త
కు ఇవ్వకడు పారాస్త్రతి
                                                                                             ಕ್ಟ್ರಂಡ್ರ
                                                      లిర్వ రేట్లు,
                                                                                                                                   to De Court of Kenton,
                                                                                                                                                                                                                                       పట్టాబార్ల (కింద సాగుటి
యు చెరుల బిస్టర్లం.
                                                                                                                యీ - రేటు ఎక్కుడు
యించినది.
                                                                                                                                                                                                            కట్టాచార్లు యాంచరు
                                       28 to 1 8
                                                                                             వారం చేటుగా
           ౖగామం పేరు.
                                                                                                                                                      జలాధారములు.
                                             ಲೆಕ
                                        ਝਾਫ਼ 1 ਫ਼ੈ
.
യൂരാല്
(1)
                                            తీర్వ.
                                                                                             (5)
                                                                                                                  (6)
                                                                                                                                    (7)
                                                                                                                                                                                                           (10)
               (2)
                                                                     (4)
                                                                                                                                                             (8)
                                                                                                                                                                                        (9)
                                                                                                                                                                                                                         (11)
                                                                                                                                                                                                                                     (12)
                                                                                                                                                                                                                                                                         (14)
                                                                                                                                                                                                                                                     (18)
                                            (3)
                                                                    Mobies.
                                                                                                                                 ఈడు. జ⁴గం.
52 పోచంవారితల్లె నంజ
                                                                    64 10
                                                                                                                                              1
1
1
                                                                                                                                                     వెంకటరెడ్డి శెర్వు,
ఫల్లారెడ్డి కుం
ట.
                                             12
                                                                                                                                              2 2
                                                                  128
                           ဆုံ္မွာ
```

palayam]

# 3 & 25 %. ந 48 **ல் ఎ**ஜಂకೆಪ್ 8 த்த

		-బె <b>ర్య</b> శ		తర జలాఇ కీర్లు	နာင်ဆ		జ <del>లాధార</del> ం	10 సంవత్సర ములకులానా	పట్టా బ	ණ ට , මේ දී	^{సుచ్చి} జీ	
	ైనామం చేరు.	<del>ಎ</del> ಯ್ಮಾಕ್ಕೆ	<u>.</u>	9	స్తు.	_	<b>♣</b> ∂.	ను 8 పే9కి గాను మయము చేసిన ముత్తం.		మునకి క్రిస్ట్మ్మ్మ్మ్మ్మ్మ్మ్మ్మ్మ్మ్మ్మ్మ్మ్మ్మ్		β (8)
(1)	(2)	(8) ఆరంగు		* ( రూ	(4) ⊌.	.⊒.	(5)	<b>(6)</b>	X6	(7) සො		(ŝ)
89	ెగెంటంకారిపల్లె <b>వెంక</b> ్షటాయాని ఛెర్వు.	12 4	8 ·	129	12	5	తెగిపో <b>ంజ</b> ళున్న జె.	•••	1	10	12	
42	వెగ్ల జారికుల్ల చేళ్ల జారికుంట కొ య్ను కాల్వ లు.	19 11	5	243	4	2	మంచి స్థితిలా ^శ ్ త్రన్న ది.		Ó	4	0,	
47	లు. బంగాతావాగిశల్లె శీశమృకుంటు.	4 6	12	79	0	10	డేటా•్.	• • •				
50	దిగుమూ ర్తి వారి పల్లె పాపమ్మ చెర్వు కింగుస్తనమ్మదం చెరుత్ర కులం పూలనుండి.	24 0	0	262	9	11	డిట <b>ే.</b>	•••	1	2	8	
51	గో పన్న గారిపల్లె ముష్పికుంట.	20 2	14	199	9	6	<b>&amp;</b> €5~••	***	G	4	0	
52	పోచంబారిచల్లే వెం కురెడ్డి చెరుత్తు, చెంగల్ రెడ్డి చె రుత్తు, ఫుల్లారెడ్డి	64 10	6	942	13	Q	డిటో.	<b></b>	4	9	8	
	కుంట.	Y					•	•		•	•	

4 వ (పళ్న. నె 48 రు ఎల్లంకేవారిపల్లె గ్రామం

		ż	_	1908 జ సంజత్సరః						ములా నుండు భట్టాకు యిచ్చిన బంజరు భూములు.						
ૹ૽	د ولا	సంవశ్శరములు.		, aos.				****		4	08.	ల్లి టె				
Bonds.	وه <b>د</b> م			ъ́ъъ.		a	స్టీర్ణం.			-gen		వి కేస్టం.	ేకటు.	వి స్ట్రీర్ణం.	Ą	
(1)	(2)	<b>(3)</b>		(4)		(	(5)			(6)		(7)	(8)	(9)	(1 ⁰ )	
			రూ••	<b>u.</b>	3.	Xio	ාදාන.		రూ.	ಆ.	3.	<b>సం</b> క్రాలు				
48	೨೨,೦ಕಿಪಾರಿಸೆಕ್ಲ (ಸ್.ಪ.	1908 x possejom mase. 1987 x possejoms.	12 10 9	0 0	0 0	16	1	9	1 2 3	0	0 0	118 13 14	•••	•••		
	11	Q-PAR	T IV-	-76												

6 ఇ (ఇ_క్తా. నె 48 రు ఎల్లంకివారిపల్లె బ్రహం.

3000g.	π. τος τίδο.	భశాల్.	డిమాండు.	హాసూలు.	ముజారాలు.	లు చేయ బడిన సూట్లు.	చాశీ.	<b>Å</b>
(1)	(2)	(3)	(4)	(5)	(6)	(7)	(8)	(9)
			యా. ఆ. ై.	రూ. ఆ. పై.	రూ. ఆ. ౖా.		రూ. ఆ,	<u>3</u> .
48	_	1837	2453 15 1	2423 13 7	80 1 6		•••	
	المستشم	1838	2599 13 2	2574 15 8	24 13 11		•••	
	33	1389	2796 7 11	27,54 14 11	41 9 0		***	
	ξ	1340	2842 13 5	2800 8 7	42 9 10		***	
	9	1.841	2846 14 12	2787 12 7	<b>59 2 4</b>		•••	
	ريج	1342	2621 5 11	2602 6 7	18 15 4		4.4	
		1348	<b>2563 13</b> 8	2525 6 3	28 9 1		9 14	4
	e Se	1344	2490 8 11	2438 1 6	25 6 4		17 1	1
	en Si	1345	2686 0 7	2529 7 9	0 12 8 22	8 2 2	155 12	2
	್ರಿಕ್ ೧೯೩೩ ಕಿನ್ನಡ ಕ್ಷಾತಿ ಸ್ಥಾತಿ	1346	2691 12 11	1419 5 0	26	3 0 0	1272 7	11

9 వ (పశ్చ. నె 48 రు ఎల్లంకేవారికల్లె గ్రహాపు.

1.	. ୫୯୬ ଅ	స్తీక్లం.	V 100	ఫారెస్టు ఫీజా	•	باري دو .		
సెంబరు. [నామం జీరు.	రిజర్పు.	ఆకె-రిజ ర్వు.	ేమేశకు యెట్లు ౌరటు.	కంట చెరు కులకు యెట్లు - రేటు.	మడిఆమము యెట్లు కోటు.	యితర వాస్తే భుల కోటు.	ఆడివి లీర్వలు వాస్తు చేయా చివరం,	<b>మ</b> ా.
(1) $(2)$	(8) 2. 3.	(4) ⊋. ¯ã.	(5)	(6)	(7) రూ. ఆ. <u>ప</u> ై.	(8)	(9)	(10)
48 ఎల్లంకి వారిపు గూపు (1ూఫ	9441 4	50 25	,68 <b>7.2</b> 5 ဆု	 )	0 6 0	***	•••	బండి 1 కి.

10 వ క్షక్తే. నె 48 రు ఎల్లంకివారిపల్లె గూపు—పాఠగారువారి స్వంత భూములు.

ď.	్రామం చేరు.	: 	స్వంత భూములు.		నూతనమా లేక <b>పు</b> రా	. ఇంట్లు సంఖ	×۳.	
कुळ्ळू (1)	(2)	నంజ. (3) కా. పీ. కు.	(4)	తోట <b>క్కాలు.</b> (5)	e ε ε ε ε ε ε ε ε ε ε ε ε ε ε ε ε ε ε ε	దించినది. (7)	(6)	
42 48	వేళ్ళ వారికల్లె యల్లంకివారికల్లె.	2 4 0	3 6 4 4 11 <b>4</b>					
51 52	గో పన్న శారిపల్లె. పోతంవారిపల్లె	16 5 12	4 2 4		> స్టూతనము <del>గా.</del>	బ్మకయరీత్యా సంపాదింత		
	<u>കാട്</u> റ	25 9 4	12 3 12	· · · ·	j	బడినది.		

	åк.	ోకట్లు.							ar Kataasa	ने Xo Elosso	7 3 gg	Pulicheri palayam]
ౌకెంబరు, ₍ గామం చేరు.	35 to the state of the state of the state of the state of the state of the state of the state of the state of the state of the state of the state of the state of the state of the state of the state of the state of the state of the state of the state of the state of the state of the state of the state of the state of the state of the state of the state of the state of the state of the state of the state of the state of the state of the state of the state of the state of the state of the state of the state of the state of the state of the state of the state of the state of the state of the state of the state of the state of the state of the state of the state of the state of the state of the state of the state of the state of the state of the state of the state of the state of the state of the state of the state of the state of the state of the state of the state of the state of the state of the state of the state of the state of the state of the state of the state of the state of the state of the state of the state of the state of the state of the state of the state of the state of the state of the state of the state of the state of the state of the state of the state of the state of the state of the state of the state of the state of the state of the state of the state of the state of the state of the state of the state of the state of the state of the state of the state of the state of the state of the state of the state of the state of the state of the state of the state of the state of the state of the state of the state of the state of the state of the state of the state of the state of the state of the state of the state of the state of the state of the state of the state of the state of the state of the state of the state of the state of the state of the state of the state of the state of the state of the state of the state of the state of the state of the state of the state of the state of the state of the state of the state of the state of the state of the state of the state of the state of the state of	వ <u>స్త</u> ీస్తం.	జారం రేటుగా భంకే ఎంత.	యా రేటు ఎక్పుడు నిర్ణ యించినది.	భూమి యొక్క <b>గుణము,</b> తరగ <b>ి.</b>	జలాభార ములు.	పాథారణము గా సాగుచే యు పైర్లు.	కట్టూచారు యొందరు <b>.</b> బ	శుట్టాడార్ల్లో పాగ కారెందరు.	కట్టూడాన్న కొంద సాన చెతుల బిసీనం.	ಸ್-ಗೇವಿದೆದ್ದಾರು ಪಟ್ಟಾರಾಶ್ವರ್ಷ ಯುತ್ಯಬಹೆಸಿ ಸ್ವರ್ಗ್ಯಚಿ ರೇಜ್ಞ	s.o., T
(1)	(2) రూ. ఆ. <u>ప</u> ె.	(శి) గుంటలు	(4) &	(5)	(6) ఈడు. భోగం.	(7)	(8)	( ₈ )	(10)	(11) 3.	የ (12) ፚጉ.	(18) CANDE
<ol> <li>本別、着体的 「松下</li></ol>	84       4       0         82       0       0         83       12       0         29       8       0         29       12       0         28       8       0         27       9       0         25       8       0         21       9       0         18       12       0         16       4       0         16       8       0         15       12       0         14       0       0         18       12       0         19       0       0         17       8       0	293 7 7			1 1 1 2 2 1 3 2 3 1 3 2 4 1	మంచినీళ్ల మె ర్వ, జరభారా జులు మెగ్ను, చింతనూతి కాళ్వ, రంగ నాయకులు కంట, రెంబా నూతి కాల్వ, యగవభల్లపు కాల్వ, దిగవ శల్వ, దిగవ శల్వ, క్ల్లు శాల్వ, మలే, శ్వర స్వామి మెర్వు, క్ల్లు శ్వర స్వామి మెర్వు, క్ల్లు శ్వర స్వామి మెర్వు, క్ల్లు శ్వర స్వామి మెర్వు, క్ల్లు శ్వర స్వామి మెర్వు, క్ల్లు శ్వర స్వామి మెర్వు, క్ల్లు శ్వర స్వామి మెర్వు, క్ల్లు శ్వర స్వామి మెర్వు, క్ల్లు శ్వర స్వామి మెర్వు, క్ల్లు శ్వర స్వామి మెర్వు, క్ల్లు శ్వర స్వామి మెర్వు, క్ల్లు శ్వర స్వామి మెర్వు, క్ల్లు	*8, రాగి, చె ర్కు, ఆకు మిర్స.	595		•••	••	LANDHOLDERS' STATEMENTS—PART IV
	18 8 0 10 0 0 9 8 0											301

జరి వేడు 😘 చ

D
ER
32
Š
7
7
45
3
~7
Ś
Á
271
ñ
₹

•			38 do s o o o o o o o o o o o o o o o o o	జలాధారములు పేర్లు. ^		10 సంకర్భరము	နမ္မာ့ဗ်ာ လာပါရ		
P	n q—part iv—77	్రామం చేరు.	ೆ ಆಯಕ್ಟ್ಬು.	•న్ను.	జలాభారము స్థితి.	లుగా రివేరుకుగాను ్రభయముచేసిన మొత్తం.	్లు భండే సీటి మున క వి స్టేర్లం.	ಪ್ರ <b>ಶ್</b> ಂ	
		(2)	(3)	(4)	(5)	(6)	(7)	(8)	
ſ	• ,	, ,	- •	రూ. ఆ. సై.					
4		వర్లి వేడు ₍ గూళ్— మంచిస్త్లీ ఇెర్వు పరదరా జులు చెర్పు చింతనూ	56 15 <b>2</b>	821 4 7	మం <b>చీ స్థితిల</b> ే ఖ్రన్నవి.		•••	•••	
		తి కొల్వ. పొంశ్ <b>టాయుని చె</b> ర్వు, ది గమ చల్లవు కాల్వు, యొ గమ చల్లవు కాల్వ.	99 15 13	1,490 2 7	<b>&amp;</b> & <b>••</b> .	•••	•••	•••	
		రెండా నూతికాల్వ, రంగ నాయకులకుంటు.	21 14 12	481 2 8	āes.	<b>4.9</b> 14	• • •	••	
		మరో న్వరస్వామి చౌర్వు, దొనచింత చౌర్వు, తా టితో భుకొత్తాల్వ	75 7 12	916 5 7	డిటా•.	•••			
		\$ 600 B.o	89 2 0	484 5 8	ઢಿ <b>્</b> .	•••	4 + ÷	***	

కి ఇ (ఇక్షి.

4 వ డ్రక్నే. 1908 జ సంజత్సరం పట్టాకు యిచ్చిన బంజడు భూములు.

					- A	026700	- Co	, «Como o		
			ಸ <b>ಂ</b> ಜ	•			3	025.		უგგა. 
సంవత్సర	٥٥. <u></u>	ර්ඪා.		<u>వి స్ట్రీర్</u> ణం.	` (	ten.		ఖ స్ట్రీర్ణం.		රුද්
(1)		(2	1	_s (8)		(4)		(5)	(6)	
(-)	రూ.	<b>Y</b> .	<b>.</b> .	(-)		రూ. ఆ	<b>.</b> 73.	(-)	రూ. ఆ.	<b>.</b>
					;	వల్లి వేడు	<del>لة•</del> \$			_
1914 -		8	0	3 15	5	1 0	0	29 12	12	33 12
1837 ស		10	0			1 8	0			
	4 5	8	0			2 0 3 8	0			
	Đ	0	v			5 4	0			·
المسا	•					<b>6 వ</b> (వ			ಭಯಿಗೆ ವೆಯ	_
ఫసరీ.	డిన	ాండు	•	క స	<b>ுல</b> ,		250	ezor.	బడిన సూట్లు.	<b>v</b> š.
(1)	(	(2)		(3	)		(	(4)	(5)ຶ	(.6)
•	రూ.	`໌⊌.	₹.	రూ.	⊌.	<u>3</u> .	రూ.	<b>ყ. უ.</b>		obra e
					వ	బ్లి వేడు గ్ర	•			
1337	8,497	8	11	8,406	4	9	91	8 2	• • •	• • •
1338	8,621	13	3	3,585		10	86	9 6	• • •	1
1339	3,795	4	11	3,729	6 10	4 9 1		14 7	••	• • •
1340 1341	4,019 3,972	1 1	0 2	3,907 3,878	8	0	93	6 8 14 2	***	•••
1341	3,856	9	2	<b>3,</b> 773	7	4	78	15 7	•••	4 2
1343	3,840	0	4	3,746	6	5	66	8 0	•••	27 1 I
1344	3,616	5	6	3,506	7	0.	66	2 6	•••	23 12
1845	4,024	3	9	8,792	2	7.	60	15.11	•••	170 18
1846	3,855	9	1	702	7	6		• • •	•••	8,153 1
					8	 3 ລູເຮ	- ₹			
				రేట్లు.		, ,	, <b></b>	i	,	: -
	<u></u>			<u> </u>				<u>ر</u> د	කරුනම් රට	
i	≨oæ. ^			<b>නු</b> රු සැ		ð		~ <u>}</u> _5-	సాయముకా యే ఖాగము.	మ <b>ా</b> -
ప్రాక్టర్లం.	Total.	7	వి <u>సీర్</u> ణం.	- O duo	• 	<u>బ్రస్ట్రీర్</u> డం	•	ētw.	con the very	
(1)	(2)		(3)	(4)		(5)		(6)	. (7)	(8)
(-)	( )		\ \ \ \ \ \ \ \ \ \ \ \ \ \ \ \ \ \ \	ಪ <b>ಲ್ಲಿ ವೆ</b> ಚ್ಛುಗ			 : గామ	7 7		(. )
					•		-			
					9	<b>ಶ</b> (ಏಕ	a.			·
ఱ	ဆေး <u>ခ</u> ည်မှူတ				के	ారామ్లు ఫీజ	w.	ಕೄ ^{`-} ಕಟ್ಲು,		
	^						ـــ	<del></del>		ఆడవి తీర్వాతా
రిజర్వు.	₩F			ామేతకు.	వంకి	ట కెరుకు.	7	කාරාජු ಆಕು.	Qui e é	మానులు చేయు
_	8జరు (2	~		(3)		/4\			వాస్తువులు. (8)	చద <b>ు.</b> (7)
[C](1)	(2	)		(3)		(4)	8	( ⁵ ) (5, <b>4</b> , 3.	<b>(6)</b>	(*)
					<b>44.</b> 5	ల్లి వేడు ₍ గ		- , - , - ,		
4 000 4	9 11 4 94	ስድ =	. 0		~ ;	بب مرمد ∫ _{را}		0.60		
1,935-1	3_0 4,30	0-0	- 0	***		•••		0.00	•••	
						1.0 ສ ເ	_ รัช ั _ว เ	•		
				৵৽৹		ములు.	<del>ب</del> ي		· · · · · · · · · · · · · · · · · · ·	ه سه دنگ سه
ైనంఖరు,	్రామం చేరు	•		·	<u>_</u> _			<del></del> .	సూతనమా లేక శ్రాాతనము⊼ానా.	యట్లు సం <del>పా</del> దించినది.
	-		నం	e.	ఫుంజ			<del>გ</del> ენი.		
	(1)		(2	<u>)</u>	(3) 1 11	)	(	4)	(5)	· ( <b>6</b> )
<b>జర్లి</b> వేడు (	గూఫ్ .	• •	2	7 4	ı 11	12		•••	ఫారాతనము.	മുമ്തോ ത്യുക

1, 7 మ (పశ్చ. ఇ 60 రు జర్లి చేటివారిశరై.

	తీర్వ రేక్లు.		••			•	 •	T-N Jake	A No of other	5 server 6 350.	Pulicheria- palayam]
ోకింబరు, (గామం చేరు,	រន្ទ ១៩ ទោក 1 នី សក្ខិត្ត០. មិស្ន.	జారం రేటుగా భ్రావేం ఎంత.	యీ కేటు ఎక్బుడు విక్ణ యించినది.	భూమియొక్క గుణము, తరగతి.	genen-	పాజ్ఞారణము నా స్టాపువే యు పైర్లు.	6 కట్టాణార్లు <b>జెం</b> ందరు (	కట్టాడార్ల కీంద సే జారెందరు.	షట్టాడార్ల కొంద పే బ్యార్ట్లకు బ్యార్ట్లు	arkadark Bakkadark Fri	
(1)	(2) (8)	(4)	(5)	(6) ఈడు, భాగం.	(7)	(8)	( ⁹ )	(10)	(11)	(15)	(18 A)
62 ఇమెదికొండవారి పర్లైన <b>ు, కా.</b> 1 కి ాటు.	6. 2. Notice.  11 6 0 13 4 4  9 8 0  5 8 0  5 4 0  11 4 0  11 8 0  15 12 0  2 8 8  8 0 0  12 0 0		•••	2 1 3 1 8 1 4 1 5 1	తంఖళ్ల వాధి యే టి శాల్వలు,	వరి, రాగ్రిస్థాత్త్ర.	59	•••	•	•••	LANDHOLDERS' STATEMENTS
భుంత, <b>హ</b> ి. 1 కే 'రేయు.	1 0 0 57 1 8 2 8 0 2 8 0 2 0 0 8 8 0 4 8 0	•••	•••	4 1 1 0 2 0 8 0	•••	శేధిగ, కొజ్జి, భులక.	•••	•••		<b></b>	-PART. IX
64 పోటువడ్డుపెట్లె, నంజా కా. 1 కే ారేటు.	11 6 0 18 2 12 25 8 0 15 8 0 9 8 0 4 10 0 5 4 0	<b>400</b> ,	*** 2 %	4 1 2 1 4 1 4 1 1 2 1 1	పోటుజడ్డు శే ర్వులు.	ās-	24			•••	. 306

1, 7 వ (దశ్మం ఇం 60 రు వబ్లొవేటివారిశజై——▼మము.

నెంబరు, ౖ ామం	తీర్వ	రేట్లు. ^	బార <b>ి రేటు</b> గా	యా రేటు ఎక్క కి	<b>భూమి</b> యుక్ట్	. <b>జ</b> లా <del>భా</del> ర	సాధారణము గా సాగుచే	<b>8</b> 8.	S In Notice	s in the Lates	స్థ వట్టూ చారుతు సారాస్త్ర చేటు.	
ేసరు.	ఎకారా లేక కాని 1 కి తీర్వ.	ప <u>ి సీ</u> ర్ణం.	భు <b>ే</b> ఓ <b>ఎ</b> ంత.	ఎక్పుడు సిర్ణ యించినది,	గుణము, తరగతి.	<b>ము</b> లు,	యు పైర్లు.	కుట్టాడారు యెంవరు. బ	శుట్టాడార్ల కొండ వారుం <b>వరు</b> .	<u> సట్టాణార్ల</u> బ్రామాల్లు బ్రామాలు బ్రామాలు	సా <b>గుండి</b> చార్లు ఇక్వబితు స	. Tr.
(1)	(2)	(8)	(4)	(5)	(6)	(7)	(8)	(a)	(10)	(11)	↑? (12)	(18)
34. పోటువడ్డుచల్లె,	15 10 6	• • • • • • • • • • • • • • • • • • • •		\. \. \.	1 1		· · · · · · · · · · · · · · · · · · ·					
⊀ంజ, కా. 1	11 0 0	•••	***		1 1		•	• • •		***	• • •	. • •
క్తి రేటు—	11 4 0											
శేవ <b>ము.</b>	2 3 0											
	1 0 0											
	10 5 0				•							
	15 12 0											
ঠা⊙েజ, চ⊽. 1 §	1 8 0	25 9 12	• • •	•••	4	•••		•••	•••		***	•••
ారేటు.	3 0 <b>0</b>				4							
	1 0 0				4 2							•
	2 0 0				4 1	•				•		
	3 8 0	-										
	1 12 0		.4	2.5						• *		
	<b>23 6</b> 0		•					-				
	5 7 0								:			
	2 10 0	<u>.</u>		2 4	_				~			
82 స. మేడికొండ	17 0 0	7 9 8		•••	2 !	తంబళ్ల వాని యో	స్ట్రగ్, స్ట్రక్ట్ల	10			•••	
వారిపల్లె, నంజ.	18 6 0				8 1	టి కాల్వలు.	వులవ.					
ਝਾ. <b>1</b> ਫ਼ੈ ਰੀ టා.	<b>3 6</b> 0	.*			2 1			•		÷		
వుంజ, కా. 1 కి	5 11 0	8 2 0	• • •		177		•••	• • •				

# 3 వ (పశ్వ. ానే 60 రు వాల్లి వేటినాం**రి**పల్లె.

ెసెంబరు. -	ౖూామం చేరు.		ర జలాధారములు. 	జలాధారము <b>లు</b> <b>స్థితులు.</b> . థ	10 సంవత్స రములులోగా ద్రాయముచేసి నాముత్తం.	భట్టా యిచ్చి భం ⁻ టే సీటి మునక వి <u>స్త్రీ</u> ర్లం.
(1)	(2)	(3)	(4) రూ. ఆ. మై.	(5)	(6) మా. ఆ. పె.	(7) 2•
62	ఇ. మేడికొండవారికల్లె న౦జ.	13 4 4	185 14 1	<del>'s''</del> °S	30 0 0	•••
62	<b>స.</b> మేడికొండవారి పల్లె.	4 7 8	67 11 8	డిటా	•••	. •••
64	పోటువడ్డువల్లె	13 2 12	134 0 7	<b>చెర్వ</b>	10 0 0	•••
57	్డా ^{ర్} • సాదుబ <b>ివారి</b> పల్లె.	8 4 8	24 8 0	డేటా	•••	•••
<b>6</b> 0	వల్లి వేటివారిపల్లె	14 8 12	52 14 10	కాల్వలు	•••	· • •
61	క్ <b>లి</b> బండ <del>చారి</del> పల్లె	15 0 12	49 0 0	డిట <b>ో.</b>	. •	. • •

# 4 వ డ్రూ స్థే.

## ೌ 60 ರು ಪ<mark>ಶ್ಲಿ ವೆಟಿಕ</mark>ಾರಿಕಲ್ಲಿ.

		1908 వ సంవత్శరముసండి కట్టాకు యిచ్చిన బంజరు భూములు.										
ెనెంబరు.	ామం ేపరు.	సంవత్సరం.	<u>۸</u> ۸	· ·	<b>5</b>	^ oæ.	ਡ	٠ ۲۶.				
		·	ేటు.	వి.స్టోర్ట్లం.	ేరటు.	వ <u>ి స్ట</u> ీర్ణం.	ිර්භා.	వ <u>ి స్ట</u> ీర్ణం.				
(1)	(2)	(8)	(4)	<b>(5)</b>	<b>(6</b> )	(7)	(8)	(9)				
			రా. ఆ.	ఎ.	రూ <b>. ఆ.</b>	۵.	రా. ఆ.	٥.				
60	వల్లి వేటిజారిపల్లె ౖ⊼ామం∙	1914 ముందలు 1987 దరకు.		•	1 8 1 0 2 0	8.00	. •••	3.00				

11 **Q—PART 1V—7**8

6 వ (పశ్న. \$ 60 రు కళ్లి వేటివారిపల్లె.

												ಾಶಿ ಕೆಯ	1
సౌంఖరు.	ైగాడం చేరు.	ళసరీ.	డిమా	ండు.	•	వాగ	హర్.		<b>25</b> 00	æ•••	•	 బడిన 	w s
245	40	<b>/</b> 8\					<b>.</b> .					నూట్లు.	
(1)	( ² )	(3)	(4	1)		•	5)		(	(6)		(7)	(8)
			రూ.	⊌.	<u>3</u> .	రూ.	မ.	₹.	రూ.	⊌.	₻.		రూ. ఆ.
60	వర్లి వేటివారి	1837	799	5	0	109	5	8				•••	•••
	ేపల్లె.	1338	820	7	3	171	5	8	2	15	11	•••	
	•	1339	868	6	5	2	0	0	10	7	10	***	
		1340	880	12	9	27	14	6	9	5	8	•••	• • • •
		1341	893	8	9	0	10	0	21	2	2	***	
		1342	894	2	9	86	5	9	24	0	7		• • •
		1343	900	10	8	9	0	0	8	12	2		
		1344	870	6	9				8	6	9		
		1345	925	3	1	1	15	9	14	4	9	•••	•••
		1346	933	9	1				9	18	11	•••	***

8 వ స్ట్రహ్మ. ఇ 60 రు వర్లి వేటిజారిశర్లె.

8.			_	ేరేట్లు.				sed Trees.	
දි දිංහරි.	జనాం ₍ గామం యొక్క పేరు.	· · · · · · · · · · · · · · · · · · ·	*.	<b>3</b> 02.		ಕ್ ಟ ಕ	₆ 5.	16 03 18 14	ಷ ರ್.
(1)	(3)	<b>వ</b> స్టేక్టం. ( ³ )	ేకటు. (4) రూ.ఆ.	စ <u>်စီ</u> ဗ္ဘဝ. (5)	ేటు. (6) రూ.ఆ.	బ్ స్టీర్ణం. (7) ఎ.	ేకుు. (8) రూ. <b>ఆ.</b>	6 a b c c c c c c c c c c c c c c c c c c	(10)
1	ఇ. వర్లి వేటివా రిశుల్లె.	• • •	4	•••	• • •	•••	•••	సగము.	•
2	ణ. కిల్బండవా రిశమై.	•••	•••	***	***	•••		సగము.	†
8	్యా ^క ి. సాదుబడి వారిశల్లె.	8 4 R	19 4	32 0 12	19 4		•••	• 00 0 0	‡

9 ສ ເສັ້ງ. నె 60 రు, వర్లి వేటివారిపల్లె.

ానెంబరు.	గామం పేరు.	<b>.</b>	డవి విస్టీర్ణం.	ఫార్వ్లు యొక్క ————	ేట్లు.	జార్వు ఆకు.	యిశర వస్తుప్రలు.	తీర్వలు వ ర్ <b>చేయు వ</b> ద్ద
	<b>.</b>	రిజర్పు.	ఆ౯ రిజర్వు.	ామేశకు.	్ వంట - చెరుకు.			essa essa
(1)	(2)	(8)	(4)	(5)	(6)	(7) ლ. ყ.	(8)	(9)
60	వర్లి పేటివారిశ ల్లె గ్రూఫు ఘొత్తం.	•••	2689 12 8	****	,••	0 6 noå 1 8.	•••	•••

## 10 వ ట్రహ్మ్. ఇ 60 రు వర్డి వేటివారిశల్లె.

		Ŕ	°ంత భూములు.		సూత్రమా	
ెనెంఖరు.	ైగామం చేరు.	నంజ.	130s.	తాట కా _{డ్} ర్.	లేక పూలా తనమా.	యెక్టు సంపాదించి నారు.
(1) 62	(2) ఇ. మేడికొండవారి పల్లె.	(3) 8 13 4	10 6 0	( ⁵ ) 	(6) 	(7) ౖశీపాళాగుమారికి స్వం తం పట్టా భూము లు.
62	స. మేడికొండవారి భర్లె.	0 11 12	***	•••	సూత్వ ము.	టాక్ స్ ఫరు రీత్యా టీ పారాగార్ జారి భార్యగారైన మం రా-రా-టీ మల్య మంగమ్మ నాయకు రాలుగారికి స్వంత పట్టా భూములు.
62	జ. మడికొండవారి శల్లె,	•••	0 6 0		•••	మ-రా-రా-(శి ఫుర్జె ర్ల వెంకటనరసించం రాజాగారి స్వంతం.
62	265⁴.	•••	0 7 0	•••	•••	్తీ ారామలింగక్షు వా యనివారి స్వంత కట్టా భాయులు.

## భులిచె<del>డ్లపా</del>ళెయం ఆఫీసుకు.

1988 జ నంగ ప్రక్రివ్ 16 జ లేదిగల ఆఫీసు నె 355 రు ఖర్హర్య బ్రహారం జాయించిన సంజాయిష్.

- 1. మాస్థవారి సాగుబడి లేదు.
- 2. ಆడుగులో విటా యిండ్లులో మురి స్థళము $oxtimes_{oxtimes_{oxtimes_{oxtimes_{oxtimes_{oxtimes_{oxtimes_{oxtimes_{oxtimes_{oxtimes_{oxtimes_{oxtimes_{oxtimes_{oxtimes_{oxtimes_{oxtimes_{oxtimes_{oxtimes_{oxtimes_{oxtimes_{oxtimes_{oxtimes_{oxtimes_{oxtimes_{oxtimes_{oxtimes_{oxtimes_{oxtimes_{oxtimes_{oxtimes_{oxtimes_{oxtimes_{oxtimes_{oxtimes_{oxtimes_{oxtimes_{oxtimes_{oxtimes_{oxtimes_{oxtimes_{oxtimes_{oxtimes_{oxtimes_{oxtimes_{oxtimes_{oxtimes_{oxtimes_{oxtimes_{oxtimes_{oxtimes_{oxtimes_{oxtimes_{oxtimes_{oxtimes_{oxtimes_{oxtimes_{oxtimes_{oxtimes_{oxtimes_{oxtimes_{oxtimes_{oxtimes_{oxtimes_{oxtimes_{oxtimes_{oxtimes_{oxtimes_{oxtimes_{oxtimes_{oxtimes_{oxtimes_{oxtimes_{oxtimes_{oxtimes_{oxtimes_{oxtimes_{oxtimes_{oxtimes_{oxtimes_{oxtimes_{oxtimes_{oxtimes_{oxtimes_{oxtimes_{oxtimes_{oxtimes_{oxtimes_{oxtimes_{oxtimes_{oxtimes_{oxtimes_{oxtimes_{oxtimes_{oxtimes_{oxtimes_{oxtimes_{oxtimes_{oxtimes_{oxtimes_{oxtimes_{oxtimes_{oxtimes_{oxtimes_{oxtimes_{oxtimes_{oxtimes_{oxtimes_{oxtimes_{oxtimes_{oxtimes_{oxtimes_{oxtimes_{oxtimes_{oxtimes_{oxtimes_{oxtimes_{oxtimes_{oxing_{oxtimes_{oxtimes_{oxtimes_{oxtimes_{oxtimes_{oxtimes_{oxtimes_{oxtimes_{oxtimes_{oxtimes_{oxtimes_{oxtimes_{oxing_{oxtimes_{oxtimes_{oxtimes_{oxtimes_{oxtimes_{oxtimes_{oxtimes_{oxtimes_{oxtimes_{oxtimes_{oxtimes_{oxtimes_{oxing_{oxtimes_{oxtimes_{oxtimes_{oxtimes_{oxtimes_{oxtimes_{oxtimes_{ontones_{oxtimes_{oxtimes_{oxtimes_{oxtimes_{oxing_{oxtimes_{oxtimes_{oxtimes_{ot{intimes_{ottimes_{ottimes_{ottimes_{ottimes_{ottimes_{ottimes_{ottimes_{ottimes_{ottimes_{ottimes_{ottimes_{ottimes_{ottimes_{ottimes_{ottimes_{ottimes_{ottimes_{ottimes_{ottimes_{ottimes_{ottimes_{ottimes_{ottimes_{ottimes_{ottimes_{ottimes_{ottimes_{ottimes_{ottimes_{ottimes_{ottimes_{ottimes_{ottimes_{ottimes_{ottimes_{ottimes_{ottimes_{ottimes_{ottimes_{ottimes_{i$
- 8. కట్టా మార్పులు ఆ సంవక్సరం దరఖాస్తులు శివా యి జమలు వీట్ల వివరం తెళియగల లెఖ.
- 5. పైమాయిషి తీర్వలో రూ. 1 కి ఆ 2 కు బ్రహారం వహెదేయదురియాతి ఆనియు బంజరు ముజారాలు యితర యితర ముజారాలు ఆన్నియు యిందులో శమవరచే లెఖ.
- 6. లీర్ప జా స్త్రీ, ఫసలీజా స్త్రీ తెలియగలది. యినాం భూ ములకు సార్కారు భూములకుమాడా పాళయం జలాధార ములకల్ల పారిన వాటికి లెఖ.
- 7. యినా**ం భూముల వివకాము యిత**ర చిల్లర ఇరుమా వర శొలయగల మిస్టరోనిగామస్ లొఖు.
- 10. మురి ఆసామికి సంబంధపడిన సార్కారు యినాం తరఖామ్లు శివాయి జమరీర్వ జ్నాస్తి వ్యవ్తి రియాటి

ల్యాండు రెవిన్యూ యీలాటివన్నియా యీ రెఖలో దాళి లై మొత్తం బేరీజు ఆభుమన్నది. యిదియే కట్టా అని శెక్స బడిన లెఖ.

- 10~(a) ವಧಿಕ್ ಯುನ ಕಟ್ಟಾಪಾರ್ಥ ವಿಷಯ ಮುನ ವಿಷ ರಂ ತರಿ ನ ಕಾ.
- 12. ౖ భరి ఆసామి యెస్టేటుకు చెల్లిందవలసిన బేరీజు నె 10 రు ౖ భకారం యిందులో భట్టా వారిగా మొత్తం బేరీజు తెలియగల లెఖ.
- 13. రయితులవల్ల రివిన్యూకు సంబంధపడిన యావత్తు  $6^4$ జావారి వాసూలు తండలు.
- 14. ము ఆసాము నె 12 ఈ చాఖ మ్రారం జేరిజు జెల్లు బాకి కొలయగల చెళ్ళి.
- 15. ెన 13 రు లెఖ భ్రాహారం గామవారి యురసాత్ లెఖ.
  - 20. వర్షములు కొలియచేయు లెఖ.

ఆనుభవ రికిస్టరు. —ఆనుభవరీత్యా పట్వాలు మార్పుకా వలసిన వాటి మార్పు ఆయినట్టిన్ని వివరం తెలియగల రిజి స్టరు.

ఈ యెస్టేటు ఆఫీసులా పై ద్రహరం లెఖలు వచ్చి యున్నది.

#### Memorandum by the Manager of the Raja of Panagal estate.

The Panagal estate consists of 21 ayan villages and 19 agraharams villages which once formed part of the Impartible Estate of Kalahasti. They were purchased in court auction in 1910 and in 1911 by the late Raja Ramarayanimgar. The zamindari of Kalahasti of which these villages formed part was permanently settled in 1802.

In these villages cash rents, waram and also fixed grain rents exist from time immemorial. The details of the rates under the three systems are given in this statement. Before and at the time of permanent settlement waram system prevailed in all the villages under which the zamindar's share was 50 per cent gross except in the case of Brahmin pattadars and relations of the Raja and some pettandars in which case alone the zamindar's share was slightly less than 50 per cent gross. I file old jamabandi tirwas of 1205, 1263 and 1271 of Chinna Anjimedu village as a sample. It will be seen from these that the zamindar and the ryot were sharing grain 50 per cent gross each. These records show that in fasli 1205, i.e., before permanent settlement and after that fasli up to fasli 1271 that system prevails. They also show that cropwar assessment also prevailed.

In some portions of the villages the waram seems to have been replaced by cash since and the cash rates fixed then on those portions have existed without any alteration till now side by side with waram system on the principle of 50 per cent gross in the remaining portion of the villages. I produce 2 F. account of Chinna Anjimedu village of fasli 1322 which shows that even in that year this 50 per cent gross share was taken by the estate. The Zamindar of Kalahasti was under the management of Court of Wards from 1899 to 1905 and the system was existing even during their management. Their system of management continues till to-day. There is no case in the estate of any enhancement of rent either before or after the Estates Land Act. A statement showing details of sales made by one ryot to another is also filed to show that the holdings are greatly valued.

Collection of rent.—There is no complaint in our estate about the transfer and separation of pattas. If the ryots apply it is done without delay. The remedies given by the Act for collection of rent are very defective being costly and dilatary. There is great difficulty experienced by the zamindars owing to want of sufficient and effective control over the village officers. Power to the landholder to invoke the provisions of the Madras Revenue Recovery Act will meet the situation effectively and satisfactorily.

Irrigation works.—Statements showing the number of tanks and other water sources together with the amounts spent and the nature of repairs are filed. There are important irrigation channels taken from the rivers Swarnamukhi and Rallakalva. The zamindar has regular establishment to look after the irrigation works.

Bought-in-lands.—The estate is experiencing great difficulty with regard to these lands. The zamindar had to buy the lands himself in rent sales since on account of the combination of the ryots there were none to bid. Even after the purchase the defaulters continue to squat on the holdings. The zamindar is not able either to get possession of recover rents. In many cases no doubt the lands were being given back to the pattadars on payment of arrears of rent and costs. An effective and speedy remedy to eject the squatter is necessary. Extension of the provisions of the Madras Land Encroachment Act may be suggested.

Forests.—There are no reserve forests in the estate. The ryots are allowed to take wood for agricultural implements and manure leaves and to graze their cattle in the forests attached to their villages free on permits granted to them on application. As regards other villagers the following fees are charged.

Firewood per 1 cartload—As. 12.

Firewood per 1 headload-6 pies.

For grazing cattle per head per year-2 annas.

For grazing goats per head per year-4 annas.

Accounts.—A list of accounts with their nature which are kept by the estate is appended.

Statement No. 6 (c) showing the maramaths done in various villages in Panagal Estate.

		Serial	number a	(1) od name	of the vi	llage.		Eithei	tani or ka (2)			In what ; epairs took (8)	year Diace.	Amount 5	pe <b>nt.</b>
_							Tank				1922			RS, A	
1 2	Punaba Do.	Ka	••		••	••	Do.	••	• •	••	1922	••	••		114 49
3	Do.	•	• •	• •		• •	Do.	• •	••	• •	1922	••	• •		8 3
4	Do.	• •	• •	• •	••	••	Do. Do.	••	• •	• •	1922	••	••		76
5	Do.	lea Cha	ruvutho	ttu Ka	ndrigai	••	Do. Do.	••	• •	••	1923 1925	• •	••		7 6
6	Punaba Punaba		ж <b>ит</b> чито			• • • • • • • • • • • • • • • • • • • •	Supplying	Channe	i	• • •	1927	••	••	19 1 482	23 69
8	Do.		• •	• •	••		Tank		٠.	••	1932	•••	••	48 1	
9	Do.	• •	••	• •		••	Supplying	Channe	l	••	1934	• •			2 4
10	Do. Chinna	4-11 34	radu	••	••	••	Tank Do.	••	• •	••	1937 1919	• •	• •		8 6
11 12	Chinns	Do.		•••	••		Do.	• •	• •	••	1919	• •	• •		9 5
13		Do.	••	••			Kaluju	••		• • •	1936	•••	••	43 1	
14		Do.	••	••	• •	• •	Tank	••	• •	• •	1937	••	••	122	īŏ
lő		Do.	• •	••	••	••	Do. Do.	••	• •	• •	1937 1937	••	• •		4 9
16		Do. Do.	• •	••	••	••	Do.	••	• •	••	1937	••	••	80 25 1	00
17 18		Do.	• • • • • • • • • • • • • • • • • • • •	•••	••	••	Do.	•••	• •	• • •	1937	••	• •		59
19	Ardalan	aitta P	uttur		••	٠.	Supplying	Channe	1		1923	• •	••		ŏŏ
20		Do.	••	• •	••	••	Do.	• •	• •	• •	1926	• •	• •		5 <b>9</b> .
21		Do.	••	••	••	• •	Bogada Tank	• •	• •	• •	1930 1931	• •	••		9 0-
22 23		Do. Do.	••	• •	•••	• • • • • • • • • • • • • • • • • • • •	Kaluju	• •	• •	••	1934	••	• •	37 <del>9</del> 562	2 0 7 0
24		Do.	•••	• • • • • • • • • • • • • • • • • • • •	••	••	Tank	••	• •	•••	1936	•••	••	10	0 0
25		Do.			• •	••	Supplying	Channe	1		1937			28	2 0
26	Pullur		• •	• •	••	• •	Channel Tank	• •	• •	• •	1923	••	٠.	66	8 10-
27	Do,		••	• •	••	••	лацк До.	• •	• •	••	1927 1927	••	• •	65	1 4
28 29	Do. Do.	• •		••	•••	•••	Do.	••	• •	• •	1929	••	••	744 57	3 O- 9 O-
30	Do.	• • •	••		• •	• •	Kasam	• •		•••	1936	• • •	• • • • • • • • • • • • • • • • • • • •	222	0 0
31	Do.	• •		••	• •	••	Tank		٠.	* •	1937	• •	• •	71	8 10
32	Do.			••	••	• •	Do. Do-	••	• •	••	1938	••	• •		3 1
33	Chinna	kanup: Do.		• •	••	• •	Do.	••	• •	••	1922 1923	••	• •	•	0 0
34 35		Do. Do.	••	• •	• • • • • • • • • • • • • • • • • • • •	•••	Do.	• •	• •	• • •	1923	• •	••	192 197	9 6 5 5
36		Do.		••			Do.				1923	• •	•••	-	4 9
37	-	Do.	••	••	••	• •	Do.	••	• •	• • •	1923	••	• •	186	6 0
38		Do.	••	• •	••	••	Do. Do.	••	• •	• •	1923 1930	• •	••	337	8 0
39 40	_	Do. Do.	• •	• •	••	• •	Thoomu	••	• •	••	1935	••	••	36 1 55	3 0
41	_	Do.	• ::	•••	• •	••	Tank	•••	••	• • • • • • • • • • • • • • • • • • • •	1936	• • •	• •		.3 9·
42	Madhay	ama la	٠.	• •	• •	• •	Do.	• •		• •	1927		••	191	1 6.
43	Do		••	••	••	• •	Do. Do.	••	• •	• •	1932	• •	• •	150	3 0
44	Do Do		•••	• •	••	••	Tank and	Thooms	• •	• •	1933 1937	• •	• •	5 1 12	0 0
45 46		•	••	•••	••	••	Tank		•	•••	1928	• • •	• •	160	8 6
47	Do.	•••	••	• •	• •		Do.	••		••	1936	• •	••	157	4 9
48		• •	••	• •	••	• •	Do.	• •	• •	• •	1937	••	••		l5 <b>9</b> -
49			••	• •.	••	••	Do. Do.	••	• •		1935 1936	• •	••		0 0
50 51	Do. Penum	allam	••	••	• •	• •	Kasam	••	• •	•••	1937	••	• •	23 20	9 11 0 0
52	Do.		• •	• •	••	• •	Do.		••	••	1937	• •	••	51 1	
			Venkatar	nma G	unta	• •	Tank	••	• •	••	1937	• •	• •		0 0
54			• •	• •	••	••	Channel Tank	• •	• •	• •	1922 1928	• •	• •		0 0
55 56		• • •	••	••	••	••	Do.	••	••	••	1932	••	••	229 330 J	5 9 3 5
57		• • • • • • • • • • • • • • • • • • • •	• • • • • • • • • • • • • • • • • • • •	•••	::	••	Do.	••	• •	••	1934	•••	• • •	19	4 0
	Kobak		••	••	••		Do.		• •		1918	• •	• •		3 3
59			• •	• •	••		Do.		٠.	• •	1931	• •	• •		4 11
60 61		• •	••	••	• •	• •	Do. Do.	••	• •	••	1931 1932	• •	• •	-	2 10 9 0
	Cherlup	alli	••	• •	••	• •	Do. Do.	• •	• •	••	1933	••	• •	41 469	9 0
63	Do.		•••	• • • • • • • • • • • • • • • • • • • •	••	• • • • • • • • • • • • • • • • • • • •	Do.	••	• •	• • •	1934	• • • • • • • • • • • • • • • • • • • •	• • •	123	7 0
64			••	• •	• •	• •	Supplying	Channe	1	••	1936	• •	• •	10	0 0
65			••	••	••	• •	Channel	• •	••	• • •	1923	• •	• •		3 3
66 67		eem.	••	• •	••	• •	Tank Tank's G	andi	• •		1937 1926	••	••		4 0 8 3
	Mattan		••	••	••	• •	Tank	andi	••		1936	• • •	• •		õõ
69	Do.		• •			• •	Do.		••	• •	1936	• •	••	19 1	1 1
70		• •	••	••	••	• •	Tank's Ga	ındi	••		1928	• •	••	23 1	
71 72		• •	••	• •	••	• •	Do. Tank		• •		1926 1931	••	• •		0 4 3 10
73		li	••	• •	••	••	Thoomu	••	• •		1936	••	• •		0 0
74				••	••		Tank			•••	1931	••	••	109 1	

### Statement No. 6 (a) showing the number of tanks and other water sources in Kalahasti taluk villages belonging to this zamındari.

8	Serial number and name of th	he villa	we.		Number of the tanks a	nd oth	or wote	P entitoes		Condition of
_	(1)		-5		Transport of pire wants a	(2)	OI WARE	· source	••	Condition of water sources,
					M) -1					(8)
1	Madhavamala village	••	• •	1	Tank named Lingalar	nma (	herna	u.	}	• • •
				1	Supply channel (Malle	maaı	iguj	• •		All in good condition.
	Marianaha millaga				A channel from kasus	TA		. • • •	ر	
ع.,	Merlapaka village	••	••	ð	another Come is	CBIIO	u Peac	ia chem	uvu	All in good condition.
					another Somanna	cutan	vu and	anot	ner	
2	Kobaka village			9	Ammavarigunta. Tanka				-	
•	MOUNTAIN VILLEGO	• •	• •		0	•	••	• •	ر	Do.
1	Nachaneri village			ĩ	~ ·	•	• •	• •	…	
-	Machadell Allinge	••	••	i	T) , ,	•	• •	• •	[	•.
				î	Supply channel from	h:::::	• •	••	}	Do.
	Vikrutamala village			i			• •	••	⊶. ₹	
.0	A 197 Greening Attiefe	• •	• •	i	Tank	a Albania	••	• •	٠٠ }	Do.
a	Penumallam village			i	Supply channel from Tank	tue m	ver	• •	ر	•
.0	renumanam vinage	• •	••		77	•	••	••	Լ	. Do.
~	Govindavaram village			1	AT 1	•	• •	• •	ر	
,	COAMORARISM AMBRE	• •	• •		T/	•	• •	• •	٠٠ ل	Do.
	26				Kasum kaluva	•	• •	4.	ر	Do.
	Marrimanda village	1	••	4	River supply channel		••	• •	• •	Do.
	Venkatammagunta vil	_			Tank	•	• •	• •	• •	Do.
	Panagal village	• •	• •		fn 1.	• •	• •	••	•••	
11	Ardalamitta Puttur	• •	• •		Tank	• •	• •	• •	<u>L</u>	Do.
30	70 1 1 1						• •	• •	ر ٠٠٠	
	Penkulapadu	• •	• •		Supply channel from		n	• •	• •	Do.
	Aravakothuru	• •	• •		Tanks	•	• •	• •	• •	Do.
	Cherlopalli village	• •	• •		77x 1	• •	• •	• •	• • • •	Do.
15	Yerpedu	• •	• •		Tank	• •	• •	• •	Լ	. Do.
÷				1		•	• •	• •	ر	
16	Chinna Anjimedu	• •	• •				••.	••	Լ	• • • •
4					Supply Channel (Mal)	imadi	ıgu)	• •	ړ	
,17	Punabaka village	• •	• •		Tank	•	• •	• •	1	===
						•	• •	• •	·· }	. Do,
<b>-</b> -				1	River supply channel		• •	• •	ر ٠٠ ا	
	Punabaka Thoorpu K		igai.		Do.			• •	•••	Do.
19	Pullur	• •	• •		Big Tank	•	• •	• •	1	
					Manchineela cheruvu		• •	••	· · · {	. Do.
					Supply channel from			• •	· · · (	<del>-</del>
					Supplying Kasum		• •		لٍ …	
.20	Kalavakooru		• •	1	Big tank	•	• •	• •	∫	Do.
				1	Narayana Reddi gunt	a		• •	{	
21	Chinnakanuparthi	• •			Tanks	•	• •	• •	}	Do.
				Ţ	Supply channel from	the ri	ver	• •	5	— - <del>-</del>

#### The accounts which are kept for revenue administration and the system of accounting.

#### Village Accounts.

- 1 Pymashi (a) Register which shows the different classes of lands held by ryots ryotwar with rates in the village and with extents.
- 2 No. I account showing cultivation of each ryot monthwar.
- 3 No. 2 account (adangal) which gives the complete information of the ryot holdings and the Ayacut of the village with rates, etc.
- 4 No. 2 (a) account showing the extent of land cultivated without the permission of the zamindlas called the (Uttarasivava).
- 5 No. 2 (c) account showing the fees collected from fruit trees.
- 6 No. 2 (f) account shows the grain income ryotwar according to the custom of the villages and the prescribed rates.
- 7 No. 2 (g) account shows grain rent such as fixed grain rents (maktha).
- 8 No. 3 Transfer of pattas of ryots.
- 9 No. 5 account gives the complete information of the waste (beedu) and savi remissions allowed by the zamindar (Vaja Patti).
- 10 No. 6 account showing the (cropwar assessment) theervajasti and faslijasti.
- 11 No. 7 account shows the inams jodi.
- 12 No. 9 account shows land cess calculated on the cash beriz and grain beriz.
- 13 No. 9 (a) showing the land cess amount calculated on inam tharam assessment.
- 14 No. 9 (b) account showing meras and rusums due to village officers.
- 15 No. 10 showing the dittam of ryotwar.
- 16 No. 10/2 Ryotwar odambadika.
- 17 No. 12 account showing the total beriz account ryotwar of the village.
- 18 No. 13 Village collection chitta of datewar.
- 19 No. 13 (a) Village collection chitta of grain.
- 20 No. 14 (a) Cash demand collection balance ryotwar.
- 21 No. 14 (b) grain demand collection balance ryotwar.
- 22 No. 15 3-mittances account from village.

Giral .

#### Account maintained in the Zamindari Estate office.

1 Taluk No. 15 account showing the demand, collection, balance of villagewar.

2 No. 12 account showing the beriz of the villagewar with all items.

- 3 Nagadu chitta (cash chitta) showing the amounts received from the villages.
- 4 Nagadu chitta (cash chitta) showing the amounts received from the villages for grain.

5 Expenditure chitta for cash.

6 Expenditure chitta for grain.
7 Suits register for suits filed in the Rent Court.

8 Decree register.

9 Suits register relating to the Civil Court.
10 Decree register of the Civil Court.

11 Distraint register showing the distraint made by the zamindar ryotwar.

12 Forest permit books.

13 Receipt books for the collection of rents issued to villagers.

- 14 Petition register showing the petitions received from the ryots.
  15 Subordinate register showing the correspondence of the subordinate officers.
- 16 General register showing the correspondence between the Government and the zamindar.

17 Darakast register.

18 Patta transfer register.

Statement No. 4 (a) showing the several patta lands sold by several tenants in several villages.

Name of the seller.	Name of the purchaser.	Date of sale.	Wet or dry.	Extent in acres.	Sale amount.	Assessment.
(1)	.(2)	(3)	(4)	(5)	(6)	(7)
	4	VIKRUTAMALA VI	LLAGE.	RA.	R5.	RS. A. P.
Appireddigari Mangamma.	Duvvoori Chenchurami Beddi.	••	••	••		••
Gost Chengamusa	6. Guanarama and another.  Landu Subba Reddi	19th April 1937 16th April 1937	. Dry	1.6 <del>1</del> 1.20	100 200	4 2 6 4 8 0
	·	HINA KANUPARTH	- · · · · - · ·	1 10		
Pachha Munisamy Nayudu.	Nayudu.	25th September 1987.		1.50	••	12 0 0
Sarvaraju Pattabhiramaiah.	Rajineni Ankama Nayudu and others.	9th August 1937 .	. Do	2.0	200	(Not wrillten)
	Wanaki Dawai Dadai	NACHHANERI VI				
Thondamanati Muni Reddi and another.		22nd July 1987		1-63	100	Koru.
NO. 44 NO. 44 NO. 4 NO. 4 NA.		ARAVAKOTTOOR V	TT -4	0.10		
Mappeti Muni Reddi	Mudali.	21st December 1936.	***	0.12	20	1 4 0
Arigonda Venkutasubbaya Mudali.	Chanuboyina Gangayya	20th July 1936 .	, <b>D</b> o	0-08	20	0 6 0
Arkadu Thayamma Mappeti Venkatesu Reddi	Thota Krishnamma Mappeti Venkatrama Reddi.	1st February 1937 6th October 1936	. Do . Wet and	1·33 0·88	250 100	10 0 0 (Not
and another.  Nagi,i Bullamma and another.	Divita Ramaswam Mudali.	27th April 1937	dry. Wet	0·73‡	200	written) 5 11 0
Nagiri Ratunyya Setti Nagiri Ratuavelu Setti	T. Desappa Mudali A. Kallappa Mudali	Do Do	. Do	0·51 <del>1</del> 0·57	100 100	$\begin{array}{cccc} 1 & 8 & 0 \\ 2 & 0 & 0 \end{array}$
		PERINDESAM VII	LLAGE.			
Bangarngari Pedda Battayya and others.	Shaik Khadir Husein Sa <u>hib</u> .	29th July 1936 .	. Wet ,.	4.00	190	Koru.
Telagapalli Venkatrama	Gartini Venkatakrishnayya.	30th July 1936 .	. Do	1.821	50	Koru.
Nayndu. Telagalapalli Vonkatrama Nayndu.	Gangayya	31st July 1936 .	. До	1-82	50	Koru,
Votti Dalayattugadu Manubolu Bojjayya Telagalapalii Vonkatrama	Bugga Venkatakrishuamma, Gangayya Bathayya	22nd December 1936. Sist July 1936 Do.	Do	0·32 1·60 1·00	25 300 100	1 8 0 1 4 0 0 14 0
Navudu.	T				100	0 14 0
N. Subbramanya Row	Kanta munisami Sotti	1st March 1937 .	. Wet and 0.73 dry. 3.82	4.55	600	6 0 £
Billa Subbayya	Billa Venkatayya.	YERPEDU VILL 27th May 1937	TETAN	1-131	200	5 10 9
K. Yellappa Nayudu	A. Ramakrishuayya Mudali.	lat May 1937 MADAVAMALA VI	. Do	0-65	40	1 8 0
Rawarawaka Audinara-	Graudey Venkatraya	28th July 1936	. Wet	0.25	100	0 5 8
yana Reddi. Bewamwaka Subba Reddi	Setti.	7th July 1987	. Do	0-85	<b>157</b>	8 0 0
and others.						#mpd: 0 5 0
Munagala Chengayya Setti. Nelavai Krishna Roddi and another.	Patnam Natesa Achari Eswarawaka Subba Reddi.	22nd July 1987 . 1st September 1937	Do	0·56 1-38	260 50	Koru.
Maram Reddl Chenga	V. Rangachari	Do.	Dry 2:46	4-68	300	<b>6</b> 0 e
Reddi another, Kapi Reddi Baugi Reddi and others,	Thatayya Kalva Muni Reddi,	4th October 1986	Wet 2.22 \ Dry 0.45 \ Wet 3.12	<b>3</b> -57	200	8 15 0
Biyyapu Poli Reddi	Do.	29th October 1937	. Dry 0-16 \	0-38	50	(Not
Biyyapu Sabbakka	Do.	Do ·	Wet 0.22∫ Dry	0-15	25	written) 0 3 0
Mile Annual IV along the con-		CHINA ANJIMEDU				
Thatayya Kalva Yerra Reddi and another.	Thatayya Kaiva Man- gamma.	4th March 1937 .	. Wet	2-46]	200	20 U 0
Bhovamagiri Pottamma A. Devaraja Mudali, Official Receiver.	Gurijala Chinnakkamma	2nd October 1936 12th February 1987	Do	0·80 0·50	200 340	(Not
Thatayya Kalva Ramakka, Mandera Venkata Muni BedA.		4th May 1937 . 23rd June 1937	Do	0-781 0-28	32 900	written) <u>.</u> Do. <b>6</b> 14 <b>9</b>
manufa 10						

Statement No. 4 (a) showing the several patta lands sold by several tenants in several villages—cont.

		arai vinages—con	ı.			
Name of the seller.	Name of the purchaser.	Date of sale,	Wet or dry.	Extent in acres.	Sale amount,	Assessment,
(1)	<b>(2)</b>	(3)	(4)	(6)	(6)	(7)
	CHINA A	NJIMEDU VILLAGE-	-cone.			
Pudi Pullayya Thatayya Kalva Ramakka,	Asadi China Munigadu Kannali Yenadi Reddi	29th June 1937 4th May 1937	Dry Wet	0-88 0-2 <b>‡</b>	100 100	(Not 1 4 )
Thatayya Kalva Ramakka,	Thatayya Kalva Peddi Reddi.	4th May 1937	Do	0.55	100	written) Do.
Do. Guntakinda Palii Ayyalu Reddi and another.	Vallamsetti Ramayya Thatayya Kaiva Lakshmu Reddi.	4th May 1937 29th July 1937	Do Do	0-25 0-91	100	2 8 ( 5 0 (
Thatayya Kalva Muni Reddi.	Thatayya Kalva Narasa Reddi.	29th July 1937	De	0.59	• •	Koru.
Tirumalasetti Chengayya. Thatnyya Kalva Narasa Reddi.	M. Erravadu Kannali Ellappa Beddi	14th August 1937 26th July 1937	Do	0.80	. 50 	0 5 1
Thatayya Kalva Muni Reddi.	B. Ramakrishna Reddi	21st October 1987	Do	0.68	100	2 1
Sani Venkata Seshama Nayudu.	Kobaku Munisami Achari.	4th November 1937.	Wet	1.35	100	Koru,
<u> </u>		A. PUTTUB VILLA	GB.			
Taniganti Alagar Setti	A. Venkatesam and another.	23rd September 1937.	Dry	0.70	200	1 12
Avisanigari Chenchu- narayanayya.	A. Jayaramayya	16th August 1937	Do	0.28.4	100	0 12
Taniganti Venkatesam Setti.	Taniganti Alagadri Setti.	23rd September 1937.	Do	0.35	200	0 14
Adanapattu Kalappa Beddi.	Nagari Vollemma	12th August 1937 PANAGALLU VILL	Wet	0-98	700	50(
Chenja Pedda Subba Reddi.	Sooragari Subbramanyam, Governor of Madras	17th March 1937	Dry	0.461	85	0 8 1
Raya Nimgar.		26th August 1987	Wet	1.85	••	Gift
Jaganuatha Mudaliyar	Sundararaja Ayyangar	23rd September 1937, KOBAKA VILLA	Dry GE,	1.72	••	
Moorithoti Pedda Muni	Mandem Venkata Muni Reddi.	****	Dry	1.21	32	2 8 0
Gadu, Chapala Chinna Venganna.	Pallendi Nayudu Appa Nayudu.	21st June 1937	Wet	0.94	50	2 0 0
	The same and	MERIAPAKA VILLA				4
Mandem Narayana Reddi.	Damenli Yellappa	24tb.April 1987	Dry 0.44 \\ Wot 0.82		300	8 10 🇯
Mandem Veerasami Reddi.	Somisetti Narasimhulu Setti.	28rd April 1987	wet.	1.51	400	18 18 💈
Mandom Adivi Reddi	Vayyala Chinna Narasa Reddi.	28rd April 1987	Dry and wet.	8.88	••	81 5 6
Mandem Venkata Krishna Reddi.	Mandem Subba Reddi	23rd May 1937	Wet	0.80		9 1 4
Mandem Venkatakrishna Reddi.	Noothalapathi Bathi Setti Noothalapti Bathi Setti	24th April 1937	Do	0.81	100	7 2 \$
Mandem Veerasami Reddi. Pramidi Sanka Rajah	Banda Ramalingajah Setti.	23rd April 1937 20th August 1937	Do Do	0·12 6·70	25 1,600	1 5 <b>9</b> ^
Amilneni Seshama Nayudu.		24th August 1937 A. PUTTUR VILLAGE	. <b> </b>	1.30	100	14 15 🙎
Dakshinadi Muna Sami	Puduru Baghava Beddi		 Do	0-16-₫	76	0 4 6
Reddi. Poola Pullaiah	Poola Munaswami Reddi.	18th December 1937.	Wet 0.35 }	0.42	200	280
Thonnati Nadipi Muni Reddi.	Thonnati Chinna Muni Reddi.	11th October 1987	Dry 0.70 f Do	0.09	35	0 8 0
<del></del>		INNA ANJI MEDU VI				
Poddi	Thathaikalva Gangi Reddi.	9th November 1937.	Dry	0.331	100	0 11 ۇ
Vallam Setti Narasalah	Mandem Venkata Muni Reddi.	•	Wet	0.27.	10	100
Kobaka Lakahmana Charl.	Kobaka Munasami Achari.	9th November 1987 VIKRUMATALA VILI		0.23.	100	2 8 0
Mekalajhuru Chinna Govin- dappa Mudali.	Kavali Venkatamuni Setti.	7th January 1938 PANAGAL VILLAGE.	Dry	1.861	200	5 4 <b>0</b> °
Ballsetti Sitaramayya	Bodda Gangi Beddi	11th April 1938	Wet	0-90	150	4 6 0:
Moppeti Chinna Muni Red	di Manduru Bathajah	AVA KÖTURU VILLA 11th April 1938	GE. Wet	0.25	50	2 0 0
and others.	A. PU	TTURU VILLAGE.				
Balisetti Sitaramayya Nattam Balamani Amma	Budda Gangi Reddi Budda Gangi Reddi	11th April 1938 Do,	Dry Do	0·20 0·78	150 <b>150</b>	0 8 0 1 14 0
		PANAGAL VILLAGE.				
Nattam Balamani Amma.	Budda Gangi Reddi	11th April 1938	Wet	0.814	150	200

# Statement No. 2 showing the various rates of rents of dry, wet and garden land of Kalahasti villages.

#### 1. ARDALAMITTA PUTHUR.

	Dry.			Wet.		Manavar	1.
Rates per acre.	Extent.	Assessment.	Rates.	Extent.	Assersment.	Rates. Extent.	Assessment.
**************************************	48.66 2.27 40.16 0.48 0.57 0.03	R8. A. P. 151 0 0 5 4 2 63 6 0 2 12 6 0 14 4 1 4 0  224 9 0	28. A. P. 10 13 0 8 4 9 3 1 6 6 6 3 1 6 7 4 0 11 9 8 6 7 2 5 12 10	Acs. 62-41 0-80 1-25 48-19 1-25 29-8 38-82 0-85 0-8 5-80 11-22	88. A. P. 674 13 0 6 10 4 3 13 11 209 4 7 3 13 11 210 )3 3 84 8 0	28. A. P. Acs, 0 13 9 0.63 1 1 6 8.47 0 13 6 0.33	BS. A. 7. 0 0 2 9 4 4 0 4 5
				188.98	1,200 11 11		

Statement No. 2 showing the various rates of rents of dry, wet and garder lands of Kalahasti villages—cont.

## 2. KALAVAKURU.

Dry.							Wet.								Manavari.							
Late p	er s (1)	cre.	Extent, (2)	<b>A</b> 888	88111 8)			Rate (4)		Extent.	Asses:	me 6)			Bat (7)	-	Extent.	Assessmen				
28.	٨,	P,	<b>≜</b> 08.	RS.	٨.	P.	RS.	٨.	P.	<b>≜08.</b>	Rs.	▲.	P.	B8.	▲.	P.	ACS.	B8. A.				
1	1	2	24.00	26	1	10	2	0	7	4.01	8	5	67									
ī	8	ō	0.80	1	3	3	2 3	8	0	0.40	1	0	0 j	ļ.								
ī	4	0	8.47	10	9	6	3	0	0	4.00	12	0	0									
ī	14	6	0.50	0	15	6	4 4 4	Ō	0	13.85	55	5	7	İ		•						
2	8	Õ	4.34	10	13	6	. 4	. 2	0	10.40	42	13	7	ĺ								
	10	2	0.15	0	6	4	4	8	0	13.50	60	11	9									
4	2	ō	5.14	21	2	4	5	0	0	4.50	22	8	6									
4	13	4	0.25	1	2		5	2	6	1.00	5	3	0 1	l								
5	Ō	Ö	4.89	24	6	8	5	10	9	5.76	32	д	2	1				•				
	13	9	0.06	0	5	3	6	0	O,	0.19	1	1	10	Out	of	146	721 acres	of total we				
M1 1 .	4	c :	tems relate	 to inum	. +37		on th	nto	lm					} II	na ara:	IV.	l·47∯ is ca	sh, 45'25				
LUG II	B-S-C	iour i	48,59	97	2	3	6	3	Ö	3.85	23	12	3	l "	0 · 0	••••						
			10,00			<u>`</u>	6	4	Ô	31.38	196	1	6									
							7	8	Ó	8.49	63	11	8									
							12	Ô	8	0.10	1	3	4	-								
		Dittar	n 45·25			aring	War	am	la.	nds shari	ng ha	lf	the									
		it, Re	. gross p	roduce	•									1								
023	3— A	-11.					•			146.72	526	7	8	ļ								
		-11.	. Kross b	104406	•					146-72	526	7	<del>, 8</del> ,									

### 3. CHINNA KANUPARTHI.

	o, omina materiali,
11 4 0 7 8 0 5 2 6 5 0 0 4 0 0 3 8 0 3 1 6 2 0 9 1 1 3 0 15 4	0-05
Dittam amount, Rs. 656-7-1.	4 8 0 3.00 13 8 1 2 8 0 0.80 2 0 0 2 2 6 0.08 0 2 10 43.53 waram tenure grain sharinghalf gross pro- duce.  80.40 568 0 8

#### . MERLAPAKA.

						. 4	. M	UE K	LAPAK	١.									
6 4 5 0 4 6 3 1 1 1 7 8	0 0 0 0 0	6·40 1·38 1·49 2·47 9·23 1·63	6 7	0 14 8 10 13	9 3 3 9 6 0	14 11 8 6 12	0 8 8 0 2 8	0 0 0 0 6 0	61·80 73·63 93.99 38·59 0·57 0·35	865 846 796 231 6	6 10 8 9 11 6	9 9 6 0	5	3 8 12 0	0 0 0 0	5.88 2.98 0.55 1.95 29.00	7 145	15 <b>6</b> 2	5 3 0 0
		28'60	82	9	6	8 10 7 6 5 4 4 3 5 5	6 0 8 4 0 8 1 10 0	3 9 9 0 0 0 3 6 0	1.45 6.91 21.65 10.00 4.14 2.35 1.36 11.97 0.67 2.18	12 69 162 62 20 10 6 37 3		0 6 3 6 9 9 9 9			_	40-36	168	2	9
Dittam Ra. 3,	beriz 978 <b>6-</b> 6,					3 8 7 7 3 1 2	12 8 8 8 0	0 0 0 0 6	12·67 23·65 23·83 7·04 30·00 0·67 3·78 433·25	47 201 178 52 90 0	8 13 13 0 11 7	6 9 3 0 0 9							

# Statement No. 2 showing the various rates of rents of dry, wet and garden lands of Kalahasti villages—cont.

						HANER		۸.								
1	Dry.			<b>0.</b> 1	A	Wet.		•	_			.34	anavari.			
Bate per sere.	Extent.	Assessment.		ates. (4)		Extent.	Assess: (5)			Bate (7)		E	rtent. (8)	Asses		•
BS. A. P. 7 8 0	Ã08. 5∙22	28. A. P. 39 6 0	15	`` <b>`</b> .	P.	`≜œ. 0.07	Ìs. I	A. 2	P. 0	18.	<b>A.</b>	P. 0	Aœ. 1.75	29. 8	9) 	•
8 4 0	0.43	2 11 3	12 10		0	1·38 9·50	17 95	6	3 6	2	2	0	38.38	95	15	4
_	5.65	42 1 3	7	8	0	1.25	9	9	0	_		ŏ	2·23 1·68	9	11 14	1 1
Dittam amount	<del></del>		6 1	4 14	0	0·50 0 <b>·4</b> 3	3 0	3 13	3 1			•	44.04	116	7	: 3:i
Rs. 285-6-8.						13-13	127	2	<u></u>	Out of	. 6	3· <b>4</b> 5	acres o	f was	1	
Waram lands	koru sha	ring system				39-28		-	_	CABIL	гец	lt Dr	vails in cres was	12.10		- :
***************************************			•			11-04				Syste	m		or off mer	SPITE BI	IBT I	Æ:
						63-45										
				6.	K	OBAKA.										:
0 11 0	2.05	1 6 7	1	4	0	0.53	_	10	8 7		_	0	1.50	1	1 <b>4</b>	8
$\begin{array}{cccc} 1 & 4 & 0 \\ 2 & 8 & 0 \end{array}$	3·50 8·50	4 6 0 21 4 0	2 3	2 12	0	29·34 0·50			0	2	2	0	0·90 2·30	2 4	4 )3	0 B
4 0 0 5 0 0	10·02 2·18	40 1 3 10 14 8	4	0 2	0	0·75 0·84	3 3	0 7	0 4	2 10 4 1		6	13·93 6·69		Ó	ě
	26.25	78 0 6	5 6	0 4	0	2·10 4·79	10 29	8 15	0	5 (	0	0	0.80	4	Õ	Õ
_			6	10 11	0	1·24 2·73	8 18	3	4			-	00.10			<del>*</del>
			7	0	0	8.63	60	6	8	}			26.12	80	14	7
			7	7 8	0	10·03 28·03	74 210	9 3	7 8							Ť
			8 9	0	0	73·34 2·80	586 25	11 3	7 3							
			9 10	9	7	2·55 17·86	24 178	7 9	8	Out of	.4	61.5	acres c	f tota	l w	eù
			11 12	4 8	Ŏ	26.43	297	6	0	2.58.5	5U 1	<b>acte</b>	rent p	revai) syste	16 ( 100), (	) <b>1</b> 1.
			12	12	2	17.60 3.90			0	221.7	3 A	ictes	•			
Dittam amount		•	15 21	0	0	4·45 1·00	21	12	0	ļ						
Rs. 2,102-9-4.			22	0	0	0.36	8	15	10	j						
							1,936	- 	_3 							
N.B.—The la	st nanja t Under gra	wo items in in waram 1	igaru b	ilme	ktl	1a rate a: 221-73	nd the	land	de a	re best	and	d fer	tile land produce	6,		: 1
	OHOR ST	one wording.	omuro.			461.53	TI COLITY II.	401	Bon	B 17811 fTF	g	LOBB	produce .	oi the	grai	n.i
																)   1
3 12 0	20.90	78 8 2	7.			NDAVAI 0-27		13	8							
3, 12 U	20-80	,,	•	Ŭ	Ĭ	5.60	grain	ren	t be	ing colle	cte	d at	9 thoom	s 8 mı	ınth	8.6
;	Fixed grai	in rent at	o	7		0.58	o ^F	юг <u>ј</u>	7 )	oı. grein p	or	 Boto				
Dittam amount			0	5	0	0.23	0	2	2 ∫	Out of	6∙6	8 ac	res of to	al we	t lan	ıd
Rs. 80-5-10 Rs. 0-5-8 putti	s of grain.					6-68				cash	rei	at pi	em on 6	on 0.2	7 ac	10
148, 0-0-0 passi	2 Oz Brassa		8. VI	CNK	TA.	'AMMAG	UNTA	١,			_					
3 12 0 Irugaru Bilmakth	5.78	21 10 9	7 3	8 12	0	13-88 8-61	104 32		11 10	1	<b>4</b> .	0	0.10	0	2	0
Dittam amount of			·		·	0 02	. 0-	•								
Rs. 158–5–6. <i>N.B.</i> —The al	ovementi	oned wet ra	tes are	reni	t fo	r double	crops.									
	_					JNÁBAK										
4 10 3	2.62	12 2 11	2	9.	3	6-65	17	2 7	4 1		8 1	0 6	60-0 <b>0</b> 13-71	30	0	0
5 1 6 5 2 6	3·78 8·31	19 7 8 42 13 7		2	0	2·36 2·00	9 8	4	0	1	4	0	0.80	15	0	6
9 0 0	0.26	2 5 5	5	0	0	14-45	72	4	0	50	0	0 .	0.08	4	0	<u>•</u>
												-	74.59	50	0	6
5 4 0 7 8 0	1·00 0·12	5 4 0 0 14 6	5 5	2 15	6 6	22·60 11·19	116 67	8 0	6	The la	st :	item	is a in	digo t	urf.	
• -	16.09	83 0 1														
Item 4, 6 are dou	ble crop.		6		0	63·50	381	0	0 6							
l to 6 lands are g	arden land	ds and very	6	4	0	2·50 3·70	15 23	7 2	0							
fertile.			7 8	14	9	6.68 2.00		5 13	7 6							
			9	0	0	5·19 183·86		11	10 <b>6</b>							

Statement No. 2 showing the various rates of rents of dry, wet and garden lands of Kalahasti villages—cont.

-		Dr <b>y</b> .		<b>Kalaha</b> sti	village wet.	8—cont.	W
	Rates per acre.	Extent.	Assessment.	Rates.	Extent.	Assessment,	Hanavari.  Rates. Extent. Assessment
	(1)	(2) A08.	(8)	(4)	(5)	(6)	(7) (8) (9)
	RS. A. P.	AVE.	15. A. P.	25. A. P. 9. PUNA	aœ. BAKA—	ES. A. P. Cont.	18. A. P. AOS. 28. A. P.
	Dittam amount			10 9 .9	30.50	323 9 5	Out of 509-80 acres of total wet.
	Rs. 5,231-9-5.			10 10 0 11 4 0	21·63 23·11	229 13 9 279 15 9	land cash rent prevails en 437-24 acres waram system on
				11 14 9 12 0 0	1.00° 0.80		72.56 acres.
				12 8 0 14 2 0	20.96 109.94	262 0 0	
				15 0 0	2-12	31 12 6	
				17 8 0	0·50 72·56	8 12 0 Koru half to	zamindar in the gross produce.
					509-08	<del></del>	
				10. MARRI	MANDA	<u>'</u>	
	3 2 0	3-00	9 6 0	8 10 4	7·19	26 3 4	) ·
	3 10 4 1 10 8	36·92 0·85	134 15 9 1 5 10	486	5∙03 3∙64	2 6 1 14 8 2	
	2 8 0	0.05 2.78	0 2 0	4 1 10	17·36 0·07	71 4 5	
	3 12 0 4 6 0	3.03	1 5 6	5 0 0	2.14	10 9 9	
	3 14 <b>3</b> 3 5 4	0·87 0·43	3 6 1 1 6 0	7 8 0 6 3 2	0-34 0-78	2 9 5 4 13 8	Out of 85-61 acres of total wet
	5 0 0 4 7 1	0·13 0·97	0 10 0 4 5 6	5 2 6 6 4 10	1.07 1.88	5 7 5 11 13 5	land cash prevails on 45-32 acres and waram on 40-29 acres.
	5 5 0	0.48	2 7 8	9 1 0	2.28	20 8 4	acros and watern on 10.25 series.
	1 4 0 . 0 10 0	3·13 0·32	3 15 2 0 3 1	7 11 9 2 8 0	0·35 1·48	2 10 2 3 3 10 10	·
	2	52.96	Í64 10 0	5 6 6 8 4 6	0:38 1:33	$\begin{bmatrix} 2 & 0 & 0 \\ 10 & 13 & 11 \end{bmatrix}$	·
						189 7 2	
_	Dittam amount		•		40-29		in the samindar gets only 0-9-6-
•	Ra. 354-2-4.		•		85-61	puttis of	paddy for every putti of gross
	•	• •	· .			to channe	The cycts have to perform repairs themselves therefore their share-
	•	•				- 4	more than half.
	8 12 0	34.34	128 11 8	41. PEN 3 9 9	UMALL 3.13	AM. 11,46	1 4 0 13.73 17 2 4
	5 0 <b>0</b>	5.45	27 3 2	3 12 0	0-94	3 8.0	•
	8 2 0 10 10 0	3.08 0.79	9 9 6 8 2 6	5 2 6 7 8 0	11·64 0·13		
	The lands in dry	lands are	allirugaru				•
	bilmakthan,	43.66	173 10 10	7 15 6 6 3 0	1·68 2·29		
			-	11 4 0 6 12 Q	19·88 10·97	223 7 10 95 14 3	,
	•	•	•	8 4 0	16.52	103 4 10	' "
		·		8.12 0	18:08	, 67 11 * 7	
				14 0 0 11 0 0	47·78, 40·59	•446 1 1	
٩,	Dittam amount Rs. 2,409-10-5			8-00 5-00	46-29 28-29	370 4 4 140 0 <b>5</b>	These items are varakarumaktha,
	•			• • •	<b>3</b> -2-0	2,208 13 0	Out of 275-29 acres of total wet
						2,200 13 · U	land 248-21 acres are cash and 27-08 acres of waram,
		•	Puttis	0 9 8	27.08	•	Koru. The samindar gets only
				•	275:29		the rate mentioned in rate column for every putti of
				10 1111		i Pasta	gross produce.
	3 6 10	194-36	666 5 2	1 4 0	RUTAM 0.69.	7 9 9	1 0 8 1.96 2 0 0
•	4 0 0 2 13 0	20·78 52·24	83 2 8 149 5 4	10 4 7 7 11 9	8·09 5·44	83 2 2 41 13 7	
	5 10 6 All the rates in th	5.83	32 13 8	11 4 0	2.00	22 8 0	•
	bilmakthas.			12 8 0	1-83		
		273-21	931 10 10	7 8 0 8 2 0	1·14 0·81	8 9 5 6 8 10	
				4 11 4 4 2 8	3·00 4·00	14 2 0 16 10 8	
				10 0 0	0.49	4 14 9	
				12 3 0 5 0 0	11·43 · 0·03	137 3 0	
						365 14 7	
				0 7 6	-13-28		Paddy.
				0 9 8 0 7 10	26·18 2·00	10 15 1 0 1 10	Do. Do.
	11 0	-PART IV	r				
	** A	KART IV	OT		•	•	

	Extent.	A seeds me	^	' B	ates		Extent.	Asses	emoi	_	Rates.	10	wtant	Ageoges	main &
	(2)	Assessme (3)			(4)		(5)	(	6)		(7)		(8)	Assessi (9	)
•	ACE.	IS, A.	P.							Ρ.	RS. A. P.		ACS.	RS.	A. P.
				100				·							
	7		» · •	ő	6	1 }	1-34	. 0	8		Grain.				
ount				5		_	6-54	34	8	9	Out of ]				
	paddy.		!	0		13 }		1	10	5	38.95	acre	s waram	24.56	acre
		*			10	5 }	4.38	11			and fix	xed	cash and	l grain	rent
		•		0	2	2	4.43	ŏ			Koru.				
		·		0	9	31	24.56				Zaminda	r &r	nd ryot s	hare 1	and
							58-10				2 111 6	A 000	produce.	,	
						•									
	-		13.	. ARA	VA	кот	HURU	VILL	$\mathbf{AG}$	Ε.					
l 6	39.55			8	4	0	6.14	<b>5</b> 0	8	0					
0 0	5·94			12	0	0	15.17			0	0 9	6	19.58	11	
			:		U	Ī		94		·	0 12	v			
					4 8			1 19		0			70.61	50 1	5 2
	53.47	172 6	6	6	8	0					Out of		7 acres c	of total	l we
	5			5		-	0.84	4	3	6	land o	ash	prevail	s on	50.5
·7.			e List	15	0	0	14.49							grain	ren
puttis of	l paddy.			0	7	104	2.72	·		<u> </u>	-				
	•			0	4	$5\frac{1}{2}$	6.79 (	Iduv	arl :	rate	s per acre		•		
		-		0	2										
						7			19	11			•		
				,			11.91	308	14	11					
				14. I	AN	IAGA	T AILI	LAGE	•						
0 (	1.85			3	6	0	0.76	2	9	2	0 13		111.44	82	8 .
93 16	22·71			.10	0	.0				9		11			0 (
5 2	1.98			4	0	. 9	0.55	2	3	5	0 12	9	6.40	5	1 '
1 B 3 0	83.17			2			0.36				0 13	<b>8</b>	10.19	4 1	0 - 8
. 0	9-00	11: 4	L n	7	4	0	8-91	64	10	0	:		160.27	109	3 5
2 0	11.51	43 3	3 0	4	6	6	0.93	4	1	0			100-27		
		0 1	. 10	Rice	m	ill.									
) ()	1.31	6 8	8			0	5·87			0			-		
) () I <del>m</del> n	0.46	22 5	6			•					Out of 3	32·6	4 acres c	of total	l we
	18-161	466 10	4		•						and fi	<b>xe</b> d	grain	rent	(i,e
		<del></del>		0	4	77.	0.15)				guthas	fix	ed grain	rent.	
	•	*		0	8	0 }									
-7.				. 0	4	2	} ""]								
grain.	-			.0	2	31.	0.71	Clare	ndo	n ir	idi <b>cates</b> g	rain	of gutta	ts,	
٠				0	4	- 0	ſl								
				U	1	172	1.01,								
					•		$32 \cdot 64$	183	2	1					
				٠			-	-							
			1	ő. PEI	K	ULA]	PADU V	/ILLA	GE	,					
3 5	5·83						1.44			8					
9 0	1.10	11	I 6	2	9	3	0.99	2	8	9					
0 0	2·35						5·13				•				
•	~ 11		. 1	3	12	0	0.81	3	0	9					
							4.11 2.25			9 6					
				- 5	0	0	3.81	19	1	0					
				6 6	8	0	2·95 9·8I		10 12	9 6					
				7			1.04	7	12	8					
								7,11							
				8	4	6	4·92 1·08		14	4					
			٠	8 9	4 0	0	1·08 1·43	8 12	14 13	4 2					
		N.		8	4 0	0	1.08	. 8	14 13 4	4 2 9					
	ount 0-5. puttis of 0 0 0 0 0 0 0 0 0 0 0 0 0 0 0 0 0 0 0	Count 0-5. Suttis of paddy.  1 6 39.55 2 0 5.94 3 0 3.15 3 0 3.48 3 0 1.35 53.47  Count 7. Duttis of paddy.  1 0 9.00 2 0 11.51 3 0 9.00 3 0 83.17 4 0 9.00 3 131 6 17.4 8 7.06 1 0 9.03 6 17.4 8 7.06 1 0 9.03 6 17.4 8 7.06 1 0 9.03 6 17.4 8 7.06 1 1.51 9 0 1.51 9 0 1.51 9 0 1.51 9 0 1.51 9 0 1.51 9 0 1.51 9 0 1.51 9 0 1.51 9 0 1.51 9 0 1.51 9 0 1.51 9 0 1.51 9 0 1.51 9 0 1.51 9 0 1.51 9 0 1.51 9 0 1.51 9 0 1.51 9 0 1.51 9 0 1.51 9 0 1.51 9 0 1.51 9 0 1.51 9 0 1.51 9 0 1.51 9 0 1.51 9 0 1.51 9 0 1.51 9 0 1.51 9 0 1.51 9 0 1.51 9 0 1.51 9 0 1.51 9 0 1.51 9 0 1.51 9 0 1.51	Count 0-5. suttis of paddy.  1 6 39.55 122 6 6 6 5.94 23 6 6 6 0 1.35 2 11 6 22.71 74 6 6 22.71 74 6 6 22.71 74 6 6 2 1.98 4 10 9.03 18 9 1 1 1 1 1 1 1 1 1 1 1 1 1 1 1 1 1	13. 13. 14. 15. 15. 15. 15. 15. 15. 15. 15. 15. 15	13. ARA  16. 39.55 122 6 0 8  10. 594 23 9 6 12  4 0 3.15 13 6 6 9  10 1.35 2 11 0 13  13. ARA  1 6 39.55 122 6 0 8  2 0 0 5.94 23 9 6 12  3 10 5 6 2  10 1.35 2 11 0 13  10 1.35 2 11 0 13  10 1.35 2 11 0 13  10 1.35 2 11 0 13  10 1.35 3 15.50 39 11 7 12  10 1.35 3 15.50 39 11 7 12  10 1.35 3 15.50 39 11 7 12  10 1.35 3 15.50 39 11 7 12  10 1.35 3 15.50 39 11 7 12  10 1.31 6 8 8 10 6 4  10 9.00 11 4 0 7  2 0 11.51 43 3 0 4  10 9.00 11 4 0 7  2 0 11.51 43 3 0 4  10 9.00 11 4 0 7  2 0 11.51 43 3 0 4  10 9.00 11 4 0 7  2 0 11.51 43 3 0 4  10 9.00 11 4 0 7  2 0 11.51 43 3 0 4  10 9.00 11 4 0 7  2 0 11.51 43 3 0 4  10 9.00 11 4 0 7  2 0 11.51 43 3 0 4  10 9.00 11 4 0 7  2 0 11.51 43 3 0 4  10 9.00 11 4 0 7  2 0 11.51 43 3 0 4  10 9.00 11 4 0 7  2 0 11.51 43 3 0 4  10 9.00 11 4 0 7  2 0 11.51 43 3 0 4  10 9.00 11 10 6 8  10 0 0 0 0 0 0 0 0 0 0 0 0 0 0 0 0 0 0	13. ARAVA  14. PAN  15. Page  15. A. F.  12. VIKI  17. 1  0 6  5 4  0 4  0 2  0 2  0 2  0 2  0 9  13. ARAVA  16. 39.55 122 6 0 8 4  16. 0 3.15 13 6 6 9 0  17. 13 6 6 9 0  18. 10 5 6 2 4  19. 0 1.35 2 11 0 13 8  19. 10 13 8  19. 10 13 8  10 15 6 2 4  10 1.35 2 11 0 13 8  10 15 6 2 4  10 1.35 2 11 0 13 8  10 15 0  10 185 7 6 9 3 6  10 4 0  10 185 7 6 9 3 6  10 2  11 10 10 10 0  12 10 10 10 0  13 15 0 0  14 PAN  15 0 9.00 11 4 0 7 4  16 0 1.51 43 3 0 4 6  17. 18 10 4 50 0  18 10 9.03 18 9 9 2 1  18 10 13 1 6 8 8  19 10 10 5 12  10 11 10 5 12  11 10 13 1 6 8 8  10 1 13 1 6 8 8  10 1 13 1 6 8 8  10 1 13 1 6 8 8  10 1 13 1 6 8 8  10 1 13 1 6 8 8  10 1 13 1 6 8 8  10 1 13 1 6 8 8  10 1 13 1 6 8 8  10 1 13 1 6 8 8  10 1 13 1 6 8 8  10 1 13 1 6 8 8  10 1 13 1 6 8 8  10 1 13 1 6 8 8  10 0 0 1 1 1 1 1 6 2 9  10 1 1 1 1 6 2 9  10 1 1 1 1 6 2 9  10 1 1 1 1 6 2 9  10 1 1 1 1 6 2 9  10 1 1 1 1 6 2 9  10 1 1 1 1 6 2 9  10 1 1 1 1 6 2 9  10 1 1 1 1 6 2 9  10 1 1 1 1 6 2 9  10 1 1 1 1 6 2 9  10 1 1 1 1 6 2 9  10 1 1 1 1 6 2 9  10 1 1 1 1 6 2 9  10 1 1 1 1 6 2 9  10 1 1 1 1 6 2 9  10 1 1 1 1 6 2 9  10 1 1 1 1 6 2 9  10 1 1 1 1 6 2 9  10 1 1 1 1 6 2 9  10 1 1 1 1 6 2 9  10 1 1 1 1 6 2 9  10 1 1 1 1 6 2 9  10 1 1 1 1 6 2 9  10 1 1 1 1 6 2 9  10 1 1 1 1 6 2 9  10 1 1 1 1 6 2 9  10 1 1 1 1 6 2 9  10 1 1 1 1 6 2 9  10 1 1 1 1 6 2 9  10 1 1 1 1 6 2 9  10 1 1 1 1 6 2 9  10 1 1 1 1 6 2 9  10 1 1 1 1 6 2 9  10 1 1 1 1 6 2 9  10 1 1 1 1 6 2 9  10 1 1 1 1 6 2 9  10 1 1 1 1 6 2 9  10 1 1 1 1 6 2 9  10 1 1 1 1 6 2 9  10 1 1 1 1 6 2 9  10 1 1 1 1 6 2 9  10 1 1 1 1 6 2 9  10 1 1 1 1 6 2 9  10 1 1 1 1 6 2 9  10 1 1 1 1 6 2 9  10 1 1 1 1 6 2 9  10 1 1 1 1 6 2 9  10 1 1 1 1 6 2 9  10 1 1 1 1 6 2 9  10 1 1 1 1 6 2 9  10 1 1 1 1 1 6 2 9  10 1 1 1 1 1 6 2 9  10 1 1 1 1 1 6 2 9  10 1 1 1 1 1 6 2 9  10 1 1 1 1 1 6 2 9  10 1 1 1 1 1 6 2 9  10 1 1 1 1 1 6 2 9  10 1 1 1 1 1 6 2 9  10 1 1 1 1 1 1 6 2 9  10 1 1 1 1 1 1 6 2 9  10 1 1 1 1 1 1 1 1 1 1 1 1 1 1 1 1 1 1	13. ARAVAKOT  14. PANAGA  15. 15. 0 0  16. 2 2 4  17. 1 1  18. 4 10  19. 5  19. 4 10  19. 5  19. 4 10  19. 5  19. 4 10  19. 5  19. 2 6  19. 2 6  19. 2 6  19. 3 15  19. 4 10  19. 10  19. 10  19. 10  19. 10  19. 10  19. 10  19. 10  19. 10  19. 10  19. 10  19. 10  19. 10  19. 10  19. 10  19. 10  19. 10  19. 10  19. 10  19. 10  19. 10  19. 10  19. 10  19. 10  19. 10  19. 10  19. 10  19. 10  19. 10  19. 10  19. 10  19. 10  19. 10  19. 10  19. 10  19. 10  19. 10  19. 10  19. 10  19. 10  19. 10  19. 10  19. 10  19. 10  19. 10  19. 10  19. 10  19. 10  19. 10  19. 10  19. 10  19. 10  19. 10  19. 10  19. 10  19. 10  19. 10  19. 10  19. 10  19. 10  19. 10  19. 10  19. 10  19. 10  19. 10  19. 10  19. 10  19. 10  19. 10  19. 10  19. 10  19. 10  19. 10  19. 10  19. 10  19. 10  19. 10  19. 10  19. 10  19. 10  19. 10  19. 10  19. 10  19. 10  19. 10  19. 10  19. 10  19. 10  19. 10  19. 10  19. 10  19. 10  19. 10  19. 10  19. 10  19. 10  19. 10  19. 10  19. 10  19. 10  19. 10  19. 10  19. 10  19. 10  19. 10  19. 10  19. 10  19. 10  19. 10  19. 10  19. 10  19. 10  19. 10  19. 10  19. 10  19. 10  19. 10  19. 10  19. 10  19. 10  19. 10  19. 10  19. 10  19. 10  19. 10  19. 10  19. 10  19. 10  19. 10  19. 10  19. 10  19. 10  19. 10  19. 10  19. 10  19. 10  19. 10  19. 10  19. 10  19. 10  19. 10  19. 10  19. 10  19. 10  19. 10  19. 10  19. 10  19. 10  19. 10  19. 10  19. 10  19. 10  19. 10  19. 10  19. 10  19. 10  19. 10  19. 10  19. 10  19. 10  19. 10  19. 10  19. 10  19. 10  19. 10  19. 10  19. 10  19. 10  19. 10  19. 10  19. 10  19. 10  19. 10  19. 10  19. 10  19. 10  19. 10  19. 10  19. 10  19. 10  19. 10  19. 10  19. 10  19. 10  19. 10  19. 10  19. 10  19. 10  19. 10  19. 10  19. 10  19. 10  19. 10  19. 10  19. 10  19. 10  19. 10  19. 10  19. 10  19. 10  19. 10  19. 10  19. 10  19. 10  19. 10  19. 10  19. 10  19. 10  19. 10  19. 10  19. 10  19. 10  19. 10  19. 10  19. 10  19. 10  19. 10  19. 10  19. 10  19. 10  19. 10  19. 10  19. 10  19. 10  19. 10  19. 10  19. 10  19. 10  19. 10  19. 10  19. 10  19. 10  19. 10  19. 10  19. 10	ACE.   NS. A. F.   NS. A. F.   ACS.   12. VIKRUTAMALA.   7	Acs.   16, A. P.   18, A. P.   Acs.   12, VIKRUTAMALA   continuount   7   1   1   1   34   9   0   6   1   5   4   10   6   54   34   34   10   2   6   6   10   10   10   10   10   17   1   1   1   1   1   1   1   1	ACB.   18. A. P.   18. A. P.   ACS.   12. VIKRUTAMALA   Cont.	AGS	ACK   18, A. P.   12, VIKRUTAMALA—cont.   7	ACE   18, A. P.   12, VIKRUTAMALA—cont.   12, VIKRUTAMALA—cont.   71   1   1.34   9   7   0   0   6   1   1.05   0   0   6   1   1.05   0   0   0   1   1   1   1   1   1   1	AGE   No.   No.   No.   No.   No.   No.   No.   No.   No.   No.   No.   No.   No.   No.   No.   No.   No.   No.   No.   No.   No.   No.   No.   No.   No.   No.   No.   No.   No.   No.   No.   No.   No.   No.   No.   No.   No.   No.   No.   No.   No.   No.   No.   No.   No.   No.   No.   No.   No.   No.   No.   No.   No.   No.   No.   No.   No.   No.   No.   No.   No.   No.   No.   No.   No.   No.   No.   No.   No.   No.   No.   No.   No.   No.   No.   No.   No.   No.   No.   No.   No.   No.   No.   No.   No.   No.   No.   No.   No.   No.   No.   No.   No.   No.   No.   No.   No.   No.   No.   No.   No.   No.   No.   No.   No.   No.   No.   No.   No.   No.   No.   No.   No.   No.   No.   No.   No.   No.   No.   No.   No.   No.   No.   No.   No.   No.   No.   No.   No.   No.   No.   No.   No.   No.   No.   No.   No.   No.   No.   No.   No.   No.   No.   No.   No.   No.   No.   No.   No.   No.   No.   No.   No.   No.   No.   No.   No.   No.   No.   No.   No.   No.   No.   No.   No.   No.   No.   No.   No.   No.   No.   No.   No.   No.   No.   No.   No.   No.   No.   No.   No.   No.   No.   No.   No.   No.   No.   No.   No.   No.   No.   No.   No.   No.   No.   No.   No.   No.   No.   No.   No.   No.   No.   No.   No.   No.   No.   No.   No.   No.   No.   No.   No.   No.   No.   No.   No.   No.   No.   No.   No.   No.   No.   No.   No.   No.   No.   No.   No.   No.   No.   No.   No.   No.   No.   No.   No.   No.   No.   No.   No.   No.   No.   No.   No.   No.   No.   No.   No.   No.   No.   No.   No.   No.   No.   No.   No.   No.   No.   No.   No.   No.   No.   No.   No.   No.   No.   No.   No.   No.   No.   No.   No.   No.   No.   No.   No.   No.   No.   No.   No.   No.   No.   No.   No.   No.   No.   No.   No.   No.   No.   No.   No.   No.   No.   No.   No.   No.   No.   No.   No.   No.   No.   No.   No.   No.   No.   No.   No.   No.   No.   No.   No.   No.   No.   No.   No.   No.   No.   No.   No.   No.   No.   No.   No.   No.   No.   No.   No.   No.   No.   No.   No.   No.   No.   No.   No.   No.   No.   No.	Acc.   May   A. F.   Ba A. F.   Acc.   Ba A. F.   May   Acc.   May

<u> </u>	Batent,	Assessment.		Wet.		Manay Rates Breant	·
lates per acre. (1)	(2)	(3)	· (4)	(6)	(6)	Raice. Extent	. <u>Assessment</u> . (9)
· 2004. And 374	ACB.	R6. A. P. 1	8. A. P.		MG. A. 2.	ES. A. P. ACS.	BB. A. P
		15, PI	NKULAPAI	D <b>n Ali'I</b>	AGE—cont.	•	
			2 0 0		31 7 9		
			13 0 0 14 0 0		5 0 10 28 15 0		
			15 0 0 ₄		1 1 0		
		: •		60	08 6 11		
		Datas			<u></u>		
		TATOE	per acre;	2-88		•	
			0° 1 17½ 0 2 10	} 4:19	•		
			0 4 81	<b>{ 168</b>			•
			0 8 4 0 11 12 )	∫ . 0·71			
		$\frac{j}{c}$	r 5 2				
		<u>.</u>	0 7-191 -0 14 9	1			•
			0 2 04	2.51	105.91		
			0 4 2 0 8 15 1		prevails or	escres of total wet 1 37.59 acres wa	ramo casn ren Fram system o
			0 5 10	8 53	34.00 acre acres.	s and fixed grain	rents on 37.7
			080	7	outos.		•
Dittam amount			0 8 14 <u>1</u> 1 7 5	9.66	Zamindar ge	ts half the produc	, Pa
Re. 578-6-8. 6-1-81 paddy.				-	1.		
			0 10 0	84-00	Koru which produce p	the zamindar g erputti.	ets in the gros
		* - 1 .	•	705.01	,		
		-	•	105-31	•	• •	
Note.—Ant	ique figures	indicates grai	n rente.				
21000			·	ULLUR.		•	
					07.14.10		
· 100	41·22 51·23	41 3 5 64 0 10	14 1 8 14 0 0	1·98 0·75	27 14 10 10 8 0		
i 6 10	0.85	1 3 6	12 8 0	1.121	14 1 0 41 0 1		
2 0 0 2 8 0	2·43 5·93	4 18 9 14 14 0	11 4 0 10 9 3	3·63 (Q·31	3 3 10	•	
3 1 6	3'08	9 8 6 87 0 0	10 0 0 7 12 0	4·13 1·37 <del>1</del>	41 5 0 10 10 6		
3 9 9 3 12 0	24·10 4·89	16 7 9	780	12.24	91 13, 8	*	
4 1 6	0·31 15·83	1 4 4 81 11 1	6 8 0	12.83 1.824	83 8 L 11 5 6		
5. 2 6 50 0 0	0.19	9 6 0	8 0 0	1.97	11 12 5		
Indigo turf.	149-60	331 9.2	•		,		
znargo varx.			7 0 0	4-00	•	Turana hilmala	La
Items 5 to 10 as	eimosmi b	-	5.96 5.5.5	4·22 0·02	23 9 0 9 2 2	Irugaru bilmakt	na,
200113 0 10 10 10			548	5.19	27 7 8	Irugaru <b>bilma</b> kt	, La
			5 2 6 5 0 0	10·48′ 13·09	66 7 6	Trugard Ginnak	na.
			480	1·00 6·42	4 8 2 28 13 9		
			4 7 11 4 2 0	7.22	29 12 5	Irugaru bilmakt	ha,
			4 0 0 3 12 0	0·90 0·50	3 9 7 1 14 0		
			3 2 0	0.90	2 12 0	0	
			3 1 6 3 0 0	2·00 24·02	6 3 0 74 7 9	Out of 294-62 a	ecres of total water prevails on
			2 11 6	0-08	0 2 9	162·57 waran	n on 92·174 ac
			2 10 4 2 8 0	4·38 7·89	11 8 11 19 11 6	on 39-874 acre	in and cash re
			249	3.92	8 12 8		
			2 0 0 1 13 0	19·15 0·05	38 5 7		
			1 4 0	8.00	, 10 0 0	Irugaru bilmak	ha.
			0 8 0	0·79 ] 28·08 ]			•
Distant			0 2 0	14-49	.Îduvari gut	halu.	•
Dittam amoun Re. 1,091-1-11		• -	0 5 6 0 2 16				
·				294-62	759 8 9	1	
						•	
			IO MAT	HAVAM	ΔT.A		
	,	ند سواندو			61 3 6	1	
2 8 6 1 10 10	1 <b>8-39</b> 23-38	39 3 3	15 0 0 13 4 0	3-38	44 12 11		
1 2 7	23-06	26 12 11	12 8 0		80 0 0 36 11 0	1	
5 5 9	8-54 0-04		11 4 0	10.57	118 15 9	)	
		, <del></del>	10 0 0	1.56	15 10 0	!	
	73-44	157 9 9	8 11 0		11 4 0	)	

	Dry.		w	ret.			Manavari.	
Bates per acre.	Extent.	Assessment.			ament.	Rates.	Extent.	Associations.
(1) 16. å, ?.	(2) ▲08.	(3) 35, A. P.	(4) BS. A. P.		6) LS, A. P.	. (7) .∴RS. A. P.	(8) . ≜¢s.	(9) 28. a. <b>2</b> *
<u></u>				AMALA				
. •			7 10 0	4-13 3	1 7 37	l		
			7 8 0 6 10 10	27.01 20 0.93	2 <b>8 9</b> 0 6 2 10			
			6 4 0	5-19 3	2 8 0			
			6 0 0 5 5 0		0 9 8			
			5 2 6	9·I3 4	7 I 0			
			5 0 0 <b>4 11 9</b>		0 14 0 6 7 5	•		•
	•		4 7 8		7 13 0	Out of 20	69-68 acres	of wet land
			3 2 0	0.76	2 5 6	aores ai	ıq <u>assın ör</u> 1	s on 117. <b>59</b> 1 152 acres.
			2 11 0 2 9 3	2·56 2·11	6 14 2 5 7 0			
			2 8 0	2.33	5 13 0			
Dittam amount, Rs. 1.014–3–7.			$\begin{array}{cccccccccccccccccccccccccccccccccccc$	2·25 4·22	5 3 3 8 8 13 9 1	l		
			-				<b>≠</b> ,	
•			-	117-59 85				
v			0 10 71 1 0 2 161 ( 0 8 121)					re) in koru,
		19.	CHINNA ANJI	MEDU VI				
7 8 0 <b>5 4 7</b>	1·12 15·54	8 6 3 82 9 6	15 0 0 12 10 4	15·48 23 3·70 4	2 2 0 ] 6 14 6 ]			
5 0 0	0.45	2 4 0	9 6 7	6·64 6	2 3 7			
3 <b>3</b> 7 2 11 4	36·56 2·00	114 4 0 5 6 8	8 11 2 8 9 2		8 1 0   9 13 0			
2 8 0	2.98	7 7 9	5 4 7	8.18 4	0 15 3			
273	5-30 2-56	13 4 0 5 9 6	5 2 6 4 11 10		6 12 6 5 6 3			
169	11.18	15 11 8	4 10 9	3.32	589}	Out of 18	34.60 acres	of total wet
063	2.92	1 2 3	12 <b>8 0</b> 10 0 0		0 11 3   4 14 0			s on 79 <b>·04</b> on 105·18
	80-61	256 1 7	· 3 3 7 2 11 4		2 13 0   3 13 8	acres.		
	•		2 6 0	0.28	0 10 3		• •	
Pittam amount, Rs⊋941-2-7.		•	2 8 1	1 99	4 5 5)			
,		•		68	5 0 5	` <b>n</b>	· •	
· · · · · · · · · · · · · · · · · · ·		**		)5-18 koru	land, the	zamindar	getting ha	lf the gross
4				184·60	roduce.			•
		-			Cana	•	•	
1 4 0 2 8 0	1.50 1.45	1 9 5 1 10 0	20. YERPE1 15 0 0 12 8 0	10:07 16 27:56 34	0 6 0			
200			11 4 0	0.41	4 9 0			•
<u>.</u>	2.95	3 3 5	10 0 0 8 4 0		7 6 0 1 15 0			
			7 8 0 6 4 0		4 6 0 3 10 10			
			6 3 0	7·29 <b>4</b>	5 1 0			
			5 0 0 4 7 8		0 10 0 1 12 8			
			4 6 7	0-44	1 14 2			
:			3 7 1 3 4 6		4 6 6 0 0 3			
			3 2 6	0-30	1 3 I			٠.
			$\begin{array}{cccccccccccccccccccccccccccccccccccc$		0 0 3		•	
			298	6-09	956	-		
			2 8 0 2 4 8		1 5 3 0 4 7			
			2 3 10	30-69 5	8 0 0			
			230	0• <b>70</b>				
•		•	206	0.17	0 6 0			
•			2 0 6 1 10 8	0·17 0·10	0 2 8			
,			2 0 6 1 10 8 1 9 0 1 4 0	0·17 0·10 0·44 0·25	0 2 8 0 11 5 0 <b>5</b> 2		_	
Dittam amount,		٠	2 0 6 1 10 8 1 9 0 1 4 0 1 3 2	0·17 0·10 0·44 0·25 0-23	0 2 8 0 11 5 0 5 2 0 5 3		•	
Dittam amount, Rs. 1,164–14–5.			2 0 6 1 10 8 1 9 0 1 4 0 1 3 2 1 0 8	0·17 0·10 0·44 0·25 0·23 0·40	0 2 8 0 11 5 0 <b>5</b> 2		`	

0 9 12 18/16 is the quantity of koru which
the zamindar gets for
every putti of gross produce.
0 0 5 9-16 is the gutha rate for kambu
and ragi for every acre of
land