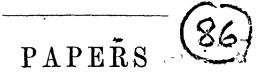
SELECTIONS FROM THE RECORDS OF THE BOM, GOVERNMENT.

No. CLXXIX-New Series.



RELATING TO THE

REVISION SURVEY SETTLEMENT OF 149 VILLA

OF THE

OLD BÁDÁMI TÁLUKA

OF THE

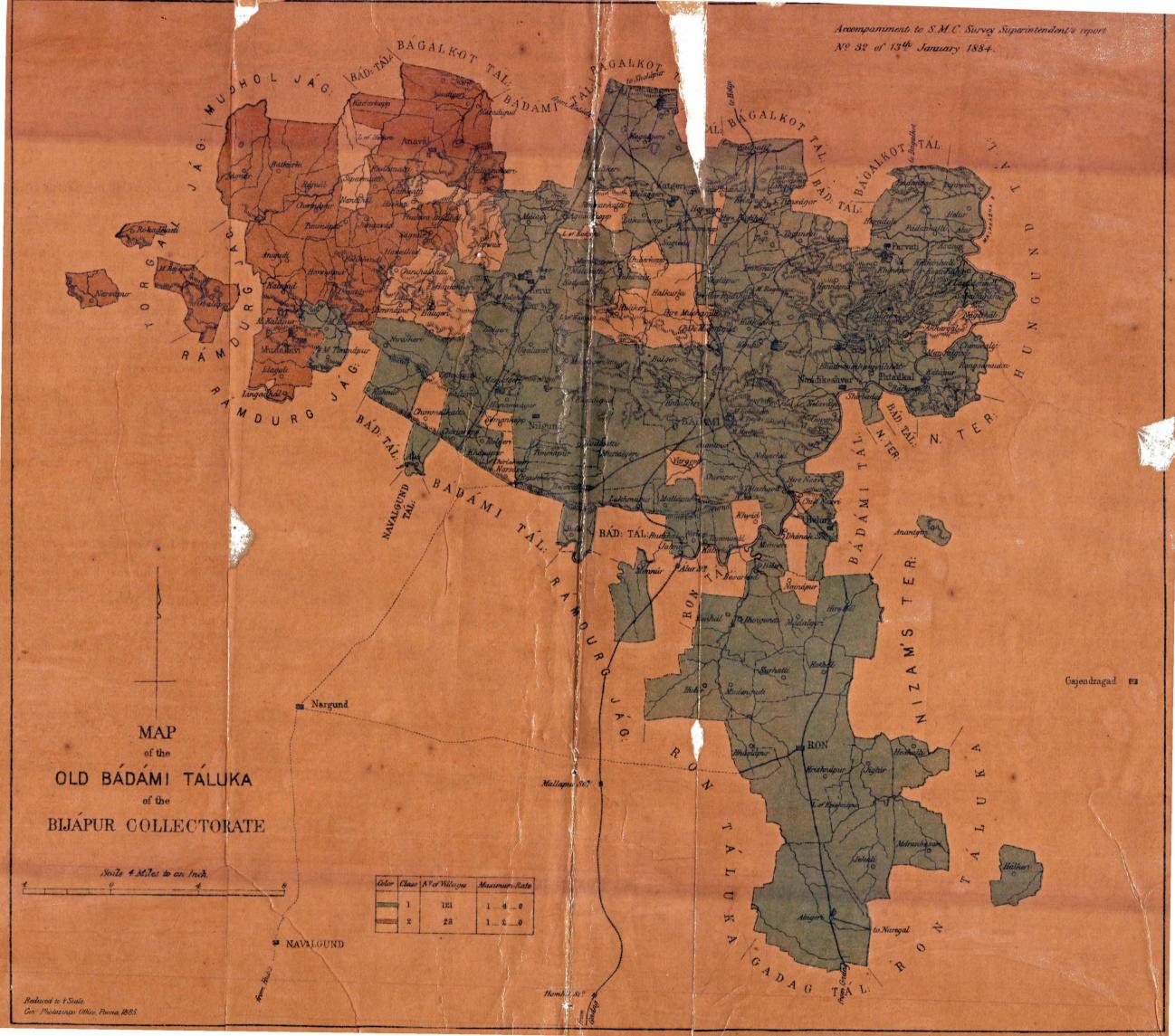
BIJAPUR COLLECTORATE.

PRINTED AT THE GOVERNMENT CENTRAL PRESS.

1886.

INDEX TO THE CORRESPONDENCE ON THE REVISION SURVEY - SETTLEMENT OF 149 VILLAGES OF THE OLD BA'DA'MI TA'LUKA OF THE BIJA'PUR COLLECTORATE.

	-	1	J . 1	7	
	Paras.	Pages.	P	aras.	Page
Letter No. 32, dated 13th January 1884,	.]		Appendix L-Statement showing the	ļ	
from the Superintendent, Revenue Sur-	-[1	proportion of land cultivated by occu-	1	
vey, Southern Maratha Country, to the	4	ĺ	pants, sub-tenants, &c., in the 149 vil	ł	
Collector of Kaladgi, containing pro-	1	1	lages of the old Bádámi Táluka	l	23
posals for the Revision Survey Settle-	1	1	Appendix J—Statement of wells, tanks and budkis	l	24
ment of 149 villages of the old Bádámi Táluka of the Kaládgi Collectorate	1	1-57	Appendix K Statement showing the	1	49
Tauga of the Karaugi Concessions .	1	1-0,	sale transactions of land		27.3
Contents	•		Appendix L -Statement showing the	i	
	1		leases of land	ł	32-3
Introduction	1-3		Appendix M -Statement showing the		
Remeasurement	4-5		mortgage transactions of land	ļ	38-4
Differences of areas in the Revision Survey	6		Appendix N - Showing the past and pre-	- 1	
Causes of excessive differences in the areas			sent prices of the principal food-grains	- 1	4
of individual fields	7	1	Appendix O -Showing the Bazar rates	i	
Reclassification	8-10		during the year 1883		4
Contrasted statement showing particulars		1	Appendix P. (1)—Showing the Revenue	- 1	
of the total area by the former and the		Į.	History for 127 villages situated in the	1	
Revision Survey	111	ļ	Bádámi Táluka	ļ	4
Position of the old Badami Laluka	12		Appendix P (2)—Showing the revenue	- 1	
Physical features	13		history for 20 villages situated in the Ron Taluka		
Productions and crops	15 18	[Appendix P. (3)—Showing the Revenue		5
Cultivation and mode of husbandry	19	1	History for one village (Lingadhal) situ-		í
Communications	20	1	ated in Bádámi Táluka	,	5
Markets	21	''	Appendix P (4)—Showing the Revenue		
Imports and Exports	22	1	History for one village (Lingadhal) situa-	i	
The Railway	23		"ted in Badami Taluka and the General		•
Manufactures	24	ļ	Statement for 149 villages for the years		
Incidence of population	25	1	1878-79 to 1882-83	1	. 5
Present and past-statistics	26-34	ļ	Appendix Q -Showing the comparative		
Sub-tenures	35	1	general result from the present and	1	
Value realized by the Sales, Leases and	36	•	proposed survey of each village		54-5
Mortgages of land	37	1	Letter No 1287, dated 3rd April 1884,		
Past and present prices	38	1	from the Collector of Dharwar, submit-		
Revenue History of the Taluka .	39-44	l	ting his remarks regarding the Revision Settlement of 20 villages of the Ron		ł
Grouping in the Original Settlement	45	1	Táluka		
			Letter No 189 of 19th March 1884 from	7	
Proposed grouping and the maximum rates adopted for day crop land	46		Mr. McCallum, First Assistant Collector,	- 1	
man of the rut and garder land	47	ł	ın charge of the Badamı Taluka, to the		
ssessment on garden ia. 2	48	`-	Collector of Kaladgi, submitting his	- 1	
Estimated result of the new rates	49-50		remarks on the proposals for the Revi-	- 1	
ncidence of the proposed rates on certain	4	1 .	sion Settlement of 129 villages of the		
Villages	51-52		Bádámi Táluko	- 1	58-5
Assessment on unoccupied land	53		Letter No 203 of 22nd March 1884 from Mi	L L	
Contrasted statement showing the results	1		McCallum, forwarding, in continuation	Į	
of the proposed and expiring Settle-		*	of his letter No. 189 of 1884, additional	Ì	~
dence of assessment per acre ,	54		remarks together with a statement on	- 1	1
Conclusion	55	- 1	the subject of prices in connection with the Revision Settlement	1-	17. E
Appendix A -Statement showing the	40	t	Letter No. 1758, dated 3rd April 1884,		01-0
fall of rain	İ	14	from the Collector of Kaladgi, submit-	- }-	
ppendix B (1)-Statement showing the	- 1		ting proposals by the Superintendent,	- 1	
details of cultivation in 129 villages of	1		Southern Maratha Country Survey,		
the Bádámi Táluka		15	together with Mr McCallum's letters	- 1	
ppendix B. (2)—Statement showing the	•	ŀ	and offers his remarks on the subject		64-6
details of cultivation in 20 villages of	ł		Letter from the Survey and Settlement	.	
the old Badámi but now of the Rou	ł	ا ؞. ا	Commissioner No. 1037 of 20th May	Ì	
Táluka		16	1884, Submitting, through the Commis-	- 1	
ppendix C.—Statement showing the	•	,, i	sioner, S. D. the papers referring to the		
villages in which weekly bazar is held. Appendix D—Statement showing total	•	17	proposed Revision Settlement of 149	1	
population and the percentage of those	1		villages of the old Bádámi Táluka for	- 1	66 =
who can read	ŀ	18	the sanction of Government Memorandum No 2156, dated 11th June	1	66-7
ppendix F (1)-Return of houses, chav-	. ' [" " "	1884, submitting with his remarks the	1	
dis, wells, &c, and of live and dead	l	1	correspondence above referred to for		
stock for 129 villages of the Badami	. 1		the orders of Government	- [75-77
Táluka	4	19	Government Resolution No 5749, dated	į	
ppendix F. (2)—Do do for 20 vil-	ì	- 1	16th July 1884, sanctioning the pro-	1	
lages of the old Badami but now of the	!		posals above referred to	-	77-80
Ron Táluka	,	19	Government Resolution No. 9282, dated		- '
ippendix G (1)—Statement of shops,	ļ	i	22nd November 1884, conveying re-	1	
looms, saw-gins and the average of	J.		marks from the Secretary of State for	1	
births, deaths and vaccinations in 129	i		India on the subject	1	8
villages of the Badámi Táluka	ŀ	20	Notifications of Government guaranteeing	1	
ippendix G (2)—Do. do. in 20 vil-	: 1		the period of Revision Same Settle		
lages of the old Badamı but now of the		٠, ١	ment introduced inte Allages of		_
Ron Táluka	•••	21	the Badam and into 4. ges of the Ron Talukas	1	,
Appendix H.—Statement of schools in the 149 villages of the old Badami Taluka .		00		- }	82-8
Three or me old Dansini Isinka .	. 1	22	1	ł	
			•		



FROM

W. M. FLETCHER, ESQUIRE,

Superintendent, Revenue Survey, 3
Southern Marátha Country;

To

THE COLLECTOR OF KALA'DGI.

Survey Superintendent's Office, Dhárwár, 13th January 1884.

SIR

In doing myself the honour to forward the following proposals for the revised assessment of the villages comprised in the old Bádámi Táluka, I should premise that the subject was first considered with a view to the introduction of the new rates during the year 1881-82, when the lease expired; but as the statistics of the táluka did not appear then favourable to new and enhanced assessment, the matter was, with the sanction of Government, deferred till the present season. The statistics submitted with this report, considered together with the near approach of railway communication, seem now to warrant, in my opinion, a reconsideration of the subject.

- 2. The villages treated of in this report are 149 in number, of which 147 were settled in 1850-51 under the Government sanction quoted in the margin, while the remaining 2, Lingadhal and Idagal, were settled in 1862-63 and 1868-69 respectively.
 - 3. These 149 villages are now distributed as below:-

129 villages in Bádámi Táluka. 20 Do. in Ron do. of Dhárwár Collectorate. 149

- 4. The partial re-measurement system, which has now been in use in this survey for some years and whose details have been fully explained in former settlement reports and approved by Government, was not quite so extensively applied in this taluka as in those dealt with more recently. Fifty-eight (58) villages were wholly and 91 partially remeasured.
 - 5. In the 91 partially remeasured villages—

Old Nos. 6,469 and 8,836	Old Acres. 117,342 166,250	remeasured became were confirmed	New Nos. 9,332 ·8,836	Acres. 118,979 166,250
Total 15,305	283,592	-	18,168	285,229

In the 58 wholly remeasured villages 5,773 old survey numbers became 7,358 new ones, so that in the whole 149 villages the operations of separately measuring all existing occupancies, breaking up survey numbers of excessive size, and separating so far as possible inám from Government land have resulted in converting 21,078 old into 25,526 new survey numbers.

6. The individual differences of areas by the old and new surveys are tabulated as below:—

	Total, old		·	Numbers included in	Numbers				
Villages.	llages. Survey	l per cent.	2 to 5 per cent.	6 to 10 per cent.	11 to 15 per cent.	16 to 20 per cent.	Over 20 per cent.	Village Sites, Hill Num- bers, &c.	not re-, measured.
149	21,078	4,635	5,695	887	233	103	286	403	8,836

From this it will appear that the difference exceeded 5 per cent. in 12½ per cent. of the old numbers remeasured. This is a greater amount of individual \$927—1

difference than has been found usually at revision surveys, and is to be accounted for by the rough and jungly character of much of the ground dealt with, the very large proportion of unarable land, and to the bad state of preservation into which the old boundary marks had fallen.

7. The causes for all the differences over 15 per cent. are given in the subjoined table:-

Total Numbers in	и	Numbers in which Difference was due to										
which difference ex-	Alluvion and Diluvion.	Alteration in made- roads.	Mistakes in original Survey.	Other Causes.								
389	278	26	20	65								

- 8. The reclassification has been done on the same partial system that has been applied in all recent revisions by this survey, and the proportion reclassed was as noted below:-
 - Of old numbers exceeding 10 annas 6 pies old classification, 10 per cent. of first and 5 per cent. of all subsequent 100 numbers.
 - Of old numbers below 10 annas 6 pies old classification, 20 per cent. of the first and 10 per cent. of subsequent hundreds.

 In all villages of less than 60 numbers a minimum of 8 numbers was reclassed.

 - Wherever irrigation from tanks or streams was met with, the water class was done
- 9. From the reclassification of the proportion just detailed the old classification has been readjusted to the extent shown to be necessary in each village. As a general result the poor soils may be said to have been lowered and the good raised, the range of values thus being considerably extended.
- 10. In the whole 149 villages, 4,235 fields comprising 48,116 acres were reclassed, while in 21,294 numbers and 327,398 acres the old classification was adjusted more or less.*
- 11. The area by the former survey is contrasted with the revision survey area in the subjoined statement under the heads of different kinds of cultivation:

Descrip	tion.	·	By Former Survey.	By Revision Survey.	Difference.	
		-E	Acres,	Acres.	Acres.	
Arable dry-crop	•••		287,713	292,515	+4,802	
Rice	•••		753	732	-21	
Garden	***	:	540	948	+408	
Unarable, unassessed	hills, &c.	,	94,135	91,289	-2 ,846	
÷ ~	Total		383,141	385,484	+ 2,343+	

The total difference, therefore, is but 2,343 acres or '6 per cent., although as above pointed out internal discrepancies are more numerous than usual. There is

* The area of village sites, roads, nalas, &c., is omitted in this paragraph.

† For convenient reference with regard to the statistical portion of this report, the above figures are given separately for 129 Bádámi and 20 Ron villages respectively:—

, 136	Villages.	~	20 Villages					
Description.	By Former Survey,	By Revision Survey	Difference.	Description.	By Former Survey.	By Revision Survey.	Difference	
Arable dry-crop Rice Garden Unarable, unassessed hills, &c	Acres. 200,834 753 458 91,146	Acres. 205,793 727 815 88,044	Acres. +4,959 26 +367 3,103	Arable dry-csop Rice Garden Unarable, unassessed hills, &c	Acres. 96,789 82 2,989	Acres. , , , , , , , , , , , , , , , , , , ,	Acres187 ++5 +51 +256	
Total	293,191	295,379	+2,188	Total .	89,950	90,106	+ 155	

an increase of nearly 5,000 acres under the arable dry-crop head, which is partly due to general increase, partly to the more accurate measurement of the large unarable area, and partly to the inclusion of poor areas which the rougher classification of the old survey had put under the head of unarable. The rice area recorded is slightly less than at the former survey, while there is a large increase in garden land. Under neither irrigated head, however, is the area very important.

- 12. The Bádámi Táluka forms the south-western corner of the Kaládgi Collectorate, and on the north and east is bounded by the Bágalkot and Hungund tálukas of that Collectorate. On the west and south-west it marches with jághír villages of the Mudhol and Rámdurg States, while to its south across the Malprabha River lies the black plain of the Dhárwár Collectorate. The villages treated of in this report, however, are bounded on the south by the rugged sandstone range which runs parallel with and some 3 miles distant from the north bank of the stream just mentioned, except where, at their south-eastern extremity, the villages of the old Ron Samat and a few others form a long southward arm extending 15 or 16 miles into the Dhárwár Collectorate.
- 13. In physical characteristics the arm just mentioned differs much from the remainder of the tract under report, consisting as it does of black-soil plain country closely resembling the Dhárwár villages by which it is surrounded. The country comprised in old Bádámi proper is hilly and rugged, and has much picturesque beauty in parts; the rocky waste which forms a fourth part of its area is overgrown with grass and scrub jungle, and the cultivable land is mostly of light-coloured sandy soil, The river Malprabha, which forms, roughly speaking, the eastern boundary, flows in a narrow valley, and has nowhere any extent of deep soil on its banks, though in the northern and north-western villages there are small stretches of good black soil. On the whole it is observable that though the bulk of the arable soil is light and sandy and will not long retain moisture, it is by no means unfertile, and quickly clothes itself with grasses when left untilled; there are moreover a few good tanks, and in more than one place springs issue from the foot of the hills, and furnish the means for rich cultivation over small areas.
- 14. The rainfall is shown in the return furnished by the Mamlatdars of Badami and Ron to be on the average amply sufficient for the kind of crops raised, and it is admitted on all hands to be usually seasonable and very suitably distributed, being light Appendix A. and frequent in the main portion of the tract, where light soils prevail, while in the southern group of villages, where the soil is black and late crops are the rule, the fall is heaviest in September and October.
- 15. The following tables are abstracts of the appendices noted in the margin, which are prepared in average of the last six years from the village records, and refer to Government cultivated land only. In view of the very different characteristics of the two groups of villages, I have given the information separately for Badami proper and the old Ron Samat:—

Statement for 129 Villages of old Bádámi proper.

,				,		Kharif.	Rabi.
Cereals-Jowári, bájri	, wheat, rice	•••			•••	45.7	9·1
Pulses-Tur, mug, ku	lthi, gram	• • •	•••			9.2	06
Oıl-Kardi	***	•••					0.6
Fibre-Country and A	merican cotto	on	٠.				8.2
Miscellaneous	•••		•••	~	••	8.2	. 0.7
				[otal	•••	. 63·1	19 5
Grass und Fallow	•••	•••	•••			17.	4
				Total.		100-	0.

Statement for 20 Villages of the old Ron Taluka.

,					Kharif.	Rabi.
Cereals—Jowári, bájr. Pulses—Tur, mug, kr. Oil—Kardi Fibre—Country and Miscellaneous	ılthi, gram	ton	•••	•	20.7	20·0 2·0 1·1 40·0 2·2
		,	. 7	l'otal	 28.7	65.3
Grass and Fallow	141	•••	•••	, \	 60	,
			7	l'otal	 , 10	0.0

- 16. In Bádámi proper, it will be seen, early crops cover 3 times the area of those sown late. Jowári is the principal cereal, but bájri is largely grown and is a speciality in these villages; only 1,600 acres or 1.7 per cent. are sown with wheat, while the two grains just mentioned cover 33 and 19 per cent. respectively. Country cotton is grown to the extent of 8,000 acres, but the American variety is hardly known. A considerable area is shown as grass and fallow, viz. 17 per cent., whereas 13 per cent. is about the usual proportion in light soil districts. A reason for this may be found in the necessity for grazing for the more numerous cattle, of which mention will be made later in this report.
- 17. Turning to the Ron villages we find the proportions of early and late crops nearly reversed, 65.3 per cent. being rabi here against 63.1 per cent. kharif in the Bádámi Táluka. Jowári here too heads the list of cereals, though it is no longer the chief crop produced, but bájri is but little grown, and wheat bears the larger proportion of 4 per cent. Cotton covers 40 per cent. of the cultivated area, and is the crop on which these villages depend, the American variety being in proportion of 1 to 2 of its country cousin. Only 6 per cent. is devoted to grass and fallow, the cattle being to a great extent stall-fed, and fallows less necessary in this richer soil.
- 18. In neither group of villages is the irrigated area of any importance, nor from the nature of the country is it likely to become so in either.
- 19. It is observable that the light soils in the Bádámi Táluka proper are Cultivation.

 Carefully cultivated and made the most of, being ploughed, and as a rule manured, yearly in spite of the fact that carts can seldom be used for agricultural purposes, and pack bullocks form the usual mode of carriage between the village and its fields. Industry, however, aided by a climate very favourable for early crops, results in a heavier yield being obtained than the soils would seem to warrant. Beyond the above noteworthy facts there is nothing special in the method employed that calls for mention, either in the main portion of the táluka or in the southern villages now belonging to Ron.
- 20. The road which connects Hubli, in the Dhárwár Collectorate, with Communications. Sholápur passes through the Bádámi Táluka, and is a line of considerable traffic; that of next importance comes from Gadag, through Ron and Bádámi, and joins the road just mentioned in the north of the táluka, and Bádámi is also connected by so-called made-roads with the Bágalkot-Hungund road, and in a southerly direction with the line of through traffic first mentioned. Owing to the sandy nature of the soil and the light rainfall, it may be said generally of these roads that they are passable in

all weathers, the first-mentioned being made, and culverted throughout. The rugged nature of the greater part of the country renders road-making expensive, and internal communication very difficult for wheeled traffic; carts are of little use for agricultural purposes, and are confined to the comparatively few tracks which are passable for them. These remarks apply only to the main body of the villages under report; the villages south of the Malprabha are open and flat, and in the fair months practicable everywhere for carts.

21. The town of Guledgudd is the only market of importance, and is shown in the return furnished by the Mamlatdar to have weekly sales amounting to Rs. 5,500. Its importance however is chiefly due to the local manufacture of cholis or women's bodices, which is very large and still increasing. Silk is used here as well as cotton in the manufacture, and the bodices produced fetch from Rs. 2-4-0 down to 3 annals each, the total weekly sale amounting, it is

from Rs. 2-4-0 down to 3 annas each, the total weekly sale amounting, it is stated, to Rs. 3,800. The other market villages are noted in the margin: of them Kerur, which lies on the Sholapur road, is the largest, but none are of more than local importance.

22. The Bádámi Táluka exports little or no raw produce, its surplus grain crops and its cotton being consumed within its own limits by the manufacturing population; its manufactured, the coarser descriptions to the western coast, the finer to Sholápur, Athni, Miraj, Poona, &c. Imports include the silk and cotton yarn, and dyes (chiefly indigo), which are required for the manufactures, and rice, cocoanuts, oil, spices, chillies, and raw sugar, which all come from the coast or Ghát country with the exception of the two articles last named, which are brought chiefly from Chikodi and Athmi.

The railway. which is now almost completed and will be open for traffic it is expected before next rainy season, runs through the heart of the villages under report, and must have a great effect on their future. The line enters the taluka from the north near Katgeri, where there is to be a station, and thence passes on to Badami itself, where there will be a station also; crossing the river Malprabha due south of Badami there is to be a station at Alur, on the opposite bank, and again further south at Mallapur, which is some 12 miles west from Ron. The rich villages south of the river, whose produce is mainly exportable, will reap great and immediate advantage from the communication thus opened, but Badami proper with its light soils at present yielding little but bulky food-grains will not participate so quickly in benefits brought by the railway. There is no doubt that the oil-seed, karla or kala til (gingelly seed of commerce), might be largely grown in this district, and bajri might replace jowari with much advantage; but even such small changes as these, though not involving anything new, take time to come about.

Manufactures.

Paras. 27, 28, 29.

During my late stay in the Bádámi Táluka I made special enquiries on this subject, and from the information I obtained regarding the villages named in the subjoined table, in all of which coarse cotton fabrics are manufactured, it would appear that the trade still bids fair to hold its own in spite of the check laid on it by the famine:—

],		N	amber o	f Looms	working	in the ye	ear.		
VILLAG	Villages.		1874-75.	1875-76.	1876-77.	1877-78.	1878-79.	1879-80.	1880-81.	1881-82	1862-63,	1883-84
Mudkavi ,	, 	•••	74	78	23`	46	50	51	52	67	74	88
Kerur	•••	•••	382	383	354	***	•••	14	236	260	264	250
Gowankop	***	••.	55	- 55	55	55	55	55	58	60	64	70
Konkankop	•••	****	13	13	15	15	15	15	16	17	17	20
Katgeri	•••	•••	11.	11	11	11	11	11	11	10	10	18
,	Total		535	540	458	127	131	146	373	414	429	446

There are said to have been 350 looms at work in Kerur in 1851, but we have no record of the looms in the other villages for that year. Altogether it may be said that though these coarse manufactures have not perhaps much increased, the demand for them appears still to be well maintained. In Guledgudd, where finer goods are produced, the weaving trade has greatly thriven, and there are now I ascertained 2,386 looms at work against 1,800 mentioned in 1851. I was not able to obtain complete information in this town for past years, but it appeared to be the general opinion that the number of looms now employed had nearly reached what it was immediately before the famine. On the whole, therefore, I see no reason at all to believe that the manufacturing population of the district is decreasing but rather the reverse, though it is probable no doubt that at present, owing to the late famine, weavers are less numerous than in 1851. The spinning mill lately erected and flourishing at Hubli indicates too a development not foreseen in the prophecy to which I have alluded, and on the whole there seems no reasonable doubt that proximity to the cotton field and a comparative cheapness of food grains will continue to make Bádámi in the future, as hitherto, the seat of considerable manufacturing industry.

25. The whole area under report is 602 square miles, of which the 20 Ron Incidence of population.

villages include 141, with a population of 24,939 souls, or 177 head per mile; while the 129 villages in the Bádámi Táluka comprise 461 square miles and have a population of 137 per mile, or 62,973 souls. It is to be observed, however, that while in the first group there are but 5 square miles unarable, in the latter there are 138, the deduction of which in the calculation would give respectively 183 and 195 head per square mile of arable area: if, further to place the comparison on all fours, we deduct the population of the manufacturing town of Peth Guledgudd from the latter group, its figure is reduced to 162 head per arable acre. From whichever point of view we regard these figures they show a high density for districts practically devoid of irrigation; and in the Bádámi villages, considering the light nature of the soil and the severity of the famine in that tract, this is the more remarkable.

26. Bearing in mind the great difference in natural characteristics between the 20 southern villages now in the Ron Táluka and the bulk of the tract under report, it would be expected that a great difference should be found now in their respective conditions. I have therefore shown their statistics separately below, as well as in most of the appendices attached to this report. In the subjoined tables the present state of the two groups is contrasted with their condition in the year 1851, the latter figures being those of the original survey census while the former are those of

the census taken by the Revenue Department, brought up to date in July last.

27. The first table refers to the 20 villages now in Ron Taluka:-

	 		•		
	1851.	1882-83.	Increase.	Decrease.	Percentage.
Population Houses Agricultural cattle Cows, buffaloes, and young Sheep and goats Carts Horses and ponies Wells and budkis Tanks	 17,821 3,976 4,999 9,320 7,159 171 151 56 24	24,939 5,746 6,666 6,417 8,456 1,104 127 111 27	7,118 1,770 1,667 1,297 933 55	2,903 24	40·0 44·5 33·4 31·3 18·1 545·6 15·9 98·2 12·5

The condition of this group of villages, it will be seen, is shown to be most prosperous, and no trace is now visible of the famine year. Population has increased 40 per cent. in the 32 years' interval since the settlement, while houses show an increase of 44½ per cent. and agricultural cattle of 33.4. The number of carts has risen from 171 at the time of the first settlement to 1,100 in the present year, figures which of themselves indicate with certainty the enormous change for the better which has taken place in trade and communications. Wells have increased from 56 to 111, but of the latter number 37 only are for irrigation and 7 of these are out of repair: wells are not profitable in a deep black soil country, and the increase shown is probably almost confined to drinking wells. The only heads under which a decrease is shown are the non-working cattle and the horses and ponies, and under these, as has often been explained, a decrease is fully accounted for by the absorption of waste land formerly used for grazing, and by the introduction of wheeled conveyances. In these villages the proportion of working cattle to the cultivated area is one yoke of oxen to 24 acres, which, considering that there is practically no irrigated land, is exceptionally high.

28. The statistics of the 129 villages still in Bádámi Táluka are summarised below, and tell a less prosperous tale:—

Description.		Description, 1851.		Increase.	Decrease.	Percentage.	
Population Houses Agricultural cattle Cows, hnffaloes, and youn Sheep and goats Carts Horses and ponies Wells and budkis Tanks Tanks	S	67,500 15,101 18,119 40,463 28,040 229 515 352 57	62,973 16,390 16,534 17,843 27,885 4040 362 451 59	 1,289 811 99 2	4,527 1,585 22,640 155 151	6.7 8.5 8.7 55.9 6 354.1 29.4 28.1 3.5	

In population it appears there is a total decrease since 1851, amounting to 4,527 or 6.7 per cent. I have no details of caste, &c., to compare with the result of my enquiries, but several of the villages which show most loss of population are those in which coarse cotton fabrics are manufactured, and I came across more than one case in which I learned on the spot that the large decrease observable had taken place almost entirely among Dhangars, and in the class dependent on day-labour. The weavers and day-labourers have been found everywhere else to have suffered most in the famine, and no doubt it has been so here also. The following table shows the progress of population since 1851 in the principal manufacturing villages:—

-	_	_	1851.	1872.	1881.	1883.
Bádámi Kerur Mudkavi Guledgudd	 ••• ••• •••	•••	3,404 3,847 2,621 7,749	3,819 7,096 12,486	3,060 3,833 12,415	2,885 4,304 1,516 12,449

N.B.—The figures for Guledgudd include the two villages, Parwati and Hardeli, which form one town with Peth Guledgudd.

In the 3 first-named villages the produce of the looms, as has been stated, is coarse and the weavers are of a poorer class than in Guledgudd, where fine goods only are turned out; and it will be seen that whereas in Guledgudd population has greatly increased, there is a serious falling off in each of the other villages. In Kerur up to 1872 the increase is very marked, and though the effect of the famine was very severe on this town it is now recovering satisfactorily. In considering the subject of decrease in population the high average density and the large area of arable land now unoccupied should not be lost sight of

- 29. Houses have increased but little since the settlement, being now more numerous by 8½ per cent. only; but it is observable that they bear the same proportion to population that is found in the neighbouring taluka of Hungund, and are more numerous proportionately than in the 20 southern villages of Ron that have been shown above to be in so flourishing a condition.
- 30. Agricultural, or as they should more accurately be called, working, cattle are fewer by 1,585 than 32 years ago, but are still in proportion to the cultivated area very remarkably numerous. Calculating in the usual way, i.e., deducting the due proportion of

163,488... { Total occupied acres for 1882-83. Deduct 17 per cent., vide Appendix B. (1) for Fallow.

Pairs oxen 8,267 135,695 (16.4.)

grass and fallow, we obtain as a result one pair of oxen for every 16 acres of cultivated land—a proportion so large for a dry-crop district that it would throw doubt on the accuracy of the

figures, were it not that the numbers recorded by the Survey Census both in 1851 and 1881 bear out their probability, and that reasons are not wanting to account for such a state of things. Chief amongst the latter is the rugged nature of the country which in the majority of villages makes wheels unused for agricultural purposes, and compels the use of pack-bullocks for the carriage of all loads between village and its fields, and in most cases also between village and village. Added to this is the fact, alluded to elsewhere in this report, that the mode of agriculture is careful and laborious, and includes annual ploughing and frequent applications of manure. These reasons, I think, will be admitted by any one who knows the country under report to account for a high proportion of cattle being necessary for its cultivation, in spite of the light and sandy nature of its soil and insignificance of its irrigated area.

- 31. Carts have increased more than threefold since the year of settlement and are employed almost entirely in the carrying trade.
- 32. Non-working cattle have decreased very much in these villages, as everywhere, since the days when the face of the country was chiefly grazing land; but the especial severity of the famine in Bádámi has no doubt especially thinned the numbers of this description of cattle.
- Sheep and goats maintain their numbers and are easily supported on a soil which, however poor, is nowhere devoid of some kind of vegetation.
- Wells and budkis are more numerous by 99, or 28 per cent., but of the total number, 451, only 217 are used for irrigation, and of these 37 are out of repair. There is no separate mention of the different descriptions of wells in the old records, but it may be inferred that some at least of the new wells are in garden land; no important increase, however, in irrigating wells can be looked for

in a high-lying sandstone formation with a rugged surface, like the Bádámi Táluka.

- 35. The information given in Appendix H. regarding Government schools has been obtained from the Educational Department, while for private ones the figures were supplied by the classing establishment. The average attendance at 14 Government boys' schools is 1,024—a figure which has doubled since 1880, and 84 girls on an average attend the two Government girls' schools, whilst 47 are taught with the boys elsewhere. Private schools number 29 and had an average attendance of 267 boys in the year of classification (1881), the latest date for which I have been able to obtain information. The percentage of readers to the total population has risen, it will be seen from Appendix D., from 3.8 to 7.6 and from 2.7 to 6.1 in the Ron villages and Bádámi proper respectively.
- 36. Appendix I. gives the information collected at time of classification on the subject of sub-tenures. The large proportion of waste in the 129 Bádámi villages affects of course the proportions under other heads, and makes useless any comparison, too, between the figures (in this statement) of the two groups of villages; in Bádámi proper, moreover, it is to be observed inám numbers form 36 per cent. of the whole against 28 per cent. only in the Ron villages. Taking these special points into consideration there is nothing in the proportions under the various heads of sub-tenure that differs from our usual experience.
- 37. The appendices noted in the margin form an abstract of the records of the sub-registrar of the district for the years 1876—1883, with the exception only of cases in which property other than land was concerned. There can be no doubt from a perusal of these records that land bears a high value in the district. Of 237 cases of sales recorded, in only 42 did the purchasemoney amount to less than 10 years' multiple of the Government assessment, and two of these were forced sales by decree of Court; while in no less than 61 cases the prices paid represent twenty and upwards of twenty times the assessment. The records of leases and mortgages tell the same story, and the former contains very many instances in which the lessee pays twice and upwards of Government assessment.
- 38. A statement of prices prevailing since the settlement in the principal markets* of the district will be found in Appendix N.

 *Guledgudd, Ron.

 *Guledgudd, Ron.

 *and has been checked by me as far as possible by similar returns for other districts, and on the spot by similar returns for other districts, and on the spot by most important market, will be the best guide for our estimate. The whole period is separated on the statement into three equal divisions, each containing 11 years, and the subjoined table gives the average prices of jowári and wheat for each period:—

-		Jowári.	Wheat.
			,
1st period 1850—60. 2nd do. 1861—71. 3rd do. 1872—82.	.,	26	28 12, 12
pru uo. 1012	,	ή	1

The average prices of the last two periods, it will be seen, do not differ materially, but the rise on the average of the first 11 years amounts to considerably more than 100 per cent in the case of each kind of grain. During the last three years a series of good harvests and the re-action that was to be looked fo after the store exhausted by the famine had once been replenished, have product abnormally low prices, but with the opening of the railway a more lively a gularly-sustained demand may be anticipated with certainty, and we may

I think, look on the average prices of the last period as the minimum of future rates.

- The revenue history of the district under the expiring settlement is the remaining subject to be considered before proposing Appendix P. (1). Appendix P. (2). Appendix P. (1).
 Appendix P. (2).

 the rates for the new lease, and I have given in the appendices separate information for old Badami proper and the villages of the old Ron Samat. Taking first the figures for Badami proper it will be seen that there is a regular and very rapid increase in the revenue collections and cultivated acres up to the year 1864-65, which coincides with the period of the high prices induced by the American war. During these first fifteen years of the settlement the revenue rose from Rs. 28,106 to Rs. 59,062, the Government waste area in the same period falling from 48,585 to 9,537 acres. From this point began a slight reaction; with falling prices the revenue slowly fell, and Government waste increased, until in 1878-79 (before the effects of the famine appear in the record) the figures stood at 57,181 rupees and 14,228 acres respectively. The record for the last four years shows the results of the famine in diminished cultivation, and it appears from columns 8 and 9 of the appendix that the unoccupied area has increased from 14;228 in 1878-79 to 41,824 acres in 1882-83. During last year shown, however, the downward movement had almost ceased, and during my stay in the district I have learned from the Mamlatdar that he is now receiving many applications for waste land, while many more are said to be held over in anticipation of the announcement of the new settlement. There will be much comparative and some actual relief to the poorer soils under the revised rates about to be proposed, but I do not anticipate any great extension of cultivation until prices of produce rise.
- 40. It is not difficult to understand that there are reasons why we should expect to find in Bádámi a larger proportion of unoccupied land than is met with now in adjoining districts settled originally under similar circumstances; for it must be borne in mind that the higher maximum rates placed on Bádámi had their origin in a comparison, the conditions of which have since altered in one important respect: the rugged nature of the district under discussion called for comparatively little consideration at a time when the general want of communications throughout the country involved all districts alike in a common stagnation, and the benefits of the revolution which has come about in this respect since the first settlements were framed, have of course been felt more fully in open districts, than where the use of wheels is so circumscribed as in Bádámi; there can therefore be no doubt that disadvantages in respect to internal communications must now somewhat narrow the margin of profitable cultivation in this district, as compared with its more open neighbours; this is an important point in connection with the revision of the old rates.
- 41. Passing on to consider the revenue history of the 20 villages of the old Ron Samat, we find the difference we should expect between a comparatively poor soil tract heavily visited by the famine, and one of exceptional richness where the famine was less severe. In the Ron villages the revenue was Rs. 17,525 in the first year of the settlement, and the unoccupied waste 21,882 acres. The first eleven years saw the absorption of the whole of the available waste and brought the revenue to Rs. 39,276, or more than double its opening figure. Since then there has been no falling off or reaction, save that in 1876 there was an outstanding of Rs. 900, and in the last four years trifling areas appear unoccupied. Remissions there have been none from first to last except small amounts in three years ending with 1855-56.
- 42. The following table shows the information supplied me by the Mám-latdár regarding sales in distraint of revenue during the last three years:—

Year.	No. of Villages.	No. of Notices.	No. of cases in which it was necessary to resort to distraint.
1880-81	-87	472	5
1881-82	72	367	6
1882-83	. •64	236	2

The number of notices and sales is less than in neighbouring districts of Hungund and Bágalkot and may be considered very satisfactory: it must be remembered, however, that a larger area has been thrown out of occupation in Bádámi than in either of the two tálukas just named.

- 43. The conclusions to which a consideration of the whole of the above information should lead us may be summarised, I think, as follows. There can be no doubt that on the introduction of the settlement Bádámi proper rapidly attained a prosperous condition, and retained it with only slight modification until the famine year; and there appears no reason whatever to suppose that manufactures are in danger of dying out, as seemed probable perhaps 30 years ago; on the other hand, the effects of the famine have been here more severely felt, and the recovery from them appears less rapid and complete than in other districts of the Southern Maratha Country. The reasons for this are partly at least traceable in the fact that the superiority of climate, which in the days of a general want of communications justified a higher maximum rate here than in adjoining districts, has been since counterbalanced by the greater measure of advantage accruing to those districts from the general opening up of traffic: in other words, though the assessable advantages of Bádámi have for many years past been no greater than those of its neighbours, it has nevertheless been paying higher rates, with the result of course of a smaller margin of profit being left to the cultivators. The truth of this conclusion is supported by the marked influence of prices on the area of cultivation, as observable in the revenue history of the settlement, and the comparatively high rate of assessment borne in later years by the unoccupied land. It is noticeable too that in the famine year, when for the nonce the climate of Badami was no better than its neighbours, the loss of its comparative advantage in rainfall (combined with the above influences) at once reduced the district to greater distress than was felt elsewhere, thus illustrating the fact that in other respects it was less favourably situated than adjoining talukas. The final conclusion, therefore, that I draw is, that in spite of its more regular and timely rainfall the new rates for Bádámi proper should not exceed at all events those lately proposed for Bágalkot and Hungund. One immediate result of such rates will of course be, that the increase involved will be less than in the districts just named, and this result in view of the statistics above commented on will no doubt appear desirable.
- 44. With regard to the 20 villages of the Ron Samat it need only be remarked that the course of the settlement now expiring has been for them one of rapid progress and unbroken prosperity. Originally assessed on account of climate at a lower maximum than Bádámi, their comparative proximity to large markets, their flat open conformation, and rich soil have long since by the development of communications given them the means of large profits, and they might well now be assessed at a larger enhancement than the restrictions laid down by Government will allow.
- Grouping in the original sideration, there being little difference then between the different villages with regard to communications. The new railway and subsidiary lines of communication since opened have now to be taken into the calculation as well as differences of climate, and will necessitate very different grouping. In the original scheme the Ron villages and some in the north and west of Bádámi were rated at Re. 1 maximum, the bulk of the táluka had a maximum of Rs. 1-2-0, and a few scattered villages with special advantages had a special rate of Rs. 1-4-0.

Proposed grouping and follows, and will be readily distinguished on the accompanying map:—

1st Group, 121 villages.—Maximum dry-crop rate Rs. 1-4-0. This group comprises (1) the 20 villages of the old Ron Samat, where the former rate was Re. 1: these villages are flat and open throughout and have easy access to the railway at two stations, but the climate is less certain than in the country further north; (2) 101 villages forming the bulk of Bádámi proper. These villages have a very favourable climate for early crops, and are traversed by the railway

(with three stations) and some inferior made roads, but they labour under considerable disadvantages in respect to internal communications. The old maximum rate in most was Rs. 1-2-0, but the group includes 5 villages rated at Rs. 1-4-0 whose special advantages do not now call for a separate maximum rate, and a few rated at Re. 1, whose slightly inferior climate is now compensated by improved communications.

2nd Group, 28 villages.—Proposed maximum rate Rs. 1-2-0. These villages form the western end of the Bádámi Táluka, have a climate inferior to the remainder, and, being further from the railway and somewhat shut in on the south and west by the rough country of Rámdurg and Torgal, have fewer advantages of communication. The old maximum rate of this group was Re. 1, but it includes two villages formerly rated at Rs. 1-6-0 (for special advantages which no longer exist), and two villages settled subsequently to the rest of the táluka.

47. The total area of rice recorded by the old survey was 753 acres, of which the Government area, was 371 bearing an assessment of Rs. 756, equal to an average of Rs. 2-0-7 per acre. There are now 732 acres of rice land in all, and of these the Government portion amounts to 376 acres with a proposed assessment (on a maximum rate of Rs. 8) of Rs. 1,258, or Rs. 3-5-6 per acre.

The garden area by the old settlement was 540 acres, of which the Government area, 265 acres, had an assessment of Rs. 771, or Rs. 2-14-7 per acre: by revision survey there are 948 acres recorded in all, the Government area being 518 acres with a proposed assessment of Rs. 1,449, or Rs. 2-12-9 per acre.

- 48. The orders of Government have been strictly followed in assessing the garden area. Land under wells existing before the settlement has been assessed within the maximum dry-crop rate, and no addition has been made on account of irrigation to the assessment of lands irrigated under wells sunk during the expiring lease. The usual addition, however, up to double the dry-crop rate has been placed on land irrigated from wells that receive benefit by percolation from tanks or from patasthal irrigation. The total Government area irrigated from wells is 307 acres with an average proposed assessment of Re. 0-15-0 per acre; the Government patasthal area is 211 acres, which will bear an average assessment of Rs. 5-8-0.
- 49. The following table shows the estimated results of the proposed rates, and is a summary of Appendix Q. I should explain that it has been necessary for the sake of the estimate to take for the existing settlement the figures of the year 1879-80, from which the classers' registers were prepared:—

	(Dry-crop	By Fo		By Revision Survey,												
Class.	Villages.	laximum Rate.	Governoccupie	nment d Land.	Govern		Gover unoccupi	nment ed Land.	To	tal.	se of Assessment						
	No. of	M a x i Rate	Acres.	Assess- ment.	Acres.	Assess- ment.	Acres.	Assess- ment.	Acres,	Assess- ment.	Increase of per cent.						
		Rs. a. p.		Rs.		Rs.	,	Rs.		Rs.							
1st	121	1 4 0	132,508	80,316	132,475	1,01,041	24,700	10,263	157,175	1,11,304	258						
2 nd	28	1 2 0	`22,427	11,369	23,288	13,059	11,419	4,101	34,707	17,160	149						
Total	149	***	154,935	91,715	155,763	1,14,100	36,119	14,364	191,882	1,28,464	24.5						

50. The increase in assessment on Government occupied area is shown to be Rs. 22,385, or 24.5 per cent, which falls on the two groups as 25.8 per cent, and 14.9 per cent. respectively.

A reference to Appendix Q. will show that the increase in the first group falls mainly on the Ron villages, though there are no increases among them so high as to demand special explanation. The general higher rate of increase on these villages, however, is due (1) to the old maximum rate having been Re. 1 while in Badami proper it was Rs. 1-2-0, (2) because in these villages, whose soil is specially rich, the revision survey has raised the old classification rate.

- 51. Among the Bádámi villages the smaller difference between the old and new maximum rates has combined with the decreased classification rate of the poor soils to bring about an average increase of less than 20 per cent., but the following special cases of increase may be noted. In Timsagar the increase of 158·3 per cent is entirely due to the utilisation since settlement of facilities for pátasthal garden cultivation which were before not so used; the dry-crop assessment in this village is now only increased by one rupee. In Tolachgod the increase of 41·4 per cent is due partly to the adjustment of the classification rate on its unusually rich soil, and partly to an increase in the pátasthal garden assessment. The gardens of this village are of exceptional excellence. In Anwal the raising of the classification rate of good soils accounts for the greater part of the special increase of 59·4 per cent, but there is also a considerable increase in the cultivated area on which the new assessment is calculated, and in Kadarkop the same two reasons may be assigned for the special increase of 41·3 per cent.
- 52. In 13 villages in the two groups the new rates are estimated to produce decrease of assessment. These are without exception of small importance in amount, and are due either to difference in the areas on which the new assessment is calculated, or to reduction of the classification rate on poor soils; in some villages both causes combine. In Mudkavi and Kerur, however, there is an additional reason, viz., that there has been no increase in the maximum rate, which will be now as hitherto Rs. 1-4-0 in the latter, while in the former the maximum rate will now be Rs. 1-2-0. In these villages there has been a special loss in population and a decrease is perhaps opportune. In Lingadhal and Idaghal the maximum rate temporarily introduced in 1862-63 and 1868-69 respectively was Rs. 1-5-0, but there seems no sufficient reason in the case of two small isolated villages to make a difference between them and the rest of the taluka in maximum rate. The classification has therefore been revised and adjusted as elsewhere, and they have been included in the second group.
- 53. The total area of Government unoccupied waste is shown as 36,119 acres, on which there is a proposed assessment of Rs. 14,364, or Re. 0-6-4 per acre. Much of this land has been but recently relinquished, and will in all probability soon be re-occupied. The area unoccupied in the current year is 41,437 acres, but it is impossible until the settlement papers are made out to give the precise assessment on this area.

54. The results of the proposed and of the expiring settlement are contrasted under every head in the following table, the figures for the latter being those for 1879-80:—

Description.	By Form	er Survey.	By Revisio	Collection of	
	Acres,	Assessment.	Acres.	Assessment,	Judi or Quit- rent.
		Rs.		Rs.	Rs
Government occupied land . Do. unoccupied arable. Inam land Unassessed, unarable hills, &c.	154,935 32,552 101,519 94,135	91,715 12,634 62,213	155,763 36,119 102,313 91,289	114,100 14,364 73,831	30,311 ·
Total	383,141	1,66,562	385,484	2,02,295	30,311

The average assessment on Government occupied land was by the former survey Re. 0-9-6: by the proposed rates it will be Re. 0-11-9, equal to an increase of Re 0-2-3 per acre.

55. In conclusion, I have only to add the recommendation that in the event of these proposals being sanctioned the new rates may be introduced, as in Hungund, in two instalments with an interval of three years.

I have the honour to be,
Sir,
Your most obedient Servant,
W. M. FLETCHER,
Superintendent, Revenue Survey, S. M. Country.

APPENDIX A.
Statement of Rainfall furnished by the Mámlatdárs.

v	Ramfall at	Bádámi,	Rainfall	at Ron.	
Years.	Inches.	Cents.	Inches.	Cents.	Remarks.
· 1871	19	33	No re	cord.	
1872	18	14	22	14	
1873	11	20	14	48	
1874	46	98 ′	40	48 9 - 36	
1875	15	85	~~22 ~	~ 36	
لىر 1876		37	7	53	
1877	80	61	34	87	•
1878	41	24	` 33 '	72 2	
1879	21	19	27	2	
1880 /	28	33	30		
1881,	25	- 39 - 3	18	. 43	
1882	30	3	34	39	
Total	296	66	285	3	
Average	24	72	25	91	

W. M. FLETCHER,

Superintendent, Revenue Survey, S. M. Country.

APPENDIX B-(1).

STATISTICAL TABLE No. III.

Details of Cultivation in A.D. 1877-78 to 1882-83.

District.	Surveyed Villages,	Crops.	PERCENTAGE GOVE	OF TOTAL CULTIVE	VATION OF
			Total.	Kharif.	Rabi.
1	2	3	. 4	5	6
129 villages of old Badámi, now in the Badámi Taluka.	Khálsat 120 villages	Jowari, red Bájri Túr Mug Kulthi Rice Miscellaneous Jowari, white Wheat Gram American cotton Country cotton Kardi or safflower Miscellaneous Garden cultivation Grass or fallow	0·1 8·4 0·6 0·3	24,549 18,842 3,580 3,478 1,582 278 7,852	1,780 1,643 617 44 8,062 640 269 357 16,634
		Total	100.0	60,161	.35,296

Note. This Statement is for Government occupied land only.

W.M. FLETCHER,

Superintendent, Revenue Survey, S. M. Country

APPENDIX B—(2).

STATISTICAL TABLE No. III.

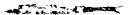
Details of Cultivation in.A.D. 1877-78 to 1882-83.

District,		Surveyed Villages.		-	. Crops.			Percentag * Gove	e of Total Cult	IVATION OF
		-			ologo,		-	Total.	Kharif.	Rabi,
		2	•		3		r	4	5	6
20 villages of old Bádámi, no Táluka.	w in the Ron	Khálsat 20 villages	:	Jowári, red Bájri Túr Mug Kulthi Miscellaneous Jowári, white Wheat Gram American cotte Country cotton Kardi or safflo Miscellaneous Garden cultiva Grass or falloy	wer	Total		198 09 23 22 0·1 34 15·7 4·3 2·0 13·9 26·1 1·1 2·1 6·0	12,761 620 1,487 1,420 90 2,187 	10,167 2,761 1,269 8,972 16,831 -684 1,356 45 3,912

Note. - This Statement is for Government occupied land only.

W. M. FLETCHER,

Superintendent, Revenue Survey, S. M. Country.



-
~

No.	Villag	çe s.	_	Days on who	ch Báza	ir	Weekly S	ales.		7		Chief Articles traded in.
1	Bádámi			Monday			All kinds of grains Groceries Cotton yarn Cloth and clothes Miscellaneous	 	Total		200 100 200 275 25	Rice, wheat, gram, bájri, jowári, tur, mug, &c. Salt, chillies, turmeric, spices, &c. Pásodis, sádis and cholis or women's bodices. Vegetables, plantains, sugarcane and other fruits.
2	Kerpr		•••	Tuesday			Grains of all kinds Groceries Cotton yarn Cloth and clothes Miscellaneous				500 800 200 400 100	Wheat, gram, jowari, rice and minor grains. Jágri, supari, salt, chillies, spices, oil, &c. Sádis, cholis or women's bodices, pasodis and dhotis, &c. Vegetables, sugarcane, &c.
3	Guledgudd			Wednesday		 .	Grains of all kinds Groceries Cotton yarn Cloth and clothes		Total		500 500 500 500 3,800	Rice, wheat, gram, bájri, jowári, tur, mug, &c. Salt, chillies, turmeric, supári, spices, &c. Cholis or women's bodices, sádis, dhotis, piece-goods, &c.
		•	-			•	Miscellaneous Grains of all kinds Groceries		Total		5,500 500 100	Vegetables, &c. Wheat, gram, rice, tur, jowári, &c. Jágri, supári, chilli s acd spices, &c.
4	Ron	***	•••	Thursday	•••	•••	Cloth and clothes Miscellaneous		Total		1,250 25 1,900	Cholis or women's bodices, sádis, pásodis, &c. Vegetables, fruit and pánvel.
5	Hullur	ıň		Monday		٠,٠	Grains of all kinds Groceries Cotton yarn Cloth and clothes Miscellaneous.		∵	 Did	150 75 30 100 10	Wheat, gram, rice, tur, jowari, mug, &c. Jagri, supari, salt, chillies, spices, &c. Sadis, cholis or women's bodices, dhotis, &c. Vegetables, fruits, &c.

					Can B	EAD.	77
Number of Villages,	District.		_	Total Population.	Number.	Percentage.	Remarks.
1	. , 2			3	4.	5	6
,		•					
129	Old Bádámi, now in Bádámi Táluka	•••	 _. {	67,500 [°] 62,973	1,845 3,831	2·7	
20	Old Bádámi, now in Ron Táluka		 {	17,821 24,939	672 1,890	3·8 7·6	

Note.—The upper figures are thought the original Survey Census in 1851, and the lower ones are those of the Census taken by Revenue Department in 1882-83.

W. M. FLETCHER,
Superintendent, Revenue Survey, S. M. Country.

APPENDIX F. (1.)

STATISTICAL TABLE No. VI.

Return of Houses, Chavdis, Wells, &c., and of live and Dead Stock.

			1	Iouses				WE	lle.			ts ànd Oughs,							Livi	в Втоск.					`		<u>, }.</u>
							,		-			<u> </u>	Horse	s and Po	nies.	Fema	le Buffa	loes		Cows.		hoxen	and	pus	Tig /		<u> </u>
District.	Surveyed Villages.	Chávdis.	Tiled	Flat-roofed.	Thatched.	Total	For Irrigation.	Drankang	Out of repair	Total	Cartes.	Ploughs,	Old.	Young	Total.	Old	Young.	Total	Old.	Young.	Total.	Cart and plough cand buffaloes	Sheep, old	Goats, 'old young.	Donkeys, old	Mules	Camele
1	2	3	4	5	6	7	8	9	10	11	12	18	14	15	16	17	18	19	20	21	22	., 23	24	25	26	37	28
29 villages of old Bádámi, now in the Bádámi Táluka.	Government	118	1-	13,935	1,046	15,101	No record.	No record	No record.	328	\$29	No record.	No record.	No record.	513	5,556	6,065	11,621	134(11	17,381	28,863	18,119	8000	_	788	:	:
		:	Superior 127	Medium 15,240	Inferior 1,028	16,890	180	187		414	1,040	6,608	305	19	3962	No record.	No record.	6,817	, No record.	No record.	11,528	16,584	288		3985	:	:

Note -The upper figures are those of the original Survey Census in 1861 and the lower ones are those of the Census taken by the Revenue Department in 1882-83.

APPENDIX F. (2).

0 villages of old Bådåmi, now in the Ron Tåluks.	overnment .	••		3,984	33	8,976	No record.	No record.	No record	56	171	No record.	No record,	No record	151	1,656	1,812	3,468	2,285	8,617	5,852	6,999	7,159	184	i	
		-	Superior 160	Medium 4,846	Infersor 940	5,746	80	39	16	Ħ	1,104	2,185	108	19	121	No record	No recard,	8,708	No record	No record	3,709	8,686	8,466	168	. '	:

Note.—The upper figures refer to the Survey Census taken in 1851 a.d the lower ones refer to the Census taken by the Revenue Department during the year 1882 83

APPENDIX G. (1).

Statement of Shops, Looms, Saw-gins, Temples, &c., and the average of Births, Deaths, and Vaccination, in 129 Villages of old Badami Taluka, for 1882-83.

Numbe				Loc	oms.		SAW	GINS.				-							Тем	PL e s.
Numbe of Villages	District	Shops.	Oil Presses.	Cotton.	Woollen	18- Saws.	16- Saws.	10- Saws.	Amoun of Value	Birt	ns.	Deat	ha.	Vaccins	tion.	Liquor Shops,	Dharam- shálas.	Tálim- khánas	Hindu.	Mussal- man.
1	2	3	4	, 2	6	7	8	9	10	11	L	12	2	18	3	14	15	16	17	18
, Э	Old Bádámi now in Bádá- mı Táluka.	146	37	2,972	11			•••		1876 1877 1878 1879 1880 1881 1882 Total .		1876 1877 1878, 1879 1880 1881 1882 Total	4,513 6,526 2,486 1,803 1,781 1,371 1,152 19,632 2,805	1877 1878 1879 1880 1881	204 313 210 485 573 334 287	6	10	18	275	70

W. M. FLETCHER,

Superintendent, Revenue Survey, S. M. Country.

Statement showing Shops, Looms, Saw-Gins, Temples, &c., and the average Births, Deaths, and Vaccination in the 20 villages of old Bádámi now in Ron Táluka for 1882-83.

lages,				Loc	Ms.		Saw-	GINNS.			***************************************			•	!	ļ			Темр	LES.	•
Number of Villages.	District,	Shops.	Oil presses,	Cotton.	Woollen.	18-Saws.	16-Saws.	10-Sаws.	Amount of Value.	Birti	8.	Deat	hs.	Vaccina	ation.	Liquer Shops.	Dharamshálas,	Tálimkhánas.	Hindu.	Mussimán,	
1	2	3	4	5	6	7	8	9	10	11		12	2 .	18	3	14	15	16	17	18	
20	Old Bádámi now in Ron Tá- luka.		38	90	41	49	1	3	Rs.	1876 1877 1878 1879 1880 1881 1882 Total Average.		1876 1877 1878 1879 1880 1881 1882 Total Average .	2,796 1,143 542 509 396 491 6,801	1878 1879 1880	241 229 299 185 503 2,563	2	7	10	134	33	21

W. M. FLETCHER, Superintendent, Revenue Survey, Southern Marátha Country.

APPE Statement of Schools in the 149 Villages of old Bádámi Táluka.

			GOVERNME	NT SCHOOLS.		PRIVATE	Schools.		
		Во	уя.	G	ırlş.	В	oys. •		
Number of Villages.	District,	Number of Schools,	Average attendance in 1882-83.	No. of Schools.	Average attendance in 1882-83.	No. of Schools.	Average attendance,	Remarks.	,
1	2	3	4	5	6	7	8	9	22
129	Old_Bádámi, now in Bádámi Táluka	7	618	2	84	18	157		
20	Old Bádámi, now in Ron Táluka	7	406	•••	47	11	110	The girls entered in column 6 attend the boys' schools, there being no separate schools for them.	

The figures entered under the head of Private Schools are those taken from the survey papers prepared at time of classification of the Taluks, viz., 1880.

W. M. FLETCHER,
Superintendent, Revenue Survey, Southern Marátha Country.

APPENDIX I.

Statement showing the proportion of land cultivated by occupants, sub-tenants, &c., in the 149 Villages of Old Bádámi Táluka, for the year 1880.

Number of Villages,	·	Total Numbe ted by occu Inámd	pants or	vated by o Inámdárs	nbers culti- ccupants or in partner- sh others.	vated by s	nbers culti- ub-tenants ey-rent.	vated by a for pro	nbers culti- ub-tenants duce or rent.	Total waste Numbers	Total Parampok Numbers.	Тот	ÀI.
,	•	Government,	Inám.	Govern- ment.	Inám.	Govern- ment.	Inám,	Govern- ment.	Inám.			Government.	Inám.
i	. 2	3	4	5	6	7	8	9 ,	10	11	12	13	14
129_	Old Bádámi now in Bádámi Táluka	7,331 88.2	4, 326 . 22 5	209 1·1	354 1·8	1,286 6·7	2,009 10·5	332 1·7	311 1·6	2,556 13 3	502 2·6	12,216 63·6	7,000 36:4
20	Old Bádámi now in Ron Táluka	3,108	934 148	408 6∙5	179	648 10:3	510 8·1	297 ◆	- 185 2·9	9 * 0·1	35 0·6	*4,505 71·4	1,808 28 6

W. M. FLETCHER,
Superintendent, Revenue Survey, Southern Marátha Country.

APPENDIX J.

Statement of Wells, Tanks, and Budkis in the old Bádámi Táluka.

		w	ells in v	ILLAGE SI	TE.	Wei	ls in Su	rafa Nor	Bres.		Deta Column	IL OF 3 TO 10.	} } 	TAI	vks.			Bo	DKIS.	
Villages.	District.	For D	inking.	For Irr	igation.	For Di	inking.	For Irr	igation.	Total.	before last	since last	According measur	ng to old rement.	According imeasur	ng to new rement.	Pa	kka	Ka	cha.
Number of Villages		In good order.	Out of repair.	In good order.	Out of repair.	In good order,	Out of repair,	In good order.	Out of repair.	,	Wells dug before Settlement.	Wells dug since Settlement.	For Drink- ing-	For Irriga- tion.	For Drmk- ing.	For Irriga- tion.	Olqi	New.	Old.	New.
1	2	.3	4	5	6	7	8	9	10	11	12	13	14	15	16,	17	18	19	20	21
•					,							,							·	
129	Old Bádámi, now in Bádámi Táluka	104	8	2	•	63	22	178	37	414	328	86	43	14	45	14	7	8	17	
2 0 '	Old Bádámí, now in Ron Táluka.	58	4	5	•••	7	5	25	7	111	56	55	24	4	27	•			•••	
<i>"</i>	<u> </u>		•		•											ŭ,				

• W. M. FLETCHER, Superintendent, Revenue Survey, Southern Marátha Country

Statement of Sales of Lands in Villages of the old Bádámi Táluka from the Records of the Sub-Rgistrar from 1876 to 1883.

					,					!	Амоима	REALIZED.	
Number.	Date of Transac- tion.	Villages.	_	Survey Number.	Land, Ind or Governme		Arable Area.	Asses	smeni	t.	Rupees,	No. of years' Multiple of Survey Assessment.	Remarks,
1	2	3	-	4,	5		6		7		8	9	10
			* ***		·		A. g.	Rs.	a.	p.		•	
1 2	1876	Kotbál, Ron	part of Part of Do.	570	Govt. Do. Do. Do. Do.		3 0 27 27 14 29 20 35 14 15	1 18 10 11 8	15 0 0 0 8	0 0	}	51.6	Private sale.
Ì		•		<u> </u>	Total	•••	77 26	47	8	0	600	12.6	Do.
3 4 5 6 7 8	31. 33. 33. 33. 33. 33.	Ron, Do, Do. Do. Hiréhál Abigeri	part of do. part of do. do. Do.	283 706	Govt. Do. Do. Do. Do. Do. Do. Do.		5 20 3 5 16 19 8 22 7 25 2 35 3 25	3 2 10 5 5 2 2	12 2 0 0 8 0 8	0800000	100 100 500 75 200	26·7 46·2 50·0 15·0 36·4	Do. Do. Do. Do. Do.
Į					Total	•••	6 20	4	8	.0	200	44.4	Do.
9 10 11 12 13 14 15 16 17 18))))))))))))))))))))))))))	Abegeri Ron, Do, Do. Katkinhali, Kendur Nandikeshwar, Budangad Hownsnur Hire Budehal	part of do	322 324 78 129	Govt. Do. Do. Do. Do. Do. Do. Do. Do. Do. Do	### ### ##############################	22 19 16 35 3 0 7 0 2 25 1 9 5 28 4 18 6 19 8 37 12 14	11 10 1 4 1 6 3 2 4 5 9	0 8 4 4 0 8 0 8 0 0	0000000000	200 500 150 600 90 200 95 60 50	18·2 47·6 120 0 141·2 72·0 33·3 27·1 30·0 11·1	Do. Do. Do. Do. Do. Do. Do. Do. Do.
		•			Total	•	23 12 Govt. due.	16 -\ 5	0	0	1,000	62.5	Do.
19 20 21 22 23	" 1877 "	Katgeri, Nılgund Ron, Hungund Ron	part of	68	Govt. Do. Do. Do. Do.		3 10 12 13 1 36 16 9 4 7 14 20	2 9 0 11 3 10	12 0 8 0 0	000000	60 190 64 100	21·8- 21·1 128·0 9·1	Do. Do. Do. Do.
					Total	•••	18 27	13	0	ō	400	30.8	Do.
24 25	, 23 12	Abigeri, Do.	part of do. Do.	215 220 59	Govt. Do. Do.	•••	6 5	2 3 6	12 8 8	0	100	36.4	Do.
	4				Total	,	17 38	10	0	0	150	15.0	, Do

26
APPENDIX K.—continued.

								*		AMOUN	T RELEASED.	
Number.	Date of Transac- tion.	Villages.	•	Survey Number.	Land, In or Governm	- 1	Arable Area,	Assess	ment.	Rupees.	No. of years' Multiple of Survey Assessment.	Remarks.
1	2	, 3		4	5		6		7	8	9	10
						-	A g.	Re.	a. p.			<u> </u>
26 27	1877	Krishnápur, Jiglur	part of	28 118	Govt. Do.	•••	15 25 11 38	10 11	0 0	83 1 00	8·8 9·1	Private sale. Do.
28))))	Basarkod		9	Do.		9 11	6	0 0	45	7.5	Do.
29	,,	Beleri,	part of		Do.	•	9 5	6 0	0 ₋ 0 8 0	80 50	13·3 100·0	Do.
30) ,,	Ron	•••	313 605	Do. Do.	••••	19 15		10 8	100		Do. Do.
31 32	"	Do. Do.	part of		Do.		8 23	5	0 0	64	12.8	Do.
33))))	Do.	do.	578	Do.		7 15	5	0 0	50	10.0	Do
34	,,	Do.	do.	369	Do.	•••	6 0	4	0 0	100	25.0	Do.
35 .	99	Do.	do.	405	Do.	•	15 0 14 11	8 8	0 0	100 100	12·5 11·8	.Do. Do.
36 37	ووا	Do. Do.	do.	769 596	Do. Do.	•••	27 28	26	0 0	400	15.4	Do.
38	"	Do.		590	Do.		19 30	16	0 0	96	6.0	Do.
3 9); ;;	Do.		773	Do.		7 3	5	0 0	95	19.0	Do.
40	"	Do.	part of	507	Do.		19 0	11	5 4	200	17.7	Do.
41	"	Hiréhál Hálkeri	do.	83 96	Do.	• • • •	11 31 14 6	8 9	0 0	96 1 00	12·0 10·5	Do. Do.
42 43	"	Do.	do.	56	Do. Do.		5 14	. 3	8 0	56	16.0	Do.
44))))	Hiréhál		324	Do.		5 25	34	0 0	100	25.0	Do.
45	,, ,,	Do.	part of	281	Do.		10 16	7	0 0	100	14.3	Do.
4 6	,,	Do.	do.	277	Do.	٠	16 4 8 16	10 5	0 0	80 1 00	8.0	Do. Do.
47 4 8	"	Do. Ron	part of	185 100	Do. Do.	••••	25 18	15	0 0	75	5.0	Do.
49	,,	Do.	•••	159	Do.		12 26	8	Ŏ Ŏ	60	7.5	Do.
50))))	Do.	part of	291	Do.		2 8	1	8 0	40	26.7	Do.
51	"	Adgal	• • •	17	Do.	•••	7 13		12 0 0 0	24		Do. Do
52 53	"	Nandikeshwar, Nandikeshwar	- 1	28 31	Do.	••••	9 12 5 31	7	0 0	50 40		Do.
54	"	Do.	•••	146	Do. Do.	***	7 20	. $\vec{\tilde{6}}$	ŏŏ	50		Do.
55	"	Budangad,	part of	49	Do.		6 37	2	8 0	25	10.0	Do.
5 6	.,	Do.	do.	52	Do.		7 15	2	6,0	25	10.5	Do.
57 58	27	Sirbadgi Kutkankeri	••••	26 79	Do.	•••	8 21 20 3	5 10	8 0	90 70		Do.
59	,,	Hire Naswi,	part of	63	Do. Do.	• • •	6 3	3	0 0	-125		Do
60))))	Belur	partor	54	Do.		10 16	7	12 0	50	6.5	Do.
61	"	Katgeri,	part of	209	Do.		11 1	8	8 0	60		Do.
62	,,	Hulgeri	do.	142	Do.	•••	13 8 4 0	8 5	8 0 1 4	100 180		Do. Do
63 64	29 '	Yekanchi Nilgund	do.	21 59	Do. Do.	•	29 14	17	0 0	295		Do
65	23 99	Do.	part of	103	Do.	***	4 0	3	0 0	100	33.3	Do
66	1878	Abigeri	do.	504	Do.		17 14	10	8 0	100		Do
67	"	Da.	nant of	155.	Do:		13 18 5 23	9 3	$\begin{array}{ccc} 0 & 0 \\ 12 & 0 \end{array}$	100 90	11·1 24·0	Do Do
68 69	"	Do. Do.	part of do.	481 235	Do. Do.	•••	8 28	5	0 0	90		Do
70	, <i>))</i>	Do,	do.	322	Do.		8 15	4	8 0	98		Do
71	, 21	Jekli	do.	249	Do.	•••	5 0	3	4 0)		1
,		, ,	Do.	221	Do.	•••	8, 0	3 1	6 0. 8 0	\	1	{
		·	Do.	324	Do,	•••	2 32			י		
					Total	•••	10 32	1	8 0	96	11.8	. Do.
7 2		Jekli,	part of	73	Cl	ľ	10 0	6	9 0	- 66	10-1	Do.
73	"	Do,	do.	65	Govt. Do.	•••	3 22	2	6.0	36		Do.
74	"	Jiglur		52	Do.		20 27	12	0 0)	1	l
'	1	-	1	198	Do.		21 15	13.	0 0	5.	1	1
		,	1	202	Do.	•••	22 14 14 33	22 10	0 0	1	1	
			, {	. 03	Do.	•••				,		
			, [•	- 1	79 9	57	8 0	400	7.8	Do.

27
APPENDIX K—continued.

<u>.</u>		,			,		-				Аморы	PRALIZED.	
- Number.	Date of Transac- tion.	Vill.	ages.	Survey Number.	Land, I or Governn		Arable Area,	Asses	smen	t.	Rupees.	No. of years' Multiple of Survey Assessment.	Remarks,
1	2		3	4	5	·	6		7		8	9	10
				١	•								
75 76 77 78 79 80 81 82 83 84 85 86	1878	Jiglur, Ron Do.	part of do part of do part of do	154 277 260 732 682 753 290 754 721 359 769 100 159	Govt. Do. Do. Do. Do. Do. Do. Do. Do. Do. Do		9 22 14 36 1 26 27 17 22 31 26 12 10 12 12 14 23 35 9 32 9 10 25 18 12 36 2 8	Rs. 4 9 1 20 17 15 10 7 16 7 5 15 8 1	a. 4.5000008008008	P. 04 0000000000000000000000000000000000	50 200 80 100 100 55 70 50 200 270 140	11.8 21.4 80.0 5.0 5.9 3.7 7.0 67 12.5 38.6 25.5	Private sale. Do. Do. Do. Do. Do. Do. Do. Do. Do. Do
			*		Tot	al	40 22	24	8	0	200	8·2	Do.
87 88 89 90 91 92 93 95 96 97 98 99 00 01 02 03 04 05	22 23 23 23 23 23 23 23 23 23 24 25 27 27 27 27 27 27 27 27 27 27 27 27 27	Ron, Do. Do. Do. Do. Do. Do. Do. Halkeri, Hosshali Do. Do. Do. Abigeri Do.	part of do. do. part of part of do. part of	39 37 474 35 95 69 117	Govt. Do. Do. Do. Do. Do. Do. Do. Do. Do. Do		5 0 9 6 6 0 11 18 12 26 13 15 6 20 9 8 18 12 10 17 2 19 19 32 11 13 13 29 29 27 11 23 13 18 14 8 17 26 3 28	3 5 5 8 10 5 7 15 7 12 8 11 7 8 9 12 0	0 12 0 0 0 0 0 0 0 0 0 0 0 0 0 0 0 0 0 0	00000080004000000000	100 200 96 300 100 100 100 200 50 80 100 90 75 80 200 100	33 3 34 8 19·2 37·5 12·5 10·0 17·6 14·3 7·1 50·5 8·3 11·2 6·5 11·0 23·5 11·1 12·5	Do.
		ì	,		Tot	al	21 14	12	12	0	200	15.7	Do.
06 07 08 09 10	2) 2) 2) 2) 2)	Abigeri, Jekli Do. Do.	part of do. do. do. Do. Do.	240 270 94 62 45 46 51	Govt. Do. Do. Do. Do. Do. Do.		5 4 12 25 4 30 9 34 4 29 4 37 9 5	2 8 3 6 3 6	0 12 8 8 4 4	0 0 0 0 0 0	60 100 100 80	30·0 11·4 28·6 12·3	Do. Do. Do. Do.
	,			,	Tot	al	18 21	13	.3	0	96	7:3	Do.

28
APPENDIX K—continued.

e-mail-reg-	<u> </u>			{				AMOUNT	REALIZED.	
Number.	Date of Transac- tion.	Villages		Survey Number.	Land, Inam or Government,	Arable Area.	Assessment.	Rupees.	No. of years' Multiple of Survey Assessment.	Remarks.
1	2	'3		4	. 5	6	7	8	. 9	10
						A. g.	Rs. a. p.		•	,
111 112 113 114 115 116 117 118 119 120 121 122 123 124 125 126 127	1879	Jekli, Do. Beleri Mudengudi Do. Mádalgeri Ron Do.	part of do. Do.	6 19 106 132 147 589 283 712 238 202 38 14	Govt Do	A. g. 1 13 2 0 13 35 19 1 15 12 8 11 12 38 3 0 24 18 13 31 9 11 15 16 12 3 19 11 7 12 14 8 13 ,28 3 30	0 13 4 1 0 0 12 0 0 14 0 0 8 0 0 3 8 0. 11 5 4 2 1 3 18 0 0 10 4 0 7 8 0 13 0 0 19 0 0 5 8 0 11 0 0 2 13 4	50 50 90 100 100 100 200 100 100 100 10	60·0 50·0 7·5 7·1 12·5 27·4 8·8 48·1 11·1 9·8 20·0 15·4 10·0 5·3 10·9 22·5	Private sale, Do.
		-		022	Total	17 18	13 13 4	100	7·2	Do.
128 129 130 131 132 133 134 135	" " " " " " " " " " " " " " " " " " "	Ron Do. Do. Do. Hosahali, Do. Ron Sabalhunshi, Bachingud	part of do. do. do.	248 595 5474 60 52 45 19 23 13	Govt Do	18 83 6 30 2 15 10 17 9 16 16 35 12 5 4 16 17 7 13 28	16 0 0 7 0 0 1 15 4 7 0 0 7 8 0 11 0 0 9 0 0 4 2 0 8 0 0 7 0 0		12·5 7·1 48·5 7·1 13·3 7·3 9·1 23·3	Do. Do. Do. Do. Do. Do. Do. Do.
					. Total	30 35	15 0 0	100	6·7	Do.
137 138	1880	Abigeri, Do.	part of	294 433 317	Govt Do Do	2 0 25 17 25 0	0 12 0 21 0 0 16 0 0	25	33·3 •	Do.
					Total	60 17	37 0 0	800	21.6	Do.
139 140 141 142 143 144	33 33 39 33 73 33	Abigeri Do. Ron, Do. Do. Hirehál	part of do. do.	630 52 617 723 30 100 234	Govt Do Do Do Do Do	31 23 31 36 14 30 19 23 16 6 8 38 20 4	20 0 0 21 0 0 10 8 0 17 0 0 15 0 0 5 0 0 13 0 0	100 100 66 100 200	5·0 4·8 6·3 5·9 13·3	Do. Do. Do. Do.
		-	I		Total	29 2	18 0 ,0	100	5·6	Do.
145	,,	Hosahali,	part of Do. Do.	41 121 10	Govt Do Do	7 35 8 20 5 22	5 12 0 6 4 0 3 0 0	<u>,</u>		
			,		Total	21 37	15 0 0	100	6:7	Do.

29
APPENDIX K—continued.

		, ,						•		Amour	T REALIZED.	
Namber,	Date of Transac- tion.	Villages	•	Survey Number.	Land, Ir or Governm		Arable Area.	Assessme	en t ,	Rupees.	No of years' Multiple of Survey Assessment.	Remarks.
1	2	3		4	5		6	. 7		.8	9	. 10
							A σ	Rs. a	i. p.			
146 147 148 150 151 153 154 155 157 158 160 161 162 163 164	1880 . 1881 . "" "" "" "" "" ""	Holimanur, Kendur Bádámi Ron Do.	part of do. part of do. part of do. do. do. part of do. do.	117 399 690 283 247 411 359 496 221 422 775 72	Govt. Do. Do. Do. Do. Do. Do. Do. Do. Do. Do		A. g. 7 6 0 31 2 5 27 32 9 15 3 5 20 32 21 8 9 33 19 18 16 10 12 1 12 1 1 22 30 11 34 17 23 12 0 19 1	RS. 2 4 4 4 4 0 19 6 8 2 17 0 17 0 17 0 18 0 18 0 18 0 19 0 17 0 17 0 18 0 18 0 18 0 19 0 17 0		25 95 130 900 100 60 300 288 200 100 28 100 300 200 80 200 100 68	5·9 237 65·0 47·4 15·4 27·7 17·6 15·2 28·6 11·8 10 0 8·7 75·0 11·1 89 16·7 10·3 40	Private sale. Do. Do. Do. Do. Do. Do. Do. Do. Do. D
165 166 167 168 169 170))))))))	Madalgeri, Do. Holimanur, Hullur Hıréhál Abigeri	part of	147	Govt. Do. Do. Do. Do. Inám		14 1 8 11 7 20 27 25 9 37 29 4 Govt due.	9 0 3 8 4 8 18 0 7 0 18 0	3 0 3 0 0 0 0 0	100 100 100 300 100 170	11·1 28·6 22·2 16·7 14·3 9·4	Court. Private sale. Do. Do. Do. Do. Do. Do. Do.
171 172 173 174	2) 8) 2)	Abigeri, Do. Do. Do.	part of	221 490 131 194 482	Govt. Do. Do. Do. Do.	•••	12 1 14 9 33 14 12 5 19 2	3 8 9 0 18 0 7 0 14 0	0 0	1 1	8 0 11 1 11 1	Do. Do. Do.
					Total	••	31 7	21 0		200	9.5	Do.
175 176 177	" 1882	Kotbál, Do. Bádámi	part of do, do,	198 118 381	Govt. Do. Inám) 	6 0 7 37 4 22 Govt.due.	3 14 6 8 3 4 3 4	0	64 80 40	16·5 12·3 12·3	Do. Do. Do.
178 179 180 181 182 183	2) 2) 2) 2) 2) 3) 3)	Tolachgod, Siwapur Asangi, Hire Naswi, Patadkal, Ron Do.	part of do.	84	Govt. Do. Do. Do. Do. Do. Do.	•••	2 23 16 29 8 0 4 7 9 19 16 30 19 10 16 30	2 0 10 0 4 0 3 4 6 0 16 0 16 0	0 0 0 0 0 0	80 600 80 64 40 60	40 0 60·0 20·0 19·7 6 7 3 7	Do. Do. Do. Do. Sold by auction by decree o Court,
10=		n •			Total	•••		33 0		500	15.2	Private sale.
185 186 187 188 189	,, ,, ,, ,, 927—8	Ron Do. Do. Do. Do.	 	424 420 45 545 281	Govt. Do. Do. Do. Do.	•••	8 18	11 0 27 0 9 0 7 0 8 0	0 (100, 500 82 50 100	91 185 9:1 71 12:5	Do. Do. Do. Do. Do. Do.

30.
. APPENDIX K—continued.

-				• ,	,		-				AMOUNT	REALIZED.	·
Number.	Date of Transac- tion.	, Village	s.	Survey Number.	Land, In or Governme		Arable Area.	Asses	sment,		Rupees.	No. of year's Multiple of Survey Assessment.	Remarks.
1	2	3		4	5	ı	6-		7		8	9	10
						•	A. g.	Rs.	a. ']	o.			,
190 191 192 193 194 195	1882.	Ron, Do. Do. Kurhati, Hıréhál Madalgeri, Maranbasri	part of do.	707 711 90 333	Govt. Do. Do. Do. Do. Do. Inám	•••	7 9 8 24 13 3 6 30 9 37 3 11 18 17 Gov. due.	4 5 7 4 7 1 10 10	8 (0 8 (0 4 (0 0 (0 0 (0		92 100 100 100 100 90 100	20·4 20·0 13·3 23·5 14·3 90·0 10·0	Private sale. Do. Do. Do. Do. Do. Do. Do. D
197 198 199 200 201 202 203 204 205 205 207 208 210 211	" " " " " " " " " " " " " " " " " " "	Bhoslápur, Jigalur Holimanur Abigeri Do. Do. Do. Do. Jekli Hawasnur Maneri, Hire Naswi, Do. Katgeri	part of part of part of part of do. do.	118 198 451 393 470 522 630 99 223	Govt. Do. Do. Do. Do. Do. Do. Do. Do. Do. Do		16 6 11 38 19 8 29 18 10 29 32 26 23 16 31 23 5 33 21 26 9 12 2 12 14 10 15 19 26 34 16 26	24 14 20 3 12 6 2	0 0 0 0 0 0 0 0 0 0 0 0 0 0 0 0 0 0 0		200 100 98 400 100 400 400 400 200 40 60 100 100	15·4 9·1 7·5 14·8 13·0 16·7 28·6 20·0 28·6 16·7 6·7 80·0 16·7 12·9	Do.
				•	Total	•••	43 20 Gov. due.	32 12	0 (.100	3·1	Do.
212 213 214 215 216 217	22 22 22 22 22 22	Katgeri Injanwari, Parwati Do: Timsagar, Nilgund,	part of do. do. do. do.	48 37 97 61 48 199	Govt. Do. Do. Do. Do. Inám	***	16 34 11 5 4 39 7 3 2 3 3 32 Gov. due.	11 5 2 2 2 2 2 3 2	8 (0 10 (0 8 (0 8 (0 8 (0		100 130 100 50 50 100	8·7 26.0 38.1 20.0 20.0 33.3	Do. Do. Do. Do. Do.
218 219 220 221 222	22 22 22 22	Ron, Do. Do. Bhoslapur, Maranbasri	part of do. do. do.	339 238 32	Govt. Do. Do. Do. Do. Do. Do. Do.		13 3 1 20 13 31 16 6 22 34 23 2 22 5	7 0 10 13 17 17	0 (100 100 100 300	13·3 200·0 9·8 23·1	Do. Do. Do.
				-	Total	•••	68 1	48	0 (2	300	6.2	Do.
223 224 225 226 227 228 229	2) 2) 2) 2) 2) 2)	Maranbasri , Do.	part of	. 119 29 11	Govt. Do. Do. Do. Do. Do. Do. Do.		30 26 19 28 18 33 10 38 14 1 24 12 29 24 36 10	19 13 8 5 9 13 18 23	0 0 0 0 0 0 0 0 0 0 0 0 0 0 0 0 0 0 0 0		100 100 50 100 100 100	52·6 7·7 6·2 20·0 11·1 7·7	Do. Do. Do. Do. Do.
					Total	4	65 34 1	41	0 0		300	7-3	· Do.

31
APPENDIX K—conclu

												AMOUN	T REALISED.	-
Number.	Date of Transac- tion.	Villag	ges. ,	Survey Number.	Land, In or Governme			able ea.	Asses	smer	nt.	Rupees.	No. of years' Multiple of Survey Assessment.	Rumarus.
1	2	3	•	4	5		,	6 .		7		8	9	10
							A.	g.	Rs.	a.	p.			· · · · · · · · · · · · · · · · · · ·
230 231 232 233 234	1833	Maranbasri Do. Do. Krishnapur Hiréhal,	part of	40	Govt. Do. Do. Do. Inám		14 7 14 12	22 34 23 23 32 due	14 10 5 10 7	0 0 8 0 0	0 0 0 0 0	100 100 50 200 100	7·1 10·0 9·1 20 0 14·3	Private sale Do Do. Do. Do.
235	,,	Hıréhál		335 337	Govt. Do.		60	20 7	21 20	0	0	}		
		•			Total		65	27	41	0	Q,	800	19.5	Do.
236 237	"	Hiréhál Kotbál		14 183	Govt. Do.	•••	10 21	14 28	5 16	0	0	88 200	17·6 12·5	Do. Do.

W. M. FLETCHER, Superintendent, Revenue Survey, Southern Marátha Country.

APPENDIX L.

Statement of Leases in Villages of the old Bádámi Táluka compiled from the Sub-Registrar's Records from 1876 to 1883.

No.	Date of Transac- tion.	Villages.	`	Survey Numbers.	Land, Inám or Government.	Arable Area.	As sessment	Amount realized.	Period of Lease,	Sum paid in advance or how.	Government Dues paid by		
1	2	, 3	-	4	5	6	7	8	9	10	11 .		
. 1 2	1876	Kotbál, Benhál	part of	76	Government.	A. g. 6 0 4 4	Fis. a. p. 8 14 0 2 8 0	Rs.	12 years 30 ,,	Do	Lessec.		
3 4_	",	Ron	Part of Do.	446 447	Do Inám Do Do Do	10 17 28 7 28 0 16 5 17 29	9 8 0 10 8 0	}	26 ,,	D ₀	Do.		
		*		:	Total	90 1 Govt. due	55 0 0 50 0 0	700	5 "	Do	Do., who also gives one maund of jowari to the owner yearly.		
, 5 6	18 11	Ron Do	*** ***	1 701	Government. Inám	31 37 27 12 Govt. due.	22 0 0 20 0 0 2 0 0	160 300	8 ,	Dó Do	Owner.		
`7~	"	ָׁם `	part of Do. Do. Do.	61 62 63 155	Inám Do Do	16 12	11 0 0 8 8 0 11 0 0 8 8 0	}		•			
					Total	54 27 Govt. due.	39 0 0 12 3 0	400	10 " ′ …	Do	Do.		
8 9 10 11 12	1877 "	Kulgeri, Abigeri Hulur Sirbádgi Sal	part of do.	- 568	Government. Do Do Do Do, Do,	9 22 12 24	4 8 0 8 8 0 16 0 0 9 0 0 9 0 0 3 0 0	90 200 380 200	29 " 26 " 22 " 22 "	Do Do Do	Do. Owner. Lessee. Owner.		
	,	,			Total	16 20	12-70 0	100	19 "	Do	. Do.		
13 14 15	1878	Sul, Abıgeri Jekli,	part of part of Do.	557	Government. Do Do Do	6 25 19 14 4 29 4 38	6 0 0 13 0 0 3 4 0 3 4 0	} 100 100	14 ,, 8 ,,	Do Do	Do. Juggan		
				-	Total	9 27	6 8 0	eo	4 ,,	Do	Owner.		

B 927-9	7	1878	Jekli, Bhosláp	ur	***	part of	237 84 99	Government. Do	29 3	6 1 29 9	2 0 0 0 0 0	}	96	12 J	70ar s		In advance	Lessee.		
6		-					,	Total	36 3	38	0 0		300	26	13		Do	Do.		
18	1	"	Ron,			part of	38	Gevernment.	15 16	13	0 0		£ 0	9	,,		Do	Lessee and owner,	half by	
19	9	"	Do. Do.	•••	***		693	Do Inám			0 0 0 0 0 0		48 200			•	Do Do	Lessee.		
2° 2° 2°	1 2	"	Hulur, Do.			part of do.	86 381	Government.	6 23	-11	14 6 12 6		200 200	22 16		•••	Do Do	i		
24	4]	>9 99	Abigeri Untar	•••	•••		467 220	Do Do	13 9	8 8	8 0 8 0	`	200 100 240	18	"		Do	-		
2		**	Kerur	•••	•••	•••	21	Do		16	0 0		216	9	39 39	•••	Yearly instalment of Rs. 24.	Owner; if he fails, deduct it from t amount of instalm	he yearly	
2°	7	1879	Abigeri Krishná	 pur	***		88 33	Government Inám Do.	35 23	16 23	0 0	,	300	3	"	•	Do. of Rs. 100 .	Lessee.		
			i	t	ı	part of	42 38	Do	23, 36 10 33	16 7 1	0 0 12 0	3								
		`	4			,	,,	Total	70 12 Govt. due	46 39	12 0 0 0		300	12	,,		In advance	Do.		జ
2 2	8)) 3)	Ron Do.	•••	•••	part of	498 379	Government Do	33 6 1 35	22 1	0 0 8 0	-	200 26			::	Do Do	Owner, Lessee.		
3° 3	0	;;	Do. Hulur		,	do. do.	208 383	Do	3 0	2	8 0 8 0		50 120	21	•,		Do Do	Do.		
9 23333333333	3	i%80	Halkeri Krishna	ipur	•••	do.	1/36 26	Do Do	6 14 27 2	17	0 0		138 96		"		Do Do	Owner.		
3	4	"	Helur	, ***	***		30 36	Do Do	12 7 7 33	10 5	0. 0 0 0	}			•					
				,				Total	20 0	15	0 Q		300	14	ń		Do	vance it at Rs.	l-9-0 per	
3:	5	3,00	Belur	. ***	•••		112	Government.	13 0	12 11	8 0'		37 <u>1</u>	5 12 ⁻	,,		In advance	cent. per mensem Lessee.	interest.	
3	°	1881	Sirbadg	1	•••	· · · · · ·	19	Inám	Govt. due	11 2 1	0 0		480	127	33	***	Yearly instalment of Rs. 40.	Owner.		
3	7	"	Ron	•••	•••		- 526	Do	12 36 Govt. due	10 10	0 0 0 0		200	16	"	•••	In advance	Lessee.		
3	8	- 7,	Do.	***	•••	•••	178	Do	26 15 Govt. due	12 4	0 0 8 0		100	5	"		Yearly instalment of Rs. 20.	Owner.		
3	9	',	Do.			part of	776	Do	15 24 Govt. due		8 0 8 0	-	320	8	7)		Do, of Rs. 40	Do.		

No.	Date of Transac-	Villages.	Survey Number.	Land, Inám or Government.	Arable Area.	Assessment.	Amount realized.	Period of Lease	Sum paid in advance or how,	Government dues paid by.
1	2	3	4	5	6	7	8	9	10	11
					A. g.	Rs. a. p.	Rs.	•		
40	1881	Ron	410	Inám	20 7 Govt. due.	16 0 0 6 0 0	450	15 years	Yearly instalment of Rs. 30.	Lessee.
41 42 43	> 2 > 3 > 3	Do	685 743 109 123	Government. Do Inám Do	28 31	16 0 0 24 0 0 11 0 0 25 0 0	150 396 }	16 ,,		
				Total	47 22 Govt. due.	36 0 0 25 0 0	100	15 "	In advance	Lessee.
44 45 46	1882	Abigeri part of Tolachgod Part of	234 84 23 30	Government. Do Do Do	4. 34 9 13 11 28 8 4	2 8 0 5 8 0 9 0 0 7 0 0	50 40 }	11 ,,		l n
		*		Total	19 32	16. 0 0	150	12 ,,	. Do	Lessee.
47	,,	Kelwádi	. 128	Inám	15 2 Govt. due.	13 0 0 13 0 0	100	11 "	Do	. Do.
48	"	Maninagar	88 89 90	Inám Do Do	12 4 11 · 1 19 · 35	11 0 0 12 0 0 22 0 0	•	·		,
		_		Total	43 0 Govt. due.	45 0 0 27 0 0	472	8 ,,	Yearly instalment of Rs. 59.	Owner.
49	· ,,	Kadarkop, part of Do.	136 137	Inám Do	6 - 26 7 35	4 12 0 4 0 0		-		
	`		,	Total	14 21 Govt. due	8 12 0 5 0 0	145	30 - "	In advance	Lessco.
50 51	29 29	Hulasgeri Mangalgud, part of Do. Do.	24 16 12 12	Government. Inám Do	1 0	19 0 0 5 12 0 1 0 0 2 0 0	180	8 "	Do. :	Owner.
				Total	8 S9 Govt. due	8 12 0 4 0 0	375	13 "	Do	Lessee.

52	1882	Kagalgaon	•••		22 128	Inám Do	1 35 9 14	1 4 0 7 0 0	i		•			,	
						Total	11 9 Govt. due.	8 4 0 3 0 0	80	20	ycars	•••	Do	•••	Ļessce
53	42	Ron			408	Inam	16 10 Govt. due.	11 0 0 11 0 0	420	15	"	•••	Yearly instalment Rs. 28.	of	Owner.
54 55	99 99	Do Do	. ***		45 414	Government. Inám	12 5 23 19 Govt. due.	9 0 0 16 0 0 6 0 0	80 220	11 5	", ",	€	In advance Yearly instalment Rs. 44.		Lessee. Owner.
. 56	,,	υ ₀ ,	***	•••	177	Inám	26 33 Go v t. due.	23 0 0 7 3 0	100	5	133	•••	In advance		Lessee.
57 58	, 29 23	Hullur, Jigalur	•••	part of	336 164	Government. Inám	2 39 12 12 Govt. due.	2 8 0 8 0 0 5 8 0	80 96	16 12	"	•••	Do. Yearly instalment Rs. 8.	of	Do. Do.
59	39	Hosahali	•••		47	Do	25 30 Govt. due.	16 0 0 6 0 0	180	15	"	•••	Yearly instalment Rs. 12.	of	Do.
60 61.	79 29	Holimanur, Abigeri	419	part of	138 649	Government. Inám	12 32 29 4 Govt. due.	8 0 0 18 0 0 5 10 0	200 150	23	"	-•, •	In advance Yearly instalment Rs. 50.	of	Do. Owner.
62 63 64	1883	Tolachgod, Do. Anwal		part of do. do. Do.	26 25 5 11	Government. Do Do	8 0 2 14 5 12 1 38	7 0 0 2 8 0 3 0 0 1 8 0	80 50	7 9	g)		In advance Do,	•••	Lessee. Do.
				1		Total	7 10	4 8 0	100	9	,,	•••	Do	•••	Do.
65	. 17	Kerur,		part of	380	Inám	13 18 Govt. due.	12 0 0 4 8 0	175	25	33	•••	Do	•	Do.
66	,,	Belur	•••	• • • • • • • • • • • • • • • • • • • •	33	Do	13 , 38 Govt. due.	8 0 0 3 0 0	108	12	"	•••	Yearly instalment , Rs. 9.	of	Owner.
00. 69 70	21 22 22 23	Yekanchi, Maranbasri Do. Hosahali	· · · · · · · · · · · · · · · · · · ·	part of	63 193 194 66	Government. Do Do Inám	1 8 32 38 24 38 23 15 Govtdue.	1 0 0 23 0 0 19 0 6 10 0 0 4 0 0	90 300 100 110	25 7 10 11	7) 7) 78 77	•••	Do	of	Lessee. Owner. Lessee. Do.

APPENDIX L-concluded.

No.	Date of Transc- tion.	Villages.	Survey Land Number, Go	l, Inám or vernment.	Arable Area.	Assessment.	Amount realized.	Period of Lease.	Sum paid in advance or how,	Government dues paid by
1	2	·3	4	5	6	7	8	9	10	' 11
71	1883	Hiréhál	60 Iná	m	A. g. 17 8 Govt. due.	Es. a. p. 13 0 0 8 10 0	Rs. 230	32 years	In advance	Less
72	73	Jekli `	124 125 Gov	rernment. Do	3 36 31 20	3 0 0 22 0 0	}	,		
		-		Total	35 16	25 0 0	320 _	9 "` ".	Yearly instalment of Rs. 35-9-0.	Owner

W. M. FLETCHER, Superintendent, Revenue Survey, Southern Marátha Country. APPENDIX M.

APPENDIX M.

Statement of Mortgage Transactions in Villages of the Old Bádámi Táluka, 1876 to 1883, compiled from the Sub-Registrar's Records.

No				Village	s.	Survey Number	Land, Inám or Government	Arable Acres.	Asse	ssmen!	Amount of Debr	t For what	Land is whose possession.	Interest payable per cent.	Government Assessment to be paid by	Penalty on non-payment within date fixed and any other condition.
1	2	2		3	***************************************	4	5	6		7	8	9	10	11.	12	13
					•		-	A. g.	Rs.	a. p.	Rs.			Rs. a. p.		-
1	1876	••	Kotbál	• •		30	Government	30 6	18	0 0	200	or till debt is			Mortgagee .	Mortgagee's possession to continue till payment in full.
2 3	"		Do. Ron	•••	***	· 88	Do Inám	10 32 27 19 Govt.due	5 18	0 0 0 0		repaid. 2 years. 1 year	Do	2 0 0	Owner Nothing is due to Government	Do. do. Do. do.
4	77	•••	Do.,		part of	277	Government	12 0	7	0 0	200	2 years.	Mortgagee		Owner	Do. • do.
5 6	"		Do. Injanwári,		do. do.	5 37	Do Do	16 11 22 10	12 10	4 0 0 0		3 ,, 1 year.	Do Owner	2 0 0	Do Do	Land to lapse to Mortgagee. Mortgagee's possession to connuctill payment in full w
7	"		Budangad	•		3	Do	16 7	8	0 0	150	10 years.	Mortgagee		Do	interest. Mortgagee's possession to cor
8 9	13 77	•••	Katgeri, Batkurki	,	part of do. Do	265 4 3	Do Do Do	3 10 6 0 3 0	2 4 1	12 0 0 0 8 0	13	l year	Owner	2 `0 0	Do	nue till payment in full. Land to lapse to mortgagee.
	,	1					Total .	9 0	5	8 0	50		Mortgagee		Mortgagee	Land to lapse to mortgagee.
0	1877	***	Ron	•••		718	Government	9 37	· 6	0 0	100	y. m 1 2	Owner	2 1 4	Owner	paid within the time agrupon, the mortgagee is to tain possession as interest Rs. 50. On payment of remaining Rs. 50 with interest
1 2	72 73		Hoshalli (Ron	•••		107 775	Do	21 21 16 11	15 12	0 0 0 0		2 years. 1 year	Do Mortgagee	2 0 0	Do	the land to be given up. Land to lapse to mortgagee. Land to remain in possession
3	28	•••	Abigeri	•••		428	Do	30 39	17	0 0	300	2 years.	Do	1	Do.	mortgagee until redeemed. If principal and interest are paid within the time agreed land to remain in possession
4	23		Beleri,		, part of	8	· Do	4 0	2	8 0	100	l year	Do	•••	Do,	mortgagee until such payme Land to remain in possession mortgagee till payment.
5			Basarkod		,	34	Do	11 2	6	0 0	100	6 years .	Do		Mortgagee	Do. do.

cus	
- 77	
ب	
-	

16	. _	1	Boleri,	part of	8	Do	13 35	10	0 0	190	4 ,	Do.	1			Owner		Land to be sold in satisfaction,
10	,,	•••	Dolors,	part of		D 0	10 00	10	0 0	150	4.,,	10.	***	••	•	Owner	•••	owner making up any defici- ency.
17	"	•••	Basarkod,	do.	65	♣ Do	7 18	6	5 4	135	l year .	Do.		••	•	Mortgagee owner, hal each.	and f by	Mortgagee's possession to conti-
18	"		Ron,	do.	30	Do	1 ^ ^		8 0	75	2 years.					Owner Do.	••	Do. do.
19 20	99 27		Do. Ron	do.	30 210	Do	1 33 00	7 13	8 0	75 300	2 ,,	Do. Do.		••		Do.	•••	Do. do.
21	"	••	Do.,	part of		Do		5	12 0	270	9 months	Do.	•••	••	•	Do.	••	Land to be sold in satisfaction, owner making up any defici- ency.
22	,,	•••	Do,	do.	405	Do	13 26	8	0 0	48	2 years.	Do.		2	4	Do.	••	Mortgagee's possession to conti- nue till payment in full with
23	,,-	•••	Ron .		596	Do	27 28	26	0 0	240	2 ,,	Do.				Do.		interest. Mortgagee's possession to conti-
			D.			i '				ľ	1	Į	1	2		Do.		nue till payment in full. Land to be sold in satisfaction,
24	"	•••	Do		233	Do	4 8	1	0 0	264	1 year	Owner	"	Δ.	L 41	D 0.	•••	owner making up any defici-
25	"	•••			108	Do	15 15		0 0	184	1 ,,	Do. Mortgagee	.		0	Do, Do,	•••	Do. do. Mortgagee's possession to conti-
26	27	• •	Do,			Do		16	0 0	180	is repaid.	ł	' ' '	••	•		••	nue till payment in full.
27	*3		Do.		35	Do	19 1	17	0 0	180	Do	Do.	•••	••	•	Do.	•	Do. do.
28	3) ,		Do		422	Do	12 1	11 1	1 0	75	1 year	Owner		2	4	Do.	.,.	Land to be sold in satisfaction, owner making up any defici-
				•		`											`	ency.
29 30	- ,,		Do.,	part of		Do	2 4	1		65	2 years . 1 year	Do. Do.		2 1		Do. Do.	•••	Do. do.
31	99 9)	•••	Do. Do.	do.	671 251	Do Do	3 26 5 0	2 1 4	12 0 6 0	54 122	2 years.	Mortgagee		. ت	. 1	Mortgagee		Mortgagee's possession to con
32	,,		Do.	do.	703	Do	7 13	5.	0 0	340	1 year	Owner	.	2 · 1	4	Owner		nue till payment in full. Land to be sold in satisfactio
,						20				010								owner making up any defic
33	,,		Do.	do	635	Do	17 4	13	0 0	1			Į				į	ency.
				•	4 88	Do	0.4		0 0]}								
				•		Total	51 12	32	0 0	175	1 ,	Do.		2	4	Do.	•••	Do. do.
		٠.											İ					4
34	- ,,	•	Ron	•••	359	Government	19 25	14	0 0	200	Until debt	Mortgagee	,	3	2 0	Do.	<i>,</i>	Land to remain in possession a mortgagee as payment of in
		-						}			with in-							terest on Rs. 60 only, and th
							ì											interest due on the remainir Rs. 140 to be paid in cas
;							1											yearly until the whole amount i.e., Rs. 200, has been paid.
			•				ŀ	}	ı			-			_			
35	,,	•••	Do.,	part of	702	Do	7 9	4	8 0	190	2 years .	Owner	•	2	L 4	Do.	•	Land to be sold in satisfactio owner making up any defic
0.1	,					_				ļ,		-		,		D-		oncy. Do. do.
86	,,	•••	Do.		515	Do	13 16	10	0 0	150	2 ,, .	Do	٠	2	1 4	Do.		10. 40.

-						-		٠. تــــ	<u> </u>		, 		<u> </u>	
Number	Date of Transac- tion.	Villages.		Survey Number	Land, Inám or Government.	Arable Acres.	Assessm	ent.	Amount of Debt .ncurred	For what	Land in whose possession	Interest pay able per cent per mensem	Assessment to be	Panalty on non-payment within date fixed and any other condition.
1	2	3		4	5	6	7		8	9	10	11	12	13
						A. g.	Rs. a.	. p.	Rs.		-	Rs. a. p.		
37	1877	Hiréhál	Part of	1 170	Government Do	5 23 13 24	2 0 10 0	0	<u></u>	•				
					Total	19 7	12 0	0	76	8 months	Owner	2 1 4	Owner	Land to be sold in satisfaction, owner making up any defici-
38	,,	Do	part of	315 131	Government Do	4 26 12 33	3 8 6 0	0						ency.
					Total	17 19	9 8	0	400	l year	Do	2 1 4	Do	Do. do.
39 40 41 42	37	Hìréhál Do Do` Holé Manur,	part of	256 307 106 39	Government Do Do Do	13 14	18 0 12 0 8 0 12 8	0	200 186 140 200	6 months 6 , 1 year 3 years .	Do Do Do Mortgagee	$\begin{array}{c ccccccccccccccccccccccccccccccccccc$	Do Do Mortgagee and owner, half b	Do. do. Do. do. Mortgagee's possession to conti-
43 44	77 ···	Do. Injanwári	do.	120 36	Do		8 8 18 0	0	250 500	4 ,,	Do	1 0 0 0	each. Mortgagee Do	. Do. do.
45	7k ***	Tolachgod,	part of Do. Do.	30 31 68	Do Do	1 34	11 4 1 8 1 4	0	}	-		-		custo of non-payment.
Ì					Total	15 10	14 0	0	150	6 "	Do		Owner ,	
1 6	,,	Tolachgod,	part of Do.	19 71	Government Do	1 13 7 29	1 4 6 8					,		nue till payment in full.
.					Total	9 2	7 12	0	100	3 months	Owner	. 200	Do	Do. do. with interest.
47	,,	Parwati	•••	78	Government	17 14	, 8 0	0	425	10 years.	Mortgagee		Do.	Mortgagee's possession to conti-
48 49	» ···	Nandikeshwar, Majré Timapur,	part of do.	151 94	Do. • Do	1 = 01	5 8 4 0		-50 200 -	6 months 3 years .	Owner Mortgagee	1 9 (Do. Do.	nue till payment in full. Land to lapse to mortgagee. Should the mortgagee have to pay the rent, interest at the rate of Rs. 2-1-4 per cent. per mensem to be charged on the
50	1,	Do	•,• ·	42 30	• Do Do	1 200	3 0 1 8	0	}	,				amount.
					Total	5 8	4 8	0	200	5 "	Do		Do	Lender's possession to continue till payment in full.

51	"	•••	Anwál	•••	•••	123	Government	13 0	13	0 0	160	ļ ¹¹ "	Do.	•••	***		Do.		Should the mortgages have to pay the rent, interest at the rate
52 53 54	91 12	•••	Umtár Katarki Hulasgeri	•••	···	199 47	Do Do	7 27 21 28	18	0 0	300	12 ,,	I D-	•••		•	Do. Do.	٠.	of Rs. 2-1-4 per cent. per mensem to be charged on the amount. The land to remain in his possession till the full amount is paid. Do. do. Land to lapse to mortgagee.
					•	43	Do Total	12 33 23 0	12	0 0	-}	2 "	D ₀ .		2 0	0	Do.	•••	Do. do.
55 56	y) ')	;	Bádámi Do.	•••		130 155	Governments Do	7 15 6 1	4 3	0 0	100	3 ,,	1 D		•••	•	Do. Do.	•••	Do. do. Mortgagee's possession to conti-
57	1878	3	Jekli,		part of Do. Do.	131 129 127	Do Do Do	5 0 4 23 12 13	4 3 8	6 0 0 0 2 0	15	,	-					-	nue till payment in full.
			-	1			Total	21 36	15	8 0	155	l year .	Owner	•••	2 1	4	Do.	•••	Land to be sold in satisfaction, owner making up any defici- ency.
58	,,	•••	Jekli,	•	part of Do. Do. Do.	94 296 120 135	Government Do Do Do	4 15 4 8 5 0 5 31	3 2 1 1 3	4 0 3 0 6 0 5 0									
			,				Total	19 14	10	6 0	112	1 "	Do.		2 1	4	Do		Do. do.
59	,,	•••	Jekli,		part of Do.	74 236	Government	8 24 7 11	3, 1	5 4 8 0					`				
60	>9	•••	Bhoslápu Hungund Mudengu Do. Do. Do. Mudengu	i di	 part of do.	109 108 178	Total Government Do Do Do Do Do Do	26 35 29 22 21 31 9 5 7 27 3 11 0 29	22 22 12 3 6 2	0 0 0 0 0 0 8 0 0 0 2 8 8 0		1 ,,	*Do.	•••	2 1	4	Do.	•••	Do. do.
				:	•		Total	99 0	68	2 8	400	1 "	Do.		2 1	4	Do.		Land to lapse to mortgagee.
61	,,	.,.	Mudengu	di	***	133	Government	6,27	3	0 0	96	6 months	Do.	••	2 1	4	Do.	•••	Land to be sold in satisfaction, owner making up any deficiency.

umber	Date of Transac- tion.	Village.	Survey Numbe	Land, Inám or Government.	Arable Acres.	Assessment.	Amount of Debt incurred	For what term.	Land in whose possession.	Interest pay- able per cent. per mensem.	Government Assessment to be paid by.	Penalty on non-payment within date fixed and any other condition
1	2	3	4	5	- 6	7	8	9	10	11	12	13
	-	_			A g	Rs. a. p	Rs.			Rs. a. p.		
62	1878	Ron, par	of 191 277 260	Government Do Do	7 14 23 34 2 21	4 10 8 14 0 0 1 8 0		:		-		
			-	Total	33 29	-20 2 8	168	l year	Owner	2 1 4	Owner	
63 64	" ···	Ron par	49 of 589	Government . Do	19 11 12 39	19 0 0 11 5 4	100 150	3 years .	Do Mortgagee	3 0 0	Do	
55	93 ····	Do. d	. 674	Do	12 0	10 3 2	100	Until debt is	Do		Do	tinue till payment in full. Do. do.
66	, ,, ***	Do. d	. 359	Do	9 33	7 0 0	200	repaid. 6 years .	Do	2 1 4	Do	Land to remain in possession mortgages in payment of terest for Rs. 150, and interfor the remaining Rs. 50 to paid in cash annually tall p
57)) tai	Do. de	207	Do	3 0	3 12 0	49	10 ,,	Do	2 1 4	Do	ment has been made in full Land to remain in possession mortgagee in payment of terest for Rs. 20 only, and terest for the remaining Reto be paid in cash annutill payment has been made
8:	,, •	Do. d. Do		Do Do	4 31 10 0	3 12 0 8 12 0						full.
	•	•		Total	14 31	12 8 0	250	l year	Owner	2 1 4	Do	Land to be sold in satisfact owner making up any de
70 71); •••); •••	Hoshalli Hiréhál Helur	156 110 105	Government Do Do	19 24 12 10 8 0	17 0 0 5 0 0 5 0 0	380 60 130	6 months	Mortgagee Owner Mortgagee	2 1 4 2 1 4	Mortgagee Owner	Land to lapse to mortagee. Mortgagee's possession to
2	*,, (•	Hardoli, par	of 114 115	Do Do	6 22 7 22	5 0 0 5 0 0		. ′				tinue till payment in full.
				Total	14 4	10 0 0	200	6 ,,	Do.,		Do	. Do. do.
73		Hanamneri	61	Government	15 37	7 0 0	250	5 ,,	Owner	•••	Do:	Land to be cultivated by owner:

74	"		Anwai,		part of Do.	123 124	Government	5 15	5 26	3 11	8 0											
							Total	20	31	15	0 0	175	2 years	. Ма	ortgagee		•••		Owner		Mortgagee's possession to conti-	
75	**	•••	Chenápur,		part of	16 12	Government	4 24		1 8	8 0	١,			-		•				nue till payment in full. Should the mortgagee have to pay the rent, interest at the	
			i				Total :	28	24	9	8 0	200	3 ".		Do		•••		Do.	414	rate of Rs. 2-1-4 per cent per mensem will be charged on	• L
•							•							,	,	•					the amount. Possession remains with mortgagee till	
76	**	•••	Bádámi	;··		392	Government	15	5	.6	0 +0	-50	5 ,, .	$\cdot $	Do		•••		Owner		payment in full. Mortgagee's possession to conti-	ı
77	1879	***	Abegeri	•••	••	451 46	Do Do	29 13	18 ¹	27 8											nue till payment in full.	
-			-				Total	42	37	35	0 0	700	l year	Ov	wner	1	0	0	Do.	•••	Land to lapse to mortgagee.	
78	19	•••	Ron,		part of	589	Government	6	19	5	10 8	50	4 years	м	ortgagee		•••		Do.		Mortgagee's possession to conti-	
79	3)	•••	Do.	***	•-	777	. Do	1		5	Ó (100	1 year.	Ov	dner	2	0	0	Do.		nue till payment in full. Land to be sold in satisfaction, owner making up any defi-) -
80	97	•••	Do	***	part of Do.	465 473	Do Do			9 - 5	10 0 4 0										ciency.	
					1		Total	25	20	14	4 ` 0	53	6montl	18 -I	Do	2	1	4	Mortgages		Do. do.	
81	39	•••	Ron,		part of	\$50	Government	7	20	6	,8 C	200	6 years	. Mo	rtgagee		•••		Owner	•••	Mortgagee's possession to con- tinue till payment in full.	
82	19	•••	Do.		đo.	30	Do	8	3	7	8 (100	Unti		Do		***		Do.	- ***	Do. do.	
83 84	99 33	•••	Do.	•	go.	469 202	Do	9 12	0 ° 31	5 10	12 0 8 0	,		ıs Ov	wner	2	1	4	Do.		Do. do.	
85 86))))	***	Do. Ron		do.	359 2	Do Do		32	7	0 0	100	6 years	1-)	ortgagee Do Do	1	 9	0	Do. Do. Do.	•••	Do. do. Do. do. Do. do.	
87 1	91 13	4 d s	Hoshali, Do,	••• ~	part of	97 87	Do Do		35		:0 0	80	1 year.	••	Do	. 1	•••		Do. Do.	•••	Do. do.	
88 89 90	* **	***	Do. Do.	,	part of do.	97 72	Do,	8	18	6	4 0	32	1 , .	[Do. '		•••		Do.	•••	Do. do. Do. do.	
91	1) 11 -	•••	Halkeri	••• -	do. Do.	70	Do	8 2	5	5 1		1) "	1 ".	•	Do	•	•••		Dq.	•••	Do. do.	
					Do.	77 81	Do Do	2	25		10 0			7								
]			***						30		5 0	_	1 ,, .	Ov	vner .	2	0	0	Do.	•••	Land to be sold in satisfaction, owner making up any defi	
92		•••	Hire Manur	\$44	***	19 23	Do	21 30	21	22	0 0	1									ciency.	
					-	24	Da Total	70	4 25	.13 50	0 0	600	2	,	Do				Do.		Debt to be repaid in 2 years by	
		ļ					- 3 Uar 1		20	- Vu		-	2 years		J0.~		•••		3./Us		two instalments at Rs. 300 yearly; if not, land to lapse to mortgagee.) .

Number	Date of Transac	Villages.		Survey Number	Land, Inam or Government.	Arable Acres,	Assessme	nt. o	mount of debt	For what	Land in whose possession.	Interest payable per cent.	Assessment to be	Ponalty on non-peyment within date fixed and any other condition.
	tion.					110100		lr.	ncurred	vein.	ровевяюц.	per mensem.	paid by.	date fixed and any other condition.
1	2	3		4	. 5	6	7		8	9	10	11	.12	13
93	1880 .	. Khotbál,	part of	199	Government	A. g 4 0	Rs. a 2 7	p, 0	Rs. 220	l year	Mortgagee .	Rs a. p	Owner	Mortgagee's possession to continue till payment in full.
94 95 96 97 98 99 100	" " " " " "	Do Do Do Hungandi Kátenhalı		91 529 140 92 201 16 27 28	Do Do Do Do Do Do Do Do	17 36 20 5 13 27 12 19 20 15 15 33	11 0 14 0 13 0 9 0 7 0 10 0	0000000	100 100 100 100 100 130	5 years . 3	Do Do Do Owner Mortgagee	1° 44.	Do Do Do Mortgagee Owner	Do. do. Do. do. Do. do. Do. do. Land to lapse to mortgagee.
		•		1	Total	41 5	15 0	0	400	5 5,	Do	•••	Do	tinue till payment of debt in full. Should the mortgages have to pay the rent, it will be recovered from the owner together with interest at Rs. 2-1-4 per cent. per men-
101	,,	Ron,	part of	482	Government	12 37	9 0	0	100	2 years .	Do		Do	
102 103	,, 10 * ,, 10	Do		463 639	* Do		13 0 17 0	0	146 200	1 year	Do Do		Do	tinue till payment in full. Do. do. Land to be sold in satisfaction owner making up any defici-
104	ę, ·	Basarkod		72	Inám	8 19 Govt, due		0 0	130	4 years .	Da,	•••	Mortgagee	ency. Mortgagee's possession to continue till payment in full.
105	1882	Rajnal		39	Government	33 27	27 Q	0	600	12 ,,	Do		Owner	gagee have to pay the rent, it will be recovered from the owner together with interest at Rs. 2-1-4 per cent. per
106	٠,, *	Hire Budihal		82	Do	14 1	12 0	0	200	3 ,	. Do	, ,,,,,,,,,,,,,,,,,,,,,,,,,,,,,,,,,,,,,	Do	mensem. Mortgagee's possession to conti-
. 107 108 109	39 ** 39 **	177 1	part of Do.	18 25 104 242	Do Do Do	11 33 11 21	7 0 8 5	0 0 4 8	100 ; 90 ; }	5 ,, 5 ,,	· ·	1	Do	n. 3.
					Total	15 9	10 0	0	150	3 ,,	. Do	•	Do	. Do. do.

	110	,,	44.	Ron,		part of Do.	112 114	Government Do	44.4		8 11	8 4	0			,							
в 927-12								Total	-	10		12		200	2 "	. D	o				Do.	•••	Do do.
12	111	"		Do.	***		341	Inám	Go	36 vt.due	1 0	8 7		30	8 "	. D	o		•	••	Do.	•••	Do. do
	112	27	•	Do.	•••	.	609	Inám ,	19) 35 vt.due	14	0 6	0	100	14 ,,	. D	o. ·			·•	Mortgagee	•••	Do. do.
	113 114 115	7) 2) 2)	111	Do. Do. Do.	***	part of	277 251 418	Government Do Do	20	0	14 17 16	8	0 0 0	100 175 100	6 " 2 " 1 year	D	0.			 I 4	Owner Mortgagee Owner	•••	owner making up any defi-
	116	7)	• • • ;	Hale Manu	r		27	Government :	18	14	15	0-	Ó.	400	Unti debti	l Mor	gagee .		•	•	Mortgagee	•••	ciency. Mortgagee's possession to contide nue till payment in full.
	117	33	•••	Abigeri	***	•••	520 181 494 257 261	Inám Do Do Do	12	37 11 0	14 2 4 2 3	0	0 0 0 0	}	repaid	Ĺ						i	
						1		Total	58 Go	30 vt. due	25 25	0	0	300	20 years	s.]	Do		٠,	•	Do.		Do. do.
	118	1883	9 + 4	Hardoli,	,	part of	98	Inám	16 Go	vt due	12 3	0	0	433	11 "])o			••	Owner		Do. do. 🕏
	119 120	"	***	Belur Mudkavi,	590	part of Do. Do.	91 49 78 79	Government Do Do	2	2 0	2 2 9 2	0 0 8 8	0 0 0	70- }	4.,,	- 3	Эо		•		Do.	••	Do. do.
		,		a a				- Total	6	0	7	0	0	100,	5 ",]]	Do. ِ.	.		•	Dor	•••	Do. do.
	121 122	7)))	***	Ron, Do.		part of do.	228 756	Government :. Inám	10		10 8 8	8	0	50 100	1 year 9 year	Own Mor	er . gagee	•	2		Do. Mortgagee	•••	Land to be sold in satisfaction. Mortgagee's possession to continue till payment in full.
•	123 124	"	•••	Do. Do.	***	pa f	694 267 268	Government Do		30	7 5 3	0	0 0 0	75	1 year	. Own	er .		2	0 0	Owner	.,	Land to be sold in satisfaction.
,	_	-		'		'		Total	12	5	8	0	0	150	2 year	Mor	gagee		•	•	Do	•••	Mortgagee's possession to con- tinue till payment in full.
	125 126	"	- 1 M	Ron, Do.	•••	part of	275 16	Government . Do	. 11	3 4 L 6	4 10	12 0	0	90 128	1 year 16 years				• •		Do. Do.	•••	Do. do Debt to be repaid by 16 instalments of Rs. 8 yearly; if not, interest at the rate of Rs 2-1-4 per cent. per mensem will be
	127	27 ′	•••	Krishnápur	٠.,,	*	54	Do	25	5- 0	16	0	0	65	8 month	s D	0, .	•••	2	1 4	Do.	••	charged on the amount.

Number	Date of Transac- tion.	Village.	Survey Number	Land, Inám or Government.	Arable Acres.	Assessment.	Amount of Debt incurred	For what term.	Land in whose possession.	Interest pay- able per cent per mensem.	Government Assessment to be paid by	Penalty on non-payment within date fixed and any other condition.
1	2	, 3	4	5 -	· 6	7	8	9	10	11	.12	13
				_	A. g.	Rs a. p	Rs.			Rs. a. p.		
128	1883	Mudengudi	133	Government	6 27	3 0 0	100	8 years	Mortgagee	• •	Mortgagee	Mortgagee's possession to continue till payment in full.
129 130	, ,, ,,	Do Jigalur	195	Do Inám Do	16 23	7 0- 0 11 0 0 10 0 0	15	8 "	Do		Do	Do Ja
	`			Total	31 33 Govt.due	21 0 0 21 0 0	200	l year	Do	•••	Owner	Do. do.
131		Hosahal part of Do.	96 8 7	Government Inám Do	ખ કર	15 0 0 2 8 0 1 5 4		2 years	Do	·	Mortgagee	Do. do.
		,	•	Totąl	13 15 Govt, due	3 13 4 3 13 4	52	15 ,,	Do		Owner	Do. do.
133 134	n	Kotbál Do, Jekli Do.	199 49	Government Do	4 34 11 21	3 0 0 8 6 0	100 100	1 year 10 years	Do	i	Mortgagee	To do

W. M. FLETCHER,
Superintendent, Revenue Survey, Southern Marátha Country.

APPENDIX N.—PRICE LIST.

Statement showing the Prices prevalent in the principal Markets of the old Badamı Taluka from 1850 to 1882.

· · · · · · · · · · · · · · · · · · ·	>			<u> </u>				GULI	edardo.			<u> </u>			I	Ron.		
	Ϋ́	ears.	,		Measure	d sers of	80 totals	per rupee		Price per	maund.	Me	asured ser	rs of 80 to	olas per ru	pee.	Price p	er maund.
				Jowári.	Bájri.	Wheat	Gram.	Cleaned Rice.	Náchni.	Jagri.	Supárı.	Jowári	Wheat.	Gram.	Cleaned Rice.	Linseed.	Jagri.	Supári.
4		1		2	3	4	5	6	7	8	9	10	11	12	13	14,	15	16
850 851 852 1853 1854 1856 1857 1858 1859	•••			58 65 56 45 36 45 30 50 50 34 36	56 64 48 32 28 30 50 48 32 36	48 24 24 34 24 20 20 24 30 30 30	28 33 30 24 16 16 16 14 20 20 20	26 23 34 22 21 16 16 15 15 12 45	62 64 60 50 40 45 55 55 52 40	Rs. a. p. 1 0 0 1 0 0 1 4 0 1 4 0 1 4 0 1 4 0 1 4 0 1 4 0 1 4 0 1 4 0 1 4 0	Rs. a. p. 1 8 0 2 8 0 2 8 0 2 0 0 2 0 0 2 0 0 2 8 0 2 8 0 2 8 0 2 8 0 2 8 0 2 8 0	64 64 56 64 50 50 40 36 32 40	32 32 36 36 32 32 32 32 32 32 34	32 32 34 22 20 20 24 16 24 20 18	24 24 24 20 16 18 16 16 15 12	32 32 32 32 20 22 26 26 24 28 28	Rs. a. p. 1 0 0 1 0 0 1 0 0 1 0 0 1 0 0 1 0 0 1 0 0 1 0 0 1 0 0 1 0 0 1 0 0	Rs. a p. 2 0 0 2 0 0 3 0 0 3 0 0 3 0 0 3 0 0 2 8 0 2 8 0 3 0 0
•			Total Average	505 46	488 44 /	308 28	237 22	215 20	543 49	13 4 0 1 3 3	25 0 0 2 4 4	536 49	350 32	262 24	199 18	304 28	11 0 0 1 0 0	29 0 0 2 10 2
1861 1862	**			40 33 24 10 18 16 25 42 32 26 32	42 30 22 21 11 10 42 42 32 24	20 22 16 6 5 5 8 12 12 12 12	14 14 16 6 6 6 8 12 12 10 8	12 10 10 5 6 8 12 10 8	42 36 25 12 21 18 25 45 35 28 30	1 4 0 1 8 0 1 4 0 2 0 0 2 0 0 2 0 0 2 0 0 2 0 0 2 0 0 2 0 0 2 0 0	2 8 0 2 12 0 2 12 .0 3 0 0 3 4 0 3 4 0 3 8 0 4 0 0 4 0 0 3 12 0	44 40 42 44 6 64 36 36 32 32	32 24 24 24 6 32 24 24 24 24 24	20 21 20 24 8 28 26 20 24 20	11 12 13 16 8 22 16 16 16 16	20 20 22 20 9 10 20 18 18 18	1 0 0 1 0 0 1 0 6 1 8 0 2 0 0 2 0 0 2 0 0 2 0 0 2 0 0 2 0 0 2 0 0	3 0 0 3 0 0 3 0 0 3 0 0 4 0 0 3 0 0 3 0 0 3 0 0 3 0 0 3 0 0
			Total Average	. 298 . 27	300 27	130 12	112 10	97 9	317 29	20 0 0 1 13 1	35 12 0 3 4 0	404 37	258 23	222 20	156 14	193 18	18 8 0 1 10 11	35 0 0 3 2 11
1872 1873 1874 1875 1877 1878 1878 1880 1881				32 16 16 24 22 4 13 35 36 28 33	20 28 30 34 17 6 9 28 36 36 36	11 9 14 14 12 3 5 5 13 23	11 9 10 10 16 4 6 8 17 22 -14	11 10 12 14 12 3 7 10 10 11	32 18 18 25 15 5 15 16	2 0 0 2 8 0 2 8 0 2 8 0 2 8 0 2 4 0 2 8 0 2 8 0 2 8 0 1 15 0 1 12 0	3 12 0 3 4 0 3 4 0 3 0 0 3 4 0 3 0 0 3 12 0 3 0 0 4 0 0	23 32 28 32 28 10 17 20 24 28 48	20 20 16 16 16 6 8 7 12 16 32	11 16 14 18 18 10 11 6 12 16	10 13 15 10 16 7 8 12 12	18 19 18 18 18 18 8 10 8 16	2 0 0 2 0 0 2 0 0 2 0 0 3 0 0 3 0 0 3 0 0 2 4 0 3 0 0 2 0 0	3 0 0 3 4 0 3 8 0 3 0 0 4 0 0 4 0 0 4 0 0 4 0 0 6 8 0
	-		Total Average	239	274 25	130 12	127 12	110 10	144 18	24 15 0 2 4 3	36 8 0 3 5 1	290 26	169 15	150 14	125 11	149 15	24 12 0 2 4 0	42 4 0 3 13 5

W. M. FLETCHER,

47

Superintendent, Revenue Survey, Southern Marátha Country.

APPENDIX O.

Statement showing the Bázár Rates during the year 1883, (i.e. from January to end of December 1883) in the principal Markets of the old Bádámi Táluka.

No	Names of Markets.	М	EASURED	Sers of	60 Tolas	PER RUP	EE.	PRICE PEI	MAUND.
110	Trailies of Brazilia	Jowári.	Bájri.	Wheat.	Gram.	Cleaned Rice.	Linseed	Jágri.	Supári.
,1	2	3	4	5	6	7	8	9	10
,			,					· Rs. a. p	Rs. a. p.
1	Guledgudd	36	32	_21	18	12		1 15 0	7 6.4
2	Ron	3 9	34	27	20	15	22	1 9 9	5 14 8

W. M. FLETCHER, Superintendent, Revenue Survey, Southern Marátha Country.

APPENDIX P. (1.)

Revenue History for 127 Villages situated in the old Bádámi Táluka of the Kalúdgi District, in which the Survey Settlement was introduced in the year 1850-51.

		,	Ocour	IED LAND	PAYING Ass	ESSMENT	TO GOVERN	MENT.		PIED, ASSESS VERNMENT	ED, ARABLE LAND.	IS ALIE	e Revenue nated enti tially (Ina	RELY OR		o, Governmen		Balane outstand
	Year.		Occupied Acres.	Full Standard Assess-	R Permanent	emissions	Total.	Balance collected	Acres.	Full Assessment.	Realizations from auction sale of	Acres.	Full Standard Assess- ment,	Collections Quit-rent, &o.	Total of Columns 2, 8 and 11	Full Assessment, Total of Columns 3, 9 and 12.	Collections, Total of Columns 7, 10 and 13,	ing at close o . year.
	1 .		2	ment.	4	5	6	7	8	9	grazing 10	11	12	13	14	15	18	17
	<u></u>		\	Rs.		Rs.	Rs.	Rs.		Rs.	Rs.	,	Rs.	Rs.	Acres,	Rs.	Rs.	Rs.
840-41	•••			48,650		7,313	7.313	41,337	21,994		563	92,032		36,841	170,715 173,462 *		78,741	3,058 3 20
341-42	***	•	55,460	47,296		3,802	3,802	43,494	27,432		717	90,570		38,077 37,793	173,402	,	82,288 81,954	1.220
312-43	***	•	54,721	46,267 46,032		2,807	2,807 1,157	43,460 44,875	27,998		701 1.599	90,557 92,034		37,816	179,863		84,290	4.47
343-44 344-45	***		55,530 52,267	42,665		1,157 487	487	42,178	32,299 32,223	•••	760	89,664		37,312	174,154		80,250	1,19
345-46	•••		51,923	41,079	1:	40/	***	41,079	32,828		890	89,602		36,502	174,353		78,471	7,11
346-47	•• \	•	54,259	38,848	:.	1 '		38,848	31,623	•••	1,784	89,600		35,777	175,482		76,409	53
347-48			53,857	43,939		1,533	1,533	42,406	31,833	1 :	3,172	92,629		36,362	178,319		81,940	95 65
348-49	•••		55,018	44,840] .	554	554	44,286	31,366		3,584	92,642		36,504	179,026		84,374	1 %
349-50	•,•	•	54,520	44,100		597	597	43,503	31,229		4,062	92,612	"	36,353	178,361		83,918	<u> </u>
850-51			58,419	33 317		5,211	5,211	28,106	48,585	20,156	3,210	93,115	55,273	16,442	200,119	108,746	47,758	7,9
351-52	••	•	64,033	33,317 37,444	1	5,211	0,211	37,444	52,097	21,383	3,188	83,792	49,825	13,853	199,922	108,652	54,495	6
852-53		:.	80,000	42,387	1	1		42,387	47,587	19,070	2,521	81,346	48,857	14,074	199.924	110.314	58,982	
353-54			70,556	40,554	-			40,554	42,539	16,784	2,353	86,824	51,167	16,815	199,919 199,918	108,505 108,489	59,722 60,872	
354-55	**		74,014	42,253	•••		•••	42,253	39,827	15,473	2,065	86,077	50,763	16,554	199,918 199,914	108,489	65,508	1 .
355-56	,.	••	79,685	47,235	• • •			47,235	36,692	14,103	1,910	83,537	49,094	16,363 16,320	199,914	10,432	65,356	1
356-57	•••		83,520	47,040				47,040	32,154	12,479	1,\$96	84,243	48,941 48,671	16,320	199,917 199,937	108,405	67,170	
557-58° 358-59	••	•	88,087 93,285	49,004 51,295	***	·	•	49,004 51,295	29,290	10,730 8,499	1,889 1,917	82,560 82,395	48,593	16,287	199,927	108,387	69,499	
359-60	***	**	96,791	59 674	***	•		52,674	24,247 21,335	7,392	1,942	81,934	48,333	16,309	200,060	108,399	70,925	1 .
360-61	•••		1 00.000	53.773	:		••	53,773	20,241	6,938	2,065	80.655	47,784	17,489	200,326	108,495	- 73,327	
361-62	,		1 101 051	52,674 53,773 54,737 55,887				54,787	19,534	6,621	2,111	79,580 79,432 78,982	47,194	19,220	200,385	108,552	76,068	1
362-6 3	***		104,201	55,887			•	55,887	16,807	5,542	2,141	79,432	47,116	19,379	200,440	108,545	77,407 80,130	
363 64	***	7	109,854	59.042				59,042	11,678	3,578	1,768	78,982	45,934	19,320 19,330	200,514 200,443	108,489 110,432 108,460 108,465 108,387 108,399 108,495 108,552 108,554 108,554	80,239	
364-65	***	•	112.460	59,092	١ ٠	30	30	59,062	9,537	2,792	1,847	78,446	46,638 46,702	20,475	200,443	108,519	81,611	1 .
365-66 366-67	***	•	112,357 111,591	59,092 59,019 58,787			•••	59,019	9,463	2,798 3,093	2,117 1,759	78,623 78,494	46,636	20,475	200,440	108,516	80,997	1
367-68	***		111,071	-58,363			•••	58,787 58,363	10,355 11,089	3,475	2,090	78,328	46,554	20,460	200,488	108,392	80,913	
368-69		,	111,071 109,757	57.747	1 .	"'	•	57,747	12,547	4,121	2,287	78 960	46,532	20,457	200,564	108,516 108,392 108,400 108,400 108,400 108,293 108,387	80,491	1
868-69 869-70	***		109,954 111,111	57,747 57,827		i		57,827	12,370	4,053	2,335	78,241 78,201 78,126	46,520	20,467	200,565	108,400	80,629	
370-71			111,111	58,322	•	1 1		58,322	11,252	3,572	2,214	78,201	46,506	20,474	200,564	108,400	81,010 81,144	1 .
871 72	•••		111,172	58,332		8	8	58,324	11,263	3,590	2,327	78,126	46,471	20,493	200,561 200,538	100,093	81,046	- "
872-73	***	•	110,518	58,056	/		•••	58,056	11,913	3,860	2,498	78,107	46,471	20,492 20,522	200,538	108,387	81,527	1 ′
873-7 4 87 4- 75	••	•	110,243 110,000	57,938 57,831		-,-		57,938	12,212	3,977	3,067	78,106	46,472 46,468	20,522	200.561	108,387	82,308	
875-76	***		109,845	57,750	, **	••		57,831	12,471	4,088 4,181	3,955 4,476	78,090 78,078	46,449	20,521	200,561 200,578	108,387 108,387 108,380 108,383	82,747	i .
876-77	• •		109,489	57,626	}			57,750 57,626	12,655 13,011	4,181	4,300	78 078	46,449	20,536	200,578	108,383	82,462	32,
877-78	•••		109,315	57.564			•	57,564	13,185	4,367		78.078	46,449	20,543	200.578	108,383 108,383 108,383 108,383 108,383 108,383	79,364	7.
878-79			100 200	57.181	1			57,181	14,228	4,78	1.312	78,078 78,028 77,298 79,176	46,421	20,555	200,584 200,584 203,412	108,383	79,048	7.
879-80			90,966	49,882 47,976		'	l ::·	49,882	32,320	12,483	1,684	77,298	46,018	20,203	200,584	108,383	71,769 69,264	2,
880-81	114		86,450	47,976	ł] .	,	47,976	37,786	14,696	1,281	79,176	45,711	20,007	203,412	108,383	68,133	1 1
881-8 2 882-83			84,840 84,542	47,396 47,430		6	'6	47,390	40,709	15,'912	1,368	77,849 77,730	45,075 45,024	19,375 19,270	203,398 204,096	100,383	68,091	

Note. - The years above the line are those antecedent to survey settlement

W: M. FLETCHER,

	00	CUPIED LAND	PAYING Assi	ESSMENT TO	GOVERNME	NT.	Unoccupi Gov.	ed Assesse ennment L			REVENUE OF ATED ENTIRE TIALLY, INA	ely or		b, Governmen occupied, and		Balance outstand-
Year.	Occupied Acres.	Full Standard Assessment.	Permanent.	emissions.	Total.	Balance collected.	Acres.	Full Assess- ment.	Realiza- tions _i fioin auction sale of grazing	Acres.	Full Standard Assess- ment.	Collections Quit-rent, &c.	Total of Columns 2, 8 and 11.	Full Assessment, Total of Columns 3, 9 and 12	Collections, Total of Columns 7, 10 and 13.	ing at close of year.
1	2	3	4	5	6	7	8	9	10	11	12	13	14	15	16	17
		Rs.		Rs.	Rs.	Rs.		Rs.	Rs,		Rs.	Rs.	Acres.	Rs.	Rs.	}
1840-41	25,750 26,451 25,970 22,403 23,151 23,275 22,730 22,583 24,586 23,801	27,904 29,114 28,296 24,197 24,568 19,705 22,591 22,483 25,280 24,483		1,962 1,710 1,495 766 239 1,381 1,273 11 6 222	1,962 1,710 1,495 766 239 1,381 1,273 11 6 222	25,942 27,404 26,801 23,431 24,329 18,324 21,318 22,472 25,274 24,261	19,824 20,780 21,264 22,503 24,665 24,959 25,499 • 25,649 23,646 24,429	:::::::::::::::::::::::::::::::::::::::	65 85 81 365 434 419 1,218 1,185 1,651 1,796	35,084 36,218 36,217 33,281 35,655 35,282 35,282 35,282 35,282 35,286		6,151 6,250 6,420 5,960 6,727 5,887 6,061 6,513 6,893 6,863	80,658 83,449 83,451 78,187 83,471 83,516 83,511 83,514 83,514		32,158 33,739 33,302 29,756 31,490 24,630 28,597 30,170 33,818 32,920	
1850-51	27,820 35,066 41,119 40,082 40,627 45,965 51,810 57,619 59,352 59,933 60,567 60,753 60,727 60,727 60,727 60,727 60,508 60,508 60,508 60,511 60,511 60,511 60,511 60,518 63,017 63,017 62,929 62,929 62,929	18,231 22,820 24,956 26,068 26,347 28,130 33,768 37,338 38,359 38,492 38,855 39,276 39,410 39,393 39,397 30,398 39,389 39,392 39,392 39,392 39,392 39,393 40,956 40,956 40,956 40,956 40,956 40,956		706	706	17,525 22,820 24,946 26,068 26,347 27,999 33,768 37,338 38,359 38,492 38,855 39,276 39,410 39,393 39,397 30,398 39,389 39,389 39,389 39,389 39,389 39,392 40,956 40,956 40,956 40,956 40,956 40,956 40,956 40,956	21,882 16,627 14,027 13,392 12,936 11,789 6,498 873 59 21 21 21 	13,394 10,143 8,565 8,207 7,997 7,257 3,943 523 12 12 12	1,664 1,073 1,030 943 1,005 1,044 602 98 7	37,189 35,199 31,685 33,422 33,333 29,139 28,573 22,574 27,514 26,936 26,136 26,126 26,126 26,126 26,345 26,345 26,346 26,346 26,346 26,346 26,346 26,330 26,330 26,330 23,831 23,907 23,907	24,813 23,538 21,333 22,379 22,320 19,333 18,975 18,860 17,904 17,376 17,376 17,369 17,369 17,508 17,508 17,508 17,508 17,512 17,512 17,512 17,512 17,512 17,512 17,513 17,503 17	5,618 5,008 4,962 6,684 6,659 6,700 6,638 6,634 7,022 7,381 8,714 8,714 8,750 9,379 9,525 9,379 9,525 9,339 9,497 9,497 9,497 9,497 9,496 9,346 9,346 9,346 9,888 9,888 9,888	86,891 86,892 86,896 86,896 86,896 86,879 86,876 86,887 86,889 86,889 86,889 86,853 86,854 86,848 86,848 86,848 86,960 86,960 86,960 86,960	56,438 56,501- 56,654 56,664 54,720 56,686 56,739 56,752 56,771 56,786 56,786 56,786 56,786 56,786 56,786 56,786 56,786 56,907 56,897 56,897 56,897 56,897 56,904 56,901 56,901 56,901 56,901 56,900 56,900 56,900 56,900	24,807 28,901 30,938 33,695 35,702 41,070 44,074 45,000 45,514 46,236 47,844 47,864 48,124 48,143 48,728 48,728 48,728 48,784 48,744 48,744 48,744 48,744 50,566 50,852 50,788 50,787 50,828	900

Note.—The years above the line are those antecedent to the survey settlement.

W. M. FLETCHER,

APPENDIX P. (3).

Revenue History for one Village (Lingdhal) situated in the old Bádámi Táluka of the Kaládgi Collectorate in which Survey Settlement was introduced in the year 1862-63.

•	0	cupied Lan	d paying as	sessment (to Governm	ent.	Unoccu Gov	pied assesse ernment L	ed arable and.			hich is alien- ally (Inám).		, Governme cupied and		Balance
Year.	Occupied	Full Standard	`	Remission	ns.	Balance	A	Full	Realiza- tions from auction		Full Standard	Collec-	Total of	Full Assessment,	Total of	outstand- ing at close of year.
-	Acres	Assess- ment.	Per- manent.	Casual.	Total.	Collected.	Acres.	Assess- ment.	sale of grazing.	Acres.	Asses- ment.	tions, Quit- rent, &c.	8 and 11.	columns 3, 9, and 12.	columns 7,	
1	2	3	4	5	6	7	8	9	10	11	12	13	14	15	16	17
1862-63 1863-64 1864-65 1865-66 1866-67 1867-68 1869-70 1870-71 1871-72 1872-73 1873-74 1874-75 1876-77 1876-77 1876-77 1878-79 1879-80 1880-81 1881-82	430 430 430 430 430 430 430 430 427 427 427 427 427 427 427 427 427 428 427 427 428 429 429 429 429 429 429 429 429 429 429	Rs. 459 459 459 459 459 459 459 459 456 456 456 456 456 456 456 456 386	Rs. 140 29 29 29 29 29 29 29 29 29 29 29 29 29	**** *** *** *** *** *** *** *** *** *	Rs. 140 29 29 29 29 29 29 29 29 29 29 29 29 29	Rs. 319 430 430 430 430 430 430 430 430 430 427 427 427 427 427 427 427 427 363 363 363	11 11 11 11 11 11 11 11 11 11 11 11 11	Rs. 13 13 13 13 13 13 13 13 13 13 13 13 13	Rs. 23 25 12 8 18 18 20 25 30 11 11 16 16 1	174 174 176 176 176 176 176 176 176 175 175 175 175 175 175 175 175	Rs. 172 172 172 172 172 172 172 172 172 172	Rs. 97 97 97 97 97 157 157 157 157 157 157 157 157 157 15	Acres. 615 617 617 617 617 617 617 617 618 618 618 618 618 618 618 618 618 618	Rs. 644 644 644 644 644 644 644 640 640 640	Rs. 439 581 539 535 545 605 607 612 617 598 595 600 600 584 584 584 584 584 584 584 584 581 581	Rs

W. M. FLETCHER, Superintendent, Revenue Survey, S. M. Country. Ut

APPENDIX P.—(4).

Revenue History for one Village (Idagál) situated in the old Bádámi Táluka of the Kaládgi Collectorate, in which Survey Settlement was introduced in the year 1868-69.

-	O	COUPLED LAND	; d paying A ssi	essment to	Governme	NT,	Unoccup Gov	ed, assessf ernment I	D, ARABLE AND.	IS ALIE!	e revenue Pated enti Patially, In	RELY OR	Total Lan Unco	d, Governmen Cupied, and I	yt occupied, Inám.	Balance outstand-
Year.	Occupied	Full Standard	F	Lemissions.		Balance collected.	Acres.	Full Assessment.	Realiza- tions from auction	Acres.	Full Standard Assess-	Collections Quit-rent,	Total of columns 2,	Full Assess- ment, Total of columns 3,	Collections, Total of columns 7,	ing at a close of year.
	Acres.	Assessment.	Permanent.	Casual.	- Total.				sale of grazing		ment,	&c.	8 and 11.	9, and 12.	10, and 13.	
· 1	2	3	. 4	5	6	7	8	9	10	11	12	13	14	15 •	16	17
		- Rs.		_		Rs.	-	Rs.	Ra		Rs	Ra,		Rs.	Rs.	'
1868-69	656 656 656 656 656 656 656 656 656 656	553 553 553 553 553 553 553 553 553 489 477 461			···	553 553 553 553 553 553 553 553 553 553	61 61 61 61 61 61 61 61 135 151 168	12 12 12 12 12 12 12 12 12 12 12 12 12 1	20 22 23 25 26 29 40 47 47 12 12 11 8 7	140 140 140 140 140 140 140 140 140 140	- 101 101 101 101 101 101 101 101 101 101	48 62 62 62 62 62 62 62 62 62 62 62 62 62	857 857 857 857 857 857 857 857 857 857	666 666 666 666 666 666 666 666 666 66	621 687 638 640 641 644 655 662 662 627 627 527 530 531	441 116 126 89 49 33
r.	•	•		•	G	eneral Sta	itement f	r 149 vil	lages, for	the last 5	years.	, *	,			
1878-79 1879-80 1880-81 1881-82	172,428 154,967 150,279 146,671 148,436	99,146 91,763 89,726 89,141 89,213	29 26 24 23 23	 6 47	29 26 24 29 70	99,117 91,737 89,702 89,112 89,143	14,300 32,527 38,165 41,086 42,138	4,806 12,614 14,958 16,779 16,159	1,324 1,696 1,316 1,387 1,451	102,174 101,520 103,398 102,071 101,952	62,558 62,212 61,905 61,269 61,218	30,670 30,310 30,114 29,482 29,377	288,902 289,014 291,842 291,828 292,526	166,510 166,589 166,589 166,589 166,590	131,111 123,743 121,132 119,981 119,971	8,062 2,953 1,806 700

. W. M. FLETCHER

Superintendent, Revenue Survey, Southern Maratha Country.

APPENDIX Q.

	1					 		BY F	ORME	R SUR	VRY.			`
					fneluding]		,	Gover	NHRKT	Occupii	ED LAND.	,	
			Villages.	rop Rates	Acres fr	Acres.	Dry-er	op.	Rie	е.	Gan	den.	To	tal, ,
Former Taluka.	Present Taluka	Number.		Maximum Dry-crop	Total arable Inám. •	Total unarable Acres	Acres.	Assessment.	Acres.	Assessment,	Acres.	Assessment,	Астев	Assessment.
1	2	3	4	5	в	7	8	9	10	11	12	18	14	15
			'					Rs.		Rs.		Rs.		Rs.
	Ron Taluka.	1 2 3 4 5 6 7 8 9 10 11 12 13 14 16 17 18 19 20	Ron Krishnapur Bhoslapur Maranbasre Jigalur Abigeri Mudengudi Madalgeri Kurhati Kotbal Jekli Hosahali Halkeri Hurgundi Hullur Manur Basarkod Beleri	,	15,233 1,325 2,562 4,113 5,462 13,910 2,725 2,662 3,094 5,124 6,523 2,848 2,848 2,848 2,886 5,781 2,386 5,785 1,093 6,783 1,093 6,123	870 20 61 190 216 442 140 68 75 100 185 111 76 168 92 185 262 107 83 33	10,935 954 1,688 2,418 2,785 11,653 1,559 1,387 2,275 5,275 1,981 1,981 1,981 4,488 1,939 1,935 1,935 1,935 1,935 1,935 1,935 1,935	7,848 590 1,185 1,549 1,865 7,174 1,067 667 667 1,440 3,327 1,298 1,430 1,888 8,001 1,888 8,001 1,267	11 12 12 12 12 12 12 12 12 12 12 12 12 1	***************************************	8	16 10 24 	10,941 954 1,698 2,428 2,785 11,699 1,599 1,597 2,275 1,912 1,961 4,638 1,991 4,488 1,943 395 386	7,864 590 1,182 1,569 7,198 1,657 619 1,400 8,369 1,238 2,238 1,430 1,430 1,235 2,238 1,430 1,235 2,238
Badám Táluka	Bédám Táluka	21 22 32 44 22 52 22 22 22 23 83 35 55 55 55 55 55 55 55 55 55 55 55 55	Badámi Kabalgeri Niralgi Jekmur Budhal Maneri Katarki Kul. Anantpur Tamunhal Adgal Chik Muchalgud Byadar Budhal, Konkankop Hulasgeri. Kagalgam Hangargi. Kerur Hardoli Parwati Balgeri. Mutaigeri Lakmapur Malapur Siwpur Katgeri Nagral Kendur Nagral Kendur Nagral Kendur Nandikeshwar Nelwiga Sirbadgo Gowanki Nilgund Banknari. Aladkati Tumapur Kardigud Yekanchi. Mannagar Suguwat Hawasnur Hardoli Hawasnur Kutkankeri Naglapur Belur Hire Naswi Belwaikop Anantgeri Mabakati Kutkankeri Naglapur Belur Hire Naswi Kutkankeri Naglapur Hardoli Hawasnur Kutkankeri Kutkankeri Kutkankeri Kutkankeri Kutkankeri Kutkankeri Kutkankeri Kutkankeri Kutkankeri Kutkankeri Kutkankeri Kutkankeri Kutkankeri Kutkankeri Kutkankeri Kutkankeri Kuthanhour Chiralkop Anantgeri Hanamsagar Tapaskati Kallapur Kutur Kutgeri Khanapur Chiralkop Alur Niralkeri Hanamneri Kakner Majre Kallapur		5,675 1,318 480 1,238 1,238 1,238 1,238 1,238 1,238 1,238 1,238 1,238 1,238 1,278 1,360 1,560 1,560 1,560 1,560 1,560 1,560 1,570 1,	8,116 1,581 126 551 167 167 867 397 622 453 1,840 500 100 555 744 2,1327 1,461 1,658 942 1,127 2,1,678 1,1,678 1,1,6	2,036 500 188 650 185 408 877 672 248 248 843 853 634 470 7,027 1,917 136 1,871 436 921 1,262 1,266 528 898 997 1,262 1,	1,100 281 1192 166 298 541 668 186 186 187 211 192 409 62 555 204 409 62 555 204 198 409 62 658 788 140 658 638 638 638 638 638 638 638 638 638 63	2 2 3 4 4 7 9 8 8 1 9 8 1 9 1 6 6 1 1 1 6 1 1 1 1 1 1 1 1 1 1 1	2 2 2 2 2 2 5 5	18 16	10 19 29 10	2,088 500 188 500 188 408 877 682 246 448 868 685 904 470 2,082 1,980 1,871 438 868 189 1,871 438 868 189 1,871 1,284 869 269 269 277 878 869 269 1,294 1,117 678 869 269 1,128 1,12	1,102 281 1298 165 298 663 488 1377 211 146 238 137 211 192 4027 560 6655 204 18 191 192 2,554 108 686 691 108

DIX Q.,

<u>*</u> 1	1	• <	BY RE	VISION	SURV	EY.				,				
including				Goves	RNMBNT (OCCUPIA	D LAND	, <u>-</u> -		UHOOGUPIE	e Waste	Aore.	per cent.	per cent
Acres	Acres	Dry-	crop.	R	ice	Gs	rden	Tot	el.	,		lent per	assessment t	esment i
Total gravie Inám.	Total unarable	Acres.	Assessment	Acres.	Assessment	Acres	Assessment,	Acrès.	Assessment	Acres	Assessment.	Average assessment per Aore	Increase of asses	Decrease of assessment per cent
16	17	18	19	20	21	22	23	24	, 25	26	27	28	29	30
15,167 1,317 2,551 4,102 3,468 2,868 2,868 2,268 3,101 5,142 6,511 2,895 5,785 5,785 3,632 5,775 1,093 516	465 21 79 163 173 473 148 71 73 106 216 105 75 170 200 367 152 80 83	10,909 941 1,673 2,388 2,821 11,694 1,577 1,325 1,358 2,490 2,001 4,699 2,003 3,164 4,485 1,972 385 385	Rs. 9,535 827 1,609 1,909 1,107 2,579 9,990 1,387 8,920 4,724 1,920 1,850 1,850 2,562 2,192 1,925 3,841		Rs. 10	22 13 30 2 1 6	Rs. 21 17 12 17 28	10,935 941 1,073 2,381 2,821 1,577 1,325 1,858 2,271 4,003 3,166 2,003 3,166 1,977 3359	Rs. 9,568 827 1,609 2,576 10,007 1,387 850 634 1,921 1,805 1,860 2,554 4,200 1,930 340	3 6 8 1 1	Rs. 2	Rs a p 0 14 0 0 14 1 0 15 5 0 14 7 0 15 5 0 14 7 0 13 8 0 14 1 0 10 7 0 13 8 0 14 5 0 14 5 0 15 3 0 16 3 0 17 6 0 15 3 0 16 7 0 15 0 0 15 7 0 15 0	21 6 40 2 36 1 35 9 38 9 0 31 2 2 4 41 5 36 1 36 6 37 1 36 6 37 1 30 0 49 0 49 0 49 0 48 2 82 8	
5,803 1,293 1,	1,588 126 1,588 126 129 1449 99 408 266 95 145 220 540 622 188 699 1,456 1,890 1,457 1,648 819 1,420 1,633 1,147 6,98 1,200 1,633 1,713 1,	2,032 415 1199 407 238 891 704 247 247 469 362 247 277 2,039 3,019	1,157 208 170 227 367 672 879 667 162 247 247 247 247 247 247 255 1,913 911 536 616 646 657 888 206 126 246 246 247 247 247 248 206 146 544 896 247 447 668 226 266 266 267 681 286 266 2686 2686 2686 2686 2686 26	1 1	280 8 1 1 280 102 114 16 10 10 10 10 10 10 10 10 10 10 10 10 10	1 1	3 3 3 9 10 42 3 43 128 3 43 128 3 4 4 4 4 4 4 4 4 4 4 4 4 4 4 4 4 4 4	2,054 415 198 402 593 199 402 239 704 239 247 469 362 469 367 427 773 2,043 2,043 2,032 2,043 2,032 2,043 2,032 2,043 2,043 2,032 2,043 2,	1,160 1709 1700 227 879 879 879 879 152 247 249 249 247 247 247 259 205 1,106 121,1 1,082 1,081 1,082 1,081 1,082 1,081 1,082 1,081 1,082 1,082 1,083	505 430 10 16 194 1,119 165 21 1,090 363 3 2,004 402 496 407 402 496 447 500 144 447 500 84 64 226 64 227 79 429 496 84 64 237 61 85 87 631 487 487 487 487 4887 4887 4887 4887 48	140 177 12 10 89 80 1524 519 110 2 78 6621 174 177 255 621 174 189 189 189 18 18 18 18 18 18 18 18 18 18 18 18 18	0 87 4 1 3 7 2 0 15 9 2 0 12 1 0 1 6 0 9 1 2 1 0 1 6 0 9 1 2 1 0 0 1 6 0 9 1 2 1 0 0 1 6 0 9 1 2 1 0 0 1 6 0 1 1 1 1 1 1 1 1 1 1 2 4 4 6 7 7 9 4 6 1 1 1 1 1 1 1 1 1 1 1 1 1 1 1 1 1 1	5 3 3 6 6 6 6 5 1 8 2 9 8 6 7 1 5 1 5 1 7 9 9 8 1 1 1 1 5 1 7 1 1 1 1 1 1 1 1 1 1 1 1 1	77.

- 1			,				,	BY FO	RME	SUR	ÆY.	•		
			· ·	at.	Including	,	,		Goves	nment	OCCUP	IED LANI),	,
			Villages.	rop Rate.	Aores in	Астев	Dry-cr	op.	Ric	e.	Ga	rden.	To	otal.
Former Tainka Present Tainka	Treatur Induka	Number.		Maximum Dry-erop	Total Arablé 4 Insm.	Total unarable Acres	Астев.	Assessment.	Acres.	Assessment.	Acres	Assessment.	Acres	Assessment.
1 2	2	3	4	5	6	7	8	9	10	11	12	13	14	15
								Rs.		Rs.	,	Rs.		Rs. '
			Brought over ,			/						••		` <i></i>
		\$9 90 90 92 94 95 96 97 100 100 107 108 107 108 110 111 115 116 117 118 119 120 121	Hulgeri Agsarkop Lakaskop Kadpatr Kelwadi Hire Budihal Teg Timssgar Langapur Togunshi, Murdi Honapur Hulikeri Rhadranakunjalihal Patadkal Katapur Mangaigad Katapur Mangaigad Katapur Mangaigad Katapur Mangaigad Katapur Mangaigad Katapur Mangaigad Katapur Mangaigad Katapur Mangaigad Katapur Mangaigad Katapur Mangaigad Katapur Mangaigad Katapur Mangaigad Katapur Mangaigad Katapur Mangaigad Katapur Hanakin Kokinhali Kokinhali Katanhali Kokinhali Khānāpur Asangi Alur Padaakati Helur Injanwari Budangad Tolachgod	First Class, maximum rate Rs. 1-4-0.	4,472 1,186 1,183 840 1,913 2,062 219 918 2,003 1,290 1,199 1,026 1,084 1,593 748 1,124 760 859 385 1,093 931 1,093 931 2,136 924 2,386	1,311 185 209 578 1,040 578 134 186 259 2,505 2,905 2,905 2,905 2,905 480 480 480 453 540 1,139 1,128 1,159 1,128 1,159 1,128 1,100 1,139 1,128 1,100	2,698 561 496 930 1,002 1,116 818 67 618 1,622 7654 660 298 524 411 348 386 880 743 608 418 342 422 1,746 896	1,784 801 280 119 444 630 600 38 8122 768 221 252 167 197 297 297 297 297 297 297 297 297 297 2	82	130	4	9	\$,898 661 496 520 1,002 1,116 818 1,824 765 640 666 298 702 527 411 353 389 232 240 880 748 614 418 342 1,747 296 694 817	1,794 230 119 444 630 600 168 312 759 235 167 422 197 1299 217 219 242 142 145 311 301 301 208 208 208 27 27 27 27 27 27 27 27 27 27 27 27 27
Bádámi	Datasmit		Total, 1st Class .		237,394	74,872	131,884	78,835	369	753	255	748	132,508	80,346
		1 2 3 4 4 5 5 6 7 8 9 10 11 12 13 14 15 116 117 128 129 223 24 6 27 28	Kardıgud Yendigeri Anwal Kadarkop Kaybandkeri Kadırmati Sipar S atı Batku rk Rajnal f Kaınkatı Pakır Budihal Nagnur Chenapur Jengwad Sagnur Hawalkond Belıkhındi Hanmapur Umtar Anıgundi Kalımad Kalımad Kalımad Kalımad Nagnur Umdar Anıgundi Nagnur Thawalkond Hanmapur Umdar Anıgundi Kalımad Toblapur Narsapur Mudkavi Tımapur Lungdal Idagal	ond Class, maximum rate Rs. 1-2-	1,239 2,655 4,181 2,960 809 488 821 7,067 1,098 649 803 4,364 3,437 1,957 893 2,043 968 1,528 2,542 2,578 1,163 82,174 834 82,176 1,448 821 670 671 864	564 568 1,324 386 1,168 317 174 1,000 98 114 325 678 327 227 236 647 355 647 325 2,384 525 2,680 87 86 897	813 1,236 1,462 1,183 1351 140 140 140 140 140 140 140 140 140 14	391 784 793 465 166 77 206 848 106 131 461 468 208 319 192 468 614 226 1128 662 226 1128 662 325 488		93		14	813 1,239 1,462 1,188 , 351 216 251 216 252 1,279 2,292 1,279 840 519 915 484 475 1,055 483 862 1,169 655 655 201 1402 582	201 797 793 45.6 165 177 206 1.768 348 109 1146 401 208 319 199 162 468 514 225 125 652 305 96 77 436 489
	,		Total, 2nd Class . Grand Total of all Classes .		51,612 289,00 6	19,263	22,415	11,843	2	8	10	23	22,427 	11,369 91,715

			BY REV	ision	SURVE	Y.	·					} ,	cent.	#
including				Gove	THEME	CCUPIE	D LAND.		•	Unoccupin	D WASTE	gr Aore.	ž	it per cent.
Aores incl	Acres	Dry c	rop.	R	ice.	Gas	rden.	Tot	ai.			Assessment per	Ass coment	Assessment
Total Arable A	Total unarable	Acres.	Assessment.	Acres.	Assessment.	Acres	Assessment	Acres.	Assessment.	Acres.	Assessment.	Average Asses	Increase of A	Decrease of A
16	17	18	. 19	20	21	22	28	24	25	26	27	28	29	80
			Rs.		Rs.		Rs,	•	Rs.		Rs.	Re. a. p		
						":	•			.				
4,547 1,255 1,843 1,966 2,069 1,022 946 0,059 1,347 1,191 1,048 1,581 1,681 382 2,765 673 1,169 382 1,169 382 1,169 383 1,169 1,16	1,365 106 194 57 987 561 189 236 1,291 2,962 519 863 342 438 60 178 438 438 438 438 438 438 438 438 438 43	\$ 21 \$74 \$55 \$31 \$11 \$1,194 \$13 \$69 \$68 \$774 \$671 \$295 \$671 \$295 \$416 \$361 \$361 \$361 \$416 \$361 \$416	2,131 340 340 340 164 462 809 705 876 860 869 252 162 490 219 219 219 264 284 134 285 281 124 289 286 1337 260 284	2	20 20 34 32 1 14 10 80	384 389 5 1	395 5 1 4 7	2,923 574 455 321 914 1,198 813 148 628 1,694 686 689 295 709 386 649 417 370 391 322 240 241 760 428 439 737 823	2,135 840 813 154 465 813 766 434 376 868 381 823 284 162 494 219 862 284 249 344 291 104 130 360 381 326 381 326 3991	198 282 497 425 496 180 10 81 167 83 349 130 29	83 129 246 213 132 72 1 26 34 7, 152 25 14 2 2 17 25	0 11 5 9 0 0 0 7 10 0 0 0 7 10 0 0 0 9 0 10 3 0 13 10 0 7 7 7 0 7 4 7 4 0 6 6 0 0 11 2 0 0 11 2 0 10 6 0 0 12 10 1 1 0 0 10 6 6 0 0 12 10 10 10 6 0 10 6 0 0 10 6 0 10 6 0 10 6 0 0 10	23·1 13·0 10·7 29·4 4·7 29·0 11·5 16·8 20·9 8·2 17·1 11·2 20·3 20·9 8·2 17·1 20·3 20·3 20·3 20·3 20·3 20·3 20·3 20·3	
238,582	75,170	131,634	98,408	344	1,202	497	1,431	132,475	101,041	24,700	10,263	0 11. 4	25 8	
1.386 2,796 3,083 915 505 892 7,513 1,167 4,725 3,627 1,083 2,140 1,708 2,287 1,044 1,708 2,287 2,508 2,287 1,044 2,287 2,508 2,287 2,508	469 464 1,087 273 1,163 288 162 517 64 125 241 117 158 199 0 351 117 158 199 0 351 151 117 158 199 286 490 2,798 384 150 150 150 150 150 150 150 150 150 150	708 1,273 1,274 1,244 2,002 388 2,002 405 227 1,318 928 568 857 678 643 1,098 1,098 718 718 176 571	388 973 1,266 643 178 91 246 389 115 150 451 448 216 806 232 191 526 589 252 193 193 469 66 683 833 837 430	7	300		6 4	798 1,273 1,544 395 -146 368 3,009 27 518 405 2,280 1,258 933 569 857 578 448 1,083 1,108 476 478 1,108 715 1,76	388 978 1,265 643 178 911 246 1,887 150 1,276 461 452 216 306 233 191 528 599 242 213 341 430	157 105 247 47 99 6 15 1,028 317 99 1,727 1,612 183 802 14 469 104 660 1,042 469 104 123 142 756	63 18 80 17 52 1 4 430 190 20 704 49 237 4 127 198 363 201 20 21 22 237 4 127 198 263 27 4 4 127 198 283 283 283 283 283 283 283 283 283 28	0 7 7 8 0 12 0 2 0 12 0 2 0 7 5 5 0 9 2 2 0 10 10 5 0 5 5 5 0 0 6 8 8 7 7 0 5 5 5 2 0 14 7 0 14 7 0 14 7 0 14	22·1 59·5 41·3 14·4 10·4 11·8 8·5 7·9 11·4 4·3 22·8 3 16·6 12·7 16·6 12·7 16·6 12·7 16·6 11·4 16·6 11·8 16·6 11·8 16·6 16·6 16·6 16·6	344 211 122
6ō,613	16,119	23,235	12,985	32	56	21	18	23,288	13, 059	11,419	4,101	0 7 11	14 9	,
94,195	91,289	154,869	111,393	876	1,258	518	1,449	55,763	1,14,100	36,119	14,364	0 10 9	2:45	···

W. M. FLETCHER,

merintendent. Revenue Survey. S. M. Country.

No. 1287 or 1884.

FROM

J. R. MIDDLETON, Esquire,
Acting Collector, Dhárwár;

To

J. G. MOORE, Esquire, Acting Commissioner, S. D.

Dhárwár, 3rd April 1884.

SIR.

With reference to letter No. 32, dated 13th January last, from the Super-Revision Settlement Report, old Bádámi Táluka. to the Collector of Kaládgi, I have the honour to submit the following remarks regarding the 20 villages now included in Ron Táluka of this district.

- 2. The maximum dry-crop rate, which was one rupee per acre under the original settlement, has been raised to Rs. 1-4-0. The revision survey has raised the old classification rate on the richer soils, of which these villages almost entirely consist. The assessment is thereby raised from Rs. 40,932 to Rs. 55,111, which is an increase of 34.6 per cent. The increase does not exceed 41.5 per cent. in any village except Holli Manur, in which it is 49 per cent. The Superintendent, Revenue Survey, explains that in this village the old classification was low in comparison with the other villages. This being the case, the village must have been unduly favoured under the last settlement, and no objection can be taken to the increase which now puts it on a par with other villages.
- 3. Out of the total increase only 25 per cent. is due to enhanced rates, and the excess is due to modifications in the classification, which have been found to be just.
- 4. The rates proposed do not exceed those which have been introduced in adjoining villages and which are levied without difficulty. Considering the prosperity of these villages, their fertile soil, and the benefits which the railway will confer on them, I have no hesitation in recommending that this moderate increase be sanctioned.

I have, &c.,
J. R. MIDDLETON,
Acting Collector.

No. 189 of 1884.

FROM

E. McCALLUM, Esquire, First Assistant Collector, Kaládgi;

То

THE COLLECTOR OF KALA'DGI.

Jamp Ilkal, 19th March 1884.

SIR.

With reference to your No. 379, dated 22nd January 1884, I have the honor to submit the following remarks on Mr. Fletcher's proposals for the revised assessment of 129 villages of Bádámi Táluka.

- 2. Mr. Fletcher does not state the principles according to which the revised rates are fixed: nor have I met any where with a statement of these principles. An increase of 24.5 per cent is proposed on the original assessment of 129 villages in Bádámi along with 20 villages in Ron, but why 24.5 per cent is fixed rather than 10, 20, 30 or any other percentage up to the maximum permitted by Government does not appear. Some figures are given which tend to show that the condition of the táluka is good and then an increase of 24.5 is proposed.
- 3. The chief signs of prosperity mentioned by Mr. Fletcher, apparently to justify the increased rates, are:—
 - (1) The high value at which land is sold and let; (2) The rise in the price of produce.
- 4. To show the high prices at which land is sold, let, and mortgaged, Mr. Fletcher gives Appendices K., L. and M. drawn from the records of the Sub-Registrar for the years 1876—83, and calls attention to the fact that of 237 cases of sales recorded in only 42 did the purchase money amount to less than 10 years' multiple of the assessment, while in no less than 61 cases the prices represent twenty and upwards of twenty times the assessment, and states the record of leases and mortgages tells the same story.

Now I maintain, and have done so in my remarks on the proposed revised rates for Hungund and Bágalkot, that it is a most fallacious argument to assert that the average price of a comparatively small portion of the land of the táluka, the sale, lease and mortgage of which is registered, is the average selling, letting, &c., value of the land of the táluka generally.

It appears from Appendix P. (1) relating to 127 villages in Bádámi that there has always been a considerable quantity of assessed culturable land waste, simply because it was not worth taking up. If it had been worth anything like ten times the assessment it would have been taken up long ago.

Further, from the same appendix it appears that between 1879-80 and 1882-83, 27,596 acres assessed at Rs. 11,149, i.e. about 20 per cent. of the total Government assessed land in the taluka (total assessed Government land eccupied and unoccupied acres 126,366 assessed at Rs. 63,360) was thrown up or resumed by Government for non-payment of assessment. If this large proportion of land had been worth not ten, but merely three or four times the annual assessment, can any one doubt that the occupants would have sold or mortgaged it, and that they would have found Savkars glad to buy the land, or to advance one year's assessment on the security of it, instead of letting it lapse to Government for default of one year's assessment.

To calculate as far as possible then the average selling or letting value of the land throughout the taluka, this 20 per cent. of the total assessed Government land, which was thrown up because it was not sufficiently valuable to be a security for a loan of the amount of one year's assessment, must be taken into account. If an average were struck of this 20 per cent. of the land which cannot sell or be mortgaged for one year's assessment, which no one will take up, and the land which according to Appendix K. sells for 10 or 20 times the assessment, it will probably be found that the average selling value of the land all round is merely about once the annual assessment.

5. What most strikes me about Appendix K. is the range of prices varying from between 3 and 4 times up to 141 times the assessment, which range can only I think be due to excessive irregularity in the original assessment; and this furnishes another reason why the selling price of this land should not be considered as the average selling price of the land of the taluka, the exceptionally high value of it being due in all probability to fraud or carelessness in assessing it.

The only other way of accounting for the very great range is that the occupants have improved the land, but in that case also it would not follow that because some occupants have greatly improved their land, that all have done so.

6. As regards prices I do not consider Guledgudd the fairest market to fix on as representing the prices prevailing throughout the taluka. Guledgudd is

jammed in between two barren hilly tracts to north and south, and is almost cut off from the south-west of the taluka by the mixed stony and sandy nature of the soil. This deficiency of culturable land in the vicinity and the sandy nature of the roads round it naturally act to raise the price of grain higher than in markets which lie in more fertile districts and are easy of access. According to Appendix N. of Mr. Fletcher's report the price of grain has doubled since the original assessment was introduced: but this does not justify an increase of 24.5 per cent. on the old assessment.

In the vast majority of cases I believe the cultivator lives by his land solely, and just makes enough by it to pay the Government assessment and feed himself and his family, and the additional labour as he may require at harvest time.

As he and his family eat just as much jowari now as they did when it was only half the price, and as the wages in kind paid for half at harvest are as great in quantity as formerly and as naturally the price of other agricultural produce such as spices, chillies, which the agriculturist does not grow himself and has to buy are double the price they used to be. It is a very small proportion indeed of his produce that the rayat has for sale and for which he gets double the price he did, and I don't think that the proposed large increase in the assessment is justified by the rise in prices.

- 7. I do not think any argument in support of the proposed increased assessment can be drawn from the increased attendance at schools. The vast majority of boys attending school belong to the artisan class—almost any class rather than agriculturists, and if the children attending school had to pay fees sufficient to support the schools, instead of having five-sixths the cost paid from Local and Provincial funds, the attendance would, I believe, very soon sink to what it was thirty years ago.
- 8. Supposing however that the increase of prices justifies the enhancement of the assessment proposed by Mr. Fletcher, I do not think it should be introduced for some years to come, to give the people time to recover from the famine which they certainly have not done yet.
- As I have mentioned above, it appears from Appendix P. (1) that about 20 per-cent. of assessed land has heen thrown up or resumed in the last four years 1879-80 to 1882-83; in fact the táluka as regards assessed waste is now where it was in 1853-54, having been thrown back 30 years by the famine; and from paragraph 28 of Mr. Fletcher's report it appears that in 1882-83 as compared with 1851 there was a decrease in the population of 4,527, or 6.7 per cent. and in agricultural cattle of 1,585 or 8.7 per cent., due solely, there can be no doubt, to the famine of 1877: and I think there can be no doubt that when 20 per cent. of the occupied land was thrown up in consequence of default of payment of rent, that at least an equal amount was mortgaged (without the transaction being registered) to pay the assessment in 1877; and that looking to the poverty of the rayats and the difficulty of getting out of debt when once in, the greater part of their mortgages have not been paid off yet.
 - 9. The influence which the Railway will have on the taluka is more matter of conjecture, and should not be considered a ground for enhancing the assessment.
 - It is possible that it may injure manufacturing towns such as Guledgudd (Mr. Stewart, to the best of my recollection, considers this possible if not probable) and so injure the taluka by depriving it of its markets.
 - 10. The accompaniment to your endorsement under reply and also to your No. 665, dated 6th February, are herewith returned.

I have the honor to be, Sir,

Your most obedient Servant,

E. McCALLUM, .
First Assistant Collector.

No. 203 of 1884.

FROM

E. McCALLUM, Esquire, First Assistant Collector, Kaládgi;

To

GEO. F. M. GRANT, Esquire, Collector of Kaládgi.

Camp Ilkal, 22nd March 1884.

Sir,

In continuation of my No. 189, dated 19th instant, I have the honor to submit the following additional remarks on the subject of prices which by oversight I omitted to make in my letter above referred to.

- 2. The rise of prices is the most important factor in calculating the extent to which the original assessment should be enhanced.
- 3. In my letter above referred to I stated that I did not consider Guled-gudd the fairest market to fix on as representing the prices prevailing throughout the táluka, as from the fact of its being bounded on the north and south by extensive barren tracts and the difficulty of approach on the south-west the prices would naturally be higher than in other markets of the táluka of easy access and having more culturable land close by.
- 4. I have forwarded Mr. Fletcher's report and so I have not the prices for Guledgudd, but speaking from memory I think he divides the period which has elapsed since the original assessment into three periods of eleven years each, during the first of which periods at Guledgudd the average price of jowári was 46 or 47 seers the rupee, during the second about 27, and during the third 22 seers the rupee. I believe I am substantially correct and that Mr. Fletcher makes the average for the third period double or more than double that of the first period.
- 5. I append however a list of prices at Bádámi itself, for the same period, which I think are much more like the average prices of the táluka in general than the Guledgudd prices.
- 6. You will see that in the first period of 11 years from 1851 to 1861 inclusive the average price of jowári was $43\frac{1}{17}$ seers the rupee: in the second period from 1862 to 1872 inclusive it was $24\frac{1}{19}$: and from 1873 to 1883 inclusive $27\frac{3}{17}$; the prices thus differing to no inconsiderable extent from the prices at Guledgudd.
- 7. I would further observe, however, that in the second period the prices in 1865 and 1866 were abnormally high, owing I believe to the extent to which cotton was cultivated in consequence of the unprecedented demand for it during the American Civil war: and in the third period the prices were abnormally high in 1877, the famine year, owing to the failure of rain.
- 8. I think that neither of these causes are likely to occur in future to operate to raise prices: at all events it is so improbable they will occur that they should not be built on, and accordingly that in calculating the average prices of the last two periods these years should be excluded.
- 9. Mr. Fletcher himself to the best of my recollection in his report on the proposed enhancement of the assessment in Hungund or Bágalkot excludes for the reasons above given 1877 from the third period, in calculating the average prices and one if not two years in the 2nd term of years.
- 10. If we exclude, as I think should be done, the years of abnormally high prices we have the average as follows:—
 - (a) period from 1862 to 1872 excluding 1865 and 1866; average $30\frac{1}{2}$ seers. B 927-16

(b) period from 1877 to 1883, excluding 1877: average $30\frac{1}{10}$ seers the rupee. Thus making the increase in prices only 50 per cent. instead of about 100 per cent. as a person in the first period got for as. 10-8 about 30 seers of jowári as much as he now pays a rupee for.

A very great difference when it is remembered that the enhanced assessment, which will affect the comfort of so many people, is based on the rise of prices.

- 11. I believe that if the same years be excluded in Mr. Fletcher's list of prices for Guledgudd the result will show that the increase in the prices is very much less than that he gives.
- 12. In Mr. Fletcher's list of prices, speaking from memory, the price of jowári in Guledgudd was 4 seers the rupee in 1877, while in Bádámi it was 9 seers the rupee: if my memory is correct as to the price at Guledgudd, it bears out my opinion already supported by the Bádámi prices that the difficulty of access to Guledgudd operates to cause higher prices there, than in the rest of the táluka. The failure of rain affected Guledgudd as much as Bádámi, and the only reason for jowári being more than twice as dear at Guledgudd than at Bádámi, only 12 miles off, could only I think be due to the difficulty of importing jowári into Guledgudd.
- 13. In case I have from want of memory made any mistake in the periods of years on which Mr. Fletcher calculates the average prices, I beg you will calculate the average of the Badami prices on the same periods as Mr. Fletcher has calculated the average Guledgudd prices. I do not think the results will differ appreciably from those I have given above.

I have the honor to be,
Sir,
Your most obedient Servant,
E. McCALLUM,
First Assistant Collector.

1				.	H	ow many Se	ers per Rupe	e.	
		Year.		•	Jowári, 80 Tolas.	Wheat, 80 Tolas.	Cotton, paka Seers.	Vegetable, per Seer.	Remarks.
1850	'		•••		60 '	48	20		(
1851	•••	•••	** =	• • •	64	48	24		
1852	•••				66	49	22		
1853	,,,	•••	•••	•••	48	32	24		
1854	•••	•••		•••	34	32	24		
1855		•••		•••	28	24	, 20	•••	
1856			•••	• • •	30	24	16		
1857	•••	•••	•••	• • •	50	24	· 12	·	
1858		•••	•••		48	32 -	12	•••	
1859			•••	•••	34 (32	16		
1860			•••	•••	36	32	16	•••	
1861	•••			,	42 °	22	8		,
1862	•••	•••	***		32	22	7		
1863	•••		•••		24	17	5		
1864		••• '	•••	•••	21	9	3.		:
1865		•••	•••	•••	11	41/2	6		~.
1866				ي. •••	101	5 <u>1</u>	8		·
1867		•••	***		46	16	8	٠	
1868	•••		•••		$43\frac{1}{2}$	161	8 7		
1869	•				32	8	8		
1870			•••	• • •	26	7	6		
187Ì	***	•••	***		28	-8	10		
1872			•••	•••	20 '	12	10		
1873	4+0		•••	•••	32	10	11		
1874	•••	•••;	•••	•••	24	12	11		
1875		•••		, ,, ,	36	20	10		
1876					40	21	12		
1877		1			9	6 1	12		•
1878		***	•••		17	7	12		
1879	•••	•••	•••		18	5	12		
1880	•••	•••	•••		40	. 12	12		
1881		,			28	22	12	***	
1882		***.	•••	•••	32	20	12	la	
1883			,,,		34	23	12	1 <i>a</i>	

E. McCALLUM, First Assistant Collector. No. 1758 of 1884.

FROM

GEO. F. M. GRANT, Esquire, Acting Collector of Kaládgi;

To

T. H. STEWART, Esquire, Survey and Settlement Commissioner,

Poona.

Bijápur, April 3rd, 1884.

SIR,

I have the honour to forward the proposals of the Superintendent, Revenue Survey, Southern Marátha Country, for the revised assessment of the villages comprised in the old Bádámi Táluka.

- 2. As I can claim only a slight knowledge of that portion of the district, I have, in the first instance, obtained the opinion of Mr. McCallum, First Assistant Collector in charge of the present Bádámi Táluka. A similar course was pursued in respect of the resettlements in Hungund and Bágalkot. Mr. McCallum's views are contained in two letters, copies of which are appended, and I may observe that the latter of the two was written after he had returned to me Mr. Fletcher's proposals.
- 3. Before sending Mr. Fletcher's report to Mr. McCallum, I, of course, perused it, though the printed appendices were not then attached. The proposals, on that perusal, struck me as moderate and well considered, so much so that I debated whether I might not forward it without obtaining Mr. McCallum's opinion.
- 4. That officer's remarks in para. 2 seem to me uncalled-for, because the principles on which original and revised rates are imposed have been fully defined and it is not necessary to set them forth at length with each set of proposals. It is not possible, in my opinion, from the nature of those principles, to show precisely on what ground each fraction of the total assessment is imposed, any more than it would be to account in a similar way for every ounce of extra weight on a handicapped horse, or every half sovereign of damages in a breach of promise case. An attempt of that kind would probably fail.
- 5. As regards Mr. McCallum's paras. 4 and 5 the great variation in the range of prices shown in Appendix K., and commented on in the latter para., at all events shows that the sales are not selected ones. I understand them to be all those which appear on the records of the sub-registrar from 1876 to 1883, and it is difficult to see to what better source the Superintendent could have gone for such information; Appendix L. gives a statement of leases, and Appendix M. a list of mortgage transactions taken from the same records.
- 6. Mr. McCallum has omitted to notice one cause which has tended to keep back cultivation in the Bádámi Táluka, viz. a rule in my opinion most pernicious in its effects, by which every application for a waste number was sent to the District Forest Officer, and if he said the number was suitable for forest, the application was refused. That Department is desirous of including most of the waste lands of the táluka in reserved forest. Unfortunately, though I have called for a return of survey numbers so refused, I am not able to annex it. I believe it will be a considerable one, and I think the rule was calculated to discourage persons from coming forward with applications. In fact it will not be possible to ascertain the precise extent to which this rule has operated as a check to cultivation.
- 7. I am unable to concur in Mr. McCallum's argument that 20 per cent. of the total assessed Government land was thrown up between 1879-80 and 1882-83 for want of power to raise on it a sum sufficient to pay one year's assessment This leaves out of consideration all previous exhaustion of credit, notwithstanding that the early years were those succeeding the famine, which may be supposed in many cases, to have strained credit to the utmost. A reference to the Appendix P. (1) will show that the great increase in unoccupied area took place between 1878-79 and 1879-80, in consequence of the famine, and there has been in operation the check I have mentioned to prevent recovery. I do not think, however I need dwell further on this point, for Mr. McCallum's view that this land was

given up because it was not security for loans to the extent of one year's assessment, and that the average selling value of land in Bádámi is merely about once the annual assessment, is, I think, refuted by the figures in Appendices K., L. and M.

- 8. The great variation in the range of prices of land (Mr. McCallum's para. 5) is certainly remarkable, but, as I have observed these sales are not selected to prove a case, and a variation from 3 and 4 times to 141 times the assessment is far from establishing an average of once the assessment.
- 9. It is perhaps to be regretted that Guledgudd should have been selected as the representative market, as its communications are defective.
- 10. I do not quite understand Mr. McCallum's remarks to the effect that the doubling of prices of grain puts the cultivator in a position very little better than his previous one. They would only have force if it were assumed that the cultivator's consumption of spices, chillies &c., had become abnormal.
- 11. The argument about attendance at schools must be taken for what it is worth. I believe numbers of sons of agriculturists appear on the register, but they are irregular in attendance so long as there is any thing to pay in the shape of fees, and I suppose these are not likely to have decreased since the last settlement, I should consider increased attendance a sign of increased prosperity.
- 12. As regards Mr. McCallum's para. 8, Mr. Fletcher has proposed (para. 55) that the new rates should be introduced as in Hungund in two instalments with an interval of three years. The taluka has not been thrown back thirty years, if by that expression is meant that it would take thirty years to recover from the famine, if its progress were unretarded by forest operations.
- 13. It is hardly fair to speak of the favourable influence of a railway as matter of conjecture, when it has been proved over and over again by experience. If I may venture an opinion, the railway is likely to open up markets for the Guledgudd silk and cotton woven goods. The manufacture is, at present, active, and I see no reason to anticipate its decay.
- 14. Mr. McCallum's second letter contains an amplification of his remarks on the subject of prices, with a comparison between those shown by Mr. Fletcher for Guledgudd, and some of his own for Bádámi. I observe that Mr. Fletcher gives the reason for selecting Guledgudd that it is the most important market in the táluka. Although Mr. McCallum had not the Superintendent's letter with him, he gives his figures accurately, or very nearly so, and there is, no doubt, some difference between them, which may be increased by eliminating the years 1865-66 from the second period, and the year 1877 from the third. Even when this is done, there remains according to Mr. McCallum's showing an increase in prices of 50 per cent., but I think it is impossible to deny that the lowness of prices is in a great measure due to the want of outlet for superfluous grain, and Mr. Fletcher's remarks on the probable influence of the railway on prices (para. 38) have to be considered in this connexion. When I was in the Panch Maháls 160 lbs. of maize could be bought at Dohad for a rupee, simply because the local market was glutted, and there was no easy means of reaching any other.
- 15. Mr. Fletcher does not, apparently, account for the number of working cattle being less than it was 32 years ago, though he gives satisfactory reason for their still being exceptionally numerous for a dry-crop district. The decrease in the number of non-working cattle is accounted for.
- 16. I see no reason to alter my original opinion as to the mederation and fairness of Mr. Fletcher's proposals, and I think no remarks are called for as to the other portions of his able report, which speak for themselves. I beg to recommend his proposals for adoption. If however the selections of the Forest Department are ultimately approved, I do not think there will be room for much extension of cultivation in Bádámi.

I have, &c.,

GEO. F. M. GRANT,

Acting Collector.

Through the Commissioner, S. D. p 927—17

No. 1037 of 1884.

From

T. H. STEWART, Esq., Survey and Settlement Commissioner;

To

THE SECRETARY TO GOVERNMENT, Revenue Department,

> Survey Commissioner's Office. Bombay, 20th May 1884.

SIR.

r Letter No. 32, dated 13th January 1884, from the Superintendent, Revenue Survey, Southern Marátha

Country. Letter No. 189, dated 19th March 1884, from the First Assistant Col-

lector, Kaládgi. Letter No. 1758, dated 23rd April 1884, from the Collector of Kaládgi.

I have the honour to submit the papers noted in the margin referring to the proposed revision settlement of 149 villages which were comprised in the Bádámi Táluka as formerly constituted, but 20 of which have subsequently been transferred to the Ron Táluka of the Dharwar Collectorate. Of these villages 147 were settled simultaneously in 1850-51, the details of the settlement being finally sanctioned by Government letter No. 6287, dated 27th September 1852.

- 2. The proposals are contained in a very careful and interesting report from the Superintendent of the Southern Marátha Country Survey, who has gone into each subject with so much detail that I find myself able to depart from my usual custom of reviewing each set of facts seriatim and can confine myself to the more salient points relating to the scheme and to those questions which have been subsequently raised by the Revenue officers of the district.
- 3. I must explain in the first place the reasons for the delay in submitting formal proposals for the settlement of this tract which should have been submitted in 1881-82. As a matter of fact all field-operations were concluded in that year and the statistical tables were in my hands early in 1882. A careful scrutiny, however, convinced me that it was inadvisable to proceed upon them without great caution, as they showed that the taluka had been exceptionally smitten by the famine of 1876-77, and in the face of figures which showed large decreases under the chief heads of agricultural resources it would have been very bad policy to press a measure of enhancement. I, therefore, communicated with Government and received their sanction to let the old rates hold good a little longer, until the bruises of the famine had been to some extent healed and until the completion of the railway from Sholapur to Gadag had added to the promise of the future. The wisdom of the policy is now manifest, for more recent census returns, carefully compiled by the Revenue officials, show that recuperation has been rapid and that of necessary agricutural stock there is now enough and to spare. It is possible now to make some recommendations for new rates and a new period of guarantee, although in those tracts which have gone through so many trials it is obviously necessary that additional burdens should be very sparingly imposed.
- It is a great advantage in this settlement that out of the 149 villages ripe for revision no less than 147 were settled at one and the same time and that there is thus a clear field for a comprehensive comparison of the facts upon which the original settlement and the proposals for its revision, are based. The history of the early settlement and the system which preceded it is to be found in Captain Wingate's report and other papers printed in 1853 in Selection No. V. from the records of the Bombay Government.
- 5. There is little to be said with regard to the field operations which have been necessary for the revision of the old work. Both re-measurement and reclassification were carried out before the orders requiring special sanction were

issued: but in both instances the partial system has been observed as lar as possible. The broken character of the country rendered more extensive re-surveying operations necessary than in the neighbouring talukas of Hungund and Bagalkot, but the labour and cost will not be regretted when the serious differences in the areas of fields which have been brought to light are considered. And the more careful survey has had the result of adding to the arable dry-crop area about 5,000 acres which were left unassessed at the first settlement chiefly under the head of "Potkharáb." As regards re-classification it will be seen that it has been decidedly partial, only 16.6 per cent. of fields and 12.8 per cent. of acres having come under actual re-valuation in the field.

- 6. The old Bádámi Táluka consists of two well marked divisions separated by the river Malaprabha. The southern portion naturally belongs to the Dhárwár Collectorate, to which it has subsequently been transferred, and is simply a continuation of the great plain of black cotton soil forming the north of that Collectorate. The portion to the north of the river on the other hand is of a very different character. The soil is in many parts sandy being formed of the detritus of the sandstone hills which are met with in the eastern half of the táluka.
- 7. The climate is on the whole well suited to the conditions of soil which prevail in the different parts of the táluka. The early rains are most certain and most seasonable in the central and eastern villages where the ranges of hills more or less covered with scrub-jungle appear to affect the rainfall and induce more constant showers in the early part of the rains than are experienced elsewhere. As it happens this more constant rain, especially in the early part of the monsoon, is just what is required here, as the soil is for the most part sandy and unfitted for "rabi" crops, owing to the rapidity with which the moisture disappears. In the villages to the north-west of the táluka the rainfall is more precarious, while in those to the south of the Malaprabha where rabi crops predominate the early rains are scanty, but the late rains which are those upon which "rabi" cultivation depends may be expected with fair certainty. The recorded rainfall at Bádámi for the last twelve years averages nearly 25 inches, while that at Ron is shown as about the same. Nevertheless my own observation as Collector of the district at the critical time preceding the famine leads me to think that the rainfall varies considerably throughout the táluka owing to heavy storms at the commencement of the monsoon of a very local nature. I can recollect in the early part of 1876 a storm being reported in a few villages to the north of the táluka when not a drop was registered at the Mámlatdár's Kacheri or indeed in any other part of the district.
- 8. For a proper consideration of the circumstances and conditions of this tract it is necessary to distinguish clearly between the 20 villages which have been transferred to Dhárwár and the 129 which now constitute the Bádámi Táluka. The former have had a comparatively unchecked course of progress and exhibit all the signs of increased and increasing wealth and prosperity, while the latter, however they may have advanced in the years preceding the famine, suffered a heavy blow from that calamity which completely crippled their resources for a time. The Dhárwár villages have prospered in the march of events by the facilities they possess for growing superior produce and conveying it to market, while the villages of Bádámi proper have had but few outlets of the kind, continuing to grow the coarser cereals for the benefit of a local industrial population the very existence of which has been more or less threatened.
- 9. I will deal with the 20 Dharwar villages first, as it is regarding the rest of the villages only that any controversy appears possible. The statistics show that about 40 per cent. of the culturable area of the tract is usually under cotton which finds a ready market in the vicinity and that only 6 per cent. of the area is under grass or fallow. Since the original settlement population has increased by 40 per cent., agricultural cattle by 33 per cent. and sheep and goats by 18·1 per cent. while the number of carts has risen from 171 to 1,104. Owing to the character of the soil and the depth of water from the surface, wells for irrigation are very uncommon; but there is an increase in the number of wells used for all purposes of 55 during the expired settlement. The only decrease is to be found under the head of "Cows, buffaloes and their young" and this could scarcely fail

to be the result of the large increase in cultivated area from 27,820 acres in 1850-51 to 62,992 acres in 1882-83. The possession of cattle over and above the working portion is of course restricted by the amount of grazing available. In a tract like this there is but little room for the accumulation of pastoral wealth.

- 10. The statistics of the 127 villages, which, with the two subsequently settled, form part of the Kaládgi Collectorate, present a less satisfactory picture. The cultivation of the common cereals predominates, only 8.5 per cent. of the culturable area being devoted to cotton. About 17 per cent. of the arable land is under grass or fallow. Population has decreased by 6.7 per cent., agricultural cattle by 8.7 per cent. and horses and ponies by 29.4 per cent. The non-working cattle are only about half as numerous now as they were at the original settlement. On the other hand the number of carts has increased from 229 to 1,040, showing what a revolution in the habits of the people has been effected by the opening out of the country since the early settlement when the grain was carried by packbullocks and the same agency was employed to convey manure to the fields.
- 11. The decrease in population is, I think, attributed with truth to the effects of the famine on the population dependent on day labour and the depressing effects it had on the weaving trade, or at least that portion of it employed on the manufacture of coarse cotton fabrics. The number of agricultural cattle, although showing a small falling off since the early settlement, is proved by Mr. Fletcher to be amply sufficient for the cultivation of the lands annually cropped. In a district like Bádámi a pair of oxen to every 16 acres would seem to point to a superfluity, but it must be remembered that the lands in the central portion of the táluka are ploughed and cultivated with special care and require a liberal allowance of cattle. In this district, where so few carts existed at the first settlement, it might be expected that the multiplication of such means of carrying would enable the people to dispense with many of their pack-bullocks, a process to which the diminution of the area for grazing would give an additional impetus. And although it would be affectation to pretend that the famine did not reduce terribly the number of cattle of this description, I am convinced that the invasion of the old grazing grounds by cultivation is equally responsible for the decrease now exhibited. In para. 15 of my report on the neighbouring taluka of Hungund, No. 949, dated 7th May 1883, I instanced figures to show how far the decrease had been spontaneous and gradual. While cultivation continues as wide-spread as at present, further accumulation of milch cattle cannot be expected to take place to any great extent in Bádámi.
- 12. The subject of the future of the considerable population engaged in the weaving trade is one which is of great importance as affecting the welfare of Bádámi proper. Hitherto the presence of this industrial population has afforded the cultivator a ready market for his surplus produce, and if anything were to happen to curtail this source of demand without counterbalancing advantages, the result would be an embarrassment of the rayat which would affect the stability of the revenue. In 1852 Captain Wingate reviewed the prospects of this class on account of the increasing use of English yarns and the competition of markets nearer the coast was of opinion that it was destined to decline. It is clear moreover that he was influenced to such an extent by this consideration that he introduced greater liberality into the assessments. The prophety, however, has not been fulfilled to any appreciable extent. The number of looms at work for weaving coarse cloths, which fell off lamentably after the famine, has increased within the last few years until it has almost reached the former figure. The very remoteness of the locality has hitherto protected these manufactures in an unexpected manner, But the prophecy may, I think, safely be renewed now when the railway which will intersect the taluka is about to be opened for traffic, Everywhere the establishment of railway communication has been the signal for the abandonment of hand-loom manufactures, unless they are of some peculiar kind or quality. The hand-manufacture of coarse cloths carried on in Kerur and other towns can never compete with the products of Bombay mills and still less with machinery erected in towns lying nearer the coast. The opening out of

communications brings with it a tendency for manufactures to become concentrated at large seats of industry and the ultimate migration of the weavers of these villages to large industrial centres is highly probable. The looms of Guledgudd which turn out fine women's bodices and cloth mixed with silk of a superior kind may continue to work for many years longer, but their continuance cannot be altogether depended upon, for when the railway opens out a tract to the influence of large manufacturing centres the local demands of that tract become known and machinary may be employed to develop the necessary supply.

- 13. It is fortunate for people situated like the cultivators of Bádámi that the very agency which may destroy their petty local manufactures will itself provide a compensation for the loss. There are few parts of the country to which the railway has yet penetrated where its advent has not caused some revolution in the course of trade or agriculture. And there is little doubt that better and more profitable cultivation will be one of the first results in Bádámi, for however unsuited the soils of the villages north of the Malaprabha may be for cotton and wheat, there is considerable room for the production of oil seeds and the more valuable pulses. In disposing of his exportable produce the cultivator will have a choice of markets, if indeed consumers are not brought to his very gates. And with the opening of a railway there invariably springs up a brisk carrying trade which will employ the cultivators' carts and bullocks when otherwise they might be idle in the non-cultivating season. To all this must be added the possibility of the establishment in the neighbourhood of cotton-presses and spinning and weaving mills to utilize the raw produce of the southern villages and surrounding talukas. The construction of a railway in the Bombay Presidency has seldom failed to lead to some such enterprise. At Hubli in the Dhárwár District a successful spinning mill has been established in anticipation of it. But in whatever light we regard the circumstances of the future it may be expected that the next period of settlement will be marked by a partial upsetting of existing conditions which may be accompanied by some embarrassment to the poorer cultivators and I trust the Government will be satisfied that full allowance has been made for all such contingencies in the present proposals.
- 14. The value of land in this taluka for the purpose of investment is treated of in paras. 36 and 37 of Mr. Fletcher's report. It would appear from the figures in Appendix I. that the Government occupied land is generally found to be cultivated by the registered occupants, something less than one-tenth being sub-let for grain or money payments. I would have been surprised had the figures been otherwise, as there are comparatively few capitalists resident in this taluka and the soil generally requires so much individual care in its culture that there is not that scope for profit to the middleman which is found in other parts of the country. But the figures in appendices K.,L. and M. show that the value set on land in cases of sale, mortgage and sub-letting is usually substantial. The transactions quoted in the statements are not selected ones, but represent all those which have passed during the stated period relating to land only unmixed with property of other descriptions. As our object is to ascertain how many multiples of the assessment is usually obtained by dealings in land, it is obviously necessary to omit deeds which contain any consideration apart from that upon which the assessment was laid.
- 15. It will be observed here as elsewhere that the value of land, as represented by multiples of the assessment, varies very considerably in the cases of different fields sold and mortgaged. I have so frequently explained the reason of this to the satisfaction of Government that I hoped to have been spared the necessity again. But Mr. McCallum, the 1st Assistant Collector, whose opinion will be found among the papers appended, has again returned to the charge. I am not aware of Mr. McCallum's authority for imputing to the Survey Department the wild assertion that the average price realized by the sales which have been recorded is the average price of land in the taluka generally. It is simply the average price of all land which is brought into the market and all that is claimed for it, is that it affords us an indication of what land fetches for which there is any reasonable demand. It is quite recognized that there are lands assessed by this Department which are just within the margin of pro-

fitable cultivation and which might be incapable of paying a rent in years or very low prices and under that head come much of those lands which are at present out of cultivation. When prices range on a steadier level and such lands can be cultvated at a certain profit the occupancy right will attain an exchangeable value and not till then.

- I6. The great difference in values as represented by the multiples of the assessment realized appears to Mr. McCallum to be the result of irregularity in the original assessment which he attributes to "fraud or carelessness" on the part of the early classers. It is admitted that the standard of the early classers was somewhat faulty, as it tended to the depreciation of the better soils and a somewhat strict appreciation of the poorer ones, but beyond this, there is no foundation for Mr. McCallum's wanton assertion. A glance down the list of sales quoted will show that most of the high prices have been fetched in the one village of Ron, situated in the heart of the black soil villages, where the cotton trade has been wonderfully developed, and which since the early classification has been formed into the head-quarters station of a Mámladár. It has moreover been given the advantage of good road communications and will soon be within easy reach of the railway. It is not difficult to understand that land may fetch fancy prices in such a locality, while the value of land in villages as remote now from communications as Ron was in the early days of the settlement is comparatively unaffected. But the land of Bádámi classed, as is the custom of this Department, for intrinsic productive capabilities only, is susceptible of great improvement, apart from improvements of a general nature, by good cultivation or by providing means of irrigation and every step in that direction must cause its value as judged from the assessment to be thrown more and more out of all relation to its actual market value.
- The revenue history of old Bádámi may be gathered from the two appendices P. 1 and P. 2. The latter which relates to the 20 villages of Dhárwár speaks for itself: it shows a rapid spread of cultivation in the first nine years of the settlement from 27,820 acres in 1850-51 to 59,176 acres in 1858-59, since which year it has gone on steadily increasing, until in 1882-83 there are 62,992 acres under occupation and only 61 acres, assessed at Rs. 42, unoccupied. Remissions and outstanding balances have been of the most rare occurrence although the revenue has risen from Rs. 18,231 in the year of settlement to Rs. 40,936 which sum was actually collected last year. In the 127 villages of Bádámi proper simultaneously settled the effect of Captain Wingate's liberal reduction of the demands is shown at once by the more than doubling of the area occupied before 1864-65, when the revenue rose to nearly Rs. 60,000. In that year, when the prosperity of the country from the effect of the American War may be said to have culminated, both the area under occupation and the revenue rose to the highest figures. So favourable to the cultivators were prices of produce in that year that probably every acre affording any real temptation to cultivation was occupied. Only 9,537 acres remained unoccupied, bearing an average assessment of about 5 annas per acre. As land the value of which is represented by 5 annas per acre on a maximum rate of Re. 1 would ordinarily in a time of great prosperity be occupied, it may be that the over-appreciation of certain poor varieties of soil which is admitted to have occurred in the old Southern Marátha Country Survey may have operated to keep these lands out of occupation. The revision survey will, it is hoped, provide the necessary remedy.
- 18. It might have been expected that after the high tide of prosperity which was reached in 1864-65 there would be a reaction in the succeeding years when prices commenced falling and agricultural losses were general. But up to the year of the famine only about 3,500 acres had been abandoned. Then came the crushing famine when not only many of the poorer cultivators but non-agriculturists, such as weavers, dyers, &c., who had commenced to dabble in land, were obliged to seek subsistence elsewhere. Their lands remained uncared for and the greater portion of them have remained waste ever since, either because the occupants never returned to claim them or, if they did return, found them so over-grown with weeds and grasses that it was beyond their means to re-cultivate them at a profit. During the years 1877-78 and 1878-79 no steps were taken to wind up the accounts of defaulters and to take off from the records the names of dead or absconded persons. This process was commenced in 1879-80 and

- continued for some time after and the falling off in cultivation recorded up to 1880-81 may be attributed to the famine and nothing else. In 1881 a most unexpected fall in the value of produce took place which caused a further falling off in 1881-82 and 1882-83. There are now 41,824 acres of waste bearing an average assessment of 6 annas per acre, chiefly lands of a poor description which were occupied by those hand-to-mouth cultivators to whom one season of extreme failure brought utter ruin and destruction of stock.
- That the area now out of occupation in this taluka or rather in the Bádámi portion of it is very large and that the famine and its losses have caused a considerable quantity of land to be out of demand for occupation must be admitted, but Mr. McCallum's idea that it has been thrown up because it was not sufficiently valuable to be a security for a loan of the amount of one year's assessment is scarcely maintainable. Something more than the possession of the means to pay the assessment is required for the cultivation of land, and especially land which is out of tilth, from several years' total abandonment. Such lands require the employment of considerable agricultural stock and labour and with prices at a low range there is but little encouragement to incur the expenditure. The fallacy of Mr. McCallum's statement however is shown by the fact that until the famine about 1rd, and sometimes more, of this area actually continued under steady cultivation for about 16 years and presumably rendered a profit to the cultivator after paying the costs of cultivation and satisfying the revenue demand. But Mr. Grant, the Collector, has advanced a most cogent reason why re-occupation of the abandoned area has not taken place. He attributes it to the restrictive forest policy which has already been explained by me in para. 21 of my report on the Hungund revision settlement. The Bádámi Táluka is the only tract in the Kaládgi Collectorate where forest conservancy can be practised to any great extent, and the lands abandoned during the famine afford a good chance for the development of the area under reservation and the consolidation of forest blocks. Selections have been made by the Forest Department which, if approved, will, in the Collector's opinion, leave but little margin for extension of existing cultivation. And in the meantime to guard against any reappropriation of abandoned land likely to be of any value for conservancy, orders have been issued that applications for waste land are to be referred in the first instance to the District Forest Officer for opinion. The Forest Officer therefore has been to a great extent the arbiter of what shall and what shall not be re-
- 20. Before leaving the consideration of Appendix P. (1). I would draw attention to the ease and regularity with which the demand under the expired settlement has usually been collected. Previous to 1850-51 remissions and outstanding balances were the rule, after that date they become the exception. In the famine year a large balance remained uncollected and for four years after considerable sums were outstanding, but all difficulty seems now to have disappeared. For the last three years the compulsory processes employed have been very trifling. In 1882-83 the whole demand was collected within the year with the issue of 236 notices and resort to distraint in 2 cases only.
- 21. To illustrate the condition of prices since the early settlement Mr. Fletcher has chosen the two market towns of Guledgudd and Ron. Mr. McCallum objects to the selection of the former town, as its comparative inaccessibility has caused recent prices to rule especially high in it. It would seem from the figures quoted by Mr. McCallum that in the early days of the settlement, when the general carrying agent was the pack-bullock, there was little difference between the prices at the two towns, but since communications have developed to the advantage of Bádámi the difference has been more marked and prices in that central locality have been somewhat lower throughout, and very considerably lower in the years 1872 to 1877. I do not think, however, that Mr. Fletcher's selection can be condemned for this reason only, as certainly more villages of the táluka partake of the inaccessibility of Guledgudd than of the advantageous position of Bádámi. Moreover Guledgudd, which is the Peit or market of the village Parvati, is the only place of commercial importance in Bádámi proper, the town of Bádámi itself being a comparatively small one with a population about †th of that of Guledgudd and with a comparatively insignificant trade. But even if we

- put aside Mr. Fletcher's figures and accept Mr. McCallum's carefully pare d down estimate of an advance in prices of 50 per cent. only, the increase of asses sment proposed in this report is fully justified. If Mr. McCallum had worked out the figures separately he would have found that the increase to be imposed on the 129 villages of Bádámi proper, for which Guledgudd has been selected as the representative market, is only 16 per cent. The 20 villages under the market town of Ron bear the greater portion of the general increase, but there the quotations show that the rise in the value of cereals is very marked, while that of cotton, which is not quoted, has been shown to exceed 100 per cent. in the neighbouring cotton producing districts. It is to be regretted that Mr. Fletcher has not given the prices ruling during the 10 years preceding the settlement, as we should then know the values of produce which the early settlement officers had in view when they fixed their cash rates. The years in which settlement operations were proceeding were marked by very low prices which must have influenced in no small measure the weight of the assessments.
- 22. Although there are some figures in Mr. McCallum's quotations for Bádámi which I would be disinclined to accept without local verification, I do not think it necessary to incur the delay, because I am willing to admit that any settlement of this tract would be a dangerous one which proceeded on the hypothesis that the price of cereals had increased by more than from 50 to 60 per cent. When we consider the manner in which prices have oscillated in late years the greatest caution is necessary. Only last year the price of jowári, the staple food-grain, had fallen to a level not reached for more than 19 years past, and it is only now recovering. With the opening of the railway a steadier level is likely to be maintained, for the remote southern districts of Kaládgi have been hitherto starved for want of money which will now be poured more freely into the country in exchange for cotton and other commodities. The works now proceeding in connection with the railway must afford a great outlet for the labour of the táluka.
- I altogether fail to understand Mr. McCallum's argument that the cultivator is no gainer by the rise in prices. He and his family no doubt eat as much as they did before, but presumably in 1850 as well as now he paid the Government assessment out of his surplus produce. And if the rise in value has been so marked that to obtain the money to pay his assessment he has now to part with 6 mans out of his surplus instead of 9 mans in 1850, surely he has 3 mans added to his profits in no way due to any exertions of his own. And if Government claim only a moderate share of this extra profit, there will be enough and to spare to cover the rise in the price of the few necessaries which he does not produce and which he has to purchase in the market. But Mr. McCallum's acquaintance with the processes of settlement appears to be limited. It is clear from the 2nd paragraph of his letter that he does not understand how the increase proposed in a settlement report is arrived at. He thinks that the settlement officer weighs the pros and cons., and finding the condition of a tract to be good, formulates in an arbitrary manner the percentage increase to be imposed. I thought that I had cleared up this matter in para. 27 of my report No. 2530 of 26th November last on the settlement of the neighbouring taluka of Bagalkot, but here is the same misunderstanding expressed, and I am again obliged to point out that the increase formulated by the settlement officer is upon the maximum rates of the groups and that the actual cash increase is arrived at by calculating the result of the new classification on the increased maximum rates. The percentage increase is the very last calculation made.
- 24. The grouping of the villages and the maximum rates to be imposed on each group have been settled by Mr. Fletcher and myself after careful consideration. The aim in the grouping has been simplicity, as too fine a differentiation of the rates, except for climate, is liable to be upset in these days of progress and would only cause embarrassment to future settlement officers. At the early settlement Captain Wingate gave a higher rate to seven scattered villages containing a manufacturing population, and doubtless in those days of defective communications such villages possessed a definite advantage, but the spread of communications and the opening of the railway must deprive these places of their special importance and there seems no necessity now to continue the distinction. They will take the rate of the group in which they are included.

It has always appeared to me, moreover, that the villages of the Ron division were somewhat leniently treated by Captain Wingate, being placed in the 3rd class on the understanding that their climate was less favourable. Too little stress was laid on the fact that the late rains so suitable for the cultivation of those parts fully compensate for the deficiency of the early rains. The rainfall guaged at Ron for the last twelve years as given in Appendix A. averages more than an inch in excess of that of Bádámi.

- 25. It is now proposed to form the villages of the Ron division and those of central and eastern Bádámi into one group on a maximum rate of Rs. 1-4-0. The result will be to raise the rate of the first-named villages by 4 annas and all the rest with a few exceptions by 2 annas. Some small difference might have been made between the villages of Bádámi situated on and near the railway and those to the extreme east, but I consider that for this settlement at least it is wiser not to make it. The eastern villages have a somewhat better rainfall on the whole owing to the hilly character of the country, and although their communications are not so good, they have the advantage of proximity to the old established market of Guledgudd, the best for many miles round. Twenty-eight villages to the north-west of the táluka, further away from the railway and with indifferent communications, are grouped together with a proposed maximum rate of Rs. 1-2-0. Most of these villages were originally settled on a maximum rate of Re. 1.
- 26. There are several old tanks in this taluka from which rice and garden lands are irrigated. The Government rice area amounting to 376 acres has been assessed on a maximum rate for soil and water advantages combined of Rs. 8, and the same maximum rate has been applied to the 211 acres of garden-land which are irriagated by pats from tanks and streams. The average assessment resulting from the application of this maximum rate is in the case of rice land Rs. 3-5-6 per acre and in the case of garden Rs. 5-8-0. Considering the advantages these lands possess and the quality of the crops produced, the rates seem very suitable. There remain 307 acres of garden-land watered by wells to which the liberal orders of Government have been applied with the result that the average rate per acre is only 15 annas. The total revenue on garden-land of all descriptions according to the proposed rates will be Rs. 1,449 or Rs. 2-12-9 per acre.
- 27. The total increase to the Government revenue by the application of these rates will be Rs. 22,385 or about 24.5 per cent. on the present demand. The greater portion of the increase, however, Rs. 14,179, is borne by the 20 Ron villages which can well afford to pay the increased revenue, while only Rs. 8,206 will fall on the 129 less fortunate villages included in Bádámi proper. The percentage increase on the Ron villages separated from the rest of the group will be 34.6 while that on all the Bádámi villages taken together comes to 16.1. The distinction moreover has been maintained in the average rate of land, which for the whole number of villages is Re. 0-11-9 per acre. If the Ron villages, the average of which is Re. 0-13-11, and which are almost entirely dry-crop, be deducted, the average rate for land in Bádámi proper, including rice and garden, is only Re 0-10-3 per acre. The increases appear to me to be fairly distributed and to be fully justified by prices and the other general conditions upon which our revision settlements are based. The increase on the 1st group, which includes the Ron villages, is altogether 25.8 per cent. while that on the 2nd group which suffered most from the famine is 14.9 per cent. only. The reasons for large increases of assessment in the case of individual villages have been given in full by Mr. Fletcher.
- 28. There has been considerable delay in the transmission to Government of Mr. Fletcher's report chiefly due to the time occupied in obtaining the opinions of the district officers. The papers were received in this office on the 24th ultimo, and as I had not received the criticism passed upon them by the Collector of Dhárwár, I had to obtain a copy. The consequence is that there is no chance of the proposals being sanctioned and the assessment registers being prepared in time for the introduction of the new rates during the current revenue year. They will, if sanctioned by Government, be announced in 1884-85 with a 30-years' guarantee. Mr. Fletcher proposes that they should be introduced

as in Hungund in two instalments with an interval of 3 years. I am of opinion, however, that there is no reason to withhold the immediate levy of the full rates in the 20 villages of the Ron division. These villages are now in the Dhárwár Collectorate and should follow the system of that district. The other villages of the Ron Táluka have for some time past been paying revised rates and there is no reason why these villages, which have enjoyed a continuance of the old rates for three years longer from their happening to have been once attached to Bádámi, should be treated differently. In the villages of Bádámi proper, however, the condition of which is very different, some additional concession is advisable before levying the revised rates in full and as they are included in the Kaládgi Collectorate they should follow the general system observed therein. The sanctioned rates for the Hungund and Bágalkot Tálukas have been introduced in this season and will be levied in full from 1887-88, a remission of 13 annas in every rupee of the revised assessment being granted in the intervening years. I think the same plan may be followed in these villages. The remission of 13 annas in every rupee of the revised assessment may be given for 1885-86 and 1886-87 whereby the additional burden for those years will be only about 3 per cent. It might appear at first sight a more easy plan to continue the old rates antil 1887-88, but the objection to that is that the old classification would be continued also and the poor soils thereby deprived for three years more of the benefit of the recent amendment of valuation. By adopting the above plan the whole of southern Kaládgi will be brought under one system of treatment, and by the time the full rates are levied there is every reason to hope that the benefits of the railway may have commenced to make themselves felt and the disasters of the famine may be almost forgotten.

I have the honour to be,
Sir,
Your most obedient Servant,
T. H. STEWART;
Survey and Settlement Commissioner.

Through the Commissioner, S. D.

(Survey Commissioner's No. 1037, dated 20th May 1884.)

No. 2156 of 1884.

REVENUE DEPARTMENT.

Poona, 11th June 1884.

Forwarded.

- -2. These proposals relate to the introduction of the revised rates of settlement in 147 villages comprised in the old Bádámi Táluka of the Belgaum Collectorate, and 2 villages subsequently added to the táluka by reason of lapse.
- 3. Twenty of these villages, forming the old Ron Samat and lying to the south of the Malprabha River, now form part of the Dhárwár Collectorate, with Ron as their Táluka Station. The area of these villages is 141 miles with a population of 24,939 souls, or 177 heads per mile. The physical characteristics of this group and the history of its development during the term of the lease just expired are so different from the villages now comprised in the Bádámi Táluka proper, that it would be convenient to treat them separately as far as possible. The Acting Commissioner begs to append a report (No. 1287, dated 3rd April 1884) from the Collector of Dhárwár on the subject.
- 4. The statistics collected by Mr. Fletcher clearly show that the material progress of the Ron villages, during the currency of the present settlement, was very marked. They are all situated in the flat cotton plain of the Dhárwár District, and fully shared the prosperity consequent on the development of its cotton trade. In 1850-51, the first year of the settlement, the area of cultivable waste was about 22,000 acres; within 10 years all this land was taken up, and continues now under cultivation. Remissions have not been known for years, and even the collections of the famine time appear to have been made without difficulty. The tract has been exceptionally fortunate in being connected by cartroads in all directions with market, and trading towns such as Bádámi, Nargund, Navalgund and Gadag, and the new Eastern Deccan Railway passes close by it. The figures of population, agricultural stock and other resources (paragraph 27 of Mr. Fletcher's report) unmistakeably indicate a steady growth in agricultural prosperity. The decrease in the number of non-agricultural cattle and ponies has been satisfactory accounted for by the reduction of grazing lands, every cultivable acre having been taken up for cultivation.
- 5. The Superintendent of Survey and the Survey Commissioner propose to raise the maximum dry-crop rate in this group from Re. 1 to Rs. 1-4-0. It is estimated that this will result in an increase of revenue of 34.6 per cent. Considering the prosperous condition of the people and the increase of prices, as compared with those prevailing at the first settlement, the Acting Commissioner feels no hesitation in pronouncing the increase proposed as very moderate. It must also be borne in mind that nearly half the cultivable area is under cotton and other exportable crops. With the impetus that the new railways in the country would give to the export trade of the district and the development of cotton industries in the district itself, it may safely be assumed that there will be a steady and ever-increasing demand for the exportable products grown in the Ron villages, and the margin of profit to the cultivator will be considerably larger than in the period of the settlement just expired.
- 6. There is one point in connection with this part of the Superintendent's proposals which requires elucidation. In the villages of Ron and Kotbal (Nos. 1 and 10 of Appendix Q) there was no rice land at the time of the first survey. Now there are of rice cultivation 4 acres in Ron and 1 acre in Kotbal. If this conversion of dry-crop into rice cultivation has been effected at the expense of the rayat, it is not under the terms of the guarantee assessable at a higher rate than the surrounding dry-crop land. The average rate for the rice land at Ron is Rs. 2-8-0, which is double the proposed maximum dry-crop rate.
- 7. Now to turn to the villages in Bádámi proper, it is apparent, from the statistics collected, that the district has not prospered so well as the Ron Samat during the currency of the first settlement, and the famine of 1877 (which was most severe in this part of the Presidency) considerably depleted the agricultural population of their accumulated wealth. The new rates became due in 1881-82,

but it was to give time to the rayats to recover themselves from their depressed condition that the introduction of the revised rates has been held in abeyance. The survey officers now think that this revision, which involves an increase of 16.1 per cent., can be brought into force. The Acting Collector of Kaládgi, Mr. Grant, considers the increase moderate, but Mr. McCallum, the Assistant Collector in charge of the taluka, is opposed to any enhancement. Even if all other conditions had remained unchanged, the rise in prices, which at the safest calculation is not below 50 per cent., would alone warrant some increase, but the new railway which passes through the taluka will undoubtedly improve the position of the cultivators of this hitherto out-lying district. The figures regarding population, cattle, and other agricultural resources compare unfavourably with those of Ron Samat, but they nevertheless indicate a very considerable recuperative power on the part of the sufferers in the famine. The large amount of fallow, nearly 42,000 acres, does at first sight create an unfavourable impression of the material condition of the agriculturists, but it is doubtless due to the fact that, as elsewhere, it has been retained for exchange work in connection with the demarcation of forests. This work is reported to be in an advanced state in this taluka, and the Acting Commissioner expects that ere long all waste land not required either for forests or exchange work will be given out to cultivators.

- 8. After carefully weighing all the arguments adduced by Mr. McCallum, the undersigned is of opinion that the small increase proposed by the survey officers is fully warranted, and there is no reason why Government should be withheld any longer from its legitimate share in the increased value of the profits of agriculture; but the strongest argument for the immediate introduction of the revised settlement is to be found in the fact that the present revision does not merely consist of a re-adjustment of the money-value of the Government share but by causing a re-adjustment of the classification of the different descriptions of land, it will reduce the assessment on poorer soils, which were in the early days of the Southern Marátha Country survey, over-valued. Thus it will be seen from Appendix Q that in 13 villages the total assessment will actually be decreased. It cannot be ascertained from the papers what is the total amount of decrease on this account; perhaps at this stage the Survey Department is not in a position to give this information, but it must be considerable, and therefore by the immediate introduction of the rates the owners of poor land will benefit, and there will be no objection to the better description of land paying a slight enhancement, considering that the railway will be opened immediately.
- 9. The villages have been divided into two groups. The first group includes 101 villages of the eastern block with a maximum dry-crop rate of Rs. 1-4-0 against Rs. 1-2-0 and Rs. 1-4-0 of the first settlement. In the second group are comprised 28 villages which are situated at the western end of the subdivision. They are somewhat disadvantageously situated as regards rainfall and accessibility to markets. A lower maximum rate (Rs. 1-2-0) has therefore been adopted in their case. The old special rate for trading places and the exceptional rate adopted for 2 villages subsequently settled have been wisely done away with.
- 10. The rice and garden rates appear moderate, and it is satisfactory to note that the orders of Government regarding the assessment of garden area have been strictly followed. The Superintendent says (paragraph 48) "that the usual addition up to double the dry-crop rate has been placed on land irrigated from wells that receive benefit by percolation from tanks or from patasthal irrigation." The undersigned is not aware of any orders of Government authorising this system of doubling the dry-crop rate. If it has been made applicable in the case of new wells sunk by rayats within the currency of the present settlement, then the propriety of the measure appears doubtful as it would amount to taxing private improvements. As private improvements are not to be taxed under any circumstances, it would be more satisfactory if the conversion of land into rice or garden at the expense of the cultivators were shown separately from the rice and garden area, which is liable to be taxed on account of its water advantages. The average rates for the two descriptions of lands should also be shown separately.
- 11. The result of the revision will be to raise the revenue of occupied land from Rs. 91,715 to Rs. 1,14,100 or 24.5 per cent. increase over the whole area.

The Survey Commissioner proposes for very good reaso. Is that the revised rates in the 20 villages of Ron Samat be introduced in full from 1885-86, but that in the case of Badami villages the temporary remissions sanctioned for Hungund and Bagalkot be allowed for 2 years, and the full rates be levied from 1887-88. The temporary remissions will reduce the increase to only about 3 per cent. In conclusion the undersigned respectfully recommends that these proposals, which are conceived in a liberal spirit, may be sanctioned by Government.

J. G. MOORE,

Acting Commissioner, S. D.

Revenue Survey and Assessment, Kaládgi: Revision settlement of 149 villages of the Bádámi Táluka, Kaládgi.

No. 5749.

REVENUE DEPARTMENT.

Bombay Castle, 16th July 1884.

Memorandum from the Commissioner, S. D., No. 2156, dated 11th June 1884—Forwarding a letter, No. 1037, dated 20th May 1884, from the Survey and Settlement Commissioner, who submits with his remarks a report by the Superintendent, Southern Marátha Country Revenue Survey, containing proposals for the revision of the assessment of 149 villages which were comprised in the old Bádámi Táluka, but 20 of which have subsequently been transferred to the Bon Táluka of the Dhárwár Collectorate, together with the remarks of the Collectors of Kaládgi and Dhárwár and of the Assistant Collector in charge of the Bádámi Táluka.

Resolution.—These papers contain proposals for the revision settlement of 149 villages, 129 of which belong to the Bádámi Táluka of the Kaládgi Collectorate and 20 to the Ron Táluka of Dhárwár. These villages were all included in the old Bádámi Táluka, and the survey settlement was originally introduced into all except two in the year 1850-51. These two were Inám villages which were temporarily settled on lapsing to Government in 1862-63 and 1868-69 respectively. The total area of the 149 villages according to the revision measurements is 385,484 acres.

- 2. The period of 30 years for which the original settlement was guaranteed expired in 1881-82, but it was considered advisable to postpone the proposals for revision until the country should have recovered to some extent from the effects of the famine of 1876-77.
- 3, The villages of Bádámi Táluka are situated to the south of the villages of Bágalkot, the revision settlement of which was sanctioned in Government Resolution No. 290, dated 11th January 1884, and to the south-west of the villages of Hungund, the revision settlement of which was sanctioned in Government Resolution No. 5858, dated 7th August 1883. The condition of Bádámi is similar to that of the adjoining villages of these tálukás, and the same rates are now proposed.
- 4. Bádámi forms the south-western corner of the Kaládgi District. The country is hilly and rugged, one-fourth of the area being rocky waste. The soil is light-coloured and sandy, but not unfertile. The rainfall, which averages about 25 inches annually, is certain and seasonable during the early part of the monsoon and succeeding months and is thus favourable for the early crops which occupy three-fourths of the area under cultivation. The principal cereals grown are jowári and bájri. 8.5 per cent. only of the cultivable area is under cotton. 17.4 per cent. is fallow or under grass.
- 5. The 20 villages of the Ron Táluka adjoin Bádámi on the south-east. They form part of the rich black-soil plain of Dhárwár, and their characteristics are quite different from those of Bádámi. 40 per cent. of the whole area is devoted to cotton and only 6 per cent. is fallow or under grass. The rainfall, of which the annual average is about one inch more than in Bádámi, is heaviest towards the end of the monsoon and is therefore favourable for cotton.
- 6. The statistics regarding the material prosperity of the two taukas show results as diverse as their natural features. In Badami the effects of the famine a 927—20

are still appreciable. The returns for 1882-83 as compared with those for 1851 show a decrease of 6.74 per cent in population, and a decrease of 8.7 and 55.9 per cent. respectively in agricultural cattle and cows and buffaloes. The Superintendent points out that the average density of population, which is reported to be 137 per square mile, is still high for a district like Bádámi where one-fourth of the area is unfit for cultivation. The agricultural cattle are also numerous in proportion to cultivated area, there being, it is stated, one pair for every 16 acres. The Survey Commissioner attributes the decrease of cattle in some degree to the invasion of old grazing grounds by cultivation, but when the large area of fallow land is considered, this view would appear to be open to question. There is no doubt that the famine denuded the district of cattle of all kinds to a very great extent, and the fact that the numbers now reported bear so high a proportion to those before the famine may be considered to be evidence of the satisfactory progress towards recovery which the district has made. If the numbers for 1882-83 were compared with those for the year succeeding the famine, a large increase would certainly be apparent. The same remark applies to population. At the time of the famine the classes subsisting by daily labour, the poorer cultivators, and as mentioned by the Superintendent most of the weavers of coarse cloths, were forced to seek a livelihood elsewhere, and the recovery from the drain thus occasioned, must of necessity be gradual. But in view of the fact that fair progress has already been made, it does not appear that the present statistics afford sufficient reason for delaying any longer to give effect to the moderate proposals now under consideration.

- 7. The statistics for the 20 villages of Ron show that since 1851 population has increased 40 per cent., and agricultural cattle have increased 33 4 per cent. There is a decrease of 31 3 per cent. in milch cattle, which may be attributed to extension of cultivation, and of 15 9 per cent. in horses and ponies, which may be explained by the large number exported for military purposes in 1878. The famine appears to have left no traces in these villages, which have enjoyed an almost unbroken course of prosperity.
- 8. In both tálukás the number of wells has increased, in Bádámi from 352 in 1851 to 451 in 1882-83, and in Ron from 24 to 27, but the fact is unimportant as owing to the nature of the country no considerable extension of irrigation can be looked for.
- The number of carts has also increased, in Bádámi from 229 to 1,040, and in Ron from 171 to 1,100. This is mainly the result of improved communications, which have enabled the people to employ carts instead of packbullocks. Bádámi is traversed by the Hubli and Sholápur road, and the road from Gadag joining this road passes through both talukas, which are also connected by branch roads with the Bágalkot and Hungund road and others. The East Deccan Railway passes through the middle of Bádámi Táluka with stations at Katgeri, Bádámi and Alur, and skirts on the west the strip of country containing the 20 Ron villages with stations at Mallapur and Hombal. probable effects of the railway, which will be opened for goods traffic next month, on the local manufactures is discussed in the Superintendent's exhaustive and interesting report and in the Survey Commissioner's able review. In the town of Guledgudd alone the manufacture of fine cloth mixed with silk is said to be carried on to the rails of P. 2000 and the said to be carried on to the rails of P. 2000 and the said to be carried on to the rails of P. 2000 and the said to be carried on to the rails of P. 2000 and the said to be carried on to the rails of P. 2000 and the said to be carried on to the rails of P. 2000 and the said to be carried on the said to be said to be said to be carried on the said to be sai be carried on to the value of Rs. 3,800 weekly. It is thought that this industry may continue to thrive notwithstanding the competition which will arise on the opening of the railway, but the manufacture of the coarser kinds of cloth will, it is expected, suffer. The decline of these industries owing to the competition of the products of Bombay was foretold by Sir G. Wingate in 1851, and this opinion probably carried weight when the present low rates of assessment were imposed on this district, but hitherto the prophecy has not been realized. Whether it will be fulfilled on the opening of the railway it is not easy to forese, but there appears to have a proposed to have a propo to forese, but there appears to be no reason to doubt that the increased facilities afforded for the disposal of surplus agricultural produce will more than compensate for any narrowing of the local market which may arise from a diminution of the manufacturing population, and that any deterioration in the condition of the latter will be outweighed by improvement in the general condition of the

- 10. The benefits of the railway will be felt first in the Ron villages, as mentioned by the Superintendent, and not so quickly in Bádámi. Mr. McCallum, the First Assistant Collector of Kaládgi, questions whether the Bádámi villages will receive any benefit at all, but he has not advanced any arguments in support of a view so opposed to that generally held.
- 11. Mr. McCallum has, as on previous occasions, offered criticism adverse to the increase of assessment. He has however still much to learn of the elementary principles of survey settlements and he fails to appreciate the force of the facts put before him. The evidence of the registry office records that lessees are willing to pay in advance for the use of a field for a term of years a sum double the aggregate assessment of that term or even more is conclusive that in both the Bádámi and Ron villages there is land which can be sublet at a handsome profit beyond the Government assessment. The statistics give 72 instances of leases in the past 8 years in a taluka in which only one-tenth of the land is sublet. Many of the leases extend beyond the period of the original settlement and must have been made with due regard to the coming revision. Against these facts is Mr. McCallum's opinion that in the vast majority of cases the cultivator just makes enough to pay the Government assessment and cover his own maintenance and Mr. McCallum says that as regards assessed waste expense of cultivation. Bádámi is as it was in 1853-54. He fails to observe that there has been an addition to total area, and that the occupied land in 1882-83 was more by 14,000 acres than it was in 1853-54. The assessed waste is therefore less in proportion. The occupied area doubled itself between 1850-51 and 1864-65 under the original settlement and maintained nearly this ratio up to the famine. Prices have advanced 50 per cent. since 1850-51, while the enhancement on revision is 16 per cent. There is therefore greater inducement to expand cultivation than before, for the revised assessment will absorb less of the produce than the original assessment. And Mr. McCallum fails to observe the most important point of all affecting the poorer lands, viz., that on these the revised assessment is not higher but actually lower than the original assessment. If therefore the first assessments fulfilled their design by leaving to the cultivator in all cases a fair return on cultivation, à fortiori the revised rates will do the same. Cultivation may therefore be expected soon to re-occupy the assessed waste so far as it is not reserved for forests. It is probably well for the interest of the people to convert into forest those lands which are of such poor quality that they make a sufficient return to cultivation only in years of high prices and good harvests. But the assessment on such lands is so small that it has but a very trifling effect on the results of cultivation. Generally it is to be observed that neither in the Ron nor in the Bádámi villages is the revised assessment as high-per acre as that collected before the introduction of the original settlement and prices have since advanced very greatly.
- 12. Under the original settlement the Ron villages were assessed at the low maximum rate of Re. 1 on account of the supposed uncertainty of the rainfall. The bulk of Bádámi was assessed at a maximum rate of Rs. 1-2-0, but in some villages the rate was Rs. 1-4-0 or even as high as Rs. 1-6-0. On the poorer soils the average rate was considerably higher than that now proposed. From the evidence as to distraints which the Superintendent has adduced it does not appear that any difficulty has been experienced in realizing the revenue demands under the existing settlement, and it does not seem to be the case that the comparatively high assessment on the poorer soils was a principal cause of so much land being given up. The large amount of unoccupied land in Badámi is a natural result of the famine, and that it has been so slowly brought back under cultivation is probably due in some measure, as the Survey and Settlement Commissioner points out, to the action of the Forest officers. But His Excellency in Council cannot concur with the Acting Collector (Mr. G. Grant) in the view that the effects of this action should be styled "pernicious." The necessity of reserving large blocks of land for forest in Kaládgi is indisputable, and if the waste land were granted freely for cultivation before the proposals for forest settlement have been matured, the object in view would be defeated and a valuable opportunity would be lost. It is most necessary however that the demarcation of the forest should be completed with all possible speed, so that the remaining waste land may be given out for cultivation as soon as as it is applied for.

- 13. It is now proposed to divide all the villages of which the settlement is under consideration fato two groups. The first group, for which the maximum dry-crop rate of Rs. 1-4-0 is proposed, is to include the 20 Ron villages and the 101 villages forming the bulk of Bádámi. The second group, for which a maximum rate of Rs. 1-2-0 is proposed, is to include the 28 remaining villages of Bádámi, which are situated in the north-west of the táluka and which possess a somewhat inferior climate and are remote from communications. For rice land, the total area of which is only 732 acres, a maximum rate of Rs. 8 is proposed, the average rate being Rs, 3-5-6 per acre. Under the original settlement the average rate is Rs. 2-0-7. For garden land, the total area of which is 518 acres only, an average rate of Rs. 2-12-9 is proposed, the former average being Rs. 2-14-9. The result of the proposed rates is a total increase of assessment of Rs. 22,385 or 24-5 per cent, of the whole. In the Ron villages, considered separately, the increase is 34-6 per cent. In the Bádámi villages of the first group the increase is 20 per cent., and in those of the second group it is 14-9 per cent. In two villages only does the increase exceed 50 per cent. In 13 villages there is a decrease.
- 14. The proposals appear to have been framed with care and moderation, they meet with the approval of the Collectors of Kaládgi and Dhárwár and of the Commissioner, S. D., and they are sanctioned. The orders of Government regarding wells dug during the period of the original settlement have been carefully observed, with the result that the assessment on land irrigated from wells so constructed is 15 annas only per acre. On lands which benefit by percolation from tanks or from patasthal irrigation a double dry-crop rate has been imposed. This is in accordance with the orders of Government in 1874 and is on the principle of charging for the use of water the right to which vests in Government legalized by Section 55 of the Land Revenue Code. The rice land in Ron and Kotbal noticed by the Acting Commissioner in his 6th paragraph is understood to be of the same class. If it had been converted from dry-crop into rice by use of subsoil water or impounded rain water only, it would not be assessed at more than the dry-crop rate.
- 15. The rates now approved should be introduced during next fair season and they should be guaranteed for the full period of 30 years. His Excellency in Council concurs with the Survey and Settlement Commissioner that there is no occasion to postpone the levy of the full rates in the Ron villages, which should follow the system of the Dhárwár District. The Bádámi villages should follow the system of Bágalkot and Hungund, as recommended by the Superintendent and Commissioner of Survey, a remission of 13 annas in every rupee of the revised assessment being granted in the years 1885.86 and 1886-87.

J. MONTEATH,

Under Secretary to Government,

Τo

The Commissioner, S. D.,
The Survey and Settlement Commissioner,
The Collector of Kaládgi,
The Collector of Dhárwár,
The Accountant General,
The P. W. Department of the Secretariat (Irrigation).
The Secretary of State for India,
The Government of India.

By letter.

^{*} Note.—Copies of the papers will be supplied direct to the Superintendent, Southern Maratha Country, Revenue Survey.

Revenue Survey and Assessment, Kaládgi: Revision sett: t of 149 villages of the old Bádámi Táluka.

No. 9282.

REVENCE DEPARTMENT.

Bombay Castle, 22nd November 1884.

Despatch from Her Majesty's Secretary of State for India, No. 32, Revenue, dated 16th October 1884:—

- "I have to acknowledge the receipt of the letter of your Excellency's Government in this Department, No. 55, dated 5th August last, with accompanying correspondence, regarding the revised settlement of the villages of the old Bádámi Táluka of the Kaládgi Collectorate.
- "2. As regards the villages comprised within the Ron Táluka, I am of opinion' that the new rates may, as you suggest, be levied at once, since the state of the district justifies the increase of assessment which you have sanctioned.
- "3. But with reference to the remaining villages in the Bádámi Táluka I desire to invite your Excellency's attention to the remarks contained in my despatches Nos. 9 and 15, dated respectively 28th February and 3rd April 1884, in connection with the settlements of the neighbouring tálukás of Hungund and Bágalkot. In those instances, as in the present case, the hesitation which I feel in regard to the considerable increase of assessment which you propose is lessened by the circumstance that the opening of a new line of railway may be anticipated to be productive of material benefit to the district through which it passes; but I cannot help feeling that the effect of the famine may last for a longer period in Bádámi than you appear to contemplate, and I desire that the remission of 1\frac{3}{4} annas in the rupee, which you have determined to grant in the years 1885-86 and 1986-87, may be continued for such further term as may be necessary, should it prove that my anticipations are well founded.
- "4. I request that after a reasonable period has elapsed you will furnish me with a report as to the result of the new assessment as regards the three talukas which have been mentioned."

RESOLUTION.—To be communicated to the Commissioner, S. D., the Survey and Settlement Commissioner and the Collectors of Dhárwár and Kaládgi for information and guidance with reference to Government Resolution No. 5749, dated 16th July last.

2. With reference to the concluding portion of paragraph 3 of the Secretary of State's despatch. His Excellency in Council desires that the Collector of Kaládgi will submit a full report, after careful enquiries, on the condition of the Bádámi villages as soon after the close of 1885-86 as possible to enable Government to pass orders in due time on the question whether the remission should be continued in them after 1886-87. A report should also be furnished after the expiration of 1886-87 regarding the result of the new assessment in the Hungund, Bágalkot and Bádámi Tálukás.

W. P. SYMONDS, • Acting Under Secretary to Government.

To

The Commissioner, S. D.,

The Survey and Settlement Commissioner,

The Collector of Kaládgi,

The Collector of Dhárwár,

The Director of Agriculture (with copies of Government Resolutions No. 5858, dated 7th August 1883, No. 2726, dated 31st March 1884, No. 290, dated 11th January 1884, No. 4104, dated 21st May 1884 and No. 5749, dated 16th July 1884).

Extract from the Box sy Government Gazette dated 12th February 1885, Part I., page 172.

REVENUE DEPARTMENT.

Bombay Castle, 27th January 1885.

No. 766A.—Revised Survey Settlement having been introduced under the provisions of Bombay Act No. V. of 1879, into the below-mentioned villages belonging to the Bádámi Táluka of the Kaládgi Collectorate, it is hereby notified for general information that in exercise of the powers conferred by Section 102 of Bombay Act No. V. of 1879 His Excellency the Governor in Council has been pleased to declare the assessments imposed under the said settlement fixed for a period of 30 years, commencing with the Revenue year 1885-86, and ending with the Revenue year 1914-15

1 Bádámi.

58 Khánápur.

	over 1012 24			
1	Bádámi.	·	58	Khánápur.
	Kabalgeri.		59	Chiralkop.
3	Nıralgı.		60	Alur.
4	Jeknur.			Niralkeri.
-5	Budihál.		62	Hanamneri.
	Taminhal.			Káknur.
7	Maneri.			Majre Timapur.
	Katarkı.		65	Majre Kallapur.
	Sul.		66	Majre Khánápur.
10	Anantpur.		67	Málgi.
	Adgal.		68	Yergop.
	Chik Muchalgud.		69	Hulgeri.
	Byadar Budihal.		70	Agsarkop.
	Konkankop.		71	Lakaskop.
15	Hulasgeri.		72	Kadpati.
10	Katgeri.			Kelwadi.
17	Kagalgom.		74	Hire Budihal.
10	Hangargi.	1	70	Tegi.
	Kerur.		70	Timságar.
	Hardoli.		70	Lingapur.
	Parwati.	l	70	Togunshi. Murdi.
93	Balgeri.	1		
91	Mutalgeri.			Honapur, Hulikeri.
95	Lakmapur. Mallapur.			Bhadranaikan Jálihál.
26	Siwpur.	`		Patadkal.
27	Nágrál.			Bachingudd.
28	Kendur.	ì	85	Katapur.
	Nandikeshwar.	l	86	Mangalgudd.
30	Nelwigi.		87	Rang Samudra.
81	Sirbadgi.	•	88	Chimalgi.
	Gowanki.	1	89	Nagrál.
33	Nilgund.			Sabalhunshi.
34	Banknari.	1		Layedgundi.
35	Aladkati.	į	92	Katenhali.
36	Timapur.	}	93	Katkinhali.
37	Kardigud.	i i	94	Khánápur.
38	Yekanchi]		Asangi.
39	Maninagar.	1		Alur.
40	Sugiwad.	Ì	97	Padankati.
41	Hawasnur.	ĺ		Helur.
	Kutkankeri.	1	99	Injanwari.
43	Naglapur.	ł	100	Budangad.
	Belur.	1	101	Tolachgod.
40	Hire Naswi.	1		Kardigud.
40	Belwalkop.	1		Yendigeri.
40	Anantgeri. Matikati.	l		Anwal.
	Kadpati.	1		Kadarkop.
	Mustigeri.	ì		Kalbandkeri.
	Ugalwát.			Kadlimati.
	Halgeri.	1	100	Sıparmati. Batkurki,
53	Mamatgeri.	l		Rajnal.
54	Hanamsagar.	1		Kainkati.
55	Tapaskati.	ţ٠		Fakir Budihal
. 56	Kallapur.	1		Nagnur.
57	Kulgeri.		114	Chenapur.
	-	•		Onompari t

115 Jengwad. 116 Sagnur. 117 Hawalkond. 118 Belikhindi. 119 Hanmapur. 120 Umtar. 121 Anigundi. 122 Kalmad. 123 Kokadkati. 124 Oblapur. 125 Narsapur.	128 Lingd. 129 Idagal. 130 Gowankop. 131 Hire Tadashi 132 Birnur. 133 Arlikati. 134 Talakwad. 135 Hotiholi. 136 Benur. 137 Wadwati. 138 Jugalgundi.
125 Narsapur. 126 Mudkavi. 127 Timapur.	138 Jugaigundi. 139 Kalas, 140 Karlkop.
and an arrangement of	,

No. 766A.—Revised Survey settlement having been introduced under the provisions of Bombay Act No. V. of 1879 into the below-mentioned villages belonging to the Ron Táluka of the Dhárwár Collectorate, it is hereby notified for general information that in exercise of the powers conferred by Section 102 of Bombay Act, No. V of 1879, His Excellency the Governor in Council has been pleased to declare the assessments imposed under the said settlement fixed for a period of 18 years commencing with the Revenue year 1885-86, and ending with the Revenue year 1903-04.

By order of His Excellency the Right Honorable the Governor in Council,

J. NUGENT, Secretary to Government.