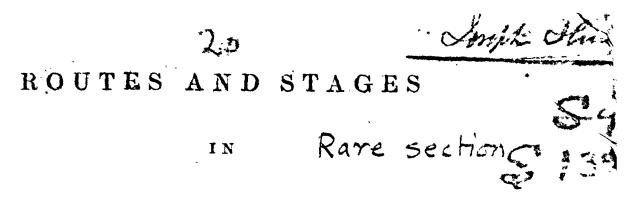


# Rare section



# SCINDE

TO AND FROM

GUZERAT, CUTCH, JEYSULMEER AND JOUDPOOR.

SURVEYED AND COLLECTED BY THE DEPARTMENT OF THE OUAPTER MASTER GENERAL OF THE BOMDAR PRMY.

WITH AN INDEX.

BOMDAD: PRINTED AT THE GOVERNMENT PRESS. D. Nicker Printer.

1846.

U 641.233 A 846 14332 -

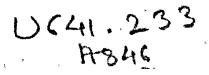
### INDEX



то тнв

#### Distarces. Furlongs Tō. Page. FROM Miles. No Nuggur Parkur viå Kasba..... Ahmedabad.... 132 & Roree viâ Nuggur Parkur ..... § \$ 580 U į 127 Meetee-kote..... Alikote or Cheylar..... Nowa-kote..... Omerkote..... Balliaree, viâ Veerawow in Parkur... Gungasirra..... .... 35 .... ....... "; 84 $7\frac{1}{2}$ Balmeer..... Ē ..... ,, .... Gungasırra..... Islamkote.... Joysulmeer... Joudpoor. Kasba, Omerkote. Siew-kotra. Veerawow viâ Kuddee Bhevla in Waguur \*\* յ 2յ 7 . . . . . . \*\* .... ... 12 ..... ,, ..... Veerawow viâ Kuddee Bheyla in Wagur Hyderabad, viâ Balliaree Deypla and Wanga Bazar Ditto, viâ Balliaree and Raoma-ka Bazar Ditto, viâ Balliaree, Wanga Bazar and Khyrpoor... Sukkur, viâ Balliaree, Aliyar and Nowshaira... Ditto, viâ Balliaree, Aliyar-ka Tanda, Shaikaut and Padra, (mid-dle route) Ditto, viâ Balliaree, Nowacote, Omerkote and the Narrah river, (the eastern route.) Bhooj. 42&63 6į .... ,, .. .... ,, ..... õ \*\* 42 & 42 & " (the eastern route.) Boyatra, on the Loonee river viâ Nuggur Parkur..... Bheyla..... Chuttur.... 5agh ..... Bagh...... Sukkur, viâ Bagh and Shikarpoor... Dadur..... Sukkur, viâ Bagh and Shikarpoor..... Omer-kote, via Gurrah, Chotun and Guddra..... Roree viâ Balmeer and Jeysulmeer.... . . Deesa ..... \*\* Sukkur, via Veerawow and Omerkote,..... Veerawow in Parkur (round the head of the Runn)..... Lehree, viâ Poolajee..... >> 6<u>}</u> Deyrah..... . . 63) Hydrabad..... Ahmedabad, viå Wanga Bazar and Nuggur Parkur..... . . 132 \$ 63 Balmeer, viå Omerkote ..... . . . . . . " Deesa, viâ Wanga Bazar, and Nuggur Parkur..... Ditto viâ Omer-kote..... Ditto viâ Islamcote, Veerawow, and across the Runn..... . 31 7 . . . . . . .... .... " 7 $4\tilde{o}$ ..... 63 128 Rajcote, viå Wanga Bazar, Balliaree, Wandia, and Mallia..... šc 138 Roree and Sukkur, via Deejee Kote ..... ... 6ł Islamkote..... 74 Hyderabad. Nuggur Parkur. Lehree, viâ Chutta and Poolajee. Balmeer. Mittun-kote.... Roree direct. Ditto viâ Khyrpoor. Deyrah. Sehwan. Janeedebra.... Jeysulmeer.... \* \*\* 33 \*\*\*\*\*\*\*\*\*\*\*\* ..... \*\*\*\* ----4 61 7 Sukkur. Hyderabad, viâ Run Pitteeanee. Ditto viâ Garrah and Jerruk. Kotree Gundava..... Kurrachie..... 1 & 26 6 3 9 Hubb river .... ..... Jerruk direct viå Run Pitteanee..... \*\*\*\*\*\*\*\*\* Ditto (report on)..... Larkhana, via the Western bank of the Munchar Lake..... ..... \*\*\*\*\*\*\* Pubb Nountain..... l Sonmeeanee..... ..... Ĩı Larkhana.... Tatiah..... Dadur, Kyra Gurrec, "en-route to Bagh".... Gundava Jhull Ê 110 6 *د* دېدلاره وو د ده دې د ................. Jhull .... \*\*\*\*\*\*\*\*\*\*\*\*\* \*\*\*\* Sehwan direct.... \*\*\*\*\*\*\*\*\*\*\*\*\*\*\* ••••• } .....

#### ROUTES IN SCINDE.



			to the second
1	N	D	E'X.

	J.	INDEX.			
<u></u>	Barrier			Distan	Cf:\$
	, From.	То	Page.	Miles.	urlones.
NON				3-1	Fu
50	Larkhana	Schwan following, the brnding of the Narra and Arrul rivers and round the Munchar Lake	98 110	152 130	
56	Lchtee	Kahun, via the Tratanee pass	152	76	
57		Deyrah, viâ Poolajce	153	61	
58	Luckput	Hyderabad direct	27	124	
59	••••• yy ••••• •••• •	Ditto via Mittree Bunder Ditto via Meerpoor	29	138	
60	***** ,, *****************	Omerkote, viâ Wanga Bazar and Nowakote	35 80	$121 \\ 182$	
61	Meeteckote	Islamcote	83	23	
62	Nowakote	Ahkote or Cheylar	84	86	
63	••••••••••••••••••••••••••••••••••••••	Balliaree, viâ Bittaroo	155	59	
	• • • • • • • • • • • • • • • • • • • •	Ditto direct	ŝ	42	
	•••••	Omerkote	80 127 &	39	{
	Nuggur Parkur	Hyderabad	63 124	{ 195 103	
64	•••••••	Roree and Sukkur, via Deypla, Wanga Bazar and Aliyar-ka Handa		403	} .
85	Omerkote	Balmeer	43	104	
66	••••••••••	Ditto do	162	114	
	· · · · · · · · · · · · · · · · · · ·	Balliaree viâ Nowakote	155&80		ł
67	•••••• ,, ••••• •••• ••••	Decsa direct	88 124	189 200	
- {	•••••••••••••••••••••••••••••••••••••••	Veerawow	124	92	
68	Poolajee.	Kahun	151	66	Ι.
	Rajkote	Hyderabad, viâ Mallia and Wandia, Balliaree, and Wanga Bazar.	158118	\$ 829	
39	**************************************	Sukkur, via Mallia and Wandia, Balliaree, Aliyar-ka-Tanda and	& 63 158	538	
		Nowsharra. Ditto, viâ Aliyar, and Padra, (the middle route) Ditto, viâ Balliaree, Nowakote, Omerkote and the Narra river	158	516	
70	Roree	(the castern route)	158 143	491 148	
71		Ditto, viâ Khyrpoor	134	199	
72	• • • • • • • • • • • • • • • • • • • •	Deesa, viâ Jeysulmeer and Balmeer	188	865	۱.
1	···· , ,, ,,	Hyderabad	45	210	-
73	Soumeanee	Kurrachie	17	50	
74 75	Sehwan	Ditto Larkhana direct	12 97	146 94	
76		Ditto	94	94 98	
77		Sukkur	97	144	
78	Shapoor	Bliag	119	47	
80 81	-		118	62	
~	· · · · · · · · · · · · · · · · · · ·	Sukkur	121	40 28	
	Sukkur	Dadur, viå Shikarpoor and Bagh	117	173	١.
	••••• • • • • • • • • • • • • • • • •	Kotree Gundava	120	130	
82	····· ,, ···· ····· ····	Mandavee in Cutch, viê Syudabad (the middle route)	112	403	
83	••••••• ;, ••••••••••••••••••••••••••••	Sehwan, viâ Larkhang	97	144 25	
84	Tattah.	Kotree near Hyderabad	20	25 55	
	···· ,, ··· ·· ··· ··· ··· ···	Kurrachee	7	62	
60	Tompoon the Lucy of the	Wanga Bazar	78	91	
86 87	Tampee on the Loonee river. Vikkur, (camp near)		81	97	
88	vikkui, (camp near)	Tattah	20 21	47	1.
83	· · · · · · · · · · · · · · · · · · ·				ŀ
		the main river	18	58	
90	Wanga Bazar	Islamcote,	75	57	
91	••••• 99 ••••• •••••	Luckput	79	71	
92		Nuggur/Parkur	127 80	112 60	
<b>9</b> 3		l'attab	76	91	
94	Wow	Nuggur Parkur	41	79	

#### ROUTE FROM KURRACHEE TO HYDERABAD, Surveyed in September 1839. \*

7

•

٠

	Dist	ance.	Sta	iges.				
* * NAMES OF PLACES.		*			Road & Soil.	Water.	Sup- plies.	REMARK 5.
Kurrachee to H. M.?					Mada Daad			
40th Bazaar	1	7			Made Road.			
Assarbac <sup>*</sup>	7	1			Rocky and hard, Tank	3 Wells of good water	None.	A Wand of twelve Huts, Herds of Goats and Buffaloes grazing in the jungle which now commences to thicken, principally composed of Tamarisk, Lyl, Banbul, Bear and Jell.
Degur	1	1	-		Broken in places by water courses		None.	Jungle close.
Radheewarreewye	2						None.	A Wand of 13 Huts-Camels, Goats and Buffaloes grazing around in great num- bers.
Thaddoo River	2	6	175		Heavy sand.	Dry	None	Jungle very thick. A. Wand of fifteen Huts.
Jamke Gote Mulleear River	••	51	15	4		3 Wells of	Very scanty	This village consists of fifteen houses,
Branches of Mulleer River	1	7			Very heavy .			The Road runs up the middle of the dry bed of the river which is very heavy sand, and deep gravel, but the first mile may be passed with greater ease by keeping on the right bank. Three branches of the river are crossed, all of which are dry, and very heavy, with sand and gravel.
Kaunta River	1	- 4	-		Hard sand			Thick jungle with large Baubul trees, ravines on the left. The Chokunda Tombs on the Gharra Road are here seen bearing S. 22 W. about two miles distant, large herds of Camels, Goats, Sheep, and Buffaloes grazing in the jun- gle, flies very tormenting to the horses.
Jellal	<b>*</b> .	2			Hard sand	Two Wells 12 feet deep, good water		A Wand of 3 Huts, jungle thick and grass plentiful, large herds of female Camels with young, the surrounding dis- trict is called Kaunta, and in consequence of being plentifully supplied with water by numerous branches of the Mulleer river intersecting it in all directions, it becomes after the rains good grazing land.
Nulla	2	1	15	4	Hard sand		¦	Emerging from the jungle, the road as- cends a rocky limestone table land, gra-
, j 94					· -	· · · ·		dually surmounts the Sargee range of hills, and then dips down again into an open Meidan. The district now is called
Jokea Jam	2	6			Sandy	Dry Tank 1 Well dry, at 30 feet, Two Bunds for rsin water		Sarjee. Ground broken by small nullas, three Huts surrounded with a few fields of Bar- jeree, and several Marcs with foals graz- ing. Grass plentiful, one of the Bunds in disuse, the other nearly dry, fresh wells being dug.
Guggur	3	3			Hard sand	Wells of good water	None.	A Belooche wand of forty Huts half a mile off the road to the left, low jungle, Cows, Sheep, Goats and Buffaloes graz-
Partorree River	•••	7	12	<b>7</b> .	Hard sand	1 Well on the River Bank,35 feet deep, several		ing. The western bank has a gradual slope of 40 feet about the centre of which there is built a well of Puckar Masonry, 35 feet deep, and most excellent water, water is
			-		4 4	in the dry Bed.		procured in the dry bed by merely scrap- ing away about four feet of gravel.

	Dista			iges.		. •		
NAMES OF PLACES.			•	•	Road & Soil.	Water.	Sup- plies.	REMARKS.
Nulla	1	2			Hard sand'.		\	Straggling loose jungle.
Tive Nullas	1	2			Hard sand Heavy in	• • • • • • • • • • • • •	• • • • • •	For half a mile the road is heav ingcut up by a succession of small
					places.	4		around which the jungle grows thi rank the most conspicuous, of wh the Baubul, Bear, Prickly Pear Bush, Goondee, wild Indigo and (
A Tomb	8	5			Rocky and stoney.	•••••		many cattle grazing in the high gr Jungle gradually thickens, and th very stoney. The Kuttean range now are lost sight of, they derive name in consequence of the Dyers
Malmooree Ghât	3	7						ing to them for the wild Indigo abounds upon their sides. The road now ascends a shingly ri
					,			rocky limestone over which it par two miles and then descends by a w path into the valley. The perpen fall is not much more than forty feel it commences to descend. The valley is 5 Furlongs broad jung greatly cut up by nullas, and is form to a <i>Cul de Sae</i> by the surrounding tains. The road over the Mali mountains is very steep and rock very narrow at the summit, Gun not be conveyed across upon the riages. The nature of the mountains preven cuitous pathway being formed down their sides, the whole of the ranges of hills here, have a slope N. W. with abrupt and perpen
Run Pirteanee	••	5			Ditto	Good Wells.	None	sides to the S. The summits are They are formed of limestone of variously by iron. This Wand is on the banks of the rive chee, now dry. A clump of trees half a mile off the road to the marks the site of some excellent v
Malmooree	5	7	16	4	sand	Wells in the dry bed of the River.		feet deep. The road skirts the dry bed of the Hurchee, close under the Mulmoore occasionally leading up the middle dry bed, which is excessively heav sand and gravel. Malmooree is a Wand of herdsmen clouds that break upon the surro high mountains, convert the dry ch of the river into a roaring mounts rent of some considerable breadth a pidity, but all becomes dry again in hours after rain. The unabsorbing of the hills occasions the whole th to run into the river channels: by the time it arrives there acquires cessively bitter and nauseous taste. The cattle that graze amongst these become very fat, and mutton feet equals any thing of the kind in F
Nolla	••	5				· · · · · · · · · · · · · · · · · · ·	•••••	Sheep are procurable at one rupes Cross a ledge of rocky ground into a dan, running parallel with the Kara tains. At about three miles from M ree, a mile off the road to the righ is called Pultakur Tallow, the inhs have to fetch water two miles off spin wool, and weave coarse cloths are exchanged to travelling Bany Grain &c.
Lisbund Tallow.	8	3			}	Tank.	None.	Wand of Herdsmen, jungle thic tufts of Fossil grass.
GharraRoad to Humlance Karra	2	8			Ditto		None	The Gharra road here runs across. Low Jungle. A Wand of twenty Huts, and about
		,				Tank.,		dred inhabitants. There is a smalle two furlongs further on. The herdsmen dwell here only dur monsoon months, these are prin from Tattah.

1	2	Y
, <b>N</b> -	U	)

<b>6</b> .	Dis	tance.	Sta	ges.		,		
NAMES OF PLACES.	•	•		·	Road & Soil.	Water.	Sup- plies.	REMARES.
Jakurra	6		<b>b</b>	-		in deep pools of the River		A Wand of eight Huts.
Kowrance	1	1.	14	6			None.	A halting spot on the banks of the river Kowranee. Water remains sweet all the year in deep holes in the beds of the ri- ver.
Gogaree Nulla	-4 10	•	14	ı	Hard sand Roads hard	Nearly dry River		A small Wand close to the road. Flat jungley country, much infested by
Baraim	16	1	16	Ĩ	sand Sands	water at 2 feet in the dry Bed.		wolves.
Gum Bhirra Wells Bultalae, Kotree	2 2 1	- 7 2	7		• • • • • • • • • • • • • •	2 Wells		Small village on the Indus. A village on the Indus opposite Hyderabad.
			96	7	,			

With the single exception of the Pass in the Malmooree Hills, the whole of this route is available for all military purposes. The roads are firm and good excepting where they lead up the dry beds of rivers, as in the Malmooree and Hurchee rivers, and in crossing the dry bed of the Baram river, when they become excessively heavy with deep sand and gravel. No supplies are procurable the whole distance, water may be obtained to any quantity by digging in the beds of nullas, and of excellent quality. The nature of the soil remains the same throughout, sand and mica, with a substratum of rocky limestone. Fossil Marine Shells, and a great variety of Coral are imbedded within the high ranges of hills. Thunder storms are very frequent during the monsoon months, amongst these mountains, accompanied by strong whirlwinds: the dry nullas become foaming torrents, which subside as quickly as they were formed.

(Signed) W. H. BRADLEY. Assistant Surgeon.

-	ROUTE TO KOTREE NEAR HY	DEI	RAB	( 4 ) AD. VIA GARRAH AND JERRUK, FEBRUARY 1840.
6		Dis	tance.	· · · · · · · · · · · · · · · · · · ·
Civil Autho-	Stages.	Miles.	Furlongs.	REMARKS.
	Kurrachee to Garrah	40	51	Vide No. 3.—The creek is navigable for boats of 12 Kharans, as far as Gharre, but Stores and Baggage generally go by land as the navigation is tedious and long, supplies and water abundant, the latter from a nulla near the Town, where there are 16 cucha wells, the country in the vicinity of the Town, a succession of low sand hills, covered with Milk-bush without any appearance of cultivation.
	Cucherie	6	6	A few mud huts, road good, excepting where the Hurchee river is crossed, it is dry but deep in sand.
	Hallejee	5	2	A few rude huts, this is a moveable village and advances or retires as the water of the Dund alters in which there is at this time an ex- tent of water of several miles to the Southward, water good, grass
	Syah	16	••	and wood abundant, the cattle very fine. This is merely a halting place, a spring of fresh water near a rocky ridge, and a nulla of fresh water 200 yards long and 70 broad, water deep and plentiful, grass must be brought from Hallajee un- less the traveller has grass cutters with him; six miles from Halla- jee the direct route from Kurrachee to Jerruk, via, Run Pitteanee, is met with, a fine broad well defined line of route, the road the whole way from Hallajee excellent, the country from Run Pitteanee
	Khodia Ja Ghote	8	61	to this a level plain and distance 24 Miles. A village of 100 houses, the Mahomedans are of the same tribe as the name of the village, a system that prevails in this part of Scinde; the Kowranee river is crossed at 2½ miles, and Jinepeer on left a Musjid (and Teerut for Hindoos once a year) at 5½ miles where there is a spring of fresh water, at 7 miles the Rodh river is crossed, the road is not quite so good as in the last march, but practicable for wheel carriages, the sandy bed of the former river, and a deep stony nulla just before reaching it, are the only obstacles that would
	Shaik Ameen Peer	1	4	cause any delay, unless improved, and the Rodh river in heavy rain would occasion a detour to the left round Junpoor. A Tomb on a hill, on the opposite side of which is the Soneri-ke-Dund which runs down to Heylaya and the Kenjur from the same river near Heylaya, the strip of land between the two lakes being 2 coss broad, the Soneri is said to be 24 miles, and the Kenjur 18 in circumference at the highest point to which the water rises, below Shaik Ameen Peer there is an ancient Caravansary, a square of 50 yards of stone, it is a good place to put up at, with water close by, and capable of containing 200 men; the rivers like the villages, take
	Sonerie-ke-dund			their names from the people living on their banks. From Khoodil over a stony plain for two miles, then a rocky difficult nullah and stony ridge, descended from into Sonerie-ke-dund, skirt- ing the North end of it, passing a remarkable hill in it, called Jam Tamatchee ke marry, the Dund has a beautiful appearance, vegeta- tion near it is scanty, except short grass, after leaving the dund, a difficult stony nulla is crossed, which drains a piece of low land 3 miles N. E. of the Dund, and across which the road runs, owing to heavy rain a detour was made by a footpath, winding round on the South East of the low land.
	EncampedJurruk	57	4 3}	The whole distance to Jerruk over and undulating stony country, the road a mere footpath, but practicable for carts.
:	Total miles Jerruk to Kotree near Hyderabad is : Route from Ku	23	•	Vide No. 18. to Jerruk direct, viâ Run Pitteanee.
ę		Dist	ance.	
Civil Autho- rities.	Stages.	Miles.	Furlongs.	REMARK8.
•	Kurrachee to Run Pitteanee Kaffir-ke-Dund or Joga Syn	83 10 14	3 	Vide No. 1. No Village, water from Dund.
	Syah. Jim Peer Khoodia. Jurruk	6 2 14	6 <u>1</u> 31	Vide route via Gohrä.
*	Gairah route will be preferred, on whic Jerruk is situated on the right bank of the river on a rocky ridge, the lands t there is good encamping ground W. of near it and it is conceived to be far ber	and agga b wa of th o the the ter s	two ge an iter a e Ind N. a Tow idapt	nullas between Kaffir-ke-dund and Syah, and when the convenience

#### (5)

## REPORT ON THE ROUTES LEADING FROM KURRACHEE TO JURRUCK.

#### Camp Jurruck, February 14th, 1840.

1 There are three roads to Jurruck from Kurrachee.

1. Vid Ghurra, Tatta and Soonda.

2. ,, Ghurra, Hallejee and Khooda.

3. , Run Pitteanee, Jim and Koodie, the first of these routes was followed by the Army advancing towards Larkanna, the second I have followed and surveyed.

The third has been surveyed by the guides, the distances are noted in the margin; arrived at Garrah this evening at 4 o'clock, having been exactly 24 hours in coming from Kurrachee harbour, by the creek leading from Gisry to Gharrah.

A survey of this creek has been made by Lieuts. Barker and Grieve, Indian Navy, from whose work it is laid down in the Map. It is navigable for boats of 13 kharars, as far as Ghar-rah, and for those of 15 Kharars up to Bainboora.

Gharrah contains a population of 1,500 souls, supplies are abundant, and water also, the latter from a nulla near the town, where there are 16 cutcha wells, formerly water from the • Dund near Hallejee came as far as this, but a + bund has been constructed which prevents it flowing beyond that place.

There are no boats belonging to Gharrah, save a small one, the property of a Syyud.

The country in the vicinity of the town is a succession of low sand hills, covered with bushes, the Milk bush (Sen) being abundant ;-- I saw no appearance of the country having been under cultivation.

The creek is navigable for small boats as far as two miles beyond the town, a mile and a half distant east is the Kulleerie canal, with which the creek might be connected; the course of the Kulleerie will be seen in the map. The villages on the Kulleerie canal have of late years be-come very prosperous, water being in abundance there in the same degree as it has decreased in the Buggam on whose banks rice was extensively cultivated.

The inhabitants of Gharrah are Johannas and Jokias, the former Hindoos, the latter Maho-medan converts, their ancestors having been of the Sunra Tribe of Rajpoots, they are said to amount now to 8,000 fighting men, and are ruled by their Chief, who is styled the "Jam." On the death of Meer Morad Ali Khan, they took service with Meer Nuzzur Khan, and have steadfastly attached themselves to him, although many offers of increase of pay and favor, have been made to them by the other Ameers, if they would desert his cause.

The Soomries are also of the same descent as the Jokias, but have fallen in the estimation of the former, from having given in marriage their women to the Belooches; this was done at the instigation of Meer Kurrum Alli, who hoped by effecting such alliances, to bring the clans (if I may so call them) firmly together. The Jokias however could not hear of it.

Ahmed Khan Soomrie of Humlanee gave a sister and a daughter (I am told) to Meer Kur-rum Alli, and Meer Noor Mahomed in marriage.

The climate of Gharrah seems nearly similar to that of Karrachee, but not quite so good.

Fever is slightly prevalent after the inundations, August, September, October and November. This year they suffered more than usual, 12 people died of the fever, and most of the inhabitants had it. It is admitted by all, that the last year was one of the most unhealthy they ever ex-perienced, probably the sickness was in a great measure increased by the want of rain, (three years having passed without any falling) and the consequent privations to which the people had been exposed. Our arrival in the country was hailed as a blessing and many people have told me, that had our forces not entered Scinde, they must have starved. I am happy to say, that our wealth has greatly assisted the poor in Scinde, they now have food and raiment for their work, whilst before they were starving, and could proceer no employment. work, whilst before they were starving, and could procure no employment.

This disease was prevalent during last March, and carried off 70 people in the town, it had not been known for six years,

Halted at Gharra in consequence of my camels not having arrived, took Meridian Altidude of Sun's lower limb by Sextant (pocket) in the water of the creek, 50°-39-0. I have no Ephemeris by me to calculate the latitude, nor do I think this observation is to be depended on as correct, having no false Horizon,

Marched 6 miles 6 furlongs to Cutcherie, road good the whole way excepting after crossing the Hurches river, where the sand is deep, river dry, falls into Gharra creek; passed Chola Peer Putta on the left, and a Mahomedan burial ground on the right.

Cucherie or Cutcherie is so called from a small mud Fort in which the Jams used to hold their Courts of Justice and enquiry. The village is merely a few reed huts and contains a population of about (100) Souls.

A sketch of the Fort is annexed, it might prove useful as an outpost for a few men.

The appearance of the country at two miles from Garra improves, it becomes undulating and is covered with bushes, Kurreel, Tamarisk, Baoble and Peloo; The rain seems to have been abun-dant here, and the country looks green and thriving as far as the jungle is concerned, for there is no cultivation.

Observed Altitude S. L. L. with a mirror levelled as well as I could do it 2)100° 36 0.

50 18 0,

At 4 p. m. left this village and moved on 5 miles 2 Furlongs to Hallijee, the road over low stony hills covered with (Noorung) Milk bush; the village an assemblage of reed huts, popula-tion 50 Souls.

This is a moveable village, and advances or retires as the waters of the Dund alter: there was an extent of water of several miles to the South, and a range of low hills. North a few hundred yards distant, beyond them the water never proceed: the water excellent, grass and wood abundant, the cattle the finest I have seen in Scinde.

Marched at 5 A. w. arrived at Syah or Nyah at 10 A. w. distant 16 miles, road excellent, a carriage might be driven the whole way.

Six miles after leaving Hallijee we fell into the direct route from Karrachee to Jurruck, a fine broad well defined line of route, no towns or villages were seen, the inhabitants being, as described in my report on the country hetween Schwan, Tatta and Karrachee, (forwarded to Colonel Pottinger on the 25th December,) a wandering race, frequenting those places where water and forms is most plantiful. water and forage is most plentiful,

96 Miles. 89 Miles 2 furlongs 84 Miles 1 Furlong

February 5th.

Population. Water. • a Tank. t an embankment Boats

Face of the country. đ.,

Creek and Kulleene canal

Villages on the Kulleerie and Buggam.

> Inhabitants Johannas Jokias.

Soomries.

Climate. Fever.

Cholers.

February 6th and 7th.

February 8th. Cutcherie.

Face of the country.

Hallijee

February 9th,

Syah

Khoodie or Khoodia Ja Gole. February 10th.

Road

Roodh

Shuk Ameri Peer

Ancient building

Tebruary 10th.

Source-ke-Dund

February 11th

Is merely a halting place, a spring of fresh water exists near a rocky ridge and nulla, on the banks of which is a small burial ground, one tomb was more conspicuous than the rest, and was decorated with rude iron bells, such as are placed round the necks of cattle. The nulla was 200 yards long and 70 broad, water deep and plentiful, grass must be brought from Halligee, unless the traveller has grass cutters with him.

Country beween this and Run Pitteance a level plain covered with bushes, distance 24 miles, see Map.

This is a permanent village of about 100 mud huts, and a population of 350 Souls, the greater part of the inhabitants are Hindoos; the Mahomedans are of the same tribe as the name of the village. A system which seems to prevail in this part of Scinde. Distance 8 miles 64 furlongs.

The road to-day was not quite so good as that passed over yesterday, but is perfectly prac-ticable for wheeled carriages; the Kowranie River and Roodh are curved, the sandy bed of the former, and a deep stony nulla just before reaching it are obstacles which would delay carts, unless the road was improved there.

Jun peer, a Musjud, (and Turut for Hindoos once a year); where there is a spring of fresh water, is passed on the left, it is on the right bank of the Roodh river, which runs into the Kinjur-ke-Dund, this is the lake laid down in my Map of Scinde near Heylaya or Heylana, and the exis-tence of which was questioned, my information respecting it was correct, but it's position in my Map is not so. This Dund and the Sonerie formerly were in one, see the tradition respecting them in my memoir on Scinde 1832.

The road across the bed of this river is sometimes, during very heavy rain or unusual inunda-tions, covered with water, when a detour must be made to the left round Jun peer.

The tomb of this saint is a mile and a half beyond the village, on a hill on the opposite side (E,) of which is the Soneric ke Dund, the strip of land between the two latter, being 2 Coss broad, and runs down to Heylaya.

The Soonerie Dund comes from the Indus near Soonta.

The Kinjur from the same river near Heylaya.

Both are broad canals at the junction, the water being conveyed by them to the low ground inland which forms the Dunds.

Kinjur is 18 miles and Sonerie 24 miles in circumference, taken at the highest point to which the water rises.

Below Shaik Ameen's Tomb there is an ancient Caravansary, being a square of 50 yards, each side of stone and Chunam, three sides are formed into rooms, the front part supported on yillars of side of stone and Chunam, three sides are formed into rooms, the front part supported on pallars of stone, to the South is the entrance and on that face is a wall merely, the height of the inside walls is 15 feet, and breadth of building about the same, there is no inscription or any mark by which to trace the period of its construction. The Faqueers who resides at the tomb say it has been built "many many years" in other words they know not when, the history of Shaik Ameen is also involved in like obscurity, both buildings appear of the same date, it is a good place to put up at, being extensive and secure, with water close by, the place is capable of containing 200 men, it is on the edge of the Dund. on the edge of the Dund.

Meridian Altitude (at a part of water near Tent) Sun's L. L. 2)100 8 0

#### 50 4 O

The rivers like the villages take the names of the people living on their banks, the same river will have half a dozen names, see Map, where these rivers have been crossed at other points.

At 4 P. M. Left Khoodie, and took the road to the left of the Mosque, the Guides having pro-ceeded by that to the right. Crossed over a stony plain for 2 miles, then a rocky difficult nulla and stony ridge, where the soil is of a deep red color, decended from this into the bed of Sonerie Dund, skirting the North end of it and passing a hill in it called the "Palace of Jam Tamatché Jam Tamatchee ke Marrey," this said Jam " was a Tumma Rajpoot and ruler of the Kingdom, which in his days extended to Joodpoor and Baroda! and from the sea to Bukkur!" See a re-mark in Sir Alexander Burnes's travels into Bokara, regarding the Kings of Allore, Chuch-bin-Dut, with which this report heard from a common guide argrees.

The former page contains an account of this Dund, it has a beautiful appearance, the water being clear and deep (20 feet it is said) and the bed being gravelly and hard, but few reeds or bushes are seen in it.—The exhalations from such an extent of water, could not I think be un-healthy, since it never entirely dries up, vegetation near it is scanty excepting short grass. After leaving the Dund, a very difficult stony nulla was crossed which drains a piece of low land 3 miles N. E. of the Dund, and across which the road runs, owing to the late heavy rains, we were obliged to make a detour and followed a foot path winding round the ground above men-tioned on the S. E. side of which I encamped for the night, distance 7 miles.

This morning moved on at 6 A. M. reached Jurruck at 1 past 8 o'clock, the whole distance over an undulating stony country, the road a mere foot path, but practicable for carts.

The distance 7 miles 31 Furlongs, making the whole distance from Kurrachee eighty-nine miles two furlongs, 89-2-0. The route by Run Pittianee is as follows: M. F. F.

y Run Pittianee is as follows:	М,	F.	F.	,	
Jamka Gote	13	5	0	A few huts of reeds river Mullore.	
Guggur	- 11	6	0	Ditto Watteiee River.	
Run Pittianee	11	4	0	Ditto Hurchee river.	
Kaffer ke Dund	10	0	0	No village, water from Dund.	
Nija or Syah	14	0		As per my route.	
Jim Peer.	6	6 <del>]</del>	0	Ditto ditto ditto.	
Khoodia	2	Ő	0	Ditto ditto ditto.	
Jurruck	- 14	81	0	Ditto dit to, ditto.	
	-			•	
Eighty-four miles one Furlong	. 8	4 1	L ()	0 * *	
-			-	a 5	

In addition to the impediments on the road vid Gharra, there are on this at Run Pittianee a diffi-cult Ghaut or Suk, and two nullas between Kaffer ke Dund and Sys.

When the convenience of the Gharra creek for transporting baggage and the slight difference between the routes in point of distance is considered, I think the opinions will be in favor of the Gharra route, ou which water and grass is decidedly more abundant than on the road by Run-Distingues Pittiance.

> (Signed) EDWARD P. DELHOSTE, Capt. Assistant Quarter Master General N. D.

#### (7)

#### JURRUCK.

Is situated on the right bank of the Indus, 18 Coss from Tatta, 12 Coss from Hydrabad. The town contains a population of 4000 people, is well raised above the river on a rocky ridge, the lands to the N. and S. are I am told never inundated, and the place seems particularly healthy. The people do not look sickly, nor do they say fever is common, although last year they suffered slightly. There is good encamping ground West of the town, and the place is remarkably clean, there are no swamps or marshes near it, and I conceive it far better adapted as a post than either Tatta or Schwan.

Tatta has a swamp East (Manjur) the Delta to the South and West, and the waters of the Kunjur and Sonerie North.

Sehwan has the inundated lands of Larkhanna to the North, Muncher to the S. W., and Marrooee N. W.

I annex a sketch of the Town shewing the encamping ground.

(Signed) EDWARD P. DELHOSTE. Capt. • Assistant Quarter Master General.

February 13th, 1840.

#### Camp Gharra February, 7th 1840.

Sin, I have the honor to acknowledge the receipt of your letter of yesterday's date with enclosure from Captain Outra.n, Political Agent Lower Scinde, calling on me for a survey of the direct route from Karrachee to Jurruck, as well as one from Gharra to that place. In reply I have the honor to inform you, that the route direct from Karrachee to Jurruck is seldom followed, it being quite a desert, and the trouble of digging for water very great. We have a Survey of this road to Run Pittianee on the Hurchee River 20 Coss from Jurruck, and I shall send the Guides from thence to Run Pittianee on my arrival, and complete that survey, the usual road followed by the natives of the country is to this place, and then direct to Jurruck, which route I commence the survey of tomorrow.

Anticipating that these Surveys would be called for, I prepared and nearly completed a Map of the country between Karrachee, Sehwan and Tatta, which I intended should accompany the report of that part of the country, which I submitted for your perusal and a copy of which has been sent to the Resident, as well as one to Bombay. To enable me to meet Captain Outram's wishes, I must beg of you to have that Map sent me as early as possible, together with drawing paper; and if possible, the draftsman Mr. Fernandez, when I shall be prepared to finish the documents required by Captain Outran, and will lose no time in completing them.

I shall also feel very much obliged by your dispatching by this opportunity, a Schmalcalder's Theodolite with stand and false Horizon, both of which are in the office.

I have the honor to be &c.

(Sighed) EDWARD P. DELHOSTE, Capt. Assistant Quarter Master General. N. D. A.

To, Colonel FARQUHARSON, Commanding. Karrachee.

> ROUTE FROM KURRACHEĖ TO TATTA. Camp Kurrachee, 22nd March 1842.

	Dista	nçes,	
NAMES OF PLACES.	Miles.	Furlongs.	REMARKS.
From Kurrrachee to Soorapance	••		11 miles 11 furlongs, about 20 houses and a well
Jemadar-ke-Lande	14	1	Halting place, a ruined Tomb, water brackish.
Peepree River			10 Miles.
Wutteejee	17		Halting place, Musjid and well, water brackish.
Gharra	9	43	Halting place, about 80 houses, the water in the well near the town is scarce and brackish, better procurable at a little distance.
Goojah	'n	65	Halting place, a small fishing village, excellent water, and a tope of trees.
Tatta	-10		Halting place, town, bunder 5 miles further.
Total miles :.	. 62	4	

(Signed) R. H. MACKINTOSH, Lieut. Deputy Assistant Qr. Mr. General.

# (8) ROUTE FROM KURRACHEE TO HAJA VAMOTE, VIA SHABILLAWL, SURVEYED BY ESSOO RAMA 2D GUIDE.

		Dista	nces.		ļ	
NAMES OF PLACES.	Bearings.	Miles.	Furlongs.	Supplies.	Water.	REMARKS.
From the Town to Mug- geh Peer	N. 10 E.	9	1	None.	Hot springs.	This is the Mugger tank described by Lieut. Careles there are pools of warm water, a few Date and C coanut trees, and some mud huts in which a fe
Chukkora nulla	N.	11	3	Ditto	in Pools.	Fucqueers reside. This is a halting place, water brakish, no village.
Hubb River		5	6 <del>]</del> 8 <del>1</del>	Ditto	Plenty. Scarce.	A fine stream of excellent water, 18 inches deep at t place crossed, in many parts there are pools of a dep of 20 & 40 feet, abounding with fish and crocodid alligators rather, no villages; the inhabitants of th part of Scinde wander about with their numero herds of cattle as the country affords pasturage. The Hubb river is said to rise in the mountain range callo Pubb near Zeedee, —It enters the sea miles off Kurr chee, second guide Oree Sing has surveyed the rou from hence to that point. Here the good foot path ends.
Baboora river		13	4	Ditto	Scarce.	Water salt, road rocky and bad.
Vebråb river		3	3	None.		Road between hills very bad.
In bed of river		2	4	Ditto	Ditto.	
Vehra Ja Gote		2	-			40 huts, water from pools in the bed of the river, plen
Venia va Golettittitti				•	11001104044	of sheep, goats, and buffaloes, supplies for 50 or ( men, inhabitants Loomries and Guddral.
Cross Vehral R		2	ā <u>i</u>			
Junction of Vehral and } Amrie rivers	•••••	8	4 <u>1</u>	None.	Scarce.	From holes in bed of river, road very bad, hardly pa able by camels.
Amrie river ends	N. 5 E.	8				
Shaw Billawul		8	3			It will be seen by the protracted route, that the por- tion of this place is irregular, being a narrow value (in which 1500 men might encamp) producing fra- trees of various kinds, Mangue, Orange, Tamarim Vines and flowers—a fine spring flows out of the rou and fertilizes the valley, the only inhabitant of which is an ancient Faqueer (80 years old) who has reside here upwards of 40 years; There is a pukka Musjee and a tomb of Awlia Shaw Billawl—It is said the pr sent resident never eats food but lives on some he venly substance supplied to him by the genie— extraordinary assertion but credited by the peop in the vicinity. The spot is sacred, and those who co afford to be buried there esteem themselves fortunat The bed of river is full of very very large Babo
On right bank Shah river.	• • • • • • • • • • •	4				frees and stones.
Cross river	* * * * * * * * * *	2	••	None.	Scarce,	
Ruins of a village	N. Ę.	8	2	Ditto	None.	
Junction of Shah and } Samot River	• • • • • • • • • •	1	<b>,</b> ,	Ditto	Pools.	
Cross the Samot river,		1	1	Dițto	Ditto.	Very bad road, full of large stones.
Deserted village lately occupied by Sahib Khan	N, 10 Ę.	••	7	Ditto	· Plenty.	Hilly and stony country,
A spring of fresh water } in a nulla	* * * * * * * * * *	6	2	Ditto	Ditto	
Foot of small pass (luk)&	w,	••		<b> </b> * * * * • • • • •	•••••	The small pass is as if it were paved with immense f
AscentDitto	••••••	•••	Ę.	ļ	Ì	stones.
DescentDittq			·5	• • • • • • • •	••••••	The large one nearly perpendicular the camel coust scarcely go up it, and even then would not have su ceeded unless assisted by the ropes; bed full of Tam risk and stones.
Commence ascent of the 7 large pass		,	5			tine and searche
Descent	; • • • • • • • • • • •	۱	41	·		

(9)

		Dista	nces.			
NAMES OF PLACES.	Bearings.	Miles.	Furlongs.	Supplies.	Water.	REMARKS.
Vindher river		2 	1 1	<sup>•</sup> None. Ditto	Good by digging. River.	Deserted except in the rains.
Kunaraj river cross		14	1	Ditto	Plenty.	Running stream 3 feet deep.
Cross again		3	2	Ditto	Ditto.	
Deep nulla and spring			1	Ditto	Ditto.	
AnotherDitto		3	7	Ditto	Ditto.	
Hoja Jamote-ka-Gote	N. 25 W.	2	2	4 Shops.	Ditto.	40 Huts 160 inhabitants, can bring into the field 100 match locks. This is similar to other villages of the description given, mat buts and merely temporary, i is probably by this time abandoned, as the people say they merely come there in the rains and hot weather when the heat on the Hubb river is insupportable.
						Hoja is the name of the Chief, Jamote is the name of the Tribe, they are Moosulmen; account from fiche book.
						(Signed) E. P. DELHOSTE, Captain. Assist Qr. Mr. General
						Kurrachee, 30th November 1839

Remarks on the Route by Captain DELHOSTE, Assistant Quarter Master General.

The object of this survey was to ascertain from whence the Antimony and Lead, (said to be found in the Pubb range) was procured. It has been satisfactorily proved that the metals in question are found in the Kanaraj river and vicinity after the rans. Specimens of both have been sent to Bombay to Dr Heddle. The Pooralley and Wudd rivers are also said to produce lead, antimony and copper, gold and silver in small quantities are sometimes found, respecting the copper I have reason to credit the assertion, a Bannian of Kurrachee discovered and brought to Kurrachee a quantity which he sold, and was caught and punished severely (by one of the chiefs on the Shah river, this was 20 years ago, and the man's son is still living at Kurrachee) and only allowed to escape with life on condition of never revealing or again visiting the spot. I had this intelligence from Lookeramdass Noamul's brother.

The guide heard it mentioned at the village that 2000 years ago during the reign of the Kaffars, mines of gold and silver existed in the vicinity of the village, and a mound with large stones was pointed out to him as the site of a kaffer Town.

(Signed) E. P. DELHOSTE, Captain. Assistant Quarter Master Generul.

#### ROUTE FROM KURRACHEE TO THE HUBB-RIVER, VIA CAMP AND MUGGEA PEER.

.

	Miles.	F
		• • •
Kurrachee to Brigadier's Flag	2	6
Flag to Leeáree River	ĩ	5
Pass in Hills.	3	3
Cross Wargee River		11
Cross over low Range.	2	41
Murggur Peer, or Muggur tank	1	
Hubb River	6	7
	18	. 3
Route from Hubb-River to		rach
Hubb River to Pass in hills		rache
Hubb River to Pass in hills		racha 43 2
Hubb River to Pass in hills Cross Wargee River Pass in hills		rache 4 <sup>1</sup> / <sub>2</sub> 2 7 <sup>1</sup> / <sub>2</sub>
Hubb River to Pass in hills Cross Wargee River Pass in hills		racha 43 2
Hubb River to Pass in hills Cross Wargee River Pass in hills Dhurrumsalla Cross N. breach of Leearee		43 2 72 2 4
Route from Hubb-River to         Hubb River to Pass in hills.         Cross Wargee River.         Pass in hills         Dhurrumsalla.         Cross N. breach of Leearee.         Cross S. breach of Leearee river.         Enter town of Kurrachee.		rache 4 <sup>1</sup> / <sub>2</sub> 2 7 <sup>1</sup> / <sub>2</sub>
Hubb River to Pass in hills.         Cross Wargee River.         Pass in hills         Dhurrumsalla.         Cross N. breach of Leearee.         Cross S. breach of Leearee river.		1 <sup>1</sup> / <sub>2</sub> 2 7 <sup>1</sup> / <sub>2</sub> 2 4 2

May 31st 1839.

(Signed) GEORGE BOYD, Chot, A. A. Qr. Mr. Gent

# ( 10 )

# KURRACHEE TO PUBB MOUNTAIN.

	Dist	ance.			· · · ·
NAMES OF PLACES.	Miles.	Furlongs.	Supplies	Water.	REMARES.
Kurrachee From near Wissundass Garden	••••	••••	· · · · ·	• • • • • • • • • •	Route from Kurrachee to the Hubb and along its banks.
Cross River Liaree		1	• • • • • • • • •		Plain with very light Jungle Tamarick.
To another branch of the same river		7			
Cross the same	••••	1			
A Tank called Gora Kumlee	1	5	None.	Water in it months 4	
Nulla Sevoland	2	3	None.		
To a Kind or Ravine	4	41			
Descent of same	••••	4	• • • • • • • •	••••	Direction to this N. W.
Hubb River	3	1	••••	••••	This river was 1 furlong broad and 8 inches deep, a fine stream of running fresh water which lasts until the end of Janu- ary, after which water is found in pits and pools in the river, no village near this; the country is inhabited by a wandering race of people who are Mahomedans and tend sheep and cattle, one shepherd's hut was seen at a distance of about one mile.
On the left Bank of [Jubb to] Sea as per plan	10	1	••••		No villages, one or two shepherds seen.
Turned back to Tekree and thence proceeded to Tank H'lla Bunna		4	• • • • • • • • •		A Tank with water in it in the rains, but does not last al the year.
Cross Hills (a Kind)	4				
Cross a Nulla	ı	1			
Well of fresh Water cross a Nulla to it called Godunda.	3	2	•••••	•••••	Round pukka well.
Another Nulla		5 <del>]</del>			
Shewoland Nulla	1	7			
Branch of the Liaree	4	2			
Liaree River					
Kurrachee	1	5]	••		
J		l	)		J ·

•

(Signed) E. P. DELHOSTE, Captain. Assistant Qr. Mr. General. S. R. F.

#### (11)

#### ROÚTE FROM KURRACHEE TO SEHWAN DIRECT,

Furnished by Lieutenant Colonel Ottey, 5th Regiment Native Infantry for or during the months of September, October, November and December.

RECEIVED IN MAY 1840.

Quarter Master General's Office, Bombay, May 1840.

		• Dist	ances.	
{	NAMES OF STAGES.	Miles.	Furlongs.	REMARES.
	KURRACHEB.			
Dumba		17	••	From Kurrachee the road is good about 2 miles East, about 44 fu ther on the right is the Mulleeree river, water rather brackish b good is to be had, by digging in the bed of the river; the last 8 mil is tolerably good, Goats were grazing but the people have no est blished residence. Water found in the river; about a mile furth is a fine plain for a camp.
Peepree	river	3	••	Water procured by digging in the bed, no cultivation, but the Ba tree, Hippa and other trees and brushwood abound, wild Almon flowers in bed of the river, cattle to be had in excellent conditio but their owners are not to be found, nor will they dispose of ther
Goorbar	1 river	7	4	The confluence of the Goorban and Kuddajee rivers.
-	æ	6		After quitting the bed of the river about a mile the road begins wind through hills and is stony and rocky, but might with ease made passable for guns; road winds among hills but seems toler bly good all the way to Kuttagee. Water procured by digging the gravel in the bed of the river which is here dry from Nover ber till the next wet season, encamping good $\frac{1}{2}$ mile from the river
Thruck.		17	••	The road runs along the side of the river for about 3 miles occasional stony and rocky, direct road tolerably good till within 3 or 4 mil of Thruck or Throuk, when the guides take you off the road by sacred place where there is a tomb of a Saint, near this water found in the river; on the direct road to Dumaez water must dug for. Sheep and Goats to be had here, and a Bunia came fro Tatta 40 miles.
from the covered goons to	ere is another well about 25 yards he other, it was hid and only dis- l by accident when the 4th Dra- were there, having been covered th brushwood &c.			Cross the river and the road is good all the way to Dumaez over plain, plenty of game and some Deer, at this place supplies are be had, there is only one well of water and therefore should carefully drawn at regular intervals; day and night with troops sentry should be planted; about 2 miles East of Dumaez is the v lage of Dasu of 20 huts and a well of good water, 3 or 4 miles to t West is Bulla Khan-ka-gote.
	•••••••••••••••••••••••••••••••••••••••	10		Fine open country all the way, some cultivation and Kurby to be has about 4 miles off is the village of Humlanee containing supplie Hyderabad called 3 marches from this place, water in bed of riv in wells and holes.
Doobah	river	9	••	Fine open road all the way, a range of hills on each side forming valley. River Doobah has plenty of water, and if bunds we thrown up cultivation might be carried on, cattle grazing abo Goats & Sheep to be had, inhabitants reside near the hills on ea side, and are not very willing to sell. Graves on the road side, tom of travelling Kafillas, water to be had by digging.
Kudjoo	f	9		Continuation of valley, road tolerably good till within 3 miles of Ku joor, ground for encamping tolerable on North side of the riv plenty of good water and grass to be had near the bushes down t river.
Pokun 1	iver	. 10		After crossing river the road is stony and bad for about 2 or 3 mil winding along the valley and hills, not so much jungle till no Pokun where the wild Cypress is very thick, water plentiful.
Mulleer	ее гічет	12	4	Road continuing very stony but might easily be improved, hills each side very lofty, much jungle near them, now and then row very good. Mulleeree river, of good water, good encamping ground.
Warkee		••••••		Cross Warkee river where is water, 11 miles to the left is Chor.
Chorla.		11		near some tombs, on some of which are Persian inscriptions and figures carved, good encamping ground near the tombs, but t water is distant and consequently it would be better to encar there.
Roree.	••••••••••••••••••	12	••	From Chorla to Schwan is about 25 miles. Roree is about half we where there is a well of good water, another well further to the rig about 4 miles and nearer to the Luckie hills at Uhree, and oth water but not enough for Cavalry, till you come to a large tak near the end of Luckie hills within 4 or 5 miles of Schwan.
Sehwan	, , , , , , , , , , , , , , , , , , , ,	. 12	4	

Memorandum of the route from Kurrachee to Sehwan, during the months of September, October, November and De-sember. Single travellers might march by this route during this season or even later in about twelve days. Very few vil-lages are met with on the road till within about 10 miles of Sehwan, excepting those of Meer Khan Dumaij Murrie and Humlanee, (which is about 4 miles off the road West) consequently supplies and Bazaars should accompany troops. Grass may be had by cutting in the jungles and beds of rivers, water eventually must be dug for in the beds of rivers. The above is compiled from Colonel Ottey's original, which was nearly destroyed by water, the additional remarks in red are from the route surveyed in March 1840, when the wing of H. M. 4th Light Dragoons marched this way to Kurrachee.

R. S. H'd. Assistant Quarter Master General's Office.

# · ( 12 )

## ROUTE FROM SEHWAN TO KURRACHEE DIRECT.

Qr. Mr. General's Office, Camp Kurrachee, 12th February 1840.

	Dist	ances.	
STAGES.	Miles.	Furlongs.	ŘĘMARK8.
<ul> <li>Tserae a middling village is passed at 44 miles and Cuchee Bazar and Jungur, 3 large villages from 2 to 3 miles distant on the right; about 9 miles from Sehwan, forage was got by the grass cutters about Aree Peer, also Kurby to purchase.</li> </ul>	11	43	From the gardens South of the town near the river. Two small choppered villages with some cultivation, three wells; a nullah was found with a good supply of water about one mile on the S. W. of the village; a small stream runs through Aree Peer about a mile and a quarter to the West-ward and a good supply of water always to be found one mile further in the same di- rection in the hed of the river, the road is very good over a level plain.
<ul> <li>Warkee river near its junction } with Chorla river</li></ul>	14	6	The Warkee river is small and joins the Chorla river about 1 mile on right, near which there is a pool of water at the foot of a rock which terminates Loond hill, and which lasts all the year. Warkee camp appears to be the usual halting place, and had more grass about it than where the Dragoons encamped, there are two roads which separate at the place where Dheedg river is crossed about 4 miles from Roree, one running on each side of Loond hill and meeting again 1 mile in front of Warkee; the road running to the right of Loond hill along the Chorla river is longer but reported bet- ter. The halting place by it is called Chorla Mukam near some ancient tombs where there were also fine pools of water in the river, the other road is more stony, as it crosses the Dheeug river 2 or 3 times.
Camp at Mulleeree river,			Some go od pools of water stated to last all the year, forage scarce but procur- able by grass cutters about the river and the hills on right, the ranges of hills on each side approach much closer, and at 4 miles the road enters the defile of the Joorung river, aud continues along its bed and banks for about 3 miles, very rough and stony, and some rocky nullas afterwards are cross- ed before reaching camp.
Pokrum camp or Pokrum river Kajoor camp on the Kajoor river	12		Extensive pieces of deep water and a small stream running, there is no village seen since leaving Roree though some of the shepherds of the country brought in some goats here, there is a good deal of thinly scattered jungle, amongst which the shepherd's huts are located. The road continues to ascend slightly until the 5th mile crossing 4 or 5 rocky nullas running into Mul- leeree river, the road is then better with a slight descent and crosses some nullas running Southward into the Pokrum river. Forage more plentiful .but procured in the same manner by the grass cutters about the river banks. Good pools of water, this is the same river with the Pokrum hut the forage not so plentiful, the road is pretty good in general, crossing the river at the 6th mile; at the 8th mile it is confined between the hills and the river for a short distance where it is rocky and crosses the river again to camp, roads run off here and about midway to Moobun Kote, a Fort of the Ameers
Doobah camp on the Doobah river	8	· '2	beyond the hills on left. Good pools of water on the same river, here called the Doobah, forage as above, the road is pretty good all the way, through thin jungle crossing 10 or 11 nullas some of which are stony.
Murraie Mukam on the Murraie river	9	31	Water in the sandy hed of a broad river; Ahmedkhan's Tana, a large village with good supplies is about 2 miles S. W. further up the river, it is the resi- dence of the Soobedar of the district, two other small villages lie between it and the road called Mahomed khan and Jansir, but neither have any sup- plies, there are two roads here one running on each side of a low range of hills, that to the left is the usual route and the halting place at Meer khan Tanna, a village with 2 or 3 shops is also on the bank of the Charraie river, with water from pits in its sandy bed, the guides brought the detach- ment by the other road as having more water, and on account of its being nearer the large village of Ahmedkhan, the road pretty good.
Dumajee,	9	61	A small village of about 20 choppered huts and a few Banian supplies, water from two wells and a pool of rain water in the bed of the river, all of which were exhausted and found insufficient for the detachment and part of the camels were not watered. Forage more plentiful, but some distance on the plain, to the front and rear of the stage by the road, the road pretty
Trak Mukam at Trak River 9 84			good. The Track river is crossed at 91 miles, and water is found in its bed at all seasons, about 2 miles on left at the base of the hills through which it passes to the Southward, the distance is not increased by going to this point though so far off the beaten camel road, as paths go direct to and from it before reaching the river. Forage abundant and the road good through jungle, and some cultivation at the 4th mile.
<ul> <li>Bhoot Camp,</li></ul>	) 12 •	3	A place at the Huttul-ke-bhoot hills, where a nulla contains a good supply of water from the late rains—with plenty of forage, country covered with thin jungle and grass, but Trak should be the halting place, making Kuttajee the next stage.
Kuttajee Mukum at Kuttajee ri- } yer 123			The river about 6 furlongs on right, has good pools of water, which never fail, especially at the base of the hills here where it passes through the range to the S. W. Forage as above, the road is in general good, excepting where it crosses some nullas and is a little confined between the river and some low hills on left at the 8th & 9th miles where it is stony, then good, through jungle bushes to Kuttajee.

•

	Dist	ances	
Stages.	Miles.	Furlongs.	. REMARKS.
Foorban camp at Goorban river 6 1 • This long march was made from an expectation that from not having gone off the road to Trak, a distance of from 3 to 4 ms. had been saved which was not the case as it proved.	18		The confluence of the Goorban and Kuttajee rivers, both having small run ning streams and large pieces of standing water. Forage not so plentiful the road at 2 miles from Kuttajee has a slight but stony ascent at the to of which at the Gohar Tulloo occurs, at present filled with rain water at 31 miles a rocky ghaut or defile commences and continues an easy des cent passable for guns but being most of it bare rock is rough and crosse two stony nullas at the bottom; at 4 miles, some more rising ground i passed from the nulla, when the road is good again along the Kuttajee river to camp, crossing the river at the junction.
Dumba Camp	10	2	Camp Dumba, is on the Dumba river which has good pools and a smal stream of water running. Forage is procurable by the grass-cutters in con- siderable quantities about Dumba, but more plentifully a few miles before reaching it, the road is in general good and passes Peepulwarie river and Mukumat 64 miles, which has water in some small wells at present dug in its bed, and a good deal of short grass and thin jungle.
Camp Kurrachee to the lines of the Grenadier Regiment by the high road	17	11	This road is that generally travelled, and is longer than that by Dozan about one mile, but stated to be much better, the first 13 miles being over an extensive level plain in most part thin jungle, but a good well beaten track; at 9½ miles Rekee kooee and two huts are passed on left, but the well is small, Amree nulla at present containing pools of water from the late rain is passed at 10 miles; at 13 miles the road runs through some rocky ridges and uneven hard ground, passing a pool of salt water at 13½ miles on left, and is then good to camp.
Kurrachee Town,	2  46	1	
			(Signed) NEIL CAMPBELL, Major.

(Signed) NEIL CAMPBELL, Major. Acting Qr. Mr. General of the Army.

#### (14)

#### No. 29 of 1841.

Tc,

#### THE QUARTER MASTER GENERAL OF THE ARMY.

Bombay.

SIB, I have the honor to forward the accompanying direct route from Kurrachee to Larkhana, by the Western side of the Munchoor Lake, diverging from the road to Sehwan at Roree, 6 miles 8 furlongs on this side of Sehwan, and avoid-ing Murraiee by proceeding to the banks of the Barraeen river, enabling troops to make one march less on the road to Sehwan, with a certainty of procuring water, and making a difference on the whole route of 16 miles 8 furlongs and 144 yards, to those furnished by Lieutenants Margery and Pruen. The route now forwarded has been compiled from the different progress reports furnished to this office by the troops which have lately proceeded to Upper Scinde, but more especially from Captain Leslie's, Commanding 1st Troop, Horse I have the honor to be &c. (Signed) R. H. MACKINTOSH, Lieut. Deputy Assistant Quarter Master General SIR,

ROUTE FROM KURRACHEE TO LARKHANA VIA ROREE BY THE. WESTERN SIDE OF THE MUNCHOOR LAKE.

	Di	stance	s.	
NAMES OF PLACES.	Miles.	Furlongs.	Yards.	REMARKS.
Doozan	10	6	`	Four wells have been dug here by the Pioneers, water also procurabl a mile and a half S. W. of the encamping ground, which if kept clea answers for horses and camels; forage for horses is procurable in small
Bazar or Natatee-ke-Kote	11	6	114	quantities, but only by grass cutters. Crossing Dum or Dumba river at 6 miles 5 furlongs 114 yds. and Peepre river at 4 m. I f, further on, the road requires to be cleared of bushe for a few hundred yards on leaving Doozan. The null at Doomba re quires a little cutting away, but it was found as no obstacle for Guns b Captain Leslie's Troop when marching this road, Bazar or Natate Ke-koote is an old ghurry with eight dilapidated old bastions, the d rect road to it from Peepree river is by inclining to the right from th camel path, plenty of water is to be procured by digging in the sand bed of the river, cavalry marching by this route should have half hog heads in proportion of one or two per Troop, for the horses to drink ou of, as many will not drink out of the holes dug in the sand, nor ough more than 40 or 50 horses be taken to water at once, forage as above great care should be taken here to avoid allowing the cattle eating th wild Oleander, which grows here, and in consequence of which Troop have lost many of their camels.
Kuddajee	12	3		A river of this name at 5 m. 1 f. and 44 yards from the last stage past the conference of the Gorban and Kuddajee rivers, where water is procu- able by digging in its bed, as also a small quantity of black Hay and considerable quantity of the green roots of Grass is procurable by gra- cutters. After leaving this the road ascends gradually through Goorba range of Hills. If this route should be much used in sending guns Upper Scinde it would require the loose stones and mounds of earth be cleared from the road, so as to save the carriages. There is plenty water in the river. Forage is procurable by grass cutters, in the null running from the Hills on the opposite side of the river.
Fruck	16	7	120	There is a rocky nulla with bushes and mounds of earth about a mi from Kuddajee, which requires opening and being made easier for Gun with this exception the road is good although stony in some places, as heavy in others, this is a fatiguing march for gun horses and should i commenced early. At 12 m. 3 f. from Kuddajee, the road turns off Truck at the Huttal-ke-both, should artillery be travelling this road wi their guns it is advisable to leave their guns here with a guard to sa taking them to Truck about 4 miles, having to bring them back ne day's march, sending water from Truck to the guard left on the gun plenty of black forage is procurable, and grass cutters should he mar to collect it on the road about 2 miles before arriving at the encam ment, as it abounds there. Water is indifferent and scanty from hol
Dummej,	. 10	1	150	in the sand. The path from the encamping ground at Truck, lies along the bottom of Hill about 4 miles to the northward of the encamping ground, it lea through open bushes and is even and good, this path meets the main rou at the hill above mentioned; Dummej is a small village of about 20 m huts, and one or two Banian Shops no supplies of any consequence to procured, here are two wells which should they be emptied, will so
Butchanee	. 14	6	22	refill to about 5 feet. On the Barreen river the road is good the whole way, it runs through a ha ting place called Meerkhan's Tandah. Troops intending to halt at Bu chance should pass through the above Tsndah, and avoid Murraiee whi lies off to the left, (Murraiee is 10 miles 6 furlongs 22 yards from Dun mej and where water is scarce) keeping along to Kujoor; forage Butchance is scarce and should be brought from the last stage. T
Kuj90r	. 14	4	198	river has a running stream with excellent water. The road leads during the whole march through a low jungle and is go and sufficiently open for guns, the last three miles is over loose rour stones, but there is no impediment to artillery, the encampment groun is good, and is large enough for several Regiments, which is about he a mile after crossing the river. The river has plenty of water, forage of an indifferent kind may be dug its bed by grass cutters, a small quantity is also to be found under t bushes on the hills to the N. W. of the river, very little else is proct able here. There are a few small villages within a coss or two of t encamping ground.

( 15 )

	. D	istanc	es.	
NAMES OF PLACES.	Miles.	Furlongs.	Yards.	REMARKS.
Pokun	9,	1	86	The road leads tound the Western base of the Dooba hills with the river immediately on the left. When Captain Leslie marched this route, alpar- ty was sent on the previous day to repair part of the road about 2 miles from the river, over which the guns proceeded without any difficulty,
Mulleeree	12	4	184	the rest of the road is good, excepting the last quarter of a mile, which is through a Tamarisk jungle and is heavy, this road requires opening for heavy guns, the encamping ground is to the North of the river and suf- ficient for an army, plenty of water, forage to be procured at the hills. The road is good for 4 miles, it then crosses the stony bed of a mountain torrent for # of a mile, after which it is excellent, with exception of one or two stony nullas, till within 3 miles of Mulleeree, the whole of these 3 miles are rough and stony, the greater part through the beds of torrents. Captain Leslie's remarks on this day's march were, " there is no actual " difficulty for artillery on this day's march, but to save the carriages, " it would be advisable to send a party on the previous day to clear the
Choreela	11	••	••	"road of stones." There is plenty of forage on the hills at this place, water from the river, encamping ground confined. The first mile of this march is bad and stony, and requires a party to be sent in advance to clear it, it is then tolerably good for about 3 miles, when it runs along the bed of a torrent, which leads to the pass between the hills of which Captain Leslie reported, that with the exception of a few large stones which crossed the bed of the torrent occasionally that in all other respects the road is quite practicable for Field Artillery, as well as for siege guns, except that it is heavy. The
Roree	13	••	••	hills on each side of the pass approach about 200 yards of one another, after clearing the pass there are two or three deep nullas, that might impede heavy guns for a short time. Forage and water as at Mulleeree. Road very stony for six miles, should Artillery be marching, a party if possible should be sent in advance to clear the road a little, so as to save the carriages, the remainder of the road level and good, there are here two wells and 3 or 4 more within a circle of \$ of a mile, but they are all shallow and collectively insufficient for a Troop of Cavalry. The lst Troop Horse Artillery watered at an aqueduct about a mile and quarter to the Westward of Roree, this aqueduct comes from a spring in the
Tremree	10	2		neighbouring hills, and seemed sufficient for any number of horses. Forage procurable by grass cutters about two miles to the East of Roree, Schwan lies about 6½ miles to the North East. The road is jungly at first but level and good the whole way, water plen- tiful at present from a nulla or cut from the Arul, distant about 1½ miles encamping ground extensive and good beyond the village, kurby plen- tiful, and supplies of flour for several hundred men, firewood rather scarce.
Chinnee	13	7	•	Road over a level plain with occasional narrow water courses, the latter part over the dry bed of the Munchoor Lake, the country about this and the last halting place is well cultivated with wheat, jowaree, &c and is capable after inundation of producing very fine crops, with buy very little trouble; Chinnee is a large well populated village, and has supplies for several Regiments, Cavalry however should not trust to in for grain for their horses, kurby at this and the last two stages sold by a string, 4 cubits long, 4 rounds for 1 Rupee; water at this time of the year from holes in a cut seemingly coming from the Aral, but it is scarce and difficult to get at, Cavalry should at this season travel only
Johee	12	6	•	wings by this road, encamping ground for an army, firewood scarce. Road excellent over a plain the whole way, there are two deep water courses on this day's march which might prove troublesome to guns when full they are now dry, December 1840, and cause no delay beyond the time occupied in breaking down the banks, there is a good brick well close to the village, with mud troughs for cattle to drink out of, at this season the water is scanty, and insufficient for more than 3 or 4 hundred horses, there are other wells at some distance from the village, the cur from the Nara river was dry, plenty of kurby, and supplies of all sorts for several Regiments, some gram and other grain for Cavalry pro-
Drigg	8	7		curable here. With exception of 2 or 3 water courses, within 2 miles of Johee, this road is excellent throughout, the water courses are dry at this season and would be difficult to pass without bridges when full, they are gene- rally about 10 feet wide, this village is rather small, and kurby is rather scarce, forage however is procurable by grass cutters, supplies for several hundred natives; encamping ground extensive: water from
Kakkur	14	and and a second se		a cut from the Nara and at present, December, plentiful. The road is good for Artillery for the first 6 miles, with the exception of one or two water courses, it then passes through a close jungle which requires clearing for about 1 mile, it is then open again for 4 miles, when it takes a sweep to the N. W. by the village of Tussee, and is tolerably good till within 11 miles of Kakkur. It is then again close jungle which requires clearing for Artillery. The river Nara is crossed at Kakkur, and at this time December, has but a very small stream in it, the banks are steep and require cutting down, or the carriages to be lowered by hand; the direct road from Pooljee to Kakkur, cannot be travelled by guns in its present state, from the closeness of the jungle for about 2 miles before reaching Kakkur. This is a large village and has plenty of supplies for several Regiments, excepting grain for Ca- valry, encamping ground extensive about 1 a mile beyond the river, but rather jungly.

(16)

	Di	stance	es.	
NAMES OF PLACES.	Miles.	Furlongs.	Yards.	REMARKS.
lawut khan Luggaree	13	4		The road leads by Cawnpoor and other small villages to Khypoor, and is pretty good for the first 3 miles, the rest is jungly and bad, after passing Khypoor the direction inclines to the left, towards the village of Tut tekhow, and passes over ploughed fields and cultivation, till it crosses the river at a bund that is made here annually, for the purpose of irri- gation, the bund can be crossed by Light Artillery, but would requir a little strengthening for heavy guns, it is probable there is a better an more direct road, from Khypoor to Tuttehkhow. After crossing th bund the road is exceedingly difficult and bad for Artillery, passin along the right bank of the river, and across deep water courses th whole way to the encamping ground, which if not under cultivation is clear and good, and sufficient for two or three Brigades; at som seasons of the year, when the river is nearly dry, the road from Khy poor to Rawut Khan is more direct, leaving Futter Khan to the left but it is rather worse than the other and the banks of the river are stee and would detain artillery for an hour, so upon the whole this march is fatiguing and difficult, and artillery should encamp at Khypoor, leav- ing the distance from that place to Meyhur, for the next day's journey commencing the march by day-light. The country about here is highlicult for artillery to travel ou that account, the river has several feet of wate in it here, owing to the bund; supplies of all sorts procurable, and plent of Kurby for cavelry, but no creit
eyhur	7	4	••	of Kurby for cavalry, but no grain. This road leads through open Tamarisk jungle, and is good the whol way, with exception of some narrow water courses, would cause occa sional stoppages to guns; Meyhur is a good sized village, and the roa leads through it there would not be room for heavy guns to pass through and a road should be prepared outside; water from wells, and difficul from the want of troughs, supplies in abundance, excepting grain fo
adra	15	4	••	Cavalry, encamping ground extensive at this season. The direct route is by Mahomed Shah Chaudra, a village about half wa between Meyhur and Badra, the road is good and easy for guns, wit exception of two or three dry water courses, Badra is a small villag with supplies for a Regiment or two, Kurby rather scarce, water fror wells which at this time of the year are much used for irrigation, an horses can drink at the water courses, encamping ground confined
urilla	8	2	••	owing to cultivation and the surrounding jungle. This road is good and easy for guns the whole way, there is one nulla ha way, but though rather deep the ascent and descent are not difficult, th latter part of the march is rather jungly, and would require more clean ing for heavy guns, encamping ground about $\frac{1}{2}$ a mile beyond the village and good and extensive, when not under cultivation; water from well
arkhana	11	6	••	as yesterday. Road good the whole way, with the exception of one nulla about 4 mile from Gurilla, water at wells and difficult to get at, at this time of th year, Artillery should not pass through the town, encamping ground extensive.
Total	253	8	164	· ·

(Signed) R. H. MACKINTOSH, Lieut. Deputy Assistant Qr. Mr. General.

# 17 >

#### \* ROUTE FROM SONMEEANEE TO KURRACHEE, • 、 in November 1841.

4

		ance.	
NAMES OF PLACES.	Miles.	Furlongs.	REMARKS.
Sonmeeanee to Dooda	13	6	Sonmeeanee is a small town at the head of an extensive but shallow bay, and is the only seaport of the province of "Lus".
		-	At 2 miles 2 furlongs cross a shallow sandy river bed called "Indra", the road thus far over sandy and undulating ground with a few Lana bushes; from thence to "Dooda", the road is over a level sandy plain, generally hard and excellent, with thin jungle, principally of Milk bush, Caper, Ke- givra, and a plant like broom much eaten by camels, called "Phoke" in "Marwar" and "Lana".
			At "Dooda" the sea is about 3 miles to the right, and a range of sand cliffs about 400 yards to the left. At 6 miles 5 furlongs, there are 3 small welks about 400 yards to the right called "Oka", the spot marked by two Man- goe trees, these wells are about 10 feet from the surface, water sweet. At 12-5 there are three wells to the left of the road similar to the former, but slight- ly brackish called "Baidee". There were three wells similar to those at "Dooda", and the Pioneers dug five more and made troughs; as many more might be dug as required, the soil being light and water found about 9 feet from the surface.
Beedoke	8	2	Road similar to the latter part of the last march, there were 2 wells between the road and the sea, (which is here about half a mile to the right,) the Pio neers made 5 more; water and soil as before. At $1-1\frac{3}{4}$ , there are two wells 300 yards to the left up a ravine called "Chubaijee", about 3 feet in diameter and 40 deep, sunk through rock, one of these has been disused, the other has abundance of excellent water. At 2 6 <sup>1</sup> / <sub>4</sub> , a small well of brackish water close to the right and near the surface, called "Karree". At $4-4\frac{1}{2}$ , a well of good water 30 feet.deep 2 furlongs up a ravine to the left called "Boo- reeda;" the sand cliffs which have kept close to the left of the road hitherto run into the sea about half a mile further on.
Hubb river	14		The road leads immediately up the "Beedoke" ravine, through the cliffs and winds about to the summit, about 250 feet above the sea, this road which was narrow and dangerous in some parts has been much improved by the Pioneers, and is now quite practicable for ordnance, it continues for some distance over the undulating sandy table land gradually becoming harden and more level until 2-71. when it crosses a deep ravine called "Bagul" the right bank of which is rocky and difficult, the left sandy and easy o ascent. At 9 miles cross the sandy bed of the Bhowanee river with easy banks, and between the Bagul and Bhowanee, cross five deep sandy ra- vines, all bearing the name of "Gutlerga", the descents and ascents of all are easy; these ravines and all the other streams on this road flow from the Pubb mountains, which are a few miles to the left, and cut through the sandy soil and through the cliffs to the sea; there is a well in the bed o the Bhowanee 55 feet deep, water brackish. At 9-7, several tombs very finely carved to the left, and a small tank of rain water to the right. At 10-5, the plain begins to be stony and the Pubb mountains to close in or either side, the valley gradually narrows until at 11-54, they nearly touch leaving an easy road between them, this place is called the "Gundobs Lukh," the stones then cease, and the road is over a hard clayey plair sprinkled with milk bush, the province of Scinde commences at this Lukh At 14-54, cross a nulla with dry banks, and at 14-7, encamp close to a large pukka well, worked by a Persian wheel, on the right bank of the Hubb river, which has here a broad sandy and pebbly bed of 400 yards, fai stream of water, and low easy banks, grass scarce, Tamarisk abundant in and near the river.
Lines of H. M. 41st Regiment ; camp Kurrachee,, f	15	2	1-1, cross a muddy nulla, and from this pass over a bare hard plain to a low rocky ridge, called the Morchuk Lukh which is crossed at 2-7. At 4-7 cross another similar ridge neither of them presenting any difficulty, and the intervening ground hard and level. At 5-5, and 10-6, pass the Put too and Patolee tanks both dry, the road is now near the sea, over a hard barren flat. At 126, cross a shallow inlet of the sea, at 13-4, cross the broad dry sandy bed of the Kurrachee river, the town being on its left
Total miles	50	1	bank At 14-2, a garden called the "Rambaug' and at 15-2, the Hospita of H. M. 41st Regiment in the centre of Camp.

This route which must always have been an easy one for camels, has now been made quite practicable for carts and guns, and were a large well sunk at Booreeda or Chubarjee, there could be no difficulty of any kind experienced on it.

(Signed) J. HOLLAND, Major.

Deputy Quarter Master General,

Kurrachee, 24th November 1841.

# ROUTE FROM CAMP NEAR VIKKUR TO TATTAH,

.

viâ the junction of the Hujamree, Bheeman, Tejun and the main river.

	Dist	ances.				
VILLAGES AND STAGES.	Miles.	Furlongs.	REMARKS.			
Camp, Head Quarters flag	••		Along the banks of the river.			
Cross the Chagooloo	2	2	Opposite the village of Chota Mumbda, two furlongs from the Sungum river 220 yards broad.			
Currotee	1	6 <del>]</del>	The 3 villages of Turrotee stretch across from East to West between two rivers which are only about 4 furlongs apart here, much cultive and open ground.			
Buggahn-jo-Gote	1	1	20 or 30 huts 2 Banian's shops on the bank of the river; keeping along the bank of the Chagooloo, it is much opener and a better road than the roby the Hujamree, which is confined and intersected by ditches and bush on the right of Turrotee.			
feerakoo or Chagóoloo	1	4	7 or 8 huts, 1 shop, good encamping ground.			
Rote	••		Road good over a very extensive plain along the river, crossing a few ditches.			
leerasir Gote	1	5	200 yards on left on the bank of the river; road over an open plain, and 2 or 3 wet ditches.			
yud Mahomed peir	1	41	2 huts on the bank of the river.			
Peram-ka-Gote	6	8	1 Hut and some sugar cane cultivation on the bank of the river, the first miles of this distance winds very much among high bush jungle which would require to be cleared			
Partee Kethee	1	3 <u>}</u>	<ul> <li>would require to be cleared.</li> <li>7 or 8 Huts, 1 Shop; the river's name changes here to Oochootor it is on the left, good encamping ground along the river; road and country and open the last 41 miles.</li> </ul>			
alsoora Gote	••	6	One furlong on left the river is crossed here from Purtee, 77 yards broad, and 2 feet deep.			
Ioosa Soorajee Gote	1	4	Small village 100 yards on right.			
Jmeer Lukka Gote	••	5	River 30 yards on right, a few huts on left.			
yud Reekut-ka-Gote	2	6	This is a large village on the opposite bank of river, whence an extensive cul- tivation is carried on on this side, all along for about 3 miles with severa small collections of huts, called Syud Kukeepoora.			
oorun-ka-Gote 13 furlong on left	1	1	Road good.			
Goonganee-ka-Gote 8 2	3	4	30 Houses, 2 Shops, encamping ground along the rear of this village. Lak ka and Bheeman.			
Bheeman	••	41	40 Houses, 10 shops, Goonganee appears to be the landing place, both from Hyderabad and Vikkur; road along a fine broad hard beach.			
Noor Mahomed kapoora	4	Э	A few huts, river 1 Furlong on right.			
Noor Mahomed Gabae	2	21	15 to 20 huts, and 2 shops on the bank of the river, good encamping ground towards Warrungee.			
Varrungee Gote	1		12 to 15 huts, open plain, some cultivation, river near.			
yud Yar Mahomed	1	2	A Faqueer's village and some cultivation.			
7ida Gote	••	7	A large scattered village, much cultivated ground, the road winding; confined by bushes and intersected by ditches along the bank of the river.			
Saytee	1	3	A large scattered village on the bank of the river, much cultivation.			
foongaerie	1	•.•	A large village on the bank of the river, which flows close in here.			
100row		4	A large village, some large ditches crossed on both sides of the village.			
hmed Khans Lugdaree	1	4	17 Huts, 2 shops, river # coss on right.			
<sup>r</sup> ejun	2		25 Huts, 2 shops, 4 wells in a dry nulla, small supply. The Sitta about 2 miles to the landing place.			
Suderance	1	4}	30 Houses, 2 shops, wells, water scarce, road good.			
Jumael Shaw Gote and Peir	.,	61	A Faqueer's village road good.			

	Dist	ance.	
NAMES OF PLACES.	Miles.	Furlongs.	REMARES.
Tundra	••	43	20 Huts, 30 shops, Sitta river 2 miles due East.
Rannia	••	7	Water scarce at the village.
Buggaur river	••	2	Rannia a small village on left, country very bushy here and many ditches on the road which is deep, sandy and uneven in parts.
Buggaur river	••	•••	Water in extensive pools, dry in parts, north bank steep.
North bank	••		North bank steep, good encamping ground on this bank.
"Bejo <b>ra</b>	2	••	100 Houses, 6 or 7 shops, the main river or Sitta, about 2 furlongs on right, road good and more open.
Raja-ka-Gote	3	8}	Two huts and some cultivation on each side of the road, cross 2 or 3 ditches, the road sandy, deep and uneven in some parts.
Tatta city	1	3	To an old ruined Musjeed on the East side of the city cross several ditches; road as above; the country is more confined with jungly uneven ground, and more ditches on this side of the city than any other, with enclosed ground and patches of cultivation here and there.
Total	53	41	

( 19 )

Norg.—From Bheeman to Mooron 13, or to Tundra 19 miles as above, there is a direct and better road across the country, but there is also much jungle on it.

The above route from a little beyond Warrungee Gote to the Buggaur river, is much confined in many places by high bushes and ditches, many of then 4 feet deep and lined with high bushes, crossing and running at angles with the road in all directions.

# ( 20 )

### ABSTRACT OF THE ROUTE FROM CAMP JOON OPPOSITE VIKKUR TO TATTAH.

Via Garrah on the Meeknee and Khurrempoor on the Buggaur Rivers, commenced 3rd December 1838.

•

Tattah, 8th December 1838.

e ús l		Dista	mces.	
To whom belonging.	Stages,	Miles.	Furlongs.	RENARKS.
	Head Quarters flag in camp near } Baumnicote	4		At Joon on the Hujamree 2 coss S. W. of Vikkur.
	Chagooloo ,,, , , ,		****	A small village of about 5 or 6 huts 1 shop and a few supplies of rice ghee &c about 4 furlongs on left of Chagooloo river, the fields be tween rice ground; the road is along the river to the Gahan river, which we crossed by boat, 40 yards wide and 7 feet deep at low water; from this keeping the Chagooloo river 400 yards to the right, the wate courses in some degree and rough cultivation is avoided; with th exception of 5 or 6 which require some work for guns, on account of the abruptness of their banks which are hard clay, keeping to the left of Syden-jo-Gote and Chagooloo a little, avoids the rough cultivation ground.
Meer Nas- sur.	Garrah chotta on the Meeknee river, 3 feet deep at low water and about 50 yards broad	3	7	20 Huts, 3 shops, few supplies, after the 1st furlong over a fine plain, th beaten foot path commences at 21 miles, the bushes become closer a dry ditch and some rough ground from the sunken footpaths; little clearing of the bushes required here, ground for encampmen just before reaching Garrab.
,Do.	Jelalkote	1	2	30 Huts, 1 shop, Meeknee river about 4 furlongs on left, in front of th village 2 furlongs, good ground for encampment, rather distant from the river; the descent from Garrah to the river would require som labor for guns on account of the crossing of the paths.
Do.	Saumroo 1 of a mile on right of 3 Oorodance ,,	7	7	35 Huts, 3 shops, few supplies, water in an extensive nulla, encamp ment between the nulla and a fine banbool tope in front of village road very good until the last mile, which is over a sandy plain wit clumps of grass roots and two dry water courses requiring labo for guns.
Meer Rus- sar.	Morodance,,	\$	7	35 Huts, 4 shops \$ small wells in the bed of a dry nulla on left th village, the road over the first 2 furlongs the same sandy clodd waste, and a water course on the left of the tope, the road is the good to Morodanee, which is closely surrounded by bushes.
Do.	Soora gote.,,	ß	11	2 Huts and some others deserted, one brackish well of little water, ros rough from Moradance sandy clumps and roots of bushes, with som deep paths crossing, two deep water courses, one four feet deep an 7 or 8 broad,
Do.	Chandia-ru-gote	5	5 <u>1</u>	4 or 5 Huts, and others deserted, road good after leaving Soora, 2 or water courses requiring a little work for guns.
Kur- mul- lee.	Khurrempoor on the Buggaur river	4	7	50 Houses, 10 shops, few supplies, sheep and larger cattle can be pro- cured, but in moderate quantities; the road is pretty good excepting two water courses within 11 mile from Chandia requiring a litt labor, the bushes are close for a short distance; at 21 miles arrive on the banks of the river, from this to Khurrempoor many water courses occur several of which require labor for guns, the road bein used by laden camels and cattle only.
Go- lam- shaw.	Golamshaw-ku-gote on the Bug- }		7	This is a much larger village 100 houses, many shops, the river about 150 yards of water, and 31 feet deep, by crossing the river where it is first met with a good clear beach or plain to Golamshav ku-gote would be better for a force with good encampment, befor reaching this a bund road is built across it at that point.
Meer Noor Maho- med.	the City	11	4	A large place, but at present very few supplies, some water cours 3 or 4 in the 1st 21 miles from thence to within 8 miles of Tatt over a range of very stony ground without much ascent or descen but what is very gradual. A fine plain before reaching it.
	Total miles.	47		

# · ( ·21 `)

٠.

### DETAIL OF THE ROUTE FROM CAMP JOON ON THE HUJAMREE, OPPOSITE VIKKUR TO TATTA.

Viå Garrah on the Meeknee, and Khureempoor on the Buggaur rivers, commencing 3rd December 1838. Camp Tatta, 8th December 1838.

	1				Camp Tatta, 8th December 1838.
		·Di	stance	<b>s.</b>	
Objects.	Bearings.	Miles.	Furlongs.	Yards.	REMARKS.
HEAD QUARTERS FLAG.	N 10 W			110	
Dry ditch	N. 18 W.	••	2	110	Small, but abrupt and hard.
	N. 3 W.	••、	8		Puttar bearing N. 55 W. Samga. N. 30 W. and Nuttai North
Begooja 75 yards from the river	N. 37 E.	••	1 2	•••	Gorabaree bearing S, 73 E. and Brama gote S. 77 E.
ver	N. 48 E.	•••	3	•••	40 Yards broad and 7 feet deep at low water, opening into the Hajamree river 150 yards to the right.
Dry ditch	N. 59 E.	••	\$	110	Small.
Wet nulla 4 yards broad	••••	•••	1	110	Requiring labor for guns.
Mamooda	·····;··· <b>·</b> ·	•	1	••	After crossing the river in moving to the left, the ditches in some degree and the rough cultivated ground are avoided en tirely; about 400 yards from the river on right near the river, like a garden at a distance,
Wet ditch 2 yards broad	N. 20 E.			110	Requires labor for guns.
-	N. 57 W.	••		208	This turn to the left was made to avoid some rough cultivation
Mumbda	N. 50 Ę.	••	2.		ground one furlong on the left.
Dry ditch small	,.,.,.,.	•,	2		The junction of the Chagooloo with the Hajamree bearing S 25 E. Syden-ja-gote bearing N. E. 50.
Syden gote,.	••••••	••	3	110	5 Huts, 1 shop, keeping a little to the left avoids a rice fiel which is rough. Garrah-gote bearing N. 5 E.
Dry ditch small	N. 52 E.	••	2	100	A little labor required.
Chagooloo,	•••••	••	3	110	4 Huts, 1 shop, about 4 farlongs from the river the groun between rice cultivation, keeping a little to the left avoid rough ground.
4th December 1838.					
Cultivation on both sides	N. 36 E.	••		110	
On left cultivation, on right bushes.	N. 53 E.	••	1	100	Beaten foot path over a smooth plain, trees in the distance of each side.
Do, Do, Bushes thin,	N. 60 E. N. 30 Ę.	•• ••	3 2	••	Level plain continues, river about 5 furlongs,
Do Do	N. 5 E.	••	2	100	Ditto.
Do, Do	N. 30 E.	••	5		Ditto.
Dry nulla	N, 28 E.			110	Bushes on each side not close, and a few trees and ridges of
Some cultivation	••••••••	••	1	200	bushes.
Dry ditch	N. 10 E.	•••		·200	Requires levelling for guns.
Cultivation	N. 15 E.	••.	1		With trees and bushes thinly scattered.
Bushes on each side	N. 47 E.	••	2	<b>110</b>	Level ground continues, and road good.
Do. dry ditch	N. 45 Ę.		1	100	Ditto Ditto Ditto,
Dry ditch 4 yards wide				<b>20</b> 0	A little levelling for guns.
Chotta Garrah on the Meeknee ? river	N. 58 E.	••	4	<b>,.</b>	16 Houses, 2 shops, Burrah Garrah I furlong on left, encamping ground before reaching C. Garrah, crossing a small water course and broken foolpath close to Garrah.
From Chagooloo 7 miles 7 furlongs River Meeknee	N. 73 E.	•,		<b>200</b>	The descent to the river requires levelling on account of deep footpath, crossing for guns; the river is about 3 feet deep a low water, this is about 3 furlongs from its junction with the Chargeloo
		I		100	Chagooloo,
High water breadth	1		•	L	

(	22	)
•		

		Dis	tance	8.	
Objects.	Bearings.	Miles.	Furlongs.	Yards.	REMARKS.
Jeralkaet on left, from Garrah 1 mile 2 furlongs	N.	••	3	100	8 Houses, 1 shop, cultivation from the river to beyond this, to Meeknee river about 3 or 4 furlongs on left, good grout for a camp in front of this village. Burra Garrah is seen the opposite bank, the country has a fine appearance, alo this river to the left and front in open plains with ridges high bushes and numerous herds of camels and cattle as as the eye can reach.
Level plain commences	N. 20 E.		2		Very smooth and firm without vegetation.
Hard salt sandy clay 1			4		The country has a fine appearance still on the left.
Do Do	N. 32 E.	••	5	110	
Bahdur Pier on right 1		••	• 7	100	A ridge of bushes which runs along a salt nulla of water
. 1	N. 85 E.		5		
Level plain continues I			4		Bushes on right 100 yards. Bushes few on each side.
Do Do			4		And turns through some high bushes into a sandy plain.
Level plain terminates 1		••			*
High bushes	1		1	<b>2</b> ∂0	
Sandy bushy plain	1	••	2		Road uneven, bushy hillocks.
Do. footpaths deep I		••	1		Small but requires levelling for guns
Dry ditch		••	2		Small but requires levelling for guns.
	}	••	2		Larger but requires some large trees.
Ground rising 1 Nulla cross	1	••			Requiring a little levelling for guns. On right 200 yards Oc
	N. 46	••	2	••	rance is ou rising ground. 4 furlongs on left, Shaumroo, 30 houses, 2 shops, and an extensive standing nulla, with s small wells in the dry nulla. Encampment, a field runn N. E. between the nulla and a fine tope of Baubool tree front of the village, there is a Pier in the tope seen at a tance; before reaching the village, the road for 2 furlons among sandy, cloddy broken, ground or small hillocks v deep tracks between.
Nulla	N. 55 E.	• •	2 . 2	100	The broken ground terminates at the nulla, which require little labor, the road runs past the end of the tope. Musj and Durgaha right.
Trees and huts to the right 1	N. 60 E.	••	1	1	Over a fine plain with bushes.
Dry well			8	1	Bushy plain but open.
Level sandy plain	N, 55 E.	••	2	110	Ditto.
Do Do		••	4.	110	Ditto few and low.
Do Do	N. 50 E.	••	2	200	Ditto Ditto.
Lalchutta gote on right	N. 35 E.	••	#2	110	4 Houses, in water, a pier on right
Mooradanee 1	N. 48 E.	1		••	Road good over an open plain, bushes thin, 35 houses, 4 sh 3 small wells dug in the bed of a dry nulla on left of
From Shaumroo 7 miles 7 furlongs 1	N. 47 E.	••		200	
Dry ditch 1	1	••	1	••	These distance manying low-line for sure the most form M
Do	• • • • • • • • •	•••	1	200	These ditches require levelling for guns, the road from M radance is confined by bushes, the foot paths deep and even for carriages. Road more open from bushes and

(23)

OBJECTS.	Bearing	 rat.	38.	Furlongs.	de.	BEMARKS.
V DJ AC I SI			Miles	Fur	Yards.	
Dry ditch	N. 55 I N. 80 J	E.		5 2	iö	Small but requires levelling ditto ditto.
Dif dicterent of the		· F	.	1		Bushes close in on the footpath.
Dry ditch	N. 32		.	5		Requires levelling for guns.
Do	N. 50 1		.	5		Do Do.
	N. 25 1			2		Open level ground.
Soor-ka-gote From Mooradanee 3 miles 13 Furlongs	N. 85 1			2	••	2 Houses and others deserted, a baubool tope with a well brackish water; the road runs by a deep hole on left, lis to cause accidents with cattle as it is obscured by bushes.
	N. 10 1	E		3	<b>20</b> 0	Bushes for a short distance, close over the road from the lage required clearing.
Open plain	N. 18 1	E	••	2	••	Trees 100 yards on right covered with low tufted hillocks brownish grassy weed of the lye.
An extensive plain Bushes on right Do	N. 31 J N. 21 J N. 24 J	E.I.	••	5 2 1	• •	Do. large tree in the range on right.
Dry ditch	N. 20 I	z.   .	•	1	110	Small.
Dalee on Rt. 40 feet 40 yards		•• •	•	1		A small village, no water, 6 or 7 huts.
Level plain continues	N. 17 I	B.   .	•	5		Trees and bushes approach the road on right.
Level plain continues	N. 24 I	z.   .	-	3	200	Peer Putta bearing N. 65 E.
۱	N. 33 1	E.   .	•	4		Trees and bushes on right.
	N. 35 1	E.   .	•	1	200	Peer Putta N. 68 E. Jawlka a large village bearing N. 60 2 miles on right.
Enter open bushy plain	N. 42 I	z.).	-	2	56	Cross a small nulla.
	N.	1	•	2 3	**	Requires levelling for guns.
Dry ditch large	N. 25 1			2	100	Do. Do. bushes on both sides.
Do	N, 10 H	ł			***	Do. Do.
Do	N. 15 H			2	110	5 Huts, and others deserted, no water near, brown tu
Chandia-ka-gote From Soor-ka-gote 5 miles 51 furlongs,	N, 14 I		•	2	•••	grassy lye.
Open plain	N. 10 <sub>.</sub> V	- 1	•	2	200	
Enter a bushy plain	N, 55 I	Ξ.   .		1	••	Or jungle, many foot paths, liable to miss the way.
Do	N. 30		•	1	••	Do. Do.
Do	N. 20 V	<b>v</b>	•	3	45	Jungle This was a detour to the right, on account of guide mistaking the way.
Dry ditch	N. 44 J	E.   .	.	1	. ₩ ••	A little levelling for guns.
	N. 70 J			1	<b>20</b> 0	High bushes all round, requires clearing away for a short tance.
Dry ditch	N. 55 J	ε	.	1	65	Broken rough.
Do	N. 65 1			2		Broken, requiring levelling for guns.
Chandia deserted	N. 49 I	1		2	••	It is a slightly rising ground, inhabited in the rains, gro open all round.
Dry ditch	N. 35 1	e.   .	.	2		Broken, confined by bushes, much jungle.
Do	N. 27 J	1		2	<b>9</b> 0	Small but requires levelling for guns.
High bushes	N. 85 1			i	110	But open
Open ground	N. 70 1	1				Hills appear in the distance N.

(24)

	<b></b>		ngs.		
Objects.	Bearings.	Miles.	Furlongs	Yards.	REMARKS.
Cross a cultivated field and ar- rived on the bank of the Bug- gaur river	N. 30 E.		2	170	Which appears to have been on the left for some distance, not seen on account of the high bushes, there is a dam across it here, but it is a large body of water; The opposite bank as far as the eye can reach is low bushes. This would be the best place to cross the river for a force going to Tattah, as this side of the river there is a continuation of water courses from the wells to the enclosed cultivation, which extends a great way inland. The road is used by laden camels but would require widening in several places for guns.
	N. 55 E.		2	110	Cultivation, enclosures commence, Peer Putta bearing S. 60 E
Water wheels	N. 52 E.		8	110	Requires levelling for guns over the ditches, there are small bridges.
Pooroo Gote and Wheels	N. 45 E.		,2	110	Requires levelling a few houses and enclosures.
Khurreempoor on right	N. 48 E		2	••	A large village 10 shops, some supplies, many trees at and be- yond the village, a level plain beyond it, appears favorable for a camp, but would require clearing of low bushes, with which it is covered.
	N. 60 W			170	This is a turn round an enclosed field to the river along the bank to the fording place, cross a ditch 3 feet deep, sandy bottom, the left bank is steep and would require sloping down some more.
Cultivation	N. 10 E	• • •	2	7	β
Cross Buggaur river	N. 48 W	<i>r.</i>		15	D
Golamshaw-ka-gote from Chan- dia 5 miles 6 furlongs	N. 30 E	• • •	3	,.	To the N. E. end of the village which is much larger than Khurreempoor, about 100 houses and 12 shops, the village lies close along the river, and the road after ascending the bank runs through the village, encampment to the left oppo site Khurreempoor or beyond it, to the East both would re quire clearing of bushes; crossing the Buggaur where it first met and encamping 4 furlongs before reaching th village appears to be the most advantageous. The shops for grain were closed excepting four, by an order of the Sircard and grain was dear when we were there.
					0 A loose sandy plain on left as far as the eye can reach co vered with low bushes.
Dry ditch		1			
					0 A large Durgah on the hill bearing S. 40 E. and all roun broken, deep foot paths.
Bushes close in on the right	1				•
Bushes on left	1	1	1		Stony on right.
Short stony ascent					Short and easy, white flinty stones, which are bad for catt to pass, the plain is better after the ascent.
Stony and Sandy ground	1		1	1	Milk bushes begin and thorny baubool bushes, but not close.
Stony and sandy ground	. <u>N</u> . 25 1	Ē	5		Milk, bushes and trees here and there, a range of hil which commences in front of Peer Puttah, close in on righ to 2 furlongs, on left a low range runs away in a slanting d rection about 200 yards from the road, this range of hil runs on and is composed of the same white flinty stones, whic many of them are sharp and cornered from the size of marble to a man's closed hand and more, the ground of either side is alike covered to the top of the height wit clear places, in parts stone, to beyond Tattah, they are no high and the ascent on this road is very gradual.
Dry ditch@r nulla	. N. 35	e.   .	-   =	2 1	10 Requiring a little labor for guns.
Dry ditch or nulla	N. 40 1	E		2   1	10 Requiring a little labor for guns small stones and sand.
	N. 30			. ! .	10 Stony ground and scattered bushes.

		<del></del>	(	(	25 )
		Di	stance	<b>a.</b>	
Овјкств.	Bearings.	Miles.	Furlongs.	Yards.	RBMARK5.
Hills on right near the road	N. 35 E.				Stony ground, summit of left hills.
Rocky road Begin to descend a little Bushes on each side	I	1	2 1	 110 100	from whence the country, as far and beyond Tattah appears; this range running on it, various elevations beyond it; a fine pool of water at the bottom on the other side is accessible
Do. not close	N. 25 E.	•••••		1	Very stony road, pretty level.
Ruins of an ancient City	•••••	.¦	2	56	Very stony winding, broken and confined by Milk bush, re- quiring labor for guns.
B. Wall of Kullaw Kote	N. 20 E.		8	110	Ruins, ascent slight but rough with broken brick.
N. E. Gateway of Kote			1	110	Extensive ruins, the fort appears to have been built along the brow of this range at the descent into the plain, the descent
Descend to the plain	1	· · · · ·	5	70	from this gateway requires considerable widening for guns, as it is now merely passable for laden cattle. Road runs along the runs, from the N. W. corner to the S. W. a level plain between the fort and the hills which slant away to the Westward from the S. W. corner, where there is a tank and some Gassains, there is some water out in the plain there near the bottom of the hills with Bice cultivation around it.
Dry nulla	N. 45 E.	••••	4	,,,.	Requires levelling for guns, sandy road, deep in tracts in parts, Baubool trees and large bushes.
A small detached bill near the } road of a yellow color		••••	2	110	It has a Durgha and tombs on its summit, with a stair to ascend; cultivation between the road and hills with trees; bushes and huts on right, a nulla on left.
Cultivation on both sides	N. 50 E.		8	110	
Vulla on right			2		Hills 300 yards on left.
Dry ditch		1	1	I	Levelling required for guns; on right trees and bushes.
	N. 45 E.		3	<b>!</b> ••	100 Yards on right, high trees, front and left to the hills and Tattah, fine open plain, good encampment.
Dry ditch	N. 25 E.		8	56	Levelling for guns, cultivated fields to the city.
Do. to the S. W. corner of Tatiah. Goolamhaw to Tatiah 11 miles } 4 furlongs	N. 80 E.	••	2	••	The low range of bills on the left retire to about 1100 yards from the city, some fine pieces of water at their base, their sides and summits covered with old Mosques, Durgahs, an Eadgah, and tombs innumerable; water in pools out side of the city which is very extensive, upwards of a mile across but many deserted and ruined houses, mosques and empty spaces occur; the main bazaar is small in comparison, but there are shops in several places besides, supplies such as grain are scarce and dear.
Total 47 miles	¢				

## (26)

#### ROUTE FROM TATTA TO KOTREE NEAR HYDERABAD. Quarter Master General's Office, Tatta 17th January 1839.

	Diat	ance.	1
	Dist		
Stages.	Miles.	Furlongs.	REMARKS.
TATTA.			
Chuttai-ka-gote on the left	4	5 <del>]</del>	Kullaree river dry, pass Goolam Hoossain Seir-ka-gote, both are small vil- lages and water not procurable.
Chilirja on right	2	4 <u>}</u>	Water not procurable, an enclosed Shikargah runs one mile on right from Chuttar.
Shaik Radaw Peer	1	7	A white tomb on a hill to the right, there are 2 large tanks, around which there is plenty of grass, forage is plentiful in an enclosed Shikargah on right, the ground in the vicinity is hilly and stony.
Kunjur Dhund or lake, 7 furlongs a on left of the road	5	2	The water is brackish, but not bad, plenty of grass at the North end and in the Shikargahs near the Ameer's Bungalow on the right of the road.
Helija-ka-gote on right of the road.	1	6	A pond of good water but small, 1 mile beyond the village among some thick bushes on left of the road.
Soonda	6	3	2 Miles from the bank of the river, an open plain South of the village, to the North it is hilly; no grass in the vicinity, but plenty in the Shikargah on right, pass Jutta-ga-gote, at 1 mile on right, Tarunja at 2 on left, and pass Soomaka at 24 miles on right, and Karramka at 44 on right.
Jirkh or Jerrick	9	5	On the bank of the river; boats come close to the bank here, road along the the foot of a range of hills, but not stony.
Raja-ka-gote	4	••	A large village on an open plain close to the bank of the river, encamping ground North of the village, grass can be procured from the banks of a tank about 2 <sup>1</sup> / <sub>3</sub> miles in front on the road to Mozawar.
Mozawur or Shaik Peer	5	2	Situated among the tall trees, conspicuous at a distance. There are two or three wells, but the water is not good.
Sorunjee Wassee	5	3	Of a mile from the bank of the river, which is shelving and soft, the jungle round the village is thick with no grass, encamping ground sufficient between the river and village, tolerably open.
Kotree	8	4	Kotree is situated in a large clump of trees on the bank of the river, ground in the neighbourhood open and level. Boats can come close to the bank at Kotree. The river is 844 yards wide here, but there is a bank of sand oppo- site the town which extends some distance below it. The road for 3 miles from Wassee winds among sand hillocks.
Total	55	2	•
Hyderabad is about four miles across the river from Kotree,	•		

NOTE.-There is very little grain procurable at any of the villages, but Bullocks and Sheep are numerous at some of them.

(Signed) NEIL CAMPBELL, Major. Acting Quarter Master General of the Army

# ROUTE FROM LUCKPUT TO HYDERABAD, DIRECT, MEASURED WITH PERAMBULATOR AS FAR AS MAHOMED KHAN'S TANDA AND THENCE TO HYDERABAD, Estimated by a Private Guide in February 1840.

•			istance	es.				
vil Au- orities.	NAMES OF PLACES.	Miles. Furlones.	503°	Eurlongs	Road and Soil.	Water.	Supplies.	R'EMARKS.
	Luckput Town Bunder							
	Dhurmsolla or Chokee	4 1		3	Water distance by Boats	••••••	••••••	The camels of the party were ferried over in boats (February 1840.)
					soil salt			Two or three Seapoy's huts, four Seapoys and a Hindoo Meytah who collects the - customs reside here, few large trees, it is on the edge of the river; the road across the river with the exception of the first three furlongs was found hard, good and dry, with the exception of a few places, where it felt soft and yielding under the camels feet, but not so much as to cause any inconvenience to the cattle from sink- ing or slipping on the surface; the first three furlongs from the chokee at Luckput creek was soft and muddy, in which the feet of the camels sunk 8 or 9 inches.
	Gabree	. 3'6	3	61	Road good thro' thin jungle.	1 Well and river	2 Shops	70 Houses, cross the river or canal at Gohree about knee deep.
bad.	Goongla kan-ka-gaum	. 11 3	ł		Do. Do. soil black	2 Wells	1 do	10 Houses.
deral	Hussain khan-ka-gaum	1 1	1	1				
Political Agent at Hyderabad.		11			1	nono o cunor.	1	300 Houses, a good halting place cross the canal and knee deep from Seranee now running.
gent	Bhoota	25	<u>}</u>	. ,	Road good thro' thin Jungle. Soil	1 Pukka well	1 Shop	12 Houses.
٩ ٩	Jakajee	. 8	7	. <b> </b> .	in parts black, others salt.	1 do do	[•••••••••••	10 do.
tica	Surrai			1	others sait.			
	Seranoo	. 83	- 16 1	2		1 ,, ,,	1 do	50 da. considerable cultivation
-	Kurreah Kaubramus	. 6 9	2		Do. Do	4	60 do	250 do. A good halting place
	Kaubramun	47	- 9	51		1	2 do	40 do
	Dodree	5	2		5	( 1 Pukka well	2 do	av uu.
	Nagocha	3	- 10	1}				
	Koununiae		<b>,</b>			4 33 35	2 do	25 do.
	Talhaarad			•	>Do. Do	∐ ,, ,, K		10 do.
		. 22	\$	• • • • •		1 ,, ,,	5 Shops	30 do.
	Kaubramun Dodree Nagocha Koununjae Talboorad Summunkote Shaikpureed		\$	•   • • • •		1 ,, ,,		15 do.
		111	•] • • • •		را.	[L1,,		5 do. considerable cultivation.

.

	·	Di	stance					
Civil Au-` .thority.	NAMES OF PLACES.	Miles. 7 Furlonga.	Miles.	Furlongs	Road and Soil.	Water.	-Supplies.	BEMARKS.
	Mahomed khan's Tanda	8 7	12		Road good through thin jungle	10 Wells and ca- nal.	100 Shops	2000 Houses, 2 fine gardens and several fine topes of trees, there was a ferry boat plying here which continues during the year. The river is named the Goonee here.
lerabad	Lyaree Ragote	4	••••	••••	Do. Do. with patches of cul-	• * • * • • • • • • • • • • • • • • • •		A large village 11 mile on left.
ent at 'Hyo	Sorah	·8	12	••••	tivation.			The country is covered with Tamarisk jungle and patches of cultivation, watered by numerous canals from the Fulailee; the road winds along the edge of a shikargah for the last 5 miles, Sorah is a small hamlet $\frac{1}{4}$ of a mile from the bank of the Fu- lailee river
ltícal	Alum khan Kurrotab Jentadab Goolam Hoossain-gote	1				X		Several other villages on both sides of the road, water, forage &c. abundant, coun- try richly cultivated.
	Hyderabad Residency	1	12					) N. P. The distances from Mahamalaharia Tanda and astimuted by Tie too t
	Total miles		124	.7				N. B. The distances from Mahomed khan's Tanda are estimated by Lieutenant Jacob, Artillery, vide his route from Hyderabad to Nuggur Parkur already printed.
Quarte	r Master General's Office Bombay,							(Signed) E. V. DEL HOSTE, Captain. Acting Deputy Quarter Master General of the Army.

24th February 1844.

#### ( 29 )

#### ROUTE FROM LUCKPUTOTO HYDERABAD.

#### February, 1840.

The arms of the sea or great eastern mouth of the Indus, on the southern shore of which the town of Luckput is situated, is crossed in two directions from the Bunder, the one to Kotree (distant 3 Coss, passable at all times) in a N. N. W. direction, the other to the N. Eastward crossing the great salt lake or marsh formed by the earthquake of 1819, and gradually hauling up a little to the north, to the opposite Bunder of Mittree, Luckput bearing from thence about S. W. by S. distant probably 18 or 20 miles in a direct line, the boatmen call it 14 coss (of 2 miles) but the creek winds considerably. This latter route can only be traversed by small boats at the springs, it is the best of the two, as the land journey on the Scinde side to Gaira, (at which both roads meet) is only 19 miles, and a good road the whole way, whereas Kotree is consi-dered to be 42 miles, which must be made in one march owing to the scarcity of water, but boats can cross to Kotree at all times. times

times. Luckput bunder is about 11 miles north of the town, a causeway formed of piles and branches leading to it through the mud, which is covered by the tide, there is a squalid village at the bunder head, inhabited by boatmen and fishermen, all fresh water being brought from wells to the Eastward of Luckput : I should think that a spring tide running in with a strong westerly and southerly wind must inundate this place; there were a few boats the largest 25 Candies lying here, 1 fa-thom water at the bunder when the tide is out; boats drawing about a foot water and proper for the voyage to Mittree are procurable. I subjoin a few observations, I made during our passage from the bunder to Mittree. 15th February 9 A. M. Waiting the turn of the tide; we started in 6 boats and ran up with it in a N. E. direction, the creek is very narrow through the mud, being precisely like Sandwich Haven river, though not so broad and deep. 6 p. M. We have come 7 coss, by dint of tracking and sailing. The channel is not broad enough for these Dondies (boats) to turn in, and we are stuck fast in an inch or two of water till next tide. Runn, all around white with salt.

around white with salt.

16th Feb. 1 A. M.

16th Feb. 8 A. M.

around white with salt. Off again, but had to wait 2 hours between this and daylight for 4 of the boats whose crews had over-slept themselves, the creek in many parts is not above 4 yards wide, that part of the Runn covered only by the highest tide is perfectly white with salt, as if covered with snow. In a wide expanse of water, apparently now here above 6 feet deep, and generally only ½ to 3, every par-ticle floating on its surface soon becomes incrusted with salt; and feathers, straws, little sticks &c, float about in masses of salt, magnified in the distance by the Mirage, give a good representation of the ap-pearance of the great northern rivers at the annual departure of the Ice, when the larger flaws have passed down; Our boats pass along, sailing, tracking or pulling, according to circumstances, but the boatmen who jump over board to track, complain much of sores in their legs and feet, brought on by the briny water.

the briny water.

16th Feb.

A. M.

In the last hour we have entered a creek called Mittree-ka-Durya. Our camels may now be  $\frac{1}{2}$  a mile off, the creek winds extremely, and is about 30 to 50 yards wide, but so shallow that we scrape along the salt bottom as we are being tracked almost the whole way. Runn on both sides, diminutive stumps of bushes occasionally appearing above the level surface. Arrive at where our camels are; the whole shore and bottom is covered with salt, there are a few bales of dates and tobacco lying here, but no land mark or hut of any description, nor is there any water pro-curable, all is Runn, and nothing is discernable in the distance except the Cutch hills to the southward, 16th Feb. 40 m.

in consequence of the Mirage. The boats cost 20 Cories each. Mittree as I believe this bunder is called, is about 20 miles N. E. by N. from Luckput, and 9 miles S. by W. from Garree, it is quite necessary that camels should be sent beforehand, there is nothing to be had nearer than Garree, which is an insignificant village, and the first drinkable water one comes to and that is brackish, is nearly 13 miles off; I should not provide the should be sent beforehand that is brackish, is nearly 13 miles off; I should and nearer than Garree, which is an insignificant village, and the first drinkable water one comes to and that is brackish, is nearly 13 miles off; I should not provide the should be sent beforehand. not recommend persons trusting to procuring camels in Scinde for hire at a short warning, and there are no carts, tattoos or bullocks to be had in the country, the camel loads also are not much greater than are ordinarily put upon tattoos in the Deccan.

-		Bear-		D	istanc	<b>es</b> .			· · · · · · · · · · · · · · · · · · ·
		3	Inte dia				Stage	:8	
1840.	NAMES OF OBJECTS.	General ing.	Miles.	Furlongs	Miles.	Furlongs	Miles.	Furlongs	ŖEMARKS.
16th Feb.	From Mittree to { Pools	N. by E.	3	3		 3	••••	•••	Runn in some places unsafe. 2 Small ponds of salt water.
		. do	2	6	6	1			Low tufts of earth and grass commence.
		do	5	•••	11	1		• •	Tamarisk bushes left of the road, there is a sort of heather and stunted grass about here.
	Pool	do	1	4	12	5		• •	To the left, water fresh but not very good, the pond is surrounded with bushes.
			1	1	13	6	••••		A tree and three large bushes, furlong to the right.
		do	4		17	6	••••	••	Sandy and bushy country commences, in parts thick bushes.
	Garree	do	2	3	14	7	19	7	Quantities of fine Baubools about here, there is a tank in the old bed of a river, water good, also from a cutcha well, the tank drying up in the hot season, a small village 2 shops 13 houses.
18th Feb.	Tomb	. do	6	7	28	6	••••		To this place the road is across a flat, sometimes Runn, then bushes and then grass: The tomb is 2 furlongs left of the road, and a low hillock or two like mounds of a tank are near it.
	Curryon	do		1	28	7	, 	•••	Near the tank to the north of it, a very small village and a few Baubools are near it.
	Goojuljee Gote	do	1	6	30	5		]	To the left small village (W. there is a round tower in the village 9 feet high, with long loop holes, a little cultivation, Tamarısk bushes.

	]	ur-		Di	stanc	es.			
		Bear	Inte dia	rme- te	Tota	ป.	Stag		
1840.	NAMES OF OBJECTS.	General ing.	Miles.	Furlongs	Miles.	Furlongs	Miles.	Furlongs	REMÁRKS.
Sth Feb.	Goolzar Syed,	1			31			Ì.	Small village on the right, very little culture.
		. do		•6	31	7	• • • •		Fields, irrigation cuts, now all dried up.
	Seeranee	do		6	82	5	12	6	Large village, houses mostly with domed or conical roofs, water from tank and W. shops 10 houses 90 quantities of cattle in good condition, cultivation.
9th Teb.	Village	do	1	3	34		••••		To the left, small.
	Huts	do	1	1	85	1	••••		To the right, a few.
	Huts	do	1	5	36	6	••••	<b> </b>	To the right, a few.
	Tombs	do	1	1	<b>\$</b> 5	1	••••	Į –	Do. conspicuous from the last village, one high; there are three or four Baubools here, ,country poor and patches of Runn.
		do	1	7	40	4			2 Furlongs to the left, with a low round tower.
	Peerigolum Shal	do <b></b> .	1	2	41	6	••••		2 Furlongs to the left, a high round tower with loop holes conspicuous.
	Hali Polun Shah Raj	do		4	42	2	   • • • •		A collection of huts close to the right of the read.
	Peeri Shah Boorhan. -	N.N.W.	1		43	2			A very conspicuous structure of white chunam, dry ca- nals 6 or 8 yards wide, run on each side of it to the S. Eastward, these are now dry, their bed are level with the surface of the country, and they are embanked the village of Buddeen is 2 miles to the N. N. W.
	Kuslee Buddeen	N	2		-	2	12		Large village a fine grove of trees to the South of the vil- lage in which there are numerous tombs, a canal run- ning N. & S. on the east side of the village water this spot. There is a bridge across the canal, the con- struction of which evidently shews that there is not a cart in the country, the pathway is between 4 and 5 feet broad, the abutments are very large in pro- portion and on a level with the path way, therefore by throwing planks across the space between them a fine broad bridge might be formed for the passage of artillery &c., all the bridges on the road are of the same construction and the space between ihe abutment and parallel with the pathway is in all capable of being planked with little trouble, the bridges are arched, and built strongly o burnt brick and partly chunam, partly mud, some are out of repair, but all are capable of being made to bear any weight; there is a small tank north of the vil- lage S. 50 H. 250.
)th Feb.		N	4	3	49	5			A swamp a short distance to the right.
	Bannoo	do		4	50	ł	}	1	Road along the sand, W. side of a large village.
	Shah Gooroo	N. by N.	2	3	52	4			Small, on the right, a Musjeed in a grove of fine trees, about a mile to the right of this village.
	Ootaree	W.by N .		4	57		11	G	Bears N. 10 W. from the above Musjeed, close to which the direct road (as I have laid down) runs; we are tak- en much out of our way to the westward, which I be- lieve arose from the custom of calling villages by the names of their owners, which is so prevalent among the peasantry, that they most likely never knew the proper name, and our guide led us several miles out of the road from Shah Gooroor N. to billocks of bricks (2 miles) evidently the remains of a considerable place; there is a small village on the left of them, thence to a small village (1 mile 1 furlong,) 2 furlongs off to the right then N. by W. to Soono Jemalee (6 furlongs,) 1 furlong right, then E. by S. to huts (1 mile 1 fur- long,) on the right again to huts (5 furlongs,) and S.S. E. to others (2 furlotgs and thence E. by N. to Ootaree (6 furlongs) total 6 miles 5 furlongs. The village which is in a dilapidated state, is on the south bank of a large marshy tank from which water is procured, there is also a cutcha well, houses 10 no shops. En- camped near Shah Goria's tomb.

( 31 )

•		Bear	Inte	rme-	stanc		S	_	
1840.	NAMES OF OBJECTS.	General ] ing.	dia			Furlongs	Miles, Sta	Furlongs "	REMARES.
•		· · · · · · · · · · · · · · · · · · ·	s Miles.	Ing 7	11W 59		: Wii		Small village with a round tower, this would be the p
21sf Feb.	Soonoo Jemalee						* • • •	•••	per halting place, but we went to Ootaree on acco of the water, our followers being numerous, the ma at Ootaree obliges one to make this circuit to the we ward.
	Huts	N. by E.		6	60				Three clusters, two on the right and one on the left.
			1	6	62				Tamarisk.
	Doneda	N	••••	6	68		`		Small village, to the left among Baubools, thick Tama country.
	Huts	do		2	64	E I			Tamarisk and Mudar bushes.
		do	••••	3	64	6	• • • •	•••	Cross a double water course, running near due so from Zilhar; cultivation.
	Zilhar	•• do	••••	7	65	5	8	5	Large place, great cultivation round the village, a dry ter course W. of the village. The Fulailee to the of it, encamping ground N. W. shops 50, houses
22nd Feb.		do		5	66	2	••••		Cross canal near a ruined bridge, turning due eas one furlong through hedges, then north on regai the open country, Tamarisk bushes.
	Jerah	do.	2	1	68	3	••••		1 Furlong to the right wooded country.
	•	. *do	1	••••	69	3	••••		Meet the right bank of the Goonee, (Fulailee) runnin the southward.
	Barowul	N W DY N	•	3	72	3	••••		Small to the right.
		N.N.W.N.	1	3	73	6			•
	Coonee	N.N.W	•	6	74 74	4			Panian trees here, pass to E. and N. of the village,
	Ringeea		1						On the right.
	Hukeemanee			4	77				Pass round the North side of this village, shops 168, he
	·								200 pleasantly situated in a beautifully wooded spot Small village among the trees, which continue from
	Surdee	N. W.	• • • •	4	78	1	. 12	4	Small village among the trees, which continue how keemanee, S. 2 H. 30, water from Fulailee E. of lage, and a small tank west of it, supplies drawn Hukeemanee, of which this can hardly be consid more than the outskirt. The country from Jerah is beautiful, equal in wood culture to any part of Guzerat, and is watered by Fulailee.
23rd Feb.	Village	đo. ,.	[	6	78	7		[]	
		do		7	79	6	••••		2 Bridges over water course, these bridges are 54 broad, with large abutments, as described at Ku Buddeen, and in tolerable order, the water courses deep but at this season dry.
	Noora	do		1	79	7		1 1	Small, to the right.
4	- · · ·	w	<b>[</b>	2	80	1	• • • •	1	Angle of the Goonee (Fulailee) running W. to E.
	Water Wheels	do	••••	2	80	3	••••		On the right bank of the river, in full work, there several.
	Gungamatta	do	••••	1	80	4	• • • •		
	Megree	N.N.W.	••••	3	80	7	••••		2 Do. do.
	Mohurree	do		4	81	3	• • • •	••	1 Furlong on the left or opposite bank of the river. 2 Furlongs on the left, or opposite bank of the river
	Goomanee	N.W.			81	ľ	••••	••	A large dry canal here runs off from an angle of
		w. to x w	• • • •	.4	82 #				river to the westward, the river running S. to the p of junction, then turning off due East, the canal b several feet higher than the river, is now dry, crosses it.
	1	•	1 .'	. 1				. 1	

( 32 ),

		Bear-			istanc		1		
				erme-	100		Stag		
1840.	NAMES OF OBJECTS.	General ing.	Miles.	Furlongs	Miles.	Furlongs	Miles.	Furlones	R E M A R K 5.
23d Feb.		w. to n.w	•		1 1	1		1	Futteh Bagh, a village rendered conspicuous by a large Musjeed, bears S. S. W. distance 81 to 4 miles. I be lieve this is a large village, a straight road from Gar ree to Mahomed Khan's Tanda runs through it, which is used in the months of the inundation when there is certainty of water.
	Summerjee Mohr	do N.W.	••••	2 2	82 82	5 7	• • • •		2 Furlongs left bank.
	Seik Village	•• do. ••	• • • •	4	1 1	- 1		ι.	Right bank.
•	Golam-ali-ka Tanda	. do		3	83	6	• • • •	<b>.</b>	Furlongs to the right on the left bank.
	Buggree	do		3	84	1			Right of a road.
	Munree	NWW. N.N.W.	• • • •	, 3 4	84 85	4	••••		2 Miles to the left of this spot is Bella-ka Musjeed cons picious.
		do •	••••	5	85	5	• • • •	•	Here the Goonee forms and acute bend (if it may be s called) to the S. S. W. and is met by the road a • the water seems deep thus, and the river must be 100 to 120 yards across.
	Nuzzerpaar	N. W.	• • • •	2	85	7	• • • •		Is I furlong from the right bank of the goonee very small with low wall, one or two fife Neem and Banian trees. Road passes to the right of the village
	Village	do	2	1	88		••••	 	Furlong to the right,
	fluts	do		5	88	5	• • • •		1DittoDitto.
	H uts	do	••••	8	89		••••		I, Ditto, Ditto.
		N.	••••	5	89	5	••••		Cross a dry nulla with high banks running souther from its embankment, the Goonee is seen to the North ward, a small village to the left, distant 1 furlong; cu tivation in the flat to the right towards the river.
		do	3	2	92	7	••••		Water course.
	Mahomed-Khan-ka ) Tanda 5	., do	• • • •	4	93	7	••••		Tents were pitched at some distance to S. W. of th place, there is a low wall and ditch on the South an West sides, and the foliage inside it is dense, 100 shop 1900 houses. H. the river runs along the E. N. E. side.
24th Feb.		N. W.	••••	4	<b>03</b>	7	• • • •	•	From our tents the road first leads to the W.N.W. sid of the town, skirting or in many parts running alon the ditch.
	•••••••••••••	WN.W.	2	•	96		•••		Ends of the Hills bear N. N. W. to W. 3 S.
	•••••	do	1	8	97	8	• • • •		A Tower bears N, W.
	• •	N. W.		4	97	7	• • • •		Nulla now dry.
	Moosaree	do	<b></b> .	3	98	-2	• • •	•	Two furlongs to the left there is a Musjeed, a curious hi rear of the village Ramgoerases.
		do	••••	3	98	5 ,	•••,		Cross a dry nulla meeting the Goonee at its angle form ed N. to S. to Eastward.
	Shora	do	••••	1	98	ß	••••	<b> </b>	To the left trees, Hills
	Wooraee	N. by E.	••••	3	99	1	• • • •		from W. to N.N.W. 2 Furlongs to the right. W 1 V. NNW
		N.N.W.	••••	2	99	3	• • • •		
	Huts	do	:•••	4	, 99	7	• • • •	<b>.</b>	1 Do. Hills S. S. W. tower S. by W. 2 Furlongs, right culti- vation.
	, · · .	do	••••	2	100	1	•••••	 	Vation. Tank to the left, close.
	Sheikard one Wassee	do	• • • •	4	100	5			Small 1 furlong right.

(	33	)

840.       NARES OF OBJECTS.       Image: Solution of the solutis solution of the solution of the solution of			Bear-		D	istanc	es.		-	
Aggermance.       W.       1       100       6       7       8 A few huts; this is the S. E. end of a Shikargah of 3 Subdahs, which skirts the river for a considerable ing more strong, gradually rises' into grentle hile ing more strong, gradually rises' into grentle hile ing more strong, gradually rises' into grentle hile was dat for Hyderabad.			Be		te.	Tota	u .	Stag	es.	
Subdahs, which skirst the river for a considerable         Subdahs, which skirst the river of a considerable         Subdahs, which skirst the river, reduct the river of a considerable <th>40.</th> <th>SAMES OF OBJECTS.</th> <th>General ing.</th> <th>Miles.</th> <th>Furlongs</th> <th>Miles.</th> <th>Furlongs</th> <th>Miles.</th> <th>Furlongs</th> <th>D REMARKS.</th>	40.	SAMES OF OBJECTS.	General ing.	Miles.	Furlongs	Miles.	Furlongs	Miles.	Furlongs	D REMARKS.
		Aggermanee	w.		1	100	6	7		A few huts; this is the S. E. end of a Shikargah of Me. Sobdahs, which skirts the river for a considerable di tance; S S. W. of the Shikargah, the ground becom ing more strong, gradually rises into gentle hills, c vered with Milk bush, having remained here in a ter during the heat of the day, we started again between and 4 for Hyderabad.
			do	••••	6	101	4	•••		Shikargah on the right, stony ground, Milk bush, thick ets and hills to the left.
			do	••••	4	102		• • • •		Low limestone hills on both sides.
flåt.			do		ı	102	1	• • • •		Low grounds cultivated
N.N.W.       5       103       5        Shikargah ends bere, Goonee close by.         Huts.        do.        5       104       2       Country open, bushes, cultivation in patches to the         Huts.        do.       1       3       105       5       On the right a Shikargah bearing N. E. distant 1 in          do.       1       3       106        Peer on a hill distant 1 mile, to W N. W. another          do.        8       106       6       Peer on a hill distant 1 mile, to W N. W. another         mile, N. W. by W. and a third 1 mile, N. N. W.       right a head.       Village right, and a Peer left of the road, great cult         Bareeke Wassee        do.       1        108       5          Pottery.        do.       1        108       5        2       Furlongs to the right, Shikargah is 1 mile to the right         Village        do.       1       5       110       5        2       Furlongs to the right, Shikargah is 1 mile to the right         Village        do.       1       5       110       5        2 </td <td></td> <td></td> <td> do</td> <td>••••</td> <td>2</td> <td>103</td> <td>3</td> <td>••••</td> <td></td> <td>Amphitheatre of hills to the left, bushes and water on th flat.</td>			do	••••	2	103	3	••••		Amphitheatre of hills to the left, bushes and water on th flat.
Huts		••••••	do		5	103	•••	••••		Stones, then bushes to the left.
Huts		•••••	N.N.W.	••••	5	103	5	• • • •	Ì.	Shikargah ends bere, Goonee close by.
<ul> <li>do</li></ul>		Huts	do	••••	5	104	2	• • • •		Country open, bushes, cultivation in patches to the le
do,		Auts	dv	1	3	105	5	• • • •	ļ	On the right a Shikargah bearing N. E. distant 11 mile
do,			do		3	106		• • • •		Hills to the left, and fields of as I supposed, wheat.
Bareeke Wasseedo1			do,	l	8					Peer on a hill distant 1 mile, to W N. W. another mile, N. W. by W. and a third 1 mile, N. N. W. i
Pottery		Commade	N.byW.	••••	7	107	5	••••	 	Village right, and a Peer left of the road, great cultiv tion
Village		Bareeke Wassee	do	1	••••	108	5	• • • •	۱ 	Small village close to the right of road. Houseeree in fine trees ½ a mile to the right.
<ul> <li>and bills 1 furlong to left.</li> <li>and bills 1 furlong to left.</li> <li>Baubools, range of hills close hence, it getting late galloped round the nose of a hill, to a village about miles, the village is to the right, thence in a m westerly direction round the point of another him mile when Hyderabad, bearing about West distant mile, comes un sight from this point; the road lead the Southern side of the Town from which the Pr dency is about 3 miles (bearing S. W.) supposed tances are.</li> <li>Village</li></ul>		Pottery	do	••••	3	109	••	• • • •	( 	A little off the road to right, a round hill bears W. by I
Village W. 2 112 7 Situated North of a bluff point of the range.		Village	do	1	5	110	5	••••	   	2 Furlongs to the right, Shikargah is 1 mile to the righ and hills 1 furlong to left.
Village			., d9		3	110	7	•••		Baubools, range of hills close hence, it getting late w galloped round the nose of a hill, to a village about miles, the village is to the right, thence in a mor westerly direction round the point of another hill, mile when Hyderabad, bearing about West distant wile, comes in sight from this point; the road leads the Southern side of the Town from which the Press dency is about 3 miles (bearing S. W.) supposed di tances are.
W S W S LIS 5 Doint of range minning S		Village	<b>W</b> . ]	2		115,	7).		۱	Situated North of a bluff point of the range.
Hyderabad			wew		'					Point of range munning S
which road which stading to both waid.		Hyderabad	s. w.	2	••••	113	5	••••		S. E: corner, Trees & c., Mosques and buildings throng which road winds gradually to Southward

General Remarks.

General Remarks. Supplies; I see no impediment in any part of this route to the march of troops, cavalry and horse artillery will be plen-tifully supplied by their Grass cutters with good grass from the sides of the Fulailee, which also takes the name of Goonee, and as far as I could understand promiscuously, until approaching Hyderabad, when its decided name is Fulailee, and even to the South of Tilhar, where this river runs off more Easterly, these troops would find no difficulty. I do not however see that this route is applicable to cavalry and horse artillery further South than Tilhar; except perhaps on emergent occasions in the rainy season, when the Runn might be impassable (via Bullyaree) and the passage at Luckput with all its inconveniences of scarcity of water and embarkation, there absolutely necessary; and then grass would be abundant to the North of Garree; supplies of gram and also Kirbee would be plentiful North of Seranee, and Regimental Bazaars would be well stocked. Water is plentiful along the whole route excepting on the borders of the Runn at Garree. The general features of the country gradually lose the sterile appearance of Hunn as one proceeds North; cultivation at first is confined to the vicinity of villages in small patches, after passing Seranee it becomes more general and the luxuriance of the trees and extent of land under culture when the banks of the Goonee are reached, will bear comparison with any part of Guzerat, or in fact any country I have ever seen; water courses of various sizes, now dry (February,) intersect the country in all directions, and the land is studded with villages, and between them with clusters of huts belonging to Herds-men; there are plenty of cattle in the more Southern parts. North of Mahomed Khan's Tanda, the country becomes stony in parts, and there is a range of hills, no where exceeding 150 feet in height, for the last 16 miles to Hyderabad, along the

North Eastern base of which the road skirts, and at a distance varying from  $\frac{1}{2}$  to 2 miles is the Fulailee; with the exception of this range and a spur or two probably connected close under the surface, the country is a perfect flat broken only by the high banks of the water courses.

The road is a foot path, generally firm and good, it would however be almost impracticable for guns during the inundation, except on emergency that would authorize staking and bushing across the water courses, and thereby causing great destruction to property, this would also apply to cavalry. I only observed 4 bridges on the route which I have noticed

Guides mounted should be taken from stage to stage, and I think the rate is I Hydrabad Rupee; It would be almost impossible to find the road without a guide, and even with a perfect knowledge of the language of the country, the probability is, that as almost all villages having two names one does not ask the direction by the right one.

The coss may be reckoned at 2 miles, but no reliance is to be placed in the distances given by the natives

The distance in the foregoing route, is calculated by the pace of my horse having found on an average of several marches in Cutch by the side of a perambulator, that his walk was precisely 4 miles per hour, the notations taken by the watch it will be seen were very frequent and have been converted into miles and furlongs at the above computation.

The general bearing in the 3rd column, refers throughout to the village or object ahead, and not to the road already traversed, thus having reached Pecri Shah Boorhan the direction changes from N. by E. to N. N. W. towards Buddeen, and from that place North towards Bannoo, &c.

Copy of a route taken by Captain Curtis, 1st Lancers from Sukhur to Hyderabad, with remarks by that Officer on its practicablility for Troops

(True Copy.)

(Signed) G. P. LE MESSURIER, Major.

14th Regiment Native Infantry.

( True Copy.)

(Signed) J. HOLLAND, Major. Acting Qr. Mr. General of the Army.

Qr. Mr. General's Office, Poona 15th Sept 1843.

### ( 35 )

### ROUTE FROM LUCKPUT TO HYDERABAD OF THE MISSION TO SCINDE, Commencing 12th January 1832. Furnished by Lieutenant E. P. DELHOSTE, Surveyor and Draftsman to the Mission.

			•			AKEN FROM TH		
Civil Dis- tricts or			E	stance stimat Stag	ted,	-	No.	
Political Authority.	NAMES OF PLACES.	Miles.	Furlongs	Miles.	Furlongs	Water.	of Shops	REMARKS.
	Luckput to Bunder } of Luckput }	2	•••	••••	••••		} ····	Over a muddy tract flooded in spring tides.
	Kotree by boats a-) cross the Karee \$		••	8	••••	No fresh water		There is another road considerably shorter, by which horses and camels proceed to the Karree and are ferrned over; there is neither house or shed at Kotree, not even a blade of grass. The country as fau as the eye can reach, is a tract of desert similar to the Runn of Kutch; The weather is very cold at this season; the distance was round the creeks.
	Over hard Runn Lah:		4	14	·	15 or 20 wells of brackish water		The last 6 miles met with numerous roots of low stunted jungle. Lah is merely a halting place in the desert, where there are two trees, a few bushes and the Darun or Lanah a small plant, which is the principal food of camels in this desert. No houses whatever, but a Hin- doo Metah, and a few Seapoys reside here.
	Vere	10	4			Wells		No houses, some trees similar to those at Lah.
ıd Alí.	Вноов	14	2	24	6	The country round Bhoor is well watered with canals and water courses.	ļ	Bhoor is merely a collection of a few huts, the country from Lah, perfectly flat and covered with the Darun plant, low grass and low jun- gle, bushes of Baubool and Tamarisk; The road good but a great many paths crossing and run- ning off from it, requires the direction to be well known.
X	Chundan	•••	••	9	2	Dittododo.		A small village of 250 huts on the bank of a deep and broad canal, country level and well cul- tivated.
ra dr	SHAKAPOOR or KA- POOR	 2	• •	14	2	Dittododo.	Bazaar.	About 3000 inhabitants. A large town on the bank of a deep and broad canal. The country appears an uninterrupted and well cultivated plain, the road intersected by canals and water courses
Ame Ameer of Mee	Suttiana	1	•			Wells		A small village, mostly cultivators.
mee	Joghée	4	4	! 	[ <b></b>	Ditto. and water course.	 	A small village, principally mendicants.
4	M&&RPOOB	4	••	11	4	Ditto do Tank	300	A large walled Town; crossed the canal from Shakapoor by a narrow bund, the only place in this season by which it is passable, and for horses and camels only; towards the end of the bund there is a rude bridge of branches of the Tamarisk, covered with earth, over a place of ten feet to let the water off; the road as far as Joghee an uncultivated plain inter- sected by water courses, from Joghee to Meer- poor a salt flat.
	Deoghur	5	••			Wells and water course.	Small Bazaar.	300 Houses.
	Jokh	2	2			Ditto ditto		A large town on the bank of a deep and broad water course.
	BHULREY	13	6	8 ,,	••••	Ditto ditto	Bazaar.	800 Houses. The road as far as Jokh over level and well cultivated country, thence to Bulrey through thick Tamarisk jungle.
	Syudpoor		•••	••••	••••	Ditto	ditto	Small village.
	Katiar		• •	••••		Ditto		Small village.
1	DHOONDY			6	2	Ditto and water course.	Bazaar.	500 Houses with a Ghurry in the centre, the road from Bulrey through Tamarisk jungle, and cultivation alternately, frequently inter- sected by water courses.

( 36 )

			Di	stance	e <b>s.</b>			
Civil Dis- tricts or Political Authority.	NAMES OF PLACES.	Miles.	Furlongs.	Miles.	Furlongs	Water.	No. of shops.	REMARKS.
	Sunneeja		••		   	Wells and water course.		50 Houses, road over level and well cultivate country, frequently intersected by wat courses.
	Katiar	.			!   		•••••	The road from near Sunneja runs along a hi and broad embankment to near Katiar.
	TEEROOR	••		13	4	River Indus		200 Houses, on the left bank of the Indus, whi is about \$ of a mile broad at this place, crossi the Fullailee river near Teekoor, about 30 yau broad; The road from Katiar through cul vated fields.
Ameers of Scinde. Meer Moorad Ali.	Camp opposite Kar- rakoe near a small village call- ed Shah Mean- ka-Wussed			9		Ditto do		Karrakoe is on the opposite, or left bank of t Indus, the road through part of a Shikargah enclosed Jungle, and then through cultivatio and leaving the hills and small hills a little the right through cultivation again to camp
	HYDERABAD		•••	5	 	Do. Fullailee and numerous wells		The road along the base of the small hi , through cultivation during the last mile.
(	Total	$\left  - \right $		121	4	-		

#### ROUTE FROM BHOOJ TO BHEYLA IN WAGGUR, GENERAL DIRECTION, E.N.E. SEASON-JULY. Furnished by Lieutenant Burnes in 1828.

Qr. Mr. General's Office, Bombay, 19th December 1836.

\$	ž		Dista	nces	i. 🕷	•				
Civil Dis- tricts or Political Author- ity.	NAMES OF PLACES.	Miles.	Furlongs.		Furlongs.	Road and Soil.	Water	Supplies.	REMARKS.	
	BHOOJ TOWN N. GATE. Lacoond Mamoora.	18 6	6 8}			•		locks.	92 Houses on a low range of hills. 31 Houses, open country.	
	Duggala Mookana (2 villages)		-	19	3		1 Well, 3 tanks	72 Gar. 145 bul. 7 shops.	151 Houses, a river South from Mamoora. 72 Houses in both Villages.	
in Cutch.	Nuwagaura.	3	2 <u>1</u> 41	10	74	Do. do. do	.1do. 1 do do	5 do. 34 do. 2 do. 40 do. 246 do. 39 do.	<ul> <li>31 Houses, the river now turns S., it is dry 6 months.</li> <li>230 Houses. This is merely a deviation from the route already given from Bhooj to Deesa, and possesses</li> </ul>	j 37
Resid	For intermediate places see the descrip- tion of, in the route from Bhooj to Deesa. Khoombarree.	9	[	19	1				40 Houses, Encamp N.; Country to the South close and confined. The road to Deesa turns off here.	<b>_</b>
. Cutch,	Bundree						•••••	shops.	47 Houses. The country is bushy. 163 Houses, from Bundry a thick bushy country; Kuncote is 8 miles E. and the hills about 3.	
	River.			14	1	]	No water		190 yards wide; low banks, sandy bed. 289 Houses and a highly cultivated country which opens from Munfurra; Encamp near the tank.	
	Kurkooee, on left 500 yards Bhurooria		1			1	20 Wells, 2 tanks 53 do. 2 do. and Runn.		<ul> <li>20 Houses.</li> <li>75 Houses. The river is East of 100 yards wide, bed</li> <li>soft sand, bushy banks, only contains water in the monsoons. Pass several small nullas from Choubarce.</li> </ul>	
	Cross nulla	-					Always water Do. do		monsoons. Pass several small nullas from Choubaree. To the right a thick jungle which continues. 10 Sooee.	
	Sooee	8	61			····· · · · · · · · · · · · · · · · ·	4 Wells, 1 tank	32 Garrys	67 Houses, a small Fort on a hill N. of the village in ruins; the country now opens.	`, '

,	•		Dist	ances	-				
ivil Dis- ricts or Political uthority.	NAMES OF PLACES.	Míles.	Furlongs.	Miles.	Furlongs, ?	Road and Soil.	Water.	Supplies.	REMARKS.
, el constanta d'Anglé de Constanta	River, cross		11				Water in the rains		River 90 yards wide, and hard bed.
	Jeesra					1 · · · · · · · · · · · · · · · · · · ·	50 Wells, 4 tanks, 23 of the wells are brackish	26 Garrys 86 bullocks, no supplies except what are brought from Sha- poor and other Towns.	148 Houses on a rising ground, and has once been a larger place; encamping W.; the country near Jeesra is low and the Runn approaches it within a mile. Shapoor the capital of Waggur.
	Cross a small river to Raos, } 3 villages	6	ž				Water in rains, 4 wells 3 tanks	•	177 Houses in the 3 villages, country open all the way.
	Daoree	4	6}			• • • • • • • • • • • • • • • • • • • •			28 Houses, one or two small nullas on each side of it.
	Daisulpoor or Nuwagaom or Manhooa	4		14	7	Good road over a flat country, but flooded in rains, and then barely passable for wheel car- riages.	which is inside the vil-   age, all the wells are	moderate supplies grain	camping ground on all sides of it, it is situated
t in C	Enter on the Runn	1	4			Good in the dry season			It is impassable for carts in the wet season, but hard and good road in the dry.
gen	Leave the Runn	2							
A la:	Jattawarra	8	3			•••••	3 Wells, 2 tanks, 1 large, fails in February.	114 Garrys, 291 bullocks 19 shops.	278 Houses, and two small rivers on each side of it but dry; the country is bushy.
olitic	Darawa river	3	43			Stony	Water in rains		60 Yards wide, bed small stones, a torrent in rains.
Waggur Political Agent in Cutch.	Bheyla.	2	5}	12	63	Good road	60 wells, 20 kucha, 2 tanka and a river with a little water in it, but brackish. There is a large tank called Ragoosa 2 miles N. E. of Bheyla and close to the Runn. 25 of the 40 built wells con- tain good water.	42 shops, supplies are procurable from Guze- rat and Parkur, so that grain and ghee are to be had in abundance.	l very rocky, but dry in the fair weather. The Runn is about 2 miles distant to the North, across
,			-						The detachment of Artillery from Bhooj, with one 12 pounder howitzer and a six pounder, marched across from Bheyla to Kasba in Parkur, in 12 hours without hinderance, to join the Parkur Field Force, under Lieut. Col. Litchfield, 31st September 1832.
	Total		1	94	41		I	Į	September 1852.

(Signed) N. CAMPBELL, Major, Deputy Qr. Mr. Genl. of the Army.

•

# ( 39 · )

### ROUTE FROM BHEYLA IN WAGGUR (CUTCH,) THROUGH PARKUR TO BOYATRA ON THE LOONEE RIVER,

By Lieutenant J. HOLLAND, Deputy Assistant Quarter Master General.

General direction-N. E. by N. distances estimated by watch.

SEASON-DECEMBER 1829.

		· • • • • • • • • • • • • • • • • • • •	· · · · · ·		······································			
descrip-	Civil ties.		Dista	nces.				
Division of ter	Nearest Ch Authorities	NAMES OF OBJECTS.	Miles.	Furlongs.	Road and Soil.	Water.	Supplies.	R B M A R K S.
		Bheyla to S. Bank ) of Runn	2	••	Good cart road	Good, from tank & well.	Abundant	A considerable village, the Head Quarter of the Cutch out-posts on the Ruon.,
5	AGBNT IN CUTCH.	N. ditto ditto or S. )						The road across is seldom practica- ble for carts before January, at this time there was a thick crust of salt over the whole Kunn, and in some places it was rather muddy; the horses and laden camels and tattoos however, crossed with the greatest ease and at a smart pace. It is reckoned dangerous to cross here in the day time on account of the glare from the salt which is perfectly blinding.
	POLITICAL AGI	extremity of Par- kur	25	4	Ditto	•••••	•••••••••••	The Runn on the Cutch side has hardly any perceptible declivity, but on the Parkur side there is a bank of one or two feet.
	Por	Kasba	4	••	Ditto through level sandy country.	Moderate from 3 wells & pits in a small tank.	_	60 Houses. The country thus far is level, gererally covered with long grass and thin jungle: there are two tanks close to the right and left of the road quite dry at this time, but said in some seasons to retain water till March and April.
Þ	AT PALHURPORS.	Nuggur	6		Good foot path thro' a sandy & rocky soil.	4 wells and pits in a san- dy nulla.	shops.	Two roads lead from Kasha to Nug- gur, one round the right of the Kalinjur hills, the other between two portions of it, the former is the best and used by carts, the other is shorter and quite practi- cable for men and animals; it is also tolerably open, the hill on either side being 2 or 300 yards distant: after passing through, or round the flank of the hill, the road leads under its N. face to Nuggur, which contains about 250 houses, chiefly grass huts, and is surrounded by a dry thorn he dge. Nuggur is close under the hill. The country is generally level and sandy, covered with long grass and thin jungle, and partially culti- vated.
PARK	POLITICAL AGENT	∇eerawow	11	2	Good hard cart road.	A bundant from tank.	Moderate	The first 21 miles is bushy and slopes gradually down to a low ground partially under water in the mon- soon. About half way the road leads between some low ranges of rocky hills. by which it is a little confined; Under these hills on the right and left of the road are the small coolie villages of "Dingsee" and "Badrye." The road latterly passes round the left of a large swampy tank, about a mile long to the South of Veerawow.
*				-	·			Veerawow is the largest place in Parkur, and contains about 350 houses and a small ruined brick fort, it is surrounded by a dry thorn hedge and is on the verge of the sandy desert, the sand hills commencing close to it.

vil.			Dista	nces.				•
tion of Territory.	authorities.	NAMES OF PLACES.	Miles.	Furlongs.	Road and Soil.	Water.	Supplies.	REMARKS.
CUTCH.		Guddra	10	2	Good hard road some parts stony.		Scanty, 5 shops	Pass through the ruins of Pari Nuggur, close to Veerawow, th road lies through a tolerably leve and hard plain, with some culti vation and scattered jungle inter mixed and some rocky ground o the right hand, about half wa cross a uarrow inlet of the Run perfectly hard and dry; and from this to Guddra the Runn is close on the right. There is a sma coolie village with some wells o the right of the road; Guddra has about 100 houses, it belongs to the Thakoor of Peetapoor. A villag about 4 miles to the S.
REALDENT IN	$\sim$	Bakasir		2	The first six miles only passable for cart or guns.		None	The first 6 miles lies along the edg of the Runn and is occasionall intersected by portions of it, quit firm and dry From this the san hills commence, and continue t Bakasir they are high, close to gether, and the road is a constan succession of ascent and descen the sand however is not ver heavy; there is a great deal of gra and jungle; 24 miles from Gudd pass a small village or "wand called 'Dingasir' on the right band and at 12 miles pass through th deserted village of Bulgaum. Bu kasir is situated in a hollow su rounded by sand hills, it has bee a larger place and there is th remains of a small fort, at presen it does not contain 50 houses, an
T AJMERB.		Kijreearah	12	4	Heavy sand hills, not pas- sable for carts.	Moderate from pits.	None	out of 20 dependant villages in the vicinity no less than 16 are do serted. The Thakoor is a The wan Rajpoot under Scinde. The road for 94 miles is the same a described above, the sand hill then terminate abruptly on a leve and open plain (intersected be branches of the Loonee river, an subject to occasional inundation therefrom) called "Nueyar,"—he also commences the Joodpoor te ritory. The road through the Nueyar is level & good. A "wand with 2 or 3 small wells is passe on this road at 4 miles 3 furlough from Bakasir. 1 mile from Ki reeara cross a narrow dry chann in which the water of the Loone formerly ran. Kijreeara is a villag of 40 houses subject to the Ranna Soorachun under Joodpoor, it is a tuated on a branch of the Loone river (8 or 9 miles from its mouth) of
POLITICAL AGENT AT A	Ĭ	Boyatran ,,	5		Good cart road through level & open coun- try, swampy in monsoon.	Good from pits and tanks.	Moderate 20 shops.	<ul> <li>a slight eminence. The Loone here is about 50 yards wide, banl 10 feet deep, bed sandy, with sa water in pools</li> <li>6 Furlongs from Kijreeara croo Loonee river above described, ar at 14 mile cross another branch the same, 20 yards wide and sim lar in other respects ;—there are tw marshy pools near the road, Boya tra is a village of 150 houses of tolerable description, and has the ruins of a small brick Fort, it situated on the Eastermost branch of the Loonee, here 20 yards wide and similar to the branches beford described; like most villages on the Nueyar, Boyatra is situated on slight eminence and is liable to a similar to the ruine of solution with the solution.</li> </ul>

## (41)

The Route from Wow to Nuggar Parkur, given in page 64, Table No. 92 of the Quarter Master General's route, is very incorrect in distances,—it is the route (I believe,) pursued by Colonel Barclay's force, and the only road round the head of the Runn practicable for guns. I have corrected the distances according to the best of my judgment below.

.

		)is- :es à s		is- ices	
•	per	ook.	cor	rect- d.	
NAMES OF PLACES.	Miles.	Furlongs	Miles.	Furlongs	REMARKS.
Wow to Bulwuntree	19	• :	14	1	The route given in the book is by Dhaima, which is considerably the right hand, that measured by me is as follows : Wow to
-					Ms. fur. Bakree 5-31 40 houses, 5 months water in tank.
					Suffreea 2-3 20 do. 9 do. do. do.
					Tuddwa 3- 1 70 do. 8 do. do. do.
					Bulwuntree 3-31 50 do. 12 do. do. do.
					Total. 14 24
Boyatra	15		12		Pass Jorecallee half way, partly measured.
Nawapoora	3	4	3	4	By computation.
Farrejura.	13		10	••	Ditto ditto.
Guddra	23		18		Ditto ditto.
Veerawow	12		10	2	Measured.
Boodesir	10		8		
Nuggur	3		8	2	Partly measured.
Total.	98	4	79	2}	
					(Signed) J. HOLLAND,

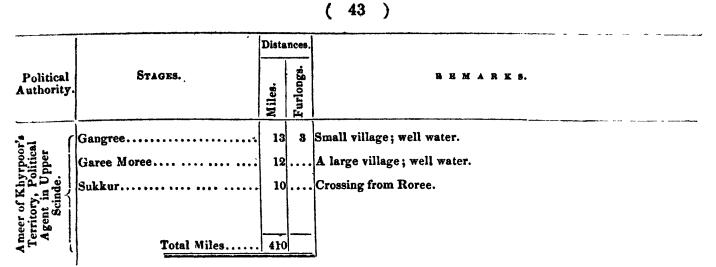
-------

D. A. Quarter Master General.

# (42)

### ROUTE FROM BHOOJ TO SUKKUR; Measured with Perambulator.

		Dista		
ical rity.	Stages.	Miles.	Furlongs.	BEMARKS.
	Вноој.		-	
ſ	Soomraseer	15		23 Wells ; at 8½ miles cross Karee river.
Jutch.	Bindiaro Waund	15		34 Wells and forage abundant. At 21 Miles enter a branch of the Runn, it is 4 miles broad.
u ↓ ii	Kaora	18	5	1 Tank and 4 wells, some supplies; at 91 miles enter the Puchun and Uglee waund, which has 25 wells.
Agent in Cutch.	Misree well one mile on the ) left of Droobana village §	6		A built well having abundance of water, and the last that is procur- able between Puchun and Scinde.
	Gainda Bate11 "	• • • •		No water, some grass.
	Ballyaree in Scinde. 18 6	29	6	A small village, supplies limited; well 16 feet deep, forage abundant. Troops marching from Misree well, should start so as to reach Ballyaree before Sun-rise.
lydera	Deepla	11	••••	60 Houses, 5 wells and a tank, some supplies; there is a mud Fort here garrisoned by 50 Beloochees.
ent at ]	Soomree Kooah	16	••••	Marsh and tank, no inhabitants; road very bad over a succession of sand hills.
tical Agent at llyderabad.	Wanga Bazaar	11	   	A fine piece of water here, the road is good after the first 5 miles, and the country flat.
1	Shah A'llum	13	2	Water and forage abundant, the road is intersected by water courses and much thick jungle, and in November 1840 was wet and marshy.
aba	Addooree	10	4	Water and forage plentiful, the road as in the last stage.
Hyder	Futtey-Alli	10	• • •	Water in a marsh 2 miles distant, and in some wells at 1 mile from this ground.
Political Agent at Hyderabad.	Goolam-Alli	12	• • • •	A tolerable sized village close to a canal. Water plentiful and forage for purchase; road good with the exception of a few deep water- courses.
ical	Augoo Manoo	12	• • • •	Water and forage plentiful, road as above.
t Polii	Alli Yar Tanda	15	7	Water and forage plentiful, road still intersected by deep water courses.
Assistant	Nusserpoor	8	1	Water and forage abundant, a respectable town, road had, country as above.
₽ Ţ	Shah-i-Kaut	14	.2	Water and forage abundant, country and road as above.
Hyde	Halla (old,) near a fine sheet of water	15	• • • •	Old and new Halla are 2 miles apart, encamp at old Halla; water and forage plentiful, the road still indifferent, over fields, embankments, and water courses.
Ameers at	Syudabad	11	2	A small village close to a large sheet of water, forage plentiful, road bad.
he Am	Sakerund	18	2	Small village as above, water and forage plentiful, road better with considerable jungle.
5	Dimor Kazey-Gote	19	3	Encamp S. E. of village, road good.
lerritories of the	Doulutpoor	18	5	Moderate village; water from wells, road very good, country more open.
۲. [	Morah	13	••••	A good village, wells; encamp west of the town, road bad.
ej (	Nowsharra	16	5	A large town with supplies and water, the road difficult.
	Kundeearah	1 1		A fine town with supplies; wells, road good after the 4th mile.
<u>" 1</u>	Khan-ke-Ban	10		A small village; wells, road indifferent for 6 miles, then good in the bed of a canal.
	Soobadeyra	12	2	A large town, well water, road bad.
	Korah	1		A good village, well water, road good.



N. B.—The above to Balliaree from Lt. Burnes; from Balliaree, is taken from Lt. Jacob, of the Artillerys' route of Oct. 1840, this route was compiled for the march of the 12th N. I. in 1841. (Signed) NEIL CAMPBELL, Lt. Col. Quarter Master General of the Army.

Political An-thority. Distances Furlong NAMES OF PLACES. REMARKS. Miles. A celebrated fort and town on the Western borders of the Thurr, though Omercote . . . celebrated fort and town on the Western borders of the Thurr, though of no great strength. Its population chiefly consists of Rajpoots the descendants of its former possessors, it fell into the possession of the Ameers of Scinde about 23 years ago. It is supposed to be the birth place of the Great Ukbar, and one of the strongholds of the Ameers; supplies abundant, water good from wells and tanks Its population numbers 2000 souls. Trade is extensively carried on with most parts of India and Sainda of India and Scinde. Small hamlet, 3 wells, water very brackish, no supplies, forage procura-ble, name of Thakoor Champa, direction East. Catarh .... 9 Small hamlet I well, water very brackish, like brine, servants all taken ill in consequence, myself likewise. Forage abundant, no supplies, Choteah..... 24 Khan, Hyderabad. name of Thakoor Buggu, direction nearly due East. A small hamlet, no supplies, no forage, several wells, good water on road from Choteah to Thurro-ke-par; pass at about 2 miles 3 or 4 wells brackish water; 3 miles beyond again, several wells, one of which has good water, the rest brackish. Thurro-ke-par..... 17 considerable town, Thakoor Conjee; Here terminates the territories of the Ameers East. Supplies; forage very scarce, but procurable in the cold season, water also very scarce, none in any quantity near the village, the people have to send 3 or 4 miles West for it. A well is being sunk, at present it is 180 feet deep, and they say, it will be 90 feet deeper before they come to water, and then uncertain if it will Guddra ..... N usseer Authorities, be sweet, Large village, supplies scanty, forage good and abundant, water plenti-ful and sweet; pass 2 wells both brackish. 6 Seyanee.... 18 Small village, no supplies, good forage and water, there is a spring of good water in the hill above Jessye. Jessye..... 9 4 Metree..... 7 2 Small hamlet, 1 well sweet water. Mahroong..... 2 7 Balmeer Camp ..... 5 4 Distance not measured, but calculated by watch and pace of the horse. Total Miles...... 104

ROUTE FROM OMERCOTE TO BALMEIR.

N. B.--The distance taken from the plan of a guide, who surveyed the roate in 1839, under Major LeMessurier's directions, 1171 miles.

Camp Balmeir, April 29th 1841.

(Signed) G. S. RAVENSCROFT, Lieut. 3rd L. Cavy. Commanding Squadron Balmeir.

### ( 44 )

ROUTE FROM HYDERABAD TO BALMEER, VIA OMERE	LOTE,
Measured with Perambulator in 1843, and is a correction of the distances given in the for	mer Route to
Omerkote, which was an estimated one.	~

		Dist	ances.	
	NAMES OF PLACES.	Miles.	Furlongs.	REMARKS.
   	IIyderabad	••••	••••	From the Fort.
	Jamhalla-ka-Tanda	12	••••	A town of 400 houses, supplies and water abundant. The Fulailee when crossed in October 1843 was dry, except where in parts deep poble of water remained, it has very steep banks of stiff clay, and a breadth of about 100 yards, and depth from 20 to 35 feet; passed between two gar dens, Meers Soobdars and Nusseer Khans, leaving Mahomed Khan' (Tora Tonda) 4 mile on left; partial cultivation, prevailing vegetation Tamarisk with Baubool trees, at 7 miles passed Dubba and Jeytea where the action of the 24th of March 1843 took place.
	Allyar-ka-Tanda	13	••••	This is a considerable place of about 16,000 inhabitants, and is the centra point of trade from Upper Scinde. Manvar Palee and the mouth of the Indus, Shah Mahomed the brother of Shere Mahomed, lived in a kind of Fort, on the east side of the village; water and supplies abundant the road nearly east. Country one wide plain, cultivated only near the village, and canals, passed several large canals all now dry, the village of Khanpoor and Tadjooor, at 7 miles, are the only ones of conse quence, cultivation entirely of Bajree and Cotton, Jowaree is as uncom mon here as Bajree is on the Indus.
	Меегроог	20	••••	A town as large as Allyar, and a good sized fort, which was the residenc of Shere Nahomed, it has been improved and rendered defensible b Captaio Jacob's Artillery; has one well, another is being dug; there is a fine mango tope under the walls of the fort, villages and cultivation are few, between Allyar and Meerpoor, and the soil is more of a sand nature, and much attention is not paid to Agriculture in the countr about it.
}	Cheylee	21		A small village of a dozen huts. See,
	Sahib-ka-Turr	17	••••	A small village no supplies. SMajor Le Messurier's route for a description of the country.
	Omerkote to Balmeer, vide	18		Omerkote is a good sized town, with a well supplied Bazaar, inhabitant principally Rajpoots; the fort which is situated west of the town on th banks of the Narra river, is an oblong square, the N. and S. side about 350 yards long, the E. and W. 250, but without buildings in th interior to shelter a garrison; a round solid tower in the centre, gives command of 35 feet. Omerkote lies 574 miles east of Meerpoor, th road is flat and uninteresting the whole way, with a good deal of jungle which in some parts is rather thick.
	Page 43 of the Routes in Scinde, printed in 1843	117	4	In the route from Omercots to Balmeer printed last year, 8 miles 8 fur longs have been omitted between Guddra and Teyonee,
	Total Miles	219	<u> </u>	

The above is principally from Captain McMudo's report of the march of the Army, dated May 1843.

•

(Signed) E. P. DELHOSTE, Captain, Acting Deputy Qr. Mr. General of the Army, Bombay,

#### (45)

#### ROUTE FROM HYDERABAD TO KHYRPOOR, ROREE AND SUKKUR DIRECT, MEASURED WITH PERAMBULATOR.

ritie		Dista	inces.	
Civil Authorities.	Stages,	Miles.	Furlongs.	REMARKS.
	Hyderabad	••••		From the fort.
	Kattree	8	••••	Kattree is 10 miles 5 furlongs from the Residency direct, cro the Fulailee river to this place; water from the river and cucha wells; near this village the Battle of Meanee was foug on the 17th February 1843.
	Muttaree	10	••••	A large town about 13 mile from the Indus, water from 20 kutc wells and a dund 3 mile S. W. of the town; supplies plentifi forage and curby abundant.
	Saekat or Shah-i-Khaut 5 3	••••		200 Houses, 15 shops, I well, supplies abundant. This is the poi where the routes from Nuggur Parkur, Bhooj, &c. join th from Hyderabad going north-ward to Roree &c.
	Khebur or Keybur		}····	400 Houses, 30 shops, 3 wells.
	Sallarah		<u> </u>	A town of about 500 houses, about 31 miles from the Indus.
	Nowa Halla5 "	18	<b> .</b>	20 Shops, 2 wells.
	Syudabad	11	21	15 Shops, 1 Pucka well, and inlet from the Indus.
	Sukkurund	15		15 Shops, 1 Pucka well and Dund, this place is 12 miles from t Indus.
	Kazee-ke-gote or Dim	17	6	Dund and wells, supplies procurable.
	Dowlutpoor	16	8	Tank and wells, supplies abundant.
	Marrow	11	7	60 Shops, 6 Pueka wells, do. do.
	Suddooja	8	<b>]</b>	4 Wells, supplies procurable.
	Nowsharra	8		50 Shops, 6 Pucka wells.
	Beeryah	7		Tanks and wells, supplies.
	Kundiara	. 9	3	Wells, supplies procurable.
	Khan ke Bann	. 10	7	20 Shops, 20 wells.
	Sobey-ka-Deyrah	. 12	2	20 Shops, 15 wells.
	Koreh	. 10		20 Shops, 20 wells. Koreh is about 18 miles from Khyrpo
	Garee	. 13	3	5 Shops, 3 Pucka wells, this place is laid down about 7 m west of Khyrpoor in Lieut. Jacob's protraction.
	Garee Moree	. 12		1 Shop, 6 Pucka wells.
	Roree	. 8		<u> </u>
	Sukkur camp	208 2		
	Total	201	4	ł

N.B. The above is compiled from the routes and surveys of Captain DelHoste, Acting Deputy Quarter Master General of the Army; Captain McMurdo's of February 1843, as far as Kundiara, where his route diverges to Deejee Kote from Kundiara to Roree from Lieutenant Jacob of the Artillery. For a more particular description of the stages, see those routes, page 46 and the route from Ahmedabad to Roree.

(Signed) E. DEL HOSTE, Acting Deputy Quarter Master General of the Army.

Qr. Mr. Genl. Office Bombay, 29th February 1844.

.

.

.

# (46)

### ROUTE FROM ROREE IN UPPER SCINDE ON THE LEFT BANK OF THE INDUS TO HYDERABAD.

Viå Khyrpoor and Deejee-kote, marched by the Head Quarters, Scinde and Beloochistan, Measured

with Perambulator.

	D	istanc	:es.	
NAMES OF PLACES.	Miles.	Furlongs.	Yards.	REMARKS.
From Roree to Nusseer Khan's Kote	8	1	• .	Camp near Puttree, 2 miles 2 furlongs south of Roree, to Nusseer Khan Kote, runs for § of a mile over sand hills, heavy for guns &c., jungle the commences through which a good road runs, to within a few miles fro Nusseer Khan's Kote, when it is crossed by several nullas and wate courses; the country is well cultivated, several good wells in the vicinity supplies abundant; there is a fort here belonging to Meer Nusseer Kha of Khyrpoor, under the walls of which is the village of Mungree surround ed by a ditch,
Khanpoor,	11	4		Road excellent. The country is not so well cultivated as would be expected from the fine nature of the soil, which produces when cultivated abundant supplies of grain; there are salt pits on the route from Nusseer Khan Kote to Khanpoor, vid Kungree, distance 8 miles 6 furlongs, road good cultivation from Nusseer Khan's Kote to the village of Kungree, who the country becomes one wide and neglected plain, 8 or 10 wells of wate supplies abundant.
Degee Kote	10	7	••••	At Degee there is a fort on a hill belonging to Meer Alli Moorad, it is con manded by a hill in its vicinity; road good, the country is highly cultiva ed, with rich soil, the cultivation is carried on to Degee and partial round it; water and supplies abundant.
Peer Abboo Bukkur	8	3		Road good, there is one Pucka well and another about 4 of a mile to t south with good water. In the vicinity of the camp which is abou mile south of the village, there are 9 pucka wells, curby and grain abundance.
<b>A</b> lie-ka-Tanda	15	3		The road lies principally over a firm plain of clay soil which forms a go road; cultivation scanty, soil clay and sand, abundant supply of wa from 7 pucka wells in the vicinity, 2 pools of water near, and one go tank 1 mile and $\frac{1}{2}$ to the north east of the village, 42 Banian shops.
Belleanee	10	••••		Belleanee is a good sized town, well built houses; 2 miles to the west is an ther town called Halleanee the same size, there is a handsome well bu Mosque about midway between the two places; road principally la through jungle, but is good, the country about the towns only is cultive ed, the soil is rich and fertile; there are 6 pucka wells in the vicinity Belleanee and a large tank of good water to the eastward of the to about $\frac{1}{2}$ a mile, grain and forage in abundance and other supplies proc rable.
Kundiarra	9	2	••••	Good road the whole way over a level plain, 4 miles from Belleanee cul vation commences and is carried on with more vigour to Kundiarra, a ri low soil; an abundant supply of water is procured from 8 pucka wells in a about the town; grain, forage and other supplies are procurable; Kundia , is a clean and good sized town.
Beeryah	9	3	• • • •	The road is good, but crossed by several water courses and nullas, round t villages the country is well cultivated, every where else there is lo jungle, though the soil is rich and fertile; there are 4 pocka wells and small tank in the town, 4 other pucka wells in the vicinity afford an abu dant supply; forage, grain, &c., plentiful. Beeryah is a well built neat tow not so large as Kundiara.
Nowshara	7	••••	ł	Good level road, the country generally well cultivated, the soil rich and pr ductive, canals and water courses intersect the country, and afford amp means for irrigation. Water is plentiful in 5 pucka wells in the vicini and four within the town, supplies plentiful. The town is situated on rising ground surrounded by a half filled up ditch containing some sta nant pools of rain water, there is a good bazaar.
Suddooja	8		••••	Road good, the country is generally well cultivated, soil productive, wat from four pucka wells, supplies procurable. Curby and camels fora plentiful.
Murrow,,,,,	8	 		Road good, crossed by several nullas, after 4 miles thick jungle con mences, for about 2 miles afterwards road open and good, country generally cultivated, water from 15 wells pucks in town, supplies of kinds procurable.
Dowlutpoor,	n	7	180	Road good, crossed by several nullas, water to be found in a Dund or Lake the west of Dowlutpoor about 1 mile, cultivation around the count supplies plentiful, forage for camels and curby for horses.
Kazee-ka-Gote	16	1	80	Road good, crossed by several small nullas, the country is well cultivate water from 2 pucka wells and in a dund, supplies procurable, forage f camels and curby for horses.

( 47 )

- <u>ماریخ میروند می</u> روند ۲	I	Distan	ces.	· · · · · · · · · · · · · · · · · · ·
NAMES OF PLACES.	Miles,	Furlongs.	Yards.	REMARES.
Suckerund	17	6	1	Road good, water in dund, country is well cultivated, supplies plentiful of every kind, forage for camels and eurby for horses in abundance; cross a dry river called Ren 11 miles from Kyjee-ka-gote, a tank of water, about 8 furlongs on the south of the same river; a fort is situated about 21 miles from the same river, direction east about 31 furlongs
Syudabad	15			Road good, crossed by several nullas, water to be found in Dund and 2 pucka wells; cultivation around the country, supplies plentiful, forage for camels and curby for horses.
Nowa Halla	11	2	110	Road good, crossed by several nullas, water from 10 pucka wells, supplies plentiful, country well cultivated, forage for camels and curby for horses.
Muttaree	18	••••	••••	Road good, crossed by several nullas, water from 20 kutcha wells, and in a Dund about 1 mile S. W. of the town; country is generally cultivated, supplies plentiful, forage and curby in abundance; Muttaree is a good sized town.
Kattree	10	••••	••••	Road good crossed by two large nullas, water from Fulailee river and 4 wells cutcha near the village. The battle with the Ameers took place at this village on the 17th February 1843, encamping ground on the other side of the Fulailee river.
Camp near Hyderabad	10	5	••••	The Capital of Scinde.
Total Miles	216	4	30	(Signed) W. McMURDO, Capt. Actg. Assist. Qr. Mr. Genl.

#### ROUTE FROM HYDERABAD TO KHYRPOOR. COMMENCING 19TH FEBRUARY 1832.

Furnished by Lieut. DELHOSTE, of the Scinde Mission from a Journal, distances estimated.

.

		1	Dist	ances	•			
Civil Dis- tricts or Political Authority.	NAMES OF PLACES.	Miles.	Furlongs.	Miles.	Furlongs	Water.	No. of Shops.	REMARKS.
	Hyderabad to a cross ) the Fulailee	7	.,					After the 1st mile the road runs through low jungle, apparently a Shikargah, the Fulailee here is 80 yards broad, and 3 feet deep.
	Doosman Boodanee	7		14		Wells, very scarce	•••••	Small village, the road from the Fulailee through highly cultivated country.
ade.	Muttarce	6	••••	••••		• • • • • • • • • • • • • • • • • • • •		A large town about $\frac{4}{5}$ of a mile from the Indus, the road narrow and winding through thick jungle, cultivation near the village.
Ameers of Scinde.	Jekra-ka-Gote	5	4	11	4	Do. do	•••••	A village of 20 huts, the road winding and narrow through thick jungle.
eers	Sallarah.	6	4			********		500 Houses, ‡ mile from the Indus.
Am	Gotana	1	4	••••	. <b></b>	•••••	• • • • • • • •	Small village on the bank of the Indus, which is 14 mile broad here.
	Cross a deep water course	1	4					-
	HALLA	4		18	4	Abundant	Bazaar	A large town, country flat, soil a rich clay, a good deal of rain during the last two hours of the day.
•	A Syude Tandah			8	••••	Wells and wa- ter course		Road through a wild uncultivated country, quite level, covered with Bauble jungle, passed one faqueers hut.
	LIMBA-KA-KHOMB	••••	••••	12	••••	Do. do	20	300 Houses, cross a deep water course South of Khomb, the road and country as abovementioned, travellers should pro- vide supplies here, as there are none pro- curable until reaching Lalloo.

			Dis	itance	es.			
Civil Dis- tricts or Political Authority.	NAMES OF PLACES.	Miles.	Furlongs.	Stag	Furlongs	Water	No. of shops.	REMARKS.
	Syud-KA-Chir		••	8		Water course	2	100 Houses, the rain came down in tor rents, and continued all night.
۰.	NUWAUB-SHAH-KA- } Gote	•••		10		Wells		100 Houses, this place is considerably or of the direct road to the eastward; as deep water course lay in the direct wa which we could not cross, road throug thick jungle, slippery and dangerous from rain.
	Faqueer-ka-Kooah	4	••	• • • •				About 20 huts.
	Kotree	21	_	25	••	3 or 4 Wells of brackish water.		Merely a few sheds or huts, the ros through a miserable deserted country passing two tombs only.
Meer	Bindey	8	4	••••		2 Do. do	<b>.</b>	A few huts.
Meer Roos- tam.	Lalloo	18		26	4	*****	1	Ditto, the shop has generally a large su ply of grain; passed a small mud fo near Lalloo, now abandoned.
	Beloochee-ka-Gote	4	4	••••				Small place.
•	CHANG		4	8		Some tolerable wells,	) 	40 Houses, the road similar to that abo described, the whole country from N waub-Shah-ka-Gote to Chang, may termed a desert, the only inhabit places being those named, and duri the hot season, even these would deserted for a want of water.
	Cross a deep water- course at Pinjaree Daree	7	4	••••	• , • •	Water course	2 or 3	Called Meer-wah-cut from the Ind the road the first 8 miles through Tan risk jungle, afterwards through cultiv ed fields.
	Khandearah	6	4	14		Some good wells.	l or 2 tolerable.	100 Houses, road for most part throu cultivated fields.
	Butchrar	6	4	• • • •	<b> </b>	Wells	1 or 2	Situated in thick Tamarisk jungle.
	Lodhu	7	4	14		••••••		Road through jungle and patches of cul vation.
	Снадоан	12	••	12	••••	Abundant	•••••	Road as above.
	Chadoah to Khyrpoor .		••			••••••	••••	The road winding, country more san producing scarcely any thing but jung plants; passed Bejee Fort at 11 mill situated in a small range of hills abo 3 miles to the right.
	Total			185	4			

### ( 49 )

### ROUTE FROM HYDERABAD TO SÜKKUR, VIA BYRANEE, SUNJOORA AND SHAHPOOR.

By CAPT. CURTIS, 1st Light Cavalry, in the month of September 1840. - distances estimated.

	×	ä		·	1	auces			
		al la	Obje	ects.	Sta	ges.	To	ta]. 7-10 <sup></sup>	
Date.	Овјвств.	General rection.	Miles.	Furlongs	Miles.	Furlongs	Miles.	Furlongs	REMARKS.
1840.	From Lines, Hyderabad.	1	1			)			
4th Feb.	Dund	· <b>] • • • •</b> • • • • •	1	1	<b> ····</b>	••	] 1	1	Broken kutcha Bridge.
		ł					ļ		Ditte ditto three yards Broad.
				1	¦		1	2	A dund running on the right of the road.
	Shah Mucki		1	1	 		2	3	ao Houses, Facqeers, no shops; there is a dur and a bridge.
	Hyderabad Fort			3			2	6	On the right side the Fort, on the left a larg tank, or swamp.
	Ditto Town			8			3	1	Tombs on the left
	Ditto Gate			1	<b> </b>		3	2	
	Unadad Khan-ka-Tanda.			6	<b> .</b>		4		A village, at the commencement of which the
									is a pucka bridge, dund 10 yards broad, the middle of the Tanda there is a small dund with a kutcha bridge
	Ismael Shah-ka-Tanda			5	<b> </b> .		4	5	Large village, 300 houses, and 50 or 60 Shops.
				2	••••	••••	4	7	Fulailee on the right.
	Dund			4	<b> </b>		5	3	Pucka bridge over a dund 12 yards.
	Dund		1.	••••	····		6	3	2 Yards wide, I furlong on the left there is dog kennel belonging to the Ameers.
•	Dund		. <b></b> .	6			7	1	Old 1 dry, about 20 yards broad, on the left small village 12 houses, 1 furlong.
	Dund		2	3	••••	<b></b>	9	4	Bridge kutcha, 3 yards broad, Bajree cultiv tion on both sides, soil sandy.
	Gunpoor-ka-Gote		1	2	••••	••••	10	6	Meer Mahomed's; 40 houses, a few fields; yards in front of the village a small dund, i bridge.
	Dund	•	1	1	,. <b>.</b> .		n	7	Without a bridge; 6 yards, a village called Re teree, 30 houses, 2 sbops, 1 furlong rig Meer Nusseer Khan's.
	Hunting Boxes	•	,	2		••••	12	1	2-On the right Meer Nusseer's, on the la Meer Noor Mahomed's, road runs betwe 2 Shikarghs.
	Dund			1		••••	12	ą	Bridge 4 yards, and 20 yards, on another due on which a bridge.
	Dund	•••••	4	••••		  •···	16	2	Dund and no bridge, on the left Shikarg hedge.
	Nowbehr	,	2	7	<b> </b> ,		19	1	Ferry over the Fulailee, on the left of the ro large village, 100 houses, 4 shops.
	Gulleah	•	1		<b>.</b>		20	1	On the left of the road large village, 100 house 5 shops, large Musjeed.
	Ferry	,,	ļ	2	••••	••••	20	8	Across the Fulailee, on the other side a Sl kargah of Meer Noor Mahomed's.
	Dost Mahomed Bud- } hance-ka-Gote	N, 20 E.	••••	7			21	2	Camp, village a little to the South of cam 50 houses, 7 shops; on the bank of the Fula lee got every thing, Flour 8 seers, Bajree Pahtees; Meer Nusseer's;-Halt.
th Feb.	Dund	N. 25 E.		7		   	22,	1	Persian water wheels, a bridge, on the left small Mohanee village, 10 houses, road ru round the village.
	Dund	N. 10 E.	1	<b> </b>	••••	••••	23	1	24 Yards across 4 to 5 deep, a boat; a villa about 2 furlongs on the left; Boat.

( 50 )

	1	<u> </u>			Dis	tances		;; 	A general and a second and a second and a second and a second a second a second a second a second a second a se
		Ä.	·Obj	ecta.	Sta	ges.	Tot	al.	
Date.	Objects,	General Di- rection.	Miles.	Furlongs	Miles.	Furlongs	Miles.	Furlongs	REMARES.
1840, 6th Feb.	Mehunee-ka-Gote	N. 5 E.		}			23	1	On the left, 15 houses, fields.
	Dund			3			23	5	3 Yards, without a bridge.
			L	1		••••	24	<b>.6</b>	2 Furlongs on the left a burying ground 20 yards beyond a village; Sahib Summa, 50 houses, I Musjeed pucka i furlong right 1 shop.
	Dund		••••	1			24	7	3 Yards, bridge kutcha.
		N.	••••	3	••••		25	2	2 Furlongs right, the grave of Shah Rookeen, Ooddeen, and Golam Unbee and Hoshun.
	Matara			1	4	1	25	3	Camp I furlong to the left, belongs to Syuds together with 30 other villages, 1500 houses, 50 shops, dund and a pucka well, water all good, Bajree, Peas, Wheat and Cotton; 1800 yards off, Mosques, I built by Morad Ali Khan 30 years ago, Meer Nusseer's property, Ryots not contented, got every thing; Bajree 22 Pahtees, Flour 8 seers.
7th Feb.	Burial Ground	N. 20 E.	1	5			27		Right Fields.
		N. 35 E.	1		[		28		
	Trund	N. 40 E.		8			28	3	4 Yards, wheels, bridge, Juwar fields.
	Dund	····	• • • •	5		••••	29	••••	Cutcha bridge, 4 yards on the left Makun Shah's Gote, 40 houses; Bauble trees and on the right Kareels, (wild Capers) and Madars.
	Dund		1	2			30	2	Bridge 4 yards.
	Dund	•••••	••••	- 1	••••		30	3	20 Yards broad, 9 feet deep, Ferry, 1 Bost; on the left a tank north of the dund; went 2 furlongs to the right but found no ford; river seems decreasing fast, a village 4 furlongs to north, 4 furlongs on the left a village Mow- jo-Dehra, Meer Mahomed Khan's; 200 houses, 10 shops, get every thing, Baubles, and Madars a milky plant.
	Dund		••••	11	••••	••••	30	- 43	3 Yards, bridge.
		N. 15 E.		1			30	5	Madars.
		N. 50 E.		4		••••	31	1	Soil sandy, Madars, &c.
		N. 20 E.		2		••••	31	3	
	Sichat or Shah-i-Khaut			4	• • • •	•• • •	31	7	Went through it. 14 furlong long, Meer Ma- homed Khan's; 200 houses, 20 shops, 2 Mus- jeeds, dund water, river 3 coss on the left; on the left a swamp, 4 furlongs west Gote Put- ab large village 2 Shikargahs near it, 1 Meer Mahomed Khan's and 1 Meer Nusseer Khan's.
	Dund	·		5	<b> .</b>	<b>{</b>	32	4	Ferry, 2 Boats, 20 yards, 9 feet deep.
		N. 20W.	<b></b>	1			\$2	5	Madars.
	Dund	N. 30W.	••••	6			33		Bridge dry, on its left 2 Ryots houses, on the right Madars.
	Mahar	N. 5 E.	••••	1			33	4	On the left 200 houses, 30 shops, Meer Nusseer Khan's 2 Musjeeds, 1 Temple; extraordinary straight enclosures like camp compounds, are the characteristic of this village, every thing to be got.
	Keyberee	N. 5 W.	<b></b> .	5	•••	••••	34	1	MeerWullee Mahomed's, 300 houses 2 Musjeeds, 30 shops, 3 Temples.
	Dund	N. 15 W.		1	<b></b> .	[	34	13	Bridge 5 yards.
	•			1	8	71	34	2]	Camp, water 1 furlong to the east of Camp,
9th Feb.	Dund.,	Е,	!	1		••••	34	31	got every thing, 24 Pathees Bajree ;-Halt.

					Dis	tances	•		
		Di- Di-	Ohj	eets.	Ste	ges.	Tot	al.	
Date.	OBJECTS.	General D rection.	Miles.	Furlongs	Miles.	Furlongs	Miles.	Furlongs	RRMARKS.
1840. h Feb.	Rora-jo-Gote	N. 70 E.	1				85		Right, Meer Nusseer's, 30 houses, on right Ku reels on the left fields ; sandy but hard roa
	,	N. 30 E.		6	<u>}</u>		86	14	Kyr and Kureels.
	Dund	N. 70E.	1	6	<b> </b>	<b> </b>	37	71	Old and dry, Baubles and Kureels.
	Dund	E.	<b> </b> .	5	ļ	]	38	4}	Dry, on the right and left fields.
	Dand	N. 38 E.		5)		<b>.</b> .	89	2	Wheel, 4 yards, bridge.
	Beloochoka-ùote		••••	1]	••••	••••	89	3}	On the left 1 furlong, 40 houses, 2 shops, large Temple, fields.
	Dund Anne Contraction	• • • • • • • • •		6}			40	2	Bridge 3 yards.
	Lalloo Dehra	- -	••••	3		••••	40	21	Go through the centre, large village, 1 houses, 15 shops, pucka Musjeed 2 kutcha, gardens on the right in which there i Temple of Lalloo Lehra; he was buried ali many years ago.
	Dund	••••		1		<b>{</b>	40 -	31	No bridge, mud 4 yards wide.
		N. 20 E.	¦	8			40	61	Right fields.
	Gote Goorgaun	****	1	3		••••	42	13	Right 40 houses, 1 Musjeed, fields near it, the left of road a dry Meidan.
		E.	1	3	[···•		43	41	Right Bajree fields.
		N. 20 E.	<b>]</b>	6	[		44	21/2	Jungle.
	Dund	N. 40 E.		5		••••	45	71	On the east of this dund the country is inhab ed by 6 or 7000 Murrees, and is Meer So dah's; 12 yards 6 feet deep, there is a Mut Ferry; on this side is the village of Met Nudamanee, Hyder Khan's, a relation Meer Sobdah's; pretty canal, fields, 20 hous: 1 shop, 1 Musjeed, every thing in proportio swam the horses.
		• • • • • • • • •	. <b>.</b> .	3		• - • •	46	21	Sand hills small for 11 miles, good road.
	Adam Khan-ka-Tanda	··· ···	1	7		<b></b> ,	48	13	Meer Sobdah's, 1200 houses, 150 shops, 1 M jeed pucka, 3 pucka wells, 12 kutcha.
	· · ·		••••	2	<b> </b> .		48	8]	2 Feet long, country jungley.
			2	••••	]····	••••	50		Road sandy and bad, bushes, a large sand hill on the right about 4 or 5 yards high.
			<b> </b> ,.	8	••••	]••••	50		Tamerisk.
		• • • • • • • • • •	• • • •	6	••••		51	43	Country low like the bed of a former river, & S. Tamerisk thick and other jungle.
			1	4	<b> .</b>	••••	52	81	Thin jungle.
	Shea Khan Jaffer Khan } ka-Tanda}	••••••••	••••	3		• • • •	53	3 <u>1</u>	On the left a fort, 100 houses, 20 shops, 1 kutch Musjeed, Shere Mahomed Khan's Lushku here 2 Elephants; water from 5 wells kutch not good water.
	Dund	••••	3	i	••••	••••	56	41	20 or 25 Yards, dry, but used in the time Somrah and Kalo Ras; Indus 10 coss off, culture, a flat country formerly all cultivate
5	Camp	•••	1	5.	23	7	58	11	On the S. E. of the road, there are 2 wells ne a large Bauble tree, water not very good, re water to the northward a few hundr yards, the Village of Beyram-ka-gote, w 2 furlongs, to the N.E., there was every thin but curby was dear.
ì	Beyrance	N. 20 E.		2	••••	••••	58	3)	Meer Sobdar's 150 honses, 30 shops 1 Musjee 2 Temples, 3 kutcha wells, outside the villa to the East of the road is a small tank, dir water.

		Di-		س میںسیس	Dis	t ance	8. 		
		U D.	Obj	jects.	Ste	ges.	To	tal.	
Date.	Objects.	General Di rection.	Miles.	Furlongs	Miles.	Furlongs	Miles.	Furlongs	REMARKS.
1840. 9th Feb	Dry Tank		3	1			61		Left, to this jungle.
a Lev.	1 -	N. 20 W	1	7			63	3]	Dry, 1 mile on the right a village in Bauble trees, of the Kallovees.
	Į.			1			63	4}	Left Fields.
	Dund			4			64 <sup>.</sup>		No bridge, 4 yards, 2 feet water. Fields on both sides.
		• • • • • • • • •		4			64	43	Fields,
	Dund	N 20W.		1			64	5;	2 Yards, 1 foot water. On the right Mussulman graves of old date.
	Dund	• • • • • • • • • • • • • • • • • • •	<b> </b>	• 4	<b> .</b> :	<b> </b>	65	13	Bridge broken. 4 yards, 2 feet water.
	Ruins of a Town,		••••	1	•••••	••••	65	2]	Right Lodar Brahmin-ka-shehr very large and all pucka houses, the foundations of which are to be traced for 2 miles, was destroyed in war in the time of Alla Ooddeen. and the cause of the destruction is attributed to the Brahmin King despoiling his female subjects of their virginities, and that for this the town was turned Topsy Turvy. There are a few cultivators houses on the side of the ruins.
	Dund		1	4	<b> </b>		66	61	3 Yards broad, 1 yard high, water.
	Dund	N. 40 W		6		••••	67	-	Dried in the last 4 Days.
	Kehra Kullavee-ka-gote		••••	4	9	7	68	ł	Camp 11 furlong, Wheat, Bagree 16 Pahtee, curby cheap, water from a good tank a few yards from Camp, dunds about the village
lth Feb.	Dund			5	•		68	51	3 Yards broad, 11 furlong water, right culti- vation.
	Dund	N. 30 E.	••••	6	]		69	81	Right 1 furlong, Talpoor Kummer-ka-gote 15 houses; fields, Tobacco and Grain.
١	Ruins of a Village	••••••	1	   • • • •		,	70	81	Seems to have been pucka; on the left 4 furlongs a village with trees and fields, and also field on the left, and on the right low sand humps
	Graves	 •••••	ı	<b> </b> ,			71	31	Mussulmans; on either side fields.
	Dund			4			71	71	10 Yards, 4 feet high, no bridge.
			••••	,3			72	<u>2</u> ]	Fields Juwar, Bajree, Till, Tobacco; a village f furlong, Fakir Ka-Gote Boh'ra, Meer Sob- dar's, large village, Dund dry and bridge t yards long, 30 houses, 2 shops, every thing in proportion.
	Dund		1		  ••••		73	21	Dry lately, fields.
		N, 20 E.	2	3			75	53	Meidan.
		N. 40 W	••••	1		•••	75	6}	Ditto changes among hills.
		N. 10 Ę.	2	2	••••	<b> </b> ,	78	4	
	Sunjoora	• • • • • • • • •	<b></b> .	4	••••	<b> </b>	78	-	Camp 1 furlong in advance.
	Сатр	N. W.		1	<b>10</b>	4		5 <u>}</u>	1 Tank, 1 well in the town, 203 kutcha out-side Meer Sobadah's, 50 houses, 15 shops, 1 Musjeed 1 Pagoda, has formerly been a much larger place, no cultivation round it. Bajree 15 Pah- tees, Juar 16, Rice, Ata 11 seers, they said there was no curby, but we got as much as we required; very hot, a fearful dust storm and rain in the afternoon.
12th Feb.	Tank	.,	4	3	  ••••		83	1	Of rain water, large thorny Mimosaa abou
			1	ł			•	ľ.	here. Of earth, running cast and west.
	a		}	1	1	{	1		÷

•		۾ آ	05	ects.	Su	iges.	To	tal.	
Date.	OBJECTS.	General Di- rection.		Furlongs		Furlongs	l si	Furlongs	REMARKS.
		6	Miles.	Fur	M lies.	Fur	Miles.	Fur	
1840. 12th Feb.		N. 40 W		3			83	3}	Baubles along the whole road and Kareels.
	A Bund	ł	}	1			83		With a ditch on the north side.
	Ruins of a Village			8		ł	84	11	
	Ditto			2		<b>.</b> .	84	8}	
	Dund	N. 40 W	1			[	85	1	Dry 3 yards, a little rain water.
	Bund			1			85	l	Jungle.
	Dund			1			86	}	Dry, of, the, Kaloras.
	Shepherd's hut			8		  ••••	86	8}	40 Yards right of river, and a dry dund crosse
				0			86	51	here.
		N. 70 W	•= ••	l i	••••	1	86	71	Right Bajree, left Cotton
	Ruins of a Village				••••		87		
	rums of a vinage				••••		87	(	A large ruin 2 furlongs long. Tamerisk jungle.
	Band	N 40 W		1	••••		87	31	<b>-</b> ,
	Dund.			1			87		Old, dry, 2 yards,
		••••		ļ	••••			1	Right fields, left Tamerisk and Kareels.
	-	N. 30 W			• • • •	1	88	1	Leit Bajree, village right 4 furlongs.
	Moolun-ja-Gote	1		1		1	89	ŧ .	50 Houses, 2 shops, great cultivation, drin
	······································	110 EU 11		ľ.	••••			2	dund water.
	Dund	N. 30 W		1	••••	   	89	11	10 Yards, 2 feet water, east and west.
	Mussulman's Graves	• • • • • • • • •		2	• • • •	••••	89	3}	Right.
	Dund	• • • • • • • •	,	6	••••	••••	90	11	Old, dry, Kareels.
	Ruins of Village		••••	4		' <b></b> . }	90	5]	_
		,,		1		! !	90	6}	Ruins on the left bearing S. 70 W.
	Ditto	N. 60 W		7	••••	••••	91	51	Ditto bearing South 20 W.
	Ruins of the Kila of Shahpoor	•	• • • • •	1	••••	••••	91	6 <u>1</u>	Right wall 14 furlong long, on the left we signs of a former village.
		N. 20 W		8j	ļ		92	1	Fields; in vicinity of Shahpoor, the encampin ground was long 2 furlongs north.
	Shahpoor,	,		2	<b> </b>	••••	92	8	
		N.	<b> </b> ,	2	<b></b>	<b> .</b>	92	5	
	Camp	N. 20 W		Ź	14	11	92	7	Crossing a dund running W. and E. along the side of the village.
	•								400 Houses, 40 shops, 2 Musjeeds, 2 Pagod Meer Rustum Khan's; 16 Pahtees Joare Bajree 15, Ata 9 seers, curby cheap, wate dund, and when the dund dries they d kutcha wells.
	Dund	N, 40 W				   •	93	7	Dry, large 5 yards.
-	•	N. 30 W	1	1		••••	95		Jungle.
,	Mohanah-ka-Gote.,,, .,	, , , ,		4		••••	95	4	On the right, 7 or 8 huts.
	Dund, ,, ,, ,,,,		<b> </b>	4			90		Dry 5 yards.
	Dund,				. ,	••••	96	2	Dry, left a cotton field.
*	Maroo-ka-Gote				i		1	6	10 Houses on the right.

. . .

(54)

		ä.		ects.	Sta	ges.	Tot	tal.	
Date.	OBJECTS.	eneral rection.			-				REMARKS.
		General rection	Miles.	Furlongs	Miles.	Furlongs	Miles.	Furlongs	· · · · · · · · · · · · · · · · · · ·
1840. 12th Feb.	Dund			2			97		Dry 4 yards.
	Jooned Keria-ka-Gote			2			97	2	15 Houses.
	Dund			2	1		<b>9</b> 9	3	Old and almost filled up.
	Dund	• • • • • • • • •		3		. 	99	6	A bank across it, dry; Tamerisks and Kareels
•	Dund	N. 10 W	1	3		••••	101	1	Dry, Jam wah to this Rustum Khan's, th Dund is 12 yards wide, and seems to be in th bed of a former river; to this ground ston but hence becomes sandy.
	Dund	N. 20 W	1	6			102	7	Old, Dry, jungle, sand.
		N. 10 W	2	5			105	4	Jungle.
	Wahur Summee-ka-Gote.		2	4			108		10 Houses, wells ; fields right and left.
	Bawana-ka-Gote	N. 40 W	1	7		••••	109	7	1 Shop, 20 houses, a small supply of ever thing.
		w.		2	••••		110	1	Fields right, jungle left.
		N. 40 W	••••	5		} <i>.</i>	110	6	
			}····	13	••••	••••	110	71	Mobarik-wah, narrow but deep, fields; on th left, south of the dund a small village with houses.
	Dund	N. 50 W	•	3}		ļ	111	8	Dry.
	Dund	N. 70 W		4		••••	111	7	Dry, Kooshal-ka-Gote 7 or 8 houses, on the left 2 furlongs, fields about the viliage.
		w.	1	2					Right 2 furlongs, a Mussulman tomb, large an conspicuous.
		1		1		i	}		Dry, a large Tope of Tamerisks.
			1					1	Dense jungle.
	· ·				ļ			1	6 Shops 40 houses, I Musjeed, 2 kutcha well. Meer Noor Mahomed.
	Dund			1	1	1	1		
	Dund	1	1	1	1	1	1 1		Dry.
	Fakir-ka-Koen	••••	{····	3		••••		6	15 Houses, 1 Musjeed, 2 shops, 2 kutcha well scattered.
	Dund	N. 40 W	1	2			119		Dry, a large Peelew tree on each side of when the road passes, the Dund is large from of Kaloras times, and propably a bridge was this place, Peelews.
	Jut-ka-Gote		1	3	••••	]	120	31	Camel herd's village, 10 houses.
	Dund		1	3		<b> .</b>	121	6}	Old and dry.
	Dund	•••••	<b>[</b>	3			122	13	Large, 25 yards broad, old.
	Shekul Musree-ka-Gote	N. 20 W	1		30	21	123	Iź	140 Houses, 1 Musjeed, 2 pucka wells, 1 Temple 7 shops, Bajree 16 Pahtees, Ata 8 seers curb dear; hills bearing S. 80 W. to west, peopl say that these hills are over Sehwan (peopl said 12 coss off,) I should think 9 to 12 miles
		• • • • • • • • •		1			128	2 <del>]</del>	Sandy descent.
	Dund	N. 30 W	2	4	••••	••••	125	6}	1 Furlong broad, dry, probably a branch o the river, sand.
	Ruins of Halleh-ka-Gote.	••••••	1		····		126	6}	A Musjeed, sand.
	Nulla	• • • • • • • • •		2	[••••		127	4	Among the sand hills.
	-	w.		1		l	127	1	Sand hills.

(55)

		Ceneral Di- rection. 10 W N. 10 W N. 10 W N. 40 W	Miles.	3	Milea.	Eurlongs	Tot 	Furlongs	REMARES. Sand hills.
1840 12th Feb:		Ö N. 20 W N. 10 W N. 10 W	· · · · ·	1 . 3 2 2	Miles.	••••	127 127	2}	
12th Feb.		N. 10 W N. N. 10 W	· · · · ·	1 . 3 2 2		••••	127 127	2}	Sand hills.
1		N. 10 W N. N. 10 W		3 2 2	••••		127		
		N. N. 10 W		2					Ditto.
		N. 10 W	í	2		1	127	73	Ditto.
			í	4	1	<b>.</b>	128	1}	Ditto.
		••••••					128	5 <u>}</u>	Ditto.
	Nulla	•••••	Į	2			128	71	Ditto, a dry field or two.
	Nulla	l .	····	8		••••	129		To this from the last notation, appare bed of a River.
1				4		<b> </b>	129	6 <u>}</u>	Dry, Tamerisks.
1		N. 60 W		2	<b> </b>	<b> </b>	130	ł	Another bed of a river 1 furlong broad
	Dund			6	<b> </b>		130	6}	Dry, 10 yards broad.
1				3			131	13	Tamerisk.
1				2			131	81	Another bed of a river, high bank.
		N. 40 W		2			. 131	51	A Dund running parallel with the r yards on the left, dry, right fields.
1	Dund		<b></b> .	2	<b>!</b>		131	71	Dry,-Sand hills.
1	Ruins of a Village			2			132	11	
				6			132	7 <u>1</u>	Another bed of a river, cultivation.
1	Dund	N. 5W		4			133		Old, dry and filled up, right 4 furlongs, ja-gote, 15 Houses.
		N. 20 W		4	••••	••••	133	-	Sand. Ditto Sand hills.
		N.	<b> ···</b> ·	2			1 1	-	Ditto.
		N. 20 W	1	1			134	-	Ditto, J
]	Fakir-ka-Dehra	N. 40 Ŵ N. 20 Ŵ	1	3		••••	135 135	~	Noor Mahomeds; well water, in the
1	Dund			4	<b> </b>		136	21 <u>3</u>	Old and filled up.
1	Dund	••••••		7			137	13	Small, old.
1	Dund	• • • • • • • • •	2	1	••••	••••	139	2 <u>1</u>	Dry.
		N.	2			 	139		Left Baree-ka-Gote, 100 houses, 4 shop 1 pucka well a dund on the east water
		N. 30 E.		2	[····	••••	139	_	Right Dehree on Ja-Gote, 10 houses, a d
• ]	Dund	• • • • • • • • •	<b> ····</b>	2		••••	140	-	Dry.
I	auts	******	[····	1	<b> </b> ••••	<b></b> .	140		Of Debrees.
	× ×	•••••		1	••••	••••	140		Left, a tower, high, bears N. 70 W.
	Dund	• • • • • • • • • •	••••	,5		•			Dry.
1	Dand	•••••	····	1	<b> </b>		141		Dry.
	•		••••	1	Ì••••	****	141		Tower bears west.
		N. 20 W		5			141	j	Der
L L	Dund	N. 30 W	<b> -</b>	8		1	142		Dry. Right Humree-ja-Gote, 1 shop, 15 h

(( 56 ))

		4			Dist	tance	•		•
		al L on.	ОЫ	ects.	Sta	ges.	Tote		
Date.	OBJECTS.	General Dí- rection.	Miles.	Furlongs	Miles.	Furlongs	Miles.	Furlongs	, REMARKS.
1840. 12th Feb.				5	1	   			Left 2 furlongs, cultivator's houses, jun and fields.
	Dund	N. 20 W		8			144	••••	Dry.
	•	N.		1		****	144	1	
		N. 10 E.		1			144	2	-
	Dund			1		••••	144	8-	Dry, in this plain the people use small or riages to convey the Juwarree from the fi to the village, but not for journeys.
	Pubsa-ja-Gote	   <b></b>		7			145	2	15 Houses.
	Dund			1			145	3	4 Yards, dry.
	Pubsa-ja-Gote	N.	·	2			145	5	15 Houses, 3 Shops, Bajree as in camp, forme
				L	22	41	145		curby very cheap, 20 villages about here, be the name of Pabsa-ka-Gote, in fact the wh place; there was a good deal of jungle ab our encampment but the horses got wa from the Dund above remarked, which not quite dry in places.
									No scarcity of any thing, because supp came from the other villages.
									Sehwan, 6 Coss S. W.
									Lalloo, 8 Coss N. E. by N.
									Meetance, 12 Coss N. W. by N.
									Halla, 24 Coss S. by E.
					1				Sukkerund, 12 Coss S. S. W.
									Ahmed lazee- ka-Shehr. } 4 Coss S.
									Dowlutpoor, 4 Coss W. S. W.
									Mohra, 8 Coss W. N. W.
					1			•	Nowshara, 14 Coss N. N. W.
			ľ						Mugga, 22 Coss N.
									Bellance, 20 Coss N. N. E.
	,	}	· .		ł		.		Hingoorja N.
									Gumbut N.
									Khyrpoor, 50 Coss N. N. E.
1						1			Wudda Paguah, 8 Coss N. N. W.
									Indus, 5, coss E.
	•					ŀ		,	Hydrabad, 50 Coss S. S. E.
	Dund	N. 10 W		6			146	4.	Dry, 5 yards.
	•		,	1			146	ā	Right Ryots houses.
	Dand	N. 10 E.		1		<b> </b> ,	146	6.	Dry 7 yards, left Dulloora Gote ; 15 houses, fields.
		- N.	 	2		·	147	• • • •	Tamerisk.
	Dund		3	1			150	1	12 Yards dry.
	Kaikat-ka-Gote		2	1			153	2	20 Houses, 1 kutcha well on the left 100 yards.
				3	İ		152	5	5 Houses, left.
	Bricks &c	1	1.	1			152	1 °	Left Peelews and Kareels.

(57)

<u>_</u>	1	4.4			Dist	ancea.			
			Ob	jects.	Stag	res.	To	tal.	
Date.	ÓBJECTS.	General I rection.	Miles.	Furlongs	Miles.	Furlongs	Miles.	Furlongs	REMARK 6.
1840. 12th Feb	Dund	,	1	7			154	6	Dry, 15 yards, old.
		[ ·		1				•	From hence Meer Roostum Khan's.
-		N. 10 E.	1				155	6	Left 1 furlong 1 kutcha cooa, 15 houses, of R Goat-herds, &c. jungle, Kareels, Khairs.
				5			156	3	10 or 15 huts of Camel herds, left.
			[	1			156	4	Bajree Fields.
	Dund	N.		3		••••	156	7	2 Yards, old.
		N. 20 W		6			157	5	
		N.		2			157	7	
	Dund	l		2			158	1	2 Yards, old.
	Bulladun-ja-Gote	•••••		2	- <b>-</b>		158	3	10 Houses, i kutcha well, camel and herds.
	Tombs		[	4			158	7	Dund old dry, 2 yards
,	Dund		]	*5			159	4	Old, dry.
	Dund	<b> </b>	<b> </b>	3			159	7	Old, dry.
	•	N. 20 W		1			160	••••	
	Dand	N.		1		••••	160	1	Old dry.
	Dund			6			160	7	10 Yards, old and dry.
		•••••	<b> </b>	6	ŀ		161	5	Left 2 furlongs Weesen-ja-Gote, 12 houses, and camel herds.
	:		••••	3		••••	162	••••	Right 50 yards, 1 house, water brought a a well 4 furlongs east of 'the house, left, a of a village with a tower &c., the here civil man.
	Dand.,		1	5			163	5	Dry and old; on the right 2 furlongs a be a river running south 2 or 3 furlongs b
				3			164		Crossed above.
	Ruins of a Village	N. 40 E.		2	<b> </b>		164	2	
-	Pholun ka-Shebrey			1			164	3	Kutcha well.
	•			3	19		164	6	Camp, 100 houses, 12 shops 4 pucka w dund east of village with water.
					r.				Seems to have been a much larger place Musjeeds, Meer Rustum Khan's; on the the village Mussulman Tombs.
	Dund	E.		3	<b></b>		164	6 <del>]</del>	Water.
	,	N.		1	[		164	71	
		N. 10 W		2	ĺ		165	13	Fields,
	Gote	N: 20 W		4			165	5 <u>]</u>	30 Houses left of road, inhabitants Phoolun; fields.
		N. 10 W		3			166	4	
	Dund			1			166	11	Dry, fiélds.
	Dund		1	6			167	7	Ditto.
		. N.		3	Į	••••	168	[ 2]	2 Furlongs left a water wheel.
	Dund		[,	8		1	166	5}	Dry.
	Dand			2	ł.	]]	169	71	Water 4 yards, 2 feet, no Bridge,
	Dund	·[···· * * * * *		1 *	r	1	1.00	1.	1

		1			Distar			: 	
		al L on.	Obj	i	Stag		Tot		
ate.	Objects.	General Di- rection.	Miles.	Furlongs	Miles.	Furlongs	Miles.	Furlongs	, BEMARKS. -
840. h Feb.	Syedon-ka-Gote					1	169	1	10 or 12 houses.).
	Machuan-ja-Gote			4			169	1	Fields.
L	Dund		1,	8			170		Dry, small fields.
Ţ	Ryot's Houses			6			171	-	7 or 8 houses on left, 4 furlongs on the left, trees
	Nowsharah								in which is the burial ground of Nowsharah which is a mile off.
	Dund	• • • • • • • • •	••••	2	••••	••••	171	41	Dry, 20 yards right a Sahejon-ja-Gote, 1 houses, Tobacco fields.
		N. 10 W		2	••••		171	6}	
		N.		2	  ••••		172	ł	
		N. 20 W	   • • • •	1	••••		172	1}	
		N.	••••	1	••••		172	2}	
		N. 40 W	••••	1	••••		172	8}	I Furlong left, village, 30 houses, 2 shope Dehru on ja-Gote, on the north of the villag is a tank in which there is water supplie from a dund.
		N.	<b> .</b>	4		<b>.</b> .	172	71	Fields.
		N. 20 W		4			173	3}	
		N.	••••	2			173	5	Fields.
		N. 30 E.		2	<b>]</b>		173	7]	
,		N. 40 E.		3	]		174	]	A pucka well left of the road.
ć		N. 20 E.	<b> </b>	1		<b> </b>	1		· ·
	Кув	N. 40 E.	••••	11	••••	••••	174	2]	12 Yards, water, bridge over dund at com mencement is 2 feet wide, 1500 houses, 15 shops, a School, Indus 8 coss East; in th centre of the town a tank supplied by a dund
	1	<b>.</b>		2			174	4}	End of Kye.
	ţ.	N. 30 E.	]	1	<b>]</b> ,	<b> </b>	174	5]	
		N. 40 E.		1	[	[	174	6}	
	Dund		# ••••	2		<b>.</b>	175	ł	Dry lately, bridge.
	•	N. 30 E		1			175		Jungle Tamerisk.
	Homes	·/* • • • • • •	••••	4			175		12 Houses, Ryot's, left.
		( 		1			175		30 Houses, 1 furlong right.
		N. 40 E.	••••	5			176		
	Dund			1			176	4}	Dry
	Dund	·····	••••	1	• • • •		176		Small.
	Syedon-ka-Gote		••••	2	• • • •		• 176	_	On the left of road, 50 houses, 1 shop, 2 Mus jeeds, Tobacco.
	Dund	••••		3	• • • •		177	21	Water, bridge, small dund.
	Dund	N. 25 E.		1	• • • •		177		5 Yards, water, bridge.
		N. 70 E.	••••	5			178	1	_
		••••	••••	5	• • • •		178	5 <u>1</u>	Right 1 furlong Beree-ka-Sheh, 200 shops, 2000 houses, but not certain as to extent, as old as Nowshara; there is a fakir's place east of town among some Tombs in which travellers put up, a dund runs near.
		N. 20 E.	, , , , , ,	2		,	178	73	
	1	]	,		••••	••••	+10	19	

۲

		ä.	Obje		Dista: Stag		Tota	al.	
Date.	OBJECTS.	eneral <b>D</b> rection.					100		BEMADES
		General Di- rection.	Miles.	Furlongs	Miles.	Furlongs	Miles.	Furlongs	REMARKS.
1840. 12th Feb.	·····	N. 4Q E.		4			179	}	
	Dund	<b>.</b>	••••	1			179	41	Dry.
	Salt pans	N. 30 E.	<b>.</b> .	б		••••	180	11	Known by 3 long beams used in raising the from the pit.
	,	N. 70 E.	1	4	[. <u>.</u> .	••••	181	5 <u>]</u>	1 Furlong right, 1 pucka well.
		N. 30 E.	<i>.</i>	1		••••	181	6}	A bed of a river about 2 furlongs broad an avenue of Madar bushes.
		N. 70 E.	<b>.</b> .	1			181	71	
	Munga-ka-Tanda	N.		4	17	5}	182	8}	Encamp East, 15 houses, 5 shops river 8 cos: 4 pucka wells, plenty of a kutcha cul- tion, supplies, curby cheap. Meer Rus Khan's.
19th Feb.	Dund			3	<b> </b> .	••••	182	4	Dry, East and West.
		N. 40 W		· 3		••••	182	41	
		N.	[	2		••••	182	6]	Right, fields, dry nulla 2 yards long W. to
	•	N. 40 E		2			183	4	
•		Ņ.	<b> </b>	1			183	11	
		N. 40 E.	<u> </u>	1		<b> </b>	183	2}	•
	Dund	N.	<b> </b>	4		••••	183	6	Water, bridge, 5 yards W. to E.
	Daim Laka-ja-Gote	]	<i></i>	1		į	183	7	40 Houses, I Musjeed.
	Syed Khan Laka-ja-Gote	•••••		4		••••	184	3	Left, 3 shops, 100 houses, 1 Musjeed, 1 pr well.
1	Dund	N. 40 E.	[	1		<b> </b> ••••	184	4	Water, 5 yards W. to E. no bridge, 2 feet we
	Bullua-jo-Gote		 	1	····		184	5	40 Houses, 2 shops, 1 Musjeed, 1 pucka we pagoda.
	Bazeedpoor Gote		••••	2	••••	••••	184		Left, 100 houses, 7 shops, 1 pucka wel Musjeeds, fields right.
	Dund	••••••	••••	3					Water, bridge 3 yards.
	Syedpoor			1			185	3	80 Houses 3 shops
	Syed Shoojah-ka-Gote		1		<b></b> .		186		140 Houses, 5 shops, 3 pucka wells, 3 Musje 2 pagodas.
	Dund	N,	• • • •	l	 	····	186	( )	5 Yards, dry, bridge.
	Dund	N. 20 E.	1	1			186		2 Ditto ditto, fields on both sides.
		N. 40 E.	1	1	• • • •				Loose sand.
	•	N. 10 E.				   	187		
		N.		5			188		
	Dund	·····	••••			••••	188		Dry, 1 yard, W. to E.
		N. 40 E.	1	ł	••••	••••	189		Loose sand.
		N. 85 E.	ł	1	<b></b>	••••	189	~ "	ļ
		N. 40 E.	••••	ł			189	- 4	Leit.
	Hulliaun-ka-Gote		••••	3	••••	• • • •	190	, ,	125 Houses, 12 shops, 4 Musjeeds, 2 pagod Pucka Cooa, on the right is a little Tame jungle.
		N. 20 E.		{ `	****		190	i -	Dry, 15 yards, Saparawah, pucka bridge.
	Gedgah.,		••••	2	{••••	••••	190	3}	
		N. 40 E.	11		••••	•••	191	31	Sand and Tamerisk jungle.

(60)

									)
1		ul Di on.	Obj		Stag		To		
Date.	Objects.	General Di- rection.	Miles.	Furlongs	Miles.	Furlongs	Miles.	Furlongs	R B M A R X 5.
1840. 19th Feb.	Dund			8			191		2 Yards, W. to E., dry.
•	Ruins of a Village			1			191		Right, Fakirs tomb.
!	Bellianee	N. 50 E.		2			192		1000 Houses, 55 shops, 6 Musiceds, 5 pucks
				,		۱ ·	100		wells, plenty of kutcha; river 3 coss off.
	Dund	N. 40 E.	• • • •	1	••••		192 192	-	10 Yards dry, pucka bridge.
		N . 40 E.	••••	U	••••		104	03	A bed of a river, 2 furlongs broad, W. and E. coming from one running N. and S., 1 fur- long, left, in the middle of the bed.
		N.	••••	1	••••	•••	192	6 <del>]</del>	
		N. 40 E.	••••	3	••••	••••	193	-	3 Furlongs left, Mussulman tomb, Peer.
		N. 30 E	• • • •	3	••••	'		-	
		N. 20 E.		2	••••	•••	193		
	Diwan-ja-Gote	*	••••	7	••••	••••	194	5 <u>1</u>	50 Houses, 2 shops, 2 Musjeeds, 2 pucka wells and kutchas, no dund near and no fields, jungle and sand.
	Dund		• • • •	4	••••		195	13	W. to E. dry, 4 yards.
	• *			7			196	ł	Left, 1 furlong, Alliar Shah's tomb.
	Dund		••••	3	h	• • • •	196	3]	Dry, 5 yards, W. to E. broken pucka bridge.
			••••	2	••••		196	5	Right jungle, and probably fields beyond.
		N.	• • • •	1			196	-	
	Dund		••••	ł	•••••	••••	196	ſ	Named Mehrah Wah, just dry, 10 yards. bridge, W. to E. fields.
		N. 30 E.		1		••••			
•		N. 50 E.		8	• • • •	• • • •	197		
	Dund	N. 20 W	••••	1	<b></b>	••••	197		4 Yards, Dry, W. to E., Bullock shed, fields
		N.	• • • •			• • • •	197		
		NT 40 TR	• • • •	1	••••		197	-	Pucka well, right, with wheel.
	Dund	N. 40 E. N. 10 E.	. 1	4	••••	,	198		5 Yards just dry, left bridge, fields. Right pucka well and wheel, right of it a small
		N. 10 E.	••••	2		,	198	43	village of 15 houses.
	Dund	N. 10W	••••	1			198	5 <u>1</u>	Old, Dry, 3 yards.
		N. 40 W				<b> </b>	198	61	
		N.	••••	1	••••	<b> </b>	198		
	Ruins	E.	• • • •	6		••••	199	5 <u>}</u>	1 Furlong right, Munga Potra, part of the old river on the left, north to east.
	Munga Pootra	N. 20 E.		1	• • • •	••••	199		,
		1	-	2	17	5	200	<b>,</b>	Camp, Jungle, Munga Pootra, 1 furlong South of the camp, Meer Ali Morad's, 100 houses, 7 shops, 3 pucka wells, good water, 2 Musjeeds a few fields, the force proceeding to Hy- drabad in January 1839, went to a village 3 coss west of this and returned; Indus 6 coss,
	Jesshur-ja-Gote	N. 30 E.	ļ	8	•••••		201	8]	Fields, 40 houses, 4 shops, 2 pucka wells, 1 Musjeed.
	Hingoorja	N. 40 E.	••••	- 5		•••••	202	3	A Dry tank to the S., Indus 7 coss, 1000 houses 100 shops, 30 Musjeeds, 15 pucka wells, and plenty of kutcha, supplies, bed of a nulla.
		E.		2			202	2]	

					Dista	nces.			•
			Obj	ects.	Sta		To		
Date.	· Objects.	General Di- rection.	Miles.	Furlongs	Miles.	Furlongs	Miles.	Furlongs	REMARKS.
184 19th Feb.		N. 10 E.	ŀ	1	]		202	1	
-	ι.			1			202	4}	Dry, 4 yards, W. to E.
	、 -	N. 40 E.	••••	3			202	71	Left, a'Peer's Grave, right a tank, water but will soon dry up.
				1			203	1	Pucka well and wheel, fields.
	Dund		2	2	••••	••••	205	21	Mand Wah dry, 20 yards north to south. On the left is a water wheel, belonging village 2 furlongs right.
	Dund	N. 70 E.		1			205	31	2 yards, dry, north to south.
× .		N. 40 E.		2			205	51	
	Gude-ja-Gote		1	8	••••	•···	207	<u>}</u>	100 Houses, 12 shops, 4 Musjeeds, 2 H Temples, 4 pucka wells, Ali Morad Kha
		• • • • • • • • •	••••	1			207	13	Bed of a former branch of a river, N. V S. E.
	Dund	• • • • • • • • •	••••	1	<b> </b> .		207	21	4 yards, dry N. to S.
	Dund	••••••••	••••	3		<b></b>	207	3	Small, dry, W. to E.
	-	• • • • • • • • •	••••	3			207	31	Pucka well, right.
		••••	••••	1			207	41/2	Right, 1 furlong village of 15 houses.
	Dund	•••••	• • • •	5	••••	<b>}</b>	208	11	Dry, 8 yards, W. to E.
	Dund	• • • • • • • •		5	••••	••••	208	61	2 Yards dry, W. to E. Bajree and Joaree f
	Dund		••••	6			209	41	7 Yards, W. to East.
	Raneepoor •	•••••	••••	<del> </del>	••••		209 210		1000 Houses, 100 shops, right of road, 30 jeeds, Meer Ali Morad, plenty of wells, plies, a tank on the W.
				1		ł	210	1	Bed of a former river N. W. to S. E.
	Dund		• • • •	1	,	••••		1	Gunda Wah, pucka bridge, dry W. to yards, fields.
			• • • •	8			210	6	Pucka well, wheel.
	Dund		1	1			211	7	Dry, 2 yards, W. to E.
	Dund			1	l		212	1     • • • •	Do. Do. Do.
	Dund		<b> </b>	3	]		212	8	Do. Do. Do.
	Bheer-ja-Gote	••••••	••••	1			212	4	20 Houses, 1 pucka well, outside 1 furlong, dund
	Dund			lı			212	5	2 yards, dry, W. to E.
	i.	N. 20 W		2			212	7	
		N.		1			213		
		N. 20 E.		1	••••	••••	218	1	
	•			7	••••	••••	214		In these 7 furlongs there are 8 pucka and 5 dunds, dry, and bridge over all, all run from N, to S. fields.
l	Dund			4	••••	,	215	4	Dry 5 yards, 50 yards to the right, is Gun 2000 houses, long Bazaar, every thing; west is a dund.
		N.		4			915		Length of town.
		N. 20 W			1	[••••	210		month are for the second
	Kora			8		,	210	ł	300 Houses, 60 shops, 20 pucka wells, lon Musjeeds, 1 Dewan.

( 62 )

		4			Dista				× .
			Obj	jeçts.	Stag		To		
Date.	Objects.	General Di- rection.	Miles.	Furlongs	Miles.	Furlongs	Miles.	Furlongs	R R M A R K 5.
1840. 19th Feb.		1		.11		••••	217	ł	
		N. 5 E.		1	• • • •	• • • •	217	1	Camp north, Indus 6 coss off, Mustika Tan 6 coss to the eastward, and Khyrpour coss from that.
	Dand	N .40 E.	2	7		۱ • • • •	220		2 Yards, water bridge, W. to E.
	Dund		1	8		• • • •	221	8	5 Yards, bridge dry, W. to E.
	Dund		1		••••	• <i>.</i> •••	<b>2</b> 22	3	Dry, Sajarah Wah, pucka bridge bad.
	Durgahi Shajara	• • • • • • • • • •		3			222	6	A few houses, 1 shop, 1 Musjeed.
			·2	5		••••	225	3	A road to the right going to Messtah Kh Tanda 2 coss.
		N. 20 E.	•••	1			225	4	Graves right, left Gote, 10 houses.
		N. 30 E.	1	3	••••		226	7	Dry bed of a river, N. W. to S. E.
		N. 75 E	• • • •	2	• • • •	••••	227	1	
	Dund	• • • • • • • • •	• • • •	4	••••	••••	227	5	2 Yards dry.
		N.40E.	1	5		••••	229	2	Left a Ryot's house, fields.
	Nubee Bux-jo-Gote	N. 10 E.	••••	5	• • • •		229	7	25 Houses, 1 pucka well, a good Bungalow s as the Ameers build.
		N. 50 E.		6	 	••••	230	5	Right 1 furloog small village, 30 houses, d i yard and a bridge, fields.
,	Phoolpotra	•••••	••••	7		••••	231	4	Left, 20 houses, 1 Musjeed right, 2 furlo Gote, 50 houses.
	Dund		<b> </b>	1			231	5	Dry W. to E.
	Dund	<b>.</b>		4	]		232	1	Sand, a nulla jungle, high grass.
	Gardens and Tombs		2	6	<b> </b>		234	7	The same sort of country.
	, ,	·····		8		••••	235	2	Indigo fields right and left.
	Dund			1			235	3	Meer Wah, no bridge, W. to E., water 25 ye broad, 2 feet, water.
	Khyrpoor	N.	1	8	••••	• • • •	236	6	Here Khyrpoor begins.
		• • • • • • • •	••••	1			236	7	Ends. Camp.

# ( 63 )

.

### ROUTE FROM HYDERABAD TO DEESA, VIA WANGA BAZAAR AND NUGGUR PARKUR,

Measured with Perambulator by private guide in the month of November 1843.

<del></del>			Dista	nces.			
District.	NAMES OF PLACES.	Bearings.	Miles.	Furlongs.	Water.	Supplies.	REMARKS.
	HYDERABAD FORT.						
	Khera Jumalee-ka-Gote.	S. 39 ₩.	2	43	Abundant from the Ful- lialee river .		15 Houses chiefly Banians, road good, @ 54 furlongs cross wet ditch, from the town, @ 74 furlongs a dry nulla, @ 1 m. 34 f. cross another. Hills commence on right.
	Alipoot-ka-Gote	S. 20 W,	3	6	Ditto	None	8 Huts sindian, road good through thin jun- gle of Jow and Baubool, hills continue ou right about 4 furlongs off
	Memon Quabja-ka-Gote.	8, 13 E.,		5	Ditto	Ditto	5 Huts fishermen's, cultivation of Joonr, Mutt, Bajree &c., road and country as be- fore, hills continue on right.
	Balooch Pailwan-ka-Gute	S. 37 W.	••••	7	Ditto	Ditto	8 Huts, and a square building formerly used by the Ameers as a pagah for 100 horse, cultivation, irrigated from the river Fulailee which runs close on left, pays revenue to Government of 1 of pro- duce; @ 1 furlong cross a small dry nulla, which comes from the hill.
	Sorun-jo-Gote	Ditto	1	3	Ditto	One Shop	20 Houses, Musulmen, cultivation on the banks of the river, road good, country level, with small peloo jungle scattered.
ka.	-	S. 37 W.	••••	••••	From Fulai- lee River .	Three Shops.	Small village of 20 houses on the Fulailee, cultivation about the villages, the produce of which one $z$ is exacted by Government as revenue; country level, with small jun- gle scattered.
Khan k	Barunjee Vussee	S. 19 E.	1	1	Ditto	One Shop	8 Huts, cultivation &c. as before, road good, high sand hills to the right.
Meer Nusseer k		<b>S. 30 ₩.</b>	4	5	Ditto	N one	30 Houses, here is a square building for a pagah of 50 horse, road good, cultivation @ 41 furlongs cross a dry nulla, 12 yards wide; @ 6 furlongs commence a shikargah one mile long on left bank of Fulailee; right @ 2m. of. pass a tank in a valley surrounded with trees of Jow and Baubool.
	Memonjee Vussee	Ditto	••••	7	Ditto	Ditto	5 Shepherds hots, pasture land, road good, country thin jungle; @ 41 furlongs cross nulla, and tank dry on right.
	BahchoseeLukee-ka-Gote	S. 12 W.	1	••••	Ditto	Ditto	12 Houses, road and country as before, @ 6 furlongs pass the village of Noorge Peer, on left bank of the Fulailee.
	Moojawur-ka-Gote	Ditto		6	Ditto	Ditto	Cross the Fulailee to this place which is 25 yards wide with a stream of water running close west, ford easy. The Goonee river joins the Fulailee on left, cultivation.
	Jaun Mahomed-ka-Goto or Mahomed Khan- ka-Tanda	S 61 W.	4	4	Goonee river	50 Shops	Small Town containing about 500 houses on the left bank of the river, supplies. water and forage in abundance, good deal of cultivation about here; @ 3½ furlongs cross a small nulla, @ 4½ furlongs cross another, @ 2m. 2f. cross a third small dry nulla, 2m. 5f. cross a large nulla dry,@3m. 2f. pass piles of salt on right, encamping ground good in a tope of Mango trees near the river 20 horsemen of the Collector's reside here.
	Vungee-ka-Gote	S. 53 W.	8	6	Ditto	None	15 Houses, the Goonee river runs on left a little way off the road, cross 5 nullas or ca- nals on this march, road good.
	Jooma Abburea-ka-Gote.	S. 53 W.	1	• • • •	Goonee ri- ver and two nullas.		8 Huts, cultivation of grain &c. 3 of produce is paid to Government, belongs to Jaun Mahomed, country open.
	N uzurpoor	8. 50 W.	3	6	Ditto	Two Shops	40 Houses, on the right if the river cultiva- tion, pays revenue 4 of produce to Govern- ment, road good, pass 3 small dry nullas.

. ( 64 )

			Dista	nces.			
-10IIIdle	NAMES OF PLACES.	Bearings.	Miles.	furlongs.	Water.	Supplies.	REMARKS.
	Quahja Jaum-ka-Gote	S, 61 W.	1	21	Goonee river and two nullas.	None	10 Huts on right of the Goonee river of two small dry nullas, and the Reyn ri which during heavy rains overflows adjacent country.
	Sikh-ka-Gote	S. 86 W.	1	1	Ditto	Three Shops.	40 Houses of Musulmen and Sikh cast, tivation, the Goonee river running on cross 3 dry nullas.
ł	Summun-jo-Gote	8. 49 W.	••••	6	Ditto	None	16 Houses, river on left, cross two dry nu country covered with thin jungle grass.
	Dull-jo-Ģote	Ditto		7	Ditto	Ditto	7 Shepherd's huts, cross 4 dry nullas, Oomanee Rajote on opposite bank o Goonee river.
	Oodahjah Noor-jo-Gote	S, 59 W.	1	•7	Ditto,	One Shop	40 Houses The Goonee runs between village, cross a nuddee here called "R over a bridge; pass the villages of Mu and Oodaja on right of road, and see dry nullas, road good in dry season.
	Ullyapur-jo-Gote , ,	Ditto	1	1	Ditto	None	20 Houses on right of Goonee, cultiva cross a large dry nulla near the village
	Surdai Soomra-ka-Gote	Ditto ,.	••••	6	Ditto,	Ditto	10 Huts of Shepperds, on left bank of Goonee, road passes thro' village, a dry tank on right.
ka.	Hakim Syud-ka-Gote ,.	S. 18 E.		8	Ditțo	Four Shops.	50 Houses, cultivation, encamping groun tween the village and the river, road g
Khan	Rungee-jo-Gote	8.55 W.	2	4	Goonee river	None	20 Houses on right of road, river on about 3 furlongs distant.
useer ]	Dundai-jo-Gote	S. 86 W,	,	2	Ditto	Ditto	50 Houses, on right of Goonee river, cul tion.
	Pullun-jo-Gote	S. 18 W.	••••	7	Ditto	Ditto	20 Houses, Musulmen, road good, cul tion near the village.
N,	Nareewala Boalooch-} ka-Gote	S. 47 W.	1	6	Ditto	Ditto	20 Houses, on right of Goonee river-cul tion, pass two dry nullas.
	Jeeaut	S. 38 W.	1	- 3	Ditto	Two Shops	20 Houses, on the bank of the Goonee tivation about the village, @6 furlongs Syud Sahwoom's tomb.
ž	Soomrai-ka-Gote,,	S. 26 W.	3	ß	Ditto,	None	8 Huts Musulmen, on right of road an river Goonee, country covered with jungle and bushes, pass 4 dry nullas.
٢	Sumon-jo-Gote	Weşt.	<b> </b> ,	6	Ditto,	Ditto,	8 Huts on right of Goonee river, road a of village, pass two dry nullas, cultiva
	Chandnee	S. 33 W,	7	6	Ditto	Seven Shops.	40 Houses, on right of river-cultivation sugar cane, cross 3 dry small nullas, encamping ground near river.
	Hatul-jo-Gote	S: 88 W.	1	7	Dit‡o	None	7 Huts. The water, it was reported brought from a tank in a N. W. dis tion about 1 mile distant, and used ins of the river water.
	Hatul-jo-Gote	S. 64 W.	••••	4]	Ditto,,	Two Shops	16 Houses on the Goonee, but water is from kutcha wells about 3 furlongs N road good, small baubool jungle.
- -	Kahruija-ka-Gote	S. 31 W.	1	{	dug in bed of	None	15 Huts, pass four dry nullas on this ma small baubrol jungle.
	Memon-ka-Gote	S. 45 W.	1	ļ	the Goonee.		8 Huts, cross the Goonee river here cultivation.
* *	Nusseersa Syud-ka-Gote,	N. 61 W.	••••	4	Kutcha wells east of vil- lage,	Ditto,	20 Huts road good passing thro' vill cultivation.

•

•

		ł	Dis	tances	.   		
	NAMES OF PLACES.	Bearings.	Miles.	Furlongs.	Water.	Supplies.	REMARES.
1	Bhaugeh-ka-Tanda	S. 77 W.	3	7	From a large Tank and several kut- cha wells, good and plentiful.		Large place, containing about 800 house supplies of flour, grain and forage abur dant, road good, country interspersed wit low Baubool and Peloo jungle, agood de of cultivation, good halting ground righ of village.
	Futteh Khan-ka-Gote	-	. 2	7	From wells, dug in bed of a large canal on right.		20 Houses, Musulmen, chiefly Carpenter country as before. In the neighbourhoo of this village the Sugar cane is cultivated
	Khan Mahomed Peer- } ka-Gote	N. 64 W	1		From pits dug in bed of a canal and a tank west of vil- lage		8 Huts, cultivation.
	Chundrah no Sher	S. 64 W.	1	2		Ditto	8 Huts, country level and open.
1	Tahaneah-ka-Sher,.	Ditto	1	••••	in pits Ditto	Ditto	5 Huts, Fishermen's, country as before cross canal here dry.
A	Ny oodee-jo-Gote . ,	S. 40 ₩.	,,	5	From a Tank	Ditto,	10 huts, @ 21 furlongs pass a tank on righ with water, cultivation of Rice, Bajree Moong &c., one fourth of the produce is paid to Government as revenue.
I	Rajoree-jo-Gote	Ditto	1	2	Ditto	One Shop	20 Houses, two furlongs right of road.
I	llaruckeah-ka-Gote,	S. 50 ₩.	1	7	From pits in bed of a dry tank	None	10 Huts, Sugar cane cultivation, cross a nulla, dry.
s	hah Allum-ka-Gote	S. 31 W.	2	2		3 Shops	35. Houses of Banyans, Muselmen, road good.
I	)hobuneah-jo-Gote	S. 66 W.	5	3 <u>]</u>	From pits in bed of nul- las.		5 Huts, Cowherds, cultivation, country more jungly, cross 3 dry nullas on this march.
8	yud Kalifa-ka-Goțe	S. 57 W.	3	0 <del>1</del>		None	10 Huts, cultivators and shepherds, country jungly.
V	Vanga Bazaar	<b>S.</b> 18 W.	1	4	Pooran river, in pools.	11 Shops	Large village on the bank of Pooran river, country covered with Baubool jungle. The
I	Total to Wanga		83	11	m poors.		guide reports that he found on his return
T	o NuggurParkur, vide Route from Nuggur Parkur to Roree.	•••••	112	6			the Proun river dry, but water plentiful and good in pools in the bed of the river.
T	o Deesa, vide Route from Deesa to Vee- rowow	*	100	4			-
1	Total		296			1	

### ROUTE FROM HYDERABAD TO AHMEDÅBAD.

1		Dist	auces	
ties.	Stages.	Miles.	Furlongs.	RRMARX 8.
•	Hyderabad to Wanga Bazar, vide the preceding Boute	83	Ĭį	
	Hyderabad to Wanga Bazar, vide) the preceding Route	<b>2</b> 80	1	
	Total	363	21	

# (66)

•,

### ROUTE FROM HYDERABAD TO DEESA, VIA, OMERKOTE. Season 14th February 1844 at Omerkote, to 8th March at Deesa.

•

Political Autho-		Time of			Distances Estimated.			le, to othe march at Deesa.	
	NAMES OF PLACES.	Depa suno H	Minutes.	Hours.	Winutes.	Miles.	Furlongs	Direction.	R E M-4 R K 8.
	Hyderabad to Omerkote) Vide Page 44		••••					East	This distance measured with Perambulator.
	Beeotra	5	••••	7	15	9		E.S. E.	Off the road to the left and about 3 or 4 miles round, but at Namyer (the direct road) the water was reported very salt, and in no great quantity, enter upon the sand hills immediately on leaving Omer- kote, which continue in undulations the whole way. The village, a few huts with one well of good water, which afforded sufficient for one Troop, supplies none, grass abundant.
	Maudoora	4	45	8	15	11		•••••••	Road dreadfully hilly and sandy, a few huts, two well of water, sufficient but salt, fine encamping ground, milk and butter procurable and grass plenty.
	Katheea	6	••••	7	10	4	4		Over sand hills, but not so steep and high as before, a small village with one good well, it is on three distinct knolls on a sand hill.
	Chachera	3	••••	9	••••	22	••••		A large village for the desert, affording some supplies, water good and plentiful from numerous wells, the road as before, but generally more level, the coun- try covered with grass; at about 4 miles passed Mittree, with one well but little water, at 14 miles Nowapoor, rather a large village, and said to have no wells.
Pontoel Superateneent at Baimeer.									NOTE. From Omerkote to this place has been measured with perambulator, and discribed by Captain Del Hoste in the route from Deesa to Sukkur via Veerawow and Omerkote vide route from Deesa to Roree of the 6th N. I., in 1840, bu at an earlier time of the season.
	Коовга	5	••••	8	••••	10	• • • •		Four wells, but water very salt, milk &c. procurable, road better and more level, with a good deal o jungle in some parts, and in others traces of culti- vation. Koodee 9 or 10 coss distant, it was though the most direct road to Charnoor, would be through Surungyah, but the well had fallen in and had no been repaired.
	Charnoor	3		8	15	19		<b></b>	No village, but a well affording plenty of excellen water, very deep, the village of Kaisur one coss of the left with wells, road sandy and undulating a before, half way a well, said to be good water.
	Urbelar	4	30	8		12	••••		A few huts on a saúd hill, a well of excellent water said to be inexhaustible, the road harder and coun- try more open, with less grass jungle.
	Janpalia	5	•••	8		12	••••	•••••••	A few huts as before, milk only procurable, one good well of sweet water, road good.
	Bowar	5	••••	7	40	10	4		Small village, milk &c., one excellent well, road good forage more scarce.
	Panooria	4	ġ0	8	45	16	••••	<b>S. E</b>	Large village, with three wells and plenty of water Bajree procurable; at 9 miles pass Gungasurra, with well, the direct road of this march is through Baglia and 3 or 4 miles shorter, road good bu heavy in parts.
	Tampee	4	30	8		13	•••••	E. S. E	A large village on a branch of the Loonee river, with drinkable water in holes and wells, country cover- ed with wheat, supplies abundant; here enter Guz- erat.
	Isrel Gombee	5	•••	8	••••	11		8. E.	Two small villages, water abundant from wells, few supplies, but the country beautifully cultivated, a 7 miles passed Hotee, and crossed another branch of the Loonee, dry.
ί	Sachore	4		7	• • • •	14	i		A deserted looking place, few inhabitants, but supplied procurable, water from one very fine well, but sait country quite open and road good.

( 67. )

ulito-			Tim	e of		Distances.		.			
~ 5	•	Depa	Departure		Arrival.		nated.	ions			
Political riti	NAMES OF PLACES.	Hours.	Minutes.	Hours.	Minutes.	Miles.	Furlongs	Directions.	REMARKS.		
Pal-	Ninawau	4		6	50	10	4		Few supplies, good water, road good.		
4. T	Dhunairee	3	••••	7	   	13	6	• • • • • • • • •	A Town affording all necessaries; at about 11 miles, passed Dukka, road good, country jungly.		
gent	Jeyrdah	4	.3	7	45	n	4	••••	Road good, country jungly.		
Political A	Deesa Cantonment	4	30	7	20	9	3	•••••	Crossed the Bunass river at 8 miles; at the village of Akole from Ninawa, measured distances have been inserted.		
Poli	Tutal	••••	۱		<u></u>	312	7				

N. B. The above Route from Omerkote is mearly a copy of the Memorandum of the march of the 3rd Light Cavalry from Hyderabad to Deesa, from the 7th February to the 8th of March 1844, furnished by Major C. Delamain, in Command of the Regiment, who also adds the following general observations, viz:-

This Route might, I think, at most seasons of the year be followed, with advantage over that by Wanga Bazaar. The and hills, of difficulty, extending only two marches, viz, from Omerkote to Maudoora, whereas, along the northern dank of the Runn, they are of very much greater continuance.

With a little attention to wells no difficulty would exist in regard to the quantity of water, and its being brackish does not amount to a serious objection, grass this year was abundant throughout the Thurr.

The deviations from the direct road as shewn in this route, some of which were casual, and others made with the view of obtaining a better supply of water, have doubtless increased the distance from 25 to 30 miles in the aggregate, but probably might be all avoided under the advantages of a less demand for water and a better knowledge of the country.

A cart having accompained the Regiment the road is, no doubt practicable for Artillery throughout.

(Signed) F. HOLL▲ND, Major. Actg. Qr. M. Genl. of the Army. (Signed) C. DELAMAIN, Major. Comg. 3rd Regiment Lt. Cavalry. Qr. Mr. Genl's Office, ) Bombay 13th April 1844 5

#### ROUTE FROM BHOOJ TO HYDERABAD VIA BALLYAREE & RAOMA KA BAZAAR, \_ \_ \_ \_ S

Surveyed by Bappoo	, in Februa	ry 1840,
--------------------	-------------	----------

					<u></u>			
Civil es.			Dista	nces.		Sup	plic <b>s.</b>	
District or Civ Authorities.	NAMES OF PLACES.	Bearings.	Miles.	Furlongs.	Water.	Shops.	Houses.	R B M A R K #/
								Bhooj is the chief town in Cutch, and Man-
Officer Co mandiu	Bhooj Camp Risalla Lines	•						davie the principal Seaport, the Province generally is but little cultivated. The greater part of the country being barren and unproductive.
ſ	Koonrees	N. 20 E.	12	4	From a river a little distance on the west, and a well, water good and plentiful.	5	200	On left, encamping ground, on right near the well S. of village; road bad leading through a valley between high stony hills, and over several large nullas dry, supplies and forage procurable.
Political Resident at Bhouj.	Dhoree	N. 28 E.	<b>9</b>	6	From a well, plenty and good.	1	50	Small village 2m. 3f. from the Runn, high hills appear on right at a distance of about 3 miles; First part of road stony and bad, country hilly ecvered with gras and thia jungle, encamping ground north of village.
Polit	Bindiaro	N. 9 W.	16		From 5 wells, water a little brackish but plen tiful.	1	20	Few herdsmen, at 2m. 3f. from Dhoree, road across part of Runn 31 miles broad, then enter a tract of land called the Bun- nee 171 miles long; at this distance, again cross small branch of Runn 2 miles wide and one mile from Uglee Wand. Cross a small Beyt leaving Bindiaro about 11 mile long, road over firm soil, with thin jangle interspersed.

(	68	)

llivi			Distan	ices.		Supp	olies.	₩₩₩₩₩₩₩₩₩₩₩₩₩₩₩₩₩₩₩₩₩₩₩₩₩₩₩₩₩₩₩₩₩₩₩₩₩
District or Civill Authorities	NAMES OF PLACES.	Bearings.	Miles.	Furlongs.	Water.	Shops-	Houses.	REMAEK ,
Political Resid District or dent at Bhooil Authorit	Uglee Wand	N. 11 E.	9	4	From a well close and good.	••••	30	Shepherds on right of road, and S. edge of the Pucham Island. The Gora hills to the right, road good and hard, country desolate, covered with grass and thin jungle.
	Каога	N. 1E.	4	2	From a tank full of water & good.	10	200	Large village in the Puchum, supplies and forage and water plentiful; encamping ground extensive near the tank, road bac crossing several dry nullas.
Resident at Bhooj.	Dinnara	N. 3E	3	3	From a well be- tween road & vil- lage, Manjur ri-		20	Few shepherds, high hills called Kaora to the right, road good passing little cultiva- tion, country, bare.
	Drobana	N. 25 W.	2	ູລ	ver dry. From a well N. W. of village.	2	20	On right of road, cross 3 nullas, halt here before crossing the Runn; The march should be commenced in the evening (taking a good supply of water,) so as to arrive at Ballyaree the next morning, making short halts on the Beyts or grass Tracts.
at Wanga Bazaar.	Ballyaree	N. 27 W.	30	2	From 2 kutcha wells water brac- kish, tank dry.		19	With a mud ghurry, surrounded by sand hills, road to it winding, tew supplies, encamping ground near the wells, but con- fined, cross 4 small Beyts; It is necessary for Troops going across the Cutch Runn to march in the evening, so as to reach op- posite bank the following morning.
	Maireah	S. 67 W.	4.	••••	From kutcha wells.	••••	15	Shepherds, road over many sandy plains, little cultivation and partially covered with jungle, country desolate.
5)	Durburee	S. 71 W.	2	2	Ditto		10	A few shepherds, road in valley between hills, a little cultivation near the village. country covered with small jungle and grass on the hills.
Assistant Collect	Soorye	S. 87 <u>1</u> W.	9	8	From kutcha wells.	•••,	8	Herdsmen. on right, at 1 mile from Dur- buree pass 2 wells good water, at 4m. 5f. pass two more, road very heavy and fati- guing to man and horse, over sand hills, country bare. The Runn approaches close to the hills.
	Сирруе,	N. 82 W.	1	4	From a well close on right of road.	••••	5	Shepherds, on a sand hill little distance from the road on right, country parren with thin jungle and grass.
	Raoma-ka-Bazaar	N. 85 W.	10		From wells and tanks, water in tank brackish.	15	100	Large village, plenty of supplies of grain and water, encamping ground on right of vil- lage, road bad over sand hills, with small Leem and Baubool jungle and grass, some cultivation near this village.
abad.	Wand	N, 56 W.	6		From a river with a bund across on right, supposed to be the Koree, wa- ter plentiful and good.		40	Musulmen, graziers, very poor, and scantily supplied with grain, the people are said to be disobliging, road same as last march.
Collector at Hyderabad.	Kuddun	N. 38 W.	10	4		1	200	Large village, supplies and water plentiful, forage procurable at a high rate, encamp- ing ground N. E. on bank of the nulla, road better thro' thin Baubool and Pelow jungle, and less sand hills.
Collect	Meerpoor	N: 22 W.	4	1	,Ditto	1	20	Small village on left of road, and nulla, road crossing several small nullas, which often present difficulties to travellers,
	Oontwala-ka-Gote	N. 60 W.	3		From a well dug a few feet in dry bed of a nulla on		5	Of camelmen, road better, country jungly, and grass.
Į	Hooda ka-Gote	N. 6 E.	••••	7	left Ditto	••••	30	On right, road good, some fields of grain &c. near the village, thin jungle and grass scattered.

180			Dista			Sup	olies.	
Civil Authorities	NAMES OF PLACES.	Bearings.	Miles.	Furlongs.	Water.	Shops-	Houses.	REMARES.
	Brought over			1	From kutcha wells in bed of a dry nulla on right	20	200	Large village, with plenty of supplies, water plentiful, encamping ground on a plain north of village, near some fields, road good through thin Bauhool jungle.
	Budeenah	N. 29 W.	8	3	From pools in bed of a nulla, pleptiful good, and from several kutcha well.		100	Moderate village, cross nulla to it, and en- camp north of village on good and high ground, supplies abundant after giving notice, several nullas or canals oc- cur in this march.
	Sobah-ka-Gote	N. 9W.	ł	1	Erom wells dug in bed of nulla on left.		20	Small village on right of road, thin jungle and grass scattered over the country.
	Тьоог	N. 29 W.		7	Ditte		30	Road and country as before.
	Baloo-ka-Sher	N. 5W.	3		From holes dug in bed of a nulla near.		5	Shepherds, road bad, crossing over severa nullas or canals, country covered with thin Baubool jungle.
:	Hyder Khan-ka-Gote			2	Ditto.,	5	80	On left. The whole of the road much in tersected by canals of different sizes.
	Sodai-ka-Gote		4	1	Ditto		15	Small village. The whole of the road as be fore, country jungly and patches of grass.
	Jaun Mahomed-ka-Gote	N. 17 E.	2	5,	Ditto	1	40	Encamping ground good north of yillage little cultivation about the village, coun- try producing thin jungle and grass, road crossing several canals.
bad.	Tullar-ka-Sher	N. 15 W.	2		From wells in bed of a large nulla on right of	ľ	20	On right, road better, cross 2 canals, coun- try as before.
of Hyderabad.	Chandea-ka-Gote,	Ditto	8	1	village. From wells in bed of a large nulla on right of village.		25	Road bad over many small nullas, country open with little cultivation, some large trees of Baubool and Pelow interspersed with thin jungle and grass.
Collector	Dunda-na-Gote,,	N. 36 W.	4	1	From the Goo- nee river, water plentiful & good.		200	Encamping ground N. E. of village, sup plies scarce, cross several dry nullas or canals, and at 1m. 1f. to Dunda na Gote cross the Goonee, water 11 feet deep, ford easy.
-	Hakimanee-ka-Gote,,.	N. 70 W.	3	••••	Ditto,	15	200	Large village on left, supplies and water plenty, road bad crossing numerous dry canals, cultivation about the villages and bank of the canals, encamping ground between village and river.
	Surdai Soomrai-ka-Gote.	N. 39 W.	   	4	Ditto	2	40	On left of road, and close to the Goonee river, country scattered with thin jungle of Baubool.
	Nussanee-ka-Gote	N, 59W.	3	6	Ditto,	;	15	On left, road very bad, over numerous dry nullas.
	81kh-ka-Gote, .,,	N. 35 W.	2	6	Ditto		10	On right of road and near the river, country producing thin jungle and grass, little cultivation.
	Nuzur Mahomed-ka-Gote	N, 74W.	2	2	Ditto	1	20	On left, road bad crossing many dry nullas, country partially cultivated.
	Mahomed Shah-ka-Gote.	N, 50 W.	4		Ditto,		7	On left, road good, crossing only two smal nullas, country interspersed with smal Baubool jungle, and little cultivation.
	Mahomed Khan-ka-Tanda -	N. 36 W.	8	5	Ditto,	50	500	Small town on the bank of the Goonee river encamping ground S. W. and N. E. o village, near river, supplies of all kinds to be had, country well cultivated, road good crossing a few small dry nullas.
	Hoosein Lagaree-ka-Gute Carried over				Ditto	6	20	On right of road near the Goonee, cultiva- tion with thin jungle scattered.

·( 70 )

			Distances		Sup	plie <b>s.</b>	
Civil Authorities.	NAMES OF PLACES.	Bearings.	Miles. Furlongs.	Water.	Shope.	Houses.	R B M A R K S.
	Brought over Shaik-jo-Gote		190 0 5 2			20	On right of road near river, @ 3 miles from Hoosein Lugaree, cross the Fullailee, ford easy, and the Tomb of Shaik Shodeen on its right bank; Hills on left between these places.
	Vahan-ka-Gote	N. 33 W.	4 6	Ditto	1	25	At about a mile from last place, commence a shikargah extending nearly 21 miles on right bank of the Fullsilee, encamping ground north, between village and river, road good.
Collector of Hyderabad.	Hosurree-ka-Gote	N. 24 W.	4 3	Ditto	15	200	Large village on right close to river, plenty of supplies and a good halting place, road good crossing, few nullas hills about 1 miles on left.
Collector c	Suttai Khan Jumalee- } ka-Gote	N. 20 W.	4 1	Ditto	7	40	On right, close to river, cross 2 small stony hills about half way, ascent and descent easy, country open and thin Baubool jun- gle, cultivation about the villages.
	Hyderabad small Fort	. <b>N. 34 W</b> .	2	. Ditto	abun	dant	Large town, capital of Sinde; The fortress is on a steep rocky hill on right bank of Fullailee river. The residency is 3m. 2f. from the town, direction S. 76 W. and on the left bank of the Indus, Hyderabad is the Head Quarters of the Scinde Field Force.
	Total		210 4				

(Signed) R. H. MACKINTOSH, Capt. Deputy Assist. Qr. Mr. Genl. N. D. A. •

-

~

Deputy Assist. Qr. Mr. Genl's. Office, N. D. A. Camp Ahmedabad, 27th September 1844.

.

----

## ( 71 )

# (71) ROUTE FROM ISLAMCOTE TO HYDERABAD, Surveyed by Bappoo, Private, Guide, in October 1843.

33	]	rveyed by			1	l	
Civil District &	1	Bearings.	Miles.	urlongs.	Water.	Supplies.	REMARES.
<u>54</u>	Islamcote. Kumrai-ka-Turt	¤ N. 61 W.		<u> </u>	From a kut- cha well on left.	None	well north, road very bad over sand hill and nullas, small bushes and grass in th
	Kukraulee	N. 16 W.	••••	5 <u>1</u>	From the above well.	Ditto	village. 4 Shepherds huts, road and country as be fore, cultivation about the villages.
	Ukkairajee-ka-Gote	N. 61 W.	1		From a puc- ka well east of village.		30 Houses on right of road, road good and open, encamping ground east under som trees near the well.
	Vecsasur	N. 58 W.	4		From a kut- cha well N. W. water brackish.	None	12 Huts of Rajpoots, road bad over sand hills and small jungle.
	Keekran <del>ce</del>	N. 81 W.	1	2	From a kut- cha well N. 52 feet deep,	•	10 Huts of Shepherds, road over sand hills country covered with small Baubool bushe and grass in the valleys.
	Mheyat	N. 5E.	1		water good. From a kut- cha well 16 feet deep,wa-		14 Houses of Rajpoots and Dhers, country as before, road good.
	Chelaur	N. 37 W.	7		4 furlongs right of Fort, water plen- tiful, & toler-	20 Shops	Contains 40 houses with a small pucka buil Fort in good repair, halting ground nea it, supplies procurable, road very fatiguin over numerous sand hills, covered wit low jungle of Baubool and other bushes.
Driush Lerniory.	Junjheer	N. 45 W.	8		able From 2 puc- ka wells, one good, the other brack- ish, west of		13 Houses of Rajpoots, road and country a before, cross a dry tank on left hand, er camping ground near the wells under Bar bool trees.
Collector of Hyderaoaq, Di	Sukerdeen	N. 82 W.	11	6	village 8 Kutcha wells on the N.W. 75 feet deep, water plentiful, but becomes brackishin bot weather, one well on right of good water		Large village containing 107 houses, inha bitants of all castes and professions, sup pliesand forage plentiful; stage, encamp ing ground near the vegetable garden an well, and under trees, road heavy and ba over many sand hills. The Thull on righ
Collector	Sowree	S. 85 W.	3	5	near garden. From a kut- cha well N. W.of village, water little brackish.		8 Houses of Beloochees, jungle of Bauboo Peloo and Jow, cross two nullas, ban rather steep and difficult for cattle t cross, soil sandy, road better, the san hills terminate at Sukerdeen.
	Usabo-jo-Ġote	S. 77 ₩.	4		From a puc- ka wellN.W. of place, wa- ter good.		10 Beloochees huts, country level but covere with jungle of Peloo, road good, belong to Nusseer Khan; good balting groun near the well, under some large trees of Baubool and Leem.
	Rahmore-jo-Gote	S. 54 ₩.	2	••••	From 3 wells in bed of a tank N. W. water good,		23 Houses, Sindians, good ground for er camping near the wells, read good, cour try level, but jungly.
	Derraila	N. 80 W.	5	1	and plentiful. From a well in dry bed of tank, south.	Ditto	10 Musulmans huts, country level, roa through dense jungle of Baubool an Peloo on this march, encamping groun very good under large trees on bank of the tank.
	Jaun Mahomed Tal- ) poor-ka-Gote 5	S. 86 W.	15	4	Pooran river with one foot water in it.	-	Large village containing about 140 houses of all castes, water and supplies abundan country level and open, low Baubool jun gle, road good; cross the river, and en camp on the village side, @ 9 mile cross a dry tank left, at 10m. 2f. a null and few huts of Fishermen's left, at 11m of a smell bardet up left 4 furthers of
1	. Carried over	ł	77	.6	1	1	6f a small hamlet on left 4 furlongs of called Kulloee-ka-gaum.

cus «			Dista	nces.			
Poll. Authority.	NAMES OF PLACES.	Bearings.	Miles.	Furlongs.	Water.	Supplies.	REMARKS.
	Brought over Deetomair-jo-Gote	N. 73 W.	77 3		From a well in dry bed of a tank.	None	27 Straggling huts, Musulman, road and country as before, cross a dry nulla on road.
	Synd Arubshah-no-Gote.	N. 54 W.	2	}	From wells dug in bed of a large dry nulla, water good and	_	40 Houses, all Musulman, road good through low jungle, cross three dry nallas cultivation about the villages.
	Noannee	N. 36 W.		5	plentiful.		41 Houses with a small mud Fort right of village, I nhabitants Beloochees and Coo- lees, ground for encampment on left of village, road good.
	Ajee Sheal-ka-Gote	S. 69 W	1	1	Ditto 3 furlongs right of vil- lage.		5 Huts, Sindians, cross Meer Nusseer Khan's nulla at Noannee, dry now, banka low.
	Ahvun Sindee-ka-Gote	S. 65 W.	2	6	Ditto	Ditto	5 Huts left of road, cultivation about the villages, cross three dry nullas,
, <b>.</b>	Goolam Chandea-ka-Gote	S. 75 W.	1	2	From wells dug in bed of a large dry nulla 3 fur- longs right of village, wa- ter good and plentiful.	•	13 Houses, of Beloochees, Loannas and Sindians, road good, cross a dry nulla, the country is tolerably cultivated about the villages, having many small streams or canals with low banks, which admit of irrigation.
A RALINI J	Mahomed Belooch-ka- Gote}	N. 71 W.	3	4	Ditto	None	7 Musulmans huts, jungle, cultivation here and there, cross 6 dry nullas on this march.
ALLERIOL ACTENDING	Juskance-jo-Gote	N. 59 W.		7	From 2 large dry nullas on right and left, wells dug in it, water good	<b>"</b>	7 Huts, Sindians, country open, low jungle, road good, Bajree, Moong, Jambah &c. is cultivated, one-fourth of the produce is exacted as the revenue to Government.
Jucament	Juskance-jo-Gote	N. 85 W.	2	3	& plentiful, Ditto	Ditto	7 Huts on right of road, road good, coun- try covered with low Baubool, jungle and other bushes, cultivation about the vil- lages.
CARGENERAL TA TOTOTA	Phor Sindee-ka	S. 73 W.	1	1	From wells dug in dry bed of a nulla left, water good & plen- nful.		20 Houses, Musulman, left of road, road and country as before, with some cultiva- tion.
5	Goolam Ally-ka-Tanda	N. 82 W.	1				Large place of 168 houses, supplies, forage, wood &c. in abundance, cross the Reyn river close to, with stream of water one foot, about 110 yards wide, ford easy; road good, country level with jungle scattered, good encamping ground on left of village on the bank of the river; pass the village of Joonajay on left about half way.
-	Guvur-ka-Gote	<b>S.</b> 89 W.	2	1	Water brought from Dadhka- Sher, which is S. S. E. of this place, about 4 fur,		19 Houses, cross a nulla, road good, culti- yation near the villages.
-	Rohill Calroo-ka-Gote	N. 85 W.	4	8	longs on left. Pits dug in dry bed of a nulla near.	Disto	10 Huts Musulman, cross seven dry nullar on this march, road and country as before, little cultivation, ground good and exten- sive for halting S of village; at 2m. 17. pass Mugureea Sindec-ka-gote 1 mile left of road.
	Shaik Beer-ka-Gots	N. 45 W.	11		From a puc- ka well close on right of village, water good & plen-	,, <b>,</b>	Moderate village of 90 houses, supplies pro- curable for a wing of Native Regiment, encamping ground extensive north, and near the well, the musjeed of Shaik, Beer is very handsome; cross 6 nullas,
	Carried over.	• • • • • • • • • • • • •	117		tifal.		road good, soil sandy, low jungle.

1	73	<b>\</b>
4	19	)

		·	Dista			• • • •	-
	NAMES OF PLACES.	Bearings.	Miles.	Furlongs.	Water.	Supplies.	REMARK 6.
ĩ	Brought forward Goolam Taimon-ka-Gote.		117	8	From wells dug in bed of a nulla right of village and close.		S Huts; cross 6 small dry nullas, cou interspersed with low Baubool jungle other bushes, soil sandy; at 1m. 6f. Dundye Peer-ka Musjeed on right a two furlongs off the road.
C	Gootana-ka-Gote	Ņ. 74 W.	8	1	Diţto	₽ìţto	20 Houses of Musulmen, cross 5 dry cat rather steep and difficult for camels to country and road as before, pass at a half way the village of Mehrab.
	Joonaijay-ka-Gote	N. 61 W.	1	1	From a kut- cha well on left of road, water good, and two ca- nals.		15 Huts on right between two canals, c four dry canals from last place, road different.
	Manchee-ka-Gote. , , , , .	S. 69 W.	1	••••	From wells dug in bed of the nullas.		5 Huts on left near a canal, road country as before. The village of M med Balooch opposite on right about mile off.
	Veed-ka-Gote,,	N. 57 W.	3	5	Ditto	Dițto,	10 Huts right of toad, at 5 furlongs the small hamlet Oodaija, road as fore over four nullas, banks rather's rendering it difficult for cattle to cr at 1m. if. pass the tomb of Shaik Rai
	Casum Faqueer-ke-Vussee	N. 89 W.	2	••••	Ditto	1 Banian.	15 Huts on left of road, road indifferen account of the several canals on the ro cultivation about the villages, ground encamping on the north of village ex sive.
	Kherah Jumales-ka- Gote}	N.76 W.	8	1	Fulailee ri- ver,abundant		15 Houses at foot of a hill, chiefly Bani at Im. 3f. come to the Fulailee river i where the road leads through its bed in dry part, water on the right hand, banks.
	Hyderabad,,,, ,, ,,,,,	N, 72 W.	1	8	Ditto	Abundant	The fortress is situated on a rocky hill, very steep in some parts, the town of on left of it; The Fulailee a brance the Indus runs close to it. The Baza well supplied. The Fulailee was only feet deep. and ford good, when the g crossed it in October last, and about yards broad from bank to bank, sti about 40 yards in breadth. The resid is about 3 miles from the town on bank of the Indus.

### (74)

ROUTE FR	ОМ	ISLAMCOTE TO	VEERÁWÓŴ;
Surveyed by Hunmantoo	in the	month of September 1844.	Measured with Perambulator.

it.	•	-	Dista	nces.		Supp	lies.	
Poll. Authority	NAMES OF PLACES.	Bearings.	Miles.	Furlongs.	Water.	Shops.	Houses.	REMARKS.
	ISLAMCOTE TO.							
	Катгеа	S. 78 E.	11	5}	One pucka brick built well 112 feet deep, water plen- tiful, and brac- kish.		27	Syuds, Musulman and Bheels; encampin ground on a plain near well, country co vered with sand hills, with low jungle an grass.
	Borelee	S. 58 E.	6	1	One well 90 feet deep, water sweet and plentiful.		11	Rajpoots, Syuds and Bheels, Veerawow Pu gunna, sand hills right and left all th way, encamping ground near the wel country as before, road heavy.
	Saya	S. 67 E.	4	5 、	One kutcha well, water brackish, 66 feet deep.		6	Musulman and Bheels, road and country : before, purgunna Veerawow.
	Lakeetoba	S 70 E.	2	7	One well 3 fur- longs S. 5. E. of village, water sweet and plenti-	ĺ	12	Musulman and Bheels, road crossing over several sand hills, country covered with grass and low jungle, little cultivation near the village.
	Kurnoree	S. 51 E.	3	5	ful, 54 feet deep. One kutcha well, 3 feet water, and 18 feet from the surface, sweet now but becomes brackish in hot weather, not very		5	Musulman (Sanda,) country open, think scattered with grass and jungle, road be ter, Veerawow purgunna.
	Summo Mahomed Khan.	S. 30 E.	1	3	plentiful. One well near village, and 5 more S. 40 W. of village at foot of a hill, water sweet and near the sur- face, with 3 feet		23	Musulman and Bheels, road good, encaming ground extensive, and open near the wells at the foot of the hill.
	Dabbra	S. 80 E.	8′	5	water in each. One well, not drinkable, water is brought from Verawow.	·	8	Rajpoots (Rabtore) and Gosaens; @ 21 31f cross Runn, 1m. 3f. broad; @ 5m. 51 cross another small Runn 1m. 2f. wid road hard over it.
	Veerawow	S. 85 E.	3	••••	From 10 jeeras in bed of three tanks, and two wells, water good and plentiful.		195	Large village, containing all castes, suppli- plenty, encamping ground south near tank at the foot of a rocky bill, countr jungle and grass, some cultivation, Ladaje Tacoor.
	Total	• • • • • • • • • • •	41	7				
	Nuggur Parkur	South	11	9		1	1	
	Total		53	1				

The route from Hyderabad to Deesa, via Islamcote, Veerawow and across the Runn by Sooseegaum, will be,

\*

.

Total......279 2

E. P. DEL HOSTE, Captain. Actg. Assist. Qr. Mr. Genl. of the Army.

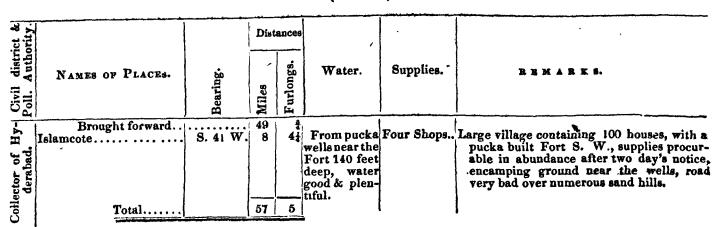
.

#### . (75)

.-

### ROUTE FROM WANGA BAZAAR TO ISLAMCOTE. Surveyed by Bappoo, Private Guide, in the month of September 1843.

				Distances.				
	NAMES OF PLACES.	Bearings.		Miles.	Furlongs.	Water.	Supplies.	REMARKS.
	Vanga Bazaar to			••••	••••			Wanga Bazaar is a moderate sized village the Pooran river, crossed the river in boat, water and supplies plentiful T surrounding country is overspread wi jungle, cultivation about the villages. The fields are irrigated from the canals while are numerous, and the only means by while agriculture is carried on in this country.
8	yud-ka-Gote	S. 66 V	v.	3	4	From a well in bed of pulla.		3 Huts on bank of a large canal or null which cross to, road good, country jung
V	Vand	N. 74 V	v.	4	5]	From a large tank or Dund, water good.		5 Shepherds huts; sand hills commence both sides, road between in valley, hear sand, country interspersed with low jung and grass, pass a small nulla and 2 tan dry.
R	Ceytlauree	N. 40 V	<b>v</b> .	2		From kut- cha wells, W. 2 furlongs off village.	]	8 Huts of Musulman about half mile l of road in a valley, halting ground we near the wells, sand hills continue. ro between, cross a sand hill.
G	doordie-ka-Turr	S. 85 V	۲.	3	1	From kut- cha wells.	Ditto	5 Huts on top of a sand hill, Sindees, ro and country as hefore; sand hills contin quite close, cross a small sand hill, a a nulla dry.
N	lodoor-ka-Turr	N. 55 V	v.	3	1	From wells, 5 furlong; S. E. of village, road in val- ley.		12 Houses, road heavy through valley, he end here; cross and recross a dry nu and a sand hill, country covered with Ba bool and other wild shrubs.
E	laylaria-ka-Gote	N. 73 W	7.	6	7	From a kut- cha well.	Ditto	3 Shepherds huts on top of a small sa hill, road bad over sand hills and valle very loose, at 5 turlongs from Modoor p 4 wells of good water on night, from he the hills commence on the sides of t road, country covered with Baubool a other wild shrubs.
P	osurkay-ka-Turr	N. 71 V	v.	2		From a tanks 5 furlongs S. W. of place, left of road, water good.		6 Huts of shepherds and cowherds 2 fi longs left of road, road over sand hills a nulias, at 1 mile pass a dry nulla and o serted village on right, encamping grou good under trees near the tank, coun- jungly
E	)urar-ka-Gote	N. 76 V	v.	2	-	From a well north of vil- lage.		8 Huts, Rajpoots, on a hill, road as befo
D	Littee na Sher	N. 82 V	₹.	2	31	From 2 good pucka wells near the ghur- ry, and seve- ral kutcha wells in the neighbour- hood.	abundant.	Containing 300 houses with a Ghurry, sou of town, the inside in runs, good halti place in the Ghurry for 2 or 300 men, near wells outside under some trees; ro bad over sand hills, country jungly, fors procurable.
E	Buppurba	N. 73 V	v.	4		From a puc- ka well,2 fur- longs N. W. of village.		4 Rajpoots huts, road very heavy, coun- jungly, cross two dry nullas, grass in t valleys.
E	Khoongar	N. 76 V	<b>▼</b> .	• 6	1	Pucka well 2 furlongs E. water good		5 Huts on a sand hill, cultivation, ro very loose over sand hills, very distress to cross, low jungle.
3	littree	N. 54 V	<b>v</b> .	2	3}	and plentiful. Wells dug in bed of a dry tank on the road S.	Ditto	8 Hutson a hill, road and country as befo
F	Cukraulee	N. 78 V	v	4	4	East. From a well one mile S.	Ditto	4 Shepherds huts, road bad over sand hill and 2 dry nullas.
L	Jkkairajee-ka-Gote	N. 63 V	v.	1	21	W. Four Duc-	Two Shops.	30 Houses, Rajpoots and Meywarries, e



ROUTE FROM WANGA BAZAAR TO TATTA. Surveyed by Oreesing in October 1843.

-----

			Dista	nces.				
	NAMES OF PLACES.	Bearing.	Miles.	Furlongs.	Water.	Supplies.	REMARKS.	
1	Wanga Bazaar			••••			Contains about 80 houses, supplies procu ble from 11 Shops, situated on the ba of the Pooran river, bed dry, good wa is procured from pools and wells dug the bed of river. The country is cover with Jow, or the wild Cyprus, cultivat about the village. The people very ci good encamping ground on the banks the river.	
	Meer Bahadoor-ka-Gote.	West	5	71	From pits dug iu bed of a canal close.	1	Small hamlet of 7 grass huts; at 4 furlor pass a small dry canal, at 1m. 2½f. anot canal 10 yards wide, at 1m. 6½f. a ma zine on left, and on right a small mud f in ruins belonging to Sheer Mahom thick Baubool jungle covered about t part; at 2m. 2f. pass a large canal with ter in it and gcod, at 4m. 3½f. a small of tank on left.	
	Chungheh-ka-Gote	'S. 85 W	. 3	8	Ditto	15 Shops	35 Houses, stage village, encamping grou west, country less jungly, some culti tion; at 2 furlongs pass a dry canal wh in the rains overflows, at 2 miles p another small dry canal,	
	Dullenjee-ka-Gote	S. 88 W	. 1	.5	One well of good water.	None	14 Huts, cultivation, road good throu jungle.	
	Nunday Talpoor-ka-Sher.	N. 64 W	12	4	From two large canals, water plenty and good.		Large village containing 381 houses, go halting place between canal and villa supplies of all kinds; pass two small of canals on the march, country jungly.	
	Jeewara-ka-Gote	West		5	From the same canals.	None	2 Huts, pass the two large canals call "Sairwah" water breast high; In t rains it overflows the adjacent countr country jungly.	
	Momin-ka-Gote	N83 <sup>,</sup> W	. 1	• • • •	From pits in bed of a canal little way off to the		3 Grass huts, cultivation, road good throu fields.	
	Seallah-ka-Gote	N. 88 Ŵ	•	6	right. Ditto	Ditto	10 Huts, Sindians, a canal with water right of the village.	
	Khojahnuzur-ka-Gote	N. 87 W.	. 1	4	From nulla close or right		Ditto, cultivators, country jungly, a mile pass two fishermens huts on right.	
	Allee Morad-ka-Killah	N. 75 W	• • • • •	2	Ditto 🕂	`Ditto	5 Hut, the fort in ruins, country as fore.	
	Carried over		17	41	÷ .	↓ → ↓ 		

•

					(77	)	
بر ور ۲	1		Diste	- ances.	1	1	· · · · · · · · · · · · · · · · · · ·
Civil district & Poll. Authority.	NAMÉS OF PLACES.	Bearings.	Miles.	Furlongs.	Water.	Supplies.	- REMARKS.
	Brought forward		16	43	}		
	Markah-ka-Gaum	Ditto	•••••	5	Goonee river 3 feet deep, good water.	None	20 Houses on the bank of the river, which is crossed here, country subject to inund tion in the rains, soil black, road narro through Baubool and low jungle.
٤	Balooch-ka-Gote	S. 68 W.	1	1	From a ca- nal by dig- ging pits in		7 Huts, at 41 furlongs pass a small dr nulla, country the same.
	Boorbooree-ka-Gote	S. 64 W.	I	ı	its bed. Ditto	Ditto	30 Houses, pass 3 small canals, and 2 hu Fishermens about half.
	Kullora	N. 79 W.	2		Ditto	7 Shops	40 Houses, stage, encamping ground ea near a small tank, country jungly, cro canal at Boorbooree, supplies moderate.
	Balooch-ka-Gote	<b>S.</b> 50 W.	1	<i>.</i>	Ditto	None	5 Grass huts, cultivators, jungle, road na row, cross a canal near this place.
	Nooneeshah-ka-Gote	S. 82 W.			A well in the jungle a little way off on left.		4 Huts, cultivators, country as before.
	Jokakubbee Shah-ka- Gote	N, 71 W.	1	2	l kutcha well.	2 Banians	40 Houses, cultivation, of Rice, Bajre Joor, Jamboo, Teel &c. country jung at 34 furlongs cross a dry pulla.
Territory.	Buddeena	N. 63 W.	2	6	Ryara and Goonee ri- vers, full of water and deep.	-	Large village of 257 houses, cultivators, su plies of all kinds, forage, wood &c., go halting place, crossed the two rivers in bo which remain full for 6 months, wh dry water is got by digging holes, the w ter from the (soonee runs into these river road good, less jungle.
British	Титтуе	N. 84 W.	11	1	Small tank and nulla.	12 Shops	183 Houses, supplies procurable of Rid Flour, Bajree, Fish &c., stage villag road good over a plain, scattered wi bushes and muddy in places.
	Jeejo-ka-Gote	N. 87 W.	2	2	l kutcha well.	None	Small hamlet of 5 grass huts of cultivato road good, at 1m. 2f. cross a dry canal.
_	Dullenjee-ka-Gote	.S. 71 ₩.	5		Small tank, when dry, by digging holes		15 Houses, road good through thick jung of Baubool, at 6 furlongs cross a dry nal, at 3m. 1f. cross another.
-	Jutt-ka-Gote	N. 88 W.	3	2	in the Peeth river and a		10 shepherds huts, jungle, at 2m. 5f. fro Dhullenjee cross a canal with little wa in it, and good.
	Jutt-ka-Gote	S. 69 ₩.	3	2	canal. One kutcha well, water sweet.	Ditto	5 Shepherds huts, road good over a pla soil black, muddy in the rains, and did cult to cross; at 4 furlongs from last plac cross the Peeth river, Shaikra Peer bea ing S. 75 W.
• ?	Kunnai-ka-Sher	S. 45 W.	2		Kutcha wells water good.		Only 5 huts of Belooches, road good, at 1 4f. cross a dry canal, at 2m. 4f. cross a ther. Thick Baubool jungle.
,	Futtehpoor	Ditto	1	4	From a tank, and good.	8 Shops. ,.	70 Houses, supplies procurable for a sm party, encamping ground N. N. W. of v lage, road good through low jungle, 24 furlongs from Kunnai pass a Moso right.
	Gullola	N. 60 W.	1	1	From pits in a canal close by.		15 Sindians, road as before, at 7 furlor cross a canal with little water in it.
*	Chupra	Ditto	2	4	Dhonga ri- ver.	Ditto	10 Houses belonging to Jummal Syn thick jungle, road through, water is pr cured from digging in bed of river; at h 21f. cross a dry canal.

1	70	N.
	10	)

Ĕ			Dista 				
Foll. Authority.	NAMES OF PLACES.	Bearings.	Miles.	Furlongs.	Water.	Supplies.	REMARKS.
	Brought forward		59	7 <u>1</u>			, •
	Sandaijee	N. 79 W.	, 3	4	From a ca- nal on right with good water.		8 Huts, road good through Baubool jun and long grass; at 2m. 1f. cross ac nulla or canal, at 3m. 1f. pass anoth Sunduijee, on left'5 huts.
	Moolna-ka-Gote	N. 59 W.	2	2	Ditto	Ditto	10 Huts of Fishermen, road good, jun less, a canal running on right all the w at 4 furlongs cross a dry canal, at 2 mi another.
	Meerpoor	N. 74 W.	2		3 Tanks and 3 pucka wells water plenty and good.	5]	Small Town, belonging to Sher Mahom good encamping ground east on a plu road good, at 1m. If. pass a canal, one the long from it pass another, both dry.
	Syud-ka-Gote	N. 51 W.	3	3	Mamoorda river,andfron canals.	None	5 Huts, Faqueer's (beggars,) at 21 furlo cross a dry canal, 2 furlongs further a ther, road good, cross the canals at place over a pucka bridge.
	Dhurgaum	Ditto	3	1	Pinjaree ri- ver, plenty and good wa- ter.	1	120 houses, supplies procurable, good h ing ground on the north under Man trees, road good, Mamoorda run on left the whole way, cross the Pinja here by an easy ford, but in the rains b ply.
	Bulleeshah-ka-Gote	S. 80 W.	1	2	Mamoorda river.	2 Shops	70 Houses, on right is a Shikarkah of S Mahomed, road good, jungle.
	Hoosein Syud-ka-Gote	S. 48 W.	5	1	From a ca- nal on left.	None	5 Huts, road through thick Jow jun at 4 furlongs cross a dry canal, at 6 longs another, at 7 i ditto, cross a th at 1 mile a fourth, and at the 4th mile a dund with water in it and good.
	Keybur-ka-Gote	N. 78 W.	<i>.</i>	3	Ditto	Ditto	5 Huts cultivators, road better.
	Beecholai-ka-Gote	S. 89 W.	2	5	Ditto	Ditto	7 Huts, ditto, ditto, a canal runn left of road the whole distance, wh cross here a little way off.
	Bheylah,	S. 72 W.	1	7	Indus river	10 Shops	105 Houses, on right bank of the Indus, camping ground extensive east and w The breadth of the river here is 3m, From Bheylah for 7 furlongs crossed bed, then for 2m. 5]. the bed is dry, c sisting of sand banks and jungle. On opposite bank runs a stream of wa about a furlong broad and shallow.
	Faqueer-ka-Gote	N. 86 W.	3	6	Ditto	12 Shops	52 Houses, on left bank of the river, supp procurable.
	Tatta	S. 79 W.	2	-	Tanks and wells,& from the Indus ri- ver.	l)	Large Town, the site of old camp west town, road good, Rice is grown here abundance. The food of the Inhabits is chiefly fish and rice. The country is vered with milk bush, and other shru water is procured from an immense de under ground. The Indus runs to eastward about 24 miles, during monsoon, part of the low country inundated.
1	Total	}	91	81			

;	(79).
	ROUTE FROM WANGA BAZAAR TO LUCKPUT.
	Surveyed by Bappoo, in the month of December 1834.

it &			Dista	nces.			
Civil district & Poll. Authority.	NAMES OF PLACES.	Bearings.	Miles.	Furlongs.	Water.	Supplies.	BEMARKS.
	WANGA BAXAAR TO. Dayrun-jo-Gote	8. 29 W	2	2	Pooran ri- ver.	None	8 Huts Shepherds, country thick jungle of Jow, Baubool &c., road indifferent, cross and recross the Pooran river, dry, water in pools, banks low.
	Shaikun-jo-Gote	S. 56 W	. 4	2	By digging wells in bed of sandy ri- ver.	ļ	18 Houses on right of river, which cross country as before, road tolerable, cross 4 small dry nullas.
	Notekaunee Bolooch- ka-Gote	S. 44 W	. 1	1	1		23 Houses, cross one dry nulla, country tol- erably cultivated, but much interspersed with bushes of Baubool and other wild shrubs.
	Mora Sindee-ka-Gote	S. 71 W	. 3	Į –	-	Two Shops	24 Houses, country as before, cross the dund over a bridge.
British Territory.	Mittee	9. 25 W	• 6		From kut- cha wells N. W. of village	Four Shops Moderate.	24 Houses, country jungly, road good about 2 miles east of village is Nahawa Garree's tomb, there are high sand hills in this direction; cross two large canals good encamping ground west of village on open ground.
	Dudkai-ka-Gote	.S. 87 ₩	. 3	5	From wells west of vil- lage, and right of road		7 Huts, Sindee, cultivation near the villages cross 5 dry nullas, two of which are large but of no consequence.
	Gote	S. 77 W	. 1	6	From wells N.E.of village	Ditto	9 Huts, Kesskeylee Balooch, cross 3 small dry nullas, country jungly.
•	Kuddun-ka-Sher	N. 57 W	. 1		wells N. W. of village and a tank, little water & brac-	plies abun- dant in grain and	Large village, containing 143 houses, coun- try very jungly, road tolerable through in for fout passengers, encamping ground S. W. on right of tank.
derabad.	Esau Notyar-ka-Gote	S. 27 W	• 4	1	h mile S. W.		20 Houses on right of a large canal, dry, road better, one small dry canal cross.
	Goolun Sindee-ka-Gote	Ditto	·   • • • •	5	of village. From same tank.	Dìtto	20 Houses on right of canal and road, thick jungle on the banks of the canal, road good.
Collecto	Bodamee	S. 17 W	2		From Kut- cha wells N W of village and good.	procurable	60 Houses, good halting ground under trees west, and near a canal, country less jun- gly, road good.
	Sodai-jo-Gote	Ditto	1	5	From wells west of vil- lage, good.		20 Houses, Shepherds and cultivators, road good, cross a small dry nulla near Boda- mee.
	Mehrab-ka-Gote	S. 3W.	. 1	6	One well S. W. of village		20 Houses, ditto ditto.
	Soorun-jo-Gote	S. 52 W.	. •4	••••	water good. Canal, plen- ty water and good.	One Shop,	15 Huts, on left of a canal called "Shaikun- ka-Garree" good halting place, travellers supply themselves with water here before crossing the Runn pass.
	Kotree	S. 19 W.	. 31	1	None.	None	Resting place; at 5m. 7f. from Soorun com- mence the Runn, which from a distance appears covered with water, but when ap- roached, the deception is discovered to proceed from a thin coat of salt, the soil is good, but the people are afraid to culti- vate the ground, there are 13 stakes with dubburs at the top. placed as marks on the Runn to guide travellers.
	Luckput			••••	Abundent & good from tanks outside the fort.		Large place surrounded by a wall, situated on S. bank of the Koree river, which communicates with the gulph of Cutch, cross the river to Luckput; merchants proceed by this place with goods to Hy- derabad in Scinde.
: Dept	utu Assist. Or. Mr. Genl's	. Office, N	. D.	<u>  4</u> <u>.</u>	<b>!</b>	(Sij	gned) R. H. MACKINTOSH, Capt.
- C	amp Ahmedabad, 27th Sept	ember 1844	-			1	Deputy Assist. Qr: Mr. Genl. N. D. A.

### (80)

,

ROUTE FROM	WANGA	BAZAAR	VIA N	OWACOTE	ΤO	OMERCOTE.
	Surveyed by	Oreesing, in the	e month of	November 1843	•	

rity		Distances.						
<b>Poll.</b> Authority.	NAMES OF PLACES.	Bearings.	Miles.	Furlongs.	Water.	Supplies.	REMARKS.	
	WANGA BAZAAR. Kulloee	N. 20 E.	. 2	7	Pooran ri- ver.	13 Shops	32 Houses on right, Pooran river on lei about 3 furlongs distant, road throug thick Jow jungle; at 1m. 1f. cross a dr nulla or canal, at 2m, 1f. cross another cultivation.	
	Peet	N. 26 E	. 6	3	One well in nulla, water brackish.	None	11 Huts, Musulman. road as before, hill appear on right about two miles distan- called "Thull," at 3 furlongs from Kul loee cross small dry nulla, and anothe near Peet.	
	Indailee	N. 45W.	6	0	One well on right, water good.	Ditto	8 Straggling hills on rising ground, roa through jungle. The bills continue o right.	
	Nowacote	N. 47 E	. 5	3	4 wells, the 2 outside fort good, 2 inside very bad & very deep.		5 Shepherds huts, with the fort on a sma hill, outpost of 50 Sepoys reside in i pucka built, and is 124 feet square insid and mounts 9 Guns; country and road before, little cultivation.	
	Lodee	N. 36 E	. 1	3	well, water	One Shop	9 Houses, Musluman country less jungl road good, cultivation of all kinds of grai	
	Junnana	N. 41 E	. 2	2	good. One kutcha well seven furlongs on		7 Sheppherds huts, country as before, sun hills on right about 5 furlongs off.	
	Moolna-ja-Gote	N. 15 E	1	2	right. From the same well.	None	10 Huts, road good with some cultivation near village.	
	Ramtulla Syud-ka-Gote.	N. 31 E	2	2	One kutcha well, water	Ditto	12 Huts, country jungly, sand hills calle the "Thull " continue on right	
	Eyed	N. 62 E	• ••••	7	One kutcha well west, & good.	Ditto	22 Huts, Musulman shepherds, road heav sand. The "Thull" continue on right	
	Notah	N. 25 W	4	4		18 Shops	100 Houses, supplies procurable for a company of men, encamping ground north country covered with low jungle and grast road heavy. The "Thull" on right.	
	Runnabon	N. 26 E	. 6	6	One kutcha well on right, good.	None	12. Huts, shepherds, country as before. The "Thull" on right, at 71 furlongs from Notah on left pass a well of good water.	
	Sukerdeen Nubbee Sher	N. 46 E	. 1	5	8 kutcha wells on the N. W 75 feet deep, plenty of water, but becomes brackish in hot season.	-	Large village, containing 107 houses of a tribes, supplies procurable, forage plent ful, encamping ground near a vegetabl garden and well, and under trees a mi further; country less jungle, road heav sand. The "Thull," sand hills close of right.	
	Thoora	N. 4 E	2	4		None,,	10 Huts, Musulmen, country as before.	
	Chorawa	N. 4 E	8	5	One kutcha	limitted	20 Huts, Musulman, at 1m. 1f. from Theorer cross a sand hill, heavy sand, low jungl good halting place west of village.	
	Kaijurolla				well one mile		30 Houses, road good, country more open high sand hills on right.	
	Omercote	N. 12 E	3	3	west. 1 large tank and 2 kutcha wells, water good.	l ·	Large place containing 300 houses, with mud fort on left, the town on righ Supplies of grain and forage plentifu cross two small sand hills, country ver sterile, but cultivation is carried on to small extent, rice is the principal articl of export.	
- [	• ,		1				or capore	

The above with the last route from Wanga Bazaar to Luckput completes the route between Luckput and Omerkote, making the total distance 132 miles. Depy. Assist. Qr. Mr. Genl's. Office N. D. A. Camp Ahmedabad, 6th August 1844. Depy. Assist. Qr. Mr. Genl. of the Army.

## ( 81 )

ROUTE FRQ	M TAMPEE ON	THE LOONEE	RIVER TO ISLAMCOTE.
Surveyed by	Hunmantoo, Second Gu	ide in September 1844.	Measured with Perambulator.
	······		1

t &			Dista			Sup	plies.	
district &								
h Ai	NAMES OF PLACES.	Bearings	es.	urlongs.	Water.	Shops.	Houses.	REMARKS.,
Civil Poll.		Bea	Miles.	Fur	<u> </u>	Sho	H	
Jood- poor.	Tampee		••••	••••		••••	••••	Tampee in on right bank of a branch of the Loonee river, a village containing 20 Shops, and 200 houses, water plenti- ful, in Jeeras in bed of river, now sweet, but becomes brackish in the hot wea- ther
33	Bheemghur	N. 84 W.	4		From 2 kutcha wells on léft, with 3 feet water, and 35f. from the sur- face brackish.	dese	rted.	A few grass huts standing empty, road heavy sand, and over a succession of sand hills, covered withgrass and small jungle of Baubool, Pelow &c.
33	Vaidee	N. 75 W.	3		Two wells on right,water sweet 6 feet from the surface.	1	2	Shepherd s on a small hill, road over se- veral small sand hills, at 2m. 3f cross a piece of hollow ground, earth black, with brackish water on left, in the rains contains water, and overflows the coun- ty from village to village.
"	Pinorsria	N. 73 W.	8		One pucka well and one kutcha, very deep, water plenty but brack- ish.		19	Charuns and Rajpoots, encamping ground on left near the wells, country called "Thull" or "Sandy Desert," hills co- vered with grass and jungle.
<b>9</b> 3	Pagleea	N. 62 W.	5	••••	One kutcha well on right 90 feet from the surface, water brackish.		7	Rajpoots and Dhers, some cultivation, but all destroyed by locusts, when Hunmuntoo passed, place likely to be deserted soon in consequence; besides the people of this country are constantly moving for pasturage for their cattle, and also for water.
<b>\$</b> 7	Boowar	N. 58 W.	8	5	One pucka well on right 120 feet deep, water plen- ty but brackish.		31	Musulman, Kosabs and Bheels, encamp- ing ground west of well, road bad over sand hills, country covered with small Jungle and grass.
Seinde	Jaun Pauleea	Ŋ. 70 W.	11		From one well on left 150 feet deep, water plen- ty but brackish.		10	Musulman, country open to the right, encamping ground near the well on west, road generally over sand bills and small valleys in succession with low jungle and grass.
"	Rahwutsir	S. 88 W.	•11	_	One well, left, water plentitul but brackish, 156 feet deep.		15	Musulman (Oonad,) emcamping ground near the well, road very heavy sand, grass and Jungle of Baubool scattered over the country.
"	Koodee Fort	S. 80 W.	11	-	Several wells bave fallon in, but there are 4 wells S. W. of the fort, plentiful but brackish.	_	17	The fort is on the right with an outpost of 40 Sepoys and a native Officer from IX. Regt. N. I.; encamping ground west near the wells, country as before.
v	Tareeana	N. 51 W.	13	11	One well with plenty of water, brackish 242 feet deep.		ਲੇ	Nearly deserted, encamping ground ex- tensive east of village. There is another route from Koodee by Rajoora, (see protracted route,) but not frequented on account of scarcity of water, the wells at the stages having fallen in, this route is therefore preferable, and is more direct.
, ,33	Abreah-ka-Thull	S. 63 W.	11		One well fallen in, water is brought from Singara-ka-Ghur		7	On a sand hill, Musulman and Bheels, road over sand hills, country, covered with grass and low jungle.
,,	Singara-ka-Ghur	S. 86₩.	2	2)	1 Puckawell 150 feet deep, water salt.	1	<b>8</b>	And a small fort, out post of 16 horse un- der Political Agent at Bhooj, encamping ground outside fort near well.
<b>37</b>	Islam Cote	S. `55 ₩.	10	_	2 Wells 156 feet deep, water plen- tiful, but brack- ish, 2 have fal- len in since Oct.		50	With a brick fort, encamping ground near the wells between village and fort, ou N. W. of fort on plain extensive, out post of 12 Kosah horse under Poll. Agent at Bhooj, inhabitants leaving on ac-
	Total		97	1	lest.	(		count of no rain having fallen.

## ( 82 )

•

ROUTE	FROM	BALMEE	R TO SIEW	KOTRA.
Surveyed by private	guide Gunga	ideen in 1835,	under the directions of	f Čaptain Richards.

۲ <u>۲</u>			Dista	nces.		Sup	plies.	· ·
Civil district & Poll. Authority.	NAMES OF PLACES.	Bearings.	Miles.	Furlongs.	Water.	Shops.	Houses.	, BEMARKS.
3	Balmeer Camp to		• • • •		-	••••		The fort of Balmeer is situated on a rocky hill, country covered with jungle. The eamp is about 3 miles N. E. of it, supplies plentiful at a high rate, water from 2 tanks 4 wells, one good.
5	Badrez	N. 28 W.	11	5	From 2 wells in dry bed of tanks, water good and plentiful.		100	Road good, soil sand and stone, some culti vation and thin jungle over the country encamping ground S. E. on a plain, sup plies limited.
	Wysala	N. 65 W.	4	3	From 5 wells & a tank, water good and plentiful.	18	146 `	Large village, at the foot of a rocky hill with a stone fort on another hill south o village, supplies and water plentiful, en camping ground east of village, road bet ter, hard and between hills.
	Aklee	N. 2W.	9	5	From 6 wells, water good, there is a tank, but dry.		49	Road over sand hill, country open and scat tered with thin jungle, encamping ground south of village.
•	Siew Kotra	N. 36 W.	. 4	<b>7</b>	From 10 wells and two tanks lasting 8 months	67	283	Large village, with a small stone fort of west, supplies and water abundant, en camping ground south on a plain, road good for camel and horsemen, country covered with sand hills and low jungle of Baubool.
	Total		30	4	1 1			

FROM BALMEER TO VEERAWOW, VIA KUDDEE.

Route of a Detachment of four Companies of the 9th Regiment N. I., forming part of a Field Force operating against the Scinde Forts in the Thurr in 1843, under command of Captain C. F. Jackson, 2nd Light Cavalry, Political Superintendent of Mullanee.

et & vity.		Dista	ances.	Direc-	
Poll. Authority.	Towns, Villages, or Wells.	Miles.	Furlongs.	General D tion.	REMARKS.
	FROM BALMEER				
of Mullanee.	Oonka	7	6	S. 14 W.	5ρ Houses, 3 Shops, 1 well 29 feet.
Mulh	Raneegaum	3	3	S. 13 W.	34 Do 1 well 96 feet.
	Essrole •	11	6	S. 13 W.	Deserted, 1 well 180 feet, good.
Political Superintendent	Beejarnia *	12		s	12 Honses, 1 well 82 feet, good.
ten	Dhunow *	õ		S, 40 W.	13 Do 1 well 240 feet, good.
peri	Saong •	5		S. 40 W.	41 Do 1 well 180 feet, good.
1 Su	Talsur •	11	• • • •	s. 77 w.	Deserted, well fallen in.
itica	Urrubyar •	• 8		S. 86 W.	12 Houses, 1 well 240 feet, good.
Pol	Rawutsur 🍬	9	5	S. 29 W.	Deserted, 1 well 195 feet, good.
	Kuddee	11	• • • •	<b>S.</b> 81 W.	Fort, 15 Bheel Huts outside, 3 wells. 220 deep feet, brackish, one well about one mile to the northward. At the wells marked thus. <sup>•</sup> Inhabi- tants are not always to be found, Nomades occupy them for a time to pasture their cattle; after leaving Essrole the road heavy, and a con- tinued succession of sand hills, these tracts are generally infested
	Carried over.	84	4		with plunderers. No certainty (can be placed in finding water, as when deserted the wells frequently fall in.

\*

J. T. JACKSON, Captain.

Foll. Supt. Mullance.

## ( 83 )

• -

.

,

Routes in the Thurr, Surveyed under the Superintendence of Captain C. F. Jackson, 2nd Light Caval	!ry,
Political Superintendent of Mullanee, Kuddee to Veerawaw.	

ct &   ority.	_	Dist	ances		
Civil district & Poll. Authority.		Miles.	Furlongs.	Bearing.	BEMARKS.
nee.	Brought forward Meetriow	84 7	4 6	}	10 Houses, 1 well 160 feet, good.
Mullanee	Robiz	10	7	S. 28 E.	15 Do. 2 wells 120 feet, salt.
	Peeloogaum	4	б	8. 11 W.	9 Do. 1 do. 180 feet, good.
Supt	Dhundera	7	6	<b>S. 30 E</b> .	30 Do. 1 shop, 4 veerees, 30 feet, good.
II. S	Veerawow	7	7	S. 46 E.	Large village, supplies and water plentiful.
Poll.	Total	123	3		

Allikote	or	Cheylur	to	Meeteekote.
•				

	NAMES OF PLACES.	м.	F.	Bearings.	REMARKS.
Poll. Supt. of Mul- lanee.	Meeteekote	6	5 7 3 7	S. 32 W. S S. 20 W.	Deserted, dry well. 12 Houses, 1 well 185 feet, salt. 113 Do. 100 Buneahs, 9 wells, 132 feet, some good others brac- kish.

#### Meeteekote to Islamcote.

	NAMES OF PLACES.	м.	F.	Bear	ings.	1		REMARKS.
22	Malnoor	. 3	7	8.	75 E	. 16	Houses,	2 wells, 140 feet, brackish.
	Boogar	6		N.	73 E	. 20	Do.	1 well 152 feet, ditto.
	Meetriou	. 2	6	s.	48 E	. 13	Do.	1 do. 166 feet, ditto.
	Cumptow	. 4	3	s.	30 E	. 10	Do.	1 do. 150 feet, ditto.
	Islomkote	. 6	7	s.	48 E	·		
	Total	23	7				-	<b>_</b>

#### Allikots or Cheylur to Nowakote.

\_

	NAMES OF PLACES.	М.	F.	Bearings.	RÈMARKS.
	Bhorelee	6	6	S. 71 W.	13 Houses, 1 tank and vecrees
•	Meetree Tallow *	8	4	S. 75 W.	13 Do Do.
	Hurree Pal	8		w.	15 Do. 3 veerees, 150 feet, brackish.
ant	Lulla-ka-Tullow	5	1	S. 54 W.	Deserted, no water.
oculate	Khanoor	6	5	S. 73₩.	16 Houses, veerees, 60 feet, salt.
	Daod-ka-Veeree	2	8	S. 70 W.	Deserted, 1 well, 120 Feet, salt.
	Nowakote	4	3	S. 70 W.	Fort, 10 Bheel houses, 2 wells 120 feet, good.
	Total	80	6		

it & ority.			nces.	Direc-	
Civil district & Poll, Authority.	NAMES OF PLACES.	Miles.	Furlongs.	General I tion.	REMARKS.
	Robulree	1	8	N. 25 E.	14 Houses, 1 well, 62 feet, good.
	Jeynan	3	1	N. 41 E.	23 Do. 3 Shops, I well 23 feet, good.
	Lukman-ka-Vuh	1	2	N. 23 E.	6 Do. veerees, good.
	Seylunee	1	3	N. 47 E.	14 Do. 1 well 90 feet, brackish.
Scinde.	Hydoo Changa	1	6	N. 47 E.	47 Do. 3 Shops, 1 well 90 feet, good.
ŝ	Notah	4		N. 43 E.	40 Do. 20 do. 2 do. 75 feet, ditto.
	Rayaree	4	14	N. 43 E.	3 Do. 1 well 18 feet, good.
	Rayarah	••••	7	N. <del>6</del> 9 Ę.	10 Do. 1 do. 72 feet, good.
	Janjier	12		N. 70 E.	26 Do. 2 do. 180 feet, brackish.
	Allikote	7		S. 43 E.	Fort, supplies and water plentiful.
	Total	36	71		1

( 84 ) . Nowakote to Allikote or Cheylar

Allikote or Cheylar to Omerkote.

.

	Hameer-ka-Tullow	9	1	N. 10 W. 25 Houses, 1 Shop, 1 well 105 feet, brackish.	
ë	Morassia	7	5	N. 30 W. 30 Do. 1 well 195 feet, brackish.	
Scine	Bheatra	5	6	N. 56 W. 5 Do. 1 do. 190 feet, good.	
•2	Omerkote	8	2	N. 24 W. Fort and large town.	
	Total	30	6	Part of Captain Jackson's Field force marched this Route is October 1843,	a <b>h</b>

Dependance can never be placed on finding Inhabitants or water at the wells in the Thurr, they generally fall in when unoccupied, C. F. JACKSON, Captain.

Poll. Supt. Mullanee.

ROUTE FROM BALMEER TO ISLAMCCTE. Furnished by Captain Bellasis 9th Regiment N. I., in January and February 1844.

<del>-,</del>	· · · · · · · · · · · · · · · · · · ·	Di	stanc	eş	1	
Districts.	NAMES OF VILLAGES.	Koss.	Wiles .	Furlongs.	Direction.	B E M A R K 3.
	BALMEER TO.	7	13			The road generally good, but hilly, water good and plen-
			10			tiful, supplies scanty, sand hills and small valleys in succession, thinly sprinkled with low jungle, and plenty of grass this year (1844,) the forage is usually scarce.
nee.	Chotun	8}	14	••		
ulla	Warreea	6	12		· ·	
of M	Sukut-ka-tolow	4	8	]	s. s. w.	
Poll. Supt. of Mullanee.	Charnore	7	14	••	, -	
n. S	Roodee (Shahgur fort)	4	8			
, P	Turriana	6	12	••		
	Singala	71	16	•••	w.s w.	
	Islamcote	6	15			
	Total	56	112			

(	85	)

.

( 85 )
ROUTE FROM BALMEER TO JOUDPOOR, Marched by Captain C. F. Jackson, 2nd Light Cavalry, in the month of June 1844.

t &		Dista			on, 2nd Light Cavalry, in the month of June 1844.
Civil district & Poll. Authority.	TOWNS AND VILLAGES.	Miles.	Furlongs.	General Direc- tion.	REMARKS.
٢	From Balmeer to Doodye.	13	51	N′ 50 E.	60 Houses, 3 Shops, 6 Kucha wells, sweet water.
3	Malpoora		6	N. 80 E.	40 Houses, inhabitants drink at Doodye wells.
Mullanee.	Bapoo-ki-Dhani	1	4	S. 70 E.	20 Houses, inhabitants fetch water from Doodye.
Mul	Meeta-ka-Cao	8	7	S. 80 E	8 Houses, one well salt, water from Wytoo.
t of	Wytoo	1	5	E	200 Houses, 10 shops, 1 well brackish, 100 feet deep.
nden	Chandsuna	11	1	S. 60 E.	150 Houses, shops, kutcha wells in bed of tank, water sweet.
Political Superintendent of	Bheemurlye	3	7	S. 70 E.	60 Houses, 1 shop, small kutcha wells, in bed of river Loonee, water sweet.
Sup	Bajawas	1	4	S. 60 E	32 Houses, small kutcha wells in the bed of river Loonee, water sweet.
tical	Seerlee	3	1	S. 60 E	150 Houses, 1 Shop, large tank, when dry kutcha wells dug in the bed.
Poli	Sobawas	8	6	N. 50 E	16 Houses, 1 shop, kutcha wells in the bed of river Loonee, water sweet.
L	Jessole	. 2	6	S. 75 E.	600 Houses, 40 shops, water abundant.
	Balootra	2	1	S. 75 E.	Large town, supplies and water abundant, cross Loonee, very broad.
	Hotloo	4	4	S. 83 E	100 Houses, 1 well, water sweet, wells also in fields adjoining.
	Janyeanee	1	4	S. 80 E.	200 Houses, 10 shops, 6 brackish wells, sweet water in kutcha wells.
1	Seeranoo	1	7	S. 50 E	150 Houses, 7 shops, 1 bhowree, water sweet.
	Khannuk	2	ß	S. 80 E	500 Houses, 40 shops, 1 well at village and plenty in adjoining fields.
	Parlow	l	7	N. 50 E.	250 Houses, 25 shops, 8 wells.
	Jurthree	- 3	1	S. 75 E.	100 Houses, 8 shops, a large tank, when dry, water from wells.
	Seelore	1	7	S. 80 E.	60 Houses, 1 well.
	Deo Yallee	2	2	E	30 Do. Kutcha wells in river Loonee, water sweet.
si -	Sumunduree	1	6	N. 80 Ę.	1000 Houses, 100 shops, kutcha wells, in river Loonee, water sweet.
Joudpoot.	Deopruh ••	2	3	N. 50 E.	90 Houses, 1 well at village and plenty in adjoining fields,
Jou	Bhonawah,	1	6	N. 73 E.	20 Houses, 1 well.
Agent	Chauon-ka-Barrah	••••	4	N. 80 E	10 Do 1 do.
l Ag	Doodeah-ka do	1	5	N. 60 Ę	200 Houses, 40 shops, 7 wells.
Political	Meah-ka do	8	3	N. 80 Ę.	60 Houses, 6 wells brackish.
Pol	Dhuneyrah	.4	5	N. 75 E,	600 Houses, 20 shops, numerous wells.
	Toolapnee	2	2	N. 60 Ę.	40 Houses, 5 wells brackish.
	Bachneea.	2	1	.N. 70 E.	200 Houses, 8 shops, kutcha wells in bed of river Loonee, water sweet.
	Doodeah	2	5	N. 65 E.	40 Houses, 1 shop, kutcha wells in bed of river Loonee, water sweet.
	Sutlana	4	3	N. 50 E.	700 Houses, 25 shops, large tank, when filled lasts throughout the year.
	Salawas,	4	4	N. 10 E.	300 Houses, 20 shops, 1 bhowree, encamping ground for a large army, on a very extensive plain eastward of the city.
	City of Joudpoor viz. Ja- lore Gate	11	1		
-	Agency.	1	7	-	1
-	Total	h24	2}		hance to Bheemurive rother heavy through loose and from Dheemur

The road from Balmeer to Doodye excellent, thence to Bheemurlye rather heavy through loose sand, from Bheemur-lye, to Joudpoor most excellent for every arm of Troops, encamping ground in general good ; at every town and village after Chandsura forage exceeding scarce.

## ( 86 )

#### ROUTE FROM DEESA TO OMERKOTE, VIA GURRAH CHOTUN AND GUDDRA.

Compiled by Captain Bellasis, 9th Regiment N. I., in January and February 1844.

ALL O			mate	Esti- d.	_		
r out. A utnority.	NAMES OF VILLAGES.	K063.	Mìles.	Furlongs.	Direction.	REMARKS.	
1	DEESA TO. (Jairda	6	9	1	<u> </u> ]	Camp Deesa, left bank Bunass river; at 4 furlongs right bank rath	
	{ Dhunayrah	8	n	4		steep, bed soft sand, and generally dry; Im. 6f. to Akole, lit cultivation; to Jairda, good encamping ground and well, suppl scanty; last year 1843. no forage, this year abundance of gra being the first rain for 3 years. To Taitwa, jungle thicker, (ro	
	Ninawa	9	13	6	 	requires clearing of stumps of trees and boughs, to Kurayla 2 4f.; at 6m. 4f.Sumulwara, very deep well of brackish water; at 2 4f. on Dunayrah, large village, walled, supplies and water pler	
	Kuraile	8	12	••••		ful, encamping ground low near the well; at 3m. 6f. Daka, at a 3f. Wainchwara, and im. 5f. to Lowara, small Bheel villag jungle to Ninawa 4 miles, good ground S. W. of village, a second secon	
	laub	10	15	4		water do. no supplies; at 3m. Looniasun, and at 4m. 4f. Mayr at 4 furlongs Uretur, and at 4 miles further Kuraila, 1 bracki well 1 furlong past village, 120 feet deep, no supplies from t to Jacole, the usual halt now deserted but good well there; 3	
1	Gurra	9	14	2	j	4f. to Kurowray, 4m 4f. to Kurooree, 2m. to Jaub, large v lage, supplies, water plenty but brackish, and cultivation; (Ba	
1	Measured Miles	<b>50</b>	76	1	1	hacet) cross a dry nulla to Ektada, 2m. 3f. to jatra 2m. 1f Invillage; to Jacora, 6m. Rubaree hamlet, bad water; Loombawa, 1m. 1f. To Gurra, 2m. 5f. on right bank River Low low banks sandy, soft bed, little or no water (Jany.) large villag wells, good water, supplies, dawk, and Bungala.	
1	Burahun	3	4	4	N. W	The sand hillocks commence at 4 furlongs and continue to Lohar (or Loharwa) a Dher hamlet belonging to Gurrah, 2 good puo	
	Loharwa <sup>•</sup>	4	6	••••		wells, water at 40 feet; Burahun, a small Rubaree hamlet is p sed at 4m. 4f. where there is a small pucka well of good wa at 30 feet; road very heavy through a succession of small valle and sand ridges both sprinkled with dwarf jungle, memosa a camel thorn; little cultivation and that destroyed by the 1 custs, whose ravages are periodical in these parts, last Monso being favorable, grass and camel forage is most abundant.	
E	Kondawa	2	3		N N VF	Loharwa no supplies, encamping ground high, 2 good p wells 40 feet, 10 huts. Dher Hut, Kondawa, is a little to right of road, which winds	
	Lookoo	2	1	4	14.14.14	the sand hillocks and pretty good, country the same, 6m. 2f the left of Lookoo, is seen the Dorinina Hill also the Bhim	
1	Mangta*	4	6	, 	n. <b>w.</b>	Hill, to the S. of Kondawa, hoth land marks; road heavy sa to Mangta, a Rajpoot and Bheel Hut, 2 small shops, supplies c	
V	Wahurloo	2	3	2		be ordered beforehand from Balmeer. The only well is i feet deep, water brackish. From the hill near (a pile of gran boulders,) Balmeer is N. distant 27 miles. The Chotun and Nir tra hills W. N. W. 20 miles, the Thakoor is a Ratore Rajpoot	
N	Veelsur <sup>*</sup>	4	6	4	N. N. W.	Wahurloo and Neelsur both at present deserted; at Sunow good ter, but no hut or guide making the march to Chotun long ; N	
S	unow	8	4	• • • •		sur is 4 furlongs to the right, a good well, and recommended halt, taking a guide from Mangta. The latter part of march Chotun is through jungle and long grass where last year the was not a blade, no rain of consequence having fallen for t	
C	hotun	8	5	7		last 3 years in these districts. Chotum is at present a small villa in the elbow of the hill, which is a bare granite and very hig The ridge near Omercote is visible from the summit; 4 Shops,	
	•				<b>د _</b>	good wells and a spring of water, from whence take supply f crossing the desert, villagers Rajpoots, Buneeahs and Bhee Dawk to Balmeer, from the ruins it must have once been a consi erable place, and would be fixed on for a line of Telegraph The Chief Rajpoot, Thakoor Rutun Sing, is an intelligent pe	
K	ariah Kooa	3.	4	4	W. N.W.	son and good guide. From Chotun the road winds skirting the hill on left over ridg	
C	hurar*	4	6			and through small valleys, jungle less dense, pass 2 pyramidical hillocks at 4m. to left of road, thence W. N. W. to Kariakooa a deep pucka well nearly dry, huts to left deserted, road pretty hard thence to Churar. The Chitrawow road branches off 2 mile	
0	obray-kee-Veehuree	5	7	4	W. by N.	before reaching this place, (which consists of two small Scinde hamlets, the head man at present a Scindee shepherd (Goolan settled here from Gudra for pasturage. The well is 1f. from the huts, is 150 feet deep, and very brackish, no supplies except forage, this year abundant; the seed of the Bur (bhuroot) is the	
•	Carried over	88 1	34	6	{	food of the people, all the Bajree of which there are traces	

- ( 87 )

rity	NAMES OF VILLAGES.		istanc	es ed.					
FOIL. AUTHOFILY.		Koss.	Miles	Furlongs.	Direction.	REMARK 8.			
والمحافظ	Brought forward Ram Sing Gudra <sup>*</sup> ,.	88 5	134	64		cultivation in many places the locusts have destroyed, and th in turn have been dried, ground to a flour and stored up for u. The Cologuintida-gourd and lemon grass abound in these sa hills, the former very large, (Indrawun) To Gudra. The sau undulating country, here and there a stiff sand ridge running and S. At Oobray, the road takes a more high ground direction good and hard most of the way to Gudra; at 4m. 4f and 3m. fro Oobray are two fields full of small kutcha wells, each product a small quantity of good water at 60 feet, this is carried on Do keys to Gudra, which is a large collection of huts for this con try; (Dauk to Balmeer and Omercote) water near the surface ter a good monsoon but supplies small, encamping ground fin 150 huts, 20 Buneeahs, also Rajpoots, Charuns, Brahmins & supplies plentiful.			
]	Eedkhan	4	6		· · · · · · · · · · · · · · · · · · ·	Ht. of village, at 1 mile is a fine well, very deep, on road <i>Eedkhan</i> , Hill, (dawk) several kutcha wells here, and tolera water; descend a small ghaut, soft sand (repaired by the Gue Baneeahs whose carts trade as far as Omercote with the Hs. Ghee, and who are good guides) to the wells.			
	Looploo Well <sup>*</sup> Kitleearee	3	4	4		Looploo, huts scattered around on ridges, no supplies (dawk,) wa in N. well is good, rest salt 10 feet deep, encamping ground l near wells, but good, Seroo Patel furnished a guide, difficult find, the exactions of travellers have driven the villagers far the road side.			
	Julloreea	1 `3	1	4		Pass Kitleearee, 1 good kutcha well, road side, huts 1m. righ road; at 1m. 4f. Julloreea, 4 kutcha wells, good water, desert houses all along the road, 1m. 4f. to Govindaree, left 3 kuto wells Sikroh deserted, huts 4 furlongs to right, several go kutcha wells by road side, road heavy, country the same, sm sand hillocks and valleys sprinkled with jungle, plenty of forag			
	Reweedalla	3	4	4	W. S. W.	Reweedalla huts I mile to right of wells, near which encar low to left of road and over the 1st sand hill, not much wat being dependent on rains, Jussa Thakoor procured guides; hit cultivation, (Bairee.) dawk station, no supplies: To Kutar go			
	Chowtiar	4	6			2 brackish wells, plenty of water, pass numerous deser huts both sides of road and some cultivation, 3 miles past Ky at a dry tank and large Kujjur trees turn off the road to right			
	Kudar	<b>2</b>	3	••••		over 5 ridges to Choutiar well, Dawk station a mile to N., wa brackish, but the best between Omercote and last halt, strik into the road at 1m. are several kutcha wells to right, Enphor and Milk bush are now frequent, jungle the same, the Chac			
	Hingalla Omercote	2 3	3			road branches offnear the last Dawk hut, 3 miles from Omerce road and sand ridges now become rather stiff and cease at Om cote, an extensive plain stretches as far as the eye can reach wards Meerpoor. The town and fort are under the slope of			
	Total Add difference under- rated 20 per cent from Gurrah	`` 	190 22	2	•	last ridge, the latter highest, S.W. of it 300 yards, and mention in a late survey, a contemptible place of brick 150 yards 80, is of mud, very strong and 300 yards by 250, inside the gr bastions and protected by a pucka brick outwork.			
Ì	Total	125	213	<u> </u>					

From Guddra to Omerkote by this route is 48 miles, by Captain Jackson's measured route it is 60, there is no doubt that Captain Bellassis has much underrated all the distances on this route, and 20 per cent, or 2 miles in every 10 should be added. J. HOLLAND, Major. Actg. Qr. Mr. Genl. of the Army.

(88) OMERCOTE TO DEESA (DIRECT.) Compiled by Captain Bellasis, 9th Regiment N. I. in January and February 1844.

È			istanc stimat			
Poll. Authority.	NAMES OF VILLAGES.	Koss.	Wiles.	Furlongs.	Direction.	REMARKS.
	Omermote Nyneehar*				 s. е	Commence a succession of rather heavy and ridges and valleys both sprinkled with Euphorbia and camel thorns, mimosa &c. a 4m. 4f pass a dry tank to left, and the hamlet of Kyreearee, to right 4m. one well of brackish water; at 6m. 2f. the Hill o Behote to the right and S. W. distant 3m. also Karia hill to the left 1m. 4f., brackish water from 1 well at each; at 6m. 4f. pass high sand ridge to the right, distance 2 furlongs, and Mooliar hil 2m. to the left, jungle and grass thicker to a ravine which descend to Nynechar well, water brackish 120 feet deep, another well 4f S. of it; The 3 houses are within a couple of furlongs distant, Musulman families (Halpootrs) Patel, Hubeel, Bhrels and Ru bariess; 2m. to the left, the Hill of Pooniar, patches of cultivation in many of the valleys between the ridges which run N. & S
	Mundoora	5	7	6	ų	road heavy saud all this stage and over 17 sand ridges or hil locks, encamping ground low near the well. Pass Uduka Hill at 2m. 4f to the left, 1 kutcha well of good water
	Katia	3	4	2	E. S. E.	pass Mandoora, right and at 1f two salt wells & dry tank, pas Hudya hamlet 1m. 2f. to left, one well, Katia, Soda, Rajpootan Bheel huts right of road, 2 wells one salt the other brackish, 12 feet deep, near the hamlet and kujur trees, Umeer-kaHula, hi
	Mitria •	1	1	4		4m 4t. to right, I well of good water Metria, Hill 1m. 4f. to le also I kutcha well.
•	Nowapoora	5	7	4		Mitreea en route is 1m. 4f. further; general direction of las march S. E; country the same, cultivation less, Enphorbia disa pears, nearly all the way heavy sand and over 25 ridges, th 9th a steep one; <i>'hilargurh</i> , one of the 7 desert strong hole (brick built) 24 miles to S. W. dismantled by the Balmer database of the 1 steep one of the 2 steep one of the 2 steep one of the 3 steep one 3 steep one 3 steep one of the 3 steep one 3 steep one 3 ste
	Sokroo	2	8	0	S. E	more open, bare and flat; at 3m. and im. 4f. to right, Pouvecheera huts good water. To left Rutneear, Hill dista 3m. 1 well, sand hillock again commenced at 6m. the 6 hill a suff one, at 7m. 4f. a field full of kutcha wells, wat
	Chachra	2	3	• • • •		brackish; at 12m. Nowapoora Hill belonging to Chachra, 40 ha and a new well sinking, 1 mile past huts on right; water was fo merly brought from <i>Chachra</i> , 2m. 6f., to right Huntul H. at 12 and Sokroo right, and Mutura hill left, on sand hill near road jungle thicker and plenty of grass and camel forage, last mo soon having been good; (1844,) descend the 23rd ridge to Cha
	Mundooa	3	4	4	, ·	hra, a large village, 160 huts, 54 Buneeas, supplies &c., plent ful, good water, many wells, encamp N. of village near wate good ground and high; Thakoors are Soda Rajpoots, 3 of who having been killed by misadventure by our troops after Kosia in March 1843, has caused much distress through the distric small bands of Serobies and Beloch are always committing pet
	Bowree*	4	6	••••	E. S. Ę	depredations amongst the herdsmen and camels around ; at 10
	Koodee Wells*	7	10	8	E	shop, but supplies scanty Saringar hill, 3m. to left; bracki well, 11 sand hills past this march, the 7th rather stiff ascen road pretty good but much obstructed by bushes From Bowree to Koodee, good hard road, route E. and E. N. E. avoid sand hills keeping the buts Rojara 2m. to right; at 3 mil many wells kutcha, good water, at 5 miles Heerar, hut 4 miles left of road, 1 well and water brackish, at 7 H.M. pass a sand rid to 7m. 4f. well of koodee Ht. 225 feet deep water pretty good
2	Shahgur fort	••••	••••	1	• • • • • • • • • • • • •	Shah-gur Fort, is close to well and hamlet, 6 huts Musulman an Bheel shepherds, the Fort and hut are in the middle of a nake sandy plain surrounded by low ridges, no supplies, Native office party stationed here. Within a mile around are 6 pucka well good water in 3 of them, Pass Koodee, hut to right and at 35
C	Owramar	8	12	••••	•	4t. a large sand ridge to left, route E. S. E. good road to 10m. 4 when 2 rather heavy ridges, passed Owramar well kutcha 120 fe deep good water, huts of Musulmen, Bheels and Rubarries wi their herds, 15 huts, no supplies, encamp high near well, Sadig the head man turnishes what he can and guides, 3 sand hills passe
1	Carried over					

t &	•		nated	Esti-	ł	
Civil district & Poll. Authority.	NAMES OF VILLAGES.	Koss.	Miles.	Furlongs.	Dìrection.	BRMARKS.
نىنىپ س	Brought forward	46	69	0		
•	Chotul	4	6			From this to Chatul leave hamlet to right, a good well, at 4th mil heavy sand hill, road otherwise very good, at 4 miles Loo
	Haykul	8	4	•4		hamlet 6 miles to right, 1 well, and Burnar about same distant to l good well, at 6 miles Chotul left, and the well right of road, g water ; at 3 miles to right, hamlet of Khurdar, 1 well, and on left
	Hathulo	2	3	••••		Dhooris, deserted hamlet a well there; road is now heavy over so ral sand hillocks to Hyakul, a small Scindee Musul nen hamle herdsmen; Jooylia hamlet is 3m. to right, at 1m past Hyakulass dry rank to left; Hathulo hamlet, 20 buts of Musulman, Rubarees supplies at any of these hamlets since leaving Chachra, at 2 for to right is the well 40 feet deep, a small supply of good wa
			•			Boorawa haulet is 1m. 4f. to right, Moorgawa to left, dist 3m. from road, each has a good well, Arti hamlet 5 miles to left well, at this place the Kossia Chief Buri Khan, was taker Balmeer detachment last March, and 40 of his band cut (1843) eight sand ridges passed this march; height only been populated one month.
or.	Sohaggee	1	1	4	E. S. E.	To Sohaggee hamlet is 1m. 4f., good water, 20 houses, I shop, Je Patel a charun, guides from this to Kijreearee avoiding Baka 4m. to right, Kijreearee being the direct route, road now tu
Joudpoor.	Bakaseer	2	3	••••		east and very good all the march, passing at 6m. Runwar hamle left, 1m; at 7m. 4f Gungaroo heights 2m to left; at 7m. 4f Bee Beeheeree. 1f. left; at 8m. 2f. Rurwa hamlet, 1m. 4f left; at 1
ň	Kijreearee <sup>•</sup>	6	9	0	E.	Runuyra. deserted hamlet left, at Geera left 2ni. distant.many w Bundareea ; right 1m. two wells, sand hills end ; at 12m. 2f. head of the Runn, hard sand, quite level and covered with
ſ	Lonee River	••••	1	····		grass, 2m. broad and passable at all times; Kijreearee 80 hou 4 shops Raipoot, Brahmins, Buneeahs & c. good water plenty,
Sachore.	Boyeetra	3	2	. 4		near the surface, Thakoor, Bunee Sing, Nolow Hill bears S distant 30m. much cultivation; From this to right bank of L nee, 1m banks easy, bed hard sand, and 60 yards broad, q dry. At 3m. further a dry tank and wells very little water 4m. 4f. Boyeetra, a large village 200 houses, 15 shops, we plentiful; Thakoor Jusa furnished guides.
Į	Sookree river			4		At 4f. the Sookree river, 40 yards broad, good ford, hard sandy
ſ	Maytavie	4	6	4		and dry at present, February, (at 3m. 4f. from hence pass D aree hamlet 3m. to right, Bhatjee about same to left, road strai and hard, through flat Runn, i are of trees but fine grass, a su patch of salt Runn near Maytavie; hard road, and jungle ap
poor.	Sunwara	3`	4	4		commences, the wells are 2f. east of Maytavie, very numer and 40 fect deep, little brackish water, and require clearing; hamlet, Joordialee Hill has sweet water, road very good to Jum low jungle thick at places, Sunwar belongs to Wow, a Bune
Rhadunpoor.	Borol	4	6	••••	S. E.	Patel, 20 houses, 2 shops, good well; pass Diel hamlet 3m. lett 3m. 4f.; at 6m. Borol, large village (under Thuraud) 80 house shops, supplics, fine wells and trees, encamping ground g
R	Jumra	Э	4	4		and high right of village, pass Burodur at 2m. to left; an 4m. 4f. Dhimah, 2m. to right, the former water good, la brackish: thence to Jumra, large village 60 houses, 3 sho
ł	Jandee	2	3	••••	}	(under Thuraud, 7m. to right,)good wells and encamping grou much cultivation and grass from Sunwara, from Jomra the Th andree becomes more cultivated, Dhuneidra, a place of pilgr
ſ	Jahur	1	1	4	-	age is 5m; hamlet, Itulay & Bahsur, villages 2m. to right of r and Doodeea to the left, also Munglor same distance left; to J dee 30 houses, 2 shops, 2 wells, 1 is brackish; thence at 1m. r
	Kootegaum	1	1	4		village of Boodunpoora 1m. to right, and at 2f further Boo Sm. to right, 2 shops, and 2 wells; Jahur is a small village, 2 sho at 1m. 4f.; Baidla 3m. to left, also Goorwa to the right, 2 sh
Inpoor.	Jauntay	1	1	4		and well, at 1m. 4f. to the right Burgaum, and Boordoo to left, both small villages near Kootegaum en route, Jaunto small Rubaree village, good water; pass Thakoors tombs to
Political Agent Pallunpoor.	Nanol	1	1	4	, ,	left, leaving it; Nanol 20 houses, i shop and bad water, co try now becomes undulating, jungle thin and little cultivation the Bunass river; Aboo-gur, bears N. E. 55m; Jasore hills 30 miles.
l Ag	Jaidla	I	1	4		Jaidla 20 houses, 1 shop, well out of repair &c., water indiffere
litica	Lallpoora	3	4	4		Jaintro 5m. to right, 100 houses, 7 shops, good water; to La noora, passing Gunta and Julla, 2 small villages to right
Po	Koora	8	4	4	ł	road, 1m. 4f. distance each on the left; at 1m. 4f. Ahodur, dist 1m. belonging to the Rampoor Gossaiens Inam; Turwa, a su village to left, Koora is small height, and good water, passing K
	Jacole	4	4	3		tra at 3m. to left of road, and Kunee to right, each 1m. dist from thence to Jacole, small village and good well, encamp

	1	1	nces l			
ct & ority			nees l nated.			-
Civil district & Poll, Authority.	NAMES OF VILLAGES.	K 089.	Wiles.	Furlongs.	Direction.	REMARKS.
	Brought forward	99	145	3	t	
	Wunora	2	3			Pass Kunora to left, at 2m. 4f. distant, about 1m., and Ugthula to right at 6m, jungle thicker and higher this march, with little cultivation here and there; From Jacole to Wunora, and on to camp Deesa, the road continues very good to the river, Rampoor (Inam village) is 2m., pass Wunora at 2m. to right.
	Duma	2	3			Duma, 80 houses, 3 shops, and good well.
	Shumsapoor	2	2	••••		Shumsapoor, is a small hamlet, country open and bare, the sandy bed of the Bunas river is quite dry, ford good, and bank easy for guns, one mile broad; 4f. more to Post Office, Camp Deesa.
	Camp Deesa	1	1	6		olle mile bload, si. more to i ost olice, Camp Deesa.
	Total	106	158	1		
	Add difference under- rated 20 per cent}		31	4		
	Corrected Total	106	189	5		1

The above Route would make the distance from Hyderabad to Deesa as follows.

Hyderabad to Omercote ..... 104 miles.

Omercote to Deesa..... 158

Total.. .. 262

But the estimated distances given by Captain Bellasis appear to be underrated about 20 per cent or 2 miles in 10.

#### APPENDIX,

#### To the Routes on the Thurr, compiled by Captain Bellasis, 9th Regt. N. I. in January and February 1842.

For the use of the detachments marching, the Provincial Koss which by careful comparison with all the measured lines • This is underrated 1m. 6f. is 1m 4f. • have been always inserted, the usual Guide money is thus ascertained; the to 1m. 7f. would be nearer the non-payment of this allowance, † particularly by parties of Irregular Horse, threatens to drive mark:—J Holland, Major Atg. Qr. Mr. Genl. of the Army † G. G.O. 11th August 1827.

Water.--The well men are satisfied with Commanding Officers certificate of detachment, bullocks or camels, mote being always required, stating number of public cattle &c. watered; Superintendents of districts making some small remission; the wells are very deep, ropes for Puckhal camels should be 200 feet long, the supply of water throughout the desert is often scanty, and generally more or less brackish, (it is drunk mixed with buttermilk) yet with care it will suffice, few wells being dependant on the rains, the quantity is little subject to fluctuate; giving the men the first drawings, after them the cattle, dividing the camel Pukhalees with an extra man mounted behind each to the neighbouring good wells (herein noted); & lastly if the detachment is large, and when unavoidable, prohibiting the hamlet cattle for that day; camels will work in cool weather for 5 days without water, wells are often sweet till much drawn from, when they become brackish or (mola;) no detachment stronger than 200 should take this route with followers &c at a time; double that number moved about during the last hot season, but their privations were great, and scurvy in some cases ensued, officers are recommended to carry their own supply of bottled water for tea &c.

Forage.—Forage for camels is always and everywhere plentiful, no other carriage should ever be used, no rain had fallen of consequence for 3 years, and grass was often not procurable in 1843, and if so, unfit for horses, several died. This year it is abundant every where, though of a coarse description, Officers having valuable chargers should load a camel with their own supply (and water) before named, to mix with the desert Khur, this year the only produce save the camel thorn and neemtrees spared by the locusts.

Supplies.—Grain, flour, course rice, goor and tobacco, are only to be had at Ghurra, Chotun, Gudra, Chachra, Islam and Chilar Cotes; but sheep, milk, ghee and the (burt seed of the bur, so common and annoying all over the desert) and used as substitute for bajree this year, can always be had.

Roads.—Are very heavy over some of the sand hillocks particulary near Omercote, but generally good during the rains, the grass falling over the paths (for they are nothing more) obliterates all traces of the route, and a halt till day light the Consequence; some heavy gun waggons drawn by 16 pair of bullocks each, proceeded from Omercote towards Balmeer in February 1844, at the rate of 7 miles a day with difficulty, though camels have been tried to make easy and less expensive work of it; guides are very much averse to come for and, their services having been unremunerated, (before stated,) the Rubaree and Beloch hamlets are constantly shifted and deserted for pasturage for their large herds of Cows, Buffaloes, camels & Goats, (often Sheep) also for water, when the wells, always kutcha and level with the ground are, covered up, much information can be obtained from the Buneeahs ever on the move purchasing up the Ghee from hamlets, they have even in some instances repaired the road themselves.

(Signed) J. W. BELLASIS, Capt. 9th Regt N. I. J. HOLLAND, Major, Actg. Q. M. Genl of the Army.

## . ( 91 )

## ROUTE FROM KOTREE NEAR HYDERABAD TO SEHWAN. Measured with Perambulator in Feb. 1839 by the Head Draftsman of the Qr. Mr. Generals Office.

		Dista	BBCOS.	1		
7	Stages.	Miles.	Furlongs.	Mlies.	Furlonge.	REMARKS.
K	otree, (north end of,) to { Cawnpoor on left}	1	1		1	Road good, after 11 mile on the river bank.
Isı	mael Puttan	1	6	••••		A fine tope of trees on right between the road and river, some bu dings and a garden of the Ameers.
Po	war-Gote on right	1	61			River about 7 furlongs on right.
La	lloo Meerjut on left		2]			Cross a nulla between and another at Lalloo, sand very heavy.
Ra	njurrah-Gote, come on,		1		1	Road broken, sand banks in parts, deep and confined by four f bushes.
Ri	ver bank, again	2	13			This distance over a low level plain of Rice fields.
Be	ada	1			1	A large village, road good along river bank, fine open space before reaching it, for encamping.
Sh	ikarpoor, a Syud's Gote	1	21			
Ļ Į	ditch and some broken }		4]	••••	••••	Open level country.
So	me broken ground		6	••••		The last 2 furlongs, deep sand.
Ri	sing ground		71	••••	••••	This distance over an elevated stony plain, the stones are smoo pebbles generally small.
M	eer Sobdar's Shi-Kargah ) on right 14 koss		1	••••	••••	Road good over hard sandy plain.
БР	ikargah 4 furlongs on right		5		••••	Barren plain all round, road good.
Sh	ikargah Edge of	-1	11	••••	••••	The last distance a succession of asccents and descents among sor low hills stony, but road tolerable, passable for carriages.
Pe	er Ukra-Gote	1	6}	••••	••••	A few scattered huts and Peer's place and graves, road gravelly b good; the Shikargah terminates here, and after a short interv where the river is 1 mile off Meer Mahomed's Shikargah con mences, road runs alongits fence some short distance.
M lo	anjae-Gote on right 4 fur-) ongs, Peer Ukra, pulla dry )	1	5}		• • • •	River 2 furlongs beyond it,
M	usjeed and Peer on a hill }	1				Road winds along the bottom of these hills, and to Oonderpo crosses a lowmarshy plain now hard and confined by stant
1	ulla	····	1			bushes.
	tch deep and narrow,	····	4	l		•
	onderpoor	<b> ····</b>	6]	11	21	Oonderpoor, is a large village on the bank of the riv which has high banks here, a horse can only go down at Dad
1	oss a ditch	[	43			Mogul 1 a mile South, or at the village 1 a mile North of Oonde poor, fine encamping ground, forage seems scarce.
Sh	ora Boodnapoor	1	11	,	• • • •	Small village about 20 huts, a nulla is crossed at it and another a lit beyond. The road which to this is excellent now becomes sandy and wind:
K	oraejae-na-Gote	3	5	••••	••••	between the cultivation and Shikargah on right. This is a large place and the river close by. The road, this last d tance winding among the trees of the Shikargah, very deep, lig dust in most places.
Be	eah.,,. ,,		43	· • • •		This is also a large place, fine trees, and much cultivated groun some rough cultivation, banks, a deep ditch between the t villages, the road runs through its Bazar and a furlong furth come on the river bank.
K	anoteh-jo-Gote	1	<i>,</i>			This is also a large village with much cultivation.
G	angreh-Gote		41	 .*•.••		A small village, a ditch and some rough road, afterwards good.
i <b>C</b> i	ross a deep ditch	••••	1			· · · · · · · · · · · · · · · · · · ·
	Carried over	29	2			

Ę,		Dist	ances.			
Poll. Authority	Stages.	Miles.	Furlongs.	Miles.	Furlongs.	-
1	Brought forward .	29	2	<u></u> 		
	Cross two large di tches 100 ? yards apart	1	3			
	Large ditch 15 yards wide	1	2}	   		This is very rugged, the ground about 10 yards in front low man now hard and rugged.
	Kassye Gopang		3}	11	5	This is a large village on the bank of the river.
	Gopang		3≟	}· '	•	A smaller village, with much cultivation.
1	Rajree on right		71			A small village in the Shikargah, and some cultivation.
	Old Rajree deserted	1	6			
2	fwo or three nullas within 100 yards of each other \$	3	7 <u>}</u>	:	••••	-
2	fureez Mool on left	• • • •	6	••••		A small village. The Shikargah continues on right all the way for
1	Halan Syuds on right	• • • •	6 <u>1</u>	• • • •		Rajree to this.
	Majinda		61	9	3]	This is a large place with an extensive baazar, on a standing bra of the Indus, which is 2 miles on, right good water, the pl is entirely without vegetation, slightly uneven and very dusty n the road which is a good for guns all the way.
k	Dotorah-Gote and Peer	1	31	• • • •		Ootorah is a small village, cross a ditch in the first i mile.
F	<b>Zacheę</b>	1	3	••••	••••	This is a pretty large place, partly belonging to Meer Nusseer, a part to Meer Sobdar, whose territory then continues all the to Sun.
I		1	?ł	••••		A large village on left, there are some sandy Hillocks before a ching it about 200 yards, and bushes, otherwise the road is y good and continues so to Lalloo.
L	alloo-Gote	1	11			A small village.
F	aqueer Mahomed's-Gote	I	1	••••	• • • •	A small Faqueer's place, a little N. E. of it where there is a nulla dammed up at the road, the country as far as Lakaw, on left side is a barren waste to the hills, but on the right it continuation of green cultivation and low green bushes, Lye.
N	Toorpoor	1	ł	••••		Noorpoor is a middling village with many fine trees, and a pu well, and wet nulla. The fort is old and not inhabited but entire
s	yud Bakul Shaw	2	11	••••	••••	A middling sized village with extensive cultivation, which contin in the bed and E. bank of the standing river all the way to Sun
C	hota or Nawa Sun	••••	ð	···-¦	*• * •	This is a small village.
s	un or Sen	3	6	11	6	This is a large place about half the size of Majinda, but appear be poorer and its Bazar much inferior. From the tree in front or East of the town up the bed of the dry river is heavy sa
H	fashim Chicker small village	2	41	••••	****	This territory belongs to Meer Noor Mahomed, after crossing dry river, which comes from the hills, the road becomes g shortly after leaving the river bed.
M	leershawudda on right	• • •	7	••••		
P	urobera on right		5			These are pretty large villages with much green cultivation.
	ancha on left		1	- 1		A small village on left.
<b>.</b>	ehra Khan Guncha,	1	1	- (		Large village with much green cultivation.
	lahir Chir	1				Small Ditto Ditto.
1	urra Chicher		1	••••		This is a good looking and apparently thriving place, with a large will Musjeed, Peer and tombs in its front, with much cultivated groun good encamping ground, and a good bank in front for watering, road is very good until beyond this village, where some sand locks occur a short distance, and for about a mile the sand is rat deep, but pretty level and open.
1						*

( 93 )

	Dist	ADCES.	Sti	uges.	
Stages.	M iles.	Furlongs.	Miles.	Furlonge.	REMARX 8.
Brought forward	63	51	1		-
4 mree	3	••••	12	1	Amree is small and appears to be rather a poor village, yet the is a great quantity of green cultivation near it, there is a small h about 50 feet high on its North side from whence an immer quantity of green cultivation is seen in the dry bed of the river a bend beyond it, running a great way to the N. W from the riv
Lonara on right	3	2	••••	••••	4 or 5 Hats of cultivators, the road runs along the standing rive the main river is said to have run this way some time ago, and d now in the monsoons. The road is good. The pucka or h road runs off to the left a little at 4 mile.
littee on left	1	6	••••	   	On an eminence, a Mosque and large square building, but a f houses besides.
Powhur on left	2	3			A large collection of thatched houses, but a permanent village.
Abad		5	 	<b> .</b>	A scattered village of the same description as Powhur.
Bajoorah	1	-			The road winding along the bank of the standing water, and fiel requiring a little opening, there is a good deal of grass ab this water, where the Ameer's Sepoys and Jemedar stop
Enclosure on right	1	2 44	11		The Hakeem of the town is a Syud, and is distinct or independ of the Jemedar, the camp is pretty clear and clean ground Lukkah across from the enclosure to the town, and Southw from the water along the high road.
Fechewan	1	1			A small and poor looking village. The high road turns off a line beyond, and going by it would avoid some bad road at Batchaw
Batchaw	1	2	••••	   	Such another village as the above. a ditch is crossed to it, which r along its right, and is very uneven. Road good.
Kotatiga	2	ł	••••	   	A small poor village, crossing over the fields to the main road, fi Batchaw to avoid some uneven ground which appears in front.
•					This is an encampment for people going over the Pass to Sehw road good.
Old Chokee on left	1		••••	   	A little beyond this at the turn, the hill stands nearly perpendicu over the road, which is confined by the little hill on its right.
Pass commences	]	8	••••	••••	* It narrows to the river bank for upwards of 200 yards before ascent commences, to 7 feet in some places, composed on eit side of blocks of stone nearly 2 feet square some of them, and two places for a short distance, ledges of rock lie on the in side so as to raise it above the other nearly two feet. The m river running deep and rapid close in on the right.
To the top	••••	3	••••		The two sharp turns at the bottom would require widening, so more parts slope side-ways, from the direction of shelving re- and one brow of solid rock 10 paces would render it dangerous the horses withguns, unless assisted by a strong party with dra ropes. The ascents altogether, including some easy parts mak total of about 300 paces. The laden camels came up easily.
Descent to the plain ,.	2				The descent is rough in some places, but slopes along the side a hill more gradual, and is comparatively easy.
Kottai	1	3			This is the only place where a good camp can be found all the w to the city. The road after descending runs in the bed of a c river a short distance which is heavy sand, the road is sandy the way to the town, in a few places heavy.
Sebwaa	2	5	13	1	A large town or city at the junction of the Arrul river with the Ind The Munchur lake from which the Arrul comes is about 8 miles the Westward, supplies abundant.
Total	89	64	-		NEIL CAMPBELL, Lieut. Col. Qr Mr. Genl. of the Army.
				•	the set was hat it was reported as impassable for any description of Tre

• The field Artillery passed over this road in the beginning of 1839, but it was reported as impassable for any description of Treopa in September of the same year, the river having washed it away.

## ( 94 )

,

### ROUTE FROM SEHWAN TO LARKHANA. Measured with Perambulator, by the Head Draftsman of the Qr. Mr. Genl. Office, in February 1839.

•		ances.	St	ages.	
Stage <b>s</b> .	Miles.	Furlongs.	Miles.	Furlongs.	REMARES.
SEHWAN,	••••	+	1	1	The road runs through Kurmpoor, and is good with the exception some few parts of deep sand; in parts, and in particu'ar for 3 furler
Kurmpoor	2	4			runs along the bed of a broad ditch, heavy in sand.
Cross a wet ditch	1	21		••••	This is narrow (2 feet) but runs into a large wet ditch on the left, fr the standing river which runs along on the left about 2 furlor off; from 3 furlongs beyond Kurmpoor, the last distance over a l grassy plain, not much above the level of the water, road go many stumps of cut bushes occur here, from one to two feet hig near the road amongst the high grass.
along the standing river or Lake	••••	31			This appears to be more direct, but for a little way which was examed, not so open, following it 2 furlongs the water appears all all to the front and the country beyond for 2 miles with several villation or near its banks.
Halipootra	••••	7 <u>1</u>		····	A village on right among high trees, the country appears level   very bashy beyond it towards the river.
Neukur & Meanee	• • • •	5		¦   	A small village, Meanee is a village of Fishermen near the water
Turitee or Turotee one half a mile on left	••••	11	<b>.</b>		A large village, much cultivation appears from Halipootra and to the left for a great distance beyond Turitee, encamp near lake which is two or three miles in length and good water.
Bullalpoor on right			• • • •	   	A large village, from 30 to 40 Shops. The last distance over level open plain, damp in some places from the late rain; encan ment in front of Turritee, or at Bullalpoor, good and open.
Bullalpoor			8	21	A large village on the bank of a standing branch of the Indus.
Rawdan on left 4 furlongs		-			Three or four villages on the left, road good, excepting at the ditch
_					much green cultivation.
Bubria on left	• • • •	71	****		A small village, several villages on the right and left of cultivate and much cultivation, two ditches require labor for carriages.
Hiddaw Gote left	••••	7 <u>1</u>	• • • •	••••	A small village, road over some rough irrigation banks and culti tion ground, dusty in parts.
Syud Talib	1	••••	• * • •	••••	A small village of cultivators, Ameenana and Noorja on the left which a road turns off before reaching this village, which appear be large places, and the main or high road to Dadoo (where wate said to be scarce) runs beyond them, these places have pucka we
Rindan on right	1	4	••••		A large scattered village, some fine trees.
Nawrila-jo-Gote	1	•	••••	<b>**</b> 7 •	Small, a village of cultivators, the road comes straight on from R dan, but perhaps the line outside over the fields would save labor carriages.
Powar Gote	• • • •	3}	••••	••••	A small village, much cultivation, and irrigation from this nu though apparently small.
Jullaw Gote	••••	51	••••	•••••	A middling village, Chotta Churnaut on its left, and Bumbeya front, both close on the apparent monsoon bank of the main riv
Juliow Gote	••••	••••			which is now distant 14 miles.
Koorania	4	L	9	1	Good camp and water from standing nulla, the river is 11 mile on right, the road is across a large ditch with easy slope and so rough ground before reaching Koorania.
Through a bushy plain but open, to the open plain one mile east of Dadoo	2	3	••••		This is very good road over a short turfy grass with patches of culti- tion.
Seal jo-Gote	2	11	• • • •	   	Along the hedge which divides the green from the dry cultivatiground.
Moondra	2	61	11	4	Moondra is a large place, the water in the nulla, and the wells the town with care would be sufficient, the camp is good.
Moondra			,		Some report the river 2 koss and some 1.
Sheerdas on left Davouch on right Tawrah on right	1	7 6 5	• • • • •		Cultivators, and considerable cultivated open ground, Lassaree a Chandia are pointed out to the left and the high road beyo or near them, but water is there scarce.
Carried over	!		1		1

( 95 )

		Dista	ances,		ages.	₩.
	STAGES.	Miles.	Furlongs.	Miles.	Furlonge.	· REMARKS.
Ĩ	Brought forward	32	1		[	
1	Puttehpoor on left	1	] ] ]			Some rough ground, over cultivation banks, and to the ditches.
	Chetta Lassaree		31			
1	Poranadera on right	1.	1		ł	A large village and much green cultivation towards the river which now appears, i. e. its opposite high bank all along on the right fine open plain behind Poranadera.
1	Rokun		3	6	43	A large place on the bank of the river, bank which is here from to 20 feet high, but low opposite the wand before reaching Roku
þ	Boating or landing place		6]			where there is considerable green cultivation.*
1	Варра		81		••••	Small cultivating village, the road is close along the bank bushy b good.
1	Chandia Nunwarry Fewnan	^ 1 2	5 <u>+</u> 4 <u>+</u>		• • • • • • • • • •	Cultivators and some cultivation.
	Shikaree and Powar	1	6,			Much green cultivation commences, irrigated from the standing riv by a ditch to this.
•	Chotta Gulloo	1	5		••••	This appears to be the best place for a camp, as the country a pears more bushy beyond (sulloo; Chotta Gulloo is on the bank the river, the ground is good, but a good many Kurree bushes it, also the road the last 1 mile is rather uneven from irrigati ditches.
	Guíloo Gote,		5	10	4	A middling village, and Raja Gote on its right.
C	Gulloo Ģote ••				••••	From the camp at Chotta Gulloo, the road has just been made all t way to near Meraub Lukie by the villagers.
	Chotta Seeta on left	1	3			A small village on the bank of the river.
2	Seeta on right	1	73	[		A large place pucka built.
1	Nareh on left	, 4	51	••••		A large place pucka built.
1	Daderah on right	1	• 2]			A large village.
	Wujut Churanam left	••••	73		····	The road to Peer Punjah runs off to the left here, the new road cut through a thicket and runs across the cultivated fields in a dire line avoiding the village.
	Peer Punjah on left	1	1			A large good looking town, 3 furlongs on left.
	Agra on right	2	1			A small village.
	Meraub Lukia	I	43			The road is made to within a mile of Meraub Lukia, when a nu
	To the bank of the standing river, a point 7 furlongs East of Meraub Lukia		63	15	61	occurs and afterwards the cultivation banks near the camp. Nouadera a large village near the main river is stated to be coss South of this point.
	Mahomed Ali	2	1			The made road commences here.
1	Dheria Gote or Sooee	3	1			The road turns off from the river here. Chunna is on a branch
ł	Chunna	••••	5	5	7	f the river.
	Vear	1	6	••••	••••	A large village, the present road from Vear is very narrow, and co fined by the cultivation hedges along the bank of a nulla for the fit 5 furlongs.
	Chukra on right	8	1	4	7	A middling village.
þ	Futtipoor	1	5			A large village with standing water.
]1	Dublee } on right		8		••••	The road is cleared to 3 furlongs beyond this.
1	Shaik on right	1	7			The road is narrow and confined for guns in some places,
	Through the Jungle to Culti- vated fields	4	• • •	• • • •		Road through the jungle is in general good, some rough ground aft leaving it in the clayey tracked ground of the nulla, and for I yards between the fields, a track on the middle of the road being

\* N. B. In February 1840, it was ascertained that from the time this route was surveyed in February 1839. Rokun had been shifted 14 mile to the northward on account of the encroachment of the river on its former site.

( 96 )

	-	Diste	inces.			
	Stages.	Miles.	Furlongs.	Miles.	Furlongs.	R R M A R K S.
1	Brought forward	80	4			
I	Hussainwah	1	3	9	2	A moderate village on the bank of a standing river, very little clear ground for .encamping.
1	Darragote	1	2		<b> </b> .	The first 6 furlongs of road confined in parts and slightly uneven.
1	Bagae Gote		5]			These are small villages of from 5, 6 to 10 or 12 huts, the roat through the jungle is very good and open.
		2	11	í		t lowe willow offer coming through the innole
	Areejaw	1	6	1	í –	A large village, after coming through the jungle.
	Buckranee,	2	4			A middling village near the Narrah river, the road from Areejaw i over cultivated fields, now vacant.
1	To the Ferry of the Narrah ( river	••••	2	8	5	The point at the Ferry, and a large tree 2 furlongs from the village the river commenced to flow from the rising of the Indus on the 27t February 1839.
1	fo the ford opposite Toonia ) Hashem	1	4	••••		The ford, standing from the tree on the S. side 2 furlongs beyon Toonia, to within one furlong back again to Toonia, it was forded of the 28th February 1839, and found 4 feet deep at this place.
1	Foonia Hashem		6			
1	Fo where the made road a runs off to the right		5	•		The usual route was followed as it was reported good and shorted than the other.
1	Mahomed Amroo	1	• 31			A small village, the road is good over a level waste field, some vacan cultivation, and along the bed of a ditch, the banks of the ditche would be an obstacle to carriages only.
1	Booguie		6			A small village.
j	Bukapoor.	1	21			A large village, and deserted fort, the road is good at these village
1	Larkhana Fort	ï	7}			The ground along the left of the fort, is good for encamping and ham any wells on each side.
	Fo the encamping ground a north of the city	1		9	21	Crossing a large canal about 40 yards broad, now dry, excepting pool near the eastern extremity of the town, it is reported untit to cattle to drink on account of the quantity of dye from colore clothes washed there by dyers.
	Total	99	6		ľ	· · · ·
ſ				•		NIEL CAMPBELL, Lieut Col.
•						Qr. Mr. General of the Army.

The above was the route followed by the army in February 1839, though the usual route runs direct from Rokun to Nareh, on a branch of the Indus, and thence to Neera, about 10 miles on the bank of the Narah river. and keeps along its west bank to Meraubpoor, about 12 miles from Larkans; this line had been cleared all the way in 1838, for the march of the Scindian Artillery from Larkans, towards Hyderabad, see route from Sukkur to Schwan direct.

,

E P. DELHOSTE, Capt. Actgs Qr. Mr. Genl. of the Army.

## ( 97 )

#### ROUTE FROM SUKKUR TO SEHWAN, Completed from the surveys of 1839 and 1840, and progress reports of corps.

Shale Mud Now Lark Mee Gan	STAGES. CAMP SUREUR. gudjee				In this march, pass 4 dry nullabs, road a footpath, but good through thi jungle, 10 houses and 1 shop, water from the Indus, and encampin ground on the bank of it, plenty of forage for camels and kirby fo horses. Pass 8 dry nullabs in this march, road a footpath through thi jungle, leading along the bank of the river, 20 houses and 4 shop
Shald Mud Now Lark Mee Gan Nee	gudjee		8		jungle, 10 houses and 1 shop, water from the Indus, and encampin ground on the bank of it, plenty of forage for camels and kirby for horses. Pass 8 dry nullahs in this march, road a footpath through th
Shale Mud Now Lark Mee Gan Nee	eanee		8		jungle, 10 houses and 1 shop, water from the Indus, and encampin ground on the bank of it, plenty of forage for camels and kirby for horses. Pass 8 dry nullahs in this march, road a footpath through th
Mud Now Lark Mee Gan Nee	dehjee			2	Pass 8 dry nullahs in this march, road a footpath through th
Now Lark Mee Gan Nee		1	9		encamping ground on the bank of the Indus, plenty of forage for came and kirby for horses.
Lark Mee Gan Nee	aderah			б	Pass 7 dry nullahs in this march, road a footpath through thin jungl leaving the river at about 3 miles from the last stage, about 150 hous and 20 shops, water from 6 pucka wells, supplies plentiful, encampin ground on the S. W. of the village. Forage for camels and kirby f horses.
Mee Gan Nee			9	4	In this march pass 7 dry nullahs, road a footpath through jungle. About 100 houses, 8 or 10 shops, water from 4 or 5 pucka wells. The river about 3 miles from this place, supplies plenty, encamping grout on the N. W. of the village, forage for camels and kirby for horses.
Gan Nee	(ana	1	3	3	Cross 9 nullahs in this march. road good, through thick jungle. Larkha is a large town with abundance of supplies.
	erabpoor	1	1	\$	A village on the right bank of the Narra river, of about 35 houses, go water, and supplies abundant from this and the surrounding villag near it, country cultivated.
	gurka	1	1	4	A village of about 20 houses on right bank of the Narra river, encar among, low jungle and Jowassee bushes with patches of cultivation intersected with canals, supplies abundant.
1	ree	1	1.	• • • •	A village of about 30 houses, on the left bank of the Narra river, whi is crossed here, the road made by the Sindians in 1839, when their arr and guns marched from Larkana to Hyderabad, country tamarisk jung and patches of cultivation intersected with canals, supplies abundant.
Seet	<b>ta</b>	. <b></b>   1	2	• • • •	A large pucka built village on the bank of the Indus. Pass the villa of Nareh where the Indus is first met with, at 8½ miles, good encan ing ground close to the river, supplies plentiful.
Rol	kua		12	4	A large village on the bank of the river, this village had been shifted account of the encroachment of the river, 1½ miles to the Northwa from the time of the advance of the Army in 1839, to the return of Troops in 1840.
Dad	doo	••••	14	•••	A large village, water from wells good and abundant, pass Moon a moderate village at 8 <sup>1</sup> / <sub>2</sub> miles, supplies plentiful at Dadoo.
Tur	cross the Narra River called th		16	••••	A large village near a lake of several miles in extent, of good water, mu cultivation and several villages. The road from Dadoo is in gene through a cultivated country passing several villages, Babria Sooltan 10 miles, Bullalpoor is passed on left at 13 <sup>1</sup> / <sub>2</sub> miles, a large village, w standing water from the Indus river.
	Arrul here to. hwan Or by the ford about 10 miles,		•6	4	By the ferry: The ford is 11 miles to the westward, at Meeanee vills The water at the ferry is not deep, but the bottom is unsafe, and c should not be allowed to cross except at the Meeanee ford where passage hasbeen made
Т	he river is called the Arrul from efflux from the Munchur lake. Tota		44		The 4th Light Dragoons marched this route in 1840, and the Fi Brigade under Lieut, Col. Roberts in May 1843.
•				╞╼╴	_' (Signed) J. HOLLAND, Major

(Signed) J. HOLLAND, Major. Acty. Qr Mr. Geni.

Qr. Mr. General's Office, Bombay 29th February 1844.

۰.

٠

## 1 98 )

•

## ROUTE FROM LARKHANA TO SEHWAN,

Following all the bendings of the Narra and Arrul river and round the Munchur Lake, in Dec. 1839, & Jan. 1840, by 2nd Guides Humuntoo and Rama Bappoo, of the Quarter Master General's Department. Qr. Mr. Genl's. Office, Camp Schwan 29th Jan. 1840.

t & rity.		NAMES OF PLACES.	Dista	inces	Stages				
Civil district & Poll. Authority	Bearings.		Miles.	Furlongs.	Miles.	Furlongs.	Water.	Ròađ.	REM4RKS.
		LARKHANA. Buckranee	1		9	7			12 Houses on the right bank the river.
	S. 55 W.	Koondee Larree Punjadera	       	. 3					10 do left. 10 do do. 8 do do.
	3	Pittaw Gote	••••	. 3 . 6				The road is merely a broken foot- path, from	10 Houses on the right bank, a Mota Toollee 2 furlongs furth 20 right.
nt of Scinde.		Mungan	       	. 2			Water from wells dug in the dry bed of the river.	village to vil- lage, followed	0 do. 2 One on the right and one left bank. 0 do.
sh Government	S. 70 W.	Beeja Fukeer Bukehderah	,  ,  ,	. 3					Butchal Shaw Syud 4 furlongs left S. 10 E. 10 Houses on the right bank.
British	S. 80 W.	Booda Jittooee Shersudde ka Yeakedera	•	1	-	C		The biah	10 do       do.         10 do       left.         15 do       do.         35 Houses on the right. The row
		Kokur15 houses. Jittaoee10 Ditto. Chitka20 Ditto.	•	. 3 . 5		3		The high road from Larkhana to Sehwan joins in here and keeps along the right (bank as far as Neeree	from Larkhana to Sebw comes in here, running alo the right bank by a go road as far as Neer when it crosses the Narra runs across about 6 mi to Narch on a bank of t Indus, from whence a go open road is cut through t
	S. 53 E.	Jeysurra Mehttlun Boodhajewa	•	2				The route fol- lowed on the left bank is a footpath from village to vil- lage through Tamarisk	jungle to Rokun, after whic the country is open. 20 Houses on the bank of the rive 10 do do.
	S. 30 W	Neal Torjewan & Soon Wookur & Chunna Talpoor	••••	8 6 3		•.	Fine pieces	jungle& much cultivation, it was cleared and levelled in 1839 for the gans of lhe Scindian army on their march from	<ul> <li>7 do do.</li> <li>15 do do.</li> <li>18 do do.</li> <li>10 do on the right bank.</li> </ul>
		Chunna Carried over		. 8			J	Larkhana to Hyderabad.	8 do left.

,

(99)

Drity			Dista	DCes.	Sta	iges.			·
Poll. Authority.	Bearings.	NAMES OF PLACES.	Miles.	Furlongs.	Mlies.	Furlonge.	Water.	Road.	REMARES.
		Brought forward	10	4				]	
		Talpoor	[	1			h	1	   12 Houses on the bank of the rive
			1	4					
		Dehjurwar	1	4				The route	8 do right.
			1	2				followed on the left bank	
	1	Dera & Dookree		2				is a footpath from village to village	17 do one Dera of left and Dookree on righ
	3 20 E	Dookree		3	5	2		through Tamarisk	10 dodododo.
	1			4				jungle and much culti-	
		Sangroo	1				Fine pieces	vation, the	10 do left.
		Jooneja & Kokur		1		Ì	LIDI SISDUDA		20 do one on each bank.
		Apurpata		4			the river bed	along the Rt. bank. It was cleared and	20 do right.
	1			2			I I I	levelled in 1839 for the	5
				3	3	4		Scindian	80 do on each bank.
	1	Bugea & Watawal		3	Ű	-		army.	
		• • • • • • • • • • • • • • • • • • • •		9 2					
		•••••••••••••••••••••••••••••••••••••••							
				5					20 do• left.
		Moola		1					80 do on each bank.
	1	Beenaree & Tusra		4	I	1 7			20 do on the left bank.
	1	Gullona	••••	2					
,		Thusra	• • • •	<b> </b> ~	1 3 5				15 do right.
	N I		••••	3					10 do do.
	1 \	Perona Tusra	••••	1					10 do do.
	1 1		••••	3					
	i.	Leemaer Gote	•• • ·	5					12 do left.
	Ś. 15 E.	*	••••	4					
		Baradee Gote,	••••	3	2	7			10 do right.
	N.80 E.	••••••••••••••••••••••		,1	i				
	8, 45 W.			5	•		Large quan-		
		Sooree		3			tities of stand- ing water in		10 do left.
	S. 80 W.	*		1			the river bed.		
		Boota	••••	2			(	х.	10 do do.
	S. 60 W.			6					10 do do.
		Gungurka	••••	1	2	3			20 do right.
	1	Wasna	[	4		}			6 do left.
	[	Jeykear	<b> </b>	13	-				10 do right.
	1		1	[					
		Dupka Gote		6					8 do left.
		Kallorah & Jeytea	1	1	Ļ.	ļ			18 Houses on left and one on right
	S. 83 W	Tatree	ι.	Ι.			J	l	20 do left.
		Carried over							

( 100 )

ity.			Dist.	ances.	1.	iges.			
Civil district & Poll. Authomity.	Bearings.	NAMES OF PLACES.	Miles.	Furlong?	Miles.	Furlongs.	Water.	Road.	, BEMARKS.
		Brought forward.	24	6				, ,	
,		Mabboo	<u> </u>	. 4	1		h		12 Houses on right.
	S. 85 W.			. 2			·	The high ( road to Seh-	
		Butchoo Jeeteal		. 3	}			wan runs by the villages	4 do do.
i		Jeeteal	-	3			] }	on the right bank; that onthe left is	15 do on both banks.
	S. 25 W.			5	ł		Large quan-	only a foot-	
		Gaddee		. 4			tities of stand ing water in	high road	15 do do.
		Jeyjur	. 1				the river bed.	was cleared and levelled	10 do right.
	S. 70 W.		-	. 3				in 1839 for the Scindian	Tuggur, a large place 4 mil the East.
	1							army.	
		Chungunka.	- {	1					8 Houses on bank.
	1	Kaboola		1	7	8	Ņ	ļ	40 do.
	S. 30 W.	Sampta		1		}	h	l í	8 do.
-		Fukeer	1 i						4 do.
le.		Seehur		. 1					12 do.
Scinde.		Seehur		-	{	{			8 do.
of	N.70 E			1 .					-
lent		Seehur				ł			8 do.
<b>1</b>	1	Scelur Ali Khan	• •••	. 6					10 do right.
Gove	S. 25 E		1	. 4		ł			-
hah (	West.			. 6					
British	South.			. 4					
				. 2			Large pieces of standing		
	S. 80 W.	Kallorah	• • • • •	. 5	ł		water with a small stream	í í	60 flouses on left bank.
	S. 55 E.	Surgana	• •••	. 6			running be-		10 do right.
	S. 45 W.			7			which first becomes pre-	t	
		Upsanee	• • • • • •	2			ceptible here.		10 do left.
		Dafeer	. <b> </b>	4					4 do do.
	S. 20 W.	Yaroo	• ••••	, 3					20 do do.
	N.20W.	Neeree	. 1	3,		Ì			30 do do. this is place where the made crosses the river, run from hence S. E. to N on a branch of the I about 8 miles from this
	5	****						1	í.
		· · ·						ł	
	West	Rawdan	•	7				l.	Rawdan is a large village of al 100 houses, on the left ban
1	S. 85 W.		. 1						the river.
	8. 70 W.	Turtee	1	2	••••	••••	Boats plying here as the wa- ter continues	ـــــــــــــــــــــــــــــــــــــ	400 Houses situated on both ba
	• • • •	Carried over.	42				deep for several		

, **( 1Q1 )** 

rity.			Dista	ances.	Sta	iges.		, ,		
tho	wi			5				Die 1		
Poll. Authority.	Bearings.	Stages.	Miles.	Furlongs.	Miles.	Furlongs.	Water.	Road.	REMARKS.	
		Brought forward	42	1						
		Golinda							10 Houses on the right lank.	
				1		•		-		
		Kullora		4					20 do do.	
.		Kokur							20 do left.	
		Meeto Jeetceal							3 do right.	
		Jeeteal							25 houses 4 Shops left.	
		Boota							60 do right.	
		Jeeteal		1					20 do left.	
				3				•		
		Khandehr		6					10 do do.	
				б		•••		A footpath	Oopree bearing No. 90 W. 1 mil	
	1	Puttaejee & Bate		Ĩ		•••		from village to village	10 Houses and Bate, 20 on o	
		• •						along the left bank of the	1	
		Foolka Gote		, i			Plenty of water in		20 do on left bank.	
		Babra		4			pools with al-	,	30 do do.	
1				••••			parts. The		Naree gote S. 55 E. one mile off.	
	S. 70 W,	Boota & Matchee,	•••	5	7 .	7	there is less	****	50 Houses on left and Match 20 on right.	
	West		1	3 2			water in the river this year (1840) than usual		A large nulla runs off on left call Kundun. Nulla on each side which there are two village Ludda and Mundee on left, ar Mulik and Muluk on right.	
	S. 75 W.		1	1					, ,	
		Sedea & Garee	••••	7			•••••	****	40 Houses and 30, one on ea bank.	
		Oomadera ,		ą				•••••	15 do on right ban	
		Taebo		ą			••••	**********	50 do left.	
l		Larea	••••	3	Ň		• • • • • • • • • • • • • • • •		4 do right.	
	8. 50 W.	••••	• • • •	5			• • • • • • • • • • • • • •	·····	Kambayut and Baug 1 mile and furlongs N. 10 W. and N. 25 V	
	_* •	Sujoora,.	••••	1					10 Houses on the left bank of the river.	
		Dobee		3			••••		25 do right.	
				ľ				•	-	
		Tulla		ľ				•••••	10 do left.	
		Gageeshaw Bukaree							10 do right,	
	1	Dera	ł					1	10 do., left.	
		Mukshee	l		•		•••••		15 do right.	
	N.40 W.			1						
	·	Chummun	ł		•	<b>.</b>			25 do. on the left bank of the ri	
	N.10 W	Mungasa	ļ	1	'	•			25 do. on the left bank of the rive in the	
		Carried over	57	7		ļ		ł		

ot &) nty.			Dista	nces.	Što	iges.		•	
istri thoi						1 .		1	1
Civil district & Poll. Authority.	Bearings.	Stages.	Miles.	Furlongs	Miles.	Furlonge	Water.	, Road.	REMARKS.
		Brought over	57	7	}				-
	9. 80 W.	Karoloehee		4				• • • • • • • • • • • • • • • • • • • •	200 Houses on the right ba
	S. 85 W	Jaeree Butchealshy ) & Supree		3					the river. 20 do on each side of the
		Abdoolrahim	ł	l.			   <b></b>		10 do on the right bank.
	South.	Rawut Khan-ka-Laga-			ł				-
		ree Dufee <b>r</b>		····· 4					30 do on both sides of the
	S. 10 W.			7			standing pools from <sup>1</sup> / <sub>2</sub>	row footpath winding	
	1	Futteh Khan	1	Į			to 11 miles in length with	amongst cul- tivation and	50 do right.
	(	Khyrpoor	í I	1	•	1	banks of dry sand between	much jungle.	A large place miles on left
	5. 30 11	Keyroja Gote	1	}			Build Door Con		E. 20 Houses on the right bank
		Mahda				]	····		10 do do.
	5. 25 E.		}	1				-	150 do on left.
	9. 85 W.	Meersum-Garee	1						. 100 d0 04 1616.
Scinde	5. 69 11			1 ~	T	•			
of S		Sobawarrie					•••••		40 do on both banks.
		Futtipoor			-				. 4 do, left.
overnment		Bugeadera		5					. 10 do do.
vern	West.	· · · · · · · · · · · · · · · · · · ·	1	1	1				
Ğ	<b>S.</b> 85 W.	Chunesur	•	5	-		****		. 8 do do.
British	1	Wumlo & Alungaddee		2		1	• • •,• • • • • • • • • • •		. 8 do and 10 left and
Bri		Goja		7					. 50 do right.
	· ·	Mugur		2		1	  •••••		. 10 do 1eft.
	S. 85 E.	Belooche Lugaree	• • • • •	. 6					. 15 do right.
		Shikaree		3	1		•••••••••••		. 5 do do.
	S 10 E	Ludana	1	1	1	1			. 30 do left.
	S. 20 W	Moosa-ke-was	1						. 5 do do.
		Garamaenee.	. 1	<b></b>	Y .	•			. 20 do right.
	N. 80W.	,			1	ľ			
	I	Mudeesa		1 /		1			. 20 do right an
				7					
•				4.			•	-	
	South.	Ali Buksh-ka-maenee		6		• ••••		4	. 7 do left.
				1	1				,
		i V							
•	G 10 -	Koura.				ł			.70 do right.
	3.40 E.	Rawut Khan Chandea	1	4					. 8 do left.
	C on T	Chunna and Chandes.	1				****		6 and 4 do. on both sides, H poor hearing N. 70 E. 2
		Gue-ka-Gote	1	2	ł	]			off, Gue-ka-gote has 8 hou
	8.25 E.	Chunna 8 houses on pright.	· · · ·	3					A large tank runs off from t ver on left.
	1	1	1	1	1		1	1	-

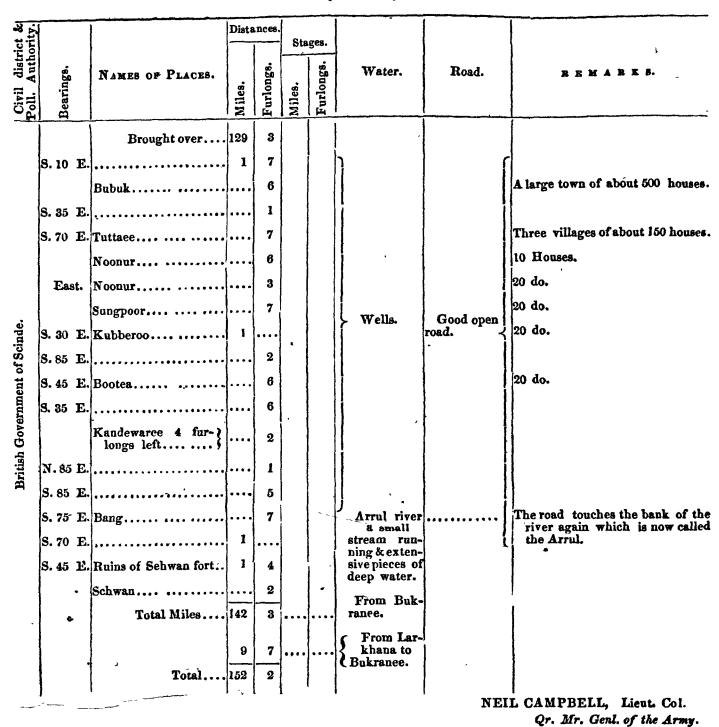
(\* 103 )

4		Dist:	Ances.	1	sge <b>s</b> .			
Bearings.	Stäges.	Miles.	Furlonge.	Miles.	Furlongs.	Water.	Road.	REMARKS.
1	Brought forward	79	0					
S. 70 E	.Kukur	••••	7				•••••	200 Houses on the right bank.
S. 50 E		1	3					
	Ambaora	••••	3				••••	8 do left.
	Charan	• • • •	6				••••••••	20 do left, the Coondun nulli joins here again from the left.
S. 10 W			2					
	Was		4	1			••••••	8 Houses on the right bank of the river.
	Isial		5			-		6 do left.
S 70 W	Jejal .Kairah		3	1				50 do do.
S. 10 11	Jugsing		ł					25 do right.
S. 20 E	· · · · · · · · · · · · · · · · · · ·		2					
	Noor Mahomed Gote		1				••••••••••••••••	20 do do.
South.		1	1		[			
S. 10 E	Maenee	••••	7			••••••	••••	30 do left.
1	Tola	····	1				•••••	8 do right.
S.15 E	• • • • • • • • • • • • • • • • • • • •	1	T		1		••••••	Kooljee 2 miles off S. 80.
	Munnóo Powar	••••	5			••••••	••••	7 Houses on left bank, Jooey 9 miles off N. 59 E, and Poonds 2 miles off S. 80 E.
S. 10 E	. Toondra Maenee	****	5				••••••	8 Houses, on the right bank.
	Manjeesa	••••	3		ł		•••••	10 do do.
	Ali Buksh Gote	••••	L	Í		•	•••••••••	10 do do.
	A Lake on the left	• • • •	3				••••••••	This Lake, or Tank is upwards of a mile in length.
	Baetoh	•••	2			Water in standing	• • • • • • • • • • • • • • •	2 Houses on the right bank.
S. 20 E	.Kurree	••••	1			Pools of from 1 to 11 miles	Road a nar- raw footpath	3 do left.
S. 10 E	. Baetoh		3			in length with banks of		6 Houses on right hills bearing S. 85 W.
	Maenee and Masee		4			dry sand be- tween.	considerable jungle.	4 do & 10 on both banks.
S. 43 W	. Maenee	••••	6					
West.	Shikaree	• • • •	5					8 do. right Gundera, 2 mile N. 85 W.
S. 40 W	Koara	• • • •	6				••••	5 do left.
S. 25 E	Bukranee and Bha-		3				<u></u>	2 do do. 100 do. right Babranee, 2 mile
	walpoor	* * * *					(	E.
	Kunjaree	••••	3					50 do do
8, 45	Meer Bukranee	•••	4	ľ	t			10 do left.
S. 10 E		l i	8					10 do do.
}	A Lake on left	}				••••	• • • • • • • • • • • • • •	This Lake is about 2 miles in length
ł			4					Shaik-
S. 50 W		····	2	-			• = === • • • • • • • • • • •	C. B. C. Line

		Diste	inces.	Ste	ges.				
Bearings.	Stages.	Niles.	Furlongs.	Miles.	Furlongs.	Water.	Road.	<b>BENTRY</b>	
	Brought forward	1	2						
S. 50 E.			11		ł		 • • • • • • • • • • • • • • • •	Peerano.	
<b>S.</b> 10 E.			7		.			•	
i	Macnee		4		}		•••••	10 Houses on the left bank.	
	Sonmeanee	••••	6				••••••	30 do do.	
			3						
	Powara	••••	2				• • • • • • • • • • • • • • •	10 Houses on the left bank.	
	Maehaeraub	••••	2						
S. 70 ₩.		1	••••	•			• • • • • • • • • • • • • • • •	A Lake on right named Kapo	
S. 50 W.		1							
	Wallajeemaenee	!	1					10 Houses on the left bank.	
8.35 E		1	ļ.						
S. 45 W.	Naljee & Kooboowala.		4				•••••••••••••••	10 & 5 houses on each bank	
	Baharajee		8				••••••••••	10 do left.	
S. 30 W.			I		<b>†</b>				
S. 40 E.	Maenee		5					6 do right.	
8. 10 E		} <b>.</b>	2						
S. 20 W.			7	••••	[	Water in standing	Road a foot- path winding	Chungoolanee is 2 miles S. 80	
S. 80 W.		1	3			Pools as above.	amongst cul-		
	Warasee Shikaree		8				considerable jungle.	20 Houses on left bank.	
	Maenee Meerbaree		3			•••••			
1	Bootee	1	1	ľ	1		• • • • • • • • • • • • • • • •	20 do left.	
8. 10 W	Bootee ku was		5				• • • • • • • • • • • • • •	4 do Jahee 3 n off N. 45 W. and Seejane miles West.	
	Putnee		2				••••••••••••	4 do right.	
S. 10 E.		<b> </b>	6	Y	] '				
	Belun	<b> </b>	Ŧ				• • • • • • • • • • • • • • • •	4 do left.	
8.45 E.	Kumal		2			•••••	• • • • • • • • • • • • • • • • • • •	50 do right Gurroo nulla runs off on rig	
S.50 E.	,		6			• .			
	Gohaw Gote	*						10 do on the right ban	
South.	Chik		2		(		-	40 do left.	
			2			•• • • • • • • • • • • • • • •		Shaikan nulla runs off on left.	
<b>s.</b> 70 W.	Daedal		4					8 Houses on the left bank.	
S. 20 W.	·		3						
•			2			· · · · · · · · · · · · · · · · · · ·		Chunna 1 mile N. 80 W.	
South.	•••••	••••	1		ľ	-			
S. 25 W.	Pirea & Sora	1	2		1			10 & 50 houses on each bank	

rity.			Dist	ances.	.8+	ages.	÷		
Poll. Authority.	Bearings.	NAMES OF PLACES.	Miles.	Furlongs,	Mlies.	Furlonge.	Water.	Road.	REMARKS.
		Brought forward	115	5			j	(	-
	•	Mummenee	••••	6	].				20 Houses on the right bank the river.
	8. 70 W.			5					
	West.	Hawaela,	••••	4					-10 do
				1					Shaikan nulla comes in again left.
		Meanee		2					25 Houses on left bank.
		Powara	••••	1					8 do right.
ŀ	3. 70 W.	Baeda-ka-Gote.,	•••	2					25 do do. hills beari S. 75 W.
		Allar		1					10 do right.
		Nulla runs off on right		1	1				
	*	Sye Gote		1				4	10 do do anoth nulla runs off on left named 3
1	3. 35 W.	••••	• • • •	2					jookedooree.
		Kasseem	••••	1			Water in large Pools	Road a nar-	10 do on the right bank
		Abur	••••	2			in the river bed.	••••••••••••••••••••••••••••••••••••••	10 do,,.,., left.
1	·	** • • • •	••••	3	-	_			
		Gudjeroo nulla		4					Comes in on left.
		Doda and Wuraee:		2					20 Houses, 10 on each bank. Comes in agan on left.
		Tajookedooree nulla Meer Mahomed		3			1		20 Houses on left bank.
ſ	-	Hassan.		1					5 do right.
1	(	Kurree		2	i		ŀ		8 do left.
	1	Soopur		6	•			j	100 do do.
2	5. 5W.	••••	• • • •	2					
		Dada Kuboorah,		6					6 do.
	3. <b>10</b> E.	···· · ·····	••••	1					
		Shikaree	• • • •	3					4 do.
1		Meanee,	••••	4				•	5 do.
			• • • •	3			j	ί	
	3,20 E.	Dium	1	••••			<b>)</b> , 1	ſ	30 do bank of Munch Lake.
	3.50 E.	•••••	••••	2					
	3.70 E.	Koolpoorah.,,	; • • •	3					2 Houses, the road from Div runs along the edge of t Munchur Lake, which is abo
	S. 80 E.	••••••••	••••	7			∶ ≻ Wells.	Good open	8 miles across here.
	*	Meanee	<u>،،،،</u>	2	•			road,	50 Houses on the left bank Munchur Lake.
	5.40 E.		••••	4	,				
	5.70 E.	•••••••	••••;	6				1	
		Gyphur		7					100 Houses.
	•	Carried over						· <b>·</b>	

( 106 )



Route (a detour from the foregoing) from Dium to Sehwan round Munchur Lake. Distances .

k rity.

Civil district Poll, Author	Bearings.	NAMES OF PLACES.	Viles.	Furlongs.	R B M A R K S.
		<b>Divm</b> то			
		Seisan	7	б	70 Houses on the bank of the Lake.
	'	Deadabaree	8	6	20 do do do. Lake water close.
		Shaik	2	1	20 do do do.
		Trance	1	6	80 do do do. Kote is about 2 miles on right of Tranee and has about 50 houses.
	-	Baazar on right	5	5	50 Houses about from 2 to 3 miles off.
		Sehwan	11		The road is a footpath through tamarisk jungle, and cultiva- tion to Daedabaree, thence to Schwan the road is more upon and pretty good.
		Total Miles	81	7	and hierd. Poor

#### **① 107 )**

#### ROUTE FROM LARKHANA AS FAR AS KYRA-KA-GURREE, Near the borders of the Desert on the road to Bagh.

		Dist	ances,	
6	NAMES OF PLACES.	Miles.	Furlongs.	В Е Щ А В Е 8.
	LARKHANA.			······
Fu	ittypoor	6		Good road through a jungly county. Futtypoor a small village wit only one well giving water, moderate quantity of supplies.
D۵	aamrah	3		Small village with two wells, supplies scarce.
K	yree Dihroo	6	••••	Tolerable through thin jungle, a large village with four wells, an small stagnant pools of water, supplies abundant, encamping groun close to village.
Tu	llhoo	1	<b> </b>	Small village, two wells.
	era Sookra	2	4	Country about these two villages open and cultivated, 7 wells in the villages and their immediate vicinity, road in places intersected by dr water-courses.
Сһ	undea	3		Good road over an open country, in Chundea plenty of supplies and wells.
Ūο	zee Boota	3		Country cultivated near village, 2 wells.
Pu	ngria	••••	4	Small village near dry bed of a canal.
Ba	md	1		Small village, with one well.
Suj	jawul		4	Large place, supplies very abundant, 8 wells in the village and its neigh bourhood, a great deal of cultivation carried on by irrigation, good en camping ground near the village. Forage in a large quantities ever where in this day's march.
So	oar Buth.	1		Good road through sandy country, large village with 3 wells.
G٥	olale Seah	5	••••	Waste country with low bushes growing on it, Goolab Seah a sma village with brackish water.
Taj	Lugaree	5	••••	Road over a parched desert tract of country, at the village two large well and a moderate quantity of supplies.
Sw	njur	2	••••	Large village, two wells, there are said to be several in the neighbourhood but the people studiously concealed them from us.
Ne	emra	4	••••	Village a little distance from the road, Barren country.
Кy	ree Gurree	4		Walled town on the edge of the Desert, 2 good wells, 12 Banyans shope road on this march good.
	Total	48		
	Kyree Gurree, 8th March 1839.		<u> </u>	(Signed) S. POWELL, Capt.

and A. D. C.

#### ( 108 )

#### ROUTE FROM LARKHANA IN SCINDE TO DADUR, Via Jhull, Gundava, and Shoorun, Measured with Perambulator, by the Head Draftsman of the Qr. Mr. General's Office, in the month of March 1839.

.

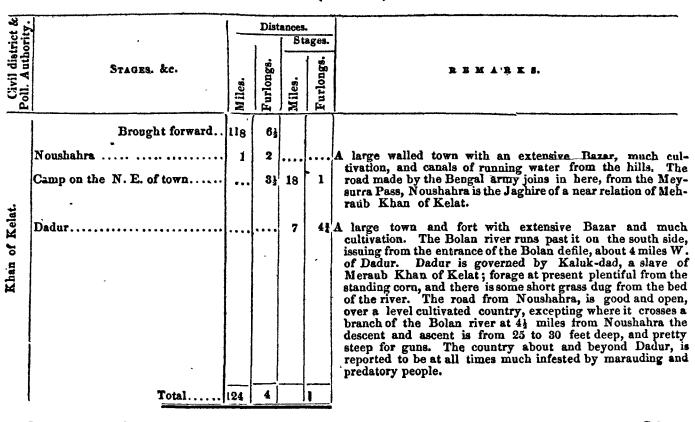
ct &		Dista	ances.	•	ages.	
Civil district &	Stages, &c.	Miles.	Furlongs.	Miles.	Furlongs.	REMARKS.
	LARKHANA.					A large town on the South bank of a canal.
	Rodram	1	4		¦ 	A bridge of one arch here over a large ditch.
	Sundeelee	3	6		• • • • •	A large canal runs off to the left here.
	Syud Ubrah	3	1	••••	•••••	The road crosses the canal here to Mahomed Kalora. The road running along the bank of the canal is much intersected by ditches, over or round which there is a way for camels, the road along the bed of the main canal is generally good, and would, if, this route is followed, be most advantageous for guns, it is generally hard and has many kutcha wells in its bed.
	Mahomed Looral	3	11	••••		A large village with three pucka wells, recross the canal here.
	Essau	· • • •	71	••••	••••	A large village, wells, good encampment, the road to this is along the main canal and now turus S. W. towards Khumber.
	Khumber	2	51	15	į	I lare town with good Baazar, 8 wells on the East side of the town, all pucka, with good water, and good encamping ground; Buggudia on the S. Hakra on the N. are two large villages close by. Adirect roure from Larkhana to Khum- ber at a distance from the canal, is reported good and more open; forage favorable.
Scinde.	Lonara	2	3	• • • •	••••	A small village and kutcha well; Peer Laky 6 furlongs on right; a road runs on the right through Laky to Bootea, being the direct route to Shadutpoor.
Government of	Chuchaw	8	4	••••		A large scattered village, one pucka and several kutcha wells; the road through a jungly and less cultivated country from Khumber to this, but good with the exception of some deep sand; a more direct route to Dostalee runs by the left of this village, though this is the direct line to Braham.
	Dostalee	3	4}	9	7:	This is a moderate sized village, with about 12 shops, 3 pucka, wells and some kutcha; Luky-jo-gurne is 6 furlongs north of this, and has two pucka wells; much cultivated ground here, and good encamping ground on a very extensive open plain.
				1		Dostalec is a place where Kaffillahs assemble to cross the desert going to the northward.
	Jaffer Kallorah & Machee on right.	2	8 <del>]</del>			Small villages with one kutcha well, the country is covered with tamarisk jungle, but the road is good.
	Ruins of old Braham	. 5	4}	••••		A pillar here in memory of its overthrow, this distance over a level runn plain, road good.
	Shaw Chandia fort	••••	71	••••	••••	A few huts outside of the Fort, and a fine tope of trees with one well.
	Braham	•••	4}	9	4	A moderate sized village with a good mud Fort, one pucka well and one kutcha in the village outside of the Fort, and four more in the water course on the west side of the town; few supplies; water is scarce, a deficiency of rain having oc- curred for the three last years, but the last in particular. This is the village nearest to the runn, and in the direct and narrowest part of it, the road across from it to Eha- dechur is a well marked way. The inhabitants were reported at Dostalee, and by the guides to be lawless and predatory, and their head man and others were then in hiding until the army should pass, as they had been lately engaged in plundering the Bengal Army.
	Carried over .	31				

( 109 )

.

district & Authority			Dista 	Inces.	ag <del>es</del> .	_
Poll. Authority	Stages.	Miles.	Furlongs.	Miles.	Furlongs.	REMARKS.
	Brought forward	34	1			
	Along the southern verge of the desert to SHADUTPOOR The Scinde territory terminates	· · · ·	••••	6	1	A pretty large village with four pucka wells, but at pres (12th March) completely deserted, on account of the dep dations of the Beloochees from beyond the Runn, who
	at Shadutpoor, and the terri- tories of the chief of Jhull (the Noongasee Beloochees) com- mences at Shadeehur. Cross the Runn or desert to SHA-					account of the absence of the Scindian Seapoys who these villages in charge, (lately called to Hydrabad,) taken the opportunity of plundering.
	DECHURH	••••	••••	26	3	This appears to have been a very extensive village, tho many of the habitations are temporary; the country to north of the Runn appears to have suffered more from drou than that to the southward, and many of the inhabitants h been obliged to go to other countries on account of the s city; it has many small kutcha wells in the bed of the
						ver, 14 at present with water; the inhabitants deserted place on the approach of the army, which encamped Keechee 2 coss more to the left near the hills, where th was abundance of water running from the hills. Keeche is also a large village, the inhabitants returned to their ho there and remained while the army passed. The road ac the desert is not distinctly marked, and footpaths after 6th mile run in many directions, the first four miles is bu but a good road, except some drift sand at the comm cement for one or two furlongs; keeping N. 70 W. f
of Kelat.						Shadutpoor, until the high road from Braham is met we there is then a Durgah near the high road about 10 m from Braham, seen from a distance, which is a good m for passengers coming from Shadutpoor in the dayh The Runn during some seasons of the year when he rains occur, is covered with water, but at present is a ba waste, parts of it are reported to have been cultivated favorable seasons; the last mile and a half at Shadeehur road is through cultivation crossing several nullas.
<b>_</b>	Toonee		••••	9	7	A small Fakeer's village with two pucka wells, surrour by a large tope of Peepal trees.
Kha	Jhall	• • • •		9	2	A large town enclosed with mud wall and towers, and and town outside close on the N. E. of the Fort; there are all or 6 villages near on the north side, all called Jhull. the chief town of the Moovgasee Beloochees, and has extensive Baazar; eleven streams of running water from hills crossed in the two miles before reaching the towh, three more on the north side, several of them 6 feet by and 30 inches deep, but have bridges across them fit camels; a good deal of caltivation all round.
•						The road from Shadeehur is good over an open, level, waste p thinly scattered with Peepal trees, which increase to a t tope before reaching Toonee, but afterwards open as be Good encamping at Jhull on both sides.
	Cross Hatteyar river	9	6			A large village with a fort and considerable cultivation, canal of running water at the village and two large stream will be able to be a stream
	Punjoke	3	2	13		mile north of it. The Jhull chief generally resides here. Hatteeyar river is 300 yards broad and the center of its about 35 feet beneath the level of the plain, its south h steep, but has a path for camels across it, the road other is good over extensive plains, nearly all bearing the ma of former cultivation.
	Futtipoor	7	5		<b>*</b> ••••	Futtipoor is composed of five separate villages, 2 on the r and 3 on the left side of the road, the head man is a Sy it belongs to Gundava; a canal of good running water.
	GUNDAVA,	4	4	12	1	A large town, the chief of this district, under the managem of a Syud, it has a good Hazar, and is reported to have four Bazars until lately. The town within the walls app to be deserted of more than one half of its inhabitants Kotree is another large place seven miles S. W. of C dava, it has 4 separate villages and a fort, in which M Mahomed Khan resides, the chief of these and several o villages. Kotree has a good Bazar and abundant supp it is on the Route to Kelat by the Moolla Pass, which c

ict			Dista 1	_	ages.	
Civil district &	STAGES.	Miles.	Furlongs.	Miles.	Furlonge.	REMARKS.
	Brought forward	59	2	1		
	Gajjen	5	8]			A large village and fort, with a good deal of cultivation and good running water.
	Meetee	8	1		.  	Meetee is a small fort, apparently but lately deserted, two other villages on the left of it were inhabited.
	Cross Meetee river		2			Meetee river is broad and shallow with some cultivation in i and a small stream of water on each side, the north ban covered with tamarisk bushes.
	SHOORUN	6	2	20	1	Shoorun is a moderate sized fort, with another fort i of a mile S. of it, and some villages, the other fort inhabited by some Synds of note. Shoorun has a large Bazar, but supplies were rather scarce and dear, as well as forage. This is stated to b the principal fort and residence of the chief of the Rind Be loochees. The country from Meetee is waste and jungly, and several large nullas and water courses are crossed: the great range of hills approach to within a mile of the fort; seve
	the Rind Chiefs at 11 mile. Bittaoree	7	1			ral running streams from the hills. Several small villages on left near the hills, after passing som
ĩ	Ameenadeen Peer	1	Ŧ	••••		low stony hills. This Peer is close in to the hills, and should be kept about 2 miles to the left, as the road there is through a good des of jungle and deep drift sand, while the country on right open and level, and the road more direct.
hau of Kelat. *	Five large kutcha wells	8	31			These wells are situated at the beginning of a long tope of low Baubool trees, close to the left of a number of low stony hills and contained a good supply of water; the road continues goo for a considerable distance past them, until within two mile of Sunnee, when it becomes very stony like a dry rive bed, before which the tope is kept to the right.
K	Sunnee	6	8}	23	4	A fort and village belonging to Shoorun, with a good stream o water and considerable cultivation.
					•	Sunnee had but an indifferent Bazar with very few supplies but Buneas came daily or occasionally from Meysurra (which lies three miles N. E.) with articles for their shops in the Bazar, as they said they could not trust their stores to be kept at Sunnee, on account of its proximity to the moun tains and the Berooee plunderers, forage favorable at presen as the people seem willing to dispose of their standing corn
•	Sunnee Pass begins There is anothor road turning up to the left before the pass 1 mile, it leads into the mountains to the westward and must be avoided going northward.		••••	• • •		The road runs along towards the low hills on left, over pretty good open road with some tamarisk bushes, when it turn to the left and enters the low hills by a gradual ascent, which though stony is not very rough, continuing for about 4 miles over a number of easy ascents and descents, clear of busher and very little cover for musketry from the hills; at miles after entering the pass, a path leads down to the righ 14 mile to the river, which runs through the low range o hills to Meysurra, it has a good stream of a few yards and much coarse grass in its bed, it is not seen from the road being hid by the bushes or low trees near the bottom of the hills on the right.
	Level plain	5	• • • •		••••	The ground on the plain for a great distance is very much intersected by sand ruts on the side towards the river, bu level and good road towards the low hills on left. The low range of hills of the Pass runs off in a N. E. directio to beyond Dadur. The route from Shikarpoor, Bagh an Meysurra crossing them at what is called the Meysurra Pass about 5 miles from this.
	Soobree	6	8}		••••	A large open village one mile from Noushahra, with runnin water and considerable cultivation; road the last distance goo over a waste, and in parts bushy country, running near the hill bearing marks of former cultivation.



0

Qr. Mr. General's Office, Camp Kandhaar, 1st June 1839. NE1L CAMBELL, Lieut. Col. Qr. Mr. Genl. of the Army.

## ( 112 ) ROUTE FROM SYUDABAD NEAR SUK KUR TO MANDAVEE IN CUTCH.

Surveyed by Venkta Chillum privote Guide of the Quarter Master General's Department in January and February 1840.

							and Februa	ry 1840.		
rip-	Au-			Dist	ances	•	[	}		
Division or descrip- tion of Territorry	IE		<b></b>		Sta	ges.	•			
oro	Ö	-	1			Ι.				
sion Ter	rest	NAMES OF PLACES.		Furlongs.		Forlongs.	Road & Soil.	Water.	Supplies.	BEMARKS.
Divi n of	Nea		Miles.	rlo	Miles.	orlo				
tio. ]	the last		2	Ē	Z	FH			1	1
		SUKKUR.	1		ļ		Į		<b>\</b> }	From Head Quarters in camp.
		Syudabad	5	51	}		Soil black,		-	Cross the Indus river from Syuda-
							road good . with a good	Indus river.		bad.
!	ł	Deeldar	3	8		ł	deal of jun-			A small village of 10 houses.
	1	Dehwan	1	4			gle	l Pucka well	2 Shops	40 Houses
1		Wolda	1	7		•		1 do	*********	10 do Cultivation about the
		Wolda		5			do do			120 do:.
		Kolda Sind		14	14					150 do)
		Bando		( <b>-</b>	14			1		20 do Meer-chau-kur-gaum
			••••	3			ao ao	1 40	•••••	1 mile on right.
		Jellalshai		6			do do	1 do		20 Houses.
		Kamra		2		ł		1 do		
		Mucheegaum		7						150 doforage generally good.
		as using guint	4	•				14 40	то опора	and plentiful.
		Syudgaum	••••	7 <u>1</u>			do do	1 do	2 do	20 Houses, Khyrpoor is about 10
										miles S. E. of this place.
		Peergaum		61	7	••••	do do .	5 do	20 do	300 do.
•		Keengree	••••	6			do do	1 do	3. da	50 do.
Territory.	Sukkur.	Keengree Chota	••••	4			do do	1 do	2 Shops	60 do.
ler	t Sul	Larka	ł				do do	2 do	7 dc	60 do.
<b>.</b> .	ntat	Poolapotra		3			do do and the	1 do	2 do	60 do.
		Kahurra		5			jungle less			1
Khyrpoor		Guchla					do do			
hyr	<b>Political</b>	Cuchico	• • • •	_43			40 40	a uo,	~ u0	25 doForage generally good and plentiful.
R	<b>A</b>	Adampoora	1	4}			do do	1 do		12 Houses.
		Kollarda		4			do do	1 da		5 do.
		Chandia	1	5			1	1 do	ł	10 do.
		Deemshahur								
			_	4}	]			1 do		
		Jelladund	1	7	9	73	Soil black,	10 do	6 do	100 do A good halting place.
		Shaiktaib		4		Į		2 do	}	50 do.
		Shajapoor	1			]	road good	1 do		
			1	4		ĺ		1	1	
		Kora	ł	13		{	1	20 do	) <del>*</del>	1
		Gubbut		4			1	50 do	1	
		Baerah	1 1.	7			do do	2 do	1 do	20 do,
		Duraj	1	2		-	more jungle.	20 do	10 do	150 do,
		Raneepoora	1	2]	12	1	do do	28 do	100 do,	2000 do.
		Meesree	1	4	·		1 .	1 do	ļ	
		Gurraej		5 <u>1</u>				20 do		1
		Ì					ł	1		1
		Wahan	••••	61			uo do	5 do	*	
		Total	49	41						
	•							9 -		

ι	113	3)

•	Au-			Dista	nces.			1			
ritory.	Civil ,	NAMES OF PLACES.			Sta	ges.	Road & Soi	Water.	Supplies.	REMARKS	
tion of Territory.	N earest thority.		Miles.	Furlongs.	Miles.	Furlongs.					
		Brought forward	••••	••••	44	3					
		Jabraj,	••••	5			Thin jungle	. 5 Weils	1 Shops.	50 Houses.	
		Kotlee	••••	3)			dò do.	. 2 do	5 do	60 do.	
		Saetraz	••••	6			do do.		i	50 . do.	
		Baumta	• • • •	2			do do.	. 1 do		5 do.	
		Daebraz	8	5	9	-	do do.				
		Seepai	1	3			1	. 2 do	1		
ļ		Sopotra	••••	3			do do.	. 1 do		10 do.	
		Hadeagore 1; mile ) on right	2	••••			do, do.	. 1 do	••••	5 do,	
		Bojve	••••	71			do do.	. 1 do	2 do	50 do.	
		Rajpoor	3	7			do, do.	. 1 do		10 do,	
		Hajeea Shuhur	,	7			do do	. 2 do	<b>B</b> do	5 do.	
		Veega	2	71			do do.	. 1 do	•••••	5 do,	
		Myrakan-Gote	2	3	14	6	do do.	. 1 Good pucka well }	1 do	20 do,	
		Sapeata		71		[		. 1 do	1	8 do,	
	poor	Bagodra	3	3			do do.	. 1 do		10 do.	
	Khyrpoor.	Shawl	1	4			do do.	. 1 do		5 do.	
	at ]	Achokee	7	31			more jungle	None		One Old Sepoy inhabited th Chokee.	
	Resident	Padra	3	71	17	11	do do.	3 good wells	20 do,	100 Houses, a good halting place	
	Re	Lawl	7	3		1	do do.	. 1 do		5 do one ruined fort, near th village.	
		Koturdee .,, ,	14	5	14	• 5		. 1 do		10 do. pass two small villages a a distance on the right and lef called Bandee and Veet at miles, and Vear, and Putten shun, at the 12th, small and from 2 to 3 miles off	
		Joreenda	12	2	12	2	Soil black	1 good .) pucka well \$	• • • • • • • • • • • •	80 Houses.	
		Fakeergaum	8	51		1			1		
		Syudgaum	2	,		1	1 -	. 2 do	ł		
		Conspotlee	•••,•	7		•	1	. 1 do	1	12 do.	
	-	Kear	••••	71			1 .	. 4 do	3		
		Gajodra	4	4			· ·	. 1 & 1 Talao	1		
		Deengana	3	-	15	3	do do.	. 1 Good ~} pucka well \$		12 do.	
		Kaerea	1.	5				. 2 do			
		Munnookhan	8	43		I .	1	1	1	200 do. a good halting place.	
		Maroojabur , .	2	2			I	. 1 do	1	t .	
		Chaelee	1	5		\$	1	. 1 do	1	1	
		Chittroree	1	43	10	5	do do.	. 2 do	4 do	7 do, a good halting place.	
		Carried over .		••••	145	51	ι.	T a			

( ľ14 )

Division or descrip- tion of Territory.	st Civil		1			•	1	1	1	
	N eare thority.	NAMES OF PLACES.	Miles.	Furlongs.	Mlies.	Furlonge.	Road & Soil	Water.	Supplies.	<u>k</u> k, k k k s.
1		Brought forward			145	5 <u>1</u>	Soil black road good	l good } pucka well \$		15 Houses.
ĺ		Cheydah						2 but not } good \$		
		Chittroree Chota		3}				good \$ 2 good water	1	
		Dahbraw		51 31				1 do		
				8 8			Soil sandy			
		Golpheer		5	9	2]	road good	2 do	1	
		Karjah			9	23		1 do		
		Sahtee Syudgaum	{				road good, through a good deal	l pucka well		
		Fukeergaum	1	7			of jungle do do	2 and Talao.	20 do	400 do.
		Durria Khan	2	7			do <b></b> do	2 do do	2 do	15 do.
		Kasan	2	7			do do	1 do., do,,	••••	30 do.
		Dehree	1	31			do do	1 do., do	1 do	80 do.
		Sataejah		5		ļ	do do	2 do., do.,	•••••	25 do.
tory.	bad.	Kaebrasun	1	7		]	do do	1 do do	• • • • • • • • • •	15 do.
Territory.	yderabad	Kaebrae-Shahur	1	3	16	6}	do do	4 do do	40 do	400 do. a good halting place
F	H	Maree	<b> </b> .	5			do do	2 <sup>*</sup> do do	20 do	150 do.
_	or at	Shaekat	1.	6			do do	2 do do	10 do	200 do.
abac	Collector at	Soomaree	2	1			do do	1 do., do.,	•••	5 do.
Hyderabad	ပိ	Sandeekhan	1	4		[ _	do do	1 do do	•••••	2 do.
Ħ		Kokranee	Ð	6		ļ	do do	1 .do., do	••••	10 do,
		Mosakatra		31			do do	1 do., do	• • • • • • • • • • • • • • • • • • • •	4 do.
		Gullel Mahomed }	••••	41	16	6	do do	5 Wells do.	100 do.	1,000 do. a good halting place
-		Jummaree Hullcel	2	4			do do	5 do do	25 <sup>°</sup> do	400 doHyderabad is 71 west of this place vide Ca LeMeussurier's Route.
		Dabraj Gote	1	5		•	Soil white and black.	1 do do	ş do	40 Houses.
		Kaesurneendaunee	-2	11			road good with much	6 do do	75 do	800 do. jungle thinner.
		Datojur	2	1		[	jungle		5 do	125 do.
		Veetoo	2	11	10	4}	Do. jungle		1 do	50 do. Hyderabad bearin 62 W. about 7 miles off.
		Murrin Hullin Khan.	3	11			thinner	3 do do	30 do	100 Houses.
		Jangree Khan	1	4		1		2 do do		1
		Dheeldargaum	1	3		1	1	1 do do		
		Butchal Shah		71	8		do do	3 do do	15 do	200 do.
		Raidan Khan-ka- gaum	1	4			-	1 well & nulla	1	,
		Saumbra	••••	71			đo do.	1 do., do		10 'do.

•

( 115 )

scrip	A	· ·			ances.	ges.	•			
Division or descrip- tion of Territory.	Nearest Civil thority.	NAMES OF PLACES.	Miles.	Furlongs,	Miles.	Furlongs.	Road & Soil.	Water.	Supplies.	R·BM▲RK·S.
		Brought forward			207	1			4	· ·
		Serai Poora	[	8			and black,	1Well&nulla	1	15 Houses.
		Bahdur Neenda- ) munnee-ka-Tanda. }	2	13			jungle		1	200 do. a good halting place.
		Mahomed Khan-ka Tanda S	4	8	9	3	do do	10 Wells and canal	100 do	2000 do. There was a ferry boat plying and continues during the year, many fine trees and two fine gardens and considerable cultivation.
	•	Shaik Pureed	8	7		4	do do	1 Well	,	5 Houses.
	•	Summunkote	1	<b>.</b>			do do	1	•••••	15 do.
		Talboorad		81		ţ	Soil in parts black, and	1 do	5 Shops	30 do.
		Konunjo	2	2]		,	in others salt, road	1 do	.	. 10 do.
		Nagocha	1				good through thin jungle.	1 40	1	
		Dodree	3	7	12	4	Soil black			
		Kanbraman	1	2			1	5 C	1	
		Kurreah	4	7	10		do do			250 do. a good halting place.
·Arc	ę.	Seannoo	6	2		<i>.</i>	1			50 do, cultivation considerable.
Territory.	raba	Turraie	3	3	1	0	1	1	1	400 do. a good halting place.
Ĥ	Hyderapad	Jakajee 1 mile on right	4	5			ao ao	1 00 00	•••••	10 do.! Beeloochpoora, another small village 1 mile on right.
8	at	Bhoota	8	7			do do		1	12 Houses.
H yderabad	Collector	Seranee	2	51	16	2	do do	kutcha	20 do	300 do. a good halting place, crossed a large canal, to the town, now running knee deep.
H	5	Husseyn Khan-ka- gaum	1	6			do do	1 do .,	1 do	50 Houses.
		Goongla Khan-ka- gaum		3			do do	2 do	1 do	10 do.
		Garree	11	31	13	4}	do do	1 do & river	2 do	70 do. crossed the river twice, once a mile before reaching Garree, and again before Raving
							The latter part of the road towards			Garree, now running slowly, and about knee deep.
		Chokee	3	61	1	6 <u>3</u>	Garree, the soil is salt		• • • • • • • • • • • • • • • • • • • •	Two or three Seapoys huts, four Seapoys and a Hindoo Meytah,
		DhurmsallaorChokee	26	6	26		road good through thin jungle			who collect the customs reside here, a few large trees; this place is on edge of the Runn.
		Luckput Bunder	5	2	5	2	Estimated distance	-		The road across the runn from Garree; was found good and dry with the exception of a few places
		Euckput town to the south gate through the town		6}	2	6]			3000 Hou- ses & 100 Shops	
		Carried over			317	3				-

( 116 )

Au-		I	Distan	ces.						
Nearest Civil . thority.	NAMES OF PLACES.	Miles.	Furlongs.	Miles.	Furlongs.	Road & Soil.	Water.	Supplies.		REMARKS,
	1	\	i i	1	[료] [	1		1	<u> </u>	
	Brought forward Omursir		 5]	317	3	Soil stony, road good	1 Well and 1 Tank	2 Shops	40	Houses.
	Dharaisur	4	4			do do	3 do		30	do.
	Kora	4	4	14	11	Thin jungle.	2 do & Tank	5 do	60	do.
	Mhurr	8	. 4	8	4	do do	6 do	20 do	400	do. good halting place.
	Badra	7				do do	5 do & 4 Tank	4 do	200	do. much cultivation.
	Barapoor	• • • •	7	7	7	do do	2 do		20	do,
	Rhadunpaut	5	5ł			do do	1 do 1 Tank		30	do.
Bhooj.	Terah	5	3	10	6	do do	2 do 2 do	15 do	800	do.
at Bi	Kunatia ,	3	11			do do	3 do 3 do		40	do.
gent s	Bauchoonda,	3	61			do do		1	1	
	Wara	3	21			do do	3 do 1 do	1 do	40	do. thin jungle and much cu tivation.
olitical	Vinjan	2	6	13	1	do do	6 do 3 do	30 do	700	dg.
4	Koltai	5	11		1	do do	ł		1	,
1	Sabrai	3	81	8	5	do no jungle	5 do 1 do	15 do	<b>500</b>	do. much cultivation.
	Daidia	2	1			do do	4 do 2 do	2 do	55	dg.
	Bhait	4	6}			do do	5 do 2 do	8 do	300	dq.
	Ly jah	4	41	11	4	do do	4 do 2 do.,	8 do	1	
	Seerwah	5	41			do, do	2 do 1 do	2 do	50	do.
	Mandavie to the } Bhooj gate}	5	3}	n	••••	(				
	To the bunder end,.	• • • •	2	· • • •	2	• • • • • • • • • • • • • • • • • • • •	15 wells 3 Tanks	200 do	4000	0 do,
•	Total			403	1			·		
. М <sub>Г</sub> .	General's Office, B	omb			pril	1840.	!	' ^		Lieut. Col. Ir. General of the Army.

Qr. Mr. General of the Army.

-0-

#### ( 117 )

#### . ROUTE FROM DADUR TO SUKKUR VIA SHIKARPOOR. Measured with Perambulator by 2nd Guide Hunmantoo.

Quarter Master General's Office, Camp at Larkhana, 23rd December 1839.

lt &		Dist	ances	
Civil district & Poll. Authority	STAGES		Furlongs.	REMABKS.
	DADUR.	]		}
d'	Nowsherra	7	4	Vide Route from Gundava to Dadur.
	Meysurra	15	3	At 9 miles cross a deep nulla from Nowsherra with a little water in it, bu muddy, good water in a nulla S. W. of the village; Meysurra contain about 200 houses and 10 shops, plenty of forage for camels, and kirby fo horses, encampment on the N. E. of village.
Anan of Kelat.	Bhag ••••••	14	6	In this march, cross six nullas one of which has water in it, road good, an cultivation of joowary in the vicinity. Water bad and from a tank fille in by the fall of rain Bhag is a large place with plenty of supplies, contains about 2,000 houses and 100 shops; forage for camels in the vicinit of this town and kirby for horses Joowary fields all the way from last stage encamping ground on the east of the village.
	Zassim-ka-joke	20 6		Cross five nullas in this march, one of which runs on the left of the road with pools of water in it; road good with cultivation of Joowary on both side at some places. The village has 75 houses and 8 shops, supplies limited plenty of forage for camels at 1 mile from the village, and kirby for horses Encamping ground S. W. of the village.
1 B	Sunda,	15	7	In this march cross 5 nullas with one running on the left of the road as before road a foot path and bad, cultivated fields of Joowary on both sides of the road, Kunda is a village, of about 200 houses and 3) shops, wate in a nulla on the left of the village till the end of February, when i could be had by digging in the bed of the nulla, plenty of forage for camel and kirby for horses, encamping ground S. W. of the village.
	Rojan	85	8	At 5 miles 3f. pass the village of Roree where the guns were halted, and from whence a desert of 26 miles is crossed, road good on a plain all the way. Roja is a poor village, with a few huts, water bad and in three wells built of burn brick; no supplies, forage for camels and kirby for horses, encamping ground S. E. of the village.
	anedera,	11	2	Road good from the last march, Janedera is a small ghurry in which Com- missariat supplies are stored and guarded by a party of Infantry from Shikarpoor. The village is deserted, water in 5 wells, 2 of which are now dry, sufficient forage for camels and kirby for horses, supplies very limited encamping ground on the E. of the village.
	agun	11	5	In this march pass 4 dry nullas, road good; Jagun is a small village with 6 houses and few shops, water, from five kutcha wells, forage for camels in abundance and Kirby for horses. Supplies very limited, encamping ground on the S. E. of the village.
S	Shikarpoor	12	2	Road good through thick jungle, having no nullas to cross in this march, Shikar poor is a large town with considerable supplies and population, encamping ground on the S. E. of the town where there are several wells.
E	Sabee	14	7	In this march cross 8 dry nullas, road good through jungle, Kahee is a smal village with about 100 houses and 8 shops, supplies few, water from 2 puck and 10 kutcha wells, plenty of forage for camels and kirby for horses, encamp ing ground on the S. E. of the village.
l	5 <b>ukkur.,</b>	13	- 3	Cross 17 nullas in this march, road good but through thin jungle, at 7 mile on the left of it, the river Indus is met, and on the right bank of which Suk kur is situated, is the Head Quarters of the Brigade in Upper Scinde.
	Total	173		

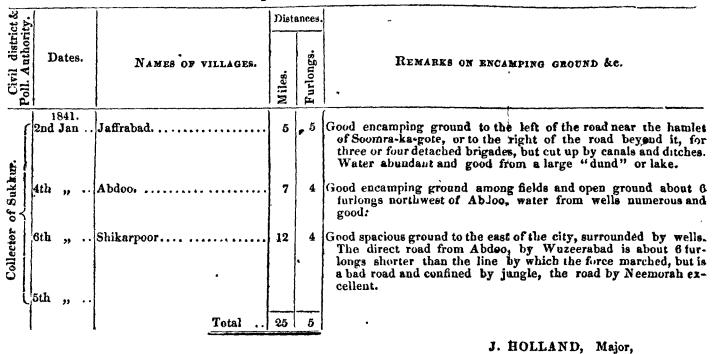
NEIL CAMPBELL, Major, Qr. Mr. Geni. of the Army.

#### (118)

#### No. 1. ROUTE FROM SUKKUR TO SHIKA RPOOR. Camp near Shikarpoor, 9th January 1841.

.

:



Deputy. Quarter Master General of the Army.

No. 3.

ROUTE FROM SHIKARPOOR TO SHAPOOR.

Camp near Shapoor, 23rd January 1841.

ity.		1	Dist	ances.	,,, _,
Civil district &	Dates.	NAMES OF VILLAGES.	Miles.	Furlongs.	REMARKS ON ENCAMPING GROUND &c.
Colr. of Sukkur.	1841. 17th Jan	Jagun	12	2	Encamping ground open, level and spacious when the grain is cut, but very confined at other times; road heavy and dusty and much confined by jungle, water good from 5 wells and sufficient with proper precaution for a regiment of cavalry or brigade of in- fantry with cattle and followers, 60 houses and a few shops, forage abundant.
σĮ	18th "	Janedera.	11	5	Encamping ground as before, road open and level and country cul- tivated, water good and rather more abundant than at Jagun, village deserted, but a few shops for the sepoys.
lat	19th "	Halt in the desert	10	••••	A small clump of bushes in the middle of the desert, no water, road bard, level and good.
Khan of Kelat.	20th <sub>,</sub> ,	Minotee	15	••••	Open and spacious ground half i mile south of the village near a number of wells or pits in the bed of a nulla, water scauty and bad grass to be had at some distance, firewood and supplies scanty.
	21st "	Shapoor	34	••••	Encamping ground confined in a heavy sandy plain, near the shal- low broad dry bed of a river, in which are numerous pits of good water which produce a large supply if cleared out; road over a barren sandy country, and latterly very heavy.
J		. Total	62	7	Patron Banuy Councily and meterily tory mearly

J. HOLLAND, Major,

Deputy Quarter Master General of the Army.

#### ( 119 )

#### No. 4.

ROUTE FROM SHAHPOOR TO BHAG.

Camp near Bhag, 30th January 1841.

ct <b>F</b>			Dist	ances.	
Civil district		NAMES OF VILLAGES,	Miles. Furlongs.		REMARKS ON ENCAMPING GROUND &c.
	1841. 24th Jan	SHAHPOOR			
	26th "	Chuttr	12	1	Encamped in a fine open plain on south east of the town, 11 wells of good water on the east, west and south, they are however from 80 to 90 feet deep and very small, and it is difficult to water a large number of camels or horses in consequence; good road over an open plain, at first barren, latterly cultivated. Chuttr is a large walled town with several shops and much cultivation.
Khan of Kelat.	27th "	Near Chachur	15	7	Encamp about 6 furlongs southeast by east from Chachur, in an open plain near the bed of a river with steep high banks, in which there was a fine sheet of water retained by a bund. forage abundant for camels and horses; firewood very scarce, no sup- plies; good road over a dead level, quite bare, but every where bearing traces of former cultivation. The ground near the encamp- ment much intersected by canals, and precautions are necessary in moving off in the dark to the road which is about a nule off.
	29th "	Near Bhag	19	4	Encamp in a fine open plain, about 5 miles northeast of Bhag on the bank of a river near the village Mogool-ka Shehr: there is a bund here with a fine sheet of water, camel forage abur dant, kirbee abundant in ordinary seasons, supplies abundant from Bhag which is the principal place in Cutchee, road as before but first and last portion intersected by water canals and nullas. The whole country from Chuttr to Bhag is evidently under water during the inundation from the melting of the snow.
		Total miles	47	4	

-

-

J. HOLLAND, Major, Deputy Quarter Master General.

#### ( 120 )

#### ROUTE FROM KOTREE AND GUNDAVA TO SUKKUR ON THE INDUS.

Measured with Perambulator by the Head Draftsman, of the Qr. Mr. General's Office,

19th December 1839.

it &		Dista	nces.	
Civil district & Poll. Authority.	STAGES. &C.	Miles. Furlongs.		RBMABES.
	Kotree			Vide route from Larkana to Dadur.
÷	Gundava	7		Dittoditto.
	Oodauna	14	7	A walled village with considerable cultivation around, water from kutche wells outside, at this time scarce and insufficient for a small force. The road good over a level desert plain, crossing a large canal at 6 miles, 20 yards broad and 15 feet deep with steep banks, cultivation com- mences at 1 mile from Qodauna, forage abundant, supplies few.
	Kunda	10	41	A large walled town, water in canals but indifferent much cultivation and "several other villages around, at a distance of from 1 to 3 miles, road over a level country but more bushy passing 1 village, on the right at 3 miles and the ruins of old Oodauna with some kutch wells and 2 or 3 large villages on left at 7 miles. Supplies plentiful at Kunda.
	Burshoorce	9	. 2	Two walled villages, with considerable cultivation around on the edge of the Runn desert, water from small kucha wells, road good all the way, and for the first 24 miles through cultivation, then a desert plain until within 14 miles of Burshooree. Forage abundant, but few sup- plies.
Khan of Kelat.	Rojan	26		Two walled villages, on the Eastern side of the Runn or desert, with little cultivation and one good pucka well. The road over the Runn i very good, parties with laden cattle should march just so late in th evening, as to arrive across it by day light. Forage abundant, few sup plies.
llector of Sukkur. K	Janedera	11	2	A large square fort and a village. The village at present in ruins, havin been destroyed some time ago by a plundering band of Beloocheer there is considerable cultivation around and some of the population scattered in huts in the tields, there are four good pucka wells, one of which is inside the fort. Khangurh a large and populous place, is a bout 4 miles to the northward, at present an outpost from Shikarpoor road good except at the 9th mile, where it is deep in sand. Forag plentiful and some supplies.
Collector	Jagun	11	4]	A fort and village, with some lofty square fortified outside buldings, con siderable cultivation and some good pucka wells. The road is over level but more woody country, passing 2 or 3 villages on the righ and left. Jagun has a small but good Bazar, with considerable supplies an forage plentiful.
	Shikarpoor	13	4	A large town or city, the capital of Upper Scinde, with extensive Ba zars and abundant supplies. A large fort on the east side of the town the buildings are in-general lofty, the country around an extensiv level bushy plain, with much cultivation, water plentiful from well road good, over a level but very bushy or jungly country.
	Kahee	14	1	A large village and also much cultivation, the road winds a good de over a level but very bushy or jungly country, with many fine clump of trees and several villages at a distance from the road.
	Sukkur	12	6	To the bank of the Indus river. The road from Kahee is in general good but crosses about 10 water courses or nullas all at present dry; pa Thoomanee at 14 miles on right, Rubail on left at 24, Durraha at and Soomar at 64 both on right, Jaffrabad at 74 on right, Nusseraba at 73 on left, Abad at 94, all small villages with many trees and cons derable cultivation about them.
	Total	130	6	NEIL CAMPBELI., Major, Quarter Master General of the Army.

#### ( 121 )

#### ROUTE FROM SHIKARPOOR TO LARKHANA. Quarter Master General's Office, Camp Sukkur, 15th January 1840.

Measured with Perambulator. Distances. Civil district & Poll. Authority. Farlongs. STAGES. REMARKS. Miles. ٤, SHIKARPOOR. Samun Kote.... 4 21 A small village, about 10 houses and 2 shops, water from 2 wells. Nowser.................. 8 21 Do. 30 houses and 6 shops, supplies limited, water from two kutcha wells. **Collector of Sukkur.** 5 This village contains about 20 houses, 1 shop, water in wells. Kumboowa..... L 61 This is a good village of about 50 houses, 7 shops, water from wells in the Khair.... . . . village. Gahay-ja..... 4 31 A village of about 100 houses, 12 shops, water from wells. 2 Bungool Dehra..... 61 Do. do. 40 houses, 7 shops and 1 well. Bambut Poora..... 3 Do. do. 40 do... 3 do ..... do. 6 Rahooja..... 1 11 A deserted village. Nowadehra.... 2 7 A village of about 100 houses, 10 or 12 shops, forage for camels and kirby for horses abundant. 12 Larkhana..... 3 Total..... 40 1 NEIL CAMPBELL, Lieut. Col. Qr. Mr. Genl.

ROUTE FROM DEESA TO SUKKUR, VIA VEERAWOW AND OMERKOTE, of the 6th Regiment Native Infantry.

Commenced on the 28th August 1840, being principally abstracted from Captain Del Hoste's Journal. Measured with Perambulator.

STAGES.	Dates.	Miles. Furlongs.		Bearings	REMARKS.			
Dresa.				)				
ampoora,*	28th Augt.	9	3		60 Houses, 2 shops, 1 pucka well 90 feet deep, country low jungle, road heavy in sand.			
ackole		6	3	•••••	A more respectable village, has 2 shops, the well 120 feet deep; when large parties are marching through these villages, it is necessary to send on the day before and have the troughs filled, which prevents much delay and waste of water, road better, thick jungle the whole way.			
auknee		10	••••		60 Houses, 4 shops, 2 wells, but the water bad and the wells 140 feet deep, road as above, more cultivation.			
hurraud	1st Sept. 1840.	14	8		A fine large town, 300 houses, 90 or 100 shops, 2 good and 3 bad wells, there is a large tank now almost dry (as no rain had as yet fallen,) road over a succession of low sand hills covered with jungle.			
Sokney		13	4		A small village with a tank of good water. This march was made instead of to Bhurrole and Bhatkee, the next two stages towards the head of the Runn, on account of the reported scarcity of water there, as well as the fact of the Runn being dry having been ascertained; passed the			
a. .e	DEESA. ampoora	DEESA. ampoora	DEESA.         Impoora	DEESA.         ampoora	DBESA.         ampoora			

			1	( 1	122 )	
Poil. A utnority.	Stages, &c.	Dates.	Miles.	Furlongs.	Bearings.	· REMARK 6.
2	Brought over		53	5		
	5	4th Sept. 1840.		••••		Some brackish wells; crossed the Runn in one ho and 48 minutes; a violent storm having occurr during this march, the force had to return
	Nurra Bate to Burkooah Tank		15			Sooegaum.
	Burrauna		1	43		Nuggur Parker is 15 miles from Burraus Kasba the outpost, is 64 miles south Nuggur, and 12 from Burrauna.
	Ramsir Tank near Choreenda		12	ł		Nuggur, and 12 from Burrauna.
{	Veerawow		6	81		
	Total		103	51		The Route to Veerawow from Deesa, round the head of the Runn is 113 miles, 6 furlongs measured by Major Hollands Route of 1831.
	* Soeegaum to Naysra	9th Sept.	9	2		No supplies, and indebted to the fall of rain water, road good, country covered with jungl
	Golgaum		11			Small village, 2 shops, road good over an op plain.
ί	Joorialla		16	6		A poor hamlet, road through dense jungle to country appears poor, but the cattle super
4	NOTE.—The "Nyear" or "Nueyur" is the tract affected by the inundation of the Loonee river.		, ·		-	during the inundation the country between t and Kijreeara is under water, it was yet dry (1) September,) these floods do not occur every year, heavy rain about the upper country is cause.
	Kijreeara on low ground between two branches of the Lonee river.	, ,	12	3		Small village of 30 huts, water tolerably good ne the surface, the country passed over muddy a low; crossed the Loonee river five times, a any of these had they been full of water wo have stopped us. Boyotra is the only village pa ed, it is on a rising ground; the Nyear beca impassable on the 15th and the camels fr Deesa could not cross; the whole distance tween Joorialla and Kijreeara is included in t tract called the Nyear.
-	Tareesra		12	2		A few huts, crossed a branch of the Loon river, and skirted the edge of the Runn, the crossed a few sand hills and encamped at so pools of water in a fine open valley 2 miles E. of the village, this is the first stage in Thull or country of sand hills.
	Guddra, (to the tank)		18	1		50 Houses, 30 shops.
	Veerawow		11,	2		Encamped in a beautiful plain S.E. of the toy road good the whole way; Veerawow is miles north of Nuggur Parkur.
	Total from Sooegaum.	•••••	91	. 0		
	Total to Veerawow as above	• • • • • • • • • •	103			
	From Veerawow to Panalia	21st Sept.	5	2	· · · · · · · · · · · · · · · · · · ·	No village, one well 108 feet deep, and 80 feet of ter, of the worst kind, the country is a cu tinuation of sand hills covered with low bru wood, road heavy but quite practicable for hig guns though a mere footpath, which it would impossible to follow without a guide.
	Goriar	• • • • • • • • • • • •	6	6	·····	A few huts and one well 168 feet deep, about feet water, rather better than that at Panalia mud trough holds sufficient water for one cor country as above.
	Tariano		8	1		There is but one well here, water is better and me plentiful than at the last stage. From the dermining of the milions of rats the footing these hills is very unsound.
			Ĺ		,	
1	Carried over	••••	123	61		to Soocegaum in September 1840, its route

• Norz.—The 6th Regiment having had to return from Nurrah Bate to Sooeegaum in September 1840, its route from thence to Veerawow is inserted as shewing the state of the route around the head of the Runn and passage of the "Nyear" at that season,

			Dist	ances.		
	STAGES.	Dates.	Miles.	Furlongs.	Bearings.	REMARKS.
Ī	Brought over	• • • • • • • • • • •	123	6}		
	Rajoora		9	7		A dozen or two wretched huts, one well 242 fee deep, a small pond of rain water was found, the road heavy and narrow on account of bushes and rotten ground, the country much the same as be fore, jungle and grass more abundant, the rain having fallen here; the people speak already o leaving the village, the forage having become scarce near it, so that no dependance can be pluced on the existence of a village. The great depth of wells whose construction renders them liable to accident, is the principal thing to be guarded against by troops traversing this coun- try, the most certain intelligence should be ob tained previous to moving on, and bullocks, coss, ropes, a wheel &c. and a carpenter to pu it up should accompany the force.
	Cheyha	25th Sept.	13	1		10 Huts and no well, water from a small tank which will last 15 or 20 days, when this is dry the people, who are from Omerkote come to fee their cattle, will go to Koodie, 9 coss easterly; th road very heavy in sand, and one or two sam hills were crossed, the people state that th vulages passed units usy are none of them per manent, and that it will depend on circumstance whether they are found inhabited at a futur period, this renders caution requisite, and ever information should be obtained on the subject before a force enters the Thurr.
	Chachra	26th Sept. 1840.	7	3	• • • • • • • • • • • •	This is the best village, come to in the Thurr, 15 houses and 50 Banian houses of mud and sticks, large tank which will contain water for another mouth or so for the same number of people w have with us; the shops here would afford Ghe- and Bajeree; there are 9 wells near the tank each of them containing now 7 feet of water, but th people say they become salt during the ho months, only 2 remaining fresh which will affor 20 gallons a day. The country was independen of Scinde, 50 years ago, when the present Patell of Chachra's father was master of Omerkote an the Thurr was under his authority. The Patel also mentioned that our best and nearest Rout was via, Islamkote, by which the sand hills woul have been avoided, as he says that 140 will hav to be crossed before reaching Omerkote by thi Route.
	Banda Tullao	29th Sept. 1840.	13	4	•••••	No village here, road heavy but not impassabl for guns, or so bad as was expected; passed six of the sand hills, abundance of grass and jungle rain has fallen abundantly; passed Nowapoora a 7 miles, a good looking place and several Waund seen at a distance among the hills.
	Mundora		10	1		No village, merely a tank of rain water, road ver heavy up and down sand hills of no great heigh but a fatiguing march was experienced; passe Mittree and Katia, both much better village than those South of Chachra, crossed 17 san hills, it would be with very great difficulty the guns could be brought over such a road.
	Niniar Tank		1 1	5		No village, merely a tank of rain water, it will las one month longer, the road worse to day tha that of yesterday, crossed 14 sand hills they ar high and the sand deeper than those hithert crossed.
	- `	•			,	
	Carried over		183	3]		

ct &			Dist	ances	-	
Civil district & Poll. Authority.	NAMES OF VILLAGES.	Dates.	Miles.	Furlongs.	Bearings.	REMARKS
	Brought over		183	3		
	Omerkote	lst Oct.	12	6		A fort and town, and a tank containing al of water for at least 3 months, the road heavy and several sand hills are crossed 4 miles the soil changes to a kind of the ridges less abrupt. "Omerkote is th " and most populous town in the Th " inhabitants chiefly Rajpoots, are abo souls, and trade is actively carried on parts of India, Scinde &c. vide Maje Le Messurier's d escription in 1839.
ament.	Goolam Nubbee	5th Oct.	19	5		This village is an Enam to a Syud name teeza Ali Khan, supplies are procu- water abundant from wells in the be Narra river, and a dund; passed a few he road called Sahib-he-tur, at the Narra 13½ miles, with some wells in the bed of the road level and covered with jungle the Thur, the sand hills of which are the way about 1½ mile on right, from tur the road is level, soil sandy and jungle.
under British Government.	Ditear	- <del>Pile Oth</del>				Dilear was reported to have been deserted out water, but the Regiment halted 22 and found good water the whole road we jungle, in some places most dense; pass Bit a small village.
	Керга	7th Oct.	24		N. 30 W.	No mention whether Kepra is a village place only, but encamped in the bed of river, water good and plentiful, the country as in last march.
rutory, n	Surnawarrie	• • • • • • • • • • •	. 12	2	N. 48 W.	The place belongs to a Syud who was supplies in moderation, water from well a tolerable footpath.
u eer Soddar's lei	Syud Bakari NorrThe main road goes off to the left from this via Metrao 8 coss, Su- mabie 3 coss, Juckow 4, Ibbo 4 and Keywarrie 5 coss, but unfavorable re- ports as to water was received it is believed they were deceived.		. 12	7	N. 28 W.	Small village, no supplies, water plentiful in the bed of Narra river, road good, ex place at Meetee-Khan-ka-dehrah, wi is a small nulla, no difficulty was expe- the grass cutter in finding grass, and procurable in the villages.
Formerly Meer Sobdar's Territory, now	Ubrow Dund		7	-		The dund water is not fresh, but good wa by digging a few inches near the ed dund, the first part of the road was through dense jungle, latterly the road and the sand hills so numerous that not well be brought this route; the inl these wilds are few and scattered over t at a distance from each other in mos huts.
	Duddera Dund-i-Kalifa	12th Oct	. 10		<b>.N. 40 W</b>	A fine piece of water on the left bank of the Narrah river, with plenty of nearit, the guide lost the path and led villages, in which the jungle was so den hardly be got through, and over steep which seemed to have no termination hour the path was found and follow entrance of the valley where the camp ed; here one camel man hired at Om serted with 50 camels, had we been furn accredited agents from Meer Sobdar or much of the annoyance and anxiety r been avoided, a Belooche village was coss off called Togacha of about 20 hut an officer of Meer Ali Morad's named A resided, who was induced to accompany ment to Roree for 4 Rupees a day a himself and followers.

( 125 )

<ul> <li>Brought forward</li></ul>	rity.			Dista	nces.		
Phoogan Garra Koond	Poll. Authority.	NAMES OF VILLAGES.	Dates.	Miles.	Furlongs.	Bearings.	REMARKS.
Keywarrie.       10       2       N. 12       W. Merely a pool of water in the bed of the Narra, passed several data of the Narra, starting, its bed 1 miles to the several data of the severa data several data of the severy several data of		Brought forward		281	71		
Marija Dund		Phoogan Garra Koond		13	.3	N. 36 W.	river, a Dund being a lake filled from the river; the road rather better than before, but still desert jungle with high sand hills; a Hindoo, 8 days fro Roree was also engaged here, he came by the opposite road. I find the high road by Metra Sumatrie, Juckow and Koomb is on the opposite side of the river; during this day's march passed several dunds. One produces an earth (Fuller earth it is supposed) which is sold at 2 Rupe
Kator-ka Koond.       14       N.       A pool of fresh water in the bed of the ribe name this been made this day or the next.         Kator-ka Koond.       14       N.       A pool of fresh water in the bed of the ribe name this been made this day or the next.         Choonka 12       N.       A pool of fresh water in the bed of the ribe name this been made this day or the next.         Phariara N. 4 ,, 7       16       7       In Houses and 20 shops, deep pools of water the bed of the river, it came from the Indus July last, it is fresh; passed two pucka villag Sora and Choonka, the last 4 miles very hes sand, extensive jungle nearly the whole way.         Right bank of the Narra river.       14       N.       A few huts, plenty of water, road through a derigningle, the path scarcely visible, but the shard.         Tremou.       14       5       N. then W. Supplies and water abundant, road at first through a dense jungle then cross the low hills where no cores the low hills where no cores the low hills where no cores the low hills where no core a cultivated plain.		Keywarrie		10	2	N. 12 W.	village but one or two Banians have been attract ed with a small supply of grain; crossed the Narra at starting, its bed 1 mile broad, it we found the best road when there is water is 1 Metrao, the road to day was distinguishable as road, and not so bad, the rest heavy sand; Ke warrie affords abundant supplies of water as
Choonka 12       Narra, and a few huts half a Coss West, no siplies, the Banians have brought grain from a I loochee village, 3 Coss distant, road sandy a heavy, still a desert with jungle.         Phariara N. 4 ,, 7       16 7         Phariara N. 4 ,, 7       16 7         If Tremou       16 7         Right bank of the Narra river       14         N.       A few huts, plenty of water, road through a der jungle, the path scarcely visible, but the shard.         Tremou       14 5         N. then W. Supplies and water abundant, road at first throw then N.         a dense jungle then cross the low hills wh run south from Roree, from thence to the village over a cultivated plain.		Marija Dund		18	2	N.	A few huts, the road very heavy, passed several d branches of the Narra, a long march must ha been made this day or the next.
Right bank of the Narra river.       14       N.       A few huts, plenty of water, road through a der jungle, the path scarcely visible, but the shard.         Tremou		•		14	••••	<b>N.</b>	A pool of fresh water in the bed of the riv Narra, and a few huts half a Coss West, no su plies, the Banians have brought grain from a B loochee village, 3 Coss distant, road sandy a heavy, still a desert with jungle.
Tremou		Phariara N. 4 ,, 7	• • • • • • • • • • • •	16	7		10 Houses and 20 shops, deep pools of water the bed of the river, it came from the Indus July last, it is fresh; passed two pucka villag Sora and Choonka, the last 4 miles very hea sand, extensive jungle nearly the whole way.
Roree		Right bank of the Narra river	••••	14	••••	N.	A few huts, plenty of water, road through a den jungle, the path scarcely visible, but the s hard.
Total miles		•	• • • • • • • • • • • •		5	then N.	a dense jungle then cross the low hills whi run south from Roree, from thence to the villa
		Total miles		396	2}		

Qr. Mr. General's Office, Poona, 6th September 1843.

•

True extract. (Signed) J. HOLLAND, Acting Quarter Master General of the Army.

#### (126)

#### ROUTE FROM DEESA TO VEERAWOW IN PARKUR, ROUND THE HEAD OF THE RUNN.

In the month of November 1832, as surveyed by Lieutenant Holland, Deputy Assistant Quarter Master General, Parkur Field Force.

GENERAL DIRECTION WEST BY NORTH.

			GE	NERAL DIRECTION	WEST DI	IORI	н.	
÷	L	(				Dista	inces.	
rision of Ter tory.	Nearest Civil Authority.	NAMES OF Places,	Road & Soil.	Water.	Supplies.	Miles.	Furlongs:	RRMARKS.
io_	4		[			N	<u>F4</u>	
Deesawul district in Guzerat. Division of Terri tory.	alhanpoor.	CAMP NEAR DEESA TO Jackole	Good cart road, some parts heavy from sand, and the whole march confined by jungle.	and trough; water	Scanty 3 shops.	13		At 7m. cross the Bunass river 2 fur- longs wide, one foot water. At 6m.6¼f. leave Daumah, 40 houses, on left. At 10m. 6¼f. do. Wurnora, 20 houses, Pass Jackole, 60 houses on right, & encamp beyond it near the well.
Deesawi	at P	Lauknee	Do do	Dodo. water sweet, and 80 feet from surface.	None	10	••••	At 6m. 1f. Agtulla, 20 huts, 1 well on left encamp near the well at Lauknee, a wretched village of 15 or 20 huts, in an undulating sandy country overgrown with jungle.
Thurraudree do. do.	<b>Political Superintendent</b>	Thurraud	As before,	A bundant from 3 large wells with cis- terns &c. all brack- ish save one inside the town to the south.	Abundant	13	6 <u>1</u>	At 4m. 31f. Jeentra, 40 houses on left ,, 7m. 31f. Korda, 40 do. do. ,, 12m 3f. Mulloopoor, 50 do. do. encamp south east of Thurraud near a large well, the town con- tains 600 or 700 houses, it was deserted during the famine of 1813 and is in a ruinous state, but gradually recovering.
Thur	er.	Bhurrole	Through level coun- try partially cul- tivated, remainder open jungle; a good cart road, some part rather beavy.	of the village, but all of them slightly	8 or 9 shops	n	41	At 11m.enter south gate of Thurraud ,, 51m. leave north do. do. ,, 221mChoormeer,50 houses on left ,, 531m. Bachur, 60 do do. ,, 661m. Edata 75 do do. Encamp north east of Bhurrole *near the wells.
Sachore district in Marwar.	Geueral's Agent at Ajmeer.	Bhatkee	Good hard cart road in a level and open country; the first half of the road is rather jungly.	and pits in a tank.	None	14	••••	At 6m. 23f.Sumval 60 houses on left ,, 9m. 7f. Dhyup 20 do. on right. ,, 10m. 5f.Dhyup 20 do. on right. ,, 14m. Bhatkee 30 do. the boun- dary between the Joodpoor, and British possession lies between Dhyup and Bhatkee. The Nueyur or country occasionally inundated by the Loonee, a five grassy plain, commences about the same place.
	Governor	K ijreeara	Excellent cart road over a hard plain in the dry weather, but difficult in the monsoon.	from pits close to village and a large		9	61	<ul> <li>At 3m. 4f. Dingpoora, 20 houses on right.</li> <li>,, 4m. 4ff. Cross Loonee river 20 yards wide, low sandy bank and bed and no water.</li> <li>At 4m. 6ff. Boyatra 150 houses.</li> <li>, 8m. 3f. Cross another small branch of the Loonee 20 yards wide, sandy bed, low banks, water in pools and quite salt.</li> <li>At 9jm. cross a third branch of the Loonee 50 yards wide, bed and banks as before, and salt water in pools only.</li> <li>At 9m. 6ff. Kijreeara 40 houses. In the monsoon troops should encamp 3 or 4 miles west of the village, as the ground near it is marshy at that time.</li> </ul>
Dìspụted.		Wumlee	A hard level plain gradually approach- ing the Runn, which latterly intersects part of the road; in the monsoon this would be marshy but not impassable.	ment of Infantry, from several pits and to be found by digging a few feet.		19 		At 7 furlongs cross a narrow branch of the Loonee with little water and sandy bed. The sand hills of the desert continue along the right, and the head of the Runn along the left hand; Wum- lee is one of several places in this neighbourhood where water is found near the surface, and where during the the monsoon only, a few cultivators reside.

( 127 ))

		-				-		
Division or descrip- tion of Territory.	Nearest Civil Au- thority.	NAMES OF PLACES.	Road & Soil.	Water.	Supplies.	Miles.	Furlongs.	REMARKS
dcinde.	Cutch.	Guddra	Dodo. the last 4 or 5 miles over a sandy & undulating plain.	Good but not abun- dant from 2 tanks	Broughtøver None		0]	Shortly after leaving Wumlee the direct road leads for 44 miles across the Runn, which early in November is quite dry, by mak- ing a detour to the right, it may nearly all be avoided; at 6m. 5f. Dingasir, 40 houses on right; at 9m. 6f. Guddra, on right 50
Parkur district in Scinde.	nt in	Veerawow	Good cart road, the first half intersect- ed by inlets of Runn the remainder hard and stony soil.	from 4 tanks and 2	Moderate	11	6	<ul> <li>bit. Of. Gradina, on fight 50 houses; encamp S. S. W. from 2 to 7 furlongs.</li> <li>The Runn on this road generally dries early, and can in most places be avoided by detours to the right hand. Veerawow is the principal place in Parkur, in a swampy plain close under the sand hills of the desert. Nuggur and Kalinjur hills, are about 10 miles to the south.</li> </ul>
	<b>I</b>		ļ <b>ļ</b>	ļ	Total	113	61	

From Veerawow to Girammoo in the Thure (the first Stage on the Route to Balliaree) is about 18 miles, thence to Balliaree by the survey of Lieutenant Jacob, of the Artillery is 61 more, or 79 miles in all. J. HOLLAND, Major, Deputy Quarter Master General of the Army.

•

ROUTE FROM NUGGUR PARKUR TO ROREE NEAR SUKKUR, VIA DEYPLA, WUNGA BAZAR AND ALIYARKA TANDA.

Surveyed by Lieutenant Jacob Artillery, between 24th October and 15th December 1840, Measured with Perambulator by the Guides of the Quarter Master General's Department.

	•	Ì	Distan	ces.		^
desci ry.				Sta	ages.	
Division or descrip- tion of Territory.	NAMES OF PLACES.		Furlongs.	Miles.	Furlongs.	HEMARKS.
	FROM NUGGUR (PARKUR) TO.					
Scinde.	Girammee or Giramnee	13		13	••••	Deserted, the wells nearly all fallen in, the rest contain a little good water, forage very scanty. There is a direct road from Soneeaut to Giramnee avoiding Juhangroo, distance about 16m 4f. started at 2 A.M. arrived at 8, lost the road and went 2 miles out of the way.
tent of	Juhangroo	10		<b></b> .	[ 	Deserted, several wells have fallen in, but sufficient remains for a troop of horse with followers, forage.
vernu	Soneeaut	8		18		2 or 3 huts, water from 2 wells sufficient for a troop of horse with followers, forage abundant, started at 2, arrived at 6 A. M.
British Government of	Mohumbah	12	2	12	2	One pucka stone well, affording an abundanf supply of good water, forage abundant and good, started at 2 arrived at 5, 30 A. M.
	Goralusha	4	4			A large village of herdsmen's huts, abundance of water from 18 wells, each sufficient for a buffaloe kos to draw abundance of excellent water from, some forage.
	Carried over			43	2	•

ઝ.			Distar	aces.		
ict 8 rity.			1	Sta	ges.	
Civil district & Poll. Authority.	NAMES OF VILLAGES,	Miles.	Furlongs.	Miles.	Furlongs.	REMARKS,
• 	Brought forward	1	<u> </u>	43	2	
	Wadun	7	2	11		A few huts, water from several wells, forage abundant and good supply of water sufficient for a troop of horse with follower Started at 2 A. M. arrived at 6 A. M.
	Mohora	3	••••			A few huts, abundance of brackish water from several well forage abundant and good.
	Chahoo	4	6			12 huts, much water from several wells, good and plentifu forage.
	Borelee	••••	6			Deserted, wells dried up and fallen in, excellent forage.
	Butw00	3	3			2 or 3 huts.
	Koral	• • • •	6	12	4	20 huts, much good water and forage, 2 wells close to village an 13m. 6f. to the north. Started at 4 A. M. arrived at 7 A. M.
	Vellar	9	4	9	4	A large village of huts, water plentiful and good from sever wells, forage abundant and excellent. Started at 4 arrived minutes 6. 30.
nde.	Deyplan	0	0	- 8	6	Large village, abundance of water from a deep tank and wel forage.
vernment of Scinde.	Soomree-ke-Kooee	16		16		No village, plenty of very brackish water in a marshy valley little sweet water in two pits, forage abundant.
nment	Mahomed Shah-ka-Gote	7	••••		[	A small village, water abundant, forage scarce, the sand hills e 1 mile after reaching Mahomed Shah-ka-Gote.
British Goyern	Wunga Bazar	4	••••	11		A large village, grain, rice, flour, ghee &c. procurable; a land branch of the Indus full of water, left by the overflow of the river, but quite stagnant, it is not fordable at Wunga Bar but is crossed by a ford five miles south of the village; from this place to Shah Alum-ka-Gote the direct road across river is only 10 miles, round by the bund it is 13m. 2f., road tersected by many difficult canals, hard and level.
	Shah Alum-ka-Gote	13	2	13	2	Water from dund and wells, a small village, grain and fors procurable, road intersected by canals.
	Uddooree,	10	4	10	4	15 Houses, good water from a large piece of marshy ground, so plies of flour, grain, ghee &c in small quantities, abunda forage.
	Nonnujoo Gote	1				5 Houses, water from canals and wells.
	Lussarunja Gote	1	2	• •		3 Ditto.
	Jumalunja Gote	2	2		ł	1 ditto, water from canals, wells.
	Mooreed Jamallee	1	6			10 ditto do do.
	Futtoodhunjo Goonja	1	6			7 Shops.
	Futtay Alli Jamalee	2	••••	10		20 Shops, supplies, water and forage abundant, water from piece of marshy ground to the north of the village; good le road cross several canals.
	Goolam Ali	12	••••	12	  •••• 	A large village on a branch of the Indus, supplies, forage a abundant.
	Lugarunja Gote	5	7		ļ	3 Shops, 2 kutcha wells, small village.
	Alikhan-ka-Tanda	3	••••			2 ditto, little water from wells.
	Manik Chund	••••	Ś		Į	1 ditto ditto do.
	Shadramee Gote	••••	5			2 ditto ditto do.
{	Goolabja Gote	••••	7			2 ditto ditto do.
1	Angoo Manoo		1	11	7	5 ditto 1 large pucka well with an abundant supply of wat

( 129 )

and .	,		Dista 		ages.	-
strict	NAMES OF PLACES.				{	REMARKS.
Civil district and Poll. Authority.	NAMES OF A LACES.	Miles.	Furlougs.	Miles.	Furlonga.	
<u> </u>	Brought over	į Į	1	170	1	
	Burra Khan	1	3			3 Shops, 2 wells.
	Nusseer Khan-ka-Gote	2				5 ditto 3 do.
	Syud-ka-Gaum	ŧ –	6			2 ditto 2 do.
	Syud-ka-Gaum	1	5			3 ditto 1 do.
	Bulla Challee Gote	1	2			8 ditto 3 do.
	Meer Khan	1	4			5 ditto 3 do.
	Goolam Hoossain	1		{		s ditto 2 do.
	Aliyarka Tanda	6	4	16		A large town, supplies, water and forage abundant.
	Theydah		2			3 Shops, 2 wells.
	Chadrah	2	1	ļ		2 ditto 1 do.
	Talpoorad	Ĩ	7			1 do.
	1 -	8	7	8	1	20 ditto 12 do. large village, supplies.
	Nusserpoor.	2	4			4 ditto 2 do.
	Syud Gaum	2		ſ		12 ditto 3 do.
	Pulley-ja-Ghote		2	{		1 ditto 4 do.
of Scinde.	Syud Gaum	4	6	Į		2 de.
f Sci	Belooch Poora	••••				2 ditto. 1 do.
Б,	Santajee Gote	ł	4	1.		15 ditto 1 do. Supplies and forage abundant, 200 houses.
Governme	Shahi Kaut	3	4	14	2	
love	Mhod	2	1			10 Shops, 3 wells, 300 houses.
eh G	Keybur		5		ł	30 ditto 3 do 400 do.
British (	Kundoo Gote	4	4			5 ditto wells and dund, 100 do.
	Sall.		4	1		20 ditto 2 do 300 do.
	Nowa Hala	4	5			50 ditto 6 do 500 do.
-	Poorana Hala	1	6	15	•••	20 ditto 2 do. and a dund, this place is out of the direct lin but the troops were moved there in consequence of the wate at Nowa Hala.
	Sundana Gote	2	3			1 Shop, water from a dund.
	Adwarunja Gote	1 1	3			1 ditto 1 kutcha well.
	Anjanajut	<b> </b>	5	[		2 ditto 1 do. do.
	Beelolee Peer-ka-Mookam,	1				1 Pucka do.
	Meerpoor	1	2			1 ditto 1 do. do.
	Luda-ka-Gote	2	4	1		2 ditto 1 Kutcha do.
	Syud Abad	2	1	11	2	15 ditto. I Pucka, large inlet from the Indus, forage abun dant and good, supplies procurable.
	Syud Gote	1	7			10 Shops 1 pucka well.
	Ababeyja Gote	2				1 ditto 3 kutcha wells,
	Manarunja Gote		5	1		3 ditto 3 do. do.
	Pingara	2	1			5 ditto 1 pucka and 2 kutcha wells.
•	Punjinora	1	2			3 ditto 2 do. do.
	Kucherry	3	••••	<u> </u>	l	1 do. do.
	Carried over	1		23	5, .	1

( 130 **)** 

and	1	1	Dist	ances		
			1	Su	iges.	
Civil district Poll. Authority	NAMES OF PLACES.	Miles.	Fourlongs.	Miles.	Furlongs.	REMARKS.
10-00-00	Brought over			235	0	
	Goolab Hoossin Gote	1	6			2 Shops, 2 kutcha wells.
	Sukkurrunda	5	5	18	2	15 ditto. 1 pucka and several kutcha wells, a large dund o water, supplies and forage abundant, road excellent over hard level country with thin jungle and cultivation.
	Jullarance Gote	1	4			10 Shops 2 wells.
ł	Dhawudda Gote	2	2			5 ditto 3 do.
	Rahooja Gote	3	2			2 ditto 2 do.
	Doodeyra	3	2			2 ditto. 2 pucka wells.
	Rahooj <b>a Gote</b>	2				3 ditto. 2 wells.
	Gungana Gote	1	4			1 ditto 1 do.
	Joonaja Gote		6			1 ditto 1 do.
	Futtypoor	2	5	•		1 ditto
	Looni, (name uncertain)	2	2	19	3	10 ditto. 4 pucka wells and a dund, forage abundant and goo and a few supplies, road through thin jungle.
	Boogarunja Gote	10	4	ĺ		1 kutchawell.
	Ghorum Rahooka Gote	2	4			3 Shops 3 do. do.
	Dowlutpoor	5	5	18	5	20 ditto. 2 pucka wells and a tank, supplies and forage abundan road rugged and intersected by canals, level country, the jungle.
	Shahpoor	4	6			8 Shops, 3 kutcha wells.
	Dall	5	2			1 do. do.
· 1	Morah	2		12	• • • •	60 ditto. 6 pucka wells, supplies and forage abundant, road ver good but crossed by several canals.
	Purwah	10	1			1 Shop 1 well.
	Kohur	2	<b> </b>			2 ditto 1- do.
	Kohur	1	3			e ditto 2 do.
	Nowsharra	4	1	17	•	50 ditto 6 pucka wells, large town, forage and supplies abundant.
1	Kahee	2	1			30 Shops, 4 pucka wells and tank.
- 1	Boodee	1				ditto I kutcha do.
	Bahadoor-ka-Kote	1	4			6 ditto 2 pucka do.
1	Beyreea	1	6		ł	30 ditto 2 do. do. and canal.
	Dookurra	1	4			Ditto 1 kutcha.
	Boorda	2	6	.	1	4 Shops, 2 pucka wells and tank.
1	Boopa	1	4			4 ditto. 2 kutcha do.
	Kundeara	4	2	16	4	100 ditto. 20 pucka wells, large town, dund or lake, supplie forage &c. abundant, good Bazaar.
	Beloochpoor	1	2		[	1 pucka well.
1	Wasna	1	2			1 Shop 1 do. do.
	Young Gote	• • • •	. 7			3 ditto 4 do. do.
	Syud Gaum	'4	4			6 ditto 5 do. do.
	Carried over	• • • •		837	3	

( 131 )

it &			Dista	nces.	、	
atric			[	Sta	ges.	
Civil district 8 Poll. Authority.	NAMES OF VILLAGES.	Miles.	Furlongs.	Miles.	Furlongs	REMARKS.
	Brought forward			337	3	
	Kalora	2	1			2 Shops 3 pucka wells.
	Khan-ka-Baun		7	10	7	20 ditto 20 do. do. Supplies, water and forage abundant.
	Deynut	ľ	4			4 ditto 2 5 pucka wells.
	Daghut	ı	2			4 ditto 8 do. do.
	Sunnoree	2	. 6			10 ditto 3 do. do.
	Meeruk	1	1			4 ditto 5 do. do.
	Keeah Goolshanee	1	2			3 ditto 2 do. do.
	Soobey-ka-Deyrah	4	3	12	2	20 ditto 15 do. do. 300 honses, supplies, water and forage abundant.
	Satee	4	4			2 Shops 2 2 pucka wells.
đe.	Gumbut	3	7			40 ditto 8 dv. do.
Scine	Koreh	1	5	10		20 ditto 20 do. do. Supplies, water and forage abundant.
t of	Shahi Jarra	5	4			1 ditto 1 do. do. pucka well.
men	Shaik Mahee	3	4			2 ditta 2 do. do.
British Government of Scinde.	Dingaree-ke-Murree	-	••••			10 ditto 2 Kutcha wells, village one mile to right of road.
ish G	Gagree	3	3	13	3	5 Shops 6 pucka wells, water and forage abundant limited.
Briti	Ahmedpoor	2	2			2 Shops 2 pucka wells.
	Lookman-ka-Tanda	2	• • • • •			40 ditto 7 do. do.
	Yumbeer	2	2			3 ditto 2 do. do.
	Bairah	2				3 ditto 2 do. do.
	Peeroo Mhya	1	4			5 ditto 3 do. do.
	Gharee Moree	2	••••	12	•••	1 ditto 6 do. de. Two large villages close together on a canal, forage and water abundant, supplies limited.
	Mahomed Shah	1	4			2 Shops 2 pucka wells.
	Nanteh	1	2			3 ditto 3 do. do.
	Syud Gaum	1	4			2 ditto 3 do. do.
	Shamtee	1	4			2 ditto 2 do. do.
	Roree on the Indas	2	2	8		Large town opposite, to Sukkur.
	Total miles			403	7	

#### GENERAL REMARKS.

From Roree to Wunga Bazar 291 miles, the country is perfectly level, soil fertile and richly cultivated, Jowaree being the most common grain, wheat, barley, rice, bajree, carrots &c. are procurable in abundance at every large village, the road is much intersected by canals of all sizes, so that pioneers are essentially necessary for Artillery, many of the large canals have been bridged but the bridges are now dilapidated and decayed. The tank at Deyplah is supplied by springs and never fails; the march from Soomree-ke-Kooee is by far the worst from Wunga, Bazar to Parkur, between which places the sandy desert extends, the sand hills being very steep and the sand loose, it was however performed by Lieutenant Jacob's 3 carts, with 2 bullocks each, and with the usual loads; from Wunga Bazar to Soneaut 82 miles, excellent grass and water in abundance were found. This Bouto was traversed by the 4th Troce of Horn Artillery. Wing lat Baziment Liebt Coreley, and and Pariment

This Route was traversed by the 4th Troop of Horse Artillery, Wing 1st Regiment Light Cavalry, and 3rd Regiment Light Cavalry.

1

. •

(Signed) GEORGE BOYD, Captain Acting Assistant Quarter Master General Scinde Force.

#### (132)

## ROÙTE FROM AHMEDABAD TO Kaspa, General Direction N. W.

.

		-							CIE.		ection N. W.
escrip-	livil ty.	-	Distr	ance.		To Dista		Destand	Water.	6	ERMABES.
Division of L tion of Terr	N carest Civil Authority.	NAMES OF PLACES.	Miles.	Furlongs.	Stages.	Miles.	Furlongs.	Road and Soil.	•	Supplies.	* * * * * * * * * * * *
	de la	FROM AHMEDABAD TO. Adaulij	9	5	1	9	5	cultivated,	Abundant & good, from a large Bou- ree and tanks	or 6 shops & 10 carts.	<ul> <li>300 Houses, encamping ground close to the ce- lebrated well, Troops encamped about 200 yards to the north of it; also to the east of the town.</li> <li>At 4m. 5f. pass Gamree, small village.</li> <li>, 7m. 1f. pass Toondul, small village.</li> </ul>
		Kullole	7	6	2	17	3	Do.do. partly enclosed, cultivated, road excel- lent.		Abundant.	A large village, encamp- ing ground N. E. The ground is confined, In this march pass two large villages Seertah & Sye.
	cowar.	Kurree	11	4	3	28	7	miles the soil much over grown with bushes, & the road straiten- ed by the hedges most	From tank and wells a- bundant, and from the lat- ter good, the tank partly dry.		A large fortified town, encamping ground S. extensive cultivation; In this march pass Chatroul, Andrah and Boodrur the first and last large villages,
-	of H. H. the Guicowar.	Rodottal	15	4	4	44	3	of the way. Soil hard, road good & open.	Tank dry, supply from wells limit- ed, but good		Encamping ground W. Is this march pass A noond- va Nugrassun Chabi- serah, Dundulpoor Dan- gahgaum, and Fullah- poor, villages.
Guzer	Resident at the Court of	Bycheerah	10	6	5	55	1	Do. do., .	Abundant from wells, but few of them good.		A fort with brick wall and towers, Encamping ground S., in the first 41 miles pass Rahhoor Kuttojee, Gondallah Arkoo and Burriapoor these are small villages, except the last one; a 6 miles pass Datree.
	Resi	Моолјроог	13	4	6	68 • i	5	Do. do	wells, but water indef- ferent, tank dry.		Large town, encamping E. of it near a dry tank at 2 miles pass. Pen- cherrea, at 6 mile cross Roopen river, with shallow pools in its bed At 8 miles pass Tohun village (large.)
		Summee	8	6	7	77	3	Do. do	A bundant but not good	Abundant.	A large fortified town. en- camping ground W., in this march pass Later & Khatee small villages
ي مريد سيستي ه		Radenpoor E. Gate	15	6	8	93	1	Do. do	Well and tank.	Do	Large town, Rajah of Radenpoor resides here. At 2m. 6f. cross nulla, shallow, " 4m. " pass Wurrrnna, small village. " 9m. 2f. cross Bunnass, river fordable, banks sloping. " 9m. 5f. pass Mussallee, small village. " 11m. 5f. pass the vil- lages of Katacoul and Humerpoor, right and left.

itories. Autho-		Dist	ances.		To Dista	tal inces.				
2	NAMES OF PLACES.	Miles.	Furlongs.	Stages.	Miles.	Furlongs.	Road and Soil.	Water.	Supplies	<b>R E M ▲ R K 8.</b>
N	Brought forward		Fu	Sta	<del>2</del>   394	1	<u> </u>			
	Dysir	9	4	9	102	5				At 6f. W. gate, Rad poor. ., 2m. 2f. pass Futtigu (runs.) ,, 5m. 1f. pass Beelot small village ,, 7m. 7f. Mamsira, tar
	Moorwarra	9.	3	10	112	••••				At 2m. 4f. cross nu shallow. ,, 3m. 3f. pass Loodu
	Sooeegaum	9	3	11	121	3			•••••	A town, encamping gro near the Runn. At 6m 5f. pass Limboor small village.
Political Agent in Cutch at Bhooj.		13	13	12	134	4}	good sandy road, then enter Runn, quite hard and dry, road on Nurrah Bate hard and good.	for a Regi- ment of In-	rage abun- dant.	At 6m. 4f. enter Runn , 10m. 1f. pass Rijr Bate, a small grass land. , 12m. 1f. enter Nur Bate, a large uninha ed Island, covered w grass and a few bust surface nearly leve , 12m. 5f. are a num of water pits, cal Dhora Veera the b on the "Bate," encar ing ground west them, and near so other pits called Ra Veera; as much dri ing water as possi should be carried fr Sooeegaum, and a pa should be sent o night to clear a draw some of the p great care should taken not to set the gro
	Ramsirra Tank near Burranna	17	63		152		Novr. 1832, the last three miles of Runn was muddy		from Bur- ranna a- bout 1 mile N. E.	Runn.
	Kusba 6‡ miles, south of Nug gurparkur which is 10 miles, from Burranna.	5	••.••	14.	169	~8	Hard and good.	Abundant and good.	Scanty	Burranna is 18 miles fr Veerawow distance co puted. Kusba is head quarters of Parkur out posts.


х,

Compiled in the Qr. Mr. General's Office, Bombay, in 1839. From Major Holland and Capt. DelHoste's Routes.

### · ( 134 ) REMARKS ON THE ROUTE FROM ROREE TO JEYSULMEER, VIA KHYERPOOR.

Distances estimated.

	•	Dista	nces.	
Civil district & Poll. Authority.	NAMES OF VILLAGES.	Miles.	Furlongs.	REMA'R K 5.
	Roree			Roree is built on the eastern bank of the Indus, it is a good sized place; the houses are built in the same manner as those of Hydrabad, being a frame work of wood with mud plaster, the bazars are good; out- side the town there are the ruins of several large mosques and tombs, which shew that it must have been a place of considerable importance. The banks of the Indus about Roree are thickly lined with date trees, there are also many persian wheels used to water sugarcane and wheat fields.
	Khyerpoor	16	6 、	A good road with many villages and cultivation, water is to be procur- ed from wells at every place. Khyerpoor is a large town, the capital of Meer Rustoom Khan, supplies of all kinds plentiful.
	Tremow	8	5	Road over a level country with low jungle, there is a good deal of cultivation round the villages, which are numerous, supplies abun- dant, cross a small canal which during the inundation brings water from the Indus, there is a narrow stone bridge of three arches over it, the village contains 25 shops.
Territory Political Agent at Sukkur	Gurree	. 15	81	Two miles from last ground, pass some rather handsome tombs, two miles further, cross a low range of stony hills, which extends from Roree to the south 80 miles. The country after this is level, with jungle and small hamlets till you come to the banks of a branch o the Indus, called the Nara, which is filled during the inuudation it is about 50 yards broad and 20 feet deep, there was a little wate in it flowing to the south; this branch is supplied by three feeder from the river, and passes near Omerkote and Luckput Bunder Gurree is a pretty good village with ten shops, supplies moderate there are two more villages within a few miles, a shorter road from Tremow passes by Salika Budra, but the Nara is difficult to cross on account of the mud.
Khyerpoor Territory Po	Rajaree	. 16	5	N. B.—The direct road from Roree joins in here, it passes by Sungra a large village, distance 20 or 24 miles, road through dense jungl of tamarisk with low sand hills; at 3 miles pass a large sheet of goo water, which remains throughout the year from the inundation there are some wheat fields along the road and occasionally a fer miserable huts. Rajaree is inhabited by goat herds. There is on good well and three small ones, but water can always be obtained a a few feet below the surface; coarse grass abundant, but no sup plues.
KI	Oodur	. 16	3 8	Road through low jungle with sand hills on each side, pass two sma hamlets of goat herds, the first Muttee 10 miles, 5 huts and one goo well, water 3 feet deep; the second Banahon 21 miles further, he one good well 2 furlongs off the road.
				There are two good wells at Oodur and one filled up, also a litt coarse grass, but no inhabitants. The Fort was destroyed by a floo nine years ago, a small mound with trees is all that remains of it.
	Metrao	- 1	5 6	Sandy road with low jungle, about half way pass the hamlet of Koror where there are 3 good wells, Metrao is a small mud fort, with party of 5 or 6 matchlock men to prevent robheries, there are good wells and one shop, but scarcely any supplies.
	After the Rains,-Soobara	i	8	B Road very heavy over sand hills, covered with low brushwood an tufts of grass.
	Surdar Ghur, or Gottarao	8	7	There are three small ponds of rain water along the road, one a 5m. 6f., the second called Buneah Wallee, at 8m. 6f., and the this half way to Surdar Ghur, called Sobarah 18m. 3f, they are sufficient for small parties not exceeding a wing of a Regiment of In fantry, but could be easily deepened; the water does not remain during the hot season, coarse grass very abundant.
. <del></del>				Surdar Ghur is a brick fort with round Bastions about 200 yard square, the gate is on the south face, the outer wall may be 10 fer without the parapet, the inner one 20 or 25 feet, and the keep abou 10 more, it appears in good order and mounts two guns; the Amer of Khyerpoor maintains 100 matchlock men in it; there are 5 wel 150 feet deep, 2 within the fort and 3 outside close to the walls; the village there are two shops, but supplies are very scarce.
		-		
•	Carried over		6	



I was informed that between four and five hundred camel loads of merchandize, pass between Khyerpoor and Jeysulmeer every year. I traversed this road soon after a heavy fall of rain, and found water sufficient for my small detachment at convenient distances, but it is almost impassable for Artillery, on account of the sand hills over which the road runs, they vary from 10 to 30 feet in height, and are extremely heavy.

Detachments might proceed by this Route (after the rains,) but during the hot season, the marches would be too long, Infantry not exceeding a wing of a regiment, and cavalry not exceeding a squadron, or inconvenience will be found in watering the horses and cattle; if necessary, double that number might go, but considerable delay will be expe-rienced in drawing the wells.

The revenue of the small state of Jeysulmeer, is, I was told, only 1 Lack and 60,000 Rupees a year, derived principally from transit duties, the army consists of 4000 men, 200 cavalry and 1,500 matchlock men, mounted on camels, and 2300 infantry, the city contains 8000 houses, 4000 in the upper fort, and the rest below, the buildings are of sand-stone, most of them elaborately carved, the windows in particular are extremely curious. The palace of the late vizier is a princely edifice, but like all Hindoo towns, there is a great/mixture of meanness and lavish expenditure, in the same building and within a few feet of some beautiful balcony, you see a miserable wall of uncut stone, the houses are also most of them too small, and the great scarcity of wood is a serious inconveinence. The lower city was formerly surrounded by a wall and bastions, but this has fallen to ruin, and the sand has drifted against it, so as to form an easy ascent; I visited the upper fort which is built on a detached hill, the base of which has been scarped for about 12 feet, there is only one entrance winding up the hill, between lofty stone walls, it has two gates and an outwork with a third, one on the works, two of them are of large caliber, they as well as the carriages are next thing to useless. The de-fences of the fort consist of two tiers of round towers, with short curtains, the loop holes are not numerous, a quantity of stone shot are piled on the top of the parapets, ready to be hurled down on the besigers, the buildings above are very close; they have five wells in the upper fort, but all but one are brackish, this one they say, would be sufficient for the inhabitants, at present they bring the water from two large tanks, which are outside the city, in them are some beautiful Hindoo temples. The palaces of the Rajah are close to the gateway, I was only shewn the interior of one, if it be a fair specimen of the rest H. H. is not very splendidly lodged, all the ornaments appear to have beeen expended on the exterior, the insid

Jeysulmeer, 16th February 1840.

HENRY CREED, Lieut. Arty. Attached to Qr. Mr. Genl's. Department.

#### (136)

#### ROUTE FROM JEYSULMEER TO ROREE OPPOSITE SUKKUR ON . THE RIVER INDUS.

Surveyed by Lieutenant Henry Creed, Bombay Artillery. in February 1840, Distances estimated.

Qr. Mr. General's Office, Poona, 25th September 1840.

0 u	Au-			Dist	ances					•	
visio	1		•		Sta	iges.			-		
District or Division of Territory.	Nearest Civil thority.	NAMES OF PLACES.	Miles.	Furlongs.	Miles.	Furlongs.	Road & Soil.	Water.	Supplies.	REMARKS.	
		Jeysulmeer		••••	••••	• • • •	Cart road.	Two large tanks and 5 wells in the fort.	every kind.	The capital of the Jeys meer state, a walled to of about 10,000 hous long cloth and coarse bl kets are made here.	
		Oumer Tagur	2				Road stony.	Tanks and nulla.	20 Shops.		
		Soudra, 3miles off the road	8	7				Wells.	3 ditto.		
		Chutrail	4		14	7		5 good wells	Coarse grass.	No village.	
		Tank of rain water	3	6							
ry.	ulance.	Kuchree	12	••••	15	6	Good road	13 Stone wells and a pond.	dodo .	No village.	
rrito	of M	Koarah	9	3	9	3		6 Wells.	3 shops.	A small stone fort and	
Jeysulmaer Territory.	ent	Twelve small wells	7	4				good, but small.		lage, supplies very sca	
Jeysuli	Political Superintend	Mourdalee	1	   	8	4		A few mud- dy ponds.	Coarse grass	Anumber of Shepherdsh neither these wells ponds are to be depe ed on,	
	Politi	Boundary line between } the two States	13	4		-	do do			The sand hills comme here covered with brush wood and tufu grass.	
-		Surdar Ghur or Gottarao.	11		24	4	sand hills co- vered with low jungle	5 Wells 150 feet deep, 2 within the fort and 3 outside, close to the walls.	but supplies	gate is in the S. face	
	kkur	Sobarah	18	5	18	5	Sandy road	One small	Coarse grass	These are three small po	
ory.	gent at sukkur.	1					with low jungle.	pond of rain water.	dant.	of rain water, they are ficient for small par	
[errit	ent	Buniah Wallee	9	5			••••••	Do do		such as a wing of a r ment of infantry.	
-	Political Ag	Small pond of rain water.	3	••••				Do do		could easily be deeper the water does not ren during the hot seaso	
Khy	Poli	Metrao	5	6	18	3	Road very heavy.	5 good wells.	l shap, few supplies.	Metrao is a small mud with 5 or 6 match men to prevent robbe	
		Korora, 3 good wells	7	7			Over sand hills.	3 good wells.	····	Korora is a small hamle	
-		Oodur ••	7	7	15	<b>4</b> 6	Road sandy with low jungle.	2 good wells, and one filled up.	A little coarse grass.	No inhabitants, the fort destroyed by a floo years ago, a small mo with trees is all the rer of it.	
	l	Banohon, 2 furlongs off a the road	4	1				one good well	•••••••••	A small hamlet, of G herds.	
		Carried over			125	6					

2	Au-			Dist	ances	•	)	*			
ory.	vil A			ţ	Sta	ıges.					
of Territory.	Nearest Civil A thority.	NAMES OF PLACES.	Miles.	Furlongs.	Miles.	Furlongs.	Road & Soil.	Water.	Supplies.	R E M A R K S.	
		Brought over	••••	••••	125	6					
		Muttee	2	4			Road thro.' low jungle with sand hills on each side.	well 3 feet deep.	· · · · · · · · · · · · · · · · · · ·	A small hamlet of 5 hut	
		Rajaree	10	ł	16	5}		One good well and 3 small ones.	No supplies, but coarse gràss abun- dant.	Rajaree is inhabited by goa herds, water can alway be obtained by digging few feet.	
		Metrie	7	4				····		A few miserable huts, ar some wheat fields alor the road,	
		Pools of water ,	3	<b>4</b>		-		Large sheet of water lasts all the year.		<sup>•</sup> Course of the waters of th inundation.	
		Gurree	5	5	16	5	Not stated	Not stated	10 Shops sup- plies mode rate.	villages within a fe	
	Scinde at Sukkur.				<b>e</b>		4 4 4 4 4 4 4 4 4 4 4 4 4 4 4 4 4 4 4 4	, I		miles. The direct route to Ror runs off to the right her it passes by Sungrar large village, at about miles; the total distan is from 20 to 24 miles, ro through a dense jungle tamarisk with low sat hills.	
2	Upper	Cross the Nara river	2			•	50 yards broad, and 20 feet deep.	Nara river.	*	There was a little wat running in itin Februar it fills at the inundatio	
	cal Agent	Bukur	3	× 4. ~	~ ~	•	Level with jungle and small hamlets		L 	A small hamlet.	
	Political	Cross a low range of hills	5	4 	•		Stony at the hills.		• • • • • • • • • • • • • • • •	These hills extend fro Rogree to the south miles	
	,	Pass some Tombs	*2	37			Road over a level coun- try with low			Rather handsome, nam Kadur Bux.	
		Tremou	2 2		15	. 31	jungle and a good deal of cultivation about the villages which are, numerous.	Not stated	25 shops sup- plies abun- dant.	A large village, cross a small canal here, which in the inundation brings wat from the Indus, there is narrow stone bridge over it of 3 arches.	
		Khyrpoor,	8	5	8	5		Wells abun- dant.	Abundan: of all kinds.	A large town, Meer Roc tum Khans' Capital.	
		Roree Total to Roree 199. 74	16	6	16	G	A good road with many villages and cultivation.	and wells.	A bundant of all kinds.	A large town on the ease ern bank of the Indus o posite Sukkur, Bukk fort is on an Island in t river between the two places, the banks of t	
		Sukkur	1		1		•			Indus here are thick lined with date trees.	

It is stated that from four to five hundred camel loads of merchandize pass between Kyrpoor and Jeysulmeer every year. This road was traversed soon after a heavy fall of rain, and Lieutenant Creed's small party found water sufficient at convenient distances, but it is almost impassable for Artillery on account of the sand hills over which the road runs, they vary from 10 to 30 feet in height and are extremely heavy.—Detachments might proceed by this Route (after the rains,) but during the hot season the marches would be too long, Infantry not exceeding the wing of a Regiment, and Cavalry not above a Squadron or inconvenience will be experienced in watering the cattle, double that number might go, but delay and inconvenience will be experienced.

\* There is a shorter road from Gurres to Tremou, which passes by Teslika Buddra, but the Nara is difficult to cross at it on account of the mad.

#### ( 133 )

# ROUTE FROM ROREE UPPER SCINDE TO DEESA, VIA, JEYSULMEER AND BALMEER. Marched by the Left Wing 1st Lt. Cavalrg Lancers, from 30th October to 8th December 1841, inclusive. Camp near Deesa, December 15th 1841.

	CIVII	•	Dista	nces.			Camp neur December 10th 1041.
ы	Nearest Ca uthority.	STAGES.	Miles.	Furlongs.	Water.	Supplies.	REMARKS.
Ĩ	A.	Thurree	8		3 wells of in- different water.	Very scarce, forage to be found by the grass cut- ters.	
		Sanghror.	7		3 wells, & a tank fast drying, up, a large lake about 1 mile to the northward.		At 4 miles cross the "Nara" a large canal extend- ing from the Indus to and beyond Omercote, small pools of water in it, the first part of the road is through jungle, afterwards over a fine open country to "Teeghattee" or "Teeghat" (beyond the Nara,) when it becomes broken, confined and sandy; pass through the village or villages of Teeghattee occupying both sides of the road over a bank of heavy sand, and at about 1 mile distant is Sanghtur a large place between two ranges of sand bills,—provisions for the march hence should be here taken in, to last as far as Jeysul- meer, forage for mounted troops must also be carried on from this town to serve for 4 days at least, good encamping ground east of the town on pasture land surrounded by tamarisk jungle. The wing ard followers consisting of weak and sickly people, it was necessary to make this place in two marches.
Khyezpoor Scinde.	lical Agent at Sukkur.	Vas or Vassah	6	4	l kutcha well, with abundance in sheets or tanks of water from the in- undations.	None, forage by digging for it.	Road through thick, marshy and unwholesome jun- gie, occasionally saud banks, but principally low swampy ground owing to the inundations, during the height of which this road must be impassable, when the country shall have wholly dried up, water is only procurable by digging for it in a nulla close to "Vas", which is a haulet on a sand hill containing very few people and one banian shop—grass land and jungle all round, yielding abundance of pasture and other forage for cattle—encamping ground confined near the well and nulla to westward of yillage.
Kh	Political	Rajhur or Raj- } hurra \$	5		4 kutcha wells, of good water.		<ul> <li>Through jungle and over low sand hills, with occasionally hard level ground—no habitations here nor forage—one well in a hollow under some trees, contains plenty of water, superior to any in the other wells. To "Mater" the stage mentioned in my route, furnished at Sukkur—I was dissuaded from proceeding by the inhabitants of "Vas" and my Guide Bahadur Khan, in consequence of the usual want of water there—to ascertain this fact however, I sent a party by "Mater" who joined me afterwards here by a march of 3 or 4 miles from east to west, they reported the two wells at "Mater" to be nearly dry and half full of sand, "Rajhur" or "Rajhurra" is a tract of land so called with several wells in every direction, to some of them three miles in advance of my own position a little to the right of the road my Commissariat establishment proceeded—this division of the detachment and followers is of infinite advantage to all parties.</li> <li>From Sanghrur to "Rajhur" should be one stage for able bodied men.</li> </ul>
-	, , Вл (ц.	Oodur			3 wells of very fair water, cleaned out the day before our arrival, were sufficient for all purposes.		Were exactly 4 hours marching, and I cannot think the horses on this occasion could or ought to be made to walk 4 miles per hour over such country, this observation arises from the differ- ance of opinion as to distance, heavy sandy road through jungle varied by good hard soil occasionally; 9 miles from "Rajhur" is "Mut- tee-ke-Koee" thence to "Oodur" is 6 miles, the roads from "Mater" and "Rajhur" join at the first point of a heavy sand bank, along the base of which it is carried, at the other extremity is the one well at "Muttee-ke-Koee" good en- camping ground, between of ruins (of some fort, day by a flood) under trees to of salt in the immediate

1.	1	Dist	ances	1	1	
Civil A	Stages;	Miles.	Furlonge.	Water.	Supplies.	REMARKS.
	Brought forward.	41	4			
	Metrae	12	4	6 wells kutcha,) of good water.	None, nor forage.	A small dilapidated fort on a very steep sand bank occupied by 6 or 8 sepoys of Meer Roostura Khan, one banian shop. Heavy sand hill- throughout this march; at about 7 miles arrive at the 3 wells of 'Karora," containing indifferen water, no dwellings could be discovered and my guide reported the existence of none.
	Gotaroo	<b>3</b> 0	••••	the disposal of troops, all puc- kah, very deep	Very scarce, bad forage, more resembling dried brushwood, to be gathered about 2 miles around Go- taroo.	6th a very severe match over successive, and for wretched Bullocks extremely trying sand hills, for worse than any thing from "Vas" to Met-
igent at Sukkur.	Koocheree	<b>3</b> 5 .	<b>4</b>	or 14 fine puc- kah wells, 66 <sup>1</sup> / <sub>2</sub>	None, forage of a coarse kind pro- curable, better was brought in small quantites by the herdsmen from adjacent vil- lages.	men who only frequent this spat, with large flocks of remarkably fine sheep—the ving per- formed this march in good style, in 9 hours and 10 minutes, the baggages two days, Commissariat supplies and men's tents arriving at 9–10 A. M. only one hour and 5 minutes after the ving. The road from "Gotaroo" for the first 12 miles is over most heavy sand hills, for six miles in almost immediate succession, at this latter distance is the
Political A					, ,	boundary line between the Jeysulmeer & Khyer- poor States marked by a sand bank extending apparently north and south, to "Banda" the first spot where water is found after leaving "Gotaroo" is 224 miles, here are three wells, one only of sweet water, which altogether failed for a few Commissariat and other people left to rest, the water from the other, the thirsty and tired bul- locks retused to touch; from Banda 4½ miles is "Kweekara" where also the water from wells was very bad, from one in particular, the inhabit- ants declared should cattle drink, they would die, these circumstances rendered it prodent if not imperative that I should proceed to "Koo- cheige" 34 miles further, at "Banda" there is no habitation "Kweekara," is avillage with a fort in bad condition, 2 or 3 shops and a population of 100 or 150 souls, 2 miles to the N. E. of it some 14 or 15 small kutcha wells are to be found in some sand hills, and near a clump of trees visible from this village, they can each furnish enough water only for four or five horses, to" Koocheree" from "Kweekara" the road is sometimes through heavy sand and chiefly over high, hard, stony ground with open country for miles around, capital encamping ground at."Koo- cheree" with wells close at hand, was joined here by a Chuprassie placed at my disposal by the Nawab of "Jeysulmeer," to whom I had by better intimeted my approach to his capital.
		18		Abundant and good in 8 or 10	Procurable, in- different forage.	letter intimated my approach to his capital. Over an open country and good road to "Chut- trayul" about 14 miles, thence to "Londra"
ж. Э	Carried over	187		puckah wells.	*	sandy with sometimes very bad and rocky ground, "Londra" contains 5 or 6 banian's shops and a population of about 300 cultivators, bad encamping ground, amongst low sand hills, a beautiful temple is here to be seen, of stone, carved in a very tasteful and difficult style "Roopsee" a large village visible from "Londra" and about 11 miles to the N. E. is able to furnish abun- dance of supplies, and good furage if necessary.

( 140 · )

tory.	Au-		Dista	inces.	•		
Division or Territory.	Nearest Civil thority.	STAGES.	Milcs.	Furlongs.	Water.	Supplies.	REMARKS,
		Brought over Jeysulmeer} Kishen Ghat	137 10	4	Abundant and good in several wells. a tank 1 mile to the right camp. facing a hill close to it.	Plentiful, not a blade of forage for miles, this es- sential was fur- nished from a dis- tance through the assistance . and constant attention of Rajah and the authorities. at- tached 10 his Court.	"Omarsagur" where are the country residence gardens &c of Guj Sing the Rajah of Jeyst meer, surrounded and shut in by walls of super masonry, during a favorable season (which the country has not known for 8 years) a large la is formed nearly all round the Rajah's proper here not a spot of ground offers itself for an e campment, tombs, wells of stone and rock are all directions, many beautifully built wells, of brackish water more or less, hence to t city is 24 miles, over partly rocky and part
		-			,		sandy road, from Jeysulmeer to Kishen Ghat is a similar distance, at the last place the groun is good for encampment, there are several we of good water around and a tank a mile off, rou from "Jeysulmeer" to "Kishen Ghat" sand water for the consumption of the inhabitants the city is carried by the women who proced in large bodies at day break to the well's Omarsagur on the west, and "Kishen Ghat" of the east side Jeysulmeer, the city and its lof citadel mounting a poor display of cannon for an imposing sight, the whole place and stree are exceedingly clean, nearly every building of elegantly carved stone, the population s resources of this city in the desert are much a duced by an eight years drought.
Jeysulmeer.	odhpoor and Balmeer	Jurayut			Tanks, said to contain enough water for 12 months.	None, forage procurable.	Over very rocky and bad ground for the fi three miles, the remainder of this march go road, "Dunwa" is the more direct course, but I ouly one well, this is a small and nearly desert village, having tanks in its vicinity, forage of be dug, it is more abundantly procurable fro "Wacheneer" visible (about 11 mile off.) fro hence, good open encamping ground 1 mile the eastward of village.
· Jeysu	Political Agent Jo		14	••••	Abundant, tanks as above.	Plenty shops, forage brought in abundance from villages, none for grass cutters.	ground.
	Politi	Viojurye	14		Abundant in tanks.	Plenty and forage.	The regular Gharee road was forsaken by o guide who conducted us over three steep sa hills, for the aborter track, the road is otherwi- good throughout, a large town, the Jeysulme authorities after having shewn me consta attention and civility since I entered their ter tory at "Koochere" leave me here.
-		Darvee		• ••	drying up fast.	None, forage plentiful from village and for grass cutters.	Good road, pass two or three villages and tank servant from the Jodhpoor State joined r here, a small village, no shops.
		Bemar or Behar		****	1 Tank of very bad water, two others dried up.	Scarce, forage in abundance.	Small village, good road, encamping ground ec fined and bad.
-	-	Jhak	12		Very bad from the number of cattle entering the tank. 2 tanks; I dry, a well of good water about one mil <sup>a</sup> from vil- lage.	Scarce, forage plentiful.	Good road, pass the village of "Mookof" abo half way, one tank there drying up in co sequence of the general scarcity of water to t westward, the people of the country are r moving their families and flocks, and fixing the dwellings where water is to be found, at "Beha and at this place such having been the case, is extremely impure and constantly resorted by large droves of cattle, a fine well woodd country, covered with a tolerable description forage, "Jhak" itself is a small place of Beebi shaped buts in the midst of sand hills, which
		Carried over,	218	4	•		commence with heavy road about one mile b fore reaching this village, good encampin ground in a low scanty jungle near two tanks the southward of Jhak.

(	141	
1		,

	Au-		Dist	ances.			
	A carest Civil thority.	Stages.	Miles.	Furlongs	Water,	Supplies.	REMARKS, ·
-		Brought over	218	4	•		
	neer.	Doodie	19		Abundanţ in 16 or 17 wells.	Very moderate, forage abundant	A good garee road all the way surrounded h sand hills, the plains between covered with cu tivation of all kinds; pass "Beemrah" at miles and at 12 from "Jhak,"—The village "Cheekur-ke-Pahur" these are situated on sar hills; "Doodie" is a village of some 80 or 10 inhabitants on a sand hill, to the southward many others, also covered with huts containing people who have come to this spot for water.
	cal Superintendent Balmeer.	Balmeer	-		Wells	Supplies, forage only procurable at a distance of some miles, from this post.	should be sent on from "Doodie " to " Balmeer
	oor Political	Jullole	<b>.</b> 12		l well of brack- ish, another a mile off of good water.	None, abund- ance of forage.	Road sandy but good, a small village, sand hi and jungle around, pass the village of "Maha at 3 miles from Balmeer on the right, good e camping ground.
	Jodhpoor	Nokera	11	4	l well of brack- ish water.	None, plenty of forage.	Road as before, a few huts on a sand hill, a d station having a few horsemen; encampin ground on the slopes and base of sand hills.
		Gurra	20	<b>6</b>	good well uear	Abundant, for- age found only in the town, none for grass cutters.	ground, Dâk Station.
1		faub	13		Sokra river, dry, water from a good well.	Abundant, for- age procurable.	Road good, occasionally heavy sand, a large v lage, capital encamping ground on the nor side.
		Jakole	11		Good from 1 large well.	None, forage, plentiful.	Sandy road, jungle and forage throughout the march; 3 or 4 huts only to be seen here, go encamping ground to the southward.
	poor.	Nipawah	14		I Good well	Scarce, 2 or 3 shops, plenty of forage.	Pass 3 or 4 villages, country covered with crop grass and jungle, road very good, encampi ground excellent on S. & S. W. side of village
U002erat.	Political Superintendent Pahlanpoor.			Good & abun-' dant-from one large well.		Good road through an undulating and beauti country of fine forest wood, pass several villag surrounded by fine cultivation, a large place, t first in Goozerat after leaving the Jodhpo territory at Ninawah, good encamping grou on east side with a fine well in front of lin facing south.	
	itical Super	Jerdah	10	4	Good from wells,	Supplies and forage.	Good road, pass two villages at 3 and 71 mill respectively, from "Duneyrah" jungly and u dulating country, good encamping ground to t northward.
1	Pol	Deesa	9	••••			Good road and well, cultivated country to this S tion.
1		Total miles?	365			1	

#### GENERAL REMARKS.

To perform this march I was liberally provided with full and extra Establishments of Commissariat and carriage, together with forty-two 14 and 15 gallon casks for water, two being lashed upon one camel, these were always replenished with fresh water, when procurable, and daily reported upon by the orderly officer. On the two severe marches, they were opened at the midnight halt, under the superintendence of a Native Commissioned Officer, for the use of all classes

#### (142)

of people ; It being the cold season little was touched, but should circumstances ever render a trial of this route in the hot months necessary, too great precaution in preserving and distributing the water cannot be observed, at such a period of the year, however, I consider a passage through this country utterly impracticable for any description of force. A small outlay on the part of the British or Scinde Government, on the wells at "Vas" " Rajhur " and " Mater " Oodur, " Metaro " & Banda" I conceive will secure water for travellers at all seasons of the year; they require to be deepened, cleaned out & built up with brick or stone, having troughs attached to them, as well as to the pucka wells, of "Gotaroo" and "Koocheree" for so great a gain to the Government money will be well expended. At "Sanghrur" en route from Scinde, and at " Londra " and the neighbouring village of "Roopsee " marching to that country, forage must be carried on for the intervening stages. should this important route be opened eventually by carrying into effect the repairs to wells, here suggested, I am of opinion that it will be practicable for Artillery, to which (aided by a few extra horses for the two long marches), it can offer no obstacle equal to these constantly met with, in the route followed by the 4th Troop H. B. in 1840. vià "Balliaree " "Wangur Bazaar" "Alliar-ke-Tanda" &c. &c. &c. on the east bank of the Indus.-Bullocks should on no account whatever be employed in this undertaking; of five hundred and twenty of these wretched amimals and eighty camels which started from "Roree" with me, one hundred and thirty-four of the former and ten of the latter perished ; for the last two or three years no rain, and during the last eight very little has fallen on this trying country, after a good fall, a coarse forage would be met with throughout the whole route ;- the route furnished me by Major Holland.\* Deputy Quarter Master General of the Army, from "Jeysulmeer" to "Balmeer" viå "Dhunwa" "Sirroa" "Goonga" and "Barka" was utterly impracticable, from the want of water and forage, I was recommended to proceed to "Punch Puddur" Jessole &c. &c. &c. along the "Loonie" to "Gurra," but after a careful enquiry at "Jeysulmere," I had every reason to hope for success, in attempting the route herein conveyed, saving considerable time, fatigue and expense, at here between the other two routes offered to me.

Throughout my march from Scinde, the greatest possible assistance and civility were shewn to me by all classes belonging to the different states, no insult or aggression was experienced by them, at the hands of any person belonging to my detachment.

> CONRAD OWEN, Captain. Commanding Left Wing 1st Lancers.

NOTZ .. \* The route herein alluded to was traversed by me in January 1830, when water and camel forage were abundant.

J. HOLLAND, Major. Depty. Qr. Mr. Genl.

Number of marches. Distancse NAMES OF PLACES. REMARKS, Furlongs. Milės. Yards. 170 Road through jungle in which Cavalry must march in single files, water and forage abundant, no supplies. MAREC 3 •• -Ukra..... L 55 A small village. Ditto .... ditto road through thick jungle, water and forage abun-1 5 135 dant. Kotree..... 2 3 105 From Paree to Kotree the road is still narrow, but very good , Kotree is a very large village, water and forage abundant, supplies scarce. From Kotree to Bibree the road is not at present good, it runs along the edges of Jawaree fields, crosses three canals and several water courses; water and forage, but scarcely any thing procurable from Bihree..... 3 1 77 the village, which is a large one. 1 ..... A small village, plenty of water and forage; at the distance of a furlongs 69 yards from Bibree, there is a caual to cross with 3 feet of water in it at present, a few bushes require to be thrown down on either side." Phoolpotra 3 .... 110 Two miles and 18 yards in advance of Phoolpotra cross a very large canal with 1; feet water, hard bottom approaches good, but Old Sunghrar.... rather steep; old Sunghrar is a deserted place. 194 This is a large town, situated on the right side of the valley between two low ranges of sand hills, contains 20 banian shops large and small, and from hence all supplies must be taken, as nothing can be obtained for troops after leaving this until reaching Jesulmere; water abundant and forage, but grass requires to be dug up, Troops should encamp to the eastward of the town close to the water. New Sunghrar..... 1 7 63 A few hamlets on the top of a sand hill and contains one banian shop, two furlongs on this side of new Sunghrar there is a large sheet of water and mud extending for 1 mile to be passed. On emerging from this water, pass over some low sand hills, for a distance of 1 mile 2 furlongs 150 yards and then pass through another sheet of water 3 furlongs 150 yards in breadth, which having passed wind through jungle for the distance of 1 mile 6 furlongs 194 yards and arrive at another piece of water, 1 furlong in breadth, and after having passed another mile in the jungle cross a large nulla with water in it, and 5 furlongs in advance of the nulla is the village of Vas or Vassah; grass abundant, but requires to be dug up, when water is not to be obtained in the nulla, it is so from kutcha wells dug in its bed. The whole of the water is drying up fast, it comes from the Indus and must be impassable during the inundations, but at present there is no difficulty in passing it. 2 6 tions, but at present there is no difficulty in passing it. A well on the left hand side of the road, tolerable water, no village. 2 5 156 Baghka..... Two wells of very fair water, enough for 200 camels and more if cleaned out, no village here; the road thus far has a little sand on 3 Mater..... 7 t it in places. A small place containing 3 or 4 huts, one well of pretty good water, and enough for 250 camels, this well would afford a fresh supply of water if cleaned out when drawn dry; the road from Mater to Muttee-ka-Koce.... 3 4 64 this is sandy. 5 106 A small village, has three wells, which if protected beforehand would afford a sufficient supply of water, but I should recommend the puckauls being filled and brought on from Muttee-ka-Koee as the water here is not very good, no forage for horses can be obtain-ed here, therefore a few camels laden with curby should accom-pany the troops to afford a supply at this place and at the next halting ground, the road from Muttee-ka-Koee to this is sandy. 5 3 A small village of 7 or 8 huts, 3 wells of not very good water, no forage for horses, the road from Oudur to this is sandy. Karror or Karrorar ..... 7 79 A small fort with 4 towers and in bad repair, taken<sup>4</sup> care of by 10 or 12 of the Ameer's sepoys.—A banian is the only inhabitant of the place besides the sepoys, there are 6 wells here, three of which have plenty of water and pretty good, 3 only a little, the 6 should be protected beforehand, no grass can be obtained here, and the little the Ameer's sepoys have is brought from 16 koss distant, the road from Karor to this sandy, encamping ground good. Mittraoo..... 7 1 170 Carried over..... 55 7 165

( 143 ) ROUTE FROM ROREE TO JEYSULMEER.

( 144 )

les.		Dis	tance	s	
No of marches.	NAMES OF PLACES.	Mules.	Furlongs.	Yards.	REMARKS.
	Brought over	55	1	165	
5	Ghotaroo	29	2		I left Mittraoo exactly at Sunset, halted for an hour in the nud of the descrt and arrived here exactly $\frac{1}{2}$ an hour after sunis- the morning, my camels were continually lying down the lst p of the march; the road lies over a succession of sand hills, the h are deep sand, and a horse sinks in it up to the coronet, the vali are generally pretty hard ground, and altogether I think this ra better than the one from Vas to Mittraoo; water abundant i pucka wells, 3 outside and 2 inside the fort and good; forage a grass also, the latter is obtained in quantities but coarse, $\frac{1}{2}$ a n to the castward of this place; Ghotaroo is a small village, conta- two banian shops, there is a strong fort here with a double entra guarded by 100 or 150 of the Ameer's troops, who allow nobody enter it; a halt should be made here.
	Banda	21	5	<b>u</b>	One well of sweet water, but very little of it, the puckauls might filled here and taken on to the halting ground, there are also wells of bad water $\frac{1}{2}$ a mile to the left of Banda, where the hou and camels should be watered, as there will be little or noue them to drink at the halting ground after the officers and n have been supplied.
6	Kweehara	4	7	••••	Halting ground, a small village, has two wells very deep, and very good water, but enough to supply 2 or 300 men, there also 10 or 12 wells in the bed of a sandy nulla 1 mile in adva of the village in the midst of a clump of trees, seen from the lage, and if protected might afford each, water for 3 or 4 hou but the camels must go to Banda and drink the bad water the grass is also obtained in the sand hills, in advance of the village
					The road from Ghotaroo to Kweeharra for the first 5 miles lies of the same succession of sand hills, and afterwards there is a plain and good road all the way to Kweehara, with the excep of a sand hill intervening now and then. I left Ghotaroo at sur halted an hour on the road, and arrived at Kweehara ½ an b before gunfire.
7	Koocheree	9			A deserted village, water abundant in wells, forage for horses a be cut on the road between Kweehara and this.
	Chuttrayell	13	4	••••	No village, 2 wells of rather brackish water in the saudy bed river, 5 feet water in these wells.
8	Jondrah	4	3	••••	A large village, water good and abundant in pucka wells, forag horses scarce; there are some grain fields to the right of the between Chuttrayell and this from which some forage may be tained, but the remainder must be dug up; the road from Ky hara to this lies principally over plain ground, a few sand and stone hills intervening.
9	Omar Sagur	5			Halting ground, water abundant, forage for horses and camels n but can be purchased at the city, the Raja is living at Omar Se
	Jeysulmeer	2	6	66	Supplies of every description, all the water is inside the city and scarce, which renders it necessary for troops to encamp at C Sagur.
	Kishen Ghat	2		• • • •	A much better place for encamping than Omar Sagur, water in ta no wells, with cultivation and good ground.
	Total	148	3	11	
	· · · · · · · · · · · · · · · · · · ·	rue c	onv.		(Singed) J IIILL, Lieut. Acting Ex. Engr. Upper Scinde

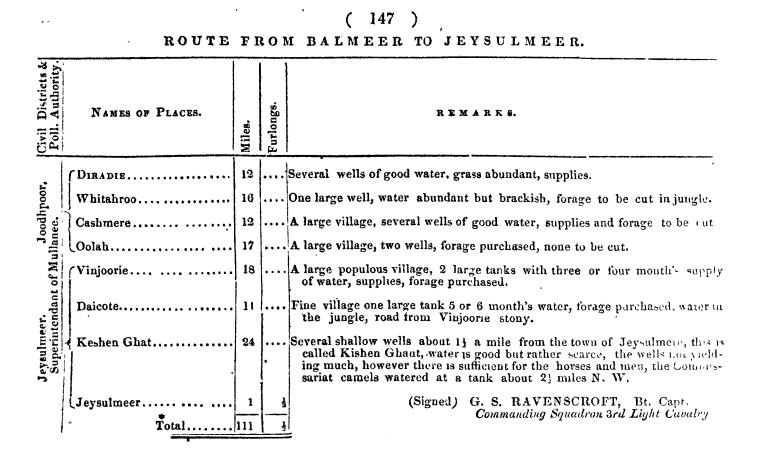
# ( 145 )

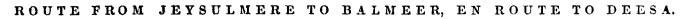
# ROUTE FROM JEYSULMERE TO ROOREE,

### By Lieutenant J. Hill, Engineers.

thority arches.	•					REMARKS
Turkin Inde	NAMES OF VILLAGES.		yo DB		REMARKS,	By Bt Captain Geo. S. Ravenscrott
Poll Authority No. of marches	с.	Miles.	Furlongs	Yards.		3rd Light Cavahy.
	JEVSULMERE				A large and well built city, water and forage scarce at certain seasons, troops should halt at Oumar Sagur and intelligence should be sent to the Raja of their approach, in order that grass, wood, and supplies may be in readmess	The halting ground at Kishen Ghat 11 mile east of the city, wells nu merous but supply of water rathe scanty, enough for a Wing of Ca- valry, for age about 20 miles eas of Jeysulmere, good and plentful
	Umbur Sawgeer	2	6	66	Plenty of water in wells, supplies pro- ceed from Jeysulmere	No good halting ground, particularly for Cavalry, it some gar leng had not i conamed unculti, it dy e could not have encamped, water as a Kishen Ghat.
1	Sidreewah	5	4	• • • •	A large village, water good and abun- dant in pucka wells, forage scarce, road from Omar Sagur to this hes over low sand stone hills, bad road, very stony, Lodreemah	According to Lieutenant Hill's re- marks,
ec.	Chutrayell	4	3	• • • •	No village, two wells of rather brack- ish water in the bed of a river, 5) feet of water in these wells, road good, first part rather stony	Did not see Chutrayell.
Mullan &	Koocheree	13	4	••••	Water abundant in pucka wells, a de- serted village, no forage for horses or supplies, road good	Water sufficient, not abundant, no forage or supplies.
Superintendant of Mullanec.	Kweehara	9	-	36	Halting ground, a small village with two wells of rather brackish water; and containing enough for 3 or 400 men if protected beforehand; one mile from this village to the east- ward among some trees are a num- ber of small wells which if protected, afford water for the cattle, puckals should be filled or brought on from Koocheree, grass is to be obtained in the sand hills around the village, the road to this place is sandy in places and lies about W. N. $\frac{1}{2}$ N. from Koocheree.	Observations similar to Lieutenan Hills'; wells might easily be dug here at a small expense The water was more scarce than I ex pected, but enough for a wing o Cavalry without a convoy.
	Banda,	4	7	• • •	Two wells of brackish water which cattle alone can drink, these wells are a few hundred yards to the right of the road and should there not be sufficient water at Koocheree for the cattle, they will find abundance in these wells	Did not see Banda.
4	Ghotharoo,	21	5		Abundance of water and grass, a small village, but no supplies, there is a con- siderable fort here guarded by 100 or 150 of the Ameer's sepoys. The road from Kweehara to this is over a plain for half the distance, and the remaining balf sand hills averaging from 15 to 30 feet in height, a halt should be made here. I left Kwee- hara with my camels at sunset and arrived at Ghotharoo before sunrise, halting an hour midway, the puc- katils should be filled before leaving Kweehara and accompany the troops in order to give them water on the road, W. N. $\frac{1}{2}$ N	I marched at 10 P. M. and arrived a 7 A. M. making two halts, both together about 2 hours, road for 15 miles hard and good, the res rather heavy, the wells at Gho tharoo very deep, drawn by camels The fort commands the wells,
	Carried over	-	•		halting an hour midway, the puc- kauls should be filled before leaving Kweehara and accompany the troops in order to give them water on the	

						( 146 )	· •
Civil Districts & Poll Authority.	N o of marches.		Miles.	Furlongs.	Yards.	REMARKS.	R E M A R K S By Bt. Captain Geo: S. Ravenscroft, 8rd Ligut Cavalry.
<u> </u>		Brought over	61	5	102		
	5	Mithraoo,	28	7	<b>Đ</b> Ĩ	The road from Ghotharoo to this lie over a succession of sand hills from 15 to 30 feet in height, and is rather a severe march for men on foot but nothing for horses and camels, the sand on the crests of the hills is deep, Mithraoo is an old runed fort with a few of the Amcers sepoys to look after it, there are six kutcha wells here, and if protected beforehand would give a supply of water to 600 cr \$100 camels easily, grass is to be obtained in the sand hills, no sup- plies; N. W. 1 W. I left Ghotharoo at sunset and arrived before sunrise in the moning.	A very short 28 miles, road pretty good, better than I expected, the water plentiful and good at Mit- trao in six wells, if these were pro- tected and a supply of forage laid in, it would make the Route quite practicable, that is, in the event of our not being at war with the Ameers, which seems at present more than probable; the inhabit- ants fied at our approach.
	6	Karvo 01 Kanovar	6	1	10	The road from Mitharoo, to this is san- dy, a small village, with 6 or 8 houses, 3 kutcha wells of not very good water, but the cattle might be watered here, no supplies, grass, W. N.	
or 1t Sukkur.		Oudur or Oodur	7	••••	110	The same sandy road, 3 wells of toler- able water and should be protected beforehand, a small village, and the villagers say grass is to be obtained 2 or 3 koos off in the sand hills but there is none near Oudur, no supplies, W	Remarks similar to Lieutenant Hills.
Kliyrpoor Political Agout of Sukkur.		Muthee-ke-koll	5	7	12	One well by the road side, where some of the cattle and people can dunk, road sandy as before, the direction W.	Ditto.
Politi		Mater	3	4	64	Two wells by the road side of yery fair water and enough for 250 camels, no village and no grass	Ditto,
		Baghk <b>a</b>	7	3	1	A well on the right hand side of the road for watering goats, at direction W. N. W	Ditto.
		Vassah	2	5	156	A small village, no supplies, grass may be procured by digging it up, whe- ther Troops should halt here or not entirely depends upon whether, there is water in wells dug in the nullah below the village among the trees W. N. W	This Village is called Wass. I heard there were soome pools of water about 1½ mile N. E. of Wass, when I encamped found excellent water in large and very deep pools, also as much forage as was requi- site, I could have purchased all the wheat fields which are very nume- rous.
	7	New Sunghrar	7	8	••••	A large town with plenty of supplies, grass rather scarce, the road from this to Vassah is impassible during the height of the inundations from the Indus, but at other seasons is very good, W. N. W	Thurr Ghatee 8 miles, the road thro' cultivation and low jungle, leave Sungrar 14 mile to the rear, there then is a large river of fresh water called the Nehar which runs into the Nara canal about a nile west of the village, I came on to this village for the sake of the river, which I do not think appears in any map, it is broad and very deep and lays in pools, evidently sup- plied by springs as it can be seen ouzing out of its banks. This river the NEMAR runs from N. E. to about W. S. W. forage plentiful at Thurr Ghatee.
	8	Roree	12			A large town on the east bank of the Indus, every thing in the shape of supplies abundant, road very good	Roree I think nearer 14 than 12
		Total	143	1	70	(	 Signed) GEO. S. RAVENSCROFT, Bt. Capt. Comg. Squad. 8rd. L. C.
		P. SFrom Wass	or Vai	isah i	to Roi	ree must be under water and probably impassabl	Sakkur.





1		Dista	unces.	
	NAMES OF PLACES.	Miles.	Furlongs.	REMARKS.
ler.	FROM JEYSULMERE TO DHUNWA	9		Road over a hard gravelly plain, cross a low ridge of rocky hills near Dhunwa, water from tanks, fuel and grass scarce, no supplies.
eysuln anee.	<pre>{ Sirwa</pre>	12		Road as before, water from tanks, brush-wood and grass procurable, pass the village of Keeta about 6 miles on the road.
dhpoor. Superintendant of Mullanee.	Vinjorye			Road as before, for 2 miles, then sandy and undulating. Water and grass abundant, pass a well and tank on the road, and the villages of Sangur and Oomda; Vinjorye is a large village with some supplies.
or. intendan	Goonga	18	••••	Cross a narrow ridge about 6 miles on the road, after which the road be- comes sandy and slightly undulating to Balmeer; water as before, pass 2 tanks on the road, and some villages.
Joodhpoor. Superint	Barka	18	••••	Road rather heavy, country sandy and undulating, grass and fuel abundant, several tanks at Barka. At 4 miles the small fort of Sew, and at 14 miles the village of Neemla; scanty supplies at Barka.
-	Balmeer *	19	4	Road as in last march; pass the villages of Kuppooree and Jaleefa, at 5 and 12 miles on the road.
	Total miles	90	4	

I consider this road to present no difficulties whatever for the march of troops, unless from a failure of the rains, the tanks which are numerous (and were full of good water when I passed) should have dried up; wells are seldom met with, and are exceedingly deep, from 200 to 400 feet. No supplies for troops can be expected on this road.

ŧ

(Signed) J. HOLLAND, Major.

Deputy Qr. Mr. General of the Army.

# ( 148 )

### ROUTE FROM BALMEER TO BALLEYAREE, . Viâ Veerawow in Parkur, en Route to Scinde.

Quarter Master General's Office, Poona, 2nd September 1840.

· Å-	1	1		Dist	ances	•	}				
rrito	V I	*			51	ages.					
Division or Territory.	Nearest Civil thority.	NAMES OF PLACES.	Miles.	Furlongs.	Miles.	Furlongs.	Road & Soil.	Water.	Supplies	REMARKS.	
		BALMEER		}	[						
	ſ	Mabar	$\overline{2}$	7		••••		2 Wells	None	100 houses in two villages.	
		Gullole	10	1	13	••••		l well brackish.	do		
*		Noke	3	. 2			sand, through jungle and sand hills.	One well bad water, 200 feet deep.		Undulating jungly country,	
		Nokra	8	• • • •			Do, Do	do. do. 120 feet deep.	dò	A station of 14 horsemen em- ployed in conveying mails to Balmeer, country as be- fore.	
		Chotoomotoo	4	••••	15	2	Sandy road	One well, brackish 120 feet deep.	do	•	
		Dabur	15				*	10 Wells	2 Shops.	100 houses, country jungly and high sand hills on each side of the road,	
ŗ.	itical Superintendent at Halmeer.	Gurra	2	5	17	5		Abundant in Loonce river	100 do. abun- dant.	Gurra has 500 houses.	
Teritory	H He	Dheemree	4		}			Do	ŕ		
Ĩ	cut	Banta	1	••••		ł		Da			
_	tend	Gadavie	1	4	}			Do. & wells.			
Joodpoor	rerio	Dangria	2	4				Do			
lood	l Sul	Keyria	8		17			Do			
, ,	Politica	Deedoora	4	••••			Keyria to	Loonee river.		Chitulwana, a large village or the opposite side of the Loo nee river.	
		Seelosun	3	••••			Selosun 8 31	Wells			
		Hoteegaum	1	6				Wells		A large village.	
		Dootwa	4	5	ł		es to	Loonee river			
		ſampee	2	••••	15	3	Tampee 9 2	Wells in Loo- nee river,		A large village.	
		Neembaj	2	4				-			
		Soorachun	2			- 1					
		Milawa	, <b>5</b>	ß	,	-					
***	4	Кŋ́reara	1	6	12			Wells in Loo- nee.	•••••	This is where the Deesa route to Parker meets.	
~		Neysra	8	6		ł		с, <b>т</b>	1	and the second sec	
•	. (	Bakasir		3		1	•••••••••••••••	Wells		From Bakasir to Koobree 13 miles, & Koobree to	
WOW	1 E -	Bulgaum		••••	1	].			1	Veerawow 16 miles, to the right of the other more	
cera	lyde	Dingasir			14	••••	Dungasir 24 0	Wells		direct.	
of V.	at H	Guddra	3	2	ł		ب ر 4	*	1		
001	dent	Passole	4	4			· · · · · · · · · · · · · · · · · · ·	4 Wells		a <u>5</u> 7	
Thakoor of Vcerawow.	Resident	Veerawow	7	••••	14	6,	· · · · · · · · · · · · · · · · · · ·	· ·	Abun- dant.	A large town.	
è.,		Carried over		1	132	<u> </u>	129 6]		ŀ	ب ب ۹	
				,	4	•		• -		•	

( 149 )

ο <b>τ</b> λ.	-i			Dis	tance	s				
nura t	Civil A	NAMES OF PLACES.			Sta	ges.	D 14 0 3	Water.	.3	
Division or Territory.	Nearest Civil Au- thority.		Miles.	Furlongs.	Miles.	Furlongs.	Road & Soil.		Supplies	REMARK S.
	1	Brought over			132	1				
	1	Dabrah	4				*	3 wells 15 feet deep,water brackish.	• • • • • • • • • •	50 houses.
		Bangruttee	4	••••			• • • • • • • • • • • • • • • • • • • •	3 wells.	Some supplies.	40 do.
		Jamree or Ge-) ramnee	6		14		-	2 wells 12 feet deep.	Scarce	15 do. forage plentiful.
		Hurnealoo	4				succession of low sand hills and val-	Scarce and brackish.	•••••••	A few huts.
	ŀ	Several good wells.	2			[	leys covered with	ŀ		
		Jehangroo	ż				jungle and grass,	1	<b> </b>	A few huts.
	bad.	Several good wells	2				deep & heavy			
	at Hyderabad.	Soneaut	3		13	••••	Do. Do. Do.	Abundant but brackish.	•••••	A small village, grass les plentiful at Soneant.
S Q	(Hy	Wells of good water	2				•••••	Good wells		
E LOVINCE MA COMAG.	Collector a	Keeteeriah	5	••••				Do.do. abun- dant.		A small hamlet.
-4	Colle	Jaroomree	3	••••	Ī		•••••	Wells of good water.	   •••••••••• 	Do. do.
		Mohumbah	2	••••	12		Do. Do. Do.	Ditto, abun- dant.	•	A small village, water 40 fee from the surface.
		Turkariah	14		14		Do. Do. Do.	Wells good, and abundant.		5 or 6 huts, forage abundant.
		Several good wells.	4					Do. Do.	•	
		Wingee	• 2	••••			•••••	Do.brackish do		5 or 6 huts.
		Lyaree	2	••••						2 or 3 do.
		Booteeanah	. 3	•	10		Do. Do. Du.	Wells brack- ish ditto.		5 or 6 do. abundance of gras
*		Balleyaree	12		12			<b>3 wells</b> 12 feet deep, and several others near.		A wretched looking plac principally- composed conical grass huts, near are the remains of a ruine mud fort, several good wel are passed in the road t
		Total to Balleyaree			207	1,	-	t	ł	this place.

The above distances from Balmeer to Veerawow, are (to Gurra,) taken from Major Hollands' manuscript route, from thence to Veerawow from his protracted surveys, from Veerawow to Balleyaree from the route taken by Lieutenant Jacob of the Artillery in April 1840. Jacob of the Artillery in April 1840.

N. B. If the route direct from Balmeer to Vecrawow is practicable from rain having fallen, and a sufficiency of water to be obtained, it shortens the distance to Bakasir abovementioned 20 miles, as follows :---

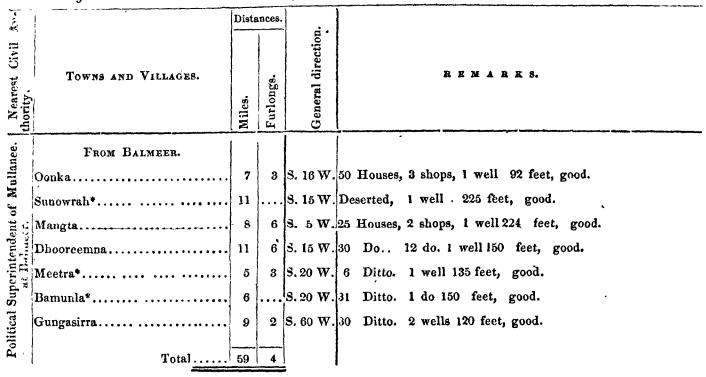
• Viz:-Balmeer to Raneegaum 11 miles, Sunnawra 10, Mangta 8, Dhoreeinna 12, Bamunla 11, Ogalla 7, Gungasirra 15, and Bakaser 51 miles. . 1 **,** '

(Signed) J. HOLLAND, Major. Deputy Qr. Mr. General of the Army.

#### (150)

#### ROUTE FROM BALMEER TO GUNGASIRRA.

Of a Squadron of the 2nd Light Cavalry forming part of a Field Force operating against the Scinde Forts in the Thurr, in 1843, under Command of Captain C.F. Jackson 2nd Light Cavalry Political Superintendent of Mullanee.



The Cavalry formed a junction with the Horse Artillery, and detachment of the Queen's Royals at Gungasirra. The road over occasional sand hills, at the wells marked thus, \* inhabitants are not always to be found, Nomades occupy them for a tim , no certainty can be placed in finding water in these wells, as they frequently fall in.

C. F. JACKSON, Capt. Poll. Supt. Mullance.

ROUTE FROM JANEEDEERA TO LEHREE,

In January 1841.

Civil		Dist	ances.	
Nearest Authority.	NAMES OF PLACES.	M les.	Furlongs.	RBMARKS.
i	JANEEDEERA.			
,	Khangurh	4		The limit of irrigation from the Indus is passed in this march, Khangurh is a Gurry 30) feet square in good repair, 3 or 4 wells of good water out- side, one brackish inside, kurbee procurable, road open, level and good.
kur.	Minotee	20	4	A small Gurry and huts outside, water scarce, in 40 or 50 pits about 10 feet deep in the bed of a nulla, extending from a mile south to close to the village, also in one pucka well inside, grass and camel forage plenti- ful, wood and supplies scarce, country level, road hard and good, chiefly over a portion of the desert, quite bare of vegetation.
Collector of Sukkur.	Shahpoor	14		A walled village, water abundant in pits in the bed of a stream and may be increased to any extent by digging and clearing them out, grass, kurbee and camel forage moderate, bazar scantily supplied, latter part of the road very heavy and sandy, as also the encamping ground near the wells.
Colle	Chuttah or Chutr	11	4	Large flourishing village, good bazar, water from 11 wells, very small and from 80 to 90 feet deep, water good and abundant, but difficult to draw, a large grass plain between Shahpoor & Chuttah, and horse forage may be procured in abundance, first part of the route is over a desert plain, remainder through cultivation.
	Poolajee	9	2 4	Route through jungle and cultivation alternately, supplies are to be pro- cured at Poolajee, water good and plentiful in wells 90 feet from the surface, forage abundant.
	Lehree	14		Lehree is a large walled town, supplies abundant, water from wells, brackish; but good water is found in the bed of the river.
	Total miles	74	2	(Signed) J. HOLLAND, Major. Depy. Quarter Master General of the Army.

(151) ROUTE FROM POOLAHJEE TO KAHUN. Compiled from Dr. R. Kirk's journal, dated August 1840.

••

-nY		Dist	ances.	
	· .			· ·
Nearest Civil thority.	Stages.	Miles.	Furlongs.	REMARKS.
	POOLAHJEB.			
	Teywagh (no village)	6		Across the plain 3 miles due east to the entrance of the valley at the foot of the mountains, encamped on the bank of the stream at Tey- wagh, road level but sandy, grass, camel forage and water abundant. The Thermometer 104°.
!	Gogree Valley (do.)	8	••••	Passed thro' the five mile valley, and then leaving the lower Deyra road to the right, entered an open valley called Gogree 1½ mile long by § wide, bounded on all sides by precipitous sandstone clifts; at the N. E. extremity of the valley where we encamped is a low under range of hills containing sulphur, from the earth of which exposed to heat in a rude furnace. sulphur is obtained of considerable purity, the soil about camp was full of small Orystals with occasional crude lumps, water good and abundant, but the atmosphere had a heavy sulphureous smell, road good in general, but sandy in parts.—Thermometer 103°.
,	Murrawur <u>(</u> do)	8		Road very confined, running with the bed of a river in a narrow ravine, shut in by lofty perpendicular sandstone cliffs, at the 5th mile passed an opening by which a road branches off to Deyra, Murrawur is an irregular plain containing abundance of water, grass, and camel forage. Thermometer 104°.
kkur.	Sooree (do)	11		Passed for 1½ mile up the Murrawur plain, then thro' another valley two miles in length, afterwards through another narrow pass amongst low hills into the valley where Captain Brown halted in May, went along the valley 1½ mile, then struck off from the river (which flows from the eastward,) N. E. 2½ miles among low hills to Sooree, which is a hollow about a mile in diameter, grass and forage abundant, about one day's water was found in a pool at the foot of a rock near the camp, the lofty Bamboo range was seen very distinctly to the northward. Thermometer 105°.
Collector of Sukkur.	Chickurgee (do)	9	·····	Passed through a narrow ravine to the N. E. for 4 miles, perpendicular sandstone rocks on each side, but of less elevation than those between Gogree and Murrawur, on issuing from the ravine ascended a small but steep hill to the southward, up which the guns were dragged by the sepoys, then crossed an elevated hilly tract 14 mile to the S. E. and descended by a steep dip, the guns had to be lowered by the drag- ropes, then through a narrow valley for 13 mile, and down a slight de- scent into the valley of Chickurgee which has a striking green ap- pearance, it is shut in by low hills, the mountain stream is here again rejoined, in which-some fish were caught, it is lined with Tamarisk bushes, with an undergrowth of fine grass sward.
	Surtof-range, foot of	9		On leaving Chickurgee, a party of about 20 Beloochees who were follow- ing the rear to cut off stragglers were attacked by Lieutenant Loch and the Poona horse; Passed 2 miles through the Chickurgee valley parallel with the river, to where the routes from Poolahjee to Deyrah and Kahun separate, the Deyrah route following the course of the river to the eastward, into 'the extensive plain at the eastern extremity of which the Bhoogtee fort of Deyrah is situated; the road now ascended to the northward to a slightly elevated stony plain for 34 miles to the N. E., the ground was very trying for the camels feet, and became worse on entering a range of low hills for 2 miles then descended into the dry pebbly bed of a mountain stream which was crossed to the camp, a level spot at the foot of the Surtof-range which is stated to form the frontier of the Murree Territory, the tract hitherto passed belonging to the Bhoogtees; at the foot of this range were several ex- tensive pools of good water situated in a small jungle of Tamarisk and Oleanders, overhanging which is a spur from the mountain which commands the road below, and is the position taken up by Lieutenant W. Clark on the 16th of May, the Surtof-range must be at least 1500 feet in elevation rising at an angle of about 25°, the ascent to the summit being about a mile; the face of the mountain which is travers- ed by several perpendicular fissures, descending from summit to base, forms a regular slope up which the road is seen to wind, several parties of Beloochees were seen on the summit during the day.
	Surtof-range, the summit of			The guns were dragged up by the manual labour of the sepoys, the sum- mit of the mountain kaving been crowned in the night without opposi- tion and it was 4 in the afternoon after 14 hours continued labour before the whole of the force had gained the summit where it en- camped for the night, no water was to be obtained nearer than the foot of the mountain. *
	( Carried over	153 	0   0	e opposite side of an impassable ravine.

"The Pickets were fired on at night here from the opposite side of an impassable ravins.

<b>4u</b> −]		Dista	nces.	
Nearest Civil thority.	Stages.	Miles.	Furlongs.	REMARKS.
	Brought over	53	0	
Collector of Sukkur.	Nufoosk-range, to the foot of	7	• • • /	This march is over a level country E. N. E. passing a dry tank and several patches of wheat cultivation, the smoke from a beacon-fire was rising from the summit of the range, and on approaching, its crest was seen lined with Beloochees, who kept up a straggling fire on the party as it traversed the base of the mountain to the S. E. to its posi- tion; the progress was slow, from the ground being much cut up by water-courses and a shallow ravine. The Nufoosk-range is not so high as that of Surtof, probably about 1,000 feet, but it is much more precipitous, and only accessable at one point, where a rough road has been formed by traverses at a spot rendered practicable by a slip of the rock. A small supply of water was found at the bottom of a fissure in the moun- tain near a clump of trees, but it was quickly exhausted by the fol- lowers, and no other was discovered.
Collec	Nufoosk-range, to the Summit of	1		After several day's labour Lieutenant Jacob was enabled to bring his guns down this pass in the early part of 1840, but at this time 81st August 1840, the road had been destroyed and must have been remade before the guns and camels could have been got up, there was no water in the neighbourhood, and the first 2 miles of the road from hence as reported by Major Brown, is of a most difficult character, the road had to be repaired for the passage of Major Brown's detachment, and the guns was lowered down by manual labour.
	Kahun	5	••••	Kahun is a walled town, the capital of the Murree Beloochees, it is in good repair, situated in a fine fertile valley 2,000 feet above the level of the sea, for more particular description of it, see next route.
	Total miles	66		

Quarter Master General's Office, Bombay 27th April 1844.

ī

, .

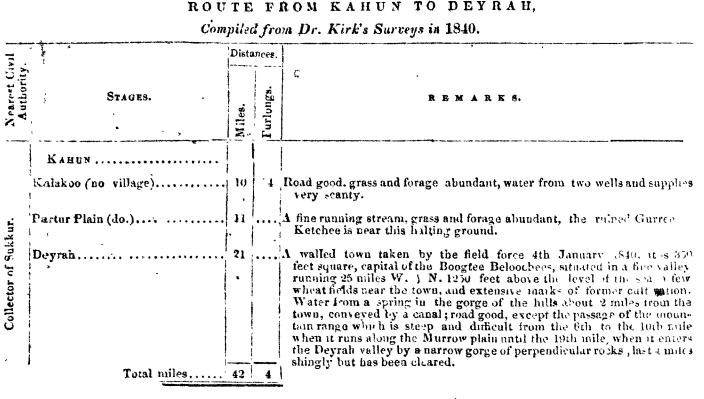
(Signed J. HOLLAND, Major, Acting Qr. Mr. General of the Army.

.

ROUTE FROM LEHREE TO KAHUN, VIA TRATANÉE PASS. Compiled from the remarks on Dr. Kirk's surveys in 1840.

	Complied J	rom	ine:	remarks on Dr. Kirk's surveys in 1840.
<b>4</b> u-		Dista	nces.	
thority:	Stages.	Miles.	Furlongs.	ŖEMARĘS.
<u> </u>	LEHREE, vide, page 150			
	Surwood (no village)	13	4	Road good, but there is a short steep and narrow descent into Surwood, it is a small circular plain, grass plentiful and water good.
Sykkur.	Tratanee (do.)	11	•••	Road good, but in places shingly and frequently crossing the river, which was about one foot deep, fine grazing plain, water, grass, and camel forage abundant.
of	Mihee (do.)	11	••••	Road the same as last march, a small plain, grass, foruge and water abun- dant.
Collector	Dahoo (do.)	16	••••	Road very bad for camels, over a stony desert, descent into Dahoo by - a difficult and steep ghaut, grass and forage, water not plentiful.
Ŷ	Kahun	16		A walled town, the capital of the Murree Beloochees, it is in good repair, situated in a fine fertile valley 2,000 feet above the level of the sea, water in pools in the bed of the river, ice 11 inch thick.—Ther-
	Total miles	76	4	mometer at 24° in December, cultivation principally wheat.

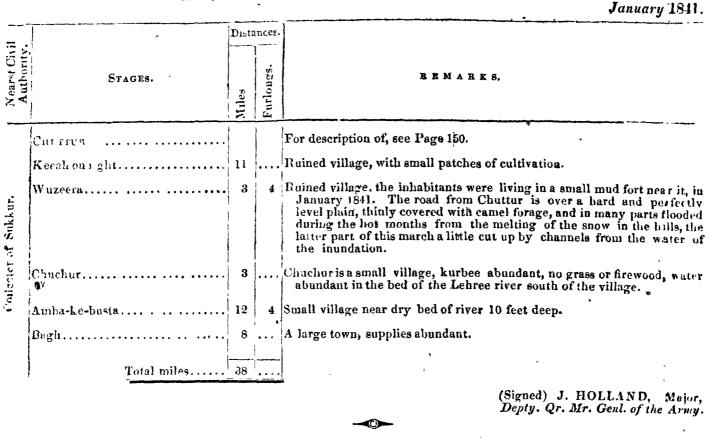
(152)



#### ROUŤE FROM DEYRAH TO LEHREE, VIA POOLAJEE, Compiled from Dr. Kirk's Surveys of 1840.

		Dista	mces.	
Nearest Civil Authority.	STAGES.	Miles.	Furlongs,	REWARKS.
• `	DEVRAH			•
•	Sungsa (no village)	18	•• •	Road good, grass and forage, and a stream of water running to the north- ward.
Sukkur.	Murrow Koostuk	15 *	ç	Grass and forage, water in pools, road generally good but occasionally, over broken ground and narrow paths, winding between small hills and would be very tedious for guns.
Collector of	Teyago (no village)	14	****	Road generally good, but baying three steep and difficult ghauts, viz: two at the 4th and 5th and one at the 8th mile, no remarks about water or forage, but a stream of water is delineated on the plan as running along the valley of Teyago.
ບໍ່.	Poolajee	10. 14	; *****	Road level but sandy and heavy, see page 150 for description of Poolahjee and Lehree.
	Total miles)			J. HOLLAND, Major. Deputy Qr. Mr. Gonl. of the Army.

( 153 ) ROUTE FROM KAHUN TO DEYRAH, ( 154 ). ROUTE FROM CHUTTUR TO BAGH.



ROUTE FROM SHAHPOOR TO SHOREE,

TWENTY-EIVE MILLS EAST OF DEVRAH AND BACK, VIA DEHRA TO MUN THE 3RD STAGE FROM SHAPOOR, Surveyed by Head Guide Mucajee, during the operations of the Field Force under His Excellency Major General Sir Charles Napier, in the early part of the year 1845.

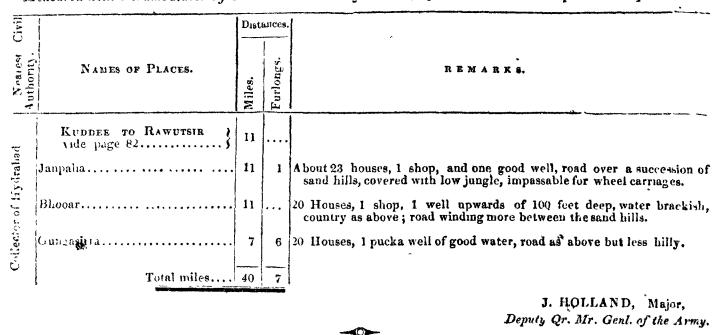
Au-		Dista	inces.	
50				•
Nearest thority.	Stages.	Miles.	Furlongs.	REMARKS.
-	Tullar	17	4	Water in wells in the bed of the river by digging 5 feet; 3 wells north about three quarters of a mile, forage scarce, supplies none, road good but sandy.
	l'ong	11	3	Water sufficient from the bed of the river by digging 4 or 5 feet, but good and plentiful; water to be obtained from a spring three miles to the N. side of Tong; road good, forage scarce.
	Mnnd	10	4	Water good and abundant from a spring, forage procurable, road stoney, for the last four miles.
Sukkur.	Seebree	1)	1	Water in the bed of the river by digging 9 or 12 feet, forage scarce, read good.
f Sul	Dooserkhoosta	14	8	Water from a running spring, forage procurable, road bad and difficult.
Collector of	Shoree	25		Water can be obtained from a stream; running from the hills, forage pro- curable, road difficult.
Coll	Tassor,	14	1	Water plentiful from a mineral stream, forage procurable, road good for first 8 miles after which it is bad.
	Deyrah	11	3	Water plentiful and good from a running stream, forage procurable; road very bad for the first 4 miles, the remander better.
	Trukkee	đ,	4	Road good, forage and water to be obtained from a distance of about two miles S. W. of Trukkee or inside Trukkee.
	Rhoombee	11	3	Water stagnant in a nulla, forage sufficient, road not very good for the last 5 miles, but passable for guns.
	Mund	9	2	Road hilly.
,	Total	142	4	M. McMURDO, Captain. Assistant Qr. Mr. Genl. S. B.

Measured with Perambulator by Private Guide Dayalchund, Qr. Mr. General's Department, in March 1845. Civil Distances Nearest Authority. NAMES OF PLACES. REMARKS. Furlongs. Bearings. Miles. NOWAKOTE. 8 S.by W. 7 40 houses, on the bank of a large dund of standing water, Bittaro..... upwards of 200 yards broad, and very deep, lasts all the year round; road through Peloo and other jungle. Awk-he-bund ..... S. W. 1 1 This bund terminates the piece of water abovementioned. A very extensive Mussleman burying ground, with many old tombs; this place is only about 7 miles from Newakote, in a direct line. Mustee Koobah.... va...... S. by E. 3 4} S. 1 43 No houses, one well, road over sand hills, two in particular im-Sunnee..... passable for wheel carriages; country jungly. 1 · S. 12 About 6 houses, and one kutcha well, road over very difficult sand hills. Keerdrai..... 2 N.\*E 2 1 This last distance of 21 miles is in line back towards Nowakote. Mulloothull..... 5 S. 4 or 5 hoases, & 1 kutcha well, the country as above or more hilly, Sondee-bae 2 Dry, water only lasts about 4 months after the rains, country as above. 2 Urjoon Taloo S. by E. S. by E One well, at present in ruins, no water; country as above. Baee-ke-bae. 1 4 1 One good well, and a 'few huts in its vicinty with some cultiva-Beesrees-bae. S. by E. 4 tion, road better, between sand hills. ð Collector of Hyderabad. Kullae..... S. by E. 2 7 4 houses, 2 wells of brackish water, and a little cultivation; Note, - This place is about 11 miles, in a direct line from Nowakote, to which there is a camel road. The route then runs in a pretty direct line to Balliaree from Kullae. G 1 1 A few huts at a distance from the road, and one brackish well. Sehar.. 1 7 7 Houses, 1 small well of sweet water. Bhojakur.. .... ..... Well of good water. road better, sand hills at a distance on either side, some little cultivation, country covered with low E, by S Singarea 2 jungle. .....E. by S. 2 3 2 or 3 buts, 1 good well, a little cultivation, country as above. Boreeai.... A few huts, 8 small kutcha wefts, country as above. 7 E. by S Urjuck..... 2 4 Houses, at a distance from this point, 3 kutcha wells, water Dabree..... t 4 good. Soonglee ..... S. E. 2 5 Several houses, but at present deserted 1 small well, of good water, crossed many sand hills in this last distance. A few deserted huts, and the well fallen in; the last distance level, and song cultivation. S. by E 1 3 Pudiar..... 100 Honses, 30 shops, good water from wells in the bottom of a large dry tank, road good. Depla..... 2  $\mathbf{2}$ S. Keerorhie.... S. 4 Houses, 1 well of good water, road good but many sand hills 1 7 on either side. s. <sup>-</sup> 8 Houses," well of good water, considerable cultivation. Doorgee..... 6 1 I Good kutcha well, and some cultivation. Doorga.... S, E. 5 ÷, A deserted village, 1 good kutcha well, and some cultivation. Jippea..... S. by E. 3 6 7 The same as last village. S. by E. Jippea.... 3 Hats, 1 well. Hills considerable on either side. \*\*\*\* \*\*\*\*\*\*\* S. by E. 5 .... 50 Houses, 10 shops, water brackish from kutcha wells. Balliaree..... 2 S. by E. 51 Or direct from Nowakote 423 miles. J. HOLLAND, Major. Deputy Qr. Mr. General's of the Army. Total miles..... 59.

( 155·) NOWAKOTE TO BALLIAREE, VIA BITAROO,

( 156 )

ROUTE FROM	KUDDEE, vie	å RAWUTSIR T	O GUNGASIRRA.	*
Measured with Perambulator	by Private Guide	Dayalchund, Qr. Mr.	General's Department April 1	844.



ROUTE FROM BALMEER TO KASBA, vid CHOTUN, JANPALIA, VEERAWOW AND NUGGUR PARKUR. Measured with Perambulator by Dayalchund Pte Guide. Or Mr. General's Department. 10th March 1844

L 1V11	•	Dista	nces	free to the second s
Authonty	NAMES OF PLACES.	Miles.	Furlongs.	REMARKS.
	BAIMFEB.	••••		From Superintendant's house.
	Lugaera	2	2	
	Attee	4	· 4]	25 Houses, 1 pucka well of good water. '
	Leelsir Tank	3	2	A large tank near the hills, lately made under Captain Jackson's direc tions, it is about 2 miles from Joona.
,	Barola	1	4	15 houses, 1 pucka well of good water; the road from Balmeer to this good.
	Akora	5	61	10 houses, 1 pucka well, the road for 1 mile, from Barola is over a succession of sand hills, covered with low jungle and grass.
	Doodwa	3	3. ••••	9 houses, I pucka well of good water, and considerable cultivation her and on the road from Akora, road good.
Andennicinaens Al variatica	Chotun	.8 <sup>′</sup>	4	About 42 houses, 5 shops, 3 kutcha wells, some cultivation, country- hill and covered with low jungle, road from Doodwa good, considerabl cultivation; Balmeer to Chotun direct is vià Kurwah 27 miles, vid page 84.
	Koon <b>ra</b>	7	3	About 25 houses, 1 shop, 1 pucka well of good water, road over a suc cession of sand hills, covered with low jungle.
	Eetawa	8	1	About 21 houses, 1 pucka well of good water, country as above; roa better, running between the sand hills. *
	Rubrasur	3	4	Deserted village, and ruined well, grass plentiful, appearances of forme cultivation; road through a desert jungle.
	Kootael	2	3r	One ruined well, country as above.
	Gora-ka-tullaow,	6		1 ruined well, country as above.
	Talser	4	3	l Ruined well, country as above.
	Janpalia	5	1	23 Houses, 1 shop, 1 pucka well of good water.
	Carried over	<b>,66</b>	1	N. B. The country from Eetawa is deserted, it is stated, from want c rain; no trace of a road was perceptible.*

:	p	Dista	Aces.	
Authority.	NAMES OF PLACES.	Miles.	Furlongs.	REBARKS.
	Bronght over	66	<b>"1</b>	
	Wurnar	9	,3 ,3	20 Houses, 1 kutcha well of good water; road winding, between sand hill covered with grass and low jungle.
	Chowtull	· 2	6	35 Houses, 1 shop, 1 kutcha well of good water, country as above.
	Karora	3	4	10 Houses, 1 shop, 1 kutcha well of brackish water, country as above.
Superintendent of Mullance.	Koorgoo <b>ria</b>	7	2	1. Ruined well ; one in progress by the people from Bheelkebaeree, countrias above.
	Bheelkebaeree	2		10 Houses, I kutcha well of good water, road and country as above.
	Кооеуа	2	6	12 Houses, 1 kutcha well of good water, country as above, covered with grass jungle with hardly any trace of a pathway.
	Koombaree	4	6	3 Houses, 1 kutcha well of good water, the sand hills less and easier o ascent; Mamchera and Neebla are two villages on the right and lef from this about 2 miles off.
ווכוומכח	Kharsir	3	5	10 Houses, 1 well of brackish water, some rocky hills near this on righ road and country as above; crossing 3 or 4 saud hills, in the lst mile Pateya and Kattee are passed on the right and left at about half way
าเวกิดก	Veerawow The residence of Ladajee Soda a Raj- poot Thakoor, subject to Hyderabad.	4	* 3	About 200 houses, 50 shops, 3 pucka wells of brackish water, many kut cha wells of good water, there are two large tanks, one 1 nule to th south, and one 6 furlongs on the east of the town, which last 6 or months, which then are dug into kutcha wells when required. Country a above, considerable cultivation about Veerawow, and supplies plentifie of all descriptions.
	Badlye on right	3	3	Badlye and Dingsee are two small villages on the right and left nea some rocky hills.
	Dingsee on left	1	4	Chureenda hill is seen about 3 miles east of Dingsee.
	Nuggur Parkur.	6	6	225 Houses. 40 shops, 4 pucka, and numerous kutcha wells of good water, supplies of all kinds abundant, country very hilly on the right
	The residence of Ranajee a Rajpoor Thakoor, subject to Hyderabad.	t		from Nuggur Parkur, on the left level with low jungle; there is litt appearance of cultivation about this place or on the road for the last miles, road good from Veerawow.
	Kasba	5	6	50 houses, 5 shops, 3 pucka wells of good water, this is the encamp ment of parties, such as traders and travellers going and coming Boyle and Cutch
	j Total miles	128	3 7	Beyla and Cutch.

J. HOLLAND, Major. Deputy Qr. Mr. General of the Army.

# ( 158 )

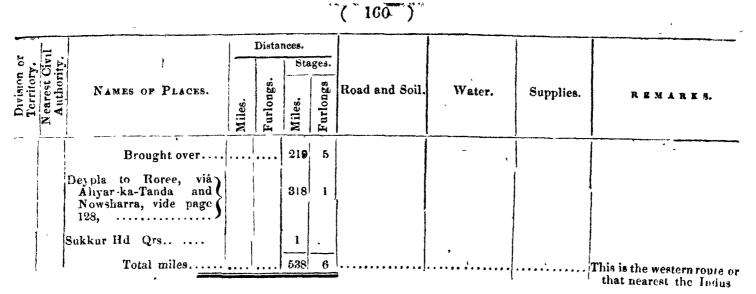
( 158 )	
ROUTE FROM RAJCOTE TO ROREE A	ND SUKKUR.
Viå Mallia and Wandia, Soomrasir near Bhooj, Balliaree, Alliya	Tanda and Novebarra

	1	Viâ Mallia and Wandia,	Soon	nras	ir n	ear	Bhooj, Ballie	aree, Alliyar-I	ca-Tanda c	ind Nowsharra.
Tcr-				Dista	nces.					2
	Nearest Civil Authority			{	St	ages				
Division or ritory.	bori	NAMES OF PLACES.		St		6	Road and Soil.	Water	Supplies,	REMARKS.
risic	ear		Mile <b>ś</b> .	Furlongs	Miles.	Furlongs		• \		
ā	Z		Mi	Fu	W	E	(		1	
	İ	RAJCOTE CANFORMENTS			••••			* *	, <sup>1</sup> . • • • • • • • • • • • • • •	W. S. W 11 mile from the town.
		  Biie	3	3				Nullahpoora	None	A small village, crossing
		Ruttenpoor		7		{	Road good, soil black.	river.		the river at juile. 80 houses, cross 3 nullas.
		Ruttenpoor	l °				DIACE		rate.	outres, cross o nunas.
		Jalliah	4	6	12		Not very good.	River Daimah		A small village.
•		Kotroo	2	6				Do	Ditto	100 houses, and a Ghurry; cross two nullahs.
i		Warasir	4	1	•		Road good, soil black.	Do	Ditto	30 Houses.
		Jewapoor	1	1						A small village.
		Tankeina	5	4	15	4	Do. not good.	Daimah river good water.	Abundant, two Bazars.	From 6 to 800 houses, and a strong ghurry. This route crosses the river three times. The other route which does not cross the river to Tan- keira, is as follows, Raj-
	( ,	Cross Daimah river from.					Do good, soil	1		cote toGowdera7 miles, thence to Hummeteala 14 miles, and thence to
	i.	Tankeira								Tankeira 4 miles.
	Rajcote	Lejai	5	••••				5 wells, I tank.	Arich village	100 houses ; cross a small stream to it.
131.	at	Veerpoor	2	••••				3 ditto	-	<b>i</b>
Kattiwar,	gent	Senalla	2	7	ļ			2 wells 1 tank.	• • • • • • • • • • • • •	25 Ditto.
Ϋ́ε	Political A	Morvee	3	2	13	1	Do do.	Muchwa river.	Abundant ••	A large town with a strong wall and ditch in good repair, the residence of the Jeahjee Rajpoots to whom it belongs.
		Wavery	3				Do do.	3 wells 1 tank.	Moderate	40 houses. Dawk route.
		Karkalla	4	6				2 " 1 "	Ditto	f 1
		Kewaria	2	5		}		1 , 1 ,	Ditto	45 Ditto Kejrea 4 miles
	·	Pugsia	2	6		•				Wanalia 2 "
			~				4 .			50 ditto appears . a rich village. 50 ditto Paitullee 4 " Deralla 4 " 14 miles
		Deralla Camp	8		16	1				
		Deralla village	••••	6			Good road cul- tivation.	Muchwa river	Ditto	A small village, much cultivated ground this march.
		Nowagaum	5	5			}		None	A small village.
		Kajoorah a little eastward ) of Mallia			9	3	Road good.			Mallia is almost deserted of late years.
ີ ຫາຍເຫ າາະ		Kajoorah to the Runn	3	5	Γ.		The road scross	the Runn very		It is impossible to state at
•	-		1				good, a few p	arts were a little		any time when the
Cutch.	õi.	Cross the Runn.	4		1		the progress	hing to impede of the carts,	1	Runn in the neighbour- hood of Mallia, becomes
ũ	Resident at Bhooj.	Shikarpoor near Wandis		{	14	5	of the 20th	Regt. N. I. who the 17th De-		easily fordable as its state depends on the
Not	1	Carried over			80	6	cember 1837.		j.	winds, the monsoon, and the Bunass river; in at month rendered it im-

November 1826, it had been traversed by carts, but a storm which happened in the end of that month rendered it im-passably until January; the 16th N. I. found the Runn dry and tolerably firm on the 29th November 1832. Before troops march to it, its actual state should be ascertained.

( 459 )

	vil.	, ·		Disc	ances.			1		
Division Territor	Nearest Civil- Authority.	NAMES OF PLACES.	Miles.	Furlongs.	Miles.	Furlongs	Road and Soil	Water,	Supplies.	ŘEM▲RE\$.
		Brought over	••••		80	6				, ·
	ſ	Chadralla	10	4	10	4	• • • • • • • • • • • • • • • • • • • •	Tanks		
		Vond	3	7			Good road over hard sand.	Ditto limited.	Limited	A large village.
		Butchow	3	2			Auru Sunu.	Wells, abun- dant, but 1 good only.	Abundant	A large walled villag
		Pakassir	7	6	<b>.</b> 14	7.		1	Limited	A small village.
		Doodee	• • • •	••••	7	·	over hard sand	, I	Ditto	Ditto do.
-		Joorun	• • • •	••••	10	1	1:	Tank and wells		J •
		Drung	•••	••••	10	7	\$\$.j	wells		1
		Dhoree	6	- 7	• • • •	1	ł	Ditto		See page 67.
		Soomrasir	*3	::: <i>:</i> :	9	7			Procurable.	A moderate sized villa 24 miles from the Ru
ch.	nt at Bhooj.	Bandiara	••••	••••	14	8	At 8 miles Runn com- mences, At 7 miles the Bunnee.		None	a Wand or moveal village in the Bunn a tract of grass lan but the forage is t rank and salt for hors not used to it.
0	Resident									Doodee to } <sup>M. F.</sup> Duggala } <sup>9</sup>
-			5 - 10 - <sup>10</sup>		-					Puddur. 10 2
										Bhooj 96
		· · ·			-					Total to Bhooj 142 1 Bhooj to 15 2
		e.	-						•	Soomrasir } 15 2
	-	Koara	<b>i</b>	••••	13	51	Road good, and level.	A large well and tank.	Supplies abundant.	A tolerable sized villag This village is situat in the Puchnm, whi and the Bunnee a famous for breedi camels and cattle.
•		Droobanee	••••		5	5 <u>}</u>	Road undula- ting.	7 wells	Searce	20 houses; a mile to t eastward at 3½ mil Banara a small village passed.
		Balliaree	• • • •	••••	30	3	At 3 miles, enter Runn whigh is 253 mil.s hard and level.			A small place principal composed of conic grass huts, and ruins a mud fort. The Ru can be crossed here the monsoon, the wal being from 1 to 2 for deep, At 5 miles em Moora Bate, at 7 q
			- - V	منها مدیر با مگر در این و <del>مانور میکرد.</del>		1				it; at 11 Gainda bate, 14 quitit; 17 miles h way across the Ru cross the boundary t tween Cutch & Scind at 25 miles Tera ba 285 enter Thurr; 30 Balliaree.
		Deypla	[		11	2				



The above route is compiled from Captain Del. Hoste's route to Mallia, Major Hollands remarks on the Runn, and Captain Le Messurier vroute to Balliaree, in February 1840 NEIL CAMPBELL, Lieut. Col.

Qr. Mr. General of the Army,

. .

#### RAJCOTE TO SUKKUR,

Vià Mallia and Wandia, Soomrasir near Bhooj, Balliaree, Kaebrae Shahur and Padra, the middle or inland route.

Division or Territory. Nearest Civil Authority	NAMES OF PLACES.	Miles.	Eurlongs.	Miles.	Furlongs as	Road and Soil	Water.	Supplies.	REMARKS.
	Rajcote to Deypla as above. Deypla to Keybur, viâ ) Alyar, vide page 129 )			1 29 1 25					
	Keybur or Kaebraesha- hur to Sukkur. viâ Padra, vide page 114 Total miles			171 					, , , , , , , , , , , , , , , , , , ,
								•	

RAJCOTE TO SUKKUR,

Via Mallia and Wandia, Soomrasir near Bhooj, Balliaree and Omerkote ; the eastern route by the Narrah river.

Civil 7.				ances		-			
Territory Nearest ( Authority	NAMES OF PLACES.	Miles.	Furlongs.	Miles.	Furlongs	Road and Soil.	Water.	Supplies.	RÈMARKS.
.	Rajcote to Balliaree as above			<b>2</b> 08	3	•			·
	Balliaree to Nowakote, } vide page 155			42	6	í 		х , , , , , , , , , , , , , , , , , , ,	
- z	Nowakote to Omerkote, } vide page 80			89	7				
	Omerkote to Roree direct, } vide page 124			200	1		-		
	Sukkur Head Quarters :			1	••				
~	Total miles.		<u></u> .	491	1	94-			

J. HOLLAND, Major. Deputy Qr. Mr. General of the Army.

### (161)

#### . ROUTE FROM BHOOJ TO HYDERABAD, VIA BALLIAREE. .

.  Wanga Bazar, and Khyrpoor.

NAMES OF PLACES.	Distances.			
NAMES OF PLACES.	Miles.	Furlongs.	R R M A B È S.	
Bhooj to Wanga bazar, vide page 42	117	5	A large village, grain, rice, flour, ghee, &c. procurable, a large branch o the Indus full of water which has been left by the over-flowing o the river-and is moreover quite stagnant, it is not fordable at Wanga baza but is crossed by a bund 5 miles to the northward of the village.	
Fukeer jo Ghote	10		At two miles came to Kalooee a respectable village, and at about 2 nule from Fukeer-ka. Gote, pass to the eastern bank of the Pooraun, which wa found dry; close to this passage are some wells in the bed of the Pocraun on leaving the Pooraun, you have a Syeds village to your lett, close to the road. Fukeerka Ghote is the residence of Fukeer Bulal, a person of great authority in these parts; the place is well supplied with grain, particularl rice, and notwithstanding the drought forage is not Manting for a detach ment of 100 Cavalry which had been quartered there for some days. Seven ral banians reside in this place. There is very thick jungle of Tamaris on some part of this road.	
Кһугроог	10		Open country the whole way, passed three small canals into which the wate was flowing. The Cavalry passed over without difficulty, but the came I was riding slipped down twice in the passage of one of them; Khy poor may have about 200 houses. The bazaar appeared well supplied, an forage not scarce.—Joodoo is two miles, and Nawacote 10 miles to the E Khyrpoor.	
Bora	20		By marching direct from Fukeer-ka-Gote to Bora, the distance is lessene by 6 or 8 miles, but we made the detour to avoid the canals. The countr is open all the way; the following villages were passed. Aiylpoor 3 mile Dadojo gote 6, Googofulloojo 6 miles, Mureed Jumaul-lo-gote 2, Bora Many cuts or small but deep canals occur on the road, but they were foun empty, they would present serious obstacles to cavalry and camels if ful Googoofulloojo and Jumauljo-gote appeared to be respectable villages, bu Bora is a wretched place, water is scarce; there are three wells 1 to it north and 2 to the south of the village. There is a tope of trees at Bor discernable at a considerable distance. The country-about here produce large quantities of bajrer and jowaree, but not much rice. The Gaure said to be 8 miles off, Tulloor 12 miles W. by S. on the other side of th Gaure, 150 houses. Chanri 14 ccss, 30 houses. Munaheen or Rajaka Wai 6 miles S. W. by W. 400 houses. Goolam Ali-ka-Tanda 8 miles N. W Meerpoor 28 miles, The distances and direction cannot altogether be da pended on.	
Not <b>e kani , **</b>	8		Also called Haji Sawunjo Ghote, 60 houses, appears well supplied, sa large herds of cattle and sheep, passed several dry canals.	
Goolòo Talpoor ja gote	4	••••	A small village, between 20 and 30 houses, there are banians at all these place water is plentiful, but it has a bad taste & smell on account of the wood us in building the wells, open country all the way, Goolam Ah-ka-Tanda miles East, Mahomed Khan-ka-Tanda 12 miles West, Hydrabad 9 miles N. W.	
Fuzul jo Tundro	18	••••	The following small villages occur, Dada-jo-gote, 2 miles, 6 houses; Jorin- gote, 4 miles, 20 houses; Fukurm-jo-gote, 4 miles, 30 houses; Wussen, miles, 40 houses, 4 of a mile from Fuzil jo Tundro is Buchum Shah ja got 60 houses, emcamping ground N. of Fuzil jo Tundro, a fine built well insid the town; the first half of this march is particularly bad on account numerous water cuts,	
Hydrabad	12	••••	Several villages occur, The road is good the whole way, pass the the Fullal a mile from Hydrabad, water up to the saddle girth.	
			The route from Wanga bazar to Hydrabad would be, not impracticable, b difficult immediately after a fall of rain.	

M. McMURDO, Captain. Asst. Qr. Mr. General Scinde & B

-

.

#### (162)

# POST ROUTE FROM BALMERE TO OMERKOTE.

Surveyed under the Superintendance of Captain C. F. Jackson, 2nd Light Cavalry, Political Superintendant of Mullanee; by Dayalchund Private Guide, Qr. Mr. General's Department; measured with Perambulator.

ii.		Dis	tances	fion.	
Nearest Civil Authority.	TOWNS AND VILLAGS.	Miles.	Furlongs	General direction	REMARKS.
	FROM BALMERE.		.		· · · ·
	Marrooree	6	<b> </b> .	S. 85 W.	15 Houses, 1 shop, 1 well, sweet, 53 feet.
66	Jessye	3	7	3. 70 W.	32 ditto. 3 dg. 1 do. do. 80 do.
Political Superintendant Muilanee	Puitoo	2	1	N 69 W.	15 ditto. do. 1 do. do. 130 do.
	Kurreen	7		S. 83 W.	35 ditto. do. 2 kucha wells, 36 do.
ndar	Tamlyar	7	••••	S. 54 W.	15 ditto. do. 1 well sweet, 145 do.
rinte	Lasswab	3	6	N.36 W.	5 ditto. do. do. 166 do.
al Super	Rath Sarkar	5	4	N.76 W.	8 ditto. kucha sweet, 60 do.
olitic	Dubbah	5	7	S. 53 W.	16 ditto. do. do. 60 do.
P	Buddoosun	7	3	w.	15 ditto. do. do. 70 do.
	Guddra	4	6	S. 81 W.	100 do. 20 shops, 1 well sweet, 280 feet, this well is about 5 furlongs west of the village, near which, are several shallow wells.
	Itkhan	7	5	S. 76 W	12 Houses, 2 kucha wells, sweet, 52 feet.
	Lampla	6	7	S. 76 W.	60 do. 2 do. do. 47 do.
ч.	Keetalia	2	5	S. 63 🐫	Deserted, old dry well.
Hydrabad.	Jeylowna	1	4	S. 54 W.	Do. kucha wells with water.
Hyd	Govind-ka-Bereea	1	1	S 55 W.	5 Houses, 1 do. sweet, 45 feet.
-	Taekrah	7	4	S. 83 W.	5 do. 4 do. do. 42 feet.
Colle	Roherara	4	••••	s.77 w.	10 do. no water.
	Roopiar	8	4	S. 33 W.	Deserted, dry Well.
	Kytar	1	5	8.12 W.	Post Runners station, 2 salt wells, 126 feet.
	Chotear	6	8	S. 78 W.	Deserted, 1 well sweet, 105 feet.
	Catareh	3	1	S. 66 W.	4 Houses, 3 wells, do. 63 feet.
	Hingoolah	4	5	8.49 W.	do. 1 do. do. 60 feet.
	Omerkote	5	3	3. 83 W.	A large town and Fort; supplies and water abundant, forage excepting during the rains, generally very scarce. The fort
	Total miles	114	1		is at present garrisoned by a detachment from Deesa. Road from Balmeer to Guddra generally good from the latter

from Balmeer to Guddra generally good from the latter guddra and Omerkote.

Regiments might march this route with facility during the rains, in the cold season by detachments; and taking the precaution of sending on over night to draw the wells, and fill the troughs; in the hot season some inconvenience would be experienced.

> C. F. JACKSON, Capt. 2nd Light Cavalry.

### (163) ROUTE FROM JEYSULMEER TO MITTUNKOTE. Extructed from a personal nurrative by Lieutenant Boileau, Bengal Engineers, 1835.

<b>r</b>			nces.		
Territory.	NAMES OF PLACES.	Miles.	Furlongs.	REMARKS.	
Jeyeulmeer.	JETSULMEER.				
- All	Kathoree	16		Large village, water from tanks, no wells.	
<u>ج</u> ا	Mundha or Koharee-sir,	16		Large tank, well of brackish water.	
ſ	Nohur er Islamgurh	42	••••	No intermediate village, a few and small pits of water at Darcour, 6 miles, and a Tank at about 12 miles.	
	Through the Desert to ) Moreed-ka-kote, (uninhabited) )	35	••••	7 or 8 wells, tank on right of the road.	
	Khanpoor	23	•••••	Large town, canal, and numerous wells.	
	Jigwah	12	••••	Large village, 40 Banians.	
BliowIpour.	Ghauspoor	10	••••	Small town, of 300 houses.	
	Chachra or Chachar (on the left ) bank of the Indus)	8	••••	Village of 60 Houses.	
	Cross River.	r	. 2		
l	Mittun-Kote	\$		Beyond right bank, city of 1200 Houses.	
	Total miles	166	2		

J. HOLLAND, Major. Deputy Qr. Mr. General of the Army.

~~~